Public Concept Sketches for I471/KY8 Interchange

Project Item Number: 6-8104

County and Route: Campbell, New Route

Project Description: The I-471/KY 8 Interchange Modification Project is examining modifications to the interchange to reduce traffic delays on southbound I-471 at the KY 8 exit ramp, resulting in improved safety for southbound and exiting traffic.

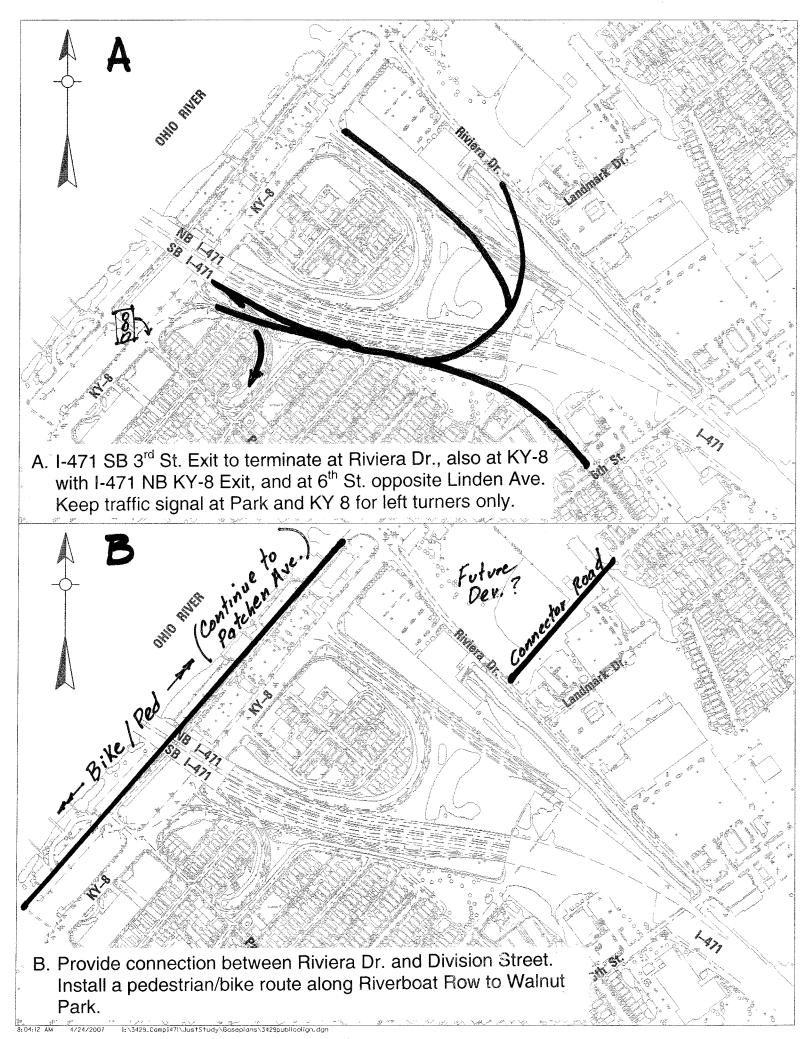
Project Manager Contact information (Cabinet): Carol Callan-Ramler, KYTC- D6, 859-341-2700 x272, Carol.Callan-Ramler@ky.gov

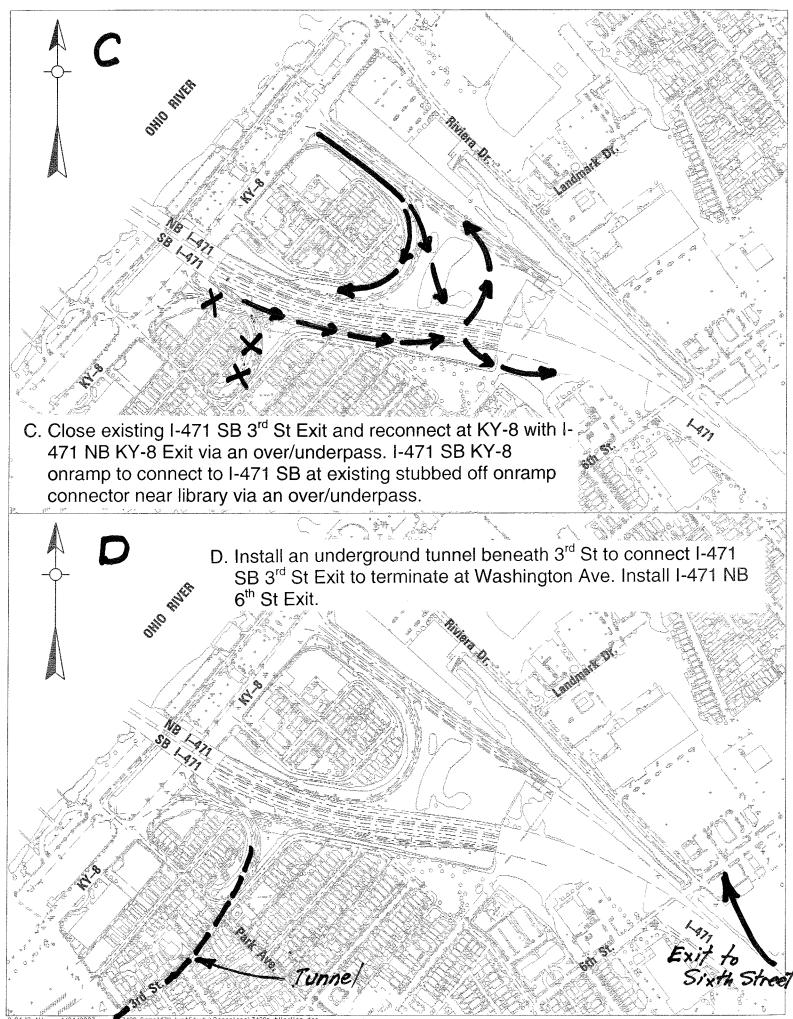
Project Manager Contact Information (Consultant): Warren A. Iulg, GRW Engineers, Inc., 859-331-9220, wiulg@grwinc.com

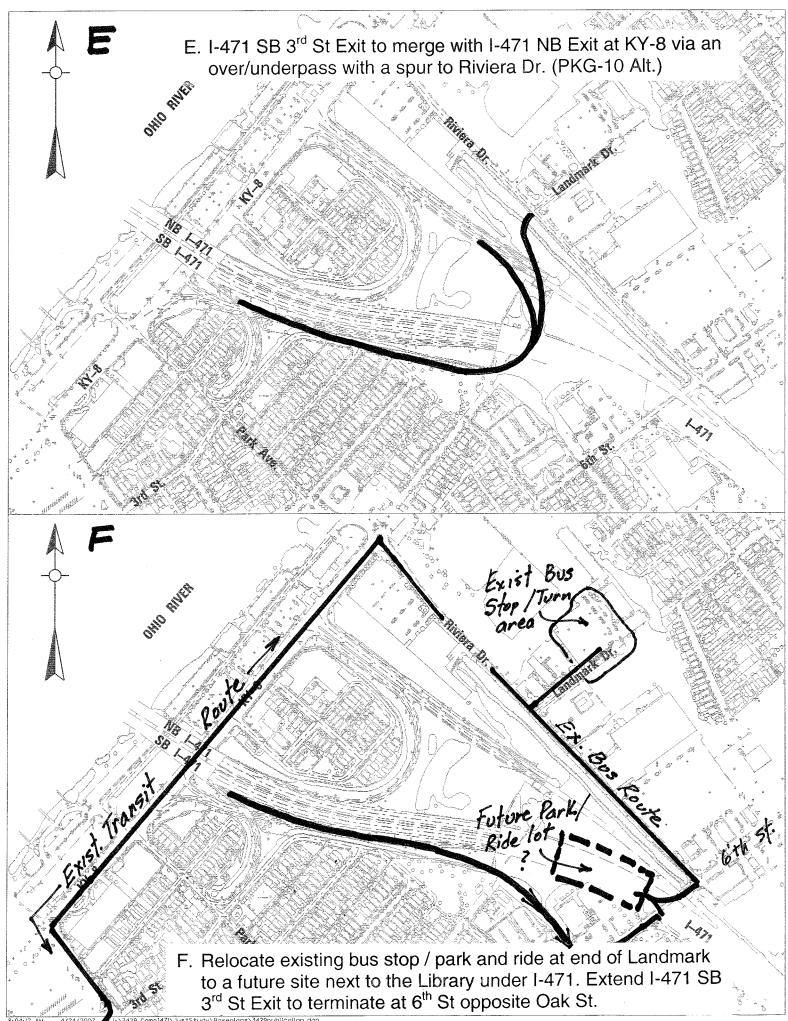
Other contacts: Michael Galbraith, Public Involvement Coordinator, H. W. Lochner, Inc., 859-224-4476x224, mgalbraith@hwlochner.com Stacee Hans, Environmental Coordinator, KYTC District 6, 859-341-2700 x274, Stacee.Hans@ky.gov

Approximate dates: April 13, 2007

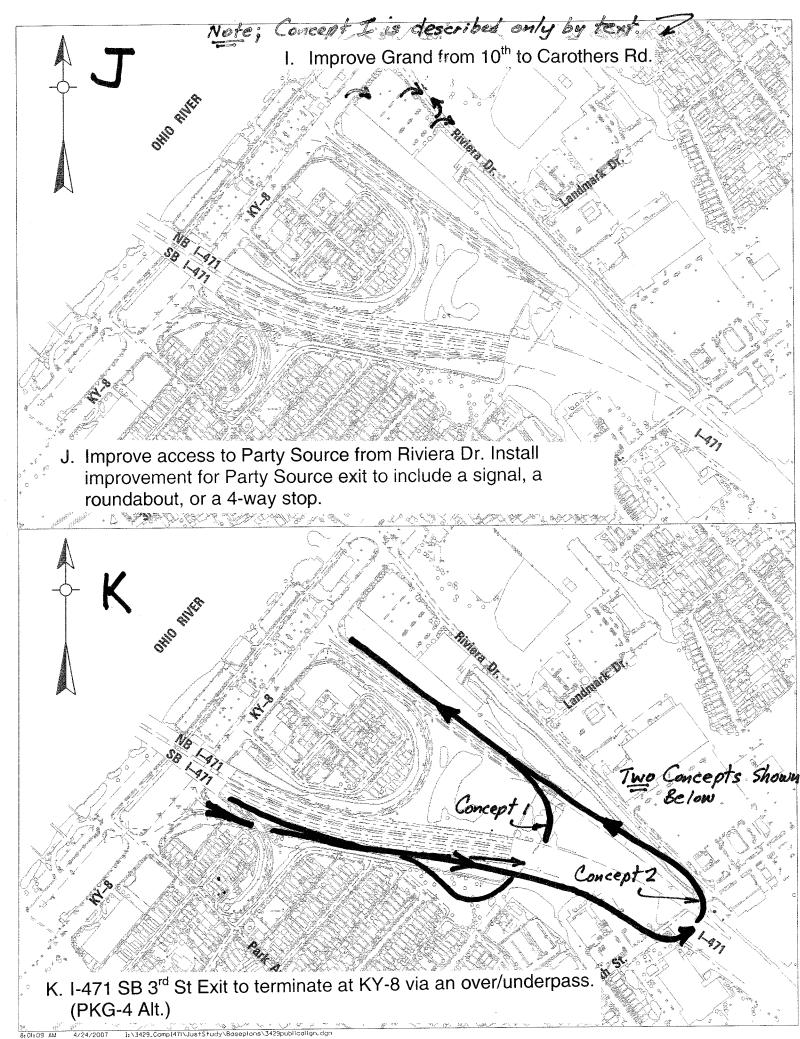
Comments (number of people reached, effectiveness of the technique, what you would do differently, etc.): Twenty-six members of the Interchange Advisory Committee and Section 106 Committee attended the meeting. Additionally, 13 members of the project team were present to facilitate the brainstorming exercise and answer questions from the workgroups. The attendees were seated in three groups, with the intent of mixing the representation from the local communities and organizations. Large aerial photos and markers were provided and the workgroups were encouraged to design the interchange. The exercise allowed the committee members to interact with other interested parties, relay their concerns as well as listen to the concerns of other members, and obtain a working knowledge of the obstacles that the design team has to overcome. The exercise also promoted ownership of the project by the committee members as some of the concepts were carried forward into the next step of project development.

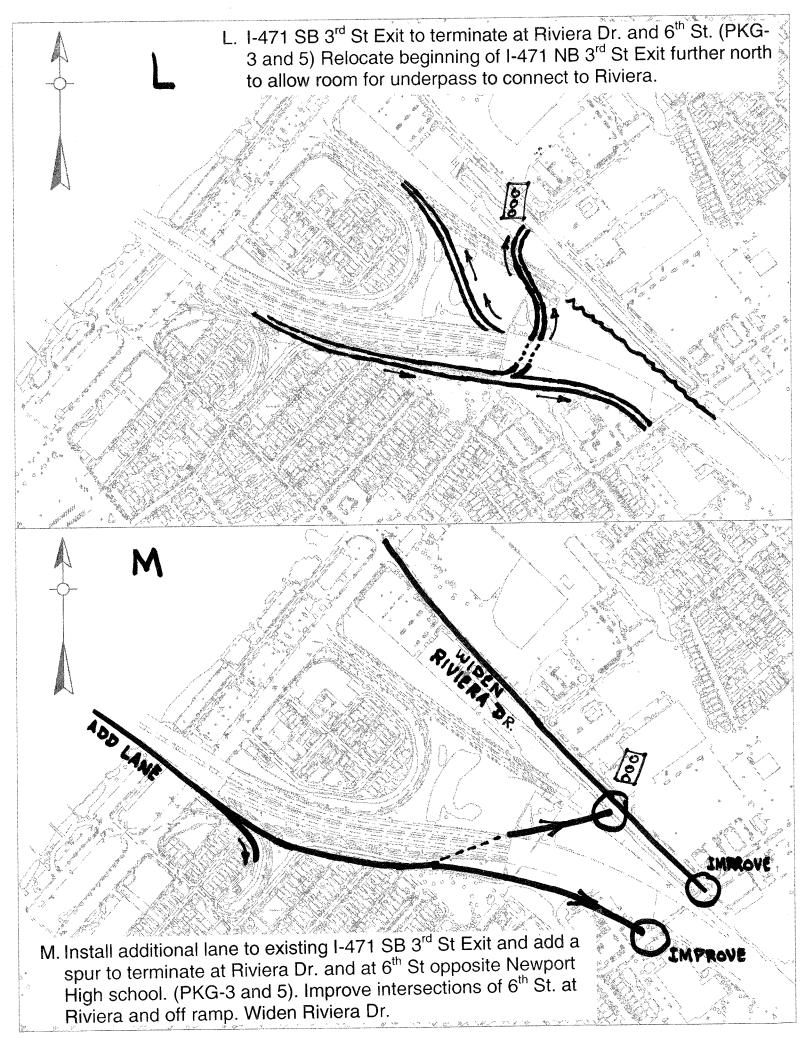


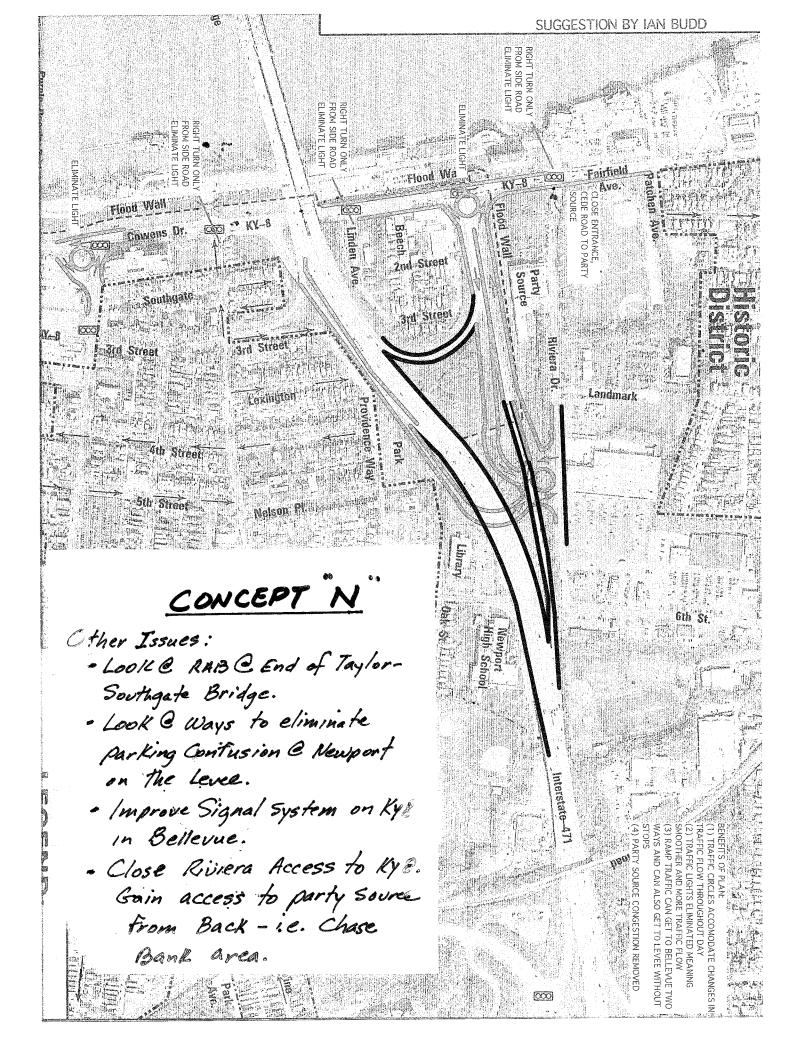




OHIO PHILE Seems Major issue 15 5.8. Exit So make longer and Bring in on East side. Need to see if Signal Can handle. Upgrade / Retime all Signals on Ky8 · Allow Only EB traffic From F.W. Way Access to Route 8 Interchange. + From I-71 South to Newport, Route to Tay-So.G. Bridge. OHIO BINER - 5'14 st. Cinc. & Reading, Liberty - Route to Memorial PRWy. Interchange Bigger problem is Merging Columbia. to 6th







Notes: IT RAMP NEEDS TO BE TAKEN OUT OF THE NEIGHBOR HOOD. 2. I AM OPPOSED TO ANY CONNECTION TO GAN STREET DIRECTLY TOO MUCH TRAFFIC INTO THE NEIGHBORHOOD. Æ. O. Close I-471 SB 3rd St Exit. Reconnect I-471 SB 3rd St exit to Riviera Dr. and KY-8 via an underpass without connecting to 6th St. (PKG-10) Close X (out of Sequence) RAB Roundabout at 3rd and York PAR (A/90)

