#### **Ohio River Bridges Bulletin**

Project Item Number: 5-118.00

County and Route: Jefferson, New Bridges and Kennedy Interchange (I64, I71, and I65)

Project Description: Construction of two new Ohio River bridges linking Louisville and Southern Indiana, and reconstructing the Kennedy Interchange (Spaghetti Junction) where I-65, I-71 and I-64 converge near downtown Louisville

Project Manager Contact information (Cabinet): Matt Bullock, P.E., Department of Highways – District 5, 8310 Westport Road, Louisville, KY 40242, (502) 210-5400

Project Manager Contact Information (Consultant): John Sacksteder, P.E., Project Manager at Community Transportation Solutions – General Engineering Consultant, 305 N. Hurstbourne Parkway, Suite 100, Louisville, KY 40223, 502-394-3847

Other contacts: Jerry Leslie, P.E., Project Manager (Section 4), Lochner, 1040 Monarch St., Suite 300, Lexington, KY 40513, 859-224-4476

Approximate dates: July 21, 2005

Comments (number of people reached, effectiveness of the technique, what you would do differently, etc.): This meeting was an Area Advisory Team (AAT) Meeting, which had 14 members in attendance. An additional 14 individuals were in the audience. This was the fourth in a series of Advisory Team meetings. This meeting focused on the aesthetic treatment of the proposed bridges. To gain the insight of the AAT, electronic polling was utilized. This methodology allowed everyone an equal opportunity to express their views and see an immediate response from all attendees. This method gains the attendees' acceptance of a direction based on the group reaction and not on the more outspoken members.


# AAT No. 5 - Tunnel Portal Design Options

The fifth Area Advisory Team Meeting is scheduled for September 1, 2005 from 6:30 pm to 8:30 pm at the Harrods Creek Fire Station on US 42 in Prospect. Planned topics for discussion include possible design options for the tunnel portals as well as an overview of tunnel design, construction, and operations. Results of the polling from the July Section 4 AAT Meeting concerning bridge design options will be presented and discussed. If you have any questions regarding the upcoming AAT Metting, please contact the Section 4 Project Manager, Jerry Leslie, at 859-224-4476 or jleslie@hwlochner.com.

As always, the public is invited to attend Area Advisory Team Meetings and observe the Team at work. If time allows, a general question and answer session is held at the close of the AAT discussion.







Round Hill Tunnel Tunnel Interior





ection 4 - Bulletin Aug

## Section 4 Area Advisory Team for the East End Approach



July 21st AAT Meeting


#### **Section 4 AAT Update**

The fourth Area Advisory Team Meeting for Section 4 of the Louisville-Southern Indiana Ohio River Bridges Project was held on July 21, 2005 at the Harrods Creek Fire Station on US 42 in Prospect, KY. The following neighborhoods and organizations had representatives in attendance: Bridgepointe, BRAD, the City of Green Spring, the City of Prospect, Harrods Creek Fire Protection District, Metro Council District 16, Metro Council District 17, Metro Planning, Harbor at Harrods Creek, Metro Public Works, Shadow Wood, Wolf Creek, Wolf Pen Preservation, and Wolf Pen Woods.

The meeting topics included possible design options for the bridge over Harrods Creek and River Road, on Wolf Pen Branch Road, and the ramp structure over the freeway. Interactive polling was used to evaluate the responses of the AAT Members to the possible options such as straight deck, haunched, and open spandrel arch bridge designs. Various design options were presented and the members were asked to rate the suitability of each option for the area on a scale of 1 to 10, 1 being not suitable and 10 being most suitable.



### **Diagrams of Bridge Types**



#### Area Advisory Team Members

Theresa Stanley Charles Musson Mayor William Huff Mayor Lawrence Falk Chris Aponte Frank Eaves Melissa Mershon David Morris Councilman Ken Fleming Councilman Kelly Downard Councilman Glen Stuckel Mohammed Nouri Mark Adams Henry Mullen Kyle Broyles Rev. Robin Jennings Wayne Fulton Kay Ackerson Harold Friedly Alice Gunnison Gail Kopczynski

Jim Halvatais

Bridgepointe BRAD Com to Save Harrods Creek City of Green Spring City of Prospect Harrods Creek Fire Prot. Dist. Kencarla Vista Metro Dept. of Neighborhoods Metro Development Authority Metro Government Metro Government Metro Government Metro Planning Metro Public Works Prospect/Harrods Creek Shadow Wood St. Francis in the Fields Harbor at Harrods Creek Transylvania Beach Wolf Creek Wolf Pen Preservation Wolf Pen Woods

# Rating Results



"Creek Stone"


### **Design Options**

Several of the design options that rated highest are shown on these two pages of this bulletin. The options will be further evaluated in coordination with the results from the previous AAT Meetings concerning large fills, barriers, and retaining walls to develop a design that is functional, aesthetically pleasing, and fits well with the character of the area.

The haunched deck beam image of River Road shown on the right was compared to the straight deck beam and the open spandrel arch designs. The haunched and open spandrel arch generally scored higher than the straight deck beam design sketches.



River Road



Arched bridge designs such as the three on the left generally rated favorably with the AAT Members. As with the previously presented wall designs, a "creek stone" or more natural-looking facade rated higher. In areas where sound walls are necessary on bridges, design options from wall and bridge concept meetings will be designed to work together to serve dual purposes of sound abatement and aesthetics.

Shown on the right is a sketch of Wolf Pen Branch Road. This sketch of sidewalks behind a barrier curb was compared to similar sketches, one showing a splitter island for traffic calming with sidewalks and buffer area and one with turf shoulders only. The sketch shown rated the highest of the three presented. The final design of Wolf Pen Branch Road will also be coordinated with the Wolf Pen Branch Road Neighborhood Plan currently under development.



Wolf Pen Branch Road



Several AAT Members spoke against using the typical "cookie cutter" bridge designs seen on many interstate roadways. The character of the surrounding area is unique and calls for more unique bridges and walls. Existing free-standing and retaining walls with a "creek stone" facade are located throughout the area.

The last sketch on the right is a roadway view showing the proposed US 42 northbound exit ramp to the half diamond interchange.

This favored sketch of creek stone textured fascia was compared to two others, one showing weathering steel I-girders and the other painted steel box girders.



US 42 Exit Ramp