# Kentucky's FY2010-FY2012 Enacted Biennial Highway Plan As Approved by the May 2010 General Assembly



STEVEN L. BESHEAR GOVERNOR COMMONWEALTH OF KENTUCKY **JULY 2010** 

MICHAEL W. HANCOCK, P.E. SECRETARY KENTUCKY TRANSPORTATION CABINET



**Steven L. Beshear** Governor

Frankfort, Kentucky 40622 www.transportation.ky.gov/

Michael W. Hancock, P.E. Secretary

July 27, 2010

TO: Recipients of the Kentucky Transportation Cabinet's 2010 Enacted Biennial Highway Plan

On behalf of Governor Steve Beshear, the Kentucky Transportation Cabinet (KYTC) is pleased to present the 2010 Enacted Biennial Highway Plan. As required by the Kentucky Revised Statutes, Chapter 176, this Plan is the vehicle through which major highway improvement project phases scheduled for the upcoming biennium were approved by the Kentucky General Assembly during the May 2010 Special Session. The 2010 Enacted Biennial Highway Plan outlines scheduled project phases for FY 2010 through FY 2012, and does not include identification of future projects phases beyond FY 2012.

As we assess the Transportation Cabinet's ability to meet future highway needs, we must recognize that when budgets are tight and projects cost more, careful choices must be made about the type and extent of road system improvements we pursue. Kentucky's highway infrastructure represents a huge public capital investment that must be protected. Accordingly, the 2010 Enacted Biennial Highway Plan contains many priority operational, maintenance, safety, pavement restoration, and bridge repair projects. As important as upgrading our existing infrastructure is today, the need is also great to adequately provide for the economy of tomorrow.

Including the remaining dollars for Fiscal Year 2010 and looking ahead through the Year 2012, the 2010 Enacted Biennial Highway Plan is based on expectations that \$2.7 billion of traditional state and federal highway dollars, augmented by approximately \$1.4 billion of state road bond and federal GARVEE bond proceeds, will be available to address transportation needs throughout the state during that timeframe. It is necessary to note that the annual funding expectations for this edition of the Highway Plan have been roughly balanced against projects scheduled for that year for every category except the State Construction Program (SP). As a result of Executive and Legislative Branch decisions



Recipients of the Kentucky Transportation Cabinet's 2010 Enacted Biennial Highway Plan Page 2
July 27, 2010

dating back to the Year 2000, the SP Account has not been fiscally balanced for the past five editions of the Highway Plan. Our efforts to also factor inflation into the costs of projects throughout the 2010 Enacted Biennial Highway Plan have now yielded an SP Account that contains over \$2 billion more in projects than funding exists to finance. In truth, the SP Account is essentially a "10 to 12-Year Plan" rather than a "Two-Year Plan," assuming that future state Road Fund revenues rebound from their current decline.

Providing a safe and reliable transportation system that delivers economic opportunity and enhances the quality of life for all Kentuckians is the objective of the KYTC. The 2010 Enacted Biennial Highway Plan provides a road map that is built around this objective in order to responsibly address our transportation system priorities within the funding resources available. It is the desire of Governor Beshear that we manage the responsibility for Kentucky's road network effectively and above reproach. We assure the citizens of the Commonwealth that we are working honorably, every day, to rebuild trust and credibility in Kentucky's highway programs.

Sincerely,

Michael W Hanco



# KENTUCKY 2010 ENACTED BIENNIAL HIGHWAY PLAN

http://transportation.ky.gov/progmgmt/2010highwayplan.html

"To provide a safe, secure, and reliable highway system that ensures the efficient mobility of people and goods, thereby enhancing both the quality of life and the economic vitality of the Commonwealth."

**JULY 2010** 



## KENTUCKY TRANSPORTATION CABINET DEPARTMENT OF HIGHWAYS 2010 ENACTED BIENNIAL HIGHWAY PLAN

### TABLE OF CONTENTS

- I. INTRODUCTION: FACTORS AFFECTING THE 2010 HIGHWAY PLAN
  - A. The National Economy and Revenue Concerns
  - B. Congressional Transportation Reauthorization
  - C. State Road Fund Shortfalls
- II. REVENUE ESTIMATES AND ASSUMPTIONS
  - A. Federal Revenue Projections
  - B. State Project ("SP") Fund Projections
  - C. Federal and State Fund Interaction
- III. THE 2010 ENACTED BIENNIAL HIGHWAY PLAN
  - A. Maximizing Reasonable Opportunity
  - B. Program Sustainability: An Eye to the Future
- IV. LOCATION MAPS BY HIGHWAY DISTRICT
- V. PROJECT LISTING BY COUNTY
- VI. APPENDICES
  - A. "GARVEE" Status
  - B. 2009 State Bond ("SPB") Program Project Status
  - C. Kentucky's "Mega-Projects"

## LIST OF FIGURES

FIGURE 1: OVERVIEW OF TRANSPORTATION FUNDING IN KENTUCKY

FIGURE 2: 2010 HIGHWAY PLAN FUNDING BY CATEGORY

FIGURE 3: 2010 HIGHWAY PLAN FUNDING LEVELS,

OVERALL STATE AND FEDERAL

FIGURE 4: 2010 HIGHWAY PLAN FUNDING LEVELS.

FEDERAL PROGRAM BREAKDOWN BY YEAR

FIGURE 5: PROJECTED FY 2010-2012 NET ROAD FUND CASH BALANCE

FIGURE 6: ROAD FUND DEBT SERVICE

FIGURE 7: FY 2010-2012 LOUISVILLE BRIDGES PROJECTED OUTLAYS

FIGURE 8: 1990-2009 HISTORIC AND PROJECTED CONSTRUCTION AWARDS

# I. Introduction: Factors Affecting the 2010 Enacted Biennial Highway Plan

In developing Kentucky's 2010 Enacted Biennial Highway Plan, a number of key concerns overshadowed the presentation of the final list of projects that comprise the Plan. Each of these issues helped to substantially shape the final product, and will likely continue to exert considerable influence upon the day-to-day execution of the 2011-2012 Biennial Highway Plan. A brief overview of each concern is provided in the following paragraphs.

#### A. The National Economy and Revenue Concerns

For the past few years, the national economy showed danger signs as construction indices and gasoline prices rose dramatically prior to 2008, then fell in equally dramatic fashion with the national economic downturn that began in late 2007. As gasoline prices skyrocketed, the housing "bubble" burst, unemployment jumped, and disposable household income dwindled, Americans used much less gasoline and bought fewer vehicles. Both the Federal Highway Trust Fund (HTF) and the Kentucky State Road Fund are heavily dependent upon gasoline tax revenues to fund basic highway programs. The State Road Fund is almost equally dependent upon the taxes generated by vehicle sales, and the highway-related revenues have been steadily worsening.

As federal revenues into the HTF have declined, Congress has had to infuse a total of \$15 billion in cash into the HTF over the past year just to keep it solvent. At the state level, the 2009 General Assembly "froze" the variable component of the state gasoline tax in order to keep revenues from "free-falling" by 4 cents per gallon in April 2009. These reactions to forces that threatened to return highway spending to pre-2000 levels were much-appreciated, but have created grave concerns about the future of fossil-fuel-based, "pay-as-you-go" highway tax systems. It is against this backdrop that the 2010 Enacted Biennial Highway Plan was developed.

#### B. Congressional Transportation Reauthorization

Federal transportation funding, and the rules governing the use of those funds, are traditionally set forth in a multi-year "authorization act" against which Congressional appropriations provide annual federal highway funding to the states through the HTF. The last Congressional authorization of transportation programs came in 2005 in the form of the "Safe, Accountable, Flexible, Efficient Transportation Equity Act: A Legacy for Users (SAFETEA-LU)." That act was crafted to expire on October 1, 2009, and it has done so. Unfortunately, Congress has been unable to reach consensus on a new authorization act and, until that happens, funding is being made available to the states through a series of continuing resolutions. These continuing resolutions are very problematic as the authorized dollars have not materialized in the last two years, and the HTF has taken in considerably less revenue than expected. The states have seen a 20% reduction in federal funds and had other federal funds rescinded as SAFETEA-LU has run its course.

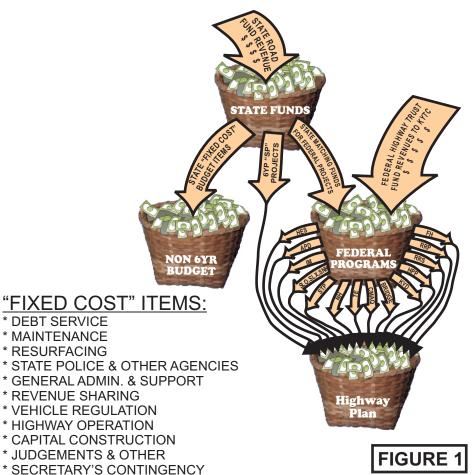
Congress is under extreme pressure to either create a new authorization act or formally extend SAFETEA-LU for several months while a new reauthorization bill can be developed. At this point, no one knows if federal highway funding will continue at recent levels or if it will fall to more "affordable" levels. One thing is certain: The highway needs across the country have not diminished, and any reduction in federal-aid highway funding will be very detrimental to the states' ability to keep the existing highway system in good shape, much less improve the safety and congestion issues experienced daily by roadway users.

#### C. State Road Fund Shortfalls

Kentucky's State Road Fund is statutorily established as the sole receptacle for dedicated revenues generated by state gasoline taxes and vehicle sales. While this has somewhat insulated the Road Fund from most of the State General Fund revenue shortfalls, it has also required that the Road Fund absorb all revenue declines through direct budgetary reductions. Thus far in FY 2009 and FY 2010, the Road Fund has experienced a \$265 million decline in anticipated revenues, necessitating that the Cabinet visit and revisit state cash flow considerations and the operating adjustments that must be made on a regular basis. Decisions about budget priorities, new project funding authorizations, and even active construction project construction have hung in the balance. The Cabinet's cash flow model routinely assesses income and outgo, and monthly adjustments are made on the basis of model projections. It is expected that the nature of today's revenue climate will continue to yield considerable pressure upon the resulting priority decisions for the use of Road Fund revenues at least through FY 2012.

#### D. Environmental Concerns

Recent changes in 401 KAR 10:030 Antidegradation Policy Implementation Methodology require that developing projects address protection of water resources. regulation recognizes the General Assembly's authority for approval of projects in the Highway Plan. Projects are included in the Highway Plan only after a measured decision that the project enhances the quality of life, vitality of the Commonwealth and promotes the public good. provisions of the amended regulation specify that the inclusion of a project in the Highway Plan satisfies the requirements for conducting an antidegradation socioeconomic benefit demonstration. Inclusion of a project is an indication of the General Assembly's conclusion that the reduction in water quality that may occur as a result of the project is acceptable given the socioeconomic benefits to be derived. Citizens who may be concerned regarding the potential for a project to affect water quality should provide information to their legislator for their consideration when evaluating projects for inclusion in the Highway Plan.



# II. Revenue Estimates and Assumptions

One of the greatest challenges confronting the KYTC is "managing public expectations." Highway maintenance costs are far from routine when a major bridge can cost \$200 million to replace, a mile of interstate highway pavement can cost \$5 to \$10 million to repair, and the overall identified highway needs across the Commonwealth total more than \$50 billion. In the face of these overwhelming basic needs, the 2009 Highway Plan was under-funded by over \$3 billion. In this funding environment, the public is often frustrated by our inability to meet all highway needs satisfactorily. Managing expectations is a difficult challenge when the needs are great and satisfaction is less than immediate.

The 2010 Enacted Biennial Highway Plan is predicated upon a number of assumptions about the revenue stream that is expected for future federal and state highway construction programs administered by the KYTC. An illustration of the funding process is shown as **Figure 1**, with the area of emphasis for this particular document being those funding elements that contribute directly to the Highway Plan. The discussion that follows is given as an overview of the scope and magnitude of these assumptions.

As shown in **Figure 2**, both federal and state Highway Plan revenue sources have been considered and projections made, based on the most reliable financial information available. The relative proportions of federal and state highway funds made available to the KYTC for major highway projects are displayed in **Figure 3**. These charts show that state road funds comprise less than one-fifth of the total dollars expected to be made available for major highway improvements in Kentucky in 2011 and 2012.

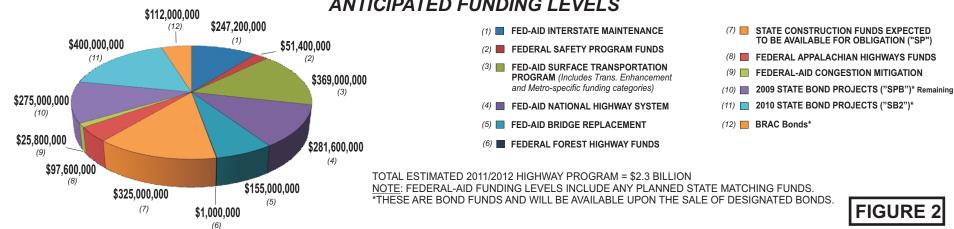
Consistent with past trends and current forecasts, this edition of the Highway Plan is being developed on the basis of the most recent federal transportation authorization act, SAFETEA-LU, and state revenue estimates consistent with projections made by the Consensus Forecast Group (CFG). The CFG is a committee of specially-designated experts whose revenue forecasts are used by the Executive Branch and the General Assembly to craft the biennial state budget.

It is important to note that the ability of the Cabinet to undertake major new state-funded projects is a function of available Road Fund cash and the careful management of Road Fund expenses "on the margin." The Cabinet is committed to managing cash to a "floor" of \$100 million. The cash management process currently yields daily cash balances for internal use, and provides information for monthly meetings where estimated future cash outlays can be updated and project funding decisions can be refreshed. As the KYTC continues to gain experience with this process, our confidence is growing in both the methodology and the resulting cash flow decisions.

#### A. Federal Revenue Projections

The 2011 and 2012 federal revenue forecasts are based on a straight-line projection of the 2009 apportionments from SAFETEA-LU, the most recent transportation reauthorization act. SAFETEA-LU was enacted by the United States Congress in 2005 and provided identified levels of funding dedicated to each state through 2009. These state-specific levels of funding were broken down into individual program funding categories as determined by SAFETEA-LU's application to Federal Highway Trust Fund formulas. For the purposes of this edition of the Highway Plan, fiscal years 2011 and 2012 were assumed to be equivalent to those for FY 2009, the last year of

# 2011-2012 HIGHWAY PROGRAM ANTICIPATED FUNDING LEVELS



#### FEDERAL AND STATE HIGHWAY FUNDING LEVELS AVAILABLE FOR OBLIGATION FROM 2010 THRU 2012

(as estimated by the Kentucky Transportation Cabinet)

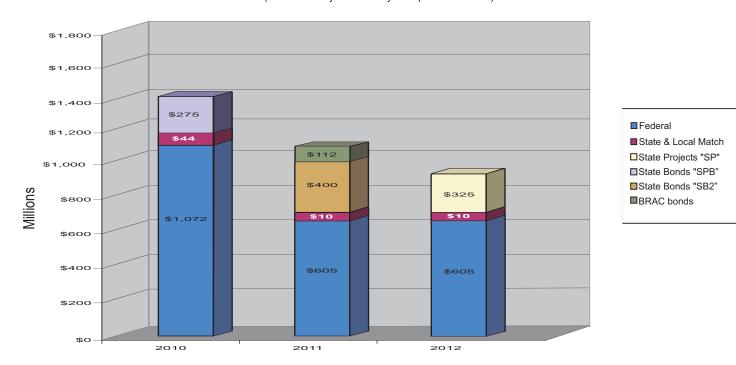


FIGURE 3

SAFETEA-LU. The 2009 Kentucky General Assembly also made available the option to use \$231 million of GARVEE (Grant Anticipated Revenue Vehicle) bond proceeds to support the Louisville Bridges Project (see Section III, Part C of this narrative) and another \$105 million of GARVEEs for the Louisville Bridges was made available by the 2010 General Assembly.

Figure 4 shows the final federal fund target amounts used to fiscally balance the 2010 Enacted Biennial Highway Plan. According to these estimates of category-by-category funding expectations, the total federal-aid dollars flowing to the Highway Plan in FY 2011 and FY 2012 is anticipated to be about \$1.2 billion. Combined with the remaining federal FY 2010 funds, the federal projects in this document total about \$2.3 billion. It is possible that the final federal appropriations may be altered significantly over the next two years if Congress fails to enact adjustments to the Federal Highway Trust Fund. Beginning in FY 2009, the projected Highway Account balance is below the amount needed to keep the program running at current levels and could result in a cut of 40% to FY 2010 funding levels alone. Such a reduction would return Kentucky's federal-aid highway program to pre-1998 levels. Each year that Congress allows the situation to continue, the problem will deepen. It should be understood that all of the federal

Funding				2010-2012 TOTAL
Category	FY-2010	FY-2011	FY-2012	FUNDING
Appalachian Development (APD)*	220.0 •	48.8	48.8	317.6
Bridge Replacement On-System (BRO)**	103.0 •	56.0	56.0	215.0
Bridge Replacement On/Off (BRX)**	19.0 •	9.9	9.9	38.8
Bridge Replacement Off (BRZ)**	19.0 •	11.6	11.6	42.2
Congestion Mitigation (CMAQ)**	26.2	12.9	12.9	52.0
Forest Highways (FH)	0.5	0.5	0.5	1.5
Interstate Maintenance (IM)**	130.0 •	123.6	123.6	377.2
National Highways (NH)**	157.0 <b>•</b>	140.8	140.8	438.6
Rail Protect. Devices (RRP)	1.2	1.8	1.8	4.8
Rail Separation (RRS)	2.0 •	1.8	1.8	5.6
Hazard Elimination (HES)	24.3	22.1	22.1	68.5
STP-Henderson (SHN)	2.5	0.5	0.5	3.5
STP-Louisville (SLO)	24.2	13.7	13.7	51.6
STP-Lexington (SLX)	14.1	4.6	4.6	23.3
STP-Northern Kentucky (SNK)	7.8	5.2	5.2	18.2
Surface Transportation (STP)***	175.0 <b>•</b>	147.2	147.2	469.4
Transportation Enhancement (TE)	12.8	13.3	13.3	39.4
High Priority Projects (HPP)****	134.9	0.0	0.0	134.9
Kentucky Appropriations Earmarks (KYD)****	42.8	0.0	0.0	42.8
Subtotal Federal Program	\$1,116.3	\$614.3	\$614.3	\$2,344.9

<sup>\*</sup>Includes 20% state match

FIGURE 4

programs outlined in this edition of the Highway Plan are predicated upon the assumption that Congress will address the Federal Highway Trust Fund problem, as the failure to do so will lead to potentially catastrophic results to the nation's highway system.

Kentucky's federal highway program will be largely matched with "toll credits." These credits are attributed to Kentucky by federal highway law in accordance with calculations that consider past levels of state fund investment, such as state-sponsored toll roads, in the federal highway system. Toll credits do not generate cash and cannot be accounted as such. They do, however, permit the KYTC the

<sup>\*\*</sup>Reflects 2% takedown for SPR; toll credits for match

<sup>\*\*\*</sup>Reflects 2% takedown for SPR; 10% set aside for TE Program & inclusion of full Equity Bonus funds

<sup>\*\*\*\*</sup>No projected estimated amounts for future Congressional HPP and KYD earmark funding

<sup>•</sup> Includes use of pre-financing (advance construction) techniques

flexibility to use 100% federal funding on federal-aid projects. By doing so, the KYTC can allocate more of its own funding for state "SP" projects under complete state control and supervision, as defined below in "Section III, Part B."

#### B. State Project ("SP") Fund Projections

A forecast of \$325 million in state Road Fund cash is expected to be available to support new "SP" project obligations over the life of the 2010 Enacted Biennial Highway Plan. This amount is based on a number of assumptions about project cost payouts, revenues accruing to the Road Fund, non-Six-Year Plan costs, state matching fund payouts, unexpected cost increases, and project change orders. It would be too exhaustive to attempt to describe each of these issues in detail and, for the purposes of this document, it is important to underline that the "SP" obligation targets derived through this model are only targets. The actual decisions about when to obligate "SP" dollars and how much "SP" work can be afforded at any point in time will be made by the Secretary of Transportation and based on monthly cash management evaluations he receives from the KYTC's "Authorization Review Team (ART)."

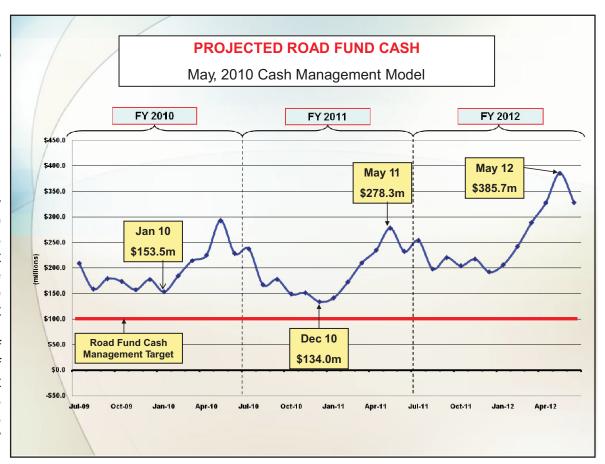


FIGURE 5

The ART consists of the Cabinet's Chief of Staff, the State Highway Engineer and his deputies, and the KYTC Budget Director. These individuals meet on a monthly basis to carefully evaluate actual expenditures for the prior month and planned expenditures for upcoming months relative to the future fiscal capacity calculated from ongoing project and program cost projections. Every planned "SP" project funding decision undergoes a rigorous two-part assessment in which the following questions are asked: (1) is the project ready to move forward from the project development standpoint, and (2) can we afford to move the project forward considering the cash flow implications of doing so? Only a satisfactory response to both questions permits a project to move forward in the funding process.

During the past two years, the ART has permitted the authorization of \$1.24 billion in construction awards, as well as millions of dollars more in preconstruction, maintenance, and other highway program activities. **Figure 5** shows that the current monthly Road Fund cash balance is running at about \$180 million, but as already authorized project costs are paid in the months ahead, we expect to see a considerable dip in the cash availability. The ART is taking the necessary steps to reassess all planned program outlays and will determine the optimum manner to assure that appropriate levels of cash are maintained. Necessary actions may require the deobligation of active projects, expedited closing of old, completed projects, or stretching out the payments for some of the larger projects being constructed. Our goal is to keep the cash balance at or near the \$100 million baseline.

In summary, all of the KYTC's best projections of revenues and program costs indicate that "SP" obligations will be minimal through 2011, with improvement beginning in 2012. The anticipated amounts for use on "SP" projects are as follows:

2011 \$0 Million 2012 \$325 Million Total for Biennium \$325 Million

In addition to the "SP" funds contained in this Highway Plan, the 2009 General Assembly authorized \$400 million of state bond projects to be financed in FY 2009 and FY 2010. The projects to be funded are identified by the acronym "SPB" and were over-programmed by the General Assembly by approximately 25% to allow for projects whose schedules may slip. Recognizing that federal programs are unstable due to the national economy, the 2010 Enacted Biennial Highway Plan is including an additional \$400 million of highway bonds to ensure that needed highway improvements can be pursued while the future of the federal highway program is resolved. The impact of this additional \$400 million in state bonds on the KYTC's debt service budget is shown on Figure 6.

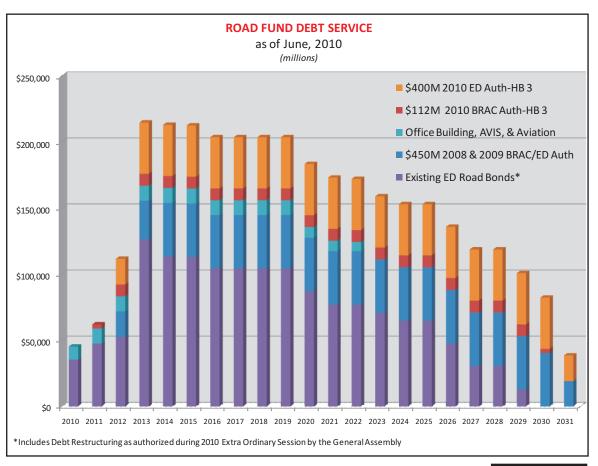


FIGURE 6

#### C. Federal and State Fund Interaction

Federal and state highway project funding for FY 2011 and FY 2012 totals \$2.3 billion. If we add the carry-over state and federal funding from FY 2010, the total revenue expectation that supports projects in this edition of the Highway Plan is \$4.1 billion. It is important to note that Kentucky has utilized federal pre-financing provisions heavily and continues to roll a consistent level of these carry-forward obligations from year-to-year. At the end of FY 2009, Kentucky had pre-financed some \$200 million in federally-funded projects, supporting the associated project billings from State Road Fund cash until the federal share of these costs can be billed to the federal government the following year. By using this funding mechanism, Kentucky has maximized its ability to return federal dollars to the state more quickly, while at the same time accelerating many federal highway projects. Federal pre-financing requires that the Road Fund keep approximately \$50 million on hand to cover the advance state fund outlays in support of the federal program acceleration. The Cabinet must continually monitor the "net cash balance" which results from month-to-month consideration of this federal program flexibility.

It is also important to note that the KYTC will explore all opportunities to use innovative financing options permitted under federal transportation law. In particular, we will seek to continue the use of GARVEEs (Grant Anticipated Revenue Vehicles) to accelerate federal funding of major projects where those projects buy essential improvements that we would otherwise have to save for to be able to afford. GARVEEs use the principle of guaranteed future federal-aid highway revenues as a mechanism to support the sale of revenue bonds for specific projects. The status of \$440 million of GARVEE projects authorized by the 2005 General Assembly is outlined in Appendix A of this document. As we look forward, it is the KYTC's goal to continue to exercise this program when prudent, such as our recent decision to use \$100 million in GARVEEs to support the Louisville Bridges Project. The funding horizon indicates that we may desire to use \$131 million of GARVEEs in 2010 to finance another portion of the Louisville Bridges Project. The 2009 General Assembly authorized the use of \$231 million of GARVEE bonds for the Louisville Bridges and the 2010 General Assembly authorized an additional \$105 million of GARVEEs for the Louisville Bridges project. In FY 2011 and 2012, GARVEE bonds will be needed to help finance the \$330 million necessary to fund the US 68/KY 80 bridges over Kentucky Lake and Lake Barkley. The projections for the debt service required for these projects in FY 2011 through FY 2012 are listed as appropriate in this document under Jefferson, Trigg, and Marshall Counties.

Appendix B of this document contains a report on the status of Road Fund bonds authorized by the 2009 General Assembly. This \$400 million in road bonds was sold for the expressed purpose of funding state priority projects, many of which had been presented in previous Highway Plans. These funds have not yet been fully obligated to projects.

Appendix C of the 2010 Recommended Highway Plan contains a status report for "Mega-Projects" that the KYTC is involved with at this time. These "Mega-Projects" are (1) the Louisville Bridges, (2) the I-75/71 Brent Spence Bridge in Northern Kentucky, (3) the proposed routing of I-66 through Kentucky, and (4) the proposed I-69 improvements through western Kentucky. A discussion of the funding and project development parameters for each "Mega-Project" is provided in Appendix C.

The Louisville Bridges Project has been under development for many years and has progressed to the point that substantial capital outlays will be required if this project is to continue forward to completion. The 2009 General Assembly provided for the creation of a bistate authority whose purpose is to develop a reasonable funding concept for the Louisville Bridges. Much work is to be done to take

advantage of this opportunity as the bi-state authority looks for innovative ways to generate the \$4.1 billion necessary to fund the project. As mentioned previously in this section, the KYTC anticipates using \$231 million in GARVEE Bond proceeds to help support these costs during the FY 2010 and 2011. There is also an additional \$105 million of traditional federal Interstate Maintenance (IM) and National Highways (NH) funding which may be made available after the year 2010 to augment the use of GARVEE Bonds. We have also included in this Biennial Highway Plan \$132.5 million of "Innovative Financing" for this project that is expected to be provided through funding concepts developed by the aforementioned bi-state authority. For the Louisville Bridges Project, 2010 through 2012 funding amounts from all sources total almost \$468.5 million, and are tabulated in **Figure 7**.

As the 2010 Enacted Biennial Highway Plan was developed, it was recognized that the state-funded "SP" projects in the Plan do not match expected state fund revenues for FY 2011-2012. The "SP" projects in this edition of the Plan carry forward all previously enacted projects as the "SP priorities of record" to manage future revenues against. During the 2009 Legislative Session, the General Assembly prioritized over \$400 million of "SP" projects to be paid for with new state bond proceeds. These projects are listed with the fund source "SPB." Even with the addition of two new years worth of state and federal funding, the revenue gap is still a huge problem and must be recognized as state and federal cost accountability issues are considered. To this end, the 2010 Enacted Biennial Highway Plan was developed with the decision to recommend an additional \$400 million of state bond sales. Projects prioritized under this heading are noted by the acronym "SB2." The 2010 General Assembly also identified priorities for available remaining state funds in the biennium by using the acronym "SPP," which stands for "State Priority Project." Approximately \$370 million of "SPP" projects have been thus prioritized.

Of particular concern on the federal program side, is the application of "fiscal constraint" to the federal-aid highway element of the Highway Plan. The federal portion of the Plan is required by federal law to be fiscally balanced. Immediately upon completion of the state legislative process, the KYTC will seek to incorporate the subset of federal projects from the 2010 Highway Plan into a new Statewide Transportation Improvement Program (STIP) and present those to the Federal Highway Administration (FHWA) for approval. Fiscal constraint is an increasingly important consideration for federal agencies, and the STIP is the document through which fiscal constraint is measured. Any state legislative efforts that result in the over-programming of the federal element of the Highway Plan cannot be accommodated by

Louisville Bridges Projected Outlays (\$ Millions)						
TRADITIONAL FUNDS	2010	2011	2012	TOTAL		
Interstate Maintenance (IM)	0.0	24.0	22.5	46.5		
National Highways (NH)	0.0	29.4	27.5	56.9		
Surface Transportation (STP)	0.0	1.6	0.0	1.6		
GARVEE BONDS	99.8	131.2	0.0	231.0		
TOTAL	99.8	186.2	50.0	336.0		
INNOVATIVE FINANCING	2010	2011	2012	TOTAL		
Innovative Finance (IF)	0.0	0.0	132.5	132.5		
COMBINED FUNDING	2010	2011	2012	TOTAL		
GRAND TOTAL ALL SOURCES	99.8	186.2	182.5	468.5		

FIGURE 7

the federal rules governing the STIP process. Failure to gain FHWA approval would result in the suspension of the annual federal-aid program and its \$605 million (approximate) annual budget to Kentucky.

# III. The 2010 Enacted Biennial Highway Plan

As mentioned throughout this narrative, the development of the 2010 Enacted Biennial Highway Plan requires the recognition of many factors which threaten both the fiscal balance of the document and the delicate balance that must be struck to maintain the condition of Kentucky's highways. In these financially difficult times, it is hard to define "reason"; whether looking to fund mega-projects or simply trying to determine a reasonable expectation for funding traditional types of projects. To achieve a highway program that has the potential to continue moving Kentucky forward, we have sought to consider the following concepts.

#### A. Maximizing Reasonable Opportunity

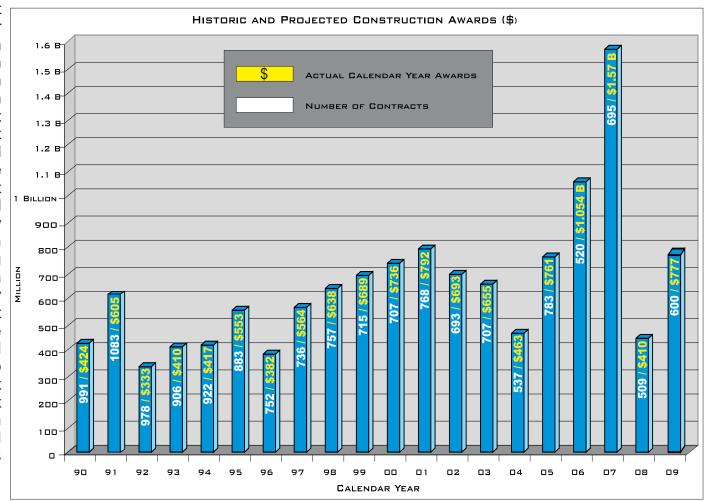
The 2010 Enacted Biennial Highway Plan represents a blend of managing expectations by perhaps underestimating the potential for a strong federal reauthorization while, at the same time, recommending a \$400 million state road bond issue to help keep the highway program moving in Kentucky if federal reauthorization doesn't come soon. We simply do not know if Congress will pass a highway reauthorization bill that lives up to, or even exceeds, the funding provisions of SAFETEA-LU. Having seen \$151 million of SAFETEA-LU funding promises rescinded by Congress in 2009 then returned in 2010, the only certainty is that nothing is "absolute" about the federal highway program at this moment. Accordingly, Kentucky has estimated that the federal program will move slowly along at least for another year or two as Congress sorts out a number of issues arising from the current national economic woes.

As we seek to maximize reasonable opportunities for the 2010 Enacted Biennial Highway Plan, we believe it is necessary to infuse \$400 million in additional state bond revenues into the funding mix to ensure that construction program funding levels can be maintained through the upcoming biennium. We are also optimistic about possibilities for the Louisville Bridges bi-state authority, and the potential for Kentucky and Indiana to work together to find a funding solution for this project. The 2010 Enacted Biennial Highway Plan is about maintaining highway program delivery during extraordinarily difficult times, while enabling maximum opportunity for success with less traditional, more innovative revenue options.

#### B. Program Sustainability: An Eye to the Future

Over the past five years, the KYTC has experienced "new highs" and "new lows" for construction program delivery. As **Figure 8** shows, the dollar volume of highway construction project awards increased dramatically in 2006 to \$1.0 billion, topped \$1.5 billion in 2007, and then plummeted to \$410 million in 2008. Even though we rebounded to near \$800 million in 2009, damage was done to an entire industry that geared up to absorb \$2.6 billion of work in two years, only to see the bottom fall out the very next year.

Although it is incredibly difficult to achieve, it is imperative for adequate industry competition and for competitive construction prices that KYTC work to establish a sustainable level of construction awards into the future. It is true that materials prices fluctuate and that buying power has decreased dramatically over time, but the industry needs to know that "feast or famine" is not our preferred course. The people of Kentucky deserve a highway construction industry that is capable of surviving economic downturns, and a consistent, coherent highway program is the best assurance that our highway infrastructure will be adequately maintained and improved into the next decade. Our goal is to target annual lettings to provide not only for the current year, but succeeding years as well. Through this strategy, we can sustain jobs and help keep this sector of Kentucky's economy healthy.



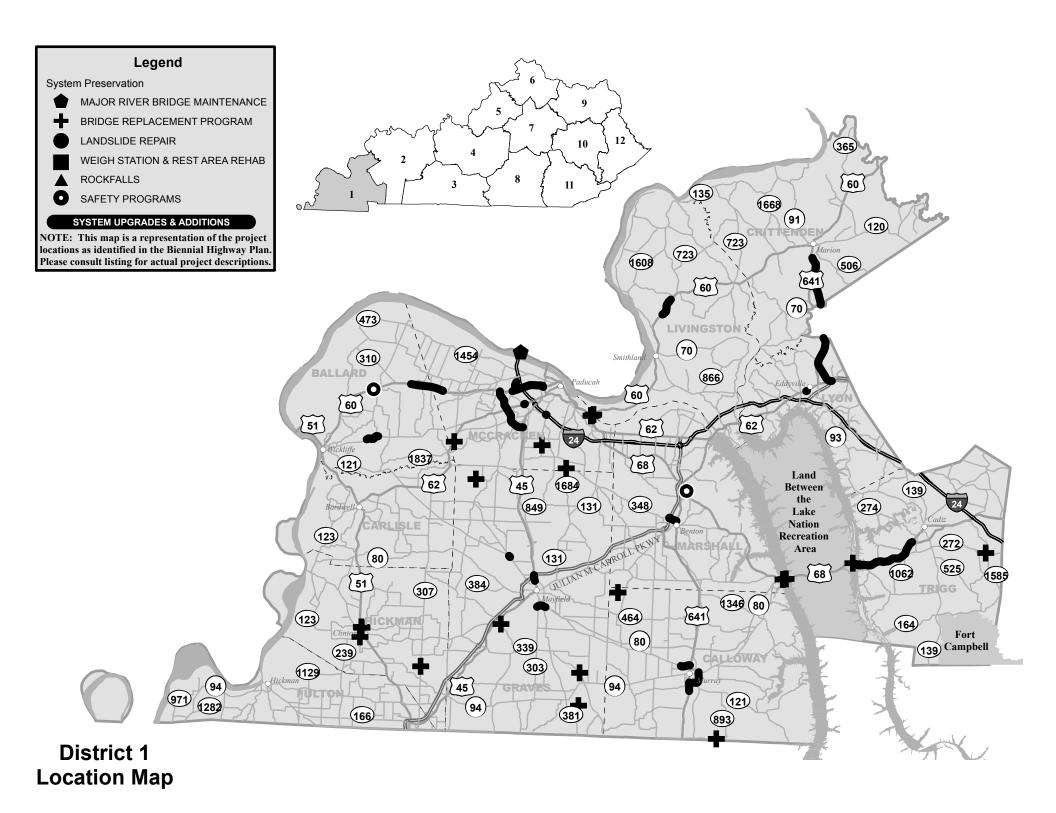
# FIGURE 8

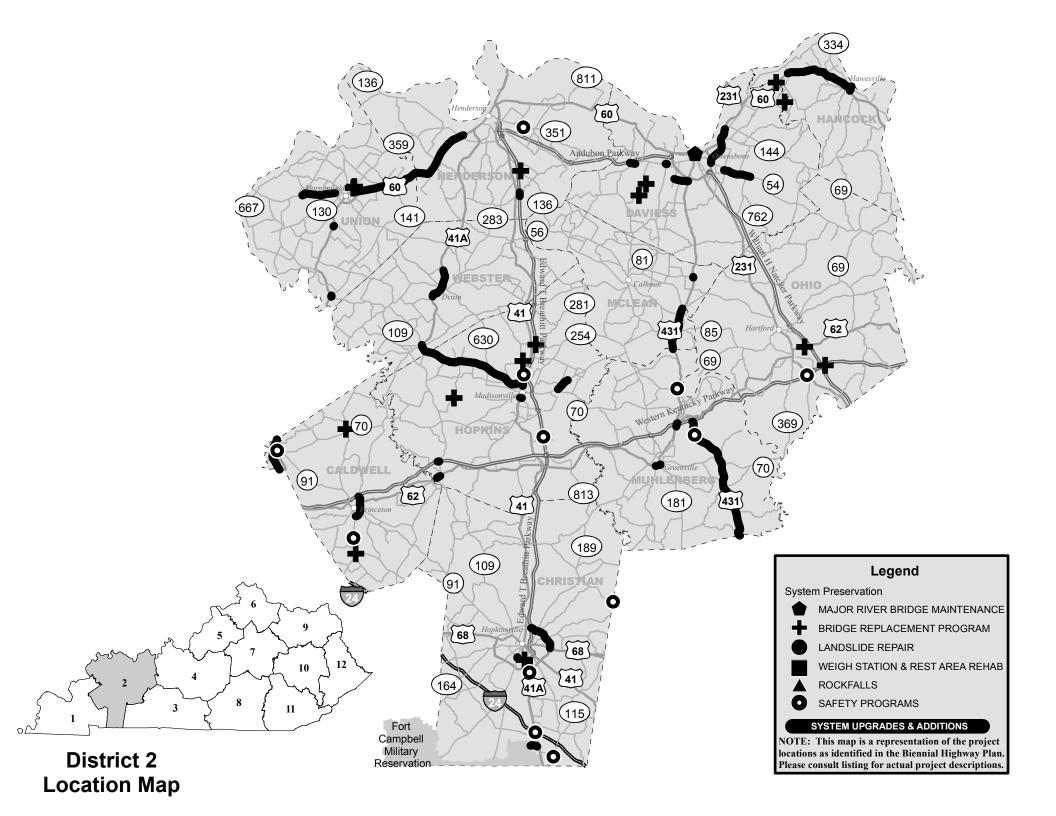
#### **APPENDICES**

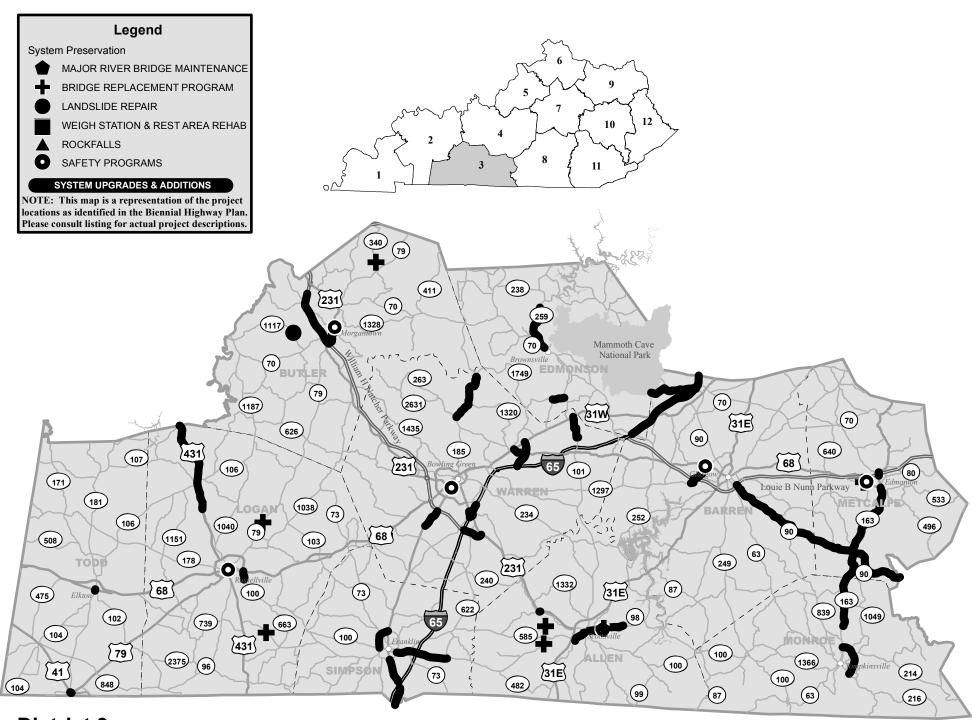
Appendix A: "GARVEE" Status

Appendix B: 2009 State Bond("SPB") Program Project Status

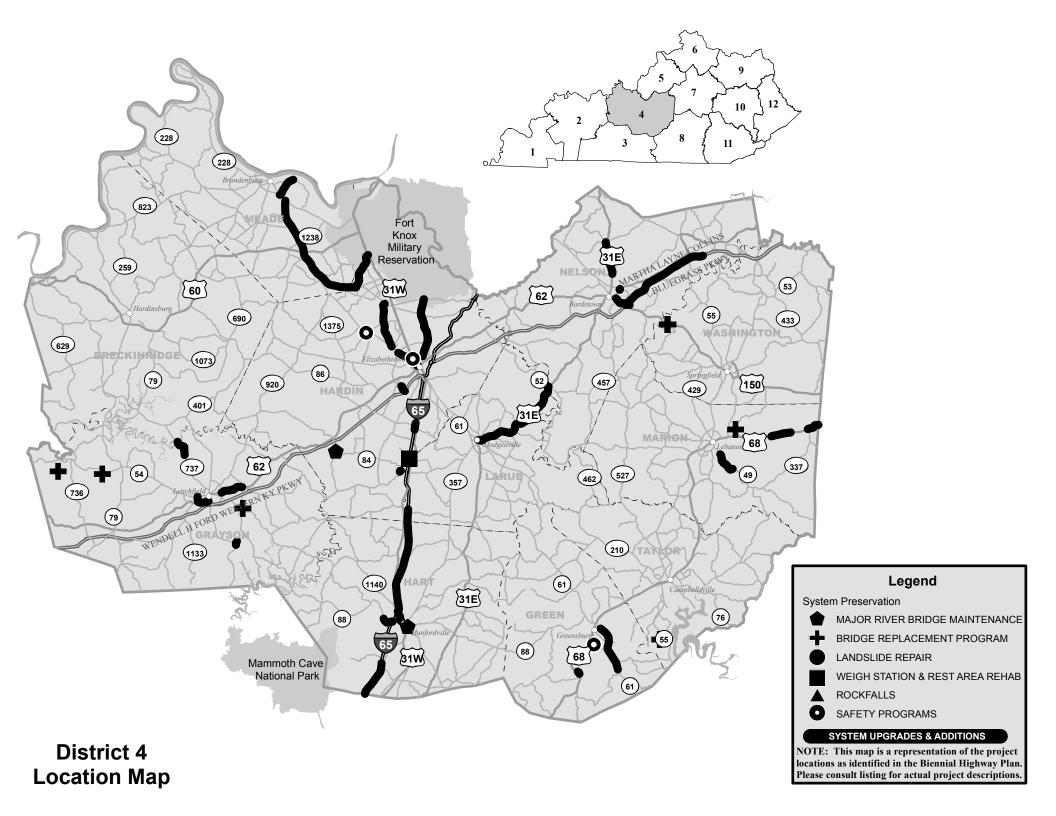
Appendix C: Kentucky's "Mega-Projects"

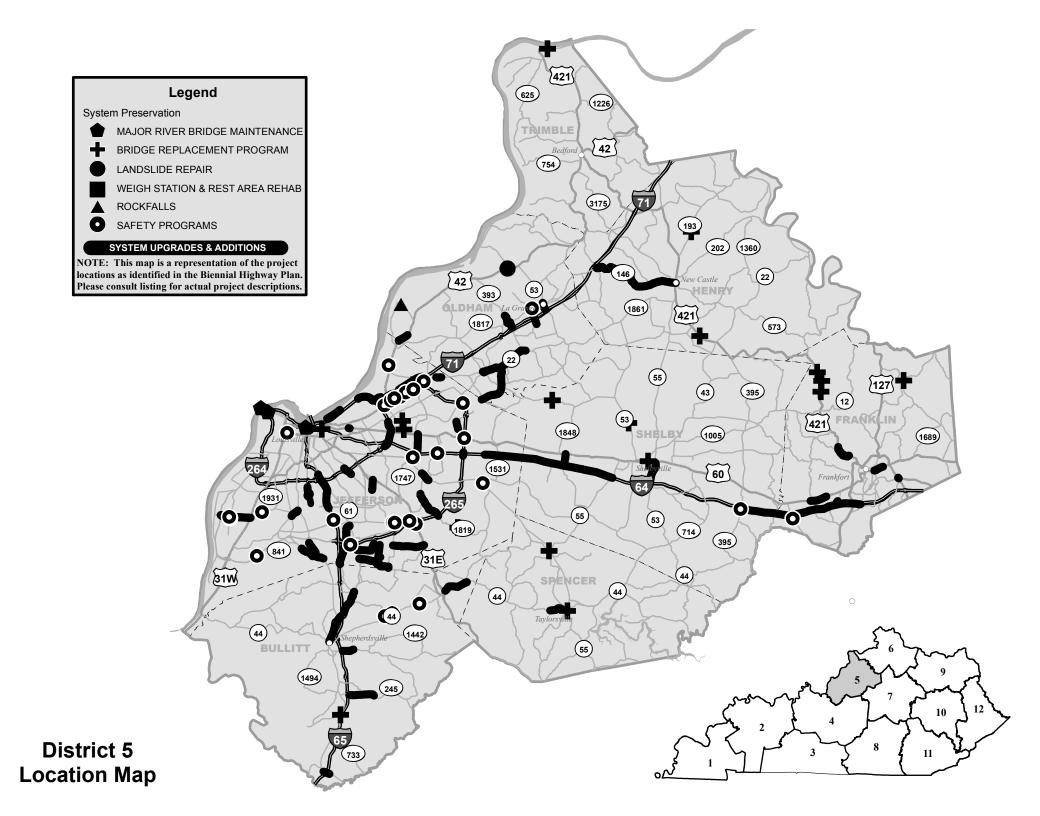


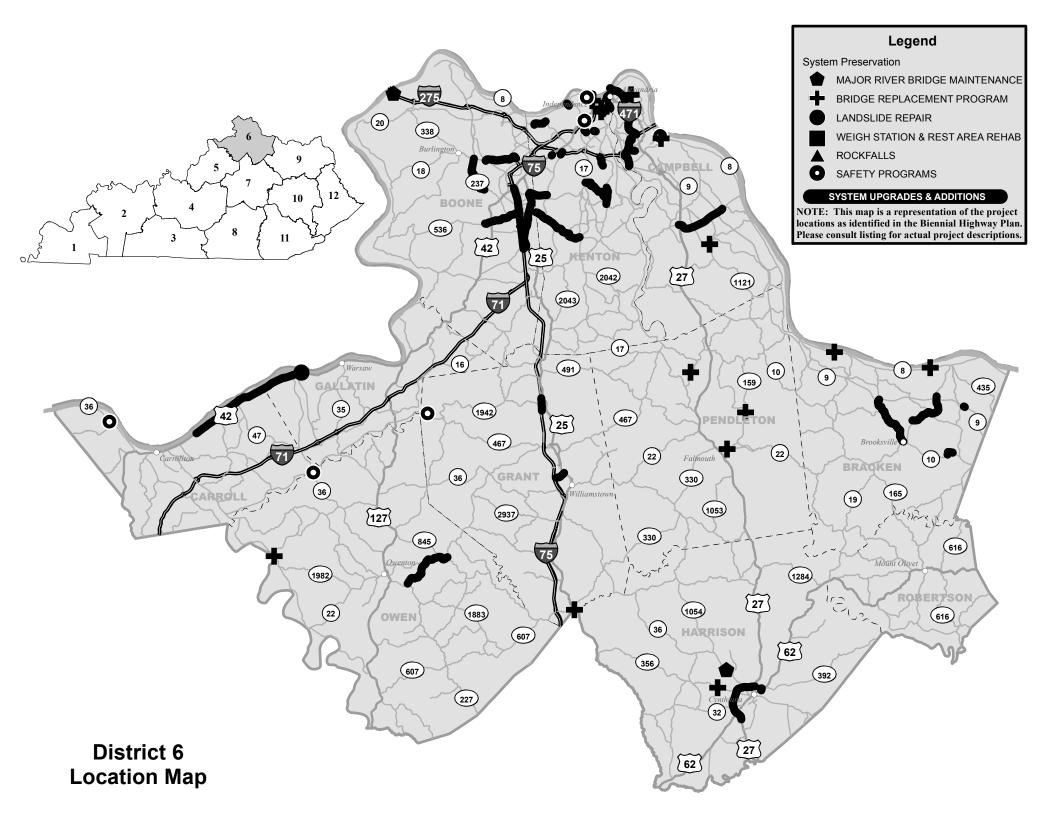


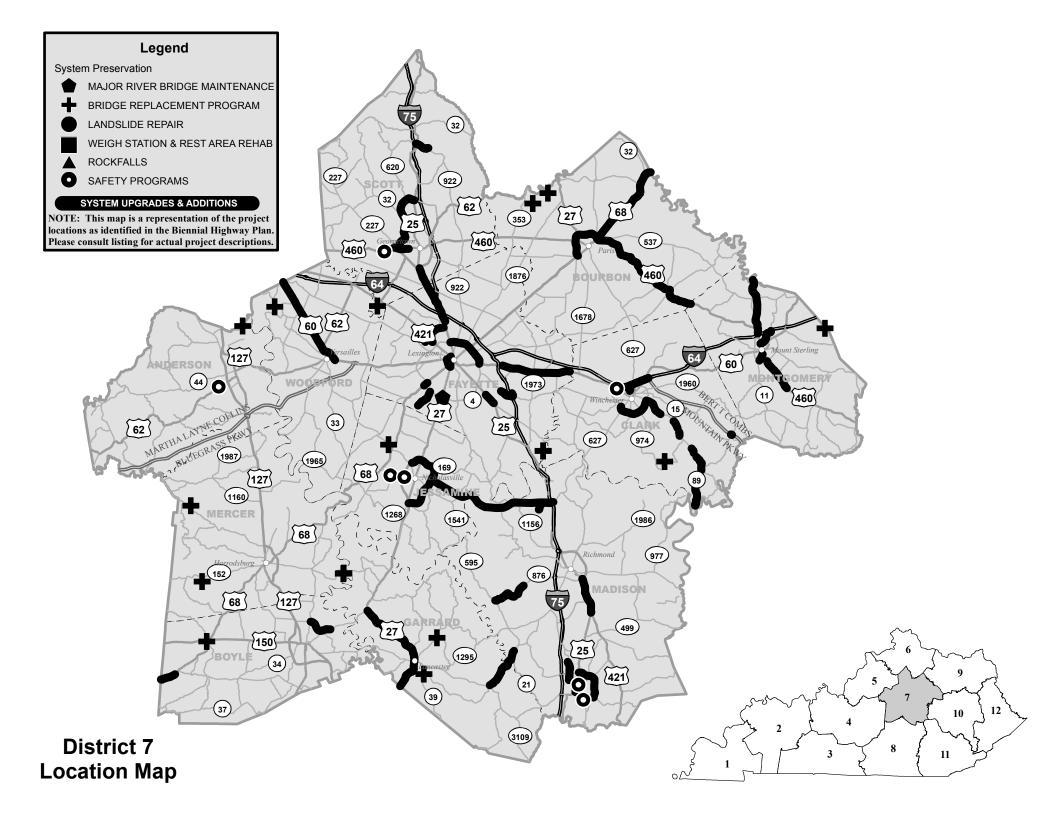


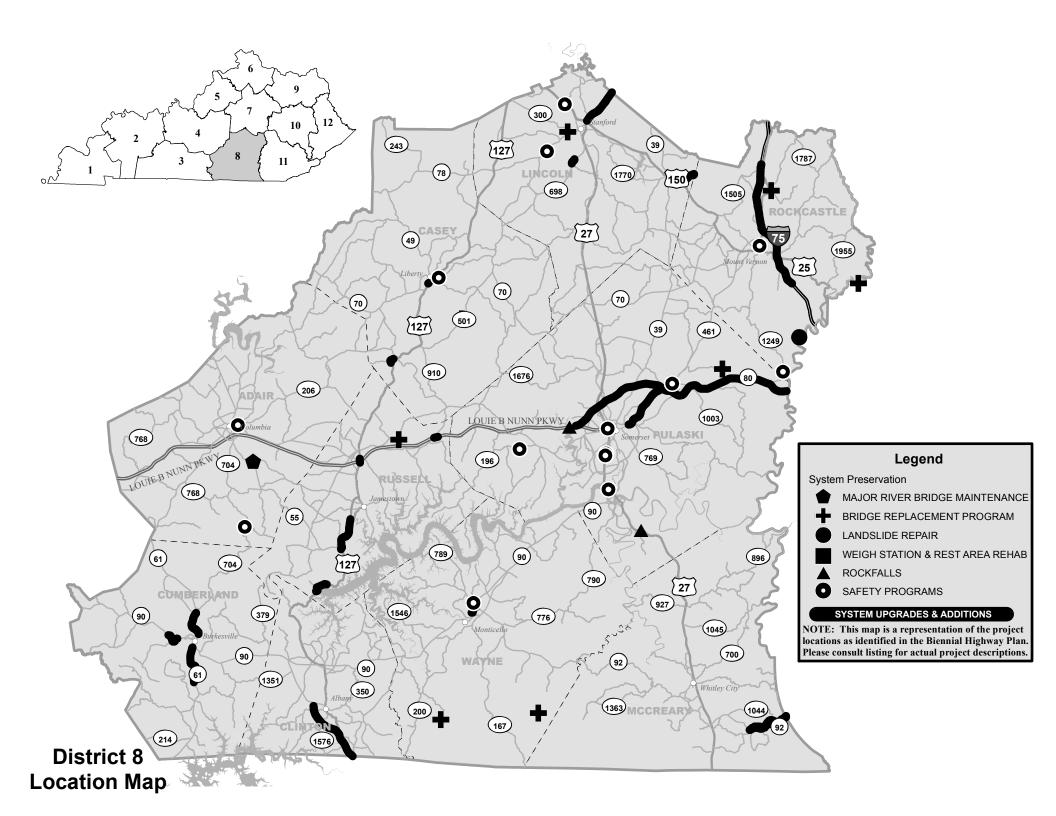
District 3 Location Map

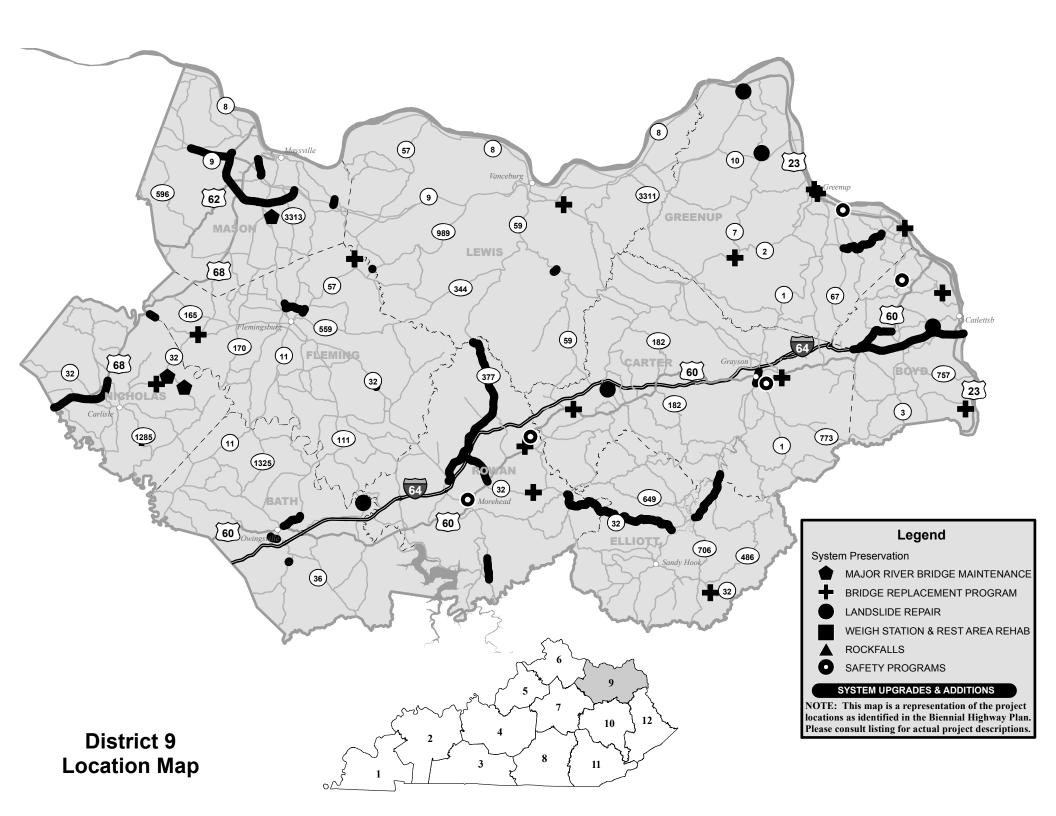


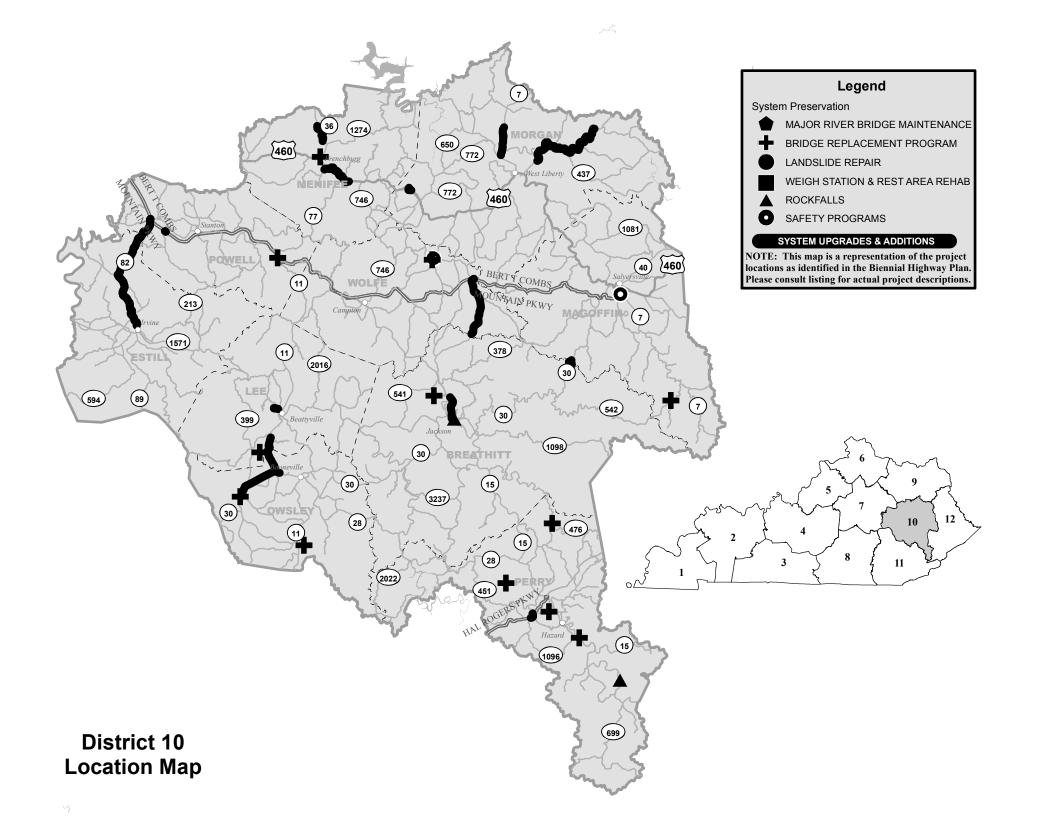


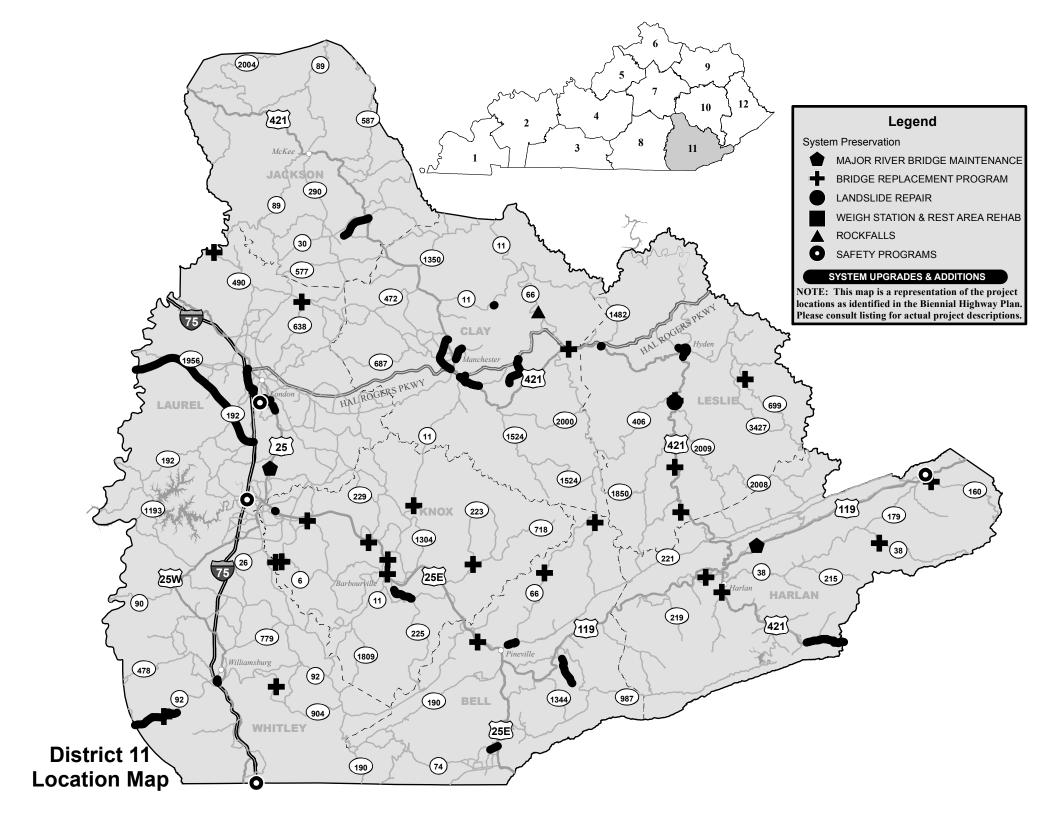


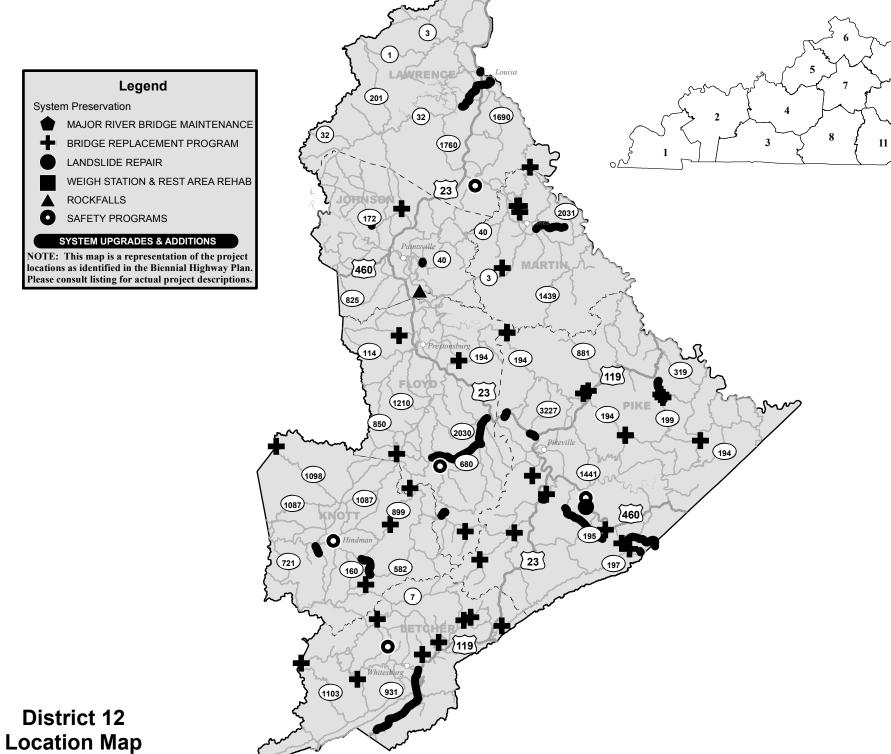




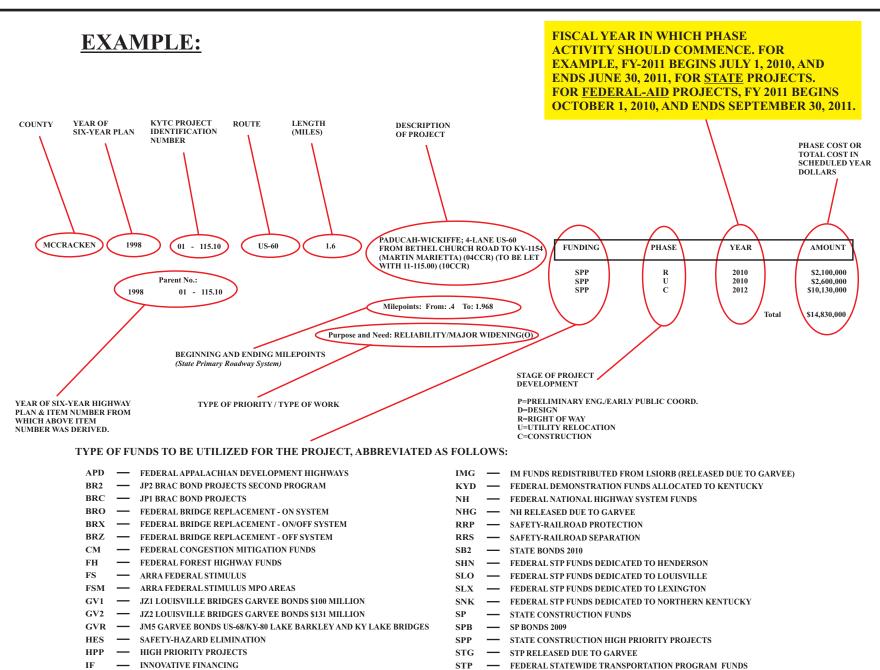








# KEY TO INTERPRETING THE INFORMATION PRESENTED FOR HIGHWAY PLAN PROJECTS



FEDERAL TRANSPORTATION ENHANCEMENT PROGRAM FUNDS

FEDERAL INTERSTATE MAINTENANCE FUNDS

COUNTY	ITEM NO. & PARENT NO	. ROUTE	LENGT	H DESCRIPTION	FUND-SCHEDU	LING INFORMATION	
ADAIR	2000 08 _ 118.00 Parent No.:	KY-704	.600	RECONSTRUCT KY-704 10 MILES SOUTH OF COLUMBIA TO ELIMINATE TWO DANGEROUS CURVES AND INSTALL GUARDRAIL.(10CCR) Milepoints: From: 2.504 To: 3.25	FUNDING PHASE SPP C	YEAR AMO 2011 \$2,92	OUNT 20,000
	2000 08 . 118.00			Purpose and Need: SAFETY / SAFETY(P)	Tota	\$2,92	20,000
ADAIR	2006 08 _ 146.00	-		SCOPING STUDY FOR EASTERN COLUMBIA BYPASS.  Milepoints: From: To:	FUNDING PHASE	YEAR AMO	
	Parent No.: 2006 08 _ 146.00			Purpose and Need: RELIABILITY / SCOPING STUDY(O)	SP P Tota		10,000 10,000
ADAIR	2008 08 _ 8505.00	KY-206		IMPROVE SIGHT DISTANCE ON KY-206 NEAR KY 3491. (08CCN) (10CCR)	FUNDING PHASE	YEAR AMO	UNT
	Parent No.: 2008 08 _ 8505.00			Milepoints: From:.75 To:.85 Purpose and Need: SAFETY / SAFETY-HAZARD ELIM(P)	STP R STP U	2011 \$33	50,000 30,000
					STP C		00,000 80,000
ADAIR	2008 08 _ 8506.00	KY-55		WIDEN BRIDGE ON KY-55 CROSSING GLENNS FORK CREEK. (08CCN): (001B00014N) FUNCTIONALLY OBSOLETE (10CCR)	FUNDING PHASE	YEAR AMO	OUNT
	Parent No.: 2008 08 _ 8506.00			Milepoints: From:6.315 To: 6.355 Purpose and Need: RELIABILITY / BRIDGE REHAB(P)	SP R SP U	2010 \$20	80,000
					SP C Total		25,000 05,000
ALLEN		REPLACE BRIDGE ON KY-98 (MP 1.835) OVER EAST FORK OF BAYS FORK C; 1.5 MI	FUNDING PHASE	YEAR AMO	UNT		
	Parent No.: 2010 03 _ 1071.00			EAST OF JCT US 31E; (FUNCTIONALLY OBSOLETE, SR=49.9) 002B00023N (10CCR)  Milepoints: From:1.785 To: 1.885	BRO D BRO R		00,000 75,000
				Purpose and Need: RELIABILITY / BRIDGE REPLACEMENT(P)	BRO U BRO C		75,000 50,000
					Tota	\$90	00,000
ALLEN	2010 03 1074.00 Parent No.:	CR-1372	.100	REPLACE BRIDGE ON CR-1372 (MP 1.388) OVER LANCASTER BRANCH; 1.4 MI SW OF JCT US 231; (STRUCTURALLY DEFICIENT, SR=32.9) 002C00025N	FUNDING PHASE BRZ D	YEAR AMO 2012 \$14	OUNT 40,000
	2010 03 . 1074.00			Milepoints: From:1.338 To: 1.438 Purpose and Need: RELIABILITY / BRIDGE REPLACEMENT(P)	Tota		40,000
ALLEN	2002 03 _ 8100.00	KY-100		REPLACE BRIDGE AND APPROACHES OVER TRAMMEL CREEK ON KY-100 (B14). (02CCN) (08CCR): (002B00014N) (10CCR)	FUNDING PHASE	YEAR AMO	
	Parent No.: 2002 03 _ 8100.00			Milepoints: From:9.178 To: 9.248 Purpose and Need: RELIABILITY / BRIDGE REPLACEMENT(P)	STP C Tota		70,000 70,000
ALLEN	2006 03 _ 8300.00	KY-1332	.100	REALIGN AND IMPROVE INTERSECTION OF KY-1332 WITH OLD US-231 (KY3241) IN ALLEN COUNTY OPPOSITE OF DRY RIDGE ROAD. (06CCN) (08CCR)	FUNDING PHASE	YEAR AMO	OUNT
	Parent No.: 2006 03 _ 8300.00			ALLEN COUNTY OPPOSITE OF DRY RIDGE ROAD. (06CCR) (08CCR) Milepoints: From: 5.806 To: 5.906 Purpose and Need: RELIABILITY / RECONSTRUCTION(O)	SPB C		70,000 70,000
ALLEN	2006 03 _ 8305.00	KY-100	1.340	SPOT IMPROVEMENTS ON KY-100. (06CCN) (10CCR)	FUNDING PHASE	YEAR AMO	DUNT
	Parent No.: 2006 03 . 8305.00			Milepoints: From:13.1 To: 14.441 Purpose and Need: RELIABILITY / RECONSTRUCTION(O)	SP C	2010 \$2,90	00,000
1					Tota	\$2,90	00,000

#### KENTUCKY TRANSPORTATION CABINET SIX YEAR HIGHWAY PLAN

THRU FY-2010

DESCRIPTION

COUNTY

ITEM NO. & PARENT NO. ROUTE LENGTH KY-98 4.000 CONDUCT A SCOPING STUDY ON THE EASTERN SCOTTSVILLE BYPASS. (08CCN) FUNDING PHASE YEAR AMOUNT ALLEN 2008 03 8400.00 Parent No.: SP 2010 \$300,000 Milepoints: From:0 To: 4 2008 - 8400.00 03 Purpose and Need: RELIABILITY / SCOPING STUDY(O) Total \$300,000 ALLEN KY-98 .300 RECONSTRUCT CURVE, (08CCN) FUNDING PHASE YEAR AMOUNT 2008 03 8500.00 Milepoints: From:1.6 Parent No.: SPB 2010 \$420,000 Purpose and Need: SAFETY / SAFETY-HAZARD ELIM(P) . 8500.00 SPB U 2010 \$410,000 SPB 2010 \$790,000 Total \$1,620,000 CS-1105 REALIGN WOOD STREET TO INTERSECT WITH KY 100 AND IMPROVE WOOD FUNDING ALLEN 2008 0.3 8507.00 PHASE YEAR AMOUNT STREET UP TO 10 MILE FROM THE INTERSECTION TO PROVIDE BETTER ACCESS Parent No.: SPB 2010 \$60,000 FOR TRUCKS TO BUSINESS PROPERTIES WITHIN THE COUNTY. (08CCN) 2008 03 . 8507.00 Milepoints: From:.151 To: .251 SPB U 2010 \$60,000 Purpose and Need: RELIABILITY / RELOCATION(O) SPB C 2010 \$275,000 Total \$395,000 CR-1020 .100 REPLACE BRIDGE ON CR-1020 (MP 1.546) OVER LITTLE BENSON(GREASY) CR; FUNDING PHASE YEAR AMOUNT ANDERSON 2010 07 . 1123.00 @FRANKLIN CO.LN.; (STRUCTURALLY DEFICIENT, SR=16.7) 003C00001N Parent No.: RRZ. D 2012 \$130,000 2010 07 . 1123.00 Milepoints: From:1.496 To: 1.596 Total \$130,000 Purpose and Need: RELIABILITY / BRIDGE REPLACEMENT(P) .900 US-62 WIDENING AND IMPROVEMENTS ON US-62 FROM 0.103 MILE WEST OF THE NEW ANDERSON FUNDING PHASE YEAR AMOUNT 2002 07 8100.00 SCHOOL ENTRANCE/WESTWOOD ESTATES TO 0.095 MILE EAST OF US-127B Parent No.: (LAWRENCEBURG BYPASS). (02CCN)(04CCN)(08CCR) SPB R 2010 \$3,800,000 2002 07 . 8100.00 Milepoints: From:17.251 To: 18.167 SPB U 2010 \$1,700,000 Purpose and Need: SAFETY / SAFETY(P)  $\mathbf{c}$ SPB 2010 \$2,550,000 Total \$8,050,000 BALLARD **US-60** PADUCAH-WICKLIFFE RD: 4-LANE US-60 FROM 1 MILE EAST OF DENIS JONES FUNDING PHASE YEAR AMOUNT 1998 \_ 115.00 ROAD TO BETHEL CHURCH ROAD (INCLUDES KEVIL BYPASS)(TO BE LET WITH MCCRACKEN Parent No.: SP 2010 \$9,980,000 115.10) (06CCR). 1998 01 \_ 115.00 Milepoints: From: SP U 2010 \$5,720,000 Milepoints: From:0 To: .4 Total \$15,700,000 Purpose and Need: RELIABILITY / MAJOR WIDENING(O) KY-286 STRAIGHTEN TWO CURVES ON KY 286 FIVE MILES EAST OF WICKLIFFE FUNDING PHASE YEAR BALLARD 2000 01 \_ 7000.00 AMOUNT (98CCN)(00CCR)(08CCR) Parent No.: SPR C 2010 \$4,940,000 Milepoints: From:4.9 2000 01 . 7000.00 Purpose and Need: RELIABILITY / RECONSTRUCTION(O) Total \$4,940,000 US-60 RECONSTRUCT TURN LANE AT BALLARD COUNTY HIGH SCHOOL. (08CCN) BALLARD FUNDING PHASE YEAR AMOUNT 2008 01 \_ 8501.00 Milepoints: From: 9.87 To: 10.03 Parent No.:  $\mathbf{c}$ 2010 \$1,450,000 Purpose and Need: SAFETY / SAFETY-HAZARD ELIM(P) 2008 01 . 8501.00 Total \$1,450,000 BARREN I-65 5.000 TENN. STATE LINE-ELIZABETHTOWN; WIDEN TO 6-LANES FROM 0.6MI N OF THE FUNDING PHASE YEAR AMOUNT . 13.00 2000 03 KY 255 I-CHNG (B48) TO 1.0 MI S OF THE HART CO. LINE. (10CCR) Parent No.: IM 2011 \$2,000,000 Milepoints: From:48 To: 53 2000 03 \_ 13.00 Purpose and Need: RELIABILITY / MAJOR WIDENING(O) Total \$2,000,000

COUNTY	ITEM NO. & PARENT NO.	ROUTE	LENGTH	DESCRIPTION	FU	ND-SCHEDU	LING INFOR	MATION
BARREN	2010 03 . 13.10 Parent No.: 2010 03 . 13.10	I-65	5.000	WIDEN I-65 TO 6 LANES FROM PARK CITY EXIT (MP 48.00) TO CAVE CITY EXIT (MP 53.00). (10CCR) Milepoints: From:48 To: 53 Purpose and Need: RELIABILITY / MAJOR WIDENING(O)	FUNDING IM	PHASE C Tota	YEAR 2012	AMOUNT \$13,100,000 \$13,100,000
BARREN	2010 03 . 13.11 Parent No.: 2010 03 . 13.11	1-65	5.000	WIDEN I-65 TO 6 LANES FROM PARK CITY EXIT (MP 48.00) TO CAVE CITY EXIT (MP 53.00).(10CCN) Milepoints: From:48 To:53 Purpose and Need: RELIABILITY / MAJOR WIDENING(O)	FUNDING NH NH NH	PHASE  D  R  U  C	YEAR 2010 2010 2010 2010 2012	AMOUNT \$1,000,000 \$2,500,000 \$2,000,000 \$16,000,000
BARREN HART	2000 03 . 14.00 Parent No.: 2000 03 . 14.00	I-65	5.000	TENN. STATE LINE-ELIZABETHTOWN; WIDEN TO 6-LANES FROM 1.0MI S OF THE HART CO. LINE TO 0.4MI N OF THE KY 218 I-CHNG.(10CCR) Milepoints: From:53 To: 53.956 Milepoints: From:53.956 To: 58 Purpose and Need: RELIABILITY / MAJOR WIDENING(O)	FUNDING NH SP SP	PHASE  R  U  C	YEAR 2011 2011 2012	\$21,500,000  AMOUNT \$2,000,000 \$500,000 \$13,700,000 \$16,200,000
BARREN	2000 03 - 108.10 Parent No.: 2000 03 - 108.00	KY-90	2.650	PRIORITY SECTION 1: RECONSTRUCT KY-90 EAST OF GLASGOW FROM THE LOUIE B. NUNN PARKWAY TO APPROX. 0.57 MILE EAST OF KY-2198 (LICK BRANCH ROAD). (2002BOPC)(06CCR)(08CCR) (10CCR) Milepoints: From:11.131 To: 13.978 Purpose and Need: RELIABILITY / SPOT IMPROVEMENTS(O)	FUNDING SPP	PHASE C Tota	YEAR 2012	AMOUNT \$9,000,000 \$9,000,000
BARREN	2000 03 . 108.30 Parent No.: 2000 03 . 108.00	KY-90	4.410	PRIORITY SECTION 2: RECONSTRUCT KY-90 EAST OF GLASGOW FROM APPROX. 0.57 MILE EAST OF KY-2198 (LICK BRANCH ROAD) TO APPROX. 0.38 MILE EAST OF KY-839. (2002BOPC)(08CCR)(10CCR) Milepoints: From:13.978 To: 18.413 Purpose and Need: RELIABILITY / SPOT IMPROVEMENTS(O)	FUNDING SPB SPB SB2	PHASE  R  U  C	YEAR 2010 2010 2011	AMOUNT \$2,000,000 \$2,600,000 \$8,440,000 \$13,040,000
BARREN	2000 03 . 108.50 Parent No.: 2000 03 . 108.00	KY-90	3.590	PRIORITY SECTION 3: RECONSTRUCT KY-90 EAST OF GLASGOW FROM APPROX. 0.38 MILE EAST OF KY-839 TO THE METCALFE COUNTY LINE. (2002BOPC)(08CCR)(10CCR) Milepoints: From:18.413 To: 22.022 Purpose and Need: RELIABILITY / SPOT IMPROVEMENTS(O)	FUNDING SP SP SB2	PHASE  R U C	YEAR 2010 2010 2011	AMOUNT \$1,330,000 \$1,630,000 \$7,020,000 \$9,980,000
BARREN	2006 03 . 143.00 Parent No.: 2004 03 . 8200.01	US-68	.500	US 68 AT HIGHLAND GLEN INDUSTRIAL PARK, BARREN COUNTY. (2006KYD)(2006BOPC) (SEE 03-8600 FOR ADDITIONAL FUNDING). (10CCR) Milepoints: From:9.8 To: 9.9 Purpose and Need: SAFETY / SAFETY(P)	FUNDING KYD	PHASE C Tota	YEAR 2010	AMOUNT \$172,260 \$172,260
BARREN EDMONSON	2000 03 . 185.01 Parent No.: 1998 03 . 185.00	KY-70	5.500	KY 70 FROM I-65 IN CAVE CITY TO THE PARK ENTRANCE AT CHAUMONT (SPECIAL FEDERAL APPROPRIATION OF PUBLIC LANDS FUNDS REQUIRED: FUNDS NOT CURRENTLY A VAILABLE FOR R, U & C).(98KYD) Milepoints: From:0 To: 5.246 Milepoints: From:17.062 To: 17.169 Purpose and Need: RELIABILITY / RECONSTRUCTION(O)	FUNDING HPP	PHASE C Tota	YEAR 2010	AMOUNT \$403,451 \$403,451

## KENTUCKY TRANSPORTATION CABINET SIX YEAR HIGHWAY PLAN

FY - 2010 THRU FY - 2012

DESCRIPTION

COUNTY

ITEM NO. & PARENT NO.

ROUTE LENGTH

2.000 CONSTRUCT OUTER LOOP AROUND GLASGOW FROM US 68, WEST OF GLASGOW FUNDING PHASE YEAR AMOUNT BARREN 1998 03 \_ 7000.00 TO THE LOUIE B. NUNN PARKWAY (CUMBERLAND PARKWAY), WEST OF Parent No.: SP \$22,570,000 C 2010 GLASGOW, INCLUDING AN INTERCHANGE AT THE LOUIE B. NUNN PKWY. 1998 03 \_ 7000.00 (98CCN)(RU-04DEOB) Total \$22,570,000 Milepoints: From: Purpose and Need: RELIABILITY / NEW ROUTE(O) BARREN US-68 .100 US 68 AT HIGHLAND GLEN INDUSTRIAL PARK, BARREN COUNTY. (ADDITIONAL FUNDING PHASE YEAR AMOUNT 2010 03 8600.00 FUNDING FOR 03-143) (10CCN) Parent No.: SPB 2010 \$50,000 Milepoints: From:9.8 To: 9.9 2010 03 . 8600.00 Purpose and Need: SAFETY / SAFETY(P) Total \$50,000 1.900 STUDY FOR RECONSTRUCTION FROM US-60 IN OWINGSVILLE NORTH TO BATH . 8402.00 KY-111 FUNDING PHASE YEAR AMOUNT 2008 09 PRICKLY ASH ROAD. (08CCN) (10CCN) Parent No.: SB2 D 2011 \$600,000 . 8402.00 2008 00 Milepoints: From:0 To: 1.909 SP R 2012 \$1,600,000 Purpose and Need: RELIABILITY / SCOPING STUDY(O) SP  $\mathbf{U}$ 2012 \$1,000,000 SP  $\mathbf{C}$ 2012 \$5,500,000 Total \$8,700,000 NEW CONSTRUCTION FROM KENDALL SPRINGS ROAD TO BATH COUNTY HIGH FUNDING PHASE YEAR AMOUNT BATH 2008 09 8403.00 SCHOOL IN OWINGSVILLE. (08CCN) Parent No.: SP \$240,000 P 2010 8403.00 Milepoints: From: To: SP D 2010 \$1,200,000 Purpose and Need: RELIABILITY / NEW ROUTE(O) Total \$1,440,000 KY-965 .100 RECONSTRUCT CURVE AT .8 MILE SOUTH OF KY-36. (08CCN) FUNDING PHASE YEAR BATH 8404.00 AMOUNT 2008 09 Parent No.: SPB 2010 \$77,000 Milepoints: From: 7.147 To: 7.247 2008 . 8404.00 Purpose and Need: RELIABILITY / RECONSTRUCTION(O) SPB 2010 \$196,000 SPP C 2012 \$500,000 Total \$773,000 .500 CONSTRUCT ROADWAY APPROACHES FROM 1.1 MILES EAST OF US-119 TO THE FUNDING BELL PHASE YEAR AMOUNT 2004 11 . 102.01 ASHER INDUSTRIAL SITE. (04CCN)(06CCR)(2006BOPP)(08CCR) Parent No.: SPR R 2010 \$30,000 Milepoints: From: 11 . 102.00 2000 SPB U 2010 Purpose and Need: ECONOMIC DEVELOPMENT / NEW ROUTE(O) \$60,000 SPB C 2010 \$8,430,000 Total \$8,520,000 KY-441 CONSTRUCT NEW ROUTE FROM KY 441 TO US 25E IN MIDDLESBORO. (08CCR) BELL FUNDING PHASE YEAR AMOUNT 2000 11 \_ 110.00 Milepoints: From: Parent No.: SP D 2010 \$400,000 Purpose and Need: RELIABILITY / NEW ROUTE(O) 11 . 110.00 SP R 2011 \$620,000 SP  $\mathbf{U}$ 2011 \$490,000 SP 2012 \$6,400,000 Total \$7,910,000

COUNTY	ITEM	NO. & PARENT NO.	ROUTE	LENGT	H DESCRIPTION	F	UND-SCHEDU	JLING INFORM	MATION	
BELL	1996	11 _ 217.00	KY-66	.900	RECONSTRUCT KY-66 FR 500' S OF NCL PINEVILLE TO KY-221	FUNDING	PHASE	YEAR	AMOUNT	
		Parent No.:			Milepoints: From:.7 To: 1.557 Purpose and Need: RELIABILITY / RECONSTRUCTION(O)	SP	R	2010	\$2,220,000	
	1996	11 _ 217.00			rurpose and Need: RELIABILITY / RECONSTRUCTION(O)	SP	U	2010	\$830,000	
						SP	C	2012	\$7,980,000	
							Tota	ıl	\$11,030,000	
BELL	2004	11 _ 1063.00	US-25E	.100	REPLACE BRIDGE AND APPROACHES ON US-25E OVER TURKEY CREEK SLOUGH	FUNDING	PHASE	YEAR	AMOUNT	
		Parent No.:			(B02). (SR=29.5): (007B00002N) Milepoints: From:15.994 To: 15.999	BRO	R	2010	\$290,000	
	2004	11 . 1063.00			Purpose and Need: RELIABILITY / BRIDGE REPLACEMENT(P)	BRO	U	2010	\$220,000	
					•	BRO	C	2011	\$680,000	
							Tota	ıl	\$1,190,000	
BELL	2010	11 _ 1079.00	KY-2011	.100	REPLACE BRIDGE ON KY-2011 (MP 8.498) OVER RED BIRD CREEK; .55 MI SOU, OF	FUNDING	PHASE	YEAR	AMOUNT	
	2010	Parent No.:			JCT KY 66; (NOT DEFICIENT, SR=3.5) 007B00074N	BRX	D	2012	\$150,000	
	2010	11 . 1079.00			Milepoints: From: 8.448 To: 8.548	DKA				
					Purpose and Need: RELIABILITY / BRIDGE REPLACEMENT(P)		Tota	11	\$150,000	
BELL	ELL 2010 11 . 1083.00 CR-1327	CR-1327	.100	REPLACE BRIDGE ON CR-1327 (MP 0.014) OVER LEFT FORK STRAIGHT CREEK; .10	FUNDING	PHASE	YEAR	AMOUNT		
				BRZ	D	2012	\$250,000			
				Milepoints: From:0 To:.1 Purpose and Need: RELIABILITY / BRIDGE REPLACEMENT(P)		Tota	d	\$250,000		
BELL	BELL 2008 11 8505.00	2008 11 . 8505.00 KY-1534		SPOT IMPROVEMENTS SHIFTING THE EXISTING CENTERLINE ALLOWING	FUNDING	PHASE	YEAR	AMOUNT		
		Parent No.:			PROPER CLEARANCE FOR GUARDRAIL. OVERLAY PAVEMENT THROUGHOUT THE PROJECT. PROVIDE MINOR DITCH IMPROVEMENTS AND REMOVE	SPB	R	2010	\$100,000	
	2008	11 . 8505.00	. 8505.00	11 . 8505.00		OBSTRUCTIONS FROM THE CLEAR ZONE. (08CCN)	SPB	U	2010	\$100,000
					Milepoints: From: To:	SPB	C	2010	\$976,000	
					Purpose and Need: RELIABILITY / SPOT IMPROVEMENTS(O)		Tota	ıl	\$1,176,000	
BELL	2008	11 _ 8507.00	KY-1534		CONSTRUCT ROADWAY ON RAILROAD RIGHT OF WAY AND CONSTRUCT A NEW	FUNDING	PHASE	YEAR	AMOUNT	
	2000	Parent No.:			RAILROAD CROSSING AT THE END OF THE CUMBERLAND RIVER BRIDGE.	SPB	D	2010	\$10,000	
	2008	11 . 8507.00			(08CCN) Milepoints: From: 5.7 To: 5.84	SPB	R	2010	\$90,000	
					Purpose and Need: SAFETY / SAFETY-RR SEPARATN(P)	SPB	U	2010	\$20,000	
						SPB	C	2010	\$820,000	
							Tota	ıl	\$940,000	
BOONE	2000	06 _ 9.00	I-275	.600	1-275 BRIDGE OVER THE OHIO RIVER NEAR LAWRENCEBURG, INDIANA (B52);	FUNDING	PHASE	YEAR	AMOUNT	
BOOKE	2000	Parent No.:			JOINT PROJECT WITH INDIANA TO PERFORM FRACTURE CRITICAL INSPECTION.	IM	C	2010	\$20,000	
	2000	06 . 9.00			(008B00052N) Milepoints: From:13.275 To: 13.892	IIVI				
					Purpose and Need: SAFETY / BRIDGE INSPECTION(P)		Tota	11	\$20,000	
BOONE	2004	06 . 14.00	I-75	.100	RECONSTRUCT THE KY-536 (MT. ZION ROAD) INTERCHANGE.	FUNDING	PHASE	YEAR	AMOUNT	
		Parent No.:			Milepoints: From:177.659 To: 178.345	IM	R	2011	\$3,940,000	
	2004	06 . 14.00			Purpose and Need: ECONOMIC DEVELOPMENT / I-CHANGE RECONST(O)	IM	U	2011	\$2,480,000	
							Tota	ıl	\$6,420,000	

#### KENTUCKY TRANSPORTATION CABINET SIX YEAR HIGHWAY PLAN

FY - 2010 THRU FY - 2012

DESCRIPTION

COUNTY

ITEM NO. & PARENT NO.

ROUTE LENGTH

I-75 4.800 ADD AUXILIARY LANES ON I-71/75 FROM KY-338 TO US-42 (NB & SB) AS PER THE FUNDING PHASE YEAR AMOUNT BOONE 2008 06 \_ 14.50 INTERCHANGE MODIFICATION REPORT (IMR),(10CCR) Parent No.: IM \$1,500,000 D 2011 Milepoints: From:175.314 To: 180.106 \_ 14.01 06 Purpose and Need: RELIABILITY / MAJOR WIDENING(O) IM 2011 \$6,300,000 IM U 2011 \$800,000 Total \$8,600,000 I-75 .100 RECONSTRUCT THE KY-338 (RICHWOOD ROAD) INTERCHANGE. (FUNDING FOR FUNDING PHASE YEAR AMOUNT BOONE 2004 06 18.00 IMR SHOWN UNDER 6-14.01) (10CCR) Parent No.: IM 2011 \$2,850,000 Milepoints: From:175.217 To: 175.622 2004 \_ 18.00 Purpose and Need: ECONOMIC DEVELOPMENT / I-CHANGE RECONST(O) IM  $\mathbf{U}$ 2011 \$1,800,000 IM 2012 \$10,000,000 Total \$14,650,000 BOONE I-75 .100 RECONSTRUCT THE KY-338 (RICHWOOD ROAD) INTERCHANGE. (ADDITIONAL FUNDING PHASE YEAR AMOUNT 2008 06 18.01 FUNDING FOR C PHASE) (10CCN) Parent No.: IM C 2011 \$10,530,000 Milepoints: From:175.314 To: 175.414 . 18.00 2004 06 Purpose and Need: ECONOMIC DEVELOPMENT / PREFINANCD CONVRSN(O) Total \$10,530,000 KY-536 3.000 RECONSTRUCT KY-536 TO A 5-LANE URBAN SECTION FROM 1500' WEST OF US-42 FUNDING PHASE YEAR 158.00 AMOUNT BOONE 2000 TO I-75 (MP 10.4 TO MP 13.4), (DOES NOT INCLUDE INTERCHANGE Parent No.: \$5,780,000 SP R 2010 RECONSTRUCTION) (00CCR) (10CCR) 2000 . 158.00 \$2,600,000 Milepoints: From:10.4 To: 13.4 SP U 2010 Purpose and Need: RELIABILITY / RECONSTRUCTION(O) SP  $\mathbf{C}$ 2012 \$16,880,000 Total \$25,260,000 CONSTRUCT SOUTH AIRFIELD RD (AKA SOUTH AIRFIELD BYPASS),BOONE FUNDING PHASE YEAR AMOUNT BOONE 2004 06 193.00 COUNTY, KENTUCKY. (2005HPP-KY140)(ALL WORK BY CO. PER AGREEMENT. Parent No.: HPP C 2010 \$2,084,760 LOCAL FUNDS (\$10.43M) AND "SNK" FUNDS (\$5.0M) SHOWN UNDER 6-193.02 & 6-. 193.00 193.03. TOTAL PROJECT COST=\$17.83 AS PER OKI TIP)(08CCR) Total \$2,084,760 Milepoints: From: To: Purpose and Need: RELIABILITY / NEW ROUTE(O) BOONE CONSTRUCT SOUTH AIRFIELD ROAD (AKA SOUTH AIRFIELD BYPASS), BOONE FUNDING PHASE YEAR AMOUNT 2006 193.02 COUNTY, KENTUCKY, (INITIAL "SNK" FUNDING FOR C PHASE: "HPP" FUNDING Parent No.: SNK  $\mathbf{c}$ 2010 \$9,600,000 SHOWN UNDER 193.00)(SUBJECT TO FISCAL CONSTRAINT PENDING MPO 2004 . 193.00 TIP)(08CCR) Total \$9,600,000 Milepoints: From: To: Purpose and Need: RELIABILITY / NEW ROUTE(O) CONSTRUCT SOUTH AIRFIELD ROAD (AKA SOUTH AIRFIELD BYPASS), BOONE BOONE FUNDING PHASE YEAR AMOUNT 2006 193.03 COUNTY, KENTUCKY. (ADDITIONAL "SNK" FUNDING FOR C PHASE)(SUBJECT TO Parent No.: SNK C 2011 \$2,500,000 FISCAL CONSTRAINT PENDING MPO TIP) . 193.01 Total \$2,500,000 Milepoints: From: To: Purpose and Need: RELIABILITY / NEW ROUTE(O) BOONE . 319.00 BOONE COUNTY GUNPOWDER CREEK TRAIL SYSTEM. FUNDING TO BE USED FOR FUNDING PHASE YEAR AMOUNT 2008 THE PURCHASE OF APPROXIMATELY 85 ACRES OF PROPERTY ADJACENT TO Parent No.: KYD C 2010 \$427,500 GUNPOWDER CREEK AND IMPROVEMENTS. THE SITE WILL BE USED FOR . 319.00 FUTURE CONSTRUCTION OF A TRAIL SYSTEM. (2008BOPC) Total \$427,500 Milepoints: From: To: Purpose and Need: RELIABILITY / BIKE/PED FACIL(O)

FY - 2010 THRU FY - 2012

COUNTY ITEM NO. & PARENT NO. ROUTE LENGTH DESCRIPTION FUND-SCHEDULING INFORMATION US-25 .636 DRY RIDGE-FLORENCE ROAD; 5-LANE US-25 FROM RICHWOOD ROAD TO FUNDING PHASE YEAR AMOUNT BOONE 2006 06 351.10 WINNING COLORS DRIVE WITH GRADE SEPARATION OF KY-338 AT US-25 & RR Parent No.: SP \$610,000 D 2010 OVERPASS FOR KY-338. (2004BOPC)(2006BOPC) (10CCR) 2004 . 8200.10 06 Milepoints: From:4.859 To: 5.085 Total \$610,000 Purpose and Need: RELIABILITY / MAJOR WIDENING(O) US-25 2.346 DRY RIDGE-FLORENCE ROAD: 5-LANE US-25 FROM WINNING COLORS DRIVE TO FUNDING PHASE YEAR BOONE . 351.20 AMOUNT 2006 06 BEESOM DRIVE. (2006BOPC) (10CCR) Parent No.: SP D 2010 \$1,520,000 Milepoints: From: 5.085 To: 7.431 8200.10 2004 06 Purpose and Need: SAFETY / MAJOR WIDENING(O) Total \$1,520,000 US-25 .379 DRY RIDGE-FLORENCE ROAD; 5-LANE US-25 FROM BEESOM DRIVE TO FUNDING PHASE YEAR AMOUNT BOONE 351.30 ARISTOCRAT DRIVE WITH GRADE SEPARATION OF KY 536 AT US 25. (2006BOPC) Parent No.: SP D 2010 \$900,000 (10CCR) 2004 . 8200.70 Milepoints: From:7.431 To: 7.81 Total \$900,000 Purpose and Need: RELIABILITY / MAJOR WIDENING(O) US-25 1.370 DRY RIDGE-FLORENCE ROAD: 5-LANE US-25 FROM ARISTOCRAT DRIVE TO RR FUNDING PHASE YEAR AMOUNT BOONE . 351.40 SPUR CROSSING. (2004BOPC)(2006BOPC) (10CCR) Parent No.: SP 2010 \$910,000 D Milepoints: From:7.81 To: 9.18 06 8200.70 Purpose and Need: RELIABILITY / MAJOR WIDENING(O) Total \$910,000 BOONE US-25 .226 DRY RIDGE-FLORENCE ROAD; 3-LANE US-25 FRONTAGE ROAD FROM 0.11 MILE FUNDING PHASE YEAR AMOUNT 2006 06 351.50 SOUTH OF KY 338 TO WINNING COLORS, (2006BOPC) (10CCR) Parent No.: SP D 2010 \$100,000 Milepoints: From: To: 2004 06 . 8200.70 Purpose and Need: RELIABILITY / RECONSTRUCTION(O) Total \$100,000 BOONE NORTHERN KENTUCKY RIDESHARE PROGRAM. (FUNDING SUBJECT TO FISCAL FUNDING PHASE YEAR AMOUNT 2004 400.03 06 CONSTRAINT PENDING MPO TIP) KENTON Parent No.: SNK C 2010 \$50,000 Milepoints: From: To: CAMPBELL 400.03 2004 06 Milepoints: From: To: Total \$50,000 Milepoints: From: To: Purpose and Need: RELIABILITY / MATCHED FED FUNDS(O) NORTHERN KENTUCKY RIDESHARE PROGRAM. (FUNDING SUBJECT TO FISCAL FUNDING PHASE YEAR AMOUNT BOONE 400.05 CONSTRAINT PENDING MPO TIP) KENTON Parent No.: SNK C 2010 \$50,000 Milepoints: From: To: CAMPBELL 400.05 Milepoints: From: To: Total \$50,000 Milepoints: From: To: Purpose and Need: RELIABILITY / MATCHED FED FUNDS(O) NORTHERN KENTUCKY RIDESHARE PROGRAM. (FUNDING SUBJECT TO FISCAL FUNDING PHASE YEAR AMOUNT BOONE 2006 06 \_ 400.06 CONSTRAINT PENDING MPO TIP) KENTON Parent No.: SNK C 2011 \$50,000 Milepoints: From: To: CAMPBELL 2006 400.06 Milepoints: From: To: Total \$50,000 To: Milepoints: From: Purpose and Need: RELIABILITY / MATCHED FED FUNDS(O) NORTHERN KENTUCKY RIDESHARE PROGRAM. (FUNDING SUBJECT TO FISCAL BOONE 400.07 FUNDING PHASE YEAR AMOUNT CONSTRAINT PENDING MPO TIP) KENTON Parent No.:  $\mathbf{c}$ 2012 SNK \$50,000 Milepoints: From: To: CAMPBELL 2006 400.07 To: Milepoints: From: Total \$50,000 Milepoints: From: To: Purpose and Need: RELIABILITY / MATCHED FED FUNDS(O)

Page:

06 JUL 2010

FY - 2010 THRU FY - 2012

COUNTY ITEM NO. & PARENT NO. ROUTE LENGTH DESCRIPTION FUND-SCHEDULING INFORMATION OKI REGIONAL TRANSPORTATION PLANNING. (FUNDING SUBJECT TO FISCAL FUNDING PHASE YEAR AMOUNT BOONE 2004 06 401.05 CONSTRAINT PENDING MPO TIP) KENTON Parent No.: SNK \$70,000 2010 Milepoints: From: To: CAMPBELL 2004 401.05 06 Milepoints: From: To: Total \$70,000 Milepoints: From: To: Purpose and Need: RELIABILITY / MATCHED FED FUNDS(O) OKI REGIONAL TRANSPORTATION PLANNING. (FUNDING SUBJECT TO FISCAL FUNDING PHASE YEAR AMOUNT BOONE 2006 401.06 CONSTRAINT PENDING MPO TIP) KENTON Parent No.:  $\mathbf{c}$ 2011 \$70,000 Milepoints: From: To: CAMPBELL . 401.06 Milepoints: From: To: Total \$70,000 Milepoints: From: To: Purpose and Need: RELIABILITY / MATCHED FED FUNDS(O) OKI REGIONAL TRANSPORTATION PLANNING. (FUNDING SUBJECT TO FISCAL BOONE FUNDING PHASE YEAR AMOUNT 2006 06 401.07 CONSTRAINT PENDING MPO TIP) KENTON Parent No.: 2012 SNK C \$70,000 Milepoints: From: To: CAMPBELL . 401.07 2006 Milepoints: From: To: Total \$70,000 To: Milepoints: From: Purpose and Need: RELIABILITY / MATCHED FED FUNDS(O) REPLACEMENT FOR TANK BUSES. FUNDING PHASE YEAR AMOUNT BOONE 2010 06 906.00 Milepoints: From: KENTON Parent No.: SNK \$1,386,000 C 2010 CAMPBELL Milepoints: From: To: 2010 . 906.00 Total \$1,386,000 Milepoints: From: To: Purpose and Need: RELIABILITY / PLANNING-OKI(O) DEDICATED FEDERAL-AID STP FUNDS EARMARKED FOR NKY URBANIZED AREA FUNDING BOONE PHASE YEAR AMOUNT 966.00 AND SUBJECT TO MPO CONTROL. (FUNDING SUBJECT TO FISCAL CONSTRAINT KENTON Parent No.: SNK 2012 \$3,750,000 PENDING MPO TIP) CAMPBELL 2002 966.00 Milepoints: From: To: Total \$3,750,000 Milepoints: From: To: Milepoints: From: To: Purpose and Need: RELIABILITY / MATCHED FED FUNDS(O) KY-237 RECONSTRUCT AND WIDEN KY-237 FROM WOODCREEK DRIVE TO ROGERS LANE BOONE 2004 8001.21 2.370 FUNDING PHASE YEAR AMOUNT 06 (MIDDLE SECTION) (PRIORITY 3). (00CCN)(2004BOPC)(08CCR) (10CCR) Parent No.: SP R 2010 \$4,730,000 Milepoints: From: 3.166 To: 5.37 2004 8001.20 SP Purpose and Need: RELIABILITY / RECONSTRUCTION(O) U 2010 \$2,790,000 SP  $\mathbf{C}$ 2012 \$7,800,000 Total \$15,320,000 KY-237 .850 RECONSTRUCT AND WIDEN KY-237 FROM ROGERS LANE TO KY-18 (PRIORITY FUNDING PHASE YEAR AMOUNT BOONE 2004 8001.25 SECTION). (00CCN)(2004BOPC)(08CCR) (10CCR) Parent No.: SPP D 2010 \$700,000 Milepoints: From: 5.37 To: 6.262 2004 . 8001.20 Purpose and Need: RELIABILITY / RECONSTRUCTION(O) STP  $\mathbf{c}$ 2011 \$18,320,000 Total \$19,020,000 BOONE KY-1829 1.900 WIDEN INDUSTRIAL ROAD (KY-1829) FROM US-42 IN FLORENCE TO TURKEYFOOT FUNDING PHASE YEAR AMOUNT 2008 06 8413.00 ROAD, (FUNDS TRANSFERRED FROM 6-300,00)(TO BE ADMINISTERED BY BOONE KENTON Parent No.: SPR  $\mathbf{C}$ 2010 \$8,150,000 COUNTY AS PER AGREEMENT)(2002BOP) (08CCN) 2008 06 . 8413.00 Total \$8,150,000 Milepoints: From:1.5 To: 1.93 Milepoints: From:0 To: 1.013 Purpose and Need: RELIABILITY / MAJOR WIDENING(O)

#### KENTUCKY TRANSPORTATION CABINET SIX YEAR HIGHWAY PLAN

FY - 2010 THRU FY - 2012

DESCRIPTION

COUNTY

ITEM NO. & PARENT NO.

ROUTE LENGTH

FUNDING PHASE CONSTRUCT A NEW LOOP ROAD AROUND THE CAMPUS OF GATEWAY COLLEGE YEAR AMOUNT BOONE 2010 06 8630.00 LOCATED OFF MOUNT ZION ROAD. (10CCN) Parent No.: SB2 2012 \$500,000 C Milepoints: From: To: 2010 06 . 8630.00 Purpose and Need: RELIABILITY / NEW ROUTE(O) Total \$500,000 US-68 6.140 PARIS-MAYSVILLE ROAD: RECONSTRUCT FR PARIS BYPASS TO MILLERSBURG BOURBON FUNDING PHASE YEAR AMOUNT 2000 07 \_ 310.10 (SECTION 1). (08CCR) Parent No.: NHG  $\mathbf{c}$ 2011 \$24,720,000 Milepoints: From:2.36 To: 8.5 1996 07 . 310.01 Purpose and Need: RELIABILITY / MAJOR WIDENING(O) Total \$24,720,000 PARIS-MAYSVILLE ROAD; CONSTRUCT MILLERSBURG BYPASS 4.400 FUNDING BOURBON 2000 07 \_ 310.20 US-68 PHASE YEAR AMOUNT (SECTION 2)(08CCR) NICHOLAS Parent No.: NHG U 2010 \$2,400,000 Milepoints: From: To: 1996 07 \_ 310.01 NH C 2012 \$31,470,000 Milepoints: From: To: Purpose and Need: RELIABILITY / MAJOR WIDENING(O) Total \$33,870,000 CR-1308 .100 TOWNSEND VALLEY ROAD; REPLACE BRIDGE AND APPROACHES OVER FUNDING PHASE YEAR BOURBON 07 \_ 1119.00 AMOUNT TOWNSEND CREEK (C42) 1.6 MILES WEST OF JCT. US-27. (SR=32.0): (009C00042N) Parent No.: BRZ D 2011 \$90,000 Milepoints: From:1.64 To: 1.657 2008 07 \_ 1119.00 Purpose and Need: SAFETY / BRIDGE REPLACEMENT(P) BRZ R 2012 \$135,000 BRZ U 2012 \$115,000 Total \$340,000 CR-1308 .100 REPLACE BRIDGE ON CR-1308 (MP 3.588) OVER TOWNSEND CREEK; .9 MI E OF JCT FUNDING PHASE YEAR AMOUNT BOURBON 2010 07 \_ 1124.00 KY 353; (STRUCTURALLY DEFICIENT, SR=33.2) 009C00043N Parent No.: BRZ 2012 \$150,000 2010 07 \_ 1124.00 Milepoints: From:3.538 To: 3.638 Total \$150,000 Purpose and Need: RELIABILITY / BRIDGE REPLACEMENT(P) 4.300 UPGRADE AND IMPROVE SECTIONS OF US-68 WHICH SHALL BE LIMITED TO BOURBON US-68 FUNDING PHASE YEAR 2008 07 8405.00 AMOUNT SECTIONS WHICH HAVE EXISTING APPROVED RIGHT-OF-WAYS. (08CCN) Parent No.: SPB 2010 \$11,000,000 07 . 8405.00 Milepoints: From:0 To: 2.36 Total \$11,000,000 Purpose and Need: RELIABILITY / SPOT IMPROVEMENTS(O) BOURBON COUNTY INDUSTRIAL PARK ACCESS ROAD. ADDITIONAL FUNDING BOURBON FUNDING PHASE YEAR AMOUNT 07 8630.00 NEEDED FOR COMPLETION OF 07-120 CONSTRUCTION. (2006KYD) (10CCN) Parent No.: SB2 С 2011 \$600,000 Milepoints: From: To: 2010 07 . 8630.00 Purpose and Need: RELIABILITY / RECONSTRUCTION(O) Total \$600,000 BOURBON US-460 12.783 RESURFACE US-460 FROM PARIS TO THE BOURBON/MONTGOMERY COUNTY FUNDING PHASE YEAR AMOUNT 2010 07 . 8631.00 LINE. (10CCN) Parent No.: SB2 2011 \$1,000,000 Milepoints: From: 9.15 To: 21.933 2010 07 . 8631.00 Purpose and Need: RELIABILITY / RESURFACING(P) Total \$1,000,000 ASHLAND RIVERFRONT DEVELOPMENT PROJECT IN ASHLAND. (2005HPP-KY152) PHASE BOYD . 191.03 FUNDING YEAR AMOUNT 2004 09 Milepoints: From: Parent No.: 2010 HPP C \$85,000 Purpose and Need: RELIABILITY / TRANSP ENHANCEMENT(P) . 191.03 2004 09 Total \$85,000

Page: 10 06 JUL 2010

COUNTY	ITEM NO. & PARENT N	o. ROUTE	LENGT	H DESCRIPTION	FU	ND-SCHED	JLING INFOR	MATION
BOYD	2000 09 _ 1050.00 Parent No.: 2000 09 _ 1050.00	KY-752	.100	REPLACE BRIDGE & APPROACHES AT DURBIN CREEK, 0.8 MILE WEST OF NEW US-23 (B34) (SR=21.1): (010B00034N) Milepoints: From:5.131 To: 5.142 Purpose and Need: RELIABILITY / BRIDGE REPLACEMENT(P)	FUNDING BRX	PHASE C Tota	YEAR 2010	AMOUNT \$840,000 \$840,000
BOYD	2002 09 . 1054.00 Parent No.: 2002 09 . 1054.00	KY-168	.100	REPLACE BRIDGE OVER KEYS CREEK (B14) 2.5 MI NW OF JCT. US-23. (SR=35.1): (010B00014N) Milepoints: From: 2.657 To: 2.664 Purpose and Need: RELIABILITY / BRIDGE REPLACEMENT(P)	FUNDING BRO BRO BRO	PHASE  R  U  C	YEAR 2010 2010 2011	AMOUNT \$210,000 \$130,000 \$680,000 \$1,020,000
BOYD	2002 09 <u>.</u> 5011.00 Parent No.: 1998 99 <u>.</u> 5006.00	KY-538	2.700	LANDSLIDE REPAIR ON KY-538 FROM 0.8 MILE SOUTHEAST JCT. KY-3294, EAST TO JCT. US-23. (2002BOPC) Milepoints: From:4.019 To: 6.683 Purpose and Need: RELIABILITY / LANDSLIDE REPAIR(P)	FUNDING SP SP SP	PHASE  D  R  U  C	YEAR 2010 2011 2011 2012	AMOUNT \$60,000 \$120,000 \$60,000 \$240,000 \$480,000
BOYD	2004 09 _ 8201.00 Parent No.: 2004 09 _ 8201.00	KY-766		RECONSTRUCT INTERSECTION ON KY 766 AT DAWSON LANE. (04CCN)(INCLUDES FUNDING FOR 9-8302.00 FROM 2006 SYP)  Milepoints: From:.612 To:.622  Purpose and Need: SAFETY / SAFETY(P)	FUNDING SP	PHASE C Tota	YEAR 2011	AMOUNT \$1,250,000 \$1,250,000
BOYD	2008 09 . 8400.00 Parent No.: 2008 09 . 8400.00	US-60	2.020	US 60 FROM I-64 AT INTERCHANGE 181 (MP 0.2) EXTENDING NORTHERLY TO THE KY 180 (MP 4.02) INTERSECTION AT CANNONSBURG CONSISTING OF 4 DRIVING LANES WITH WIDE, DGA SHOULDERS. (08CCN) (10CCR)  Milepoints: From:.2 To: 4.02  Purpose and Need: RELIABILITY / CONGESTION MITIGTN(O)	FUNDING SPB SB2 SP	PHASE  R U C	YEAR 2010 2011 2012	AMOUNT \$4,700,000 \$2,500,000 \$20,000,000 \$27,200,000
BOYD	2010 09 . 8605.00 Parent No.: 2010 09 . 8605.00	I-64	10.695	REHAB AND PROVIDE PAVEMENT IMPROVEMENTS ALONG I-64. (10CCN) Milepoints: From:180.812 To: 191.507 Purpose and Need: RELIABILITY / PAVEMENT REHAB-INT(P)	FUNDING IM	PHASE C Tota	YEAR 2010	AMOUNT \$5,000,000 \$5,000,000
BOYLE	1996 07 . 210.00 Parent No.: 1996 07 . 210.00	KY-2168	1.800	EXTEND NEW CONNECTOR FROM KY 33 TO KY 34 NE OF DANVILLE (10CCR) Milepoints: From: To: Purpose and Need: RELIABILITY / NEW ROUTE(O)	FUNDING SPP SPP SP	PHASE  R  U  C	YEAR 2012 2012 2012	AMOUNT \$4,730,000 \$2,190,000 \$9,050,000 \$15,970,000
BOYLE	2004 07 _ 242.00 Parent No.: 2004 07 _ 242.00	US-68		REPLACE US 68 AND US 150 BRIDGE OVER CHAPLIN RIVER, PERRYVILLE. (2005HPP-KY134) (EARMARK DOES NOT COVER TOTAL CONSTRUCTION COST OF \$600,000): (011B00042N) Milepoints: From:6.4 To: 6.418 Purpose and Need: RELIABILITY / BRIDGE REPLACEMENT(P)	FUNDING HPP	PHASE C Tota	YEAR 2010	AMOUNT \$364,940 \$364,940

## KENTUCKY TRANSPORTATION CABINET SIX YEAR HIGHWAY PLAN

FY - 2010 THRU FY - 2012

DESCRIPTION

COUNTY

ITEM NO. & PARENT NO.

ROUTE LENGTH

KY-8 OPERATION OF AUGUSTA FERRY FUNDING PHASE YEAR AMOUNT BRACKEN 2010 06 . 355.13 Milepoints: From: Parent No.: SP 2011 \$180,000 C Purpose and Need: RELIABILITY / FERRY OPERATION(P) 2010 06 . 355.13 Total \$180,000 **KY-8** OPERATION OF AUGUSTA FERRY BRACKEN 355.14 FUNDING PHASE YEAR AMOUNT 2010 06 Milepoints: From: Parent No.: SP  $\mathbf{c}$ 2012 \$180,000 Purpose and Need: RELIABILITY / FERRY OPERATION(P) 2010 06 . 355.14 Total \$180,000 LONG STRETCH ROAD; REPLACE BRIDGE AND APPROACHES OVER TURTLE .100 . 1068.00 CR-1023 BRACKEN 2008 FUNDING PHASE YEAR AMOUNT 06 CREEK 400 FEET NORTH OF KY-8 (C03). (SR=17.7): (012C00003N)(10CCR) Parent No.: BRZ D 2011 \$125,000 Milepoints: From:.476 To: .488 06 . 1068.00 Purpose and Need: SAFETY / BRIDGE REPLACEMENT(P) BRZ 2011 \$25,000  $\mathbf{U}$ BRZ 2012 \$5,000 BRZ 2012 \$175,000 Total \$330,000 KY-8 .100 REPLACE BRIDGE ON KY-8 (MP 4,221) OVER SNAG CREEK; 1 MI W OF JCT KY 1109; FUNDING PHASE YEAR AMOUNT BRACKEN 06 \_ 1074.00 (STRUCTURALLY DEFICIENT, SR=48.3) 012B00005N Parent No.: BRO 2012 \$320,000 D 2010 \_ 1074.00 Milepoints: From:4.171 To: 4.271 Total \$320,000 Purpose and Need: RELIABILITY / BRIDGE REPLACEMENT(P) RECONSTRUCT KY-9/AA HIGHWAY INCLUDING GILLESPIE ROAD ADJACENT TO KY-9 FUNDING PHASE AMOUNT BRACKEN 8308.00 YEAR 06 THE BRACKEN COUNTY INDUSTRIAL PARK AND THE EAST AND WEST Parent No.: SPB 2010 \$60,000 ENTRANCES TO THE INDUSTRIAL PARK. (06CCN)(08CCR) . 8308.00 06 Milepoints: From: 3.1 To: 3.2 SPB U 2010 \$60,000 Purpose and Need: RELIABILITY / RECONSTRUCTION(O) SPB C 2010 \$980,000 Total \$1,100,000 BRACKEN KY-19 SPOT IMPROVEMENTS FROM THE CITY OF BROOKSVILLE SOUTH TO FUNDING PHASE YEAR AMOUNT 2006 06 8309.00 POWERSVILLE. (06CCN) (10CCR) Parent No.: SP D 2011 \$1,170,000 Milepoints: From:10.514 To: 14.093 . 8309.00 Purpose and Need: RELIABILITY / RECONSTRUCTION(O) SP R 2012 \$1,200,000 SP  $\mathbf{U}$ 2012 \$1,200,000 Total \$3,570,000 SPOT IMPROVEMENTS ON KY-10 AT DELISLE CURVE. (06CCN) BRACKEN KY-10 FUNDING PHASE YEAR AMOUNT 2006 06 8310.00 Milepoints: From:18.1 To: 18.7 Parent No.: SP 2010 \$290,000 Purpose and Need: RELIABILITY / SPOT IMPROVEMENTS(O) 2006 8310.00 06 SP R 2011 \$130,000 SP 2011 \$60,000 SP 2012 \$5,480,000 Total \$5,960,000

FY - 2010 THRU FY - 2012

COUNTY ITEM NO. & PARENT NO. ROUTE LENGTH DESCRIPTION FUND-SCHEDULING INFORMATION FUNDING PHASE KY-1159 RECONSTRUCT KY-1159 FROM BROOKSVILLE TO KY-9/AA HIGHWAY. (06CCN) YEAR AMOUNT BRACKEN 2006 06 8311.00 (10CCR) Parent No.: SPP \$1,040,000 D 2010 To: 4.359 Milepoints: From:0 2006 06 . 8311.00 Purpose and Need: RELIABILITY / RECONSTRUCTION(O) SPP 2010 \$1,660,000 \$1,690,000 SPP U 2011 SP C 2012 \$22,000,000 Total \$26,390,000 KY-15 .430 JACKSON-CAMPTON (SURFACING): FROM KY-15 AT JACKSON TO A POINT 0.43 MI AMOUNT BREATHITT FUNDING PHASE YEAR 2000 10 270.67 N OF KY 15. (TO BE LET WITH 10-270.77) Parent No.: NH  $\mathbf{c}$ 2010 \$6,190,000 Milepoints: From: To: 10 \_ 270.60 2000 Purpose and Need: RELIABILITY / SURFACE(O) Total \$6,190,000 KY-15 1.700 JACKSON-CAMPTON (SURFACING): FROM 0.43 MI N OF KY 15 AT JACKSON TO 0.31 BREATHITT 2000 \_ 270.77 FUNDING PHASE YEAR AMOUNT 10 MI S OF STILL HOUSE HOLLOW. (TO BE LET WITH 10-270.67) Parent No.:  $\mathbf{c}$ \$4,730,000 NH 2010 Milepoints: From: 2000 10 . 270.70 Purpose and Need: RELIABILITY / SURFACE(O) Total \$4,730,000 KY-3193 .100 REPLACE BRIDGE ON KY-3193 (MP 4.034) OVER NORTH FORK OF KENTUCKY FUNDING PHASE BREATHITT YEAR AMOUNT 10 \_ 1089.00 RIVER; ON CR 5318.4 MILE SOUTHWEST OF KY 15 (STRUCTURALLY DEFICIENT, Parent No.: BRX 2012 \$350,000 D SR=35.3) 013B00044N 2010 10 . 1089.00 Milepoints: From: 3.984 To: 4.084 Total \$350,000 Purpose and Need: RELIABILITY / BRIDGE REPLACEMENT(P) KY-3231 1.000 ROCKFALL MITIGATION ON LAKESIDE DRIVE (KY-3231) IN JACKSON FROM JCT. FUNDING PHASE AMOUNT BREATHITT YEAR 10 \_ 5011.00 KY-15, NORTH TO PINE HILL DRIVE. (06CCN)(2002BOPC) (10CCR) Parent No.: SPR R 2010 \$320,000 Milepoints: From:0 To: .678 99 . 5006.00 Purpose and Need: SAFETY / ROCKFALL MITIGTN(P) SPB  $\mathbf{U}$ 2010 \$210,000 SPP  $\mathbf{C}$ 2012 \$3,250,000 Total \$3,780,000 KY-86 SPOT IMPROVEMENTS ON KY-86, (06CCN)(08CCR) (10CCR) FUNDING PHASE YEAR BRECKINRIDGE AMOUNT 2006 04 8301.00 Milepoints: From: Parent No.: SPB  $\mathbf{c}$ 2010 \$1,000,000 Purpose and Need: RELIABILITY / SPOT IMPROVEMENTS(O) 2006 . 8301.00 Total \$1,000,000 BRECKINRIDGE 8302.00 KY-259 SPOT IMPROVEMENTS ON KY-259. (06CCN) FUNDING PHASE YEAR AMOUNT 2006 04 Milepoints: From: Parent No.: SP P 2010 \$110,000 Purpose and Need: RELIABILITY / SPOT IMPROVEMENTS(O) 04 . 8302.00 2006 Total \$110,000 KY-61 2,200 KY-61 BEGINS SOUTH OF KY-44 AND ENDS NORTH OF THE NEWLY CONSTRUCTED BULLITT 05 \_ 117.10 FUNDING PHASE YEAR AMOUNT CONESTOGA PARKWAY. (CONSTRUCTION SEQUENCE 3) (10CCR) Parent No.: С 2011 \$17,200,000 Milepoints: From:14.43 To: 16.667 1996 05 \_ 117.00 Purpose and Need: RELIABILITY / MAJOR WIDENING(O) Total \$17,200,000 KY-61 1.300 KY-61 BEGINS NORTH OF CONESTOGA PARKWAY AND ENDS AT EXISTING KY-61 FUNDING PHASE YEAR AMOUNT BULLITT 2000 05 . 117.20 SOUTH OF BROOKS RUN CREEK. (CONSTRUCTION SEQUENCE 2) (10CCR) Parent No.:  $\mathbf{c}$ 2011 \$11,610,000 Milepoints: From:16.667 To: 17.88 05 . 117.00 Purpose and Need: RELIABILITY / MAJOR WIDENING(O) Total \$11,610,000

#### KENTUCKY TRANSPORTATION CABINET SIX YEAR HIGHWAY PLAN

THRU FY-

DESCRIPTION

COUNTY

ITEM NO. & PARENT NO.

ROUTE LENGTH KY-61 1.500 KY-61 BEGINS AT EXISTING KY-61 SOUTH OF BROOKS RUN CREEK AND ENDS FUNDING PHASE YEAR AMOUNT BULLITT 2006 05 . 117.31 SOUTH OF JOHN HARPER HIGHWAY (BROOKS ROAD) (2006BOPC) Parent No.: SP \$12,720,000 C 2010 Milepoints: From:17.88 To: 19.33 2000 05 . 117.30 Purpose and Need: RELIABILITY / MAJOR WIDENING(O) Total \$12,720,000 KY-44 .600 RECONSTRUCT KY-44 AT BELLS MILL ROAD. (06CCN) (10CCR) BULLITT FUNDING PHASE YEAR AMOUNT 2004 05 \_ 150.10 Milepoints: From:17.6 To: 18.2 Parent No.: SPP R 2010 \$370,000 Purpose and Need: SAFETY / SAFETY(P) 05 . 150.00 SPP U 2010 \$560,000 SP 2012 \$850,000 Total \$1,780,000 KY-44 RECONSTRUCT KY-44 AT BOGARD/LLOYD LANE. (06CCN) (10CCR) BULLITT .500 FUNDING PHASE YEAR 2004 05 . 150.20 AMOUNT Milepoints: From:18.3 To: 18.8 Parent No.: SPP 2010 \$710,000 Purpose and Need: SAFETY / SAFETY(P) 2000 05 . 150.00 \$800,000 SPP U 2010 SP  $\mathbf{C}$ 2012 \$2,030,000 Total \$3,540,000 KY-44 .500 RECONSTRUCT KY-44 AT ARMSTRONG/FISHER LANE. (06CCN)(10CCR) FUNDING PHASE YEAR BULLITT AMOUNT 2004 . 150.30 Milepoints: From:20.8 To: 21.3 Parent No.: \$1,500,000 SPP R 2010 Purpose and Need: SAFETY / SAFETY(P) 2000 05 . 150.00 SPP U 2010 \$410,000 SP  $\mathbf{C}$ 2012 \$1,120,000 Total \$3,030,000 BULLITT KY-44 2.000 MT. WASHINGTON-TAYLORSVILLE RD; RECONSTRUCT KY 44 FROM MT. FUNDING PHASE YEAR AMOUNT \_ 347.50 1998 05 WASHINGTON BYPASS EAST 2.0 MILES (04CCN) Parent No.: 2010 \$890,000 SP Milepoints: From:23.39 To: 25.5 1998 05 . 347.50 Purpose and Need: RELIABILITY / RECONSTRUCTION(O) SP U 2010 \$1,090,000 Total \$1,980,000 KY-480 .940 WIDEN CEDAR GROVE ROAD (KY480) FROM THE NORTHBOUND I-65 RAMPS TO BULLITT . 391.10 FUNDING PHASE YEAR AMOUNT 2006 05 CEDAR GROVE ELEMENTARY SCHOOL. (AS PER AGREEMENT, KYTC WILL Parent No.: SP C 2011 \$1,000,000 REIMBURSE THE CITY OF SHEPHERDSVILLE UP TO \$5.7M FOR PROJECT 05 . 391.00 2006 ACTIVITIES)(KYTC WILL LET PROJECT)(06CCR)(2006BOPC)(08CCN)(10CCR) Total \$1,000,000 Milepoints: From:1.07 To: 2.01 Purpose and Need: RELIABILITY / RECONSTRUCTION(O) KY-61 .100 REPLACE BRIDGE ON KY-61 (MP 7.609) OVER BARLEY CREEK; .10 MI NORTH OF FUNDING PHASE YEAR BULLITT 1056.00 AMOUNT 2010 05 JCT KY 251; (STRUCTURALLY DEFICIENT, SR=49) 015B00013N Parent No.: BRO 2012 \$120,000 D 2010 05 . 1056.00 Milepoints: From: 7.559 To: 7.659 Total \$120,000 Purpose and Need: RELIABILITY / BRIDGE REPLACEMENT(P) KY-61 .554 PAVEMENT REHAB CONSISTING OF DIAMOND GRIND ON KY 61 IN BOTH BULLITT FUNDING PHASE YEAR AMOUNT 05 2701.00 DIRECTIONS FROM MP 1.467 TO MP 2.021. (2006BOPC) (07PMP) Parent No.: SP  $\mathbf{c}$ 2010 \$150,000 Milepoints: From:1.467 To: 2.021 99 . 278.14 Purpose and Need: RELIABILITY / PAVEMENT REHAB-PRI(P) Total \$150,000

#### KENTUCKY TRANSPORTATION CABINET SIX YEAR HIGHWAY PLAN

FY - 2010 THRU FY - 2012

DESCRIPTION

COUNTY

ITEM NO. & PARENT NO.

ROUTE LENGTH

BULLITT KY-245 WIDEN KY-245 FROM BURNHEIM FOREST TO THE COMMUNITY COLLEGE. FUNDING PHASE YEAR AMOUNT 05 8509.00 (08CCN)(10CCR) Parent No.: STP 2012 \$4,000,000 C Milepoints: From:4.2 To: 6.297 2008 05 . 8509.00 Purpose and Need: RELIABILITY / MINOR WIDENING(O) Total \$4,000,000 US-231 1.700 WIDEN AND PROVIDE A 3-LANE CURVE AND GUTTER ON US 231 FROM THE BUTLER FUNDING PHASE YEAR AMOUNT 2002 03 \_ 115.00 NATCHER PARKWAY TO BELL STREET IN DOWNTOWN MORGANTOWN. Parent No.:  $\mathbf{c}$ 2012 \$8,940,000 (04CCR)(06CCR) (10CCR) 2002 03 . 115.00 Milepoints: From: 8.947 To: 10.683 Total \$8,940,000 Purpose and Need: RELIABILITY / MAJOR WIDENING(O) KY-269 OPERATION OF REED'S FERRY AT LOGANSPORT. FUNDING PHASE YEAR AMOUNT BUTLER 2010 03 125.06 Milepoints: From:1.544 To: 1.644 Parent No.: SP 2011 \$157,200 Purpose and Need: RELIABILITY / FERRY OPERATION(P) 2010 03 . 125.06 Total \$157,200 BUTLER KY-269 OPERATION OF REED'S FERRY AT LOGANSPORT. FUNDING PHASE YEAR AMOUNT 2010 03 \_ 125.07 Milepoints: From:1.544 To: 1.644 Parent No.: C 2012 \$157,200 Purpose and Need: RELIABILITY / FERRY OPERATION(P) 2010 03 . 125.07 Total \$157,200 REEDS FERRY BARGE REPLACEMENT - CONSTRUCT NEW FERRY BOAT. KY-269 FUNDING PHASE BUTLER 2008 03 \_ 157.00 YEAR AMOUNT Milepoints: From:1.544 To: 1.644 Parent No.: FS C 2010 \$300,000 Purpose and Need: RELIABILITY / FERRY OPERATION(P) 2008 03 \_ 157.00 Total \$300,000 KY-340 .100 REPLACE BRIDGE ON KY-340 (MP 7.120) OVER BR OF E PRONG INDIAN CAM; 1.0 MI BUTLER FUNDING PHASE YEAR 2010 1072.00 AMOUNT NORTH OF JCT KY 79; (STRUCTURALLY DEFICIENT, SR=44.3) 016B00041N Parent No.: RRY n 2012 \$120,000 03 . 1072.00 2010 Milepoints: From: 7.07 To: 7.17 Total \$120,000 Purpose and Need: RELIABILITY / BRIDGE REPLACEMENT(P) WN-9007 6.200 INTERMEDIATE OVERLAY ON WILLIAM NATCHER PARKWAY NB & SB FROM US-FUNDING PHASE YEAR BUTLER 2006 2023.00 AMOUNT 231 (MP 26.42) TO GREEN RIVER BRIDGE (MP 32.644).(10CCR) Parent No.: SB2 C 2011 \$6,450,000 Milepoints: From:26.42 To: 32.644 2006 03 \_ 2023.00 Purpose and Need: RELIABILITY / PAVEMENT REHAB-PRK(P) Total \$6,450,000 KY-1117 LANDSLIDE REPAIR ON KY-1117 FROM 0.72 MILE SOUTHEAST OF MINING CITY, BUTLER FUNDING PHASE YEAR AMOUNT 2002 0.3 5004.00 SOUTHEASTERLY 1.0 MILE. (2002BOPC)(10CCR) Parent No.: SPP D 2011 \$110,000 Milepoints: From:8 To: 9 1998 99 5006.00 Purpose and Need: RELIABILITY / LANDSLIDE REPAIR(P) SP R 2011 \$60,000 SP U 2011 \$60,000 SP 2012 \$1,170,000 Total \$1,400,000 US-231 CONSTRUCT TURN LANES IN BOTH DIRECTIONS AND INSTALL PROPER BUTLER 03 \_ 8503.00 FUNDING PHASE YEAR AMOUNT LIGHTING AT THE INTERSECTION OF US-231/KY-70 ON TO BOAT FACTORY ROAD. Parent No.: STP \$650,000 R 2010 (08CCN)(10CCR) 03 . 8503.00 2008 Milepoints: From:11.336 To: 11.52 STP U 2010 \$650,000 Purpose and Need: SAFETY / SAFETY-HAZARD ELIM(P) STP C 2011 \$1,000,000 Total \$2,300,000

FY - 2010 THRU FY - 2012

COUNTY ITEM NO. & PARENT NO. ROUTE LENGTH DESCRIPTION FUND-SCHEDULING INFORMATION BUTLER KY-369 OPERATION OF THE ROCHESTER FERRY BY THE BUTLER AND OHIO COUNTY FUNDING PHASE YEAR AMOUNT 03 8504.00 FERRY AUTHORITY, (08CCN) Parent No.: SP 2010 \$262,000 C Milepoints: From:.526 To: .626 03 . 8504.00 2008 Purpose and Need: RELIABILITY / FERRY OPERATION(P) Total \$262,000 KY-369 OPERATION OF THE ROCHESTER FERRY BY THE BUTLER AND OHIO COUNTY BUTLER FUNDING PHASE YEAR AMOUNT 2010 03 \_ 8504.01 FERRY AUTHORITY. Parent No.:  $\mathbf{c}$ 2011 \$157,200 Milepoints: From: 5.26 To: 6.26 2010 03 . 8504.01 Purpose and Need: RELIABILITY / FERRY OPERATION(P) Total \$157,200 OPERATION OF THE ROCHESTER FERRY BY THE BUTLER AND OHIO COUNTY BUTLER 2010 03 . 8504.02 KY-369 FUNDING PHASE YEAR AMOUNT FERRY AUTHORITY. Parent No.: SP C 2012 \$157,200 Milepoints: From: 5.26 To: 6.26 2010 03 \_ 8504.02 Purpose and Need: RELIABILITY / FERRY OPERATION(P) Total \$157,200 RELOCATION OF US-641 PHASE II FROM FREDONIA TO I-24 AT THE WESTERN US-641 FUNDING PHASE YEAR CALDWELL 01 \_ 187.50 AMOUNT KENTUCKY PARKWAY. (06CCN) LYON Parent No.: SP D 2010 \$3,120,000 Milepoints: From: To: 2006 01 . 187.50 SP R 2010 \$6,300,000 Milepoints: From: To: SP U 2012 \$3,380,000 Purpose and Need: RELIABILITY / RELOCATION(O) Total \$12,800,000 KY-139 .600 RECONSTRUCT SUBSTANDARD CURVES @ ROCK SPRINGS HILL(10CCR) FUNDING PHASE YEAR CALDWELL . 141.00 AMOUNT 02 2000 Milepoints: From:7.573 To: 8.173 Parent No.: SP 2010 \$520,000 Purpose and Need: SAFETY / SAFETY(P) 2000 02 . 141.00 SP 2011 \$610,000 SP U 2011 \$470,000 SP 2012 \$2,440,000 Total \$4,040,000 NEW CONNECTOR FROM HOPKINSVILLE ROAD (KY-91) TO WILSON WAREHOUSE CALDWELL 2002 2.400 FUNDING PHASE YEAR AMOUNT 02 \_ 153.00 ROAD (KY-293) NORTHEAST OF PRINCETON (TO BE LET WITH 2-Parent No.: SP R 2010 \$2,320,000 193.00)(06CCR).(10CCR) 2002 02 . 153.00 Milepoints: From: SP  $\mathbf{U}$ 2010 \$1,690,000 Purpose and Need: RELIABILITY / NEW ROUTE(O) SP  $\mathbf{c}$ 2012 \$14,100,000 Total \$18,110,000 SOUTHERN CONNECTOR FROM KY 139 TO KY 91, CALDWELL COUNTY. (TO BE FUNDING PHASE YEAR CALDWELL AMOUNT 2004 02 193.00 LET WITH 2-153.00)(2005HPP-KY162) Parent No.: HPP С 2010 \$899,900 2004 02 . 193.00 Milepoints: From: To: Total \$899,900 Purpose and Need: RELIABILITY / NEW ROUTE(O) US-641 MODIFY HORIZONTAL AND VERTICAL ALIGNMENT ON US-641 0.1MI NORTH JCT. .100 FUNDING PHASE YEAR CALDWELL 2004 02 901.00 AMOUNT KY-902 AT FREDONIA. (2004BOPC) Parent No.: HES 2010 \$60,000 Milepoints: From:3.15 To: 3.3 99 . 354.07 HES U 2010 Purpose and Need: SAFETY / SAFETY-HAZARD ELIM(P) \$50,000 HES  $\mathbf{c}$ 2011 \$300,000 Total \$410,000

COUNTY	ITEM NO. & PARENT NO	). ROUTE	LENGT	H DESCRIPTION	FUND-SCHEDULING INFORMATION	
CALDWELL	2004 02 . 1063.00 Parent No.: 2004 02 . 1063.00	KY-139	.100	REPLACE 3 BRIDGES AND APPROACHES ON KY-139 NORTH OF KY-70 OVER FORK OF DONALDSON CREEK (B04)(B05) AND OVER DONALDSON CREEK (B06). (SR = 25.5, 25.5 & 24.1 RESPECTIVELY): (017B00004N) Milepoints: From:19.856 To: 20.305 Purpose and Need: RELIABILITY / BRIDGE REPLACEMENT(P)	BRO R 2010 BRO U 2010 BRO C 2011	\$200,000 \$190,000 \$3,200,000 \$3,590,000
CALDWELL	2004 02 . 8200.00 Parent No.: 2004 02 . 8200.00	KY-139	.100	REPLACE BRIDGE OVER DRY CREEK AT MP 5.513 (BRIDGE # BOOO35). (04CCN)(FUNDING CHANGED TO 'SP' DUE TO NOT QUALIFYING FOR FEDERAL-AID BRIDGE REPLACEMENT FUNDS)(SR-67.5)(08CCR): (017B00035N)  Milepoints: From:5.513 To: 5.525  Purpose and Need: RELIABILITY / BRIDGE REPLACEMENT(P)	FUNDING PHASE YEAR A SPB C 2010 Total	\$550,000 \$550,000
CALLOWAY	2000 01 . 271.01 Parent No.: 2000 01 . 271.01	KY-121	.750	5-LANE KY-121 FROM US-641 TO COLDWATER ROAD IN MURRAY,(2008BOPP)(08CCR)(10CCN) Milepoints: From:14.075 To: 15.133 Purpose and Need: RELIABILITY / RECONSTRUCTION(O)	SPB C 2010	\$4,700,000 \$4,700,000
CALLOWAY	2008 01 . 271.10 Parent No.: 2000 01 . 271.01	KY-121	.529	5-LANE KY-121 FROM US-641 TO 16TH STREET IN MURRAY. (PRIORITY SECTION 1) (SEE 1-271.01 FOR D.R, AND U PHASES)(08CCR)(08BOPC).  Milepoints: From:14.075 To: 14.604  Purpose and Need: RELIABILITY / RECONSTRUCTION(O)	SPB C 2010	AMOUNT \$2,750,000 \$2,750,000
CALLOWAY	2000 01 . 314.10 Parent No.: 1996 01 . 314.00	US-641	1.000	MAJOR WIDENING FROM TENN. STATE LINE TO MURRAY PRIORITY SECTION 1; FROM CLARKS RIVER BRIDGE, NORTH 1.0 MILE TO EXISTING 4-LANE. Milepoints: From: 5.666 To: 6.666 Purpose and Need: RELIABILITY / MAJOR WIDENING(O)	SP U 2011 : SP C 2012 :	AMOUNT \$2,170,000 \$7,880,000 10,050,000
CALLOWAY	2010 01 . 1132.00 Parent No.: 2010 01 . 1132.00	KY-893	.100	REPLACE BRIDGE ON KY-893 (MP 22.915) OVER MCCULLOUGH FORK; 4.0 MI EAST OF JCT US 641; (STRUCTURALLY DEFICIENT, SR=11.9) 018B00080N  Milepoints: From:22.865 To: 22.965  Purpose and Need: RELIABILITY / BRIDGE REPLACEMENT(P)		AMOUNT \$120,000 \$120,000
CALLOWAY	2010 01 . 1136.00 Parent No.: 2010 01 . 1136.00	CR-1464	.100	REPLACE BRIDGE ON CR-1464 (MP 0.138) OVER BRANCH- CANEY CREEK; .15 MI N OF JCT CR 5412; (STRUCTURALLY DEFICIENT, SR=37.9) 018C00107N Milepoints: From:.088 To:.188 Purpose and Need: RELIABILITY / BRIDGE REPLACEMENT(P)	FUNDING PHASE YEAR A BRZ D 2012 Total	\$200,000 \$200,000
CALLOWAY	2008 01 . 8502.00 Parent No.: 2008 01 . 8502.00	-		CITY OF MURRAY BUSINESS LOOP FROM GLENDALE TO INDUSTRIAL ROAD. (08CCN)(10CCR) Milepoints: From: To: Purpose and Need: RELIABILITY / NEW ROUTE(O)	STP         R         2011           STP         U         2011           SPP         C         2012	\$1,110,000 \$1,690,000 \$3,510,000 \$6,310,000
CAMPBELL	2004 06 . 183.00 Parent No.: 2004 06 . 183.00	I-471		STUDY AND REHABILITATE THE I-471 CORRIDOR, CAMPBELL COUNTY, KENTUCKY. (SEE ALSO 6-8104.00)(2005HPP-KY120)  Milepoints: From:0 To: 5.016  Purpose and Need: RELIABILITY / RECONSTRUCTION(O)	HPP C 2010	AMOUNT \$1,439,839 \$1,439,839

## KENTUCKY TRANSPORTATION CABINET SIX YEAR HIGHWAY PLAN

FY - 2010 THRU FY - 2012

DESCRIPTION

COUNTY

ITEM NO. & PARENT NO.

ROUTE LENGTH

PROVIDE TURN LANE ON KY-8 AT KY-1998 EAST OF FT. THOMAS. (06CCR)(08CCR) KY-8 .100 FUNDING PHASE YEAR AMOUNT CAMPBELL 2006 06 \_ 224.00 Milepoints: From: 8.978 To: 9.215 Parent No.: SPB \$1,170,000 C 2010 Purpose and Need: SAFETY / SAFETY(P) 2006 06 \_ 224.00 Total \$1,170,000 KY-536 3.500 EXTEND PROPOSED POND CREEK ROAD FROM US-27 TO AA HIGHWAY VIA CAMPBELL FUNDING PHASE YEAR AMOUNT 1996 06 352.00 PORTION OF KY 10/KY 1997 CORRIDOR (NEW KY-536)(04CCN) Parent No.: SP 2010 \$4,970,000 Milepoints: From: To: . 352.00 SP U Purpose and Need: RELIABILITY / NEW ROUTE(O) 2010 \$5,430,000 Total \$10,400,000 REPLACE BRIDGE AND APPROACHES ON DODSWORTH LANE OVER DUCK CREEK CAMPBELL 1062.00 CR-1316 .100 FUNDING PHASE YEAR AMOUNT 2004 06 (C29) 0.1 MILE SOUTHEAST JCT. KY-8. (SR=13.6): (019C00029N) Parent No.: BRZ C 2010 \$1,000,000 Milepoints: From:1.186 To: 1.192 . 1062.00 2004 06 Purpose and Need: RELIABILITY / BRIDGE REPLACEMENT(P) Total \$1,000,000 PHASE KY-1996 .100 REPLACE BRIDGE ON KY-1996 (MP 0.259) OVER STEVENS BRANCH; .75 MI WEST FUNDING YEAR CAMPBELL 2010 06 1072.00 AMOUNT OF JCT KY 10; (STRUCTURALLY DEFICIENT, SR=19.9) 019B00013N Parent No.: BRX D 2012 \$120,000 2010 1072.00 06 Total \$120,000 Milepoints: From:.209 To: .309 Purpose and Need: RELIABILITY / BRIDGE REPLACEMENT(P) CS-1193 REPLACE BRIDGE ON CS-1193 (MP 0.783) OVER TAYLOR CREEK; 1.0 MI N. JCT KY CAMPBELL FUNDING PHASE YEAR AMOUNT 2010 06 1076.00 1120: (STRUCTURALLY DEFICIENT, SR=31.7) 019C00063N Parent No.: BRZ D 2012 \$140,000 Milepoints: From:.733 To: .833 2010 . 1076.00 Purpose and Need: RELIABILITY / BRIDGE REPLACEMENT(P) Total \$140,000 CAMPBELL KY-9 KY-9 RECONSTRUCTION ALONG A NEW ROUTE FROM MP 21.643 TO KY-8 NEAR FUNDING PHASE YEAR AMOUNT 2004 06 8101.01 THE 4TH STREET BRIDGE. (02CCN)(2004BOPC)(08CCR)(10CCR) Parent No.: SB2 2010 \$10,500,000 Milepoints: From: 2002 06 . 8101.00 Purpose and Need: RELIABILITY / NEW ROUTE(O) SPB C 2011 \$9,200,000 Total \$19,700,000 KY-9 KY 9 EXTENSION, CAMPBELL COUNTY, (2006KYD)(SEE 6-8101.01 FOR "SP" FUNDING PHASE YEAR CAMPBELL 8101.02 AMOUNT COMPONENT) Parent No.: KYD C 2012 \$344,520 Milepoints: From: To: 2004 8101.02 Purpose and Need: RELIABILITY / NEW ROUTE(O) Total \$344,520 KY-2345 .650 RECONSTRUCT KY-2345 (JOHN'S HILL ROAD) FROM MP 0.615 TO MP 1.263 CAMPBELL FUNDING PHASE YEAR AMOUNT 2002 06 8103.00 INCLUDING REROUTING UNIVERSITY DRIVE FROM NUNN DRIVE TO KY-2345. Parent No.: SPB С 2010 \$4,160,000 (02CCN)(2006BOPP)(08CCR) 2002 . 8103.00 Milepoints: From:.615 To: 1.263 Total \$4,160,000 Purpose and Need: RELIABILITY / RECONSTRUCTION(O) I-471 .100 CONSTRUCT NEW I-471 SOUTHBOUND OFF-RAMP AT KY-8 (SEE ALSO 6-183.00). FUNDING PHASE YEAR CAMPBELL 2002 06 8104.00 AMOUNT (02CCN)(06CCN) Parent No.: SP R 2010 \$2,440,000 Milepoints: From:4.722 To: 4.822 2002 8104.00 Purpose and Need: RELIABILITY / NEW ROUTE(O) Total \$2,440,000

COUNTY	ITEM NO. & PARENT NO.	ROUTE	LENGTH	DESCRIPTION	EI	ND SCHEDI	JLING INFORMATIO	w
COUNTY	HEWING. & PARENT NO.	ROUTE	LENGIH	DESCRIPTION	FC	ND-SCHEDO	LING INFORMATIC	)N
CAMPBELL	2004 06 8105.01 Parent No.:	I-275		TRANSPORTATION IMPROVEMENTS TO AA-I-275 CONNECTOR, CAMPBELL COUNTY. (2005HPP-KY155)(SEE 6-8105.00 FOR "KYD" COMPONENT)(06CCR)(10CCR)	FUNDING	PHASE C	YEAR	AMOUNT
	2004 06 . 8105.01			Milepoints: From: To: Purpose and Need: RELIABILITY / NEW ROUTE(O)	НРР	Tota	2011 I	\$5,399,40 \$5,399,40
CAMPBELL	2004 06 _ 8105.02	1-275		TRANSPORTATION IMPROVEMENTS TO AA-I-275 CONNECTOR, CAMPBELL COUNTY. (2005HPP-KY166)(SEE 6-8105.00 FOR "KYD" COMPONENT)  Milepoints: From: To: Purpose and Need: RELIABILITY / NEW ROUTE(O)	FUNDING	PHASE	YEAR	AMOUNT
	Parent No.: 2004 06 _ 8105.02				НРР	C Tota	2010 1	\$7,249,11 \$7,249,112
CAMPBELL	2004 06 _ 8105.03	No.:	С К М	CONSTRUCT NEW TECHNOLOGY TRIANGLE ACCESS ROAD, CAMPBELL COUNTY, KENTUCKY. (2005HPP-KY126)(2006BOPC).(10CCR)  Milepoints: From: To: Purpose and Need: RELIABILITY / NEW ROUTE(O)	FUNDING	PHASE	YEAR	AMOUNT
	Parent No.: 2004 06 _ 191.00				НРР	C Tota	2011 I	\$1,439,83 \$1,439,839
CARROLL	2002 06 _ 990.00	KY-47	.200 KY IN Mi	KY 47 FROM MP 0.0 TO MP 0.1 @ KY 36 & KY 467, RECONSTRUCT RR CROSSING & IMPROVE SIGHT DISTANCE (B/C=2.5) (D-DISTRICT,C-CONTRACTOR) (2002BOP) Milepoints: From:0 To:.1 Purpose and Need: SAFETY / SAFETY-HAZARD ELIM(P)	FUNDING	PHASE	YEAR	AMOUNT
	Parent No.: 2004 99 <u>.</u> 354.07				HES HES	R U C	2010 2010 2010	\$160,00 \$110,00 \$280,00
					HES	Tota		\$550,000
CARROLL GALLATIN	2006 06 _ 8002.10 Parent No.:	US-42	4)( Mil Mi	WIDEN FOUR MILE ROAD TO WEST GHENT CITY LIMIT. (SECTION 4)(2006BOPC)(00CCN)(10CCR) Milepoints: From:9.9 To: 13.2 Milepoints: From:0 To: 3.156 Purpose and Need: RELIABILITY / MINOR WIDENING(O)	FUNDING SPP	PHASE D	YEAR 2012	AMOUNT \$800,00
l	2000 06 _ 8002.00				SPP SPP	R U	2012 2012	\$500,00 \$850,00
					SPP	C Tota	2012 I	\$7,100,00 \$9,250,00
CARROLL	2000 06 _ 8002.20 Parent No.:		(S M	WIDEN FROM THE WEST GHENT CITY LIMIT TO THE EAST GHENT CITY LIMIT. (SECTION 5)(2006BOPC)(00CCN) Milepoints: From:13.2 To: 15.1 Purpose and Need: RELIABILITY / MINOR WIDENING(O)	FUNDING	PHASE	YEAR 2010	AMOUNT
	2000 06 . 8002.00				SP SP SP	D R U	2010 2011 2011	\$800,00 \$1,500,00 \$700,00
					SP	C Tota	2011 I	\$7,500,00 \$10,500,000
CARROLL	2008 06 _ 8408.00	KY-36	Mi	REPLACE THE BRIDGE AND APPROACH ON KY-36 OVER LOCUST CREEK. (08HCN)  Milepoints: From: 4.952 To: 4.992  Purpose and Need: SAFETY / SAFETY(P)	FUNDING	PHASE	YEAR	AMOUNT
	Parent No.: 2008 06 _ 8408.00				SPB SPB	D R	2010 2010	\$650,00 \$200,00
					SPB SPB	U C	2010 2010	\$350,00 \$3,500,00
						Tota	ıl .	\$4,700,000
CARROLL	2008 06 _ 8408.01 Parent No.:	KY-36	.040	LOCUST CREEK BRIDGE REPLACEMENT (AT HWY 36 WEST), CARROLL COUNTY. REPLACE THE BRIDGE AND APPROACH ON KY-36 OVER LOCUST CREEK. (08BOPC)  Milepoints: From:4.952 To:4.992 Purpose and Need: SAFETY / SAFETY(P)	FUNDING KYD	PHASE D	YEAR 2010	AMOUNT \$95,00
	2008 06 - 8408.00	06 - 8408.00				Tota	ı	\$95,000

FY - 2010 THRU FY - 2012

COUNTY ITEM NO. & PARENT NO. ROUTE LENGTH DESCRIPTION FUND-SCHEDULING INFORMATION CARTER KY-7 .980 KY1/7 (CAROL MALONE BLVD.) WIDENING FROM LITTLE SANDY RIVER BRIDGE FUNDING PHASE YEAR AMOUNT 1998 09 \_ 144.00 TO ACADEMIC PARKWAY. (08CCR) Parent No.: SPB 2010 \$2,600,000 C Milepoints: From:10.318 To: 10.865 09 \_ 144.00 Purpose and Need: RELIABILITY / MAJOR WIDENING(O) Total \$2,600,000 US-60 .100 REPLACE BRIDGE ON US-60 (MP 26.312) OVER UPPER STINSON CREEK: 1.5 MI E OF CARTER \_ 1072.00 FUNDING PHASE YEAR AMOUNT 2010 09 E-JCT KY 1; (STRUCTURALLY DEFICIENT, SR=29.6) 022B00064N Parent No.: BRO D 2010 \$210,000 2010 . 1072.00 Milepoints: From:26.262 To: 26.362 BRO 2012 R \$200,000 Purpose and Need: RELIABILITY / BRIDGE REPLACEMENT(P) BRO U 2012 \$100,000 Total \$510,000 REPLACE BRIDGE ON US-60 (MP 4.111) OVER TYGARTS CREEK; .75 MI E OF JCT KY US-60 CARTER .100 FUNDING PHASE YEAR 2010 09 1075.00 AMOUNT 1662; (STRUCTURALLY DEFICIENT, SR=47) 022B00037N Parent No.: BRO 2012 \$150,000 09 . 1075.00 2010 Milepoints: From:4.061 To: 4.161 Total \$150,000 Purpose and Need: RELIABILITY / BRIDGE REPLACEMENT(P) KY-2 1.000 LANDSLIDE REPAIR ON KY-2 FROM 2.0 MILES NORTHWEST JCT. US-60 AT OLIVE FUNDING PHASE YEAR CARTER 2002 09 5010.00 AMOUNT HILL TO JCT, KY-59, (2002BOPC) Parent No.: SP 2010 \$210,000 Milepoints: From:2 To: 3.093 1998 99 . 5006.00 Purpose and Need: RELIABILITY / LANDSLIDE REPAIR(P) SP C 2011 \$220,000 Total \$430,000 KY-1 PHASE SAFETY IMPROVEMENTS AT THE EAST CARTER HIGH SCHOOL. (06CCN)(08CCR) FUNDING YEAR CARTER 2006 09 8311.00 AMOUNT Milepoints: From:10.08 To: 10.18 Parent No.: SPB R 2010 \$110,000 Purpose and Need: SAFETY / SAFETY(P) 2006 09 . 8311.00 SPB U \$110,000 2010 SPB C 2010 \$820,000 Total \$1,040,000 US-127 .600 FUNDING RECONSTRUCT CURVE ON US-127 AT DUNNVILLE. (02CCR)(04CCR) (10CCR) PHASE YEAR AMOUNT CASEY 1998 08 . 164.00 Milepoints: From: 2.7 To: 3.3 Parent No.: SP R 2010 \$735,000 Purpose and Need: RELIABILITY / RECONSTRUCTION(O) . 164.00 SP U 2010 \$425,000 SP  $\mathbf{C}$ 2012 \$3,140,000 Total \$4,300,000 KY-1649 1.000 CORRECT HORIZONTAL CURVATURE AND IMPROVE VERTICAL GRADE ON KY-CASEY FUNDING PHASE YEAR AMOUNT 273.00 2004 08 1649 FROM KY-70, SOUTHEAST 1.0 MILE. (04CCR)(06CCR)(08CCR) Parent No.: SPB C 2010 \$6,470,000 Milepoints: From:0 To: 1 \_ 273.00 2004 08 Purpose and Need: SAFETY / SAFETY(P) Total \$6,470,000 KY-501 .100 REPLACE BRIDGE OVER STRONG BRANCH (B54) 3.7 MI SW OF JCT. KY-1649. FUNDING PHASE YEAR AMOUNT CASEY 2002 . 1026.00 (SR=47.8): (023B00054N) Parent No.: BRX 2010 \$320,000 C Milepoints: From:5.212 To: 5.218 2002 08 . 1026.00 Purpose and Need: RELIABILITY / BRIDGE REPLACEMENT(P) Total \$320,000

## KENTUCKY TRANSPORTATION CABINET SIX YEAR HIGHWAY PLAN

FY - 2010 THRU FY - 2012

DESCRIPTION

COUNTY

ITEM NO. & PARENT NO.

ROUTE LENGTH

US-127 .100 CONSTRUCT TURNING LANE IN FRONT OF THE NEW AG EXPO CENTER. FUNDING PHASE YEAR AMOUNT CASEY 2006 08 8300.00 (06CCN)(08CCR) Parent No.: SPB \$270,000 R 2010 Milepoints: From:13.1 To: 13.2 08 . 8300.00 Purpose and Need: RELIABILITY / MINOR WIDENING(O) SPR U 2010 \$320,000 SPB  $\mathbf{C}$ 2010 \$260,000 Total \$850,000 CHRISTIAN US-41A E.T. BREATHITT (PENNYRILE) PARKWAY EXTENSION SECTION 1A; FUNDING PHASE YEAR AMOUNT 2004 02 \_ 100.20 RECONSTRUCT US-41A FROM CLINIC DRIVE (INCLUDING CLINIC DR Parent No.: NH C 2012 \$8,660,000 RECONSTRUCTION) TO NORTH ENTRANCE OF THE MALL. 2000 02 \_ 100.10 (2004BOPC)(CONSTRUCT SEQUENCE 3) Total \$8,660,000 Milepoints: From:13.19 To: 13.668 Purpose and Need: RELIABILITY / NEW ROUTE(O) KY-1682 4.000 EXTEND KY-1682 FROM THE E.T. BREATHITT PARKWAY TO US-68/KY-80 EAST OF FUNDING PHASE YEAR CHRISTIAN 2000 02 . 136.00 AMOUNT HOPKINSVILLE (HOPKINSVILLE NORTHEAST BYPASS). Parent No.: SP 2010 \$2,710,000 Milepoints: From: To: 2000 02 . 136.00 Purpose and Need: RELIABILITY / NEW ROUTE(O) Total \$2,710,000 RECONSTRUCT THE KY 115/KY 911 INTERSECTION IN OAK KY-115 .100 CHRISTIAN FUNDING PHASE YEAR 2002 02 \_ 156.00 AMOUNT GROVE.(03KYDN)(04KYD-KY074)(05KYD) ("KYD" FUNDS NOT AVAILABLE FOR Parent No.: TOTAL CONSTRUCTION COST OF 2.7 MILLION)(10CCR) STP 2012 \$3,000,000 2002 02 \_ 156.00 Milepoints: From:1.2 To: 1.3 Total \$3,000,000 Purpose and Need: SAFETY / SAFETY(P) CR-1150 1.100 FORT CAMPBELL COLE ROAD WIDENING, KENTUCKY. (ADDITIONAL AMOUNT FUNDING PHASE YEAR CHRISTIAN 02 . 174.01 AMOUNT NEEDED TO SUPPLEMENT "KYD" FUNDS TO COVER COST)(10CCR) Parent No.: STP 2011 \$3,000,000 Milepoints: From:0 To: .884 2004 02 \_ 174.00 Purpose and Need: RELIABILITY / RECONSTRUCTION(O) Total \$3,000,000 KY-107 INTERSECTION IMPROVEMENT AT KY-107 AND KOFFMAN DRIVE JUST SOUTH OF CHRISTIAN FUNDING PHASE YEAR 2006 02 203.00 AMOUNT COUNTRY CLUB LANE IN HOPKINSVILLE. (2006BOPC) Parent No.: CM2010 \$240,000 Milepoints: From:16.9 To: 17 2000 99 \_ 219.05 Purpose and Need: RELIABILITY / CONGESTION MITIGTN(O) CMU 2010 \$550,000 CM $\mathbf{c}$ 2011 \$650,000 Total \$1,440,000 I-24 .100 CHRISTIAN MODIFY I-24/US-41A INTERCHANGE @ FORT CAMPBELL (PE & ENV SHOWN FUNDING PHASE YEAR AMOUNT 1996 02 \_ 213.00 UNDER 2-311.00) Parent No.: \$450,000 IM 2010 Milepoints: From:85.183 To: 85.902 1996 02 . 213.00 Purpose and Need: ECONOMIC DEVELOPMENT / I-CHANGE RECONST(O) IM U 2010 \$170,000 IM C 2011 \$1,630,000 Total \$2,250,000 US-41A 7.800 MODERNIZE US-41A FROM I-24 TO LOVERS LANE BY ADDING SHOULDERS AND FUNDING PHASE YEAR AMOUNT CHRISTIAN 2004 02 \_ 311.10 TURN LANES. (PRIORITY SECTION)(08CCR)(10CCR) Parent No.: \$2,210,000 SPR R 2010 Milepoints: From:4.427 To: 12.157 02 \_ 311.01 SPB U 2010 Purpose and Need: SAFETY / SAFETY(P) \$7,670,000 SPP  $\mathbf{C}$ 2012 \$15,750,000 Total \$25,630,000

## KENTUCKY TRANSPORTATION CABINET SIX YEAR HIGHWAY PLAN

FY - 2010 THRU FY - 2012

DESCRIPTION

COUNTY

ITEM NO. & PARENT NO.

ROUTE LENGTH

FUNDING PHASE CHRISTIAN US-41A CORRIDOR MOBILITY IMPROVEMENTS TO US-41A BETWEEN LOVERS LANE AND YEAR AMOUNT 02 . 311.20 SIVLEY ROAD.(10CCR) Parent No.: SPP 2011 \$790,000 R Milepoints: From:12.157 To: 13.19 02 . 311.01 Purpose and Need: SAFETY / SAFETY(P) SPP  $\mathbf{U}$ 2011 \$840,000 SP  $\mathbf{C}$ 2012 \$5,850,000 Total \$7,480,000 CHRISTIAN CS-1007 .100 REPLACE BRIDGE AND APPROACHES ON CS-1007 OVER SOUTH FORK OF LITTLE FUNDING PHASE YEAR AMOUNT 2004 02 . 1068.00 RIVER (C80). (SR=23.5)(08CCR): (024C00080N) Parent No.: BRZ R 2010 \$140,000 Milepoints: From:.25 To: .35 2004 02 \_ 1068.00 Purpose and Need: RELIABILITY / BRIDGE REPLACEMENT(P) BRZ U 2010 \$120,000 BRZ \$580,000 2010 Total \$840,000 CHRISTIAN KY-189 STABILIZE KY-189 FOR 3 MILES NEAR MORMON CHURCH. (08CCN)(10CCR) FUNDING PHASE YEAR AMOUNT 8503.00 2008 02 Milepoints: From: Parent No.: \$150,000 SPB D 2010 Purpose and Need: SAFETY / SAFETY-HAZARD ELIM(P) 02 . 8503.00 2008 SB2 R 2010 \$100,000 U 2010 \$600,000 SB2 SPP  $\mathbf{C}$ 2012 \$950,000 Total \$1,800,000 CHRISTIAN EXTEND LOVERS LANE AND MAKE SAFETY IMPROVEMENTS. (08CCN)(10CCR) FUNDING PHASE YEAR AMOUNT 2008 02 \_ 8505.00 Milepoints: From: Parent No.: STP 2011 C \$3,300,000 Purpose and Need: RELIABILITY / NEW ROUTE(O) 2008 02 \_ 8505.00 Total \$3,300,000 CHRISTIAN EXTEND MURRAY STATE UNIVERSITY'S JAMES E. BRUCE CONVENTION CENTER 8509.00 FUNDING PHASE YEAR AMOUNT 2008 02 DRIVE. (08CCN) Parent No.: SPR C 2010 \$373,000 Milepoints: From: To: 2008 02 8509.00 Purpose and Need: RELIABILITY / NEW ROUTE(O) Total \$373,000 PROVIDE PROPER LIGHTING AT THE INTERSECTION OF KY-800 AND THE NED KY-800 .385 CHRISTIAN 2010 02 . 8630.00 FUNDING PHASE YEAR AMOUNT BREATHITT PARKWAY. (10CCN) Parent No.: SB2  $\mathbf{c}$ 2012 \$500,000 Milepoints: From: 7.639 To: 8.024 2010 02 . 8630.00 Purpose and Need: SAFETY / I-CHANGE LIGHTING(P) Total \$500,000 2.600 I-64 LEXINGTON-CATLETTSBURG; WIDEN I-64 TO 6-LANES FROM KY-1958 (VAN FUNDING PHASE YEAR CLARK AMOUNT 2000 07 33.00 METER ROAD) TO THE MOUNTAIN PARKWAY. (SEE 7-33.01 & 7-33.02 FOR Parent No.: NH R 2010 \$350,000 SUPPLEMENTAL IM & NH FUNDING FOR C PHASE)(08CCR)(10CCR) 07 . 33.00 Milepoints: From:95.1 To: 97.675 NH U 2010 \$2,820,000 Purpose and Need: RELIABILITY / MAJOR WIDENING(O) IM  $\mathbf{C}$ 2010 \$32,000,000 Total \$35,170,000 LEXINGTON-CATLETTSBURG; WIDEN I-64 TO 6-LANES FROM KY-1958 (VAN I-64 2.600 FUNDING PHASE YEAR CLARK AMOUNT 2000 07 . 33.01 METER ROAD) TO THE MOUNTAIN PARKWAY. (IM SHARE)(08CCR) Parent No.: IM U 2010 \$1,690,000 Milepoints: From:95.1 To: 97.675 2000 07 . 33.01 Purpose and Need: RELIABILITY / MAJOR WIDENING(O) Total \$1,690,000

COUNTY	ITEM NO. & PARE	NT NO. ROUTE	LENGTH	DESCRIPTION	F	FUND-SCHEDULING INFORMATION				
CLARK	2010 07 _ 11 Parent No.: 2010 07 _ 11		.100	REPLACE BRIDGE ON KY-974 (MP 10.924) OVER DRY FORK; .05 MI E-CR 1124 @ALLNSVL; (STRUCTURALLY DEFICIENT, SR=23.1) 025B00090N  Milepoints: From:10.874 To: 10.974  Purpose and Need: RELIABILITY / BRIDGE REPLACEMENT(P)	FUNDING BRX	PHASE D Total	YEAR 2012	AMOUNT \$140,000 \$140,000		
CLARK	2004 07 . 81 Parent No.: 2004 07 . 81		.100	CONSTRUCT KIDVILLE ROAD (KY 974) INTERCHANGE AT THE MOUNTAIN PARKWAY, CLARK COUNTY. (2005HPP-KY145)(SEE 7-8101.02 FOR SUPPLEMENTAL FUNDING COMPONENTS) Milepoints: From:10.531 To: 10.631 Purpose and Need: RELIABILITY / NEW INTERCHANGE(O)	FUNDING HPP	PHASE C Total	YEAR 2010	\$563,863 \$563,863		
CLARK	2004 07 . 81 Parent No.: 2004 07 . 81		.100	INTERCHANGE AT MOUNTAIN PARKWAY AND KY-974 (KIDDVILLE RD). (04CCN)(SEE 7-8101.01 FOR 2005HPP COMPONENT)(08CCR)(10CCR)  Milepoints: From:10.531 To: 10.631  Purpose and Need: RELIABILITY / NEW INTERCHANGE(O)	FUNDING NHG	PHASE C Tota	YEAR 2011	AMOUNT \$11,140,000 \$11,140,000		
CLARK	2006 07 . 83 Parent No.: 2006 07 . 83			WIDEN KY-89 WINCHESTER-IRVINE ROAD: SECTION FOUR FROM MILEPOST 5.02 TO MILEPOST 6.53. (06CCN)(08CCR)(10CCR) Milepoints: From: 5.02 To: 6.53 Purpose and Need: RELIABILITY / MAJOR WIDENING(O)	FUNDING SPB SPP	PHASE U C	YEAR 2010 2012	AMOUNT \$870,000 \$5,330,000 \$6,200,000		
CLARK	2006 07 <sub>2</sub> 83 Parent No.: 2006 07 <sub>2</sub> 83			WIDEN KY-89 WINCHESTER-IRVINE ROAD: SECTION EIGHT FROM MILEPOST 12.45 TO MILEPOST 14.32. (06CCN) Milepoints: From:12.45 To: 14.32 Purpose and Need: RELIABILITY / MAJOR WIDENING(O)	FUNDING SP SP SP	PHASE  R U C	YEAR 2010 2010 2012	\$1,260,000 \$1,560,000 \$3,600,000 \$6,420,000		
CLARK	2006 07 83  Parent No.: 2006 07 83			WIDEN KY-89 WINCHESTER-IRVINE ROAD: SECTION SEVEN FROM MILEPOST 10.09 TO MILEPOST 10.88. (06CCN) Milepoints: From:10.09 To: 10.88 Purpose and Need: RELIABILITY / MAJOR WIDENING(O)	FUNDING SP	PHASE D Total	YEAR 2010	AMOUNT \$440,000 \$440,000		
CLARK	2006 07 . 83 Parent No.: 2006 07 . 83		.400	WIDEN KY-89 WINCHESTER-IRVINE ROAD: SECTION SIX FROM MILEPOST 9.30 TO MILEPOST 9.69. (06CCN) Milepoints: From: 9.3 To: 9.69 Purpose and Need: RELIABILITY / MAJOR WIDENING(O)	FUNDING SP	PHASE D Total	YEAR 2010	AMOUNT \$220,000 \$220,000		
CLARK	2006 07 _ 83 Parent No.: 2006 07 _ 83		.500	WIDEN KY-89 WINCHESTER-IRVINE ROAD: SECTION FIVE FROM MILEPOST 7.02 TO MILEPOST 7.51. (06CCN) Milepoints: From: 7.02 To: 7.51 Purpose and Need: RELIABILITY / MAJOR WIDENING(O)	FUNDING SP	PHASE P Total	YEAR 2010	AMOUNT \$220,000 \$220,000		
CLARK	2006 07 . 83 Parent No.: 2006 07 . 83		1.200	WIDEN KY-89 WINCHESTER-IRVINE ROAD: SECTION THREE FROM MILEPOST 3.06 TO MILEPOST 4.28. (06CCN) Milepoints: From: 3.06 To: 4.28 Purpose and Need: RELIABILITY / MAJOR WIDENING(O)	FUNDING SP	PHASE D Total	YEAR 2010	AMOUNT \$550,000 \$550,000		

FY - 2010 THRU FY - 2012

COUNTY ITEM NO. & PARENT NO. ROUTE LENGTH DESCRIPTION FUND-SCHEDULING INFORMATION CLARK KY-89 1.000 WIDEN KY-89 WINCHESTER-IRVINE ROAD: SECTION TWO FROM MILEPOST 1.96 FUNDING PHASE YEAR AMOUNT 07 8311.00 TO MILEPOST 2.93, (06CCN) Parent No.: SP \$400,000 D 2010 Milepoints: From:1.96 To: 2.93 2006 07 \_ 8311.00 Purpose and Need: RELIABILITY / MAJOR WIDENING(O) Total \$400,000 KY-89 1.000 WIDEN KY-89 WINCHESTER-IRVINE ROAD: SECTION ONE FROM MILEPOST 0.96 CLARK FUNDING PHASE YEAR AMOUNT 2006 07 8312.00 TO MILEPOST 1.96. (06CCN) Parent No.: SP D 2010 \$570,000 Milepoints: From:.96 To: 1.96 2006 07 . 8312.00 Purpose and Need: RELIABILITY / MAJOR WIDENING(O) Total \$570,000 CONSTRUCT NEW ROUTE TO IMPROVE SAFETY AND REDUCE CONGESTION IN KY-1958 CLARK 2008 07 . 8401.00 FUNDING PHASE YEAR AMOUNT DOWNTOWN WINCHESTER AND PROVIDE ACCESS FROM RURAL HIGHWAYS Parent No.: SOUTH AND EAST OF DOWNTOWN WINCHESTER TO I-64 AND TO THE EXISTING SPP D 2010 \$3,041,600 2008 07 \_ 8401.00 WESTERN KY-1958 BYPASS. (08CCN)(10CCR) SP 2010 \$12,020,530 U SP 2011 \$10,198,400 Milepoints: From: To: SP 2012 \$29,561,900 Purpose and Need: RELIABILITY / NEW ROUTE(O) Total \$54,822,430 KY-9000 CONDUCT AN AREA SURVEY ON KY-9000 AND DIRECT FUND TO THE CLARK FUNDING PHASE YEAR AMOUNT CLARK 07 \_ 8406.00 COUNTY FISCAL COURT TO OVERSEE PROJECT. (08CCN) Parent No.: SP 2010 \$100,000 2008 07 . 8406.00 Milepoints: From: To: Total \$100,000 Purpose and Need: RELIABILITY / SCOPING STUDY(O) ERECT A FOUR-WAY TRAFFIC CONTROL SIGNAL AT THE INTERSECTION OF US-US-60 FUNDING PHASE CLARK YEAR AMOUNT 07 8410.00 60 AND BREEZE HILL DRIVE. (08CCN) Parent No.: SP C 2010 \$50,000 2008 07 . 8410.00 Milepoints: From:4.94 To: 4.97 Total \$50,000 Purpose and Need: SAFETY / SAFETY-HAZARD ELIM(P) PREPARE FEASIBILITY STUDY TO EVALUATE THE EXISTING I-64/MOUNTAIN CLARK I-64 FUNDING PHASE YEAR AMOUNT 8506.01 07 PARKWAY (KY9000) INTERCHANGE AND DETERMINE ANY NECESSARY Parent No.: UPGRADES OR RECONSTRUCTION TO ACCOMMODATE THE EXISTING AND NH 2010 \$215,000 07 \_ 8506.00 2008 FUTURE TRAFFIC MOVEMENTS.(10CCR) NH D 2010 \$2,500,000 Total Milepoints: From:95.1 To: 97.675 \$2,715,000 Purpose and Need: RELIABILITY / MAJOR WIDENING(O) CS-1225 .161 CLARK 2010 07 8632.00 DESIGN ENGINEERING FOR 7TH STREET RELOCATION. (10CCN) FUNDING PHASE YEAR AMOUNT Milepoints: From:0 To: .161 Parent No.: SB2 \$250,000 D 2011 Purpose and Need: RELIABILITY / DESIGN ENGINEERING(O) . 8632.00 2010 07 Total \$250,000 INSTALL MAST ARM POLES FOR TRAFFIC SIGNALS DOWNTOWN. (10CCN) CLARK FUNDING PHASE YEAR AMOUNT 07 8633.00 Milepoints: From: To: Parent No.: SB2 C 2011 \$160,000 Purpose and Need: RELIABILITY / SIGNAL SYS IMPROVE(P) 07 8633.00 Total \$160,000 EXTEND FULTON ROAD. (10CCN) FUNDING PHASE YEAR AMOUNT CLARK 2010 07 8639.00 Milepoints: From: Parent No.: SB2 2011 \$250,000 Purpose and Need: RELIABILITY / NEW ROUTE(O) 2010 07 . 8639.00 SB2 2011 \$250,000 SB2  $\mathbf{c}$ 2011 \$500,000 Total \$1,000,000

FY - 2010 THRU FY - 2012

COUNTY ITEM NO. & PARENT NO. ROUTE LENGTH DESCRIPTION FUND-SCHEDULING INFORMATION WEST BYPASS OF MANCHESTER (GRADE, DRAIN & INCIDENTAL SURFACING). CLAY US-421 3.600 FUNDING PHASE YEAR AMOUNT 1996 11 . 273.01 (RU-04DEOB)(10CCR) Parent No.: SP \$5,880,000 R 2010 Milepoints: From: To: 11 . 273.01 Purpose and Need: RELIABILITY / BYPASS(O) SP U 2010 \$2,810,000 SP  $\mathbf{C}$ 2012 \$48,140,000 Total \$56,830,000 CR-1113A .100 REPLACE BRIDGE AND APPROACHES ON CR-1113A OVER BIG CREEK (C63). FUNDING PHASE YEAR AMOUNT CLAY 2004 11 . 1069.00 (SR=4.0)(PROJECT FUNDING CONTINGENT UPON BRIDGE POSTING COMPLIANCE): Parent No.: BRZ R 2010 \$270,000 (026C00063N)(10CCR) 2004 11 \_ 1069.00 Milepoints: From:.013 To: .031 BRZ U 2010 \$210,000 Purpose and Need: RELIABILITY / BRIDGE REPLACEMENT(P) BRZ 2012 \$850,000 Total \$1,330,000 CLAY KY-66 .600 CORRECT ROCKFALL HAZARD @ MP 23.5 TO 24.1(10CCR) FUNDING PHASE YEAR AMOUNT 1998 11 5005.00 Milepoints: From:23.5 To: 24.1 Parent No.: SP R 2010 \$120,000 Purpose and Need: SAFETY / ROCKFALL MITIGTN(P) 1998 11 . 5005.00 SP U 2010 \$30,000 SP 2012 \$3,960,000 Total \$4,110,000 KY-2432 1.230 RECONSTRUCT KY-2432 FROM SECOND STREET IN EAST MANCHESTER NORTH FUNDING CLAY PHASE YEAR AMOUNT 11 8001.00 TO THE LEFT FORK OF COAL HOLLOW ROAD (MP 1.58) Parent No.: \$2,100,000 SPB 2010 (00CCN)(06CCR)(08CCR)(10CCR) 11 \_ 8001.00 Milepoints: From:.351 To: 1.58 U SPR 2010 \$520,000 Purpose and Need: RELIABILITY / RECONSTRUCTION(O) SB2  $\mathbf{c}$ 2012 \$4,880,000 Total \$7,500,000 ACCESS FROM THE HAL ROGERS PARKWAY TO THE NEW CLAY COUNTY FUNDING PHASE YEAR AMOUNT CLAY 2000 11 \_ 8002.01 INDUSTRIAL PARK. (GRADE, DRAIN & INC. SURFACE) Parent No.: KYD 2010 \$4,500,000 (01KYD)(02KYD)(03KYD)(2006BOPP) ("KYD" FUNDS NOT AVAILABLE FOR TOTAL 2000 11 . 8002.00 CONSTRUCTION COST OF 20 MILLION)(10CCN) Total \$4,500,000 Milepoints: From: To: Purpose and Need: RELIABILITY / NEW ROUTE(O) CLAY ACCESS FROM THE HAL ROGERS PARKWAY TO THE NEW CLAY COUNTY FUNDING PHASE YEAR AMOUNT 8002.03 2008 11 INDUSTRIAL PARK.(10CCR) Parent No.: STP C 2010 \$15,900,000 Milepoints: From: 2000 11 . 8002.01 Purpose and Need: RELIABILITY / NEW ROUTE(O) Total \$15,900,000 CLAY US-421 2.060 WIDEN US-421/KY-80 TO THREE LANES FROM KY 80 SOUTH TO KY-149 FUNDING PHASE YEAR AMOUNT 11 8003.00 (LOCKARTS CREEK ROAD). (00CCN)(10CCR) Parent No.: SP 2010 \$6,300,000 Milepoints: From:13.692 To: 15.751 11 . 8003.00 Purpose and Need: RELIABILITY / MINOR WIDENING(O) SP U 2010 \$1,560,000 SP  $\mathbf{c}$ 2012 \$20,800,000 Total \$28,660,000 CLAY KY-11 RECONSTRUCT INTERSECTION OF KY-11 AND SUTTON BRANCH ROAD. FUNDING PHASE YEAR AMOUNT 2006 11 \_ 8303.00 (06CCN)(10CCR) Parent No.: SP D 2010 \$240,000 Milepoints: From:14.7 To: 14.8 2006 11 . 8303.00 Purpose and Need: RELIABILITY / RECONSTRUCTION(O) SP 2011 \$110,000 SP 2011 \$110,000 Total \$460,000

FY - 2010 THRU FY - 2012

COUNTY ITEM NO. & PARENT NO. ROUTE LENGTH DESCRIPTION FUND-SCHEDULING INFORMATION CLAY KY-1999 CONSTRUCT A NEW ACCESS ROAD FROM KY-1999 ONTO THE DANIEL BOONE FUNDING PHASE YEAR AMOUNT 11 \_ 8509.00 PARKWAY, (08CCN)(10CCR) Parent No.: SB2 2010 \$2,500,000 C Milepoints: From:.35 To: .45 2008 11 . 8509.00 Purpose and Need: RELIABILITY / NEW ROUTE(O) Total \$2,500,000 CONSTRUCT A NEW ACCESS ROAD TO CLAY COUNTY HIGH SCHOOL, FUNDS CLAY FUNDING PHASE YEAR AMOUNT 2010 11 \_ 8600.00 NEEDED TO SUPPLEMENT EXISTING AUTHORIZATION FOR 11-8508 TO COMPLETE Parent No.:  $\mathbf{c}$ 2011 \$250,000 PROJECT, (10CCN) 2010 11 . 8600.00 Milepoints: From: Total \$250,000 Purpose and Need: SAFETY / SAFETY-HAZARD ELIM(P) CLAY US-421 CONSTRUCT A NEW ENTRANCE TO THE GREEN PARK FROM US-421 TO END NEAR FUNDING PHASE YEAR AMOUNT 11 \_ 8632.00 CEMETERY. (10CCN) Parent No.: SB2 2011 \$4,000,000 Milepoints: From: To: 2010 11 . 8632.00 Purpose and Need: SAFETY / SAFETY(P) Total \$4,000,000 CLAY CONSTRUCT A NEW ENTRANCE ROAD INTO HACKER ELEMENTARY SCHOOL. FUNDING PHASE YEAR AMOUNT 2010 11 . 8633.00 (10CCN) Parent No.: SB2 C 2011 \$1,500,000 Milepoints: From: To: 2010 11 . 8633.00 Purpose and Need: RELIABILITY / NEW ROUTE(O) Total \$1,500,000 KY-3475 CONSTRUCT A NEW BRIDGE ON KY-3475. (10CCN) FUNDING PHASE YEAR CLAY 2010 11 8635.00 AMOUNT Milepoints: From: To: Parent No.: SB2 C 2012 \$255,000 Purpose and Need: RELIABILITY / BRIDGE REPLACEMENT(P) 2010 11 . 8635.00 Total \$255,000 US-127 4.300 US-127 ALBANY BYPASS. (98KYD)(02CCR)(PHASE I DESIGN UNDER 8-CLINTON FUNDING PHASE YEAR 1996 260.02 AMOUNT 260.01)(2005HPP-KY139)(SEE 8-260.03 FOR "STP" COMPONENT)(10CCN) Parent No.: HPP C 2010 \$7,000,000 Milepoints: From: To: . 260.02 1996 Purpose and Need: RELIABILITY / BYPASS(O) Total \$7,000,000 US-127 ALBANY BYPASS, GRADE, DRAIN AND SURFACING SECTION. SEE 8-260.15 CLINTON US-127 4.300 FUNDING PHASE YEAR AMOUNT 2004 08 260.03 FOR BRIDGE AND CULVERT SECTION . (02CCR)(04CCR)(08CCR)(10CCN) Parent No.: STP  $\mathbf{c}$ 2010 \$20,800,000 Milepoints: From: To: 1996 08 \_ 260.02 Purpose and Need: RELIABILITY / BYPASS(O) Total \$20,800,000 **US-127** 4.100 RECONSTRUCT US-127 FROM THE TENN STATE LINE TO ALBANY BYPASS. CLINTON FUNDING PHASE YEAR AMOUNT 1996 08 260.10 (98KYD)(02CCR) (PE & ENV. UNDER 8-260.00)(04CCR)(08CCR)(10CCR) Parent No.: NH C 2012 \$6,550,000 Milepoints: From: To: . 260.10 1996 08 Purpose and Need: RELIABILITY / RELOCATION(O) Total \$6,550,000 KY-90 10.873 RELOCATE KY-90 TO EXISTING US-127 NORTH OF KY-90. (10CCN) FUNDING CLINTON PHASE YEAR 2010 8600.00 AMOUNT Milepoints: From:11.017 To: 20.967 RUSSELL Parent No.: SP 2010 \$3,000,000 D . 8600.00 Milepoints: From:0 To: .923 2010 SP R 2010 \$5,000,000 Purpose and Need: RELIABILITY / RELOCATION(O) SP U 2011 \$3,000,000 SP C 2012 \$30,000,000 Total \$41,000,000

COUNTY	ITEM	NO. & PARENT NO.	ROUTE	LENGT	H DESCRIPTION	FU	UND-SCHEDU	LING INFO	RMATION
CLINTON RUSSELL	2010	08 _ 8601.00 Parent No.:	US-127	11.088	RELOCATE FROM US-127 SOUTH OF WOLFE CREEK TO KY-55 NEAR FREEDOM. (10CCN)	FUNDING	PHASE	YEAR	AMOUNT
RUSSELL	2010	08 . 8601.00			Milepoints: From:17.971 To: 20.967	SP	D	2010	\$13,000,000
	2010	00 1 0001.00			Milepoints: From:0 To: 8.092	SP	R	2011	\$9,000,000
					Purpose and Need: RELIABILITY / RELOCATION(O)	SP	U	2011	\$4,000,000
						SP	C Total	2012 1	\$57,000,000 \$83,000,000
CRITTENDEN	2008	01 _ 138.00 Parent No.:	KY-91		CAVE IN ROCK FERRY LANDING IMPROVEMENT PROJECT - CONSTRUCTION AND REHABILITATION OF FERRY LANDING TO REDUCE SERVICE DELAYS	FUNDING	PHASE	YEAR	AMOUNT
	2008	01 . 138.00			Milepoints: From:11.162 To: 11.262	FS	С	2010	\$90,000
					Purpose and Need: RELIABILITY / FERRY OPERATION(P)		Total	l	\$90,000
CRITTENDEN	2000	01 _ 187.20	US-641	5.200	RELOCATION OF US-641 FROM MARION TO FREDONIA (GRADE AND DRAIN)(08CCR)	FUNDING	PHASE	YEAR	AMOUNT
CALDWELL		Parent No.:			Milepoints: From: To:	SPB	С	2011	\$29,210,000
	1998	01 . 187.00			Milepoints: From: To:		Total	l	\$29,210,000
					Purpose and Need: RELIABILITY / RELOCATION(O)				,
CRITTENDEN	2006	01 _ 187.23	US-641	5.200	MARION TO FREDONIA; SURFACING AND INCIDENTAL GRADE AND DRAIN.	FUNDING	PHASE	YEAR	AMOUNT
CALDWELL		Parent No.:			Milepoints: From: To:	SP	С	2010	\$22,500,000
	2000	01 _ 187.20			Milepoints: From: To: Purpose and Need: RELIABILITY / RELOCATION(O)	51	Total		\$22,500,000
CRITTENDEN	2010	01 . 326.08	KY-91		OPERATION OF CAVE-IN-ROCK FERRY AT OHIO RIVER.	FUNDING	PHASE	YEAR	AMOUNT
		Parent No.:			Milepoints: From:11.162 To: 11.262 Purpose and Need: RELIABILITY / FERRY OPERATION(P)	SP	С	2011	\$402,000
	2010	01 _ 326.08			rurpose and Need: RELIABILITY / FERRY OFERATION(F)		Total	l	\$402,000
CRITTENDEN	2010	01 _ 326.09	KY-91		OPERATION OF CAVE-IN-ROCK FERRY AT OHIO RIVER.	FUNDING	PHASE	YEAR	AMOUNT
		Parent No.:			Milepoints: From:11.162 To: 11.262	SP	С	2012	\$402,000
	2010	01 _ 326.09			Purpose and Need: RELIABILITY / FERRY OPERATION(P)	<i></i>	Total		\$402,000
CUMBERLAND	2006	08 _ 150.00	KY-61	3.800	SHOULDER TREATMENT ON KY 61 FROM JOE SCOTT RIDGE ROAD, NORTHERLY	FUNDING	PHASE	YEAR	AMOUNT
COMBERLAND	2000	Parent No.:		21000	TO 0.10 MILE SOUTH JCT. KY 90. (2006BOPC)(10CCR)				
	2006	99 _ 278.14			Milepoints: From:8,926 To: 12.769 Purpose and Need: RELIABILITY / PAVEMENT REHAB-PRI(P)	SP	C Total	2010	\$850,000 \$850,000
					•			•	
CUMBERLAND	2004	08 _ 158.10	KY-61	2.600	BURKESVILLE-COLUMBIA RD (SECTION 1); KY-61 FROM BURKESVILLE,	FUNDING	PHASE	YEAR	AMOUNT
		Parent No.:			NORTHERLY TO 0.5 MILE SOUTH JCT. KY-704. (2004BOPC)(08CCR)(10CCR) Milepoints: From:14.3 To: 16.9	SB2	С	2011	\$12,380,000
	1996	08 . 158.04			Purpose and Need: RELIABILITY / RELOCATION(O)		Total	l	\$12,380,000
CUMBERLAND	2008	08 _ 8400.00	KY-90	1.400	RELOCATE KY-90 ON NEW ALIGNMENT FROM NORRIS BRANCH ROAD TO OWENS	FUNDING	PHASE	YEAR	AMOUNT
		Parent No.:			ROAD TO ELIMINATE CURVE AT KY-691 BETWEEN MILEPOSTS 10.422 AND 11.855. (08CCN)(10CCR)	SB2	D	2010	\$1,350,000
	2008	08 _ 8400.00			(vocciv)(ivcck)	SB2	R	2010	\$1,600,000
					Milepoints: From:10.422 To: 11.855	SB2	U	2010	\$760,000
					Purpose and Need: RELIABILITY / RELOCATION(O)	SPB	c	2011	\$12,550,000
						-	Total		\$16,260,000
							1 otal	-	\$10,200,000

Page: 27 06 JUL 2010

THRU FY- 2012

COUNTY ITEM NO. & PARENT NO. ROUTE LENGTH DESCRIPTION FUND-SCHEDULING INFORMATION

2010

FY -

COUNTY	ITEM NO. & PARENT NO.	ROUTE	LENGTI	H DESCRIPTION	FU	ND-SCHEDU	LING INFORM	ATION
DAVIESS	2004 02 _ 167.00	KY-56	.100	CONSTRUCT A ROUND-ABOUT AT THE INTERSECTION OF KY-56/KY-81 AND WORTHINGTON ROAD WEST OF OWENSBORO. (2004BOPC)	FUNDING	PHASE	YEAR	AMOUNT
	Parent No.: 2000 99 . 219.05			Milepoints: From:13.966 To: 14.105	CM	R	2010	\$320,000
	2000 99 . 219.05			Purpose and Need: RELIABILITY / CONGESTION MITIGTN(O)	CM	U	2010	\$420,000
					CM	C	2011	\$1,950,000
						Tota	1	\$2,690,000
DAVIESS	2006 02 _ 194.00	KY-144		RECONSTRUCT KY-144 IN THE VICINITY OF PLEASANT VALLEY ROAD.(10CCR)	FUNDING	PHASE	YEAR	AMOUNT
	Parent No.:			Milepoints: From: 6.6 To: 6.7	SPP	С	2010	\$520,000
	2006 02 _ 194.00			Purpose and Need: RELIABILITY / RECONSTRUCTION(O)		Tota	1	\$520,000
DAVIESS	1996 02 221.00	KY-2121	1.800	WIDEN SOUTHTOWN BLVD. FROM CARTER ROAD (KY-2698) TO US-431 IN	FUNDING	PHASE	YEAR	AMOUNT
	Parent No.:			OWENSBORO (10CCR)	SPP	С	2012	\$16,230,000
	1996 02 . 221.00			Milepoints: From:0 To: 1.78 Purpose and Need: RELIABILITY / MAJOR WIDENING(O)	511	Tota		\$16,230,000
		WW 0155						
DAVIESS	2010 02 _ 224.00	KY-2155		DAVIESS COUNTY GROVER CARY BRIDGE OVER THE OHIO RIVER. (KY-010)  Milepoints: From: 3.585 To: 4.427	FUNDING	PHASE	YEAR	AMOUNT
	Parent No.: 2010 02 . 224.00			Purpose and Need: RELIABILITY / BRIDGE REHAB(P)	KYD	C	2010	\$1,540,600
	2010 02 . 224.00			· · · · · · · · · · · · · · · · · · ·		Tota	l	\$1,540,600
DAVIESS	2004 02 _ 287.10	US-60	2.700	RELOCATE US-60 BYPASS EAST OF OWENSBORO (EAST COUNTY CORRIDOR):	FUNDING	PHASE	YEAR	AMOUNT
	Parent No.:			FROM THE US-60B/KY-54 INTERCHANGE, EXTENDING EAST TO REID ROAD. (98KYD) (2004BOPC)(10CCR)	STP	С	2011	\$34,620,000
	2000 02 _ 287.01			Milepoints: From: To: Purpose and Need: RELIABILITY / RELOCATION(O)		Tota	1	\$34,620,000
		TIC CO	2 200	TRANSPORTATION INTROVENTIAL TO US AS OUTSING DO DANIES GOLDIEN.	[			1
DAVIESS	2004 02 _ 287.52	US-60	2.200	TRANSPORTATION IMPROVEMENTS TO US 60 OWENSBORO, DAVIESS COUNTY. (2005HPP-KY167)(SEE 2-287.51 FOR "FS" COMPONENT)	FUNDING	PHASE	YEAR	AMOUNT
	Parent No.: 2004 02 . 287.52			Marie La Diagram	HPP	C	2010	\$1,812,278
	2004 02 _ 207.02			Milepoints: From: To: Purpose and Need: RELIABILITY / RELOCATION(O)		Tota	1	\$1,812,278
DAVIESS	2004 02 _ 1065.00	KY-279	.100	REPLACE BRIDGE AND APPROACHES ON KY-279 OVER BRANCH OF PANTHER	FUNDING	PHASE	YEAR	AMOUNT
	Parent No.:			CREEK (B120). (SR=49.5): (030B00120N) Milepoints: From:2.37 To: 2.41	BRX	R	2010	\$110,000
	2004 02 _ 1065.00			Purpose and Need: RELIABILITY / BRIDGE REPLACEMENT(P)	BRX	C	2011	\$630,000
						Tota	1	\$740,000
DAVIESS	2004 02 1066.00	CR-1060	.100	REPLACE BRIDGE AND APPROACHES ON CR-1060 OVER BLACKFORD CREEK	FUNDING	PHASE	YEAR	AMOUNT
	Parent No.:			(C18). (SR=19.9)(08CCR): (030C00018N) Milepoints: From:1.893 To: 1.911	BRZ	R	2010	\$110,000
	2004 02 . 1066.00			Purpose and Need: RELIABILITY / BRIDGE REPLACEMENT(P)	BRZ	U	2010	\$110,000
					BRZ	C	2011	\$1,060,000
						Tota	l	\$1,280,000
DAVIESS	2010 02 1075.00	PR-1212	.100	REPLACE BRIDGE ON PR-1212 (MP 0.725) OVER TRIB-PANTHER CK; .4 MI E KY 279;	FUNDING	PHASE	YEAR	AMOUNT
	Parent No.:			(STRUCTURALLY DEFICIENT, SR=16.8) 030C00168N	BRZ	D	2012	\$130,000
	2010 02 . 1075.00			Milepoints: From:.675 To:.775	222	Tota		\$130,000
				Purpose and Need: RELIABILITY / BRIDGE REPLACEMENT(P)		1 Jia	-	\$130,000

#### KENTUCKY TRANSPORTATION CABINET SIX YEAR HIGHWAY PLAN

FY - 2010 THRU FY - 201

DESCRIPTION

COUNTY

ITEM NO. & PARENT NO.

ROUTE LENGTH

KY-54 3.500 WIDENING KY-54 FROM THE US-60 BYPASS TO WHITESVILLE FROM MILEPOST FUNDING PHASE YEAR AMOUNT DAVIESS 2006 02 8300.00 4.51 TO MILEPOST 8.0. (06CCN)(10CCR) Parent No.: SPP \$2,820,000 D 2010 Milepoints: From:4.51 To: 8 2006 02 \_ 8300.00 Purpose and Need: RELIABILITY / MAJOR WIDENING(O) SP R 2011 \$7,700,000 SP U 2012 \$17,040,000 Total \$27,560,000 KY-144 FUNDING PHASE YEAR AMOUNT DAVIESS 2010 02 . 8631.00 REALIGN KY-144 TO KNOTTSVILLE. (10CCN) Parent No.: SB2 D 2011 \$500,000 Milepoints: From: To: 2010 02 \_ 8631.00 Purpose and Need: RELIABILITY / RECONSTRUCTION(O) Total \$500,000 KY-1554 CONSTRUCT A NEW SECTION OF KY-1554 FROM AUDUBON PARKWAY TO KY-56. DAVIESS .648 FUNDING PHASE YEAR 2010 02 \_ 8632.00 AMOUNT (10CCN) Parent No.: SB2 2012 \$660,000 Milepoints: From:0 To: .648 2010 02 . 8632.00 Purpose and Need: RELIABILITY / NEW ROUTE(O) Total \$660,000 I-65 4.000 TENN, STATE LINE-ELIZABETHTOWN: WIDEN TO 6 LANES FROM KY 1339 TO 0.6 EDMONSON FUNDING PHASE YEAR AMOUNT 2000 03 12.00 MI N OF THE KY 255 I-CHNG (B48). (08CCN)(10CCR) BARREN Parent No.: IMG  $\mathbf{c}$ 2010 \$20,200,000 Milepoints: From:43.789 To: 45.935 2000 03 . 12.00 Milepoints: From:45.935 To: 48 Total \$20,200,000 Purpose and Need: RELIABILITY / MAJOR WIDENING(O) KY-70 .360 RECONSTRUCT KY-70/KY-259 FROM 0.36 MILE NORTH GREEN RIVER BRIDGE AT FUNDING PHASE YEAR EDMONSON AMOUNT 2006 03 \_ 149.00 BROWNSVILLE TO 0.42 MILE NORTH OF THE KY-70/KY-259 INTERSECTION. Parent No.: HPP С 2010 (2005HPP-KY118) (10CCR) \$1,079,880 03 . 7030.02 Milepoints: From:10.401 To: 10.761 Total \$1,079,880 Purpose and Need: RELIABILITY / SPOT IMPROVEMENTS(O) KY-259 .900 RECONSTRUCT KY-70/KY-259 FROM 0.36 MILE NORTH GREEN RIVER BRIDGE AT FUNDING YEAR EDMONSON 03 7030.10 PHASE AMOUNT BROWNSVILLE TO 0.42 MILE NORTH OF THE KY-70/KY-259 INTERSECTION. Parent No.: SP 2010 \$1,540,000 (06CCR)(2004BOPC) 03 . 7030.00 Milepoints: From:11.676 To: 12.096 SP U 2010 \$1,470,000 Purpose and Need: RELIABILITY / SPOT IMPROVEMENTS(O) SP  $\mathbf{c}$ 2012 \$5,480,000 Total \$8,490,000 RECONSTRUCT KY-259 FROM 0.42 MILE NORTH OF THE KY-70 INTERSECTION TO KY-259 3.400 EDMONSON FUNDING PHASE YEAR AMOUNT \_ 7030.50 2004 0.3 NORTH OF THE KYROCK ELEMENTARY SCHOOL (PRIORITY SECTION). Parent No.: SP R 2010 \$3,480,000 (2004BOPC) 1998 03 \_ 7030.00 Milepoints: From:12.096 To: 16.204 U SP 2010 \$1,690,000 Purpose and Need: RELIABILITY / SPOT IMPROVEMENTS(O)  $\mathbf{c}$ SP 2012 \$20,440,000 Total \$25,610,000 I-65 TENN STATE LINE-ELIZABETHTOWN; WIDEN TO 6-LANES FROM KY-1339 TO 0.6 FUNDING PHASE YEAR EDMONSON AMOUNT 2008 03 8508.00 MILES NORTH OF THE KY-255 I-CHANGE (B48), (SUPPLEMENTAL "STP" FUNDING BARREN Parent No.: STP C 2011 \$6,483,000 FOR 03-12 PROJECT). (08CCN)(10CCN) 03 . 8508.00 2008 Milepoints: From:43.75 To: 45.935 Total \$6,483,000 Milepoints: From:45.935 To: 48 Purpose and Need: RELIABILITY / MAJOR WIDENING(O)

Page: 29 06 JUL 2010

COUNTY	ITEM NO. & PARENT NO.	ROUTE	LENGT	H DESCRIPTION	FI	JND-SCHED	ULING INFORM	ATION
EDMONSON BARREN	2008 03 8509.00 Parent No.: 2008 03 8509.00	I-65		TENN STATE LINE-ELIZABETHTOWN; WIDEN TO 6-LANES FROM KY-1339 TO 0.6 MILES NORTH OF THE KY-255 I-CHANGE (B48). (SUPPLEMENTAL "NHG" FUNDING FOR 3-12 PROJECT). (08CCN)(10CCN) Milepoints: From:43.789 To: 45.935 Milepoints: From:45.935 To: 48 Purpose and Need: RELIABILITY / MAJOR WIDENING(O)	FUNDING NHG	PHASE C Tota	YEAR 2010 al	AMOUNT \$23,817,000 \$23,817,000
EDMONSON	2010 03 . 8602.00 Parent No.: 2010 03 . 8602.00	KY-743	1.323	RECONSTRUCT KY-743 FROM KY-2326 TO KY-101 TO IMPROVE HORIZONTAL AND VERTICAL ALIGNMENT AND PROVIDE A SUFFICIENT SHOULDER WIDTH. (10CCN) Milepoints: From:3.737 To: 5.06  Purpose and Need: RELIABILITY / RECONSTRUCTION(O)	FUNDING SB2 SB2 SB2	PHASE D R U Tota	YEAR 2011 2012 2012	AMOUNT \$500,000 \$500,000 \$400,000
ELLIOTT	2002 09 126.51 Parent No.: 1998 09 126.50	КҮ-7	5.200	SANDY HOOK - I-64; RECONSTRUCT KY-7 FROM 0.4 MI NORTH OF KY-706 TO THE CARTER COUNTY LINE. (2004BOPC)(08CCR) Milepoints: From:13.47 To: 18.48 Purpose and Need: RELIABILITY / RECONSTRUCTION(O)	FUNDING STG STP STP	PHASE  R U C	YEAR 2010 2010 2011	AMOUNT \$4,340,000 \$2,360,000 \$27,500,000 \$34,200,000
ELLIOTT	2010 09 1077.00  Parent No.: 2010 09 1077.00	CR-1122	.100	REPLACE BRIDGE ON CR-1122 (MP 0.079) OVER LICK FK NEWCOMBE CREEK; .05 MI S OF JCT KY 32; (STRUCTURALLY DEFICIENT, SR=2) 032C00006N  Milepoints: From:.029 To:.129  Purpose and Need: RELIABILITY / BRIDGE REPLACEMENT(P)	FUNDING BRZ	PHASE D Tota	YEAR 2012	AMOUNT \$120,000 \$120,000
ESTILL	2000 10 . 363.10 Parent No.: 1996 10 . 363.00	KY-89	.900	RECONST. KY-89 FROM 260' SOUTH OF RICE ST. IN IRVINE TO THE IRVINE BY-PASS.(10CCR.) Milepoints: From:11.851 To: 12.811 Purpose and Need: RELIABILITY / RECONSTRUCTION(O)	FUNDING SPP SPP SPP	PHASE  R  U  C	YEAR 2010 2010 2012	AMOUNT \$2,100,000 \$890,000 \$3,120,000
ESTILL	2000 10 . 363.20 Parent No.: 1996 10 . 363.00	KY-89	1.700	RECONST. KY-89 FROM THE IRVINE BY-PASS TO 2000' NORTH OF THE ESTILL CO. HIGH SCHOOL (PRIORITY SECTION). (SEE 10-363.21 FOR "HPP" COMPONENT)(08CCR) Milepoints: From:12.811 To: 14.578 Purpose and Need: RELIABILITY / RECONSTRUCTION(O)	FUNDING SPB	PHASE C Tota	YEAR 2010	AMOUNT \$7,390,000 \$7,390,000
ESTILL	2004 10 . 363.21 Parent No.: 2004 10 . 363.21	KY-89	1.700	RECONSTRUCT KY 89 FROM IRVINE BYPASS TO 2000 FEET NORTH OF ESTILL COUNTY HIGH SCHOOL, ESTILL COUNTY (PRIORITY SECTION). (2005HPP-KY117)(SEE 10-363.20 FOR "SPB" COMPONENT)  Milepoints: From:12.881 To: 14.578  Purpose and Need: RELIABILITY / RECONSTRUCTION(O)	FUNDING HPP	PHASE C Tota	YEAR 2010	AMOUNT \$539,940 \$539,940
ESTILL POWELL	2006 10 . 8306.00 Parent No.: 2006 10 . 8306.00	KY-89		SPOT IMPROVEMENTS ON KY-89/KY-82 FROM IRVINE TO THE MOUNTAIN PARKWAY. (06CCN)(10CCR) Milepoints: From:14.578 To: 17.903 Milepoints: From:0 To: 2.058 Purpose and Need: RELIABILITY / SPOT IMPROVEMENTS(O)	FUNDING SPP	PHASE C Tota	YEAR 2010	AMOUNT \$1,770,000 \$1,770,000

Page: 30 06 JUL 2010

COUNTY	ITEM NO. & PARENT N	O. ROUTE	LENGT	H DESCRIPTION	FU	UND-SCHED	ULING INFORM	ATION
ESTILL	2006 10 _ 8306.10 Parent No.: 2006 10 _ 8306.00	KY-89		SPOT IMPROVEMENT ON KY 89: CORRECT SIGHT DISTANCE PROBLEM AT THE KY 89/DRY RIDGE ROAD INTERSECTION. (2006BOPC)(10CCR) Milepoints: From:15.49 To: 15.59	FUNDING SPP	PHASE R	YEAR 2011	AMOUNT \$50,000
	2000 10 _ 6500.00			Purpose and Need: SAFETY / SPOT IMPROVEMENTS(O)	SPP SPP	U C Tota	2011 2012 al	\$40,000 \$400,000 \$490,000
ESTILL	2006 10 . 8306.20 Parent No.: 2006 10 . 8306.00	KY-89	.100	SPOT IMPROVEMENT ON KY 89: CORRECT SIGHT DISTANCE PROBLEM ON KY 89 AT A COMMERCIAL ENTRANCE 0.495 MILE SOUTH JCT. KY 794. (2006BOPC)(10CCR) Milepoints: From:15.95 To: 16.05 Purpose and Need: SAFETY / SPOT IMPROVEMENTS(O)	FUNDING SPP SPP SPP	PHASE  R  U  C	YEAR 2011 2011 2012	AMOUNT \$50,000 \$85,000 \$600,000 \$735,000
FAYETTE	2006 07 _ 101.00 Parent No.: 2006 99 _ 67.01	KY-4		BRIDGE PAINTING ON NEW CIRCLE ROAD IN LEXINGTON. (2006BOPC)(08CCR) Milepoints: From: To: Purpose and Need: RELIABILITY / BRIDGE PAINTING(P)	FUNDING SP	PHASE C Tota	YEAR 2012	AMOUNT \$4,160,000 \$4,160,000
FAYETTE	2006 07 . 113.00 Parent No.: 2006 07 . 113.00	KY-4	1.280	NEW CIRCLE ROAD REHAB AND WIDENING FROM VERSAILLES ROAD TO NEAR GEORGETOWN ROAD.(10CCN) Milepoints: From:8.731 To: 10.015 Purpose and Need: RELIABILITY / MAJOR WIDENING(O)	FUNDING NH NH SB2	PHASE  R  U  C	YEAR 2010 2010 2012	AMOUNT \$15,230,000 \$5,200,000 \$17,650,000 \$38,080,000
FAYETTE	2006 07 . 122.10 Parent No.: 2006 07 . 122.10	US-25	3.200	RECONSTRUCT/WIDEN US-25 FROM SPURR ROAD SOUTH OF I-75 TO 1400 FEET SOUTH OF IRONWORKS ROAD. (06CCN)(08CCR)(10CCR) Milepoints: From:18.264 To: 21.415 Purpose and Need: RELIABILITY / MAJOR WIDENING(O)	FUNDING SPB SP SP	PHASE  R U C	YEAR 2010 2010 2012	AMOUNT \$11,030,000 \$3,250,000 \$18,000,000 \$32,280,000
FAYETTE	2004 07 . 144.01 Parent No.: 1998 07 . 144.00	US-68	1.400	WIDEN HARRODSBURG ROAD AT NEW CIRCLE ROAD FROM CORPORATE DRIVE TO ALEXANDRIA DRIVE BY INCREASING CAPACITY UNDER THE NCR BRIDGES AND INTERSECTION IMPROVEMENTS. (06CCR) Milepoints: From: 2.882 To: 3.296 Purpose and Need: RELIABILITY / MAJOR WIDENING(O)	FUNDING NH NH NH	PHASE  R U C	YEAR 2010 2010 2011	AMOUNT \$110,000 \$840,000 \$2,170,000 \$3,120,000
FAYETTE	2000 07 . 220.00 Parent No.: 1996 07 . 996.04	US-25	1.000	RICHMOND ROAD MULTIUSE PATH IN LEXINGTON BETWEEN EAGLE CREEK DRIVE AND JACOBSON PARK. (LOCAL MATCH) (ALL WORK BY LFUCG) (SUBJECT TO FISCAL CONSTRAINT PENDING MPO TIP).  Milepoints: From:8.4 To: 9.55  Purpose and Need: SAFETY / BIKE/PED FACIL(O)	FUNDING SLX	PHASE C Tota	YEAR 2010	AMOUNT \$638,000 \$638,000
FAYETTE	2000 07 . 223.00 Parent No.: 1996 07 . 996.04	US-421	1.500	LEESTOWN ROAD; WIDEN TO 4 LANES FROM EXISTING 4-LANE NEAR NEW CIRCLE ROAD TO MASTERSON PARK (LFUCG T.I.P.). (SEE 7-223.02 FOR "SLX" COMPONENT)(08CCR) (10CCR) Milepoints: From:2.296 To: 3.842 Purpose and Need: RELIABILITY / MAJOR WIDENING(O)	FUNDING STP	PHASE C Tota	YEAR 2010	AMOUNT \$14,070,000 \$14,070,000

COUNTY	ITEM	I NO. & PARENT NO.	ROUTE	LENGT	H DESCRIPTION	F	UND-SCHEDU	LING INFORM	IATION
FAYETTE	2004	07 _ 223.02	US-421	1.500	LEESTOWN ROAD; WIDEN TO 4 LANES FROM EXISTING 4-LANE NEAR NEW CIRCLE ROAD TO MASTERSON PARK. (ADDITIONAL "SLX" FUNDING FOR C	FUNDING		YEAR	AMOUNT
	2000	Parent No.: 07 _ 223.00			PHASE)(SEE 7-223.00 FOR "STP" COMPONENT) (SUBJECT TO FISCAL CONSTRAINT PENDING MPO TIP).  Milepoints: From:2.296 To: 3.842	SLX	C Tota	2010 1	\$4,856,384 \$4,856,384
					Purpose and Need: RELIABILITY / MAJOR WIDENING(O)				
FAYETTE	2004	07 _ 224.51	CS-4174		CLAYS MILL ROAD (SECTION 2A); WIDEN FROM KEITHSHIRE WAY TO HIGBEE MILL ROAD. (LOCAL MATCH) (ALL WORK BY LFUCG)(PRIORITY SECTION)	FUNDING		YEAR	AMOUNT
	2000	Parent No.: 07 _ 224.50			(SUBJECT TO FISCAL CONSTRAINT PENDING MPO TIP).  Milepoints: From: 2.684 To: 3.593  Purpose and Need: RELIABILITY / MINOR WIDENING(O)	SLX	C Tota	2010 1	\$4,759,040 \$4,759,040
FAYETTE	2000	07 _ 224.53 Parent No.:	CS-4174	1.800	CLAYS MILL ROAD (SECTION 2B); WIDEN FROM HIGBEE MILL ROAD TO TWAIN RIDGE DRIVE. (LOCAL MATCH) (ALL WORK BY LFUCG) (SUBJECT TO FISCAL	FUNDING	PHASE	YEAR	AMOUNT
	2000	07 _ 224.50			CONSTRAINT PENDING MPO TIP).  Milepoints: From:3.593 To: 3.883  Purpose and Need: RELIABILITY / MINOR WIDENING(O)	SLX	C Tota	2012 I	\$5,353,920 \$5,353,920
FAYETTE	2004	07 _ 224.55	CS-4174		CLAYS MILL ROAD (SECTION 2C); WIDEN FROM NEW CIRCLE ROAD TO	FUNDING	PHASE	YEAR	AMOUNT
	2000	Parent No.: 07 _ 224.50			KEITHSHIRE WAY. (LOCAL MATCH) (ALL WORK BY LFUCG) (SUBJECT TO FISCAL CONSTRAINT PENDING MPO TIP).	SLX	С	2011	\$4,689,558
	2000	07 _ 224.50			Milepoints: From:2.01 To: 2.684 Purpose and Need: RELIABILITY / MINOR WIDENING(O)		Tota	l	\$4,689,558
FAYETTE	2000	07 _ 225.00	KY-1927	1.000	LIBERTY ROAD/TODDS ROAD; WIDEN FROM 0.2 MI S OF ANDOVER FOREST DRIVE/FOREST HILL DRIVE TO 1-75 (SECTION 2) (ALL WORK BY LFUCG)(SEE 7-	FUNDING	PHASE	YEAR	AMOUNT
	2000	Parent No.: 07 _ 225.00			590.00 FOR SECTION 1) (SUBJECT TO FISCAL CONSTRAINT PENDING MPO TIP). Milepoints: From: 2.7 To: 3.95	SLX	R	2011	\$3,208,937
					Purpose and Need: RELIABILITY / MAJOR WIDENING(O)		Tota	1	\$3,208,937
FAYETTE	2006	07 _ 226.10	-	1.700	CITATION BOULEVARD - PHASE IIA; FROM SOUTHERN RR TO MERCER ROAD. (LOCAL MATCH) (ALL WORK BY LFUCG)(2006BOPC)(08CCR)	FUNDING	PHASE	YEAR	AMOUNT
	2000	Parent No.: 07 _ 226.01			Milepoints: From: To:	SP	С	2011	\$21,120,000
	2000	07 _ 220.01			Purpose and Need: RELIABILITY / NEW ROUTE(O)		Tota	1	\$21,120,000
FAYETTE	2006	07 _ 226.40	-		CITATION BOULEVARD - PHASE IIB; FROM MERCER ROAD TO LEESTOWN ROAD/ALEXANDRIA DR. (LOCAL MATCH) (ALL WORK BY	FUNDING	PHASE	YEAR	AMOUNT
	2000	Parent No.: 07 _ 226.01			LFUCG)(2006BOPC)(08CCR)	SP	C	2011	\$2,710,000
	2000	07 _ 220.01			Milepoints: From: To: Purpose and Need: RELIABILITY / NEW ROUTE(O)		Tota	1	\$2,710,000
FAYETTE	2004	07 _ 227.07	-		VARIOUS 'SLX' CONTINUING PROGRAM PROJECTS (RIDESHARE/MOBILITY, AIR OUALITY PLANNING, TRAFFIC SIGNAL) (LOCAL MATCH) (ALL WORK BY LFUCG)	FUNDING	PHASE	YEAR	AMOUNT
JESSAMINE	2004	Parent No.: 07 _ 227.07			(SUBJECT TO FISCAL CONSTRAINT PENDING MPO TIP).	SLX	С	2010	\$650,000
	2004	0/ _ 22/.0/			Milepoints: From: To: Milepoints: From: To: Purpose and Need: RELIABILITY / MATCHED FED FUNDS(O)		Tota	l	\$650,000
FAYETTE	2004	07 _ 227.08	-		VARIOUS 'SLX' CONTINUING PROGRAM PROJECTS (RIDESHARE/MOBILITY, AIR	FUNDING	PHASE	YEAR	AMOUNT
JESSAMINE		Parent No.:			QUALITY PLANNING, TRAFFIC SIGNAL) (LOCAL MATCH) (ALL WORK BY LFUCG) (SUBJECT TO FISCAL CONSTRAINT PENDING MPO TIP).	SLX	C	2010	\$650,000
	2004	07 _ 227.08			Milepoints: From: To: Milepoints: From: To:		Tota	l	\$650,000
					Purpose and Need: RELIABILITY / MATCHED FED FUNDS(O)				

FY - 2010 THRU FY - 2012

COUNTY ITEM NO. & PARENT NO. ROUTE LENGTH DESCRIPTION FUND-SCHEDULING INFORMATION VARIOUS 'SLX' CONTINUING PROGRAM PROJECTS (RIDESHARE/MOBILITY, AIR FUNDING PHASE YEAR AMOUNT FAYETTE 07 227.09 QUALITY PLANNING, TRAFFIC SIGNAL) (LOCAL MATCH) (ALL WORK BY LFUCG) JESSAMINE Parent No.: SLX \$650,000 C 2010 (SUBJECT TO FISCAL CONSTRAINT PENDING MPO TIP). 2004 07 \_ 227.09 Milepoints: From: To: Total \$650,000 To: Milepoints: From: Purpose and Need: RELIABILITY / MATCHED FED FUNDS(O) FAYETTE 2002 229.20 .300 SOUTH ELKHORN TRAIL IN LEXINGTON (PRIORITY SECTION 2); FROM JOSEPH FUNDING PHASE YEAR AMOUNT 07 BRYAN WAY THROUGH NS RAILROAD TUNNEL TO WAVELAND HISTORIC SITE Parent No.: SLX C 2010 \$286,000 (ALL WORK BY LFUCG). (TOTAL COST = \$266,250) (SUBJECT TO FISCAL 229.00 2000 07 CONSTRAINT PENDING MPO TIP). Total \$286,000 Milepoints: From: To: Purpose and Need: SAFETY / BIKE/PED FACIL(O) .300 SOUTH ELKHORN TRAIL(PRIORITY SECTION 3); FROM LOCHDALE TERRACE, FUNDING PHASE YEAR AMOUNT FAYETTE 2004 07 229.30 EXTENDING NORTHERLY UNDER MAN O' WAR BOULEVARD TO SHILLITO Parent No.: \$511,597 SLX C 2010 PARK.(LOCAL MATCH)(DESIGN BY LFUCG)(ALL WORK BY 2000 07 \_ 229.00 LFUCG)(2004BOPC)(SUBJECT TO FISCAL CONSTRAINT PENDING MPO TIP). Total \$511,597 Milepoints: From: To: Purpose and Need: SAFETY / BIKE/PED FACIL(O) FAYETTE CS-3817 ADD BIKE LANE ON ROSE STREET FROM ROSE LANE TO EUCLID. (LFUCG T.I.P.) FUNDING PHASE YEAR AMOUNT 2000 07 \_ 231.00 (LOCAL MATCH)(ALL WORK BY LFUCG) (SUBJECT TO FISCAL CONSTRAINT Parent No.: SLX 2010 \$34,650 PENDING MPO TIP). 2000 07 . 231.00 Milepoints: From:.504 To: .591 SLX 2010 \$160,160 Purpose and Need: RELIABILITY / MATCHED FED FUNDS(O) Total \$194,810 KY-169 FAYETTE OPERATION OF VALLEY VIEW FERRY AT KY RIVER. FUNDING PHASE YEAR AMOUNT 07 \_ 357.08 2010 Milepoints: From:0 To: .1 MADISON Parent No.: SP C 2011 \$180,000 2010 07 \_ 357.08 Milepoints: From:12.411 To: 12.449 Total \$180,000 Purpose and Need: RELIABILITY / FERRY OPERATION(P) OPERATION OF VALLEY VIEW FERRY AT KY RIVER. FAYETTE KY-169 FUNDING PHASE YEAR AMOUNT 07 357.09 Milepoints: From:0 MADISON Parent No.: SP C 2012 \$180,000 Milepoints: From:12.411 To: 12.449 07 . 357.09 Total \$180,000 Purpose and Need: RELIABILITY / FERRY OPERATION(P) KY-4 1.300 WIDEN NEW CIRCLE ROAD IN LEXINGTON FROM GEORGETOWN ROAD TO FUNDING PHASE YEAR FAYETTE 2002 07 366.00 AMOUNT BOARDWALK AVENUE INCLUDING INTERCHANGE RECONSTRUCTION AT Parent No.: NH R 2010 \$15,230,000 NEWTOWN PIKE. (2002BOPC)(2004BOPP)(PHASE I DESIGN ONLY)(10CCR) 07 . 996.08 Milepoints: From:8.731 To: 10.015 2011 \$5,200,000 NH Purpose and Need: RELIABILITY / PE & ENVIRONMENTAL(O) NH 2012 \$17,650,000 Total \$38,080,000 NEWTOWN PIKE EXTENSION FROM WEST MAIN ST. TO SOUTH LIMESTONE PHASE YEAR FAYETTE . 593.04 FUNDING AMOUNT 2006 07 STREET IN LEXINGTON. (ADDITIONAL FUNDING FOR DESIGN FOR CLT)(10CCR) Parent No.: STP D 2012 \$5,241,000 Milepoints: From: To: 2000 07 . 593.01 Purpose and Need: RELIABILITY / NEW ROUTE(O) Total \$5,241,000 NEWTOWN PIKE EXTENSION - PRIORITY 2: REDEVELOPMENT OF SOUTHEND FUNDING PHASE YEAR AMOUNT **FAYETTE** 07 593.10 PARK NEIGHBORHOOD (MITIGATION AREA). (PHASE I) (2005HPP-KY114) Parent No.: HPP 2010 \$520,000 Milepoints: From: To: 07 . 593.02 HPP  $\mathbf{c}$ 2010 \$2,137,000 Purpose and Need: RELIABILITY / NEW ROUTE(O) Total \$2,657,000

### KENTUCKY TRANSPORTATION CABINET SIX YEAR HIGHWAY PLAN

FY - 2010 THRU FY - 201

DESCRIPTION

COUNTY

ITEM NO. & PARENT NO.

ROUTE LENGTH

NEWTOWN PIKE EXTENSION - PRIORITY 2A: CONSTRUCT A SOUND BARRIER FUNDING PHASE YEAR AMOUNT FAYETTE 07 \_ 593.11 WALL ALONG THE RAILROAD YARD FROM VERSAILLES ROAD TO BROADWAY. Parent No.: STP 2011 \$600,000 R (2008BOPC)(10CCR) 2006 07 . 593.10 Milepoints: From: To: STP C 2011 \$2,436,500 Purpose and Need: RELIABILITY / NEW ROUTE(O) Total \$3,036,500 FAYETTE NEWTOWN PIKE EXTENSION - PRIORITY 2: REDEVELOPMENT OF SOUTHEND FUNDING PHASE YEAR AMOUNT 2010 07 \_ 593.12 PARK NEIGHBORHOOD (MITIGATION AREA), (PHASE I) (2005HPP-KY114)(10CCR) Parent No.: STP 2012 \$6,106,000 Milepoints: From: To: 2010 07 \_ 593.12 Purpose and Need: RELIABILITY / NEW ROUTE(O) Total \$6,106,000 NEWTOWN PIKE EXTENSION - PRIORITY 3: FROM VERSAILLES ROAD TO FAYETTE \_ 593.20 FUNDING PHASE YEAR AMOUNT 2006 07 BROADWAY. (PHASE II)(08CCR)(10CCR) Parent No.: SPB R 2011 \$8,970,000 Milepoints: From: 2004 07 . 593.02 Purpose and Need: RELIABILITY / NEW ROUTE(O) SPP 2012 \$5,440,000  $\mathbf{c}$ 2012 SPP \$16,100,000 Total \$30,510,000 NEWTOWN PIKE EXTENSION - PRIORITY 4: FROM EXISTING NEWTOWN PIKE & FAYETTE FUNDING PHASE YEAR 07 AMOUNT PATTERSON TO SOUTH LIMESTONE. (PHASE III - SCOTT STREET CONNECTOR) Parent No.: SP \$8,657,000 2011 Milepoints: From: To: 2004 07 . 593.02 Purpose and Need: RELIABILITY / NEW ROUTE(O) SP U 2012 \$3,468,000 Total \$12,125,000 CR-1122 .100 REPLACE BRIDGE OVER BOONE CREEK (C10) @ THE CLARK COUNTY LINE. FUNDING PHASE YEAR AMOUNT FAYETTE 2002 07 \_ 1111.00 (SR=9.2)(ALL WORK BY LFUCG): (034C00010N) CLARK Parent No.: \$810,000 BRX C 2010 Milepoints: From:1.729 To: 1.739 2002 07 . 1111.00 Milepoints: From: 3.026 To: 3.036 Total \$810,000 Purpose and Need: RELIABILITY / BRIDGE REPLACEMENT(P) LEGACY TRAIL PHASE I - KY HORSE PARK TO CITATION BLVD. AT NEWTOWN FUNDING PHASE YEAR FAYETTE 2002 07 3100.12 AMOUNT PIKE. (SEE 7-3100.10 FOR "CM" COMPONENT AND 7-3100.11 FOR "TE" Parent No.: FSM C 2010 \$2,650,000 COMPONENT)(2008BOPC)(10CCR) 2002 99 \_ 219.07 Milepoints: From: To: Total \$2,650,000 Purpose and Need: SAFETY / BIKE/PED FACIL(O) FAYETTE LEGACY TRAIL PHASE II - CITATION BLVD AT NEWTOWN PIKE TO NORTH FUNDING PHASE YEAR AMOUNT 2008 07 3102.00 LEXINGTON YMCA AT LOUDON AVE. (2006BOPC) Parent No.: FSM 2010 \$2,430,000 Milepoints: From: To: \_ 219.07 2002 99 Purpose and Need: SAFETY / BIKE/PED FACIL(O) Total \$2,430,000 **US-60** SCOPING STUDY TO RECONSTRUCT/WIDEN US-60/WINCHESTER ROAD TO FOUR FAYETTE 2006 07 . 8340.00 FUNDING PHASE YEAR AMOUNT LANES. (06CCN) Parent No.: SP P 2010 \$280,000 Milepoints: From:12.5 To: 13.4 2006 07 . 8340.00 Purpose and Need: RELIABILITY / SCOPING STUDY(O) Total \$280,000 US-60 5.850 SCOPING STUDY TO RECONSTRUCT/WIDEN US-60/WINCHESTER ROAD FROM FAYETTE FUNDING PHASE YEAR 8341.00 AMOUNT MAN-O-WAR BOULEVARD TO THE CLARK COUNTY LINE. (06CCN) Parent No.: SP 2010 \$280,000 Milepoints: From:13.4 To: 19.25 07 \_ 8341.00 Purpose and Need: RELIABILITY / SCOPING STUDY(O) Total \$280,000

### KENTUCKY TRANSPORTATION CABINET SIX YEAR HIGHWAY PLAN

FY - 2010 THRU FY - 2012

DESCRIPTION

COUNTY

ITEM NO. & PARENT NO.

ROUTE LENGTH

KY-4 3.300 SCOPING STUDY TO RECONSTRUCT/WIDEN KY-4/NEW CIRCLE ROAD FROM FUNDING PHASE YEAR AMOUNT FAYETTE 2006 07 \_ 8342.00 NEWTOWN PIKE TO WINCHESTER ROAD. (06CCN) Parent No.: SP \$340,000 2010 Milepoints: From:9.4 To: 12.7 2006 07 \_ 8342.00 Purpose and Need: RELIABILITY / SCOPING STUDY(O) Total \$340,000 CS-2548 COMPLETE CONSTRUCTION ON POLO CLUB BOULEVARD AT DEERHAVEN LANE FAYETTE FUNDING PHASE YEAR AMOUNT 2008 07 8507.00 AND TODDS ROAD. (08CCN)(FUNDING SUBJECT TO FISCAL CONSTRAINT PENDING Parent No.: SLX D 2010 \$165,000 MPO TIP) 2008 07 \_ 8507.00 Milepoints: From: SLX R 2010 \$36,383 Purpose and Need: RELIABILITY / NEW ROUTE(O) Total \$201,383 EXTEND MT. TABOR ROAD TO OLD US-68 TO CREATE AN IMPOUNDMENT OF ELK FLEMING . 177.00 FUNDING PHASE YEAR AMOUNT 2000 09 CREEK. THESE FUNDS TO BE MATCHED 50/50 BY FEDERAL DOLLARS TO Parent No.: SP D 2010 \$840,000 COMPLETELY FUND THE CONSTRUCTION OF THE DAM. (00CCR)(D-04DEOB) . 177.00 2000 09 Milepoints: From: To: SP  $\mathbf{c}$ 2010 \$4,330,000 Purpose and Need: RELIABILITY / NEW ROUTE(O) Total \$5,170,000 1.500 EXTEND THE FLEMINGSBURG BYPASS TO THE TOLLESBORO-MT, CARMEL ROAD FUNDING PHASE YEAR AMOUNT FLEMING 2000 \_ 179.00 (KY-57). (00CCR)(08CCR) Parent No.: SPR R 2010 \$1,050,000 Milepoints: From: 2000 09 \_ 179.00 Purpose and Need: RELIABILITY / NEW ROUTE(O) SPB U 2010 \$210,000  $\mathbf{C}$ SR2 2011 \$5,410,000 Total \$6,670,000 KY-32 .100 REPLACE BRIDGE AND APPROACHES ON KY-32 OVER T.T.I. RAILROAD (B36) 0.3 FUNDING PHASE YEAR AMOUNT FLEMING 2004 09 . 1069.00 MILE WEST JCT. KY-560. (SR=4.0): (035B00036N) AUTHORIZED (10CCR) Parent No.: BRX C 2010 \$1,030,000 Milepoints: From: 2.689 To: 2.702 2004 09 . 1069.00 Purpose and Need: RELIABILITY / BRIDGE REPLACEMENT(P) Total \$1,030,000 KY-11 FLEMING .200 SURFACE INDUSTRIAL PARK ROAD ON KY-11. (06CCN)(10CCR) FUNDING PHASE YEAR AMOUNT 2006 ρn 8300.00 Milepoints: From:13.3 To: 13.5 Parent No.: C 2010 \$520,000 Purpose and Need: ECONOMIC DEVELOPMENT / ECONOMIC DEVEL(O) . 8300.00 2006 09 Total \$520,000 .400 RECONSTRUCT CURVE ON KY-32 NEAR WARD ELEMENTARY SCHOOL. FLEMING 8304.00 KY-32 FUNDING PHASE YEAR AMOUNT (06CCN)(08CCR) Parent No.: SR2 C 2011 \$1,780,000 Milepoints: From:20.7 To: 21.1 2006 . 8304.00 09 Purpose and Need: RELIABILITY / RECONSTRUCTION(O) Total \$1,780,000 KY-989 RECONSTRUCT BRIDGE APPROACHES FROM BOURTONVILLE TO FUNDING PHASE YEAR AMOUNT FLEMING 2008 8504.00 PLEASUREVILLE BRIDGE. (08CCN) Parent No.: C 2010 \$200,000 Milepoints: From:.97 To: 1 8504.00 2008 Purpose and Need: RELIABILITY / RECONSTRUCTION(O) Total \$200,000 KY-680 MINNIE-HAROLD CONNECTOR; FROM KY-122 AT MINNIE TO LITTLE MUD CREEK FLOYD 3.800 FUNDING PHASE YEAR AMOUNT 12 . 301.10 1998 RD (SECTION 1) (98CCR)(00CCR)(10CCR) Parent No.: SR2 C 2012 \$34,500,000 Milepoints: From: To: 1996 12 . 301.00 Purpose and Need: RELIABILITY / NEW ROUTE(O) Total \$34,500,000

COUNTY	ITEM NO. & PA	RENT NO. ROUTE	LENGTH	DESCRIPTION	FU	JND-SCHEDU	JLING INFO	RMATION
FLOYD		301.20 KY-680	2.800	MINNIE-HAROLD CONNECTOR; FROM LITTLE MUD CREEK RD TO MOUTH OF TACKETT CREEK (ALT. 3B SEC. 2) PROJ SHALL BE KYTC MODEL FOR	FUNDING	PHASE	YEAR	AMOUNT
	Parent N 1996 12 .			PUBLIC/PRIVATE CONST PROJ W/ELKHORN COAL OR SUCCESSOR.KYTC SHALL	SP	R	2010	\$2,750,000
	1990 12 .	301.00		PREPARE PLAN TO ACCOMPLISH CONST & PRESENT TO LRC BY 1/1/12(08CCN)(10CCR)	SP	U	2010	\$550,000
				Milepoints: From: To: Purpose and Need: RELIABILITY / NEW ROUTE(O)		Tota	ıl	\$3,300,000
				Turpose and Need, Reliability / New ROUTE(O)				
FLOYD	2002 12 _	1071.00 KY-1428	.100	REPLACE BRIDGE OVER COW CREEK (B03) 0.02 MI S JCT. KY-194. (SR=31.5): (036B00003N)	FUNDING	PHASE	YEAR	AMOUNT
	Parent N			Milepoints: From:8.694 To: 8.716	BRX	R	2010	\$320,000
	2002 12 .	10/1.00		Purpose and Need: RELIABILITY / BRIDGE REPLACEMENT(P)	BRX	U	2010	\$180,000
					BRX	C	2011	\$1,520,000
						Tota	1	\$2,020,000
FLOYD	2002 12 .	1074.00 CR-1962	.100	REPLACE BRIDGE OVER RIGHT FORK BEAVER CREEK (C59) 300' WEST JCT. KY-7.	FUNDING	PHASE	YEAR	AMOUNT
	Parent N			(SR=37.2)(PROJECT FUNDING CONTINGENT UPON BRIDGE POSTING COMPLIANCE): (036C00059N)	BRZ	С	2012	\$900,000
	2002 12 .	1074.00		Milepoints: From:.039 To:.079		Tota		\$900,000
				Purpose and Need: RELIABILITY / BRIDGE REPLACEMENT(P)				
FLOYD	2004 12 _	1075.00 KY-194	.100	REPLACE BRIDGE AND APPROACHES ON KY-194 OVER BRUSHY CREEK (B65) AT	FUNDING	PHASE	YEAR	AMOUNT
PIKE	Parent N			THE FLOYD/PIKE COUNTY LINE. (SR=46.5): (036B00065N) Milepoints: From:12.105 To: 12.155	BRZ	С	2010	\$730,000
	2004 12 .	1075.00		Milepoints: From:.012 To:.02		Tota	ıl	\$730,000
				Purpose and Need: RELIABILITY / BRIDGE REPLACEMENT(P)				
FLOYD	2004 12 _	1084.00 KY-466	.100	REPLACE BRIDGE AND APPROACHES ON KY-466 OVER LEFT FORK BEAVER	FUNDING	PHASE	YEAR	AMOUNT
	Parent N	0.:		CREEK (B30). (SR=37.5): (036B00030N) Milepoints: From: 3.575 To: 3.583	BRX	R	2010	\$280,000
	2004 12 _	1084.00		Purpose and Need: RELIABILITY / BRIDGE REPLACEMENT(P)	BRX	U	2010	\$280,000
					BRX	C	2011	\$1,170,000
						Tota	ıl	\$1,730,000
FLOYD	2004 12	1085 00 KY-777	.100	REPLACE BRIDGE AND APPROACHES ON KY-777 OVER RIGHT FORK BEAVER	FUNDING	PHASE	YEAR	AMOUNT
FLOID	2004 12 _ Parent N	1005.00	1100	CREEK (B76). (SR=3.0): (036B00076N)	BRX	R	2010	\$280,000
	2004 12 .			Milepoints: From:.186 To: .205 Purpose and Need: RELIABILITY / BRIDGE REPLACEMENT(P)	BRX	U	2010	\$330,000
				Turpose and Accus Relations 17 / BRIDGE RELEASED (1)	BRX	c	2011	\$1,290,000
						Tota		\$1,900,000
FLOYD	2008 12 _	1093.00 CR-1350	.100	MEADE BRANCH ROAD; REPLACE BRIDGE AND APPROACHES OVER ABBOTT CREEK (C31) 0.06 MILE SOUTH OF KY-1427. (SR=3.0): (036C00031N)	FUNDING	PHASE	YEAR	AMOUNT
	Parent N			Milepoints: From:.064 To:.07	BRZ	D	2011	\$225,000
	2008 12 .	1093.00		Purpose and Need: SAFETY / BRIDGE REPLACEMENT(P)		Tota	ıl	\$225,000
TT OVE		8100 00 KY-122	100	CUBVE DEVICION TO INCLUDE IMPROVED COURT DOTAINED AND A LEFT TWIN		DILLOR	*******	
FLOYD		3100.00	.100	CURVE REVISION TO INCLUDE IMPROVED SIGHT DISTANCE AND A LEFT TURN LANE ON KY-122 AT THE KY-680 INTERSECTION IN MCDOWELL. (02CCN)	FUNDING	PHASE	YEAR	AMOUNT
	Parent N 2002 12 .			Milepoints: From:18.5 To: 18.678	SP	R U	2010 2010	\$500,000 \$280,000
				Purpose and Need: SAFETY / SAFETY(P)	SP SP	C C	2010	\$280,000 \$3,510,000
					51	Tota		\$4,290,000
						2314		\$4,470,000

FY - 2010 THRU FY - 2012

COUNTY ITEM NO. & PARENT NO. ROUTE LENGTH DESCRIPTION FUND-SCHEDULING INFORMATION FLOYD KY-979 MINNIE-HAROLD CONNECTOR; RECONSTRUCT ALONG KY-979 FROM MOUTH OF FUNDING PHASE YEAR AMOUNT 12 \_ 8403.00 TACKETT BRANCH TO END OF NEW KY 979 AND CONNECTOR TO OLD KY Parent No.: SB2 2011 \$300,000 D 979(SECTION 3). (08CCN)(10CCN) 2008 12 . 8403.00 SB2 C 2011 \$5,000,000 Milepoints: From: To: Total \$5,300,000 Purpose and Need: RELIABILITY / RECONSTRUCTION(O) FLOYD KY-122 .800 KY-80 HI HAT ROAD: RELOCATE KY-122 AT MEADE HILL. (08CCN) FUNDING PHASE YEAR AMOUNT 2008 12 \_ 8404.00 Parent No.: SPB 2010 \$7,665,000 Milepoints: From:27 To: 27.8 2008 12 8404.00 Purpose and Need: RELIABILITY / RELOCATION(O) Total \$7,665,000 FLOYD KY-80 ERECT LIGHTING AT KY-80 AT MP 14 AND CHESTNUT RIDGE ROAD. (10CCN) FUNDING PHASE YEAR AMOUNT 2010 12 . 8630.00 Milepoints: From: Parent No.: SB2 C 2011 \$100,000 Purpose and Need: SAFETY / LIGHTING(P) 12 . 8630.00 2010 Total \$100,000 PHASE US-60 1 400 WIDEN US 60 FROM END OF TRUCK CLIMBING LANE JUST WEST OF SOUTH FUNDING YEAR FRANKLIN 05 \_ 97.50 AMOUNT BENSON CREEK BRIDGE (B97) TO VICKY WAY.(04CCN)(10CCR) Parent No.: SPP R 2012 \$4,410,000 Milepoints: From:2.5 To: 3.913 05 . 97.50 Purpose and Need: RELIABILITY / MAJOR WIDENING(O) SPP U 2012 \$2,250,000 SP  $\mathbf{C}$ 2012 \$7,300,000 Total \$13,960,000 FRANKLIN US-421 1.500 FRANKFORT-NEWCASTLE; RECONSTRUCT US-421 FROM TOP OF BALD KNOB FUNDING PHASE YEAR AMOUNT . 374.00 2004 05 HILL AT END OF RECONSTRUCTED SECTION TO HARVIELAND ROAD.(10CCR) Parent No.: SP 2010 \$680,000 Milepoints: From: 5.809 To: 7.309 2004 05 \_ 374.00 Purpose and Need: RELIABILITY / RECONSTRUCTION(O) SP R 2011 \$2,810,000 SP U 2011 \$1,240,000 Total \$4,730,000 REPLACEMENT OF BRIDGE ON INDIAN GAP ROAD (KY-2919) OVER CAMP FRANKLIN KY-2919 FUNDING PHASE YEAR AMOUNT 2008 05 \_ 466.00 PLEASANT BRANCH USING SELF CONSOLIDATING CONCRETE AND PRECAST Parent No.: KYD \$255,000 C 2010 BRIDGE COMPONENTS (FY09 IBRD DISCRETIONARY PROJECT). (037B00082N) 2008 05 . 466.00 Milepoints: From:.001 To: .002 Total \$255,000 Purpose and Need: SAFETY / BRIDGE REPLACEMENT(P) ENHANCEMENT OF US 60 (EAST MAIN STREET) FROM MARTIN LUTHER KING US-60 FRANKLIN FUNDING PHASE YEAR AMOUNT \_ 600.00 2008 05 BLVD. TO SCHENKEL LANE IN FRANKFORT. (08CCR) Parent No.: SP 2010 \$500,000 Milepoints: From: 9.338 To: 10.148 2008 05 . 600.00 Purpose and Need: SAFETY / RECONSTRUCTION(O) SP U 2010 \$2,000,000 SP  $\mathbf{c}$ 2011 \$5,680,000 Total \$8,180,000 KY-151 .400 CORRECT SIGHT DISTANCE ISSUES ON KY-151 S OF I-64, IMPROVE SAFETY AND FUNDING PHASE YEAR AMOUNT FRANKLIN 2000 05 963.00 OPERATION OF I-64/KY-151 I-CHNG AND WIDEN KY-151 TO ACCOMODATE LEFT Parent No.: HES \$290,000 R 2010 TURN LANES, (2000BOP) \_ 206.20 Milepoints: From:1.8 To: 2.2 HES U 2010 \$70,000 Purpose and Need: SAFETY / SAFETY-HAZARD ELIM(P) HES C 2011 \$1,250,000 Total \$1,610,000

COUNTY	ITEM NO. & PARENT NO.	ROUTE	LENGT	H DESCRIPTION	FU	JND-SCHEDU	JLING INFORMA	ATION
FRANKLIN	2010 05 . 1057.00 Parent No.: 2010 05 . 1057.00	US-421	.100	REPLACE BRIDGE ON US-421 (MP 13.09) OVER FLAT CREEK; 2.0 MI NORTH OF JCT KY 12; (STRUCTURALLY DEFICIENT, SR=46.8) 037B00023N  Milepoints: From: 13.04 To: 13.14	FUNDING BRO	PHASE D Total	YEAR 2012	AMOUNT \$170,000 \$170,000
FRANKLIN	2010 05 . 1058.00 Parent No.: 2010 05 . 1058.00	US-421	.100	Purpose and Need: RELIABILITY / BRIDGE REPLACEMENT(P)  REPLACE BRIDGE ON US-421 (MP 14.059) OVER HUDSON CREEK; 2.8 MI NORTH OF JCT KY 12; (STRUCTURALLY DEFICIENT, SR=48.9) 037B00024N	FUNDING BRO	PHASE D	YEAR 2012	AMOUNT \$120,000
			400	Milepoints: From:14.009 To: 14.109 Purpose and Need: RELIABILITY / BRIDGE REPLACEMENT(P)		Tota		\$120,000
FRANKLIN	2010 05 . 1059.00 Parent No.: 2010 05 . 1059.00	US-421	.100	REPLACE BRIDGE ON US-421 (MP 15.091) OVER LITTLE FLAT CREEK; 3.8 MI NORTH OF JCT KY 12; (STRUCTURALLY DEFICIENT, SR=48.7) 037B00025N  Milepoints: From: 15.041 To: 15.141  Purpose and Need: RELIABILITY / BRIDGE REPLACEMENT(P)	FUNDING BRO	D Total	YEAR 2012	\$140,000 \$140,000
FRANKLIN	2004 05 2035.70 Parent No.: 2004 05 2035.00	I-64	5.420	PAVEMENT REHAB AND BRIDGE WIDENING ON I-64 FROM MP 47.70 TO MP 53.75. (2004BOPC)(DESIGN FUNDED UNDER 5-2035.40) Milepoints: From:47.7 To: 53.75 Purpose and Need: RELIABILITY / PAVEMENT REHAB-INT(P)	FUNDING IM IM	PHASE R U Tota	YEAR 2012 2012	AMOUNT \$120,000 \$110,000 \$230,000
FRANKLIN	2002 05 8101.00 Parent No.: 2002 05 8101.00	I-64		CONSTRUCTION OF RETENTION/DETENTION BASIN ON I-64 MILEPOST 58 ASSOCIATED WITH FLOODING DUE TO ROAD CONSTRUCTION. (02CCN)(04CCN)(06CCN) Milepoints: From:57.6 To: 57.8 Purpose and Need: RELIABILITY / DRAINAGE IMPROVE(P)	FUNDING SP	PHASE C Total	YEAR 2010	AMOUNT \$260,000 \$260,000
FRANKLIN	2002 05 . 8104.00 Parent No.: 2002 05 . 8104.00	US-421		CONSTRUCTION OF RETENTION/DETENTION BASIN ON US-421 AT MILEPOST 2 SOUTH SIDE ASSOCIATED WITH FLOODING DUE TO ROAD CONSTRUCTION. (02CCN)(04CCN)(06CCN) Milepoints: From:2 To: 2.1 Purpose and Need: RELIABILITY / DRAINAGE IMPROVE(P)	FUNDING SP	PHASE C Total	YEAR 2010	AMOUNT \$520,000 \$520,000
FRANKLIN	2006 05 . 8302.00 Parent No.: 2006 05 . 8302.00	KY-2817		RECONSTRUCT INTERSECTION OF KY-2817 (CARDWELL LANE) AND C. MICHAEL DAVENPORT DRIVE. (06CCN)(10CCR) Milepoints: From:2.1 To: 2.2 Purpose and Need: RELIABILITY / RECONSTRUCTION(O)	SPP SPP SPP	PHASE  R U C	YEAR 2012 2012 2012 1	AMOUNT \$590,000 \$180,000 \$1,090,000 \$1,860,000
FRANKLIN	2010 05 . 8635.00 Parent No.: 2010 05 . 8635.00	US-60	.075	CONSTRUCT A TWO LANE TURN LANE FROM US-60 ONTO THE EAST BOUND SECTION OF US-421 TO IMPROVE CONGESTION AT THE INTERSECTION. (10CCN) Milepoints: From:12.047 To: 12.122 Purpose and Need: RELIABILITY / CONGESTION MITIGTN(O)	FUNDING SB2	PHASE C Total	YEAR 2011	AMOUNT \$1,000,000 \$1,000,000
FRANKLIN	2010 05 . 8636.00 Parent No.: 2010 05 . 8636.00	US-421		CONSTRUCT A NEW SPUR CONNECTOR FROM SOUTH SCRUGGS LANE TO US- 421.(19CCN) Milepoints: From: To: Purpose and Need: RELIABILITY / NEW ROUTE(O)	FUNDING SB2	PHASE C Total	YEAR 2011	AMOUNT \$1,000,000 \$1,000,000

06 JUL 2010

COUNTY	ITEM	NO. & PARENT NO.	ROUTE	LENGT	H DESCRIPTION	FU	JND-SCHEDU	LING INFORMA	ATION
FULTON	2010	01 _ 320.08	KY-1354		OPERATION OF HICKMAN FERRY AT MISSISSIPPI RIVER.	FUNDING	PHASE	YEAR	AMOUNT
		Parent No.:			Milepoints: From:0 To:.1	SP	С	2011	\$126,000
	2010	01 . 320.08			Purpose and Need: RELIABILITY / FERRY OPERATION(P)		Total		\$126,000
FULTON	2010	01 _ 320.09	KY-1354		OPERATION OF HICKMAN FERRY AT MISSISSIPPI RIVER.	FUNDING	PHASE	YEAR	AMOUNT
		Parent No.:			Milepoints: From:0 To:.1	SP	С	2012	\$126,000
	2010	01 . 320.09			Purpose and Need: RELIABILITY / FERRY OPERATION(P)		Total		\$126,000
GALLATIN	1996	06 _ 202.00	US-42	3.500	RECONSTRUCT US-42 ALONG THE OHIO RIVER TO CORRECT LANDSLIDE	FUNDING	PHASE	YEAR	AMOUNT
		Parent No.:			PROBLEMS BETWEEN MARKLAND DAM AND CRAIGS CREEK, PROJ ON HOLD PENDING COMPLETION OF I-71/US 42 CONNECTOR (U-04DEOB)(10CCR)	SP	С	2010	\$20,000,000
	1996	06 _ 202.00			Milepoints: From:3.325 To: 4.636		Total		\$20,000,000
					Purpose and Need: RELIABILITY / LANDSLIDE REPAIR(P)				φ20,000,000
GALLATIN	2000	06 _ 8002.30	US-42	1.400	WIDEN FROM THE EAST GHENT CITY LIMITS TO THE MARKLAND DAM.	FUNDING	PHASE	YEAR	AMOUNT
CARROLL		Parent No.:			(SECTION 6) (2006BOPC)(00CCN) Milepoints: From:0 To: 3.156	SP	D	2010	\$1,300,000
	2000	06 _ 8002.00			Milepoints: From:15.1 To: 16.5	SP	R	2011	\$1,200,000
					Purpose and Need: RELIABILITY / MINOR WIDENING(O)	SP	U	2011	\$3,500,000
						SP	C	2012	\$11,300,000
							Total		\$17,300,000
GARRARD	2004	07 _ 196.01	US-27	14.200	WIDEN US 27 FROM KY 34 TO US 150 BYPASS, GARRARD COUNTY AND LINCOLN	FUNDING	PHASE	YEAR	AMOUNT
LINCOLN	200.	Parent No.:			COUNTY. (2005HPP-KY115)(2006BOPP)	HPP	D	2010	\$1,439,839
	2004	07 . 196.01			Milepoints: From:0 To: 10.331 Milepoints: From:18.155 To: 21.982		Total	2010	\$1,439,839
					Purpose and Need: RELIABILITY / RELOCATION(O)		10111		\$1,437,037
GARRARD	2004	07 201.01	KY-52	4.500	RECONSTRUCT KY-52 FROM KY-954 IN GARRARD COUNTY TO WALLACE MILL	FUNDING	PHASE	YEAR	AMOUNT
MADISON	2004	07 _ 201.01 Parent No.:	111-02	4.500	$ROAD\ IN\ MADISON\ COUNTY.\ (00CCR)(02CCR)(06CCR)(2004BOPC)(08CCR)(10CCR)$	STP	R		
MADISON	2000	07 . 201.00			Milepoints: From:13.28 To: 16.624	STP	K U	2010 2010	\$4,410,000 \$6,530,000
					Milepoints: From:0 To: 1.17  Purpose and Need: RELIABILITY / RECONSTRUCTION(O)	STP	c	2010	\$14,850,000
					Turpose and Accu. Resemblish / Reconstruction (6)	~	Total		\$25,790,000
CARRATE			US-27		DEVELOP DESIGN FOR A TRAFFIC CIRCLE ON US-27 IN LANCASTER.	THE TOTAL OF THE T	DILLAGE	VEAD	AROTTE
GARRARD	2006	07 _ 285.00 Parent No.:	US-2/		Milepoints: From: 3.009 To: 3.062	FUNDING	PHASE	YEAR	AMOUNT
	2006	07 _ 285.00			Purpose and Need: RELIABILITY / DESIGN ENGINEERING(O)	SP	D	2010	\$120,000
							Total		\$120,000
GARRARD	2010	07 _ 1120.00	KY-1972	.100	REPLACE BRIDGE ON KY-1972 (MP 0.663) OVER BR OF TURKEY CREEK; .50 MI	FUNDING	PHASE	YEAR	AMOUNT
		Parent No.:			EAST OF JCT KY 39; (STRUCTURALLY DEFICIENT, SR=19.4) 040B00023N	BRX	D	2012	\$120,000
	2010	07 _ 1120.00			Milepoints: From:.613 To:.713 Purpose and Need: RELIABILITY / BRIDGE REPLACEMENT(P)		Total		\$120,000
GARRARD	2010	07 _ 1122.00	KY-563	.100	REPLACE BRIDGE ON KY-563 (MP 3.89) OVER SUGAR CREEK; E-@ JCT KY 39;	FUNDING	PHASE	YEAR	AMOUNT
	2010	Parent No.:			(STRUCTURALLY DEFICIENT, SR=21.7) 040B00034N	BRX	D	2012	\$140,000
	2010	07 _ 1122.00			Milepoints: From: 3.84 To: 3.94	DIA	Total		
					Purpose and Need: RELIABILITY / BRIDGE REPLACEMENT(P)		Total		\$140,000

06 JUL 2010

COUNTY	ITEM NO. & PARENT NO.	ROUTE	LENGTI	DESCRIPTION	FU	IND-SCHEDU	JLING INFO	RMATION
GRANT	2006 06 . 112.00 Parent No.: 2006 06 . 112.00	1-75		CONSTRUCT AN INTERCHANGE ON I-75 AT SHERMAN. (06CCN)(08CCN)(10CCN) Milepoints: From:161.5 To: 162.5 Purpose and Need: ECONOMIC DEVELOPMENT / NEW INTERCHANGE(O)	FUNDING SP SP SP SP	PHASE  D  R  U  C	YEAR 2010 2011 2011 2012	AMOUNT \$1,100,000 \$650,000 \$450,000 \$11,000,000
GRANT	2000 06 . 165.00 Parent No.: 2000 06 . 165.00	KY-22	1.100	RELOCATION OF KY 22 FROM US 25 TO I-75 VIA BARNES ROAD CORRIDOR (3-LANE IMPROVEMENT)(08CCR) Milepoints: From: To: Purpose and Need: RELIABILITY / RELOCATION(O)	FUNDING SPB	PHASE C Tota	YEAR 2010	AMOUNT \$5,200,000 \$5,200,000
GRANT	2004 06 . 190.00 Parent No.: 2000 99 . 86.10	CR-1312		CONSTRUCTION OF A BRIDGE ON EAGLE TUNNEL ROAD AT CSX TUNNEL NW OF JCT. KY-467 WEST OF FOLSOM. (TO BE LET BY CSX)(06CCR)(10CCR)  Milepoints: From:.87 To:.93  Purpose and Need: SAFETY / SAFETY(P)	FUNDING SPP	PHASE C Tota	YEAR 2010	AMOUNT \$2,200,000 \$2,200,000
GRANT	2004 06 . 1059.00 Parent No.: 2004 06 . 1059.00	CS-4009	.100	REPLACE BRIDGE AND APPROACHES ON STRINGTOWN ROAD IN CORINTH OVER NORFOLK SOUTHERN RAILROAD (C11) 0.1 MILE EAST JCT. US-25. (SR=32.9)(08CCR): (041C00011N) Milepoints: From:.037 To:.063 Purpose and Need: RELIABILITY / BRIDGE REPLACEMENT(P)	FUNDING BRZ	PHASE C Tota	YEAR 2010	AMOUNT \$2,110,000 \$2,110,000
GRAVES	2000 01 . 181.40 Parent No.: 1998 01 . 181.30	KY-121	1.000	MURRAY-MAYFIELD RD; FROM THE INTERSECTION OF THE KY 121 TRUCK ROUTE EAST OF MAYFIELD, SOUTHWEST TO KY 303 (EXTENSION OF 1- 181.30)(00CCR)(10CCR) Milepoints: From: To: Purpose and Need: RELIABILITY / NEW ROUTE(O)	FUNDING SPP	PHASE C Tota	YEAR 2011	AMOUNT \$12,880,000 \$12,880,000
GRAVES	2002 01 _ 1041.00 Parent No.: 2002 01 _ 1041.00	CR-1430	.100	REPLACE BRIDGE OVER P&L RAILWAY (C179) 0.2MI E OF JCT, CR-5485. (SR=36.8): (042C00179N) Milepoints: From:.725 To: .759 Purpose and Need: RELIABILITY / BRIDGE REPLACEMENT(P)	FUNDING BRZ BRZ BRZ	PHASE  R U C	YEAR 2010 2010 2012	AMOUNT \$320,000 \$190,000 \$1,690,000 \$2,200,000
GRAVES	2008 01 . 1056.00 Parent No.: 2008 01 . 1056.00	KY-97	.100	REPLACE BRIDGE AND APPROACHES ON KY-97 OVER LEACH CREEK (B52) 0.13 MILE NORTH OF FRANKS ROAD. (SR=18.8): (042B00052N) Milepoints: From:8.111 To: 8.118 Purpose and Need: SAFETY / BRIDGE REPLACEMENT(P)	FUNDING BRX BRX BRX	PHASE  D  R  U	YEAR 2010 2012 2012	AMOUNT \$250,000 \$150,000 \$150,000 \$550,000
GRAVES	2010 01 . 1134.00 Parent No.: 2010 01 . 1134.00	KY-1748	.100	REPLACE BRIDGE ON KY-1748 (MP 3.855) OVER BRANCH OBION CREEK; .3 MI E OF JCT CR 5289; (STRUCTURALLY DEFICIENT, SR=20.2) 042B00236N  Milepoints: From:3.805 To: 3.905  Purpose and Need: RELIABILITY / BRIDGE REPLACEMENT(P)	FUNDING BRX	PHASE D Tota	YEAR 2012	AMOUNT \$150,000 \$150,000
GRAVES	2010 01 . 1137.00 Parent No.: 2010 01 . 1137.00	CR-1194	.100	REPLACE BRIDGE ON CR-1194 (MP 0.67) OVER CALDWELL CREEK; .6 MI S OF JCT CR 5221; (STRUCTURALLY DEFICIENT, SR=23.5) 042C00252N  Milepoints: From:.62 To: .72  Purpose and Need: RELIABILITY / BRIDGE REPLACEMENT(P)	FUNDING BRZ	PHASE D Tota	YEAR 2012	AMOUNT \$200,000 \$200,000

06 JUL 2010

COUNTY	ITEM N	NO. & PARENT NO.	ROUTE	LENGTH	DESCRIPTION	FU	ND-SCHEDU	LING INFORM	MATION
GRAVES	2000 2000	01 _ 8000.00 Parent No.: 01 _ 8000.00	US-45		WIDEN US-45 TO 4 LANES FROM OAK GROVE CREEK TO JULIAN M. CARROLL PARKWAY (PURCHASE PARKWAY). (00CCN)(06CCR)(08CCR) Milepoints: From:18.371 To: 19.045 Purpose and Need: RELIABILITY / MAJOR WIDENING(O)	FUNDING SPB	PHASE C Tota	YEAR 2011	AMOUNT \$9,790,000 \$9,790,000
GRAVES	2006 2006	01 _ 8300.00 Parent No.: 01 _ 8300.00	KY-121	.200	RECONSTRUCT INTERSECTION OF KY-121 AND KY-440. (06CCN)(08CCR)(10CCR) Milepoints: From:13.399 To: 13.599 Purpose and Need: RELIABILITY / RECONSTRUCTION(O)	FUNDING SPP SPP SPP	PHASE  R U C	YEAR 2012 2012 2012 2012	AMOUNT \$480,000 \$300,000 \$960,000 \$1,740,000
GRAYSON BRECKINRIDGE	1998 1998	04 . 122.00 Parent No.: 04 . 122.00	KY-737	2.000	LEITCHFIELD-HARNED ROAD; RECONSTRUCT KY 737 AT ROUGH RIVER.  Milepoints: From:5.092 To: 6.092  Milepoints: From:0 To: 1  Purpose and Need: RELIABILITY / RECONSTRUCTION(O)	FUNDING SP SP	PHASE  U C	YEAR 2010 2011	AMOUNT \$330,000 \$8,190,000 \$8,520,000
GRAYSON	2006 2006	04 . 308.01 Parent No.: 04 . 308.01	-	4.000	DESIGN FOR LEITCHFIELD BYPASS PRIORITY SECTION. (06CCN)(10CCR) Milepoints: From: To: Purpose and Need: RELIABILITY / NEW ROUTE(O)	FUNDING SP SP SP	PHASE  D  R  U  Tota	YEAR 2010 2011 2012	AMOUNT \$1,560,000 \$16,090,000 \$990,000 \$18,640,000
GRAYSON	2010 2010	04 _ 1067.00 Parent No.: 04 _ 1067.00	KY-88	.100	REPLACE BRIDGE ON KY-88 OVER BEAR CREEK; AT JCTS KY 1214 E & W; (STRUCTURALLY DEFICIENT, SR=49.7) 043B00007N  Milepoints: From:2.435 To: 2.535  Purpose and Need: RELIABILITY / BRIDGE REPLACEMENT(P)	FUNDING BRO BRO BRO	PHASE  D  R  U  Tota	YEAR 2010 2012 2012	AMOUNT \$170,000 \$75,000 \$125,000 \$370,000
GRAYSON	2010 2010	04 _ 1070.00 Parent No.: 04 _ 1070.00	CR-1531	.100	REPLACE BRIDGE ON CR-1531 (MP 1.678) OVER MISTAKEN CREEK; 1.6 MI W OF JCT KY 736; (STRUCTURALLY DEFICIENT, SR=18.7) 043C00023N  Milepoints: From:1.628 To: 1.728  Purpose and Need: RELIABILITY / BRIDGE REPLACEMENT(P)	FUNDING BRZ	PHASE D Tota	YEAR 2012	AMOUNT \$130,000 \$130,000
GRAYSON	2010 2010	04 _ 1071.00 Parent No.: 04 _ 1071.00	CR-1561	.100	REPLACE BRIDGE ON CR-1561 (MP 1.792) OVER SPRING FORK; .7 MI SW OF JCT KY 54; (STRUCTURALLY DEFICIENT, SR=16.8) 043C00024N  Milepoints: From:1.742 To: 1.842  Purpose and Need: RELIABILITY / BRIDGE REPLACEMENT(P)	FUNDING BRZ	PHASE D Tota	YEAR 2012	AMOUNT \$120,000 \$120,000
GRAYSON	2004	04 _ 8201.00 Parent No.: 03 _ 8201.00	KY-259		REALIGN KY-259 WITH A NEW CONNECTOR TO KY-226 AT SMITTY CITY. (04CCN)(10CCR)  Milepoints: From: To: Purpose and Need: RELIABILITY / RECONSTRUCTION(O)	FUNDING SPP SPP SPP	PHASE  R U C	YEAR 2010 2010 2012	AMOUNT \$1,110,000 \$190,000 \$3,600,000 \$4,900,000

#### KENTUCKY TRANSPORTATION CABINET SIX YEAR HIGHWAY PLAN

FY - 2010 THRU FY - 2012

DESCRIPTION

COUNTY

ITEM NO. & PARENT NO.

ROUTE LENGTH

US-62 WIDEN PORTIONS OF US-62 FROM LEITCHFIELD TO CLARKSON. (08CCN)(10CCR) FUNDING PHASE YEAR AMOUNT GRAYSON 2008 04 8502.00 Milepoints: From:22.786 To: 25.249 Parent No.: STP \$1,500,000 D 2010 Purpose and Need: RELIABILITY / MINOR WIDENING(O) 2008 04 . 8502.00 Total \$1,500,000 US-68 SPOT IMPROVEMENTS AT LOCUST GROVE AND US 68 BETWEEN GREENSBURG GREEN FUNDING PHASE YEAR AMOUNT 2008 04 8506.00 AND EDMONTON. THIS PROJECT REPLACES 8-8500 WHICH WAS IDENTIFIED Parent No.:  $\mathbf{c}$ 2010 \$1,500,000 INCORRECTLY IN THE 2008 HIGHWAY PLAN BY THE CONGRESSIONAL . 8500.00 COMMITTEE.(08CCN)(2008BOPC) Total \$1,500,000 Milepoints: From:6.654 To: 7 Purpose and Need: RELIABILITY / DESIGN ENGINEERING(O) US-68 .045 CORRECT GEOMETRIC DEFICIENCIES AND IMPROVE SAFETY CONCERN AT THE GREEN 8603.00 FUNDING PHASE YEAR AMOUNT 2010 04 US-68/KY-61 INTERSECTION. (10CCN) Parent No.: SB2 C 2012 \$3,950,000 Milepoints: From:0 To: .045 . 8603.00 2010 04 Purpose and Need: SAFETY / SAFETY-HAZARD ELIM(P) Total \$3,950,000 KY-61 5.100 COLUMBIA TO GREENSBURG PRIORITY SECTION 1B: KY-61 FROM KY-487 AT FUNDING PHASE YEAR GREEN 2006 . 128.11 AMOUNT GRESHAM, NW TO 5000' SE OF US-68 IN GREENSBURG, (2005HPP-KY125)(2005HPP-Parent No.: HPP R 2010 \$1,469,625 KY161), (2006BOPC)(10CCR) 2004 08 . 128.02 Milepoints: From: To: STP U 2011 \$1,090,000 Purpose and Need: RELIABILITY / RECONSTRUCTION(O) Total \$2,559,625 **US-68** REDSIGN THE "S CURVE" ON US-68 BETWEEN GREENSBURG AND EDMONTON. GREEN \_ 8500.00 FUNDING PHASE YEAR AMOUNT 2008 08 (NOTE: SEE GREEN COUNTY 4-8506 PROJECT)(08CCN)(10CCN) Parent No.: SPB С 2010 \$1,500,000 Milepoints: From: To: 2008 . 8500.00 Purpose and Need: RELIABILITY / DESIGN ENGINEERING(O) Total \$1,500,000 GREENUP KY-2541 .100 MAIN STREET BR & APPRS AT LITTLE SANDY RIVER (B42) 0.20 S OF US-23 (SR=11.7) FUNDING PHASE YEAR AMOUNT 1996 09 1038.00 (08CCR). (045B00042N)(10CCR) Parent No.: BRX C 2011 \$2,710,000 Milepoints: From:1.196 To: 1.296 . 1038.00 1996 09 Purpose and Need: RELIABILITY / BRIDGE REPLACEMENT(P) Total \$2,710,000 CR-1283 .100 REPLACE BRIDGE AND APPROACHES ON CR-1283 OVER TYGARTS CREEK FUNDING PHASE YEAR AMOUNT GREENUP 1071.00 (C20)(08CCR). (045C00020N) Parent No.: BR7 2010 \$80,000 Milepoints: From:7.406 To: 7.433 2006 \_ 1071.00 Purpose and Need: RELIABILITY / BRIDGE REPLACEMENT(P) BRZ U 2010 \$40,000 BRZ C 2011 \$1,130,000 Total \$1,250,000 GREENUP KY-244 .100 REPLACE BRIDGE ON KY-244 (MP 0.103) OVER CSX RAILROAD; .05 MI N.E. OF JCT FUNDING PHASE YEAR AMOUNT 2010 09 . 1073.00 US 23; (STRUCTURALLY DEFICIENT, SR=47.9) 045B00039N Parent No.: BRX 2011 \$230,000 2010 09 . 1073.00 Milepoints: From: .053 To: .153 Total \$230,000 Purpose and Need: RELIABILITY / BRIDGE REPLACEMENT(P) REPLACE BRIDGE ON CS-1023 (MP 0.121) OVER TOWN BRANCH: 100' S. JCT KY GREENUP CS-1023 .100 FUNDING PHASE YEAR AMOUNT 2010 \_ 1078.00 2541; (STRUCTURALLY DEFICIENT, SR=16.5) 045C00051N Parent No.: D 2012 \$110,000 2010 \_ 1078.00 Milepoints: From:.071 To:.171 Total \$110,000 Purpose and Need: RELIABILITY / BRIDGE REPLACEMENT(P)

COUNTY	ITEM	I NO. & PARENT NO.	ROUTE	LENGT	H DESCRIPTION	FU	UND-SCHED	ULING INFORM	ATION
GREENUP	2008	09 _ 8407.00	KY-3105	.100	RECONSTRUCT FROM KY-3105 TO US-23 IN RACELAND. (08CCN)	FUNDING	PHASE	YEAR	AMOUNT
		Parent No.:			Milepoints: From:0 To: .114	SPB	R	2010	\$510,000
	2008	09 _ 8407.00			Purpose and Need: RELIABILITY / SAFETY(P)	SPB	U	2010	\$175,000
						SPB	C	2010	\$1,300,000
							Tota	d	\$1,985,000
GREENUP	2008	09 _ 8500.00	KY-7		REPAIR LANDSLIDE ON KY-7 BETWEEN MP 11.5 AND MP 11.7. (08CCN)	FUNDING	PHASE	YEAR	AMOUNT
		Parent No.:			Milepoints: From:11.5 To: 11.7	SPB	D	2010	\$175,000
	2008	09 _ 8500.00			Purpose and Need: RELIABILITY / LANDSLIDE REPAIR(P)	SPB	R	2010	\$60,000
						SPB	U	2010	\$1,000,000
						SPB	C	2010	\$50,000
							Tota	ıl	\$1,285,000
GREENUP	2008	09 _ 8501.00	KY-7		REPAIR LANDSLIDE ON KY 7 BETWEEN MP 19.3 AND MP 19.4. (08CCN)	FUNDING	PHASE	YEAR	AMOUNT
GREENOI	2006	Parent No.:			Milepoints: From:19.3 To: 19.4	SPB	D	2010	\$75,000
	2008	09 . 8501.00			Purpose and Need: RELIABILITY / LANDSLIDE REPAIR(P)	SPB	R	2010	\$25,000
						SPB	U	2010	\$200,000
						SPB	C	2010	\$200,000 \$75,000
						SLD	Tota		\$375,000
									,,,,,,
GREENUP	2008	09 _ 8509.00	KY-207		CONSTRUCT A NEW CONNECTOR ROAD CONNECTING FLATWOODS AT KY-207	FUNDING	PHASE	YEAR	AMOUNT
		Parent No.:			AND KY-693 AND THE INDUSTRIAL PARKWAY CONNECTOR BETWEEN I-64 AND US-60. (08CCN)	SPB	D	2010	\$950,000
	2008	09 _ 8509.00			Milepoints: From: To: Purpose and Need: RELIABILITY / NEW ROUTE(O)		Tota	ıl	\$950,000
HANCOCK	1998	02 _ 125.00	US-60	6.500	WIDEN US-60 TO 4 LANES NEAR HAWESVILLE TO LEWISPORT. (08CCR)(10CCR)	FUNDING	PHASE	YEAR	AMOUNT
	1,7,0	Parent No.:			Milepoints: From:1.9 To: 10.2	SPB	C	2010	\$1,000,000
	1998	02 _ 125.00			Purpose and Need: RELIABILITY / MAJOR WIDENING(O)	SFB	Tota		\$1,000,000
									Ψ1,000,000
HANCOCK	2006	02 _ 197.00	KY-69		IMPROVE CONNECTION BETWEEN US-60 AND CANNELTON DAM APPROACH. (06CCR)(08CCR)(10CCR)	FUNDING	PHASE	YEAR	AMOUNT
		Parent No.:			Milepoints: From: To:	SPB	R	2010	\$1,770,000
	2006	02 _ 197.00			Purpose and Need: RELIABILITY / RECONSTRUCTION(O)	SPB	U	2010	\$760,000
						SB2	C	2012	\$5,440,000
							Tota	ıl	\$7,970,000
HANCOCK	2010	02 _ 1076.00	CR-1324	.100	REPLACE BRIDGE ON CR-1324 (MP 0.985) OVER BLACKFORD CREEK; 0.1 MI NW	FUNDING	PHASE	YEAR	AMOUNT
	2010	Parent No.:			JCT US 60; (STRUCTURALLY DEFICIENT, SR=17) 046C00028N	BRZ	D	2012	\$130,000
	2010	02 . 1076.00			Milepoints: From:.935 To: 1.035		Tota		
					Purpose and Need: RELIABILITY / BRIDGE REPLACEMENT(P)		100	<del>-</del>	\$130,000
HARDIN	2006	04 _ 20.01	I-65		IMPROVE THE SAFETY AND INCREASE THE CAPACITY OF THE I-65/KY-222	FUNDING	PHASE	YEAR	AMOUNT
		Parent No.:			INTERCHANGE BASED ON EXISTING AND FUTURE NEEDS OF THE AREA. (2006BOPC)(08CCR)(10CCR)	NH	R	2010	\$3,970,000
	2002	04 _ 20.00			Milepoints: From:85.313 To: 86.064	NH	U	2011	\$920,000
					Purpose and Need: RELIABILITY / I-CHANGE RECONST(O)		Tota		\$4,890,000
							1012	-	\$ <del>4</del> ,020,000

COUNTY	ITEM N	NO. & PARENT NO.	ROUTE	LENGTH	DESCRIPTION	FU	ND-SCHEDU	LING INFO	RMATION
HARDIN	2010 2010	04 _ 100.00 Parent No.: 04 _ 100.00			CONSTRUCT NEW ACCESS ROAD FROM KY-313 TO NORTH WILSON ROAD EAST OF RADCLIFF, KENTUCKY. (FUNDING NOT CURRENTLY AVAILABLE; REQUIRES ALLOCATION OF DEPARTMENT OF DEFENSE ACCESS ROAD FUNDING OR CONGRESSIONAL DISCRETIONARY FUNDING) Milepoints: From: To: Purpose and Need: RELIABILITY / NEW ROUTE(O)	FUNDING KYD	PHASE D Tota	YEAR 2011	AMOUNT \$1,100,000 \$1,100,000
HARDIN	2008 2008	04 _ 153.00 Parent No.: 04 _ 153.00	KY-251	5.300	KY-251; FROM RING ROAD TO KY-313. (BRAC)(10CCR) Milepoints: From: 2.722 To: 8.019 Purpose and Need: RELIABILITY / SCOPING STUDY(O)	FUNDING BRC	PHASE P Total	YEAR 2010	AMOUNT \$600,000 \$600,000
HARDIN	2008 2008	04 _ 153.01 Parent No.: 04 _ 153.00	KY-251	3.600	KY-251; FROM RING ROAD TO KY-434. (BRAC)(10CCR) Milepoints: From: 2.722 To: 6.326 Purpose and Need: RELIABILITY / PHASE I DESIGN(O)	FUNDING SP SP SP	PHASE  D  R  U  Total	YEAR 2012 2012 2012	AMOUNT \$3,100,000 \$2,500,000 \$1,500,000 \$7,100,000
HARDIN	2008 2008	04 _ 153.05 Parent No.: 04 _ 153.00	KY-251	1.700	KY-251; FROM KY-434 TO KY-313. (BRAC)(10CCR) Milepoints: From: 6.326 To: 8.019 Purpose and Need: RELIABILITY / PHASE I DESIGN(O)	FUNDING SP SP SP	PHASE  D  R  U  Total	YEAR 2012 2012 2012	AMOUNT \$1,500,000 \$1,500,000 \$1,000,000 \$4,000,000
HARDIN	2008 2008	04 . 154.00 Parent No.: 04 . 154.00	US-31W		OPERATIONAL IMPROVEMENTS ON US-31W TO IMPROVE TRAFFIC FLOW. (BRAC)(10CCR) Milepoints: From: To: Purpose and Need: RELIABILITY / CONGESTION MITIGTN(O)	FUNDING BRC	PHASE C Total	YEAR 2010	AMOUNT \$1,700,000 \$1,700,000
HARDIN	1996 1996	04 _ 190.00 Parent No.: 04 _ 190.00	US-31W	.700	WIDEN FR KY-251 TO KY-1357 IN E-TOWN. (R-04DEOB) Milepoints: From: 16.943 To: 17.677 Purpose and Need: RELIABILITY / MAJOR WIDENING(O)	FUNDING SP	PHASE R Tota	YEAR 2010	AMOUNT \$5,790,000 \$5,790,000
HARDIN	2000 1996	04 _ 286.10 Parent No.: 04 _ 286.00	I-65	.100	I-65 SOUTHBOUND PORT OF ENTRY FOR A COMMERCIAL VEHICLE MONITORING STATION.(10CCR) Milepoints: From:81.95 To: 82.05 Purpose and Need: RELIABILITY / WEIGH STA REHAB(P)	FUNDING IM	PHASE D Tota	YEAR 2010	AMOUNT \$370,000 \$370,000
HARDIN MEADE	2000 2000	04 . 297.21 Parent No.: 04 . 297.20	KY-313	1.800	KY 313 EXTENSION FROM KY 1500 TO ROLLING HILLS DRIVE WITH A TEMPORARY KY 144 CONNECTION. (SECTION 1) (2006BOPC)(BRAC)(08CCR)(10CCR) Milepoints: From: To: Milepoints: From: To: Purpose and Need: RELIABILITY / NEW ROUTE(O)	FUNDING BR2	PHASE C Tota	YEAR 2011	AMOUNT \$9,990,000 \$9,990,000
HARDIN	2004 2004	04 _ 903.00 Parent No.: 04 _ 903.00	KY-220	.100	REALIGN KY-220 AT SOUTHEAST INTERSECTION OF KY-1600 IN RINEYVILLE. (08CCR) Milepoints: From:13.228 To: 13.328 Purpose and Need: SAFETY / SAFETY-HAZARD ELIM(P)	FUNDING FS	PHASE C Total	YEAR 2010	AMOUNT \$1,150,000 \$1,150,000

#### KENTUCKY TRANSPORTATION CABINET SIX YEAR HIGHWAY PLAN

FY - 2010 THRU FY - 2012

DESCRIPTION

COUNTY

ITEM NO. & PARENT NO.

ROUTE LENGTH

KY-3005 1.000 EXTEND RING ROAD (KY 3005) FROM GAITHER STATION ROAD TO THE WESTERN FUNDING PHASE YEAR AMOUNT HARDIN 1998 04 7010.50 KENTUCKY PARKWAY, (2006BOPC)(08CCR) Parent No.: SPB 2010 \$17,090,000 C Milepoints: From: To: 1998 04 \_ 7010.00 Purpose and Need: NEW ROUTES / NEW ROUTE(O) Total \$17,090,000 KY-1600 .200 RELOCATE INTERSECTION OF WOODLAND DRIVE AT US-31W. (CITY OF E-TOWN HARDIN FUNDING PHASE YEAR AMOUNT 1998 04 7020.00 RESPONSIBLE FOR ALL PHASES) (KYTC TO PROVIDE A TOTAL OF \$510,000 AS PER Parent No.:  $\mathbf{c}$ 2010 \$340,000 AGREEMENT) (98CCN)(06CCR)(REMAINING FUNDS FOR AGREEMENT) 1998 . 7020.00 Milepoints: From:0 To: .2 Total \$340,000 Purpose and Need: SAFETY / SAFETY(P) EXTEND MILES STREET FROM PEAR ORCHARD TO RING ROAD. (98CCN) KY-251 FUNDING PHASE YEAR AMOUNT HARDIN 1998 7030.00 Milepoints: From:1.185 To: 2.722 Parent No.: SP 2010 \$11,820,000 Purpose and Need: RELIABILITY / RECONSTRUCTION(O) 1998 . 7030.00 Total \$11,820,000 NEW CONNECTOR ROAD SECTION 1: FROM E'TOWN BYPASS TO CECILLIANA HARDIN 8103.10 FUNDING PHASE YEAR AMOUNT 2004 04 DRIVE INCLUDING INTERCHANGE WITH E'TOWN BYPASS. Parent No.: BR2 C 2011 \$22,500,000 (04CCR)(2004BOPC)(BRAC)(10CCR) 2002 04 . 8103.00 Milepoints: From: To: Total \$22,500,000 Purpose and Need: RELIABILITY / NEW ROUTE(O) HARDIN NEW CONNECTOR ROAD SECTION 3: FROM CECILLIANA DRIVE TO KY-220. FUNDING PHASE YEAR AMOUNT 2004 04 8103.30 (BRAC)(10CCR) Parent No.: BR2 С 2011 \$14,600,000 Milepoints: From: To: 2002 04 . 8103.00 Purpose and Need: RELIABILITY / NEW ROUTE(O) Total \$14,600,000 HARDIN 8103.40 NEW CONNECTOR ROAD SECTION 4: FROM KY-220 TO KY-313. (BRAC) FUNDING PHASE YEAR AMOUNT 2004 04 Milepoints: From: Parent No.: BR2 C 2012 \$21,520,000 Purpose and Need: RELIABILITY / NEW ROUTE(O) 04 . 8103.00 2002 Total \$21,520,000 NEW CONNECTOR FROM VETERAN'S PKWY (KY 1646) TO KY-313. (BRAC)(10CCR) FUNDING PHASE YEAR HARDIN 2008 8103.50 AMOUNT Milepoints: From: Parent No.: BR2 R 2011 \$6,580,000 Purpose and Need: RELIABILITY / NEW ROUTE(O) 2008 04 . 8103.50 RR2 U 2011 \$1,300,000 BR2  $\mathbf{C}$ 2012 \$19,700,000 Total \$27,580,000 KY-720 .200 RECONSTRUCT/IMPROVE CURVE ON KY-720 AT HORSE SHOE BEND ROAD. FUNDING PHASE YEAR AMOUNT HARDIN 2006 04 8310.00 (06CCN)(10CCR) Parent No.: SP 2011 \$350,000 Milepoints: From:10.4 To: 10.6 . 8310.00 Purpose and Need: RELIABILITY / RECONSTRUCTION(O) SP U 2011 \$80,000  $\mathbf{c}$ 2011 \$350,000 Total \$780,000 HARDIN NORTH WILSON ROAD DESIGN (BRAC). (08CCN)(10CCR) FUNDING PHASE YEAR AMOUNT 2008 04 8500.00 Milepoints: From: To: Parent No.: BR2 \$4,200,000 C 2011 Purpose and Need: RELIABILITY / DESIGN ENGINEERING(O) 04 \_ 8500.00 2008 Total \$4,200,000

### KENTUCKY TRANSPORTATION CABINET SIX YEAR HIGHWAY PLAN

FY - 2010 THRU FY - 2012

DESCRIPTION

COUNTY

ITEM NO. & PARENT NO.

ROUTE LENGTH

KY-1288 .040 PAINT IRON BRIDGE IN WHITE MILLS. (10CCN) FUNDING PHASE YEAR AMOUNT HARDIN 2010 04 8630.00 Milepoints: From:.186 To: .226 Parent No.: SB2 \$200,000 C 2012 Purpose and Need: RELIABILITY / BRIDGE PAINTING(P) 2010 04 . 8630.00 Total \$200,000 KY-1926 KINGDOM COME STATE PARK ACCESS ROAD, (08CCR)(10CCR) HARLAN FUNDING PHASE YEAR AMOUNT 2006 11 \_ 149.00 Milepoints: From:0 To: .284 Parent No.: SPB 2010 \$90,000 Purpose and Need: SAFETY / SAFETY(P) 11 . 149.00 SPB U 2010 \$210,000 SB2 2011 \$3,600,000 Total \$3,900,000 US-421 HARLAN-VIRGINIA STATE LINE; RESCOPE US-421 FROM BARN BRANCH TO 3.800 FUNDING PHASE YEAR HARLAN 2006 11 . 269.10 AMOUNT VIRGINIA STATE LINE.(08CCR)(10CCR) Parent No.: SP D 2011 \$520,000 Milepoints: From:0 To: 3.832 1996 11 . 269.00 SP  $\mathbf{c}$ Purpose and Need: RELIABILITY / MAJOR WIDENING(O) 2012 \$36,000,000 Total \$36,520,000 KY-413 .100 REPLACE BRIDGE OVER CUMBERLAND RIVER (B89) 0.1MI N JCT. KY-840. FUNDING PHASE YEAR HARLAN 11 \_ 1061.00 AMOUNT (SR=27.3): (048B00089N) Parent No.: BRX 2010 \$80,000 Milepoints: From:.027 To: .071 2002 11 . 1061.00 Purpose and Need: RELIABILITY / BRIDGE REPLACEMENT(P) BRX U 2010 \$160,000 BRX  $\mathbf{c}$ 2011 \$1,040,000 Total \$1,280,000 CR-1125 .100 REPLACE BRIDGE AND APPROACHES ON CR-1125 OVER CLOVER FORK OF HARLAN FUNDING PHASE YEAR AMOUNT 2004 11 \_ 1064.00 CUMBERLAND RIVER (C30), (SR=2.0)(PROJECT FUNDING CONTINGENT UPON Parent No.: BRZ 2010 \$230,000 BRIDGE POSTING COMPLIANCE): (048C00030N) 2004 11 . 1064.00 Milepoints: From:.003 To: .022 2010 \$120,000 BRZ U Purpose and Need: RELIABILITY / BRIDGE REPLACEMENT(P) BRZ C 2011 \$810,000 Total \$1,160,000 PV-1000 .100 REPLACE BRIDGE AND APPROACHES ON PV-1000 OVER CLOVER FORK OF HARLAN FUNDING PHASE YEAR AMOUNT 2004 11 . 1065.00 CUMBERLAND RIVER (C29), (SR=3.0)(PROJECT FUNDING CONTINGENT UPON Parent No.: BR7 2010 \$340,000 BRIDGE POSTING COMPLIANCE): (048C00029N) 2004 11 . 1065.00 Milepoints: From:.016 To: .035 BRZ U 2010 \$170,000 Purpose and Need: RELIABILITY / BRIDGE REPLACEMENT(P) BRZ  $\mathbf{C}$ 2011 \$1,110,000 Total \$1,620,000 REPLACE BRIDGE AND APPROACHES ON KY-3459 OVER MARTINS FORK KY-3459 .100 FUNDING PHASE YEAR AMOUNT HARLAN 11 1074.00 CUMBERLAND RIVER (B143) 0.1 MILE WEST JCT. US-421 NEAR DRESSEN. (SR=14.6): Parent No.: BRX 2011 \$250,000 (048B00143N) 11 . 1074.00 Milepoints: From:.059 To: .095 BRX U 2011 \$150,000 Purpose and Need: SAFETY / BRIDGE REPLACEMENT(P) Total \$400,000 HARLAN . 8510.00 CR-1336 RECONSTRUCT LOW WATER BRIDGE OVER POOR FORK CUMBERLAND RIVER FUNDING PHASE YEAR AMOUNT 2008 11 ON CR 1336 JUST SOUTH OF JCT. US-119 NORTHEAST OF HARLAN. (08CCN): Parent No.: SPB 2010 \$500,000 (048B00135N) 2008 11 . 8510.00 Milepoints: From:0 Total \$500,000 Purpose and Need: RELIABILITY / BRIDGE REHAB(P)

06 JUL 2010

#### KENTUCKY TRANSPORTATION CABINET SIX YEAR HIGHWAY PLAN

FY - 2010 THRU FY - 201

COUNTY ITEM NO. & PARENT NO. ROUTE LENGTH DESCRIPTION FUND-SCHEDULING INFORMATION US-119 MAKE VARIOUS SPOT IMPROVEMENTS ON US-119 AND PROVIDE SUFFICIENT FUNDING PHASE YEAR AMOUNT HARLAN 11 \_ 8511.00 PASSING BAY LANES TO IMPROVE TRAFFIC FLOW. (08CCN) BELL Parent No.: SPB \$3,000,000 C 2010 Milepoints: From: To: 2008 11 . 8511.00 Milepoints: From: To: Total \$3,000,000 Purpose and Need: RELIABILITY / MINOR WIDENING(O) US-27 4.100 PARIS-COVINGTON: WEST US-27 CYNTHIANA BYPASS SECTION 1: FROM SOUTH FUNDING PHASE YEAR HARRISON 2004 119.20 AMOUNT US-27 TO NORTH US-27, EXCLUDING BRIDGE OVER LICKING RIVER. Parent No.: SB2  $\mathbf{c}$ 2010 \$27,140,000 (2004BOPC)(10CCR) . 119.02 Total \$27,140,000 Milepoints: From: To: Purpose and Need: RELIABILITY / BYPASS(O) HARRISON US-27 .170 PARIS-COVINGTON; WEST US-27 CYNTHIANA BYPASS SECTION 2; BRIDGE FUNDING PHASE YEAR . 119.51 AMOUNT 2006 06 CONSTRUCTION AT LICKING RIVER. (2004BOPC)(10CCR) Parent No.: SB2 C 2010 \$6,240,000 2004 . 119.50 Milepoints: From: To: Total \$6,240,000 Purpose and Need: RELIABILITY / NEW ROUTE(O) KY-356 .100 REPLACE BRIDGE OVER MILL CREEK (B30) 2.5 MI W OF JCT. KY-36. (SR=33.5): AMOUNT HARRISON FUNDING PHASE YEAR 2002 06 1052.00 (049B00030N) Parent No.: BRX С 2010 \$940,000 Milepoints: From:12.038 To: 12.066 2002 . 1052.00 Purpose and Need: RELIABILITY / BRIDGE REPLACEMENT(P) Total \$940,000 HARRISON KY-36 RECONSTRUCT BRIDGE OVER MILL CREEK ON KY-36 FOUR MILES WEST OF FUNDING PHASE YEAR AMOUNT 2008 06 8500.00 CYNTHIANA. (08CCN): (049B00032N) Parent No.: SP C 2010 \$1,500,000 Milepoints: From:12.583 To: 12.623 . 8500.00 2008 Purpose and Need: RELIABILITY / BRIDGE REHAB(P) Total \$1,500,000 . 8631.00 PROVIDE VARIOUS SPOT IMPROVEMENTS IN HARRISON COUNTY. (10CCN) FUNDING PHASE YEAR AMOUNT HARRISON 2010 Milepoints: From: To: Parent No.: SR2 C 2011 \$250,000 Purpose and Need: RELIABILITY / SPOT IMPROVEMENTS(O) 2010 . 8631.00 06 Total \$250,000 PR-1111 .227 RESURFACE ROAD AND PARKING LOT ON FLAT RUN VETERANS PARK ROAD. HARRISON FUNDING PHASE YEAR AMOUNT 2010 06 8632.00 (10CCN) Parent No.: SB2  $\mathbf{c}$ 2011 \$500,000 Milepoints: From:0 To: .227 2010 06 8632.00 Purpose and Need: RELIABILITY / RESURFACING(P) Total \$500,000 I-65 TENN. STATE LINE-ELIZABETHTOWN; WIDEN TO 6 LANES FROM 0.1 MI N OF THE 6.700 HART 2000 04 . 15.00 FUNDING PHASE YEAR AMOUNT US 31W BRIDGE (B27) TO 0.6 MI N OF THE KY 728 BRIDGE. (PE & ENV UNDER 4-Parent No.: NHG R 2010 \$500,000 10.05)(04CCN)(08CCR)(10CCR) 2000 04 . 15.00 Milepoints: From:64.3 To: 71 U NH 2011 \$550,000 Purpose and Need: RELIABILITY / MAJOR WIDENING(O) Total \$1,050,000 I-65 5.000 TENN. STATE LINE-ELIZABETHTOWN; WIDEN TO 6 LANES FROM 0.6 MI N OF THE FUNDING PHASE YEAR HART 2000 04 16.00 AMOUNT KY 728 BRIDGE TO 0.1 MI N OF KY 224. (PE & ENV UNDER 4-10.05)(04CCN) LARUE Parent No.: NH R 2010 \$530,000 Milepoints: From:71 To: 74.622 04 \_ 16.00 NH U 2010 \$520,000 Milepoints: From:74.622 To: 76 Purpose and Need: RELIABILITY / MAJOR WIDENING(O) Total \$1,050,000

06 JUL 2010

COUNTY	ITEM	NO. & PARENT NO.	ROUTE	LENGTH	DESCRIPTION	FUN	D-SCHEDU	LING INFORM	ATION
HART	1996 1996	04 _ 194.00 Parent No.: 04 _ 194.00	US-31W	1.200	WIDEN US-31W TO 3 LANES, INCLUDING CURB & GUTTER AND SIDEWALKS, FROM NEW ROAD TO LOUISVILLE BEDDING CO. IN MUNFORDVILLE NORTH TO I-65. (R-04DEOB)(08CCR) Milepoints: From: 10.949 To: 12.149	FUNDING SPB	PHASE C Total	YEAR 2010	\$5,020,000
HART			US-31W	.100	Purpose and Need: RELIABILITY / MINOR WIDENING(O)  STEEL REPAIR AND PAINT DECK TRUSS ON US-31W BRIDGE OVER GREEN RIVER	FUNDING	PHASE	YEAR	\$5,020,000 AMOUNT
HARI	2008 2008	04 _ 1065.00 Parent No.: 04 _ 1065.00	05-31W	.100	SOUTHEAST OF MUNFORDVILLE (B4). (050B00004N) Milepoints: From:10.051 To: 10.329 Purpose and Need: SAFETY / BRIDGE PAINTING(P)	BRO BRO	D C	2010 2011	\$100,000 \$3,000,000
							Total	l	\$3,100,000
HART	2008 2008	04 _ 8501.00 Parent No.: 04 _ 8501.00	KY-88		RECONSTRUCT AND MAKE SAFETY IMPROVEMENTS BY REALIGNING AND ADDING/WIDENING SHOULDERS ON KY-88 FROM HARLANS LANE TO T. CHILDRESS ROAD. (08CCN)(10CCR) Milepoints: From:15.225 To: 16.498 Purpose and Need: RELIABILITY / RECONSTRUCTION(O)	FUNDING SPP SPP SPP	PHASE  R  U  C	YEAR 2010 2010 2012	\$250,000 \$350,000 \$2,500,000
							Total	<u> </u>	\$3,100,000
HENDERSON	2010 2010	02 _ 69.02 Parent No.: 02 _ 69.02	I-69		PROJECT FINANCING REVIEW TO LOCATE ALIGNMENT FOR INTERSTATE 69 AROUND HENDERSON FROM E.T. BREATHITT PARKWAY (PENNYRILE PARKWAY) TO OHIO RIVER CROSSING. (I-69 CORRIDOR IMPROVEMENT). (10CCR) Milepoints: From: To: Purpose and Need: RELIABILITY / NEW ROUTE(O)	FUNDING SPP	PHASE C Total	YEAR 2012	AMOUNT \$1,000,000 \$1,000,000
HENDERSON	1998 1996	02 _ 79.02 Parent No.: 02 _ 79.00	US-60	3.200	PADUCAH-HENDERSON; RECONSTRUCT US-60 FROM THE CORYDON BYPASS (CORYDON-GENEVA ROAD) TO THE HENDERSON BYPASS (KY-425).(04CCR) Milepoints: From:5.531 To: 8.71 Purpose and Need: RELIABILITY / RECONSTRUCTION(O)	FUNDING SP SP SP	PHASE D R U Total	YEAR 2010 2012 2012	AMOUNT \$1,300,000 \$5,760,000 \$4,880,000 \$11,940,000
HENDERSON	1998 1996	02 _ 79.10 Parent No.: 02 _ 79.00	US-60	3.800	PADUCAH-HENDERSON; CONSTRUCT US-60 BYPASS OF CORYDON.(04CCR) Milepoints: From: To: Purpose and Need: RELIABILITY / NEW ROUTE(O)	FUNDING SP SP SP	PHASE D R U Total	YEAR 2010 2012 2012	AMOUNT \$1,630,000 \$3,840,000 \$1,960,000 \$7,430,000
HENDERSON	2004 2004	02 _ 152.02 Parent No.: 02 _ 152.02	-		HENDERSON RIVERFRONT DEVELOPMENT PROJECT IN HENDERSON. (2005HPP-KY153) Milepoints: From: To: Purpose and Need: RELIABILITY / TRANSP ENHANCEMENT(P)	FUNDING HPP	PHASE C Total	YEAR 2010	AMOUNT \$8,948,901 \$8,948,901
HENDERSON	2004 2004	02 _ 700.05 Parent No.: 02 _ 700.05	-		FEDERAL 'STP' FUNDS DEDICATED TO HENDERSON. (FUNDING SUBJECT TO FISCAL CONSTRAINT PENDING MPO TIP) Milepoints: From: To: Purpose and Need: RELIABILITY / MATCHED FED FUNDS(O)	FUNDING SHN	PHASE C Total	YEAR 2010	AMOUNT \$400,000 \$400,000
HENDERSON	2006 2006	02 _ 700.07 Parent No.: 02 _ 700.07	-		FEDERAL 'STP' FUNDS DEDICATED TO HENDERSON. (FUNDING SUBJECT TO FISCAL CONSTRAINT PENDING MPO TIP) Milepoints: From: To: Purpose and Need: RELIABILITY / MATCHED FED FUNDS(O)	FUNDING SHN	PHASE C Total	YEAR 2012	AMOUNT \$400,000 \$400,000

### KENTUCKY TRANSPORTATION CABINET SIX YEAR HIGHWAY PLAN

FY - 2010 THRU FY - 201

DESCRIPTION

COUNTY

ITEM NO. & PARENT NO.

ROUTE LENGTH

US-41A .100 WIDENING OF US-41A AT KY-136 IN HENDERSON TO CONSTRUCT LEFT TURN FUNDING PHASE YEAR AMOUNT HENDERSON 02 966.02 LANE (ADDITIONAL FUNDING FOR C PHASE)(SUBJECT TO FISCAL CONSTRAINT Parent No.: SHN \$450,000 C 2011 PENDING MPO TIP) 2000 02 \_ 966.00 Milepoints: From:14.48 To: 14.68 Total \$450,000 Purpose and Need: SAFETY / PREFINANCD CONVRSN(P) KY-351 .600 KY-351 NEAR ZION, HORIZONTAL & VERTICAL REALIGNMENT, SHOULDER FUNDING PHASE YEAR HENDERSON 968.00 AMOUNT 2002 02 WIDENING, AND INSTALL GUARDRAIL (B/C=2.5) (D-DISTRICT, C-CONTRACTOR) Parent No.: HES 2010 \$90,000 (2002BOP) \_ 353.00 99 Milepoints: From:4.7 To: 5.3 U 2010 HES \$170,000 Purpose and Need: SAFETY / SAFETY-HAZARD ELIM(P) C HES 2011 \$1,170,000 Total \$1,430,000 REPLACE BRIDGE AND APPROACHES ON KY-136 OVER EAST FORK CANOE HENDERSON KY-136 .100 FUNDING PHASE YEAR AMOUNT 2008 02 1069.00 CREEK DITCH .6 MILE SOUTH OF KY 520 (B24)(SR=23.3)(08CCR): (051B00024N) Parent No.: BRX D 2010 \$150,000 Milepoints: From:24.607 To: 24.612 2008 02 . 1069.00 Purpose and Need: SAFETY / BRIDGE REPLACEMENT(P) Total \$150,000 EB-9004 RECONSTRUCT/COMPLETE THE HALF INTERCHANGE AT EXIT 68 ON THE FUNDING PHASE YEAR HENDERSON 2006 02 \_ 8304.00 AMOUNT BREATHITT PARKWAY, (I-69 CORRIDOR IMPROVEMENT)(06CCN)(08CCR) Parent No.: NHG 2010 \$360,000 Milepoints: From:68.25 To: 68.75 2006 02 \_ 8304.00 Purpose and Need: RELIABILITY / I-CHANGE RECONST(O) NHG 2011 \$730,000 NHG U 2011 \$400,000 NH 2012 \$4,680,000 Total \$6,170,000 KY-22 .100 REPLACE BRIDGE & APPROACHES OVER KENTUCKY RIVER AT GRATZ ON THE FUNDING HENRY 05 \_ 1031.01 PHASE YEAR AMOUNT OWEN-HENRY COUNTY LINE (B15),(ADDITIONAL FUNDING FOR C PHASE) OWEN Parent No.: BRO C 2011 \$5,000,000 AWARDED (10CCN) 2000 05 . 1031.00 Milepoints: From:22.473 To: 22.522 Total \$5,000,000 Milepoints: From:0 To: .045 Purpose and Need: RELIABILITY / PREFINANCD CONVRSN(P) US-421 .100 REPLACE BRIDGE AND APPROACHES ON US-421 OVER BRANCH OF DRENNON FUNDING HENRY . 1045.00 PHASE YEAR AMOUNT 2004 05 CREEK (B19) 1.0 MILE SOUTH JCT. KY-22. (SR=47.0): (052B00019N) Parent No.: BRO C 2010 \$600,000 Milepoints: From:9.373 To: 9.381 1045.00 2004 05 Purpose and Need: RELIABILITY / BRIDGE REPLACEMENT(P) Total \$600,000 KY-193 .100 REPLACE BRIDGE ON KY-193 (MP 2.458) OVER EMILY RUN CREEK; 2.5 MI N. OF FUNDING PHASE YEAR HENRY 05 \_ 1054.00 AMOUNT JCT US 421; (STRUCTURALLY DEFICIENT, SR=47.4) 052B00007N Parent No.: BRO 2010 D \$130,000 2010 05 . 1054.00 Milepoints: From: 2.408 To: 2.508 BRO 2012 \$100,000 Purpose and Need: RELIABILITY / BRIDGE REPLACEMENT(P) BRO U 2012 \$30,000 Total \$260,000 KY-146 7.600 MAJOR RECONSTRUCTION OF KY-146 BETWEEN NEW CASTLE AT US-421 AND FUNDING PHASE YEAR HENRY 8300.00 AMOUNT 2006 05 PENDLETON AT KY-153. (06CCN)(08CCR)(10CCR) Parent No.: SB2 2011 \$3,500,000 Milepoints: From: 2.169 To: 9.828 05 . 8300.00 Purpose and Need: RELIABILITY / RECONSTRUCTION(O) SB2  $\mathbf{U}$ 2011 \$2,500,000 Total \$6,000,000

06 JUL 2010

## KENTUCKY TRANSPORTATION CABINET SIX YEAR HIGHWAY PLAN

THRU FY - 2012 FY -

COUNTY	ITEM	NO. & PARENT NO.	ROUTE	LENGT	H DESCRIPTION	FU	ULING INFORM	ATION	
HICKMAN	2000 2000	01 _ 1007.00 Parent No.: 01 _ 1007.00	CS-1035	.100	REPLACE BRIDGE & APPROACHES AT BRANCH OF CANE CREEK ON WATER ST 300'S OF DEPOT STREET IN CLINTON (C39). (SR=20.3): (053C00039N)(10CCR) Milepoints: From:.086 To:.09 Purpose and Need: RELIABILITY / BRIDGE REPLACEMENT(P)	FUNDING BRZ	PHASE C Tota	YEAR 2011	AMOUNT \$440,000 \$440,000
HICKMAN	2002 2002	01 _ 1018.00 Parent No.: 01 _ 1018.00	KY-307	.200	REPLACE 3 BRIDGES ON KY-307 OVER UNNAMED STREAM 0.95 MI AND 0.84 MI S OF JCT. KY-944 (B15)(B16), (SR=15.4)(INCLUDES R, U & C PHASES FOR B14 SHOWN UNDER 1-1005.00 IN THE 2004 HIGHWAY PLAN): (053B00015N)(10CCR) Milepoints: From:4.582 To: 4.847 Purpose and Need: RELIABILITY / BRIDGE REPLACEMENT(P)	FUNDING BRO BRO BRO	PHASE  R  U  C	YEAR 2010 2010 2011	AMOUNT \$400,000 \$370,000 \$3,250,000 \$4,020,000
HICKMAN	2008 2008	01 . 1057.00 Parent No.: 01 . 1057.00	KY-1037	.100	REPLACE BRIDGE AND APPROACHES ON KY-1037 OVER SOUTHERN RAILROAD (RR615) BETWEEN KY-123 AND KY-780. (SR=18.9): (053R00615N) Milepoints: From: 466 To: .496 Purpose and Need: SAFETY / BRIDGE REPLACEMENT(P)	FUNDING BRX BRX BRX	PHASE D R U Tota	YEAR 2010 2012 2012	AMOUNT \$300,000 \$150,000 \$225,000 \$675,000
HICKMAN	2008 2008	01 _ 1062.00 Parent No.: 01 _ 1062.00	KY-1826	.100	REPLACE BRIDGE AND APPROACHES ON KY-1826 OVER TOWN CREEK (B79) IN CLINTON. (SR=24.4): (053B00079N) Milepoints: From:4.945 To: 4.951 Purpose and Need: SAFETY / BRIDGE REPLACEMENT(P)	FUNDING BRX	PHASE D Tota	YEAR 2011	AMOUNT \$500,000 \$500,000
HOPKINS	2002 2000	02 _ 137.01 Parent No.: 02 _ 137.00	US-41A	3.600	WIDEN US-41A TO 5 LANES FROM US-41 WEST TO KINGDOM HALL ROAD IN MADISONVILLE. (2002BOPC)(04CCR)(SEE 2-137.02 FOR "HPP" COMPONENT)(08CCR)(10CCR) Milepoints: From:0 To: 3.426 Purpose and Need: RELIABILITY / MAJOR WIDENING(O)	FUNDING SPP SPP	PHASE  R  U  Tota	YEAR 2012 2012	AMOUNT \$640,000 \$5,630,000 \$6,270,000
HOPKINS	2004 2004	02 - 137.02 Parent No.: 02 - 137.02	US-41A	3.600	US 41A PHASE II DESIGN AND RIGHT-OF-WAY. (2005HPP-KY135)(SEE 2-137.01 FOR "STP" COMPONENT)  Milepoints: From:0 To: 3.426  Purpose and Need: RELIABILITY / MAJOR WIDENING(O)	FUNDING HPP	PHASE C Tota	YEAR 2010	AMOUNT \$2,879,680 \$2,879,680
HOPKINS	2004 2004	02 _ 137.03 Parent No.: 02 _ 137.03	US-41A	3.600	US HIGHWAY 41A HOPKINS COUNTY, KENTUCKY. (05KYD-KY103)(SEE 2-137.02 FOR 2005HPP COMPONENT) Milepoints: From:0 To: 3.426 Purpose and Need: RELIABILITY / MAJOR WIDENING(O)	FUNDING KYD	PHASE C Tota	YEAR 2010	AMOUNT \$983,928 \$983,928
HOPKINS	2006 2006	02 _ 176.00 Parent No.: 02 _ 176.00	KY-85	1.700	RECONSTRUCT KY-85 FROM KY-70 EAST TO AIRPORT ROAD AT ANTON. (08CCR)(10CCR) Milepoints: From:0 To: 1.72 Purpose and Need: ECONOMIC DEVELOPMENT / RECONSTRUCTION(O)	FUNDING SPB SP SP SP	PHASE  D  R  U  C	YEAR 2010 2011 2011 2012	AMOUNT \$750,000 \$890,000 \$7,650,000 \$10,160,000

COUNTY	ITEM NO. & PARENT	NO. ROUTE	LENGT	H DESCRIPTION	FU	ND-SCHEDU	JLING INFORM	ATION	
HOPKINS	2004 02 _ 1067.0	0 CR-1092	.100	REPLACE BRIDGE AND APPROACHES ON CR-1092 OVER CSX RAILROAD (C04). (SR=48.9): (054C00004N)	FUNDING	PHASE	YEAR	AMOUNT	
	Parent No.:	0		Milepoints: From:1.857 To: 1.873	BRZ	R	2010	\$340,000	
	2004 02 . 1067.0	U		Purpose and Need: RELIABILITY / BRIDGE REPLACEMENT(P)	BRZ	U	2010	\$340,000	
					BRZ	C	2011	\$2,350,000	
						Tota	l	\$3,030,000	
HOPKINS	2008 02 _ 1070.0	02 _ 1070.00 KY-502	.100	REPLACE BRIDGE AND APPROACHES ON KY-502 OVER CLEAR CREEK 1.58 MILES SOUTH OF JOHN LANSDEN ROAD (B125) (SR=25.4); (054B00125N)	FUNDING	PHASE	YEAR	AMOUNT	
	Parent No.:			Milepoints: From: 3.231 To: 3.261	BRX	D	2010	\$225,000	
	2008 02 _ 1070.0	0		Purpose and Need: SAFETY / BRIDGE REPLACEMENT(P)		Tota	1	\$225,000	
HOPKINS	2010 02 1072.0	0 KY-260	.100	REPLACE BRIDGE ON KY-260 (MP 2.14) OVER OTTER CREEK; .20 MI EAST OF	FUNDING	PHASE	YEAR	AMOUNT	
	Parent No.:			PENNYRILE PARKWAY; (FUNCTIONALLY OBSOLETE, SR=49.9) 054B00022N	BRX	D	2012	\$140,000	
	2010 02 _ 1072.0	0		Milepoints: From:2.09 To: 2.19 Purpose and Need: RELIABILITY / BRIDGE REPLACEMENT(P)	24	Tota		\$140,000	
HOPKINS	2010 02 2055.0	n EB-9004		UPGRADE MORTON'S GAP INTERCHANGE (MP 37.07) TO INTERSTATE	FUNDING	PHASE	YEAR	AMOUNT	
HOI KINS		02 _ 2055.00 EB-9004 Parent No.: 02 _ 2055.00		STANDARDS. (I-69 CORRIDOR IMPROVEMENT) Milepoints: From:36.7 To: 37.2	NH	D	2012	\$1,000,000	
					MI				
				Purpose and Need: RELIABILITY / I-CHANGE RECONST(O)		Tota		\$1,000,000	
HOPKINS	2006 02 _ 8303.0	2 _ 8303.00 US-41A		SCOPING STUDY FOR MAJOR RECONSTRUCTION/WIDENING US-41A FROM KINGDOM HALL RD. IN HOPKINS CO. TO KY-670 IN WEBSTER CO. (06CCN)(08CCR) Milepoints: From: 3.426 To: 13.278  Milepoints: From: 0 To: 1.324  Purpose and Need: RELIABILITY / SCOPING STUDY(O)	FUNDING	PHASE	YEAR	AMOUNT	
WEBSTER	Parent No.:				SPB	P	2010	\$110,000	
	2006 02 . 8303.0	22 _ 8303.00				Tota	ı	\$110,000	
				•					
HOPKINS		02 _ 8305.00 US-41 Parent No.: 02 _ 8305.00	JS-41  1.200 WIDEN NORTH MAIN STREET FROM HOSPITAL DRIVE TO KY-281. (06CCN)  Milepoints: From:16.989 To: 17.548  Purpose and Need: RELIABILITY / MAJOR WIDENING(O)	WIDEN NORTH MAIN STREET FROM HOSPITAL DRIVE TO KY-281. (06CCN)	FUNDING	PHASE	YEAR	AMOUNT	
				SP	D	2010	\$980,000		
	2000 02 . 8303.0	U			SP	R	2011	\$920,000	
					SP	U	2011	\$1,180,000	
					SP	C	2012	\$10,130,000	
						Tota	ıl	\$13,210,000	
HOPKINS		08 02 . 8500.00 WK-9001		WESTERN KENTUCKY PARKWAY/KY109 INTERCHANGE IMPROVEMENTS. (I-69 CORRIDOR IMPROVEMENT). (08CCN)	FUNDING	PHASE	YEAR	AMOUNT	
	Parent No.:	0		Milepoints: From:24.3 To: 24.5	NHG	D	2010	\$500,000	
	2008 02 . 8500.0	02 _ 8500.00	_ 8500.00		Purpose and Need: RELIABILITY / I-CHANGE RECONST(O)	NHG	R	2011	\$500,000
					NHG	U	2011	\$300,000	
					NHG	C	2012	\$4,500,000	
						Tota	ıl	\$5,800,000	
HOPKINS	2008 02 _ 8501.0	02 _ 8501.00 US-62	.521 US-62; THREE LANES FROM BOARD OF EDUCATION TO CITY PARK IN DAW SPRINGS. (08CCN)(10CCR)	US-62; THREE LANES FROM BOARD OF EDUCATION TO CITY PARK IN DAWSON SPRINGS (08CCN)(10CCP)	FUNDING	PHASE	YEAR	AMOUNT	
	Parent No.:			Milepoints: From: 829 To: 1.35	STP	D	2010	\$250,000	
	2008 02 . 8501.0	0		Purpose and Need: RELIABILITY / MINOR WIDENING(O)	STP	R	2010	\$500,000	
					STP	U	2010	\$500,000	
					STP	C	2012	\$1,500,000	
						Tota	ıl	\$2,750,000	

#### KENTUCKY TRANSPORTATION CABINET SIX YEAR HIGHWAY PLAN

THRU FY-

DESCRIPTION

COUNTY

ITEM NO. & PARENT NO. ROUTE LENGTH KY-3052 CONSTRUCT A LEFT TURN LANE BY PROVIDING A THREE LANE CURVE ON KY-FUNDING PHASE YEAR AMOUNT HOPKINS 2008 02 \_ 8507.00 3052. (08CCN)(10CCR) Parent No.: \$250,000 SPR D 2010 Milepoints: From:0 To: .2 2008 02 \_ 8507.00 Purpose and Need: SAFETY / SAFETY-HAZARD ELIM(P) SPB 2010 \$100,000 SPB U 2010 \$1,000,000 SP  $\mathbf{c}$ 2011 \$2,500,000 Total \$3,850,000 EB-9004 1.040 UPGRADE MORTON'S GAP INTERCHANGE AT MP 37.07 TO INTERSTATE AMOUNT HOPKINS FUNDING PHASE YEAR 8633.00 2010 02 STANDARDS (I-69 CORRIDOR IMPROVEMENT), (10CCN) Parent No.: SB2 D 2011 \$850,000 Milepoints: From:36.5 To: 37.54 2010 02 \_ 8633.00 SB2 Purpose and Need: SAFETY / SAFETY(P) R 2011 \$600,000 Total \$1,450,000 HOPKINS KY-70 .241 WIDEN KY-70 (PRINCETON ROAD) FROM US-41 WESTERLY TO SEMINARY FUNDING PHASE YEAR AMOUNT 8634.00 2010 02 STREET. (10CCN) Parent No.: SB2 D 2011 \$400,000 Milepoints: From:18.412 To: 18.653 02 . 8634.00 2010 Purpose and Need: RELIABILITY / MAJOR WIDENING(O) Total \$400,000 KY-30 2.900 I-75 TO MOUNTAIN PARKWAY; RELOCATE KY-30 FROM 0.3 MI W OF WELCHBURG FUNDING PHASE YEAR AMOUNT JACKSON 2000 11 \_ 278.27 ROAD E TO US-421 NEAR TYNER. (03KYD)(U-04DEOB)(04CCR)(08CCN)(10CCR) Parent No.: SP C 2012 \$20,800,000 Milepoints: From: To: 1996 11 . 278.20 Purpose and Need: RELIABILITY / RELOCATION(O) Total \$20,800,000 I-264 PHASE 1: CLEAN AND PAINT STEEL BRIDGES AND STEEL BEARINGS ON THE JEFFERSON FUNDING PHASE YEAR AMOUNT 2010 05 \_ 15.10 WATTERSON EXPRESSWAY. (2008BOPC)(10CCR) Parent No.: IM C 2011 \$5,000,000 Milepoints: From: To: 2008 05 . 15.00 Purpose and Need: RELIABILITY / BRIDGE PAINTING(P) Total \$5,000,000 I-265 SNYDER FREEWAY; RECONSTRUCT 2 RAMPS AT I-265/I-64 INTERCHANGE EAST JEFFERSON .300 FUNDING PHASE YEAR AMOUNT 2000 05 \_ 21.00 OF LOUISVILLE. (DESIGNED WITH 5-41.00)(2006BOPP) Parent No.: IM \$3,150,000 R 2010 Milepoints: From:25.3 To: 25.6 2000 05 . 21.00 IM U 2010 \$2,170,000 Purpose and Need: ECONOMIC DEVELOPMENT / I-CHANGE RECONST(O) IM  $\mathbf{C}$ 2012 \$25,000,000 Total \$30,320,000 KY-1447 6.000 LANDSCAPING FOR THE WESTPORT ROAD CORRIDOR FROM HUBBARDS LANE JEFFERSON 2004 FUNDING PHASE YEAR AMOUNT 05 \_ 28.70 TO HURSTBOURNE PARKWAY. (2004BOPC) Parent No.: SP  $\mathbf{c}$ 2010 \$1,130,000 Milepoints: From:.926 To: 5.245 \_ 28.00 2000 05 Purpose and Need: RELIABILITY / TRANSP ENHANCEMENT(P) Total \$1,130,000 I-265 .300 SNYDER FREEWAY; RECONSTRUCT I-265/US-60 INTERCHANGE TO ENHANCE FUNDING JEFFERSON \_ 41.00 PHASE YEAR AMOUNT 2000 05 CAPACITY AND SAFETY (DESIGNED WITH 5-21.00); ALT. 1 IMPROVEMENTS ON Parent No.: IM R 2010 \$110,000 SOUTH SIDE, (2006BOPP) 2000 05 \_ 41.00 Milepoints: From:26.645 To: 26.945 IM U 2010 \$370,000 Purpose and Need: ECONOMIC DEVELOPMENT / I-CHANGE RECONST(O) IM 2011 \$3,680,000 Total \$4,160,000

COUNTY	ITEM NO. & PARENT	NO. ROUTE	LENGT	H DESCRIPTION	FU	ND-SCHEDU	ULING INFORM	ATION
JEFFERSON	2004 05 48.2 Parent No.: 2000 05 48.0		2.200	INTERIM IMPROVEMENTS ON I-71 INCLUDING ADDITION OF NB AND SB AUXILIARY LANES ON I-71 AND I-264. (2004BOPC)(10CCR) Milepoints: From:3.6 To: 5.8 Purpose and Need: RELIABILITY / RECONSTRUCTION(O)	FUNDING NH	PHASE C Total	YEAR 2012	AMOUNT \$5,000,000 \$5,000,000
JEFFERSON	2004 05 48.3 Parent No.: 2000 05 48.0		2.300	RECONSTRUCTION OF THE I-71/I-265 (SNYDER FREEWAY) INTERCHANGE (INTERIM IMPROVEMENTS), (2004BOPC)(08CCR)(10CCR) Milepoints: From:7.5 To: 9.8 Purpose and Need: RELIABILITY / RECONSTRUCTION(O)	FUNDING NH	PHASE D Tota	YEAR 2012	AMOUNT \$500,000 \$500,000
JEFFERSON	2004 05 48.9  Parent No.: 2000 05 48.0			TRIMARC IMPROVEMENTS ON 1-71 FROM NEAR KENNEDY (MP 0.00) TO THE GENE SNYDER FREEWAY (MP 9.80). (2004BOPC) Milepoints: From:0 To: 9.8 Purpose and Need: RELIABILITY / ITS(P)	FUNDING SP	PHASE C Total	YEAR 2011	AMOUNT \$6,730,000 \$6,730,000
JEFFERSON	2000 05 . 52.0 Parent No.: 2000 05 . 52.0		.200	RECONSTRUCT I-64/HURSTBOURNE PARKWAY INTERCHANGE AND RAMPS AND OTHER NEEDED IMPROVEMENTS TO HURSTBOURNE PARKWAY.(08CCR) Milepoints: From:14.894 To: 15.094 Purpose and Need: ECONOMIC DEVELOPMENT / I-CHANGE RECONST(O)	FUNDING IM IM	PHASE  D  C	YEAR 2010 2011	AMOUNT \$800,000 \$10,000,000 \$10,800,000
JEFFERSON	2000 05 . 63.0 Parent No.: 2000 05 . 63.0		.300	I-64 BRIDGE (SHERMAN MINTON) OVER OHIO RIVER @ LOUISVILLE (B279); JOINT PROJECT WITH INDIANA TO PERFORM IN-DEPTH INSPECTION. (056B00279N) Milepoints: From:0 To: .316 Purpose and Need: SAFETY / BRIDGE INSPECTION(P)	FUNDING IM	PHASE C Total	YEAR 2010	AMOUNT \$160,000 \$160,000
JEFFERSON	2000 05 . 91.0 Parent No.: 2000 05 . 91.0		1.500	WIDEN FROM 2 TO 4 LANES FROM BEARGRASS CREEK TO ZORN AVENUE. (LOU T.I.P.) (KYTC MATCH) (SEE 5-91.07 FOR ADDITIONAL 'KYD' FUNDING FOR R PHASE.) (SUBJECT TO FISCAL CONSTRAINT PENDING MPO TIP).  Milepoints: From:1.6 To: 2.925  Purpose and Need: RELIABILITY / MAJOR WIDENING(O)	FUNDING SLO SLO SLO	PHASE  R  U  C	YEAR 2010 2010 2012	AMOUNT \$5,430,000 \$5,700,000 \$11,190,000 \$22,320,000
JEFFERSON	2000 05 . 110.0 Parent No.: 2000 05 . 110.0		1.100	CLEAN AND PAINT THE GEORGE ROGERS CLARK MEMORIAL BRIDGE CARRYING US-31 OVER THE OHIO RIVER BETWEEN LOUISVILLE, KENTUCKY AND JEFFERSONTOWN, INDIANA (THIS STRUCTURE IS 100% OWNED AND MAINTAINED BY KENTUCKY) (B118): (056B00118N) Milepoints: From:0 To: 1.089 Purpose and Need: RELIABILITY / BRIDGE PAINTING(P)	FUNDING SP	PHASE C Total	YEAR 2011	AMOUNT \$18,000,000 \$18,000,000
JEFFERSON	2000 05 _ 122.0 Parent No.: 2000 05 _ 122.0		.200	MAJOR REVISION OF THE INTERSECTION LOCATED AT THE OUTER LOOP, FEGENBUSH LANE, AND BEULAH CHURCH ROAD. TURN LANE TO BE COMPLETED BY TRANSPORTATION CABINET PER AGREEMENT. (04CCN)(08CCR)(10CCR) Milepoints: From:9.944 To: 10.009  Purpose and Need: SAFETY / SAFETY(P)	FUNDING SB2 SB2 SB2 SB2 SP	PHASE  D  R  U  C	YEAR 2010 2010 2010 2011	AMOUNT \$100,000 \$5,000,000 \$2,500,000 \$4,750,000 \$12,350,000
JEFFERSON	2000 05 . 136.0 Parent No.: 2000 05 . 136.0			CLEAN AND PAINT ALL STEEL BRIDGES AND STEEL BEARINGS ON THE GENE SNYDER FREEWAY(10CCR) Milepoints: From: To: Purpose and Need: RELIABILITY / BRIDGE PAINTING(P)	FUNDING SP	PHASE C Total	YEAR 2010	AMOUNT \$18,000,000 \$18,000,000

COUNTY	ITEM NO. & PARE	NT NO. ROUTE	LENGTI	DESCRIPTION	FI	JND-SCHEDU	JLING INFO	RMATION
JEFFERSON	2006 05 . 15 Parent No.: 2000 05 . 15		.400	PRIORITY SECTION - ADD AUXILIARY LANE ON I-64 WB AS IT APPROACHES I-264. (2006BOPC)(10CCR) Milepoints: From:.502 To:.779 Purpose and Need: RELIABILITY / RECONSTRUCTION(O)	FUNDING IM IM	PHASE U C	YEAR 2010 2011	AMOUNT \$500,000 \$2,200,000 \$2,700,000
JEFFERSON	2006 05 . 18 Parent No.: 2006 05 . 18			SIGNAL SYSTEM IMPROVEMENTS IN JEFFERSON COUNTY. Milepoints: From: To: Purpose and Need: RELIABILITY / SIGNAL SYS IMPROVE(P)	FUNDING SP	PHASE C Tota	YEAR 2010	AMOUNT \$500,000 \$500,000
JEFFERSON	2006 05 . 18 Parent No.: 2006 05 . 18			SIGNAL SYSTEM IMPROVEMENTS IN JEFFERSON COUNTY. Milepoints: From: To: Purpose and Need: RELIABILITY / SIGNAL SYS IMPROVE(P)	FUNDING SP	PHASE C Tota	YEAR 2010	AMOUNT \$910,000 \$910,000
JEFFERSON	2006 05 . 20 Parent No.: 2006 05 . 20			RECONSTRUCT SECOND CURVE ONLY ON I-65 SOUTHBOUND RAMP AT KY-1065 (OUTER LOOP). Milepoints: From:0 To:.621 Purpose and Need: SAFETY / SAFETY(P)	FUNDING IM	PHASE C Tota	YEAR 2010	AMOUNT \$1,820,000 \$1,820,000
JEFFERSON	2006 05 . 20 Parent No.: 2006 05 . 20		.100	EXTEND LEFT TURN LANE ON US-60 AT 1-265 NORTHBOUND.  Milepoints: From:12 To: 12.1  Purpose and Need: SAFETY / SAFETY(P)	FUNDING SP	PHASE C Tota	YEAR 2010	AMOUNT \$90,000 \$90,000
JEFFERSON	2000 05 _ 24 Parent No.: 1996 05 _ 24		1.900	WIDEN BLUE LICK ROAD FROM BULLITT COUNTY LINE NORTH TO THE SNYDER FREEWAY (LOU T.I.P.)(08CCR)(10CCR) Milepoints: From:0 To: 1.873 Purpose and Need: RELIABILITY / MAJOR WIDENING(O)	FUNDING SPB SP SP	PHASE  R U C	YEAR 2010 2010 2012	AMOUNT \$10,230,000 \$8,860,000 \$11,100,000 \$30,190,000
JEFFERSON	2010 05 . 2-2 Parent No.: 2000 05 . 24		.970	SNYDER FREEWAY TO BLUEBELL DRIVE (LOU T.I.P.) (SECTION 2) (CONSTRUCTION SEQUENCE 2)(RU-04DEOB)(2008BOPC) Milepoints: From:1.873 To: 2.84 Purpose and Need: RELIABILITY / MINOR WIDENING(O)	FUNDING SP SP SP	PHASE  R U C	YEAR 2010 2010 2012	AMOUNT \$3,350,000 \$1,000,000 \$7,250,000 \$11,600,000
JEFFERSON	2000 05 _ 24 Parent No.: 2000 05 _ 24		.760	BLUEBELL DRIVE TO KY-61 (LOU T.I.P.) (SECTION 3) (CONSTRUCTION SEQUENCE 1)(RU-04DEOB)(2008BOPC) Milepoints: From:2.84 To: 3.6 Purpose and Need: RELIABILITY / MINOR WIDENING(O)	FUNDING SPB SPB SPB	PHASE  R U C	YEAR 2010 2010 2012	AMOUNT \$2,700,000 \$2,300,000 \$4,560,000 \$9,560,000
JEFFERSON	2006 05 25 Parent No.: 2006 05 25		.100	EXTEND DUAL LEFT TURN LANES ON KY-1747 (HURSTBOURNE LN) AT BUNSEN PKWY. Milepoints: From:11.409 To: 11.509 Purpose and Need: SAFETY / SAFETY(P)	FUNDING SP	PHASE C Tota	YEAR 2010	AMOUNT \$210,000 \$210,000

#### KENTUCKY TRANSPORTATION CABINET SIX YEAR HIGHWAY PLAN

THRU FY-2010

DESCRIPTION

COUNTY

ITEM NO. & PARENT NO. ROUTE LENGTH I-265 .700 IMPROVE I-265/KY-61 (PRESTON HWY) INTERCHANGE AS RECOMMENDED BY FUNDING PHASE YEAR AMOUNT JEFFERSON 2006 05 263.00 KIPDA'S INTERCHANGE STUDY. Parent No.: IM \$2,640,000 C 2010 Milepoints: From:11.3 To: 12 2006 05 . 263.00 Purpose and Need: SAFETY / SAFETY(P) Total \$2,640,000 I-265 .800 IMPROVE I-265/US-31E (BARDSTOWN RD) INTERCHANGE AS RECOMMENDED BY JEFFERSON FUNDING PHASE YEAR AMOUNT 2006 05 264.00 KIPDA'S INTERCHANGE STUDY. Parent No.: IM  $\mathbf{c}$ 2010 \$1,560,000 Milepoints: From:16.9 To: 17.7 05 \_ 264.00 Purpose and Need: SAFETY / SAFETY(P) Total \$1,560,000 IMPROVE US 31-E SOUTH OF I-265 (BARDSTOWN ROAD)INTERCHANGE TO US-31E JEFFERSON 2010 05 \_ 264.10 FUNDING PHASE YEAR AMOUNT PROVIDE TURN LANES AND NEW ACCESS.(10CCR) Parent No.: NH R 2010 \$25,000 Milepoints: From:4.5 To: 4.926 2010 05 \_ 264.10 Purpose and Need: SAFETY / SAFETY(P) NH  $\mathbf{U}$ 2010 \$100,000 NH C 2011 \$2,400,000 Total \$2,525,000 I-265 .500 IMPROVE I-265/KY-146 (LAGRANGE RD) INTERCHANGE AS RECOMMENDED BY JEFFERSON 271.00 FUNDING PHASE YEAR AMOUNT 2006 05 KIPDA'S INTERCHANGE STUDY. Parent No.: IM 2010 \$1,500,000 C Milepoints: From:30 To: 30.5 2006 05 . 271.00 Purpose and Need: SAFETY / SAFETY(P) Total \$1,500,000 KY-841 .800 IMPROVE KY-841/STONESTREET ROAD INTERCHANGE AS RECOMMENDED BY JEFFERSON FUNDING PHASE YEAR AMOUNT 2006 05 \_ 284.00 KIPDA'S INTERCHANGE STUDY. Parent No.: STP 2010 \$360,000 Milepoints: From:2.7 To: 3.5 2006 05 . 284.00 Purpose and Need: SAFETY / SAFETY(P) Total \$360,000 IMPROVE I-64/KY-913 (BLANKENBAKER RD) INTERCHANGE AS RECOMMENDED JEFFERSON I-64 .700 FUNDING PHASE YEAR 286.00 AMOUNT 2006 05 BY KIPDA'S INTERCHANGE STUDY. Parent No.: IM C 2010 \$1,920,000 Milepoints: From:16.8 To: 17.55 05 \_ 286.00 2006 Purpose and Need: SAFETY / SAFETY(P) Total \$1,920,000 KY-22 .520 IMPLEMENT TRAFFIC FLOW IMPROVEMENT FROM CHAMBERLAIN LANE TO KY-**JEFFERSON** FUNDING PHASE YEAR AMOUNT 05 \_ 320.20 1694. (LOCAL PARTICIPATION)(2002BOPC)(TO BE LET WITH 5-320.30 AND 5-Parent No.: SP C 2010 \$6,500,000 320,40)(TO BE LET BY KYTC). 2000 05 . 320.00 Milepoints: From:4.03 To: 4.42 Total \$6,500,000 Purpose and Need: SAFETY / SAFETY(P) .200 RECONSTRUCT KY-22 FROM HITT ROAD TO MURPHY LANE, (DESIGN AND ROW KY-22 JEFFERSON 05 \_ 320.40 FUNDING PHASE YEAR AMOUNT BY AGREEMENT WITH METRO LOUISVILLE; UTILITIES AND CONSTRUCTION BY Parent No.: SPR C 2010 \$1,460,000 KYTC) (TO BE LET WITH 5-320.20 AND 5-320.30)(06CCN) (2004BOPC)(08CCR) 2000 05 \_ 320.00 Milepoints: From: 5.185 To: 5.639 Total \$1,460,000 Purpose and Need: RELIABILITY / MINOR WIDENING(O) KY-1931 2.600 WIDEN GREENWOOD ROAD FROM GREENBELT HWY TO DIXIE HWY (US-31W) (5-**JEFFERSON** . 323.01 FUNDING PHASE YEAR AMOUNT 2000 05 LANE IMPROVEMENT) (98CCR)(R-04DEOB)(04CCR)(BOP2006P)(10CCR) Parent No.: SPP 2012 \$10,480,000 Milepoints: From:.54 To: 3.148 05 . 323.01 2000 SPP U 2012 Purpose and Need: RELIABILITY / MAJOR WIDENING(O) \$3,940,000 Total \$14,420,000

### KENTUCKY TRANSPORTATION CABINET SIX YEAR HIGHWAY PLAN

FY - 2010 THRU FY - 2012

DESCRIPTION

COUNTY

ITEM NO. & PARENT NO.

ROUTE LENGTH

JEFFERSON KY-1931 2.600 CONSTRUCT RIGHT TURN LANE ON TERRY ROAD (KY 1727) AT THE GREENWOOD FUNDING PHASE YEAR AMOUNT 2006 05 . 323.10 ROAD (KY 1931) INTERSECTION, (2006BOPC) Parent No.: SP 2010 \$25,000 D Milepoints: From:1.3 To: 1.4 2000 05 . 323.01 Purpose and Need: SAFETY / SAFETY(P) SP U 2010 \$10,000 Total \$35,000 JEFFERSON KY-1747 1.600 WIDEN SOUTHBOUND HURSTBOURNE LANE TO 3 LANES FROM US-60 TO I-64. FUNDING PHASE YEAR AMOUNT 2000 05 \_ 344.01 (06CCR)(03KYD)(2006BOPP)(SEE 5-344.02 FOR KYD C PHASE) Parent No.: \$1,680,000 SP 2010 Milepoints: From:11.89 To: 13.503 2000 05 \_ 344.00 Purpose and Need: RELIABILITY / RECONSTRUCTION(O) SP U 2010 \$1,670,000 SP 2012 \$3,960,000 Total \$7,310,000 KY-1747 SOUTHBOUND HURSTBOURNE LANE: IMPROVEMENTS TO THE US-60 AND FUNDING PHASE YEAR JEFFERSON 2008 05 \_ 344.03 .100 AMOUNT HURSTBOURNE LANE INTERSECTION. (ADDITIONAL AMOUNT NEEDED TO Parent No.: SP 2010 \$700,000 SUPPLEMENT "KYD" FUNDS TO COVER COST) 2006 05 . 344.02 Milepoints: From:13.453 To: 13.553 Total \$700,000 Purpose and Need: RELIABILITY / RECONSTRUCTION(O) CR-1006C ENGLISH STATION ROAD IN LOUISVILLE; WIDEN TO 3 LANES FROM AVOCA JEFFERSON .850 FUNDING PHASE YEAR AMOUNT 2000 05 \_ 353.00 ROAD TO AIKEN ROAD. (SUBJECT TO FISCAL CONSTRAINT PENDING MPO Parent No.: SLO 2010 \$2,425,500 TIP). 1998 05 \_ 965.08 Milepoints: From:.773 To: 1.236 SLO  $\mathbf{U}$ 2011 \$247,470 Purpose and Need: RELIABILITY / MINOR WIDENING(O) SLO C 2012 \$3,093,376 Total \$5,766,346 KY-22 .400 INTERSECTION SAFETY IMPROVEMENTS ON KY-22 AT TEN BROECK WAY JEFFERSON FUNDING PHASE AMOUNT 05 . 371.11 YEAR INCLUDING PROVIDING LEFT TURN LANES. (2004BOPC) (DESIGN SHOWN UNDER Parent No.: SP R 2010 \$390,000 371.01). 1998 05 . 371.00 Milepoints: From: 2.85 To: 2.95 SP U 2010 \$440,000 Purpose and Need: SAFETY / SAFETY(P) SP  $\mathbf{c}$ 2012 \$980,000 Total \$1,810,000 KY-22 RECONSTRUCT KY-22 AT SPRINGCREST DRIVE. (06CCN) (2004BOPC) JEFFERSON FUNDING PHASE YEAR AMOUNT 2004 05 371.12 Milepoints: From:.982 To: 1.382 Parent No.: SP 2010 \$400,000 Purpose and Need: SAFETY / SAFETY(P) 1998 05 . 371.00 SP U 2010 \$600,000 SP  $\mathbf{c}$ 2012 \$1,190,000 Total \$2,190,000 KY-22 .400 RECONSTRUCT KY-22 AT GOOSE CREEK ROAD. (06CCN) (2004BOPC) JEFFERSON 2004 05 . 371.13 FUNDING PHASE YEAR AMOUNT Milepoints: From: 2.13 To: 2.53 Parent No.: SP R 2010 \$360,000 Purpose and Need: SAFETY / SAFETY(P) 1998 05 . 371.00 SP U 2010 \$690,000 SP C 2012 \$1,000,000 Total \$2,050,000

### KENTUCKY TRANSPORTATION CABINET SIX YEAR HIGHWAY PLAN

FY - 2010 THRU FY - 201

DESCRIPTION

COUNTY

ITEM NO. & PARENT NO.

ROUTE LENGTH

JEFFERSON KY-22 .500 RECONSTRUCT KY-22 AT BARBOUR LANE. (06CCN) (2004BOPC) FUNDING PHASE YEAR AMOUNT 05 . 371.14 Milepoints: From:1.512 To: 2.012 Parent No.: SP \$200,000 R 2010 Purpose and Need: SAFETY / SAFETY(P) 05 . 371.00 SP U 2010 \$130,000 SP  $\mathbf{C}$ 2012 \$430,000 Total \$760,000 JEFFERSON KY-22 .400 RECONSTRUCT KY-22 AT AVENUE OF THE WOODS AND CHATSWORTH. (06CCN) FUNDING PHASE YEAR AMOUNT 2004 05 . 371.15 (2004BOPC) Parent No.: SP R 2010 \$830,000 Milepoints: From:.623 To: 1.023 1998 05 \_ 371.00 Purpose and Need: SAFETY / SAFETY(P) SP U 2010 \$1,260,000 SP 2012 \$2,690,000 Total \$4,780,000 CS-2458C INTERSECTION IMPROVEMENT ON OLD KY-22 AT HERR LANE AND THE JEFFERSON .200 FUNDING PHASE YEAR AMOUNT . 371.16 2004 05 ENTRANCE TO BALLARD HIGH SCHOOL. (06CCR)(2004BOPC) Parent No.: SP R 2010 \$890,000 Milepoints: From:.338 To: .538 1998 05 . 371.00 SP U Purpose and Need: SAFETY / SAFETY(P) 2010 \$690,000 SP 2012 \$1,390,000 Total \$2,970,000 I-65 .100 EXTEND/RECONSTRUCT I-65 SB RAMP TO BROOK STREET FUNDING YEAR JEFFERSON 378.10 PHASE AMOUNT 05 Milepoints: From:0 To: .155 Parent No.: SLO C 2011 \$4,000,000 Purpose and Need: RELIABILITY / RECONSTRUCTION(O) 1998 378.00 Total \$4,000,000 JEFFERSON I-65 .100 RENOVATE I-65 BROOK ST. RAMP, LOUISVILLE. (2006KYD)(SEE 5-378.10 FOR "SLO" FUNDING PHASE YEAR AMOUNT 2004 05 . 378.11 COMPONENT) Parent No.: KYD C 2010 \$430,650 Milepoints: From:0 To: .155 2004 05 . 378.11 Purpose and Need: RELIABILITY / RECONSTRUCTION(O) Total \$430,650 JEFFERSON 21ST CENTURY PARKS PROJECT IN LOUISVILLE, KENTUCKY. (2005HPP-KY163) FUNDING PHASE YEAR AMOUNT 2004 05 . 393.02 Milepoints: From: Parent No.: HPP C 2010 \$27,533,280 Purpose and Need: RELIABILITY / TRANSP ENHANCEMENT(P) 05 . 393.02 2004 Total \$27,533,280 CR-1002M 1.800 RECONSTRUCT COOPER CHAPEL ROAD FROM 2 TO 3 LANES (3RD LANE WILL BE JEFFERSON 2000 \_ 403.00 FUNDING PHASE YEAR AMOUNT A CENTER TURN LANE) FROM KY 61 TO SMYRNA PARKWAY. PROJECT LENGTH Parent No.: SLO C 2011 \$7,150,000 IS 1.8 MILES. 2000 05 . 403.00 Milepoints: From:0 To: 1.853 Total \$7,150,000 Purpose and Need: RELIABILITY / MINOR WIDENING(O) 2,700 EXTEND COOPER CHAPEL ROAD FROM BEULAH CHURCH ROAD TO BARDSTOWN FUNDING JEFFERSON 05 404.01 PHASE YEAR AMOUNT ROAD (LOU T.I.P.) (ALL WORK BY LOUISVILLE Parent No.: SLO 2012 \$3,400,000 R METRO)(LOCALMATCH)(2004BOPC) (SUBJECT TO FISCAL CONSTRAINT PENDING 2000 - 404.00 MPO TIP). Total \$3,400,000 Milepoints: From: To: Purpose and Need: RELIABILITY / NEW ROUTE(O)

#### KENTUCKY TRANSPORTATION CABINET SIX YEAR HIGHWAY PLAN

THRU FY-

DESCRIPTION

COUNTY

ITEM NO. & PARENT NO.

ROUTE LENGTH US-150 .100 ALIGN INTERSECTION OF BROADWAY AND 18TH STREET BY MOVING THE FUNDING PHASE YEAR AMOUNT JEFFERSON 2004 05 \_ 413.00 SOUTH LEG OF 18TH STREET TO THE EAST Parent No.: SLO \$62,500 П 2010 Milepoints: From:1.07 To: 1.12 2004 05 . 413.00 Purpose and Need: SAFETY / SAFETY(P) SLO  $\mathbf{c}$ 2010 \$375,000 Total \$437,500 JEFFERSON US-60 FRANKFORT AVENUE; REALIGN INTERSECTION WITH STILZ AND HILLCREST. FUNDING PHASE YEAR AMOUNT 2004 05 \_ 417.00 (TO BE LET BY LOU METRO). (SUBJECT TO FISCAL CONSTRAINT PENDING MPO Parent No.: SLO 2010 \$70,000 2004 05 \_ 417.00 Milepoints: From:1.9 Total \$70,000 Purpose and Need: RELIABILITY / PE & ENVIRONMENTAL(O) KY-907 .700 WIDEN SOUTHSIDE DRIVE (KY-907) TO 5 LANES FROM NEW CUT ROAD TO FUNDING PHASE YEAR AMOUNT JEFFERSON 2004 05 437.01 NATIONAL TURNPIKE. (2004BOPC) (SUBJECT TO FISCAL CONSTRAINT PENDING Parent No.: SLO 2012 \$520,000 D MPO TIP). 05 . 437.00 Milepoints: From:6.31 To: 7.036 Total \$520,000 Purpose and Need: RELIABILITY / MAJOR WIDENING(O) CONSTRUCTION OF VARIOUS SIDEWALK PROJECTS IN LOUISVILLE METRO ON FUNDING PHASE YEAR AMOUNT JEFFERSON 05 439.03 VARIOUS LOCALLY MAINTAINED ROADS. (2006BOPC) (SUBJECT TO FISCAL OLDHAM Parent No.: SLO 2010 \$70,000 CONSTRAINT PENDING MPO TIP). BULLITT 05 . 439.02 Milepoints: From: To: Total \$70,000 Milepoints: From: To: Milepoints: From: To: Purpose and Need: SAFETY / BIKE/PED FACIL(O) INSTALLATION OF SIDEWALKS TO FIX GAPS IN PEDESTRIAN NETWORK ON JEFFERSON FUNDING PHASE YEAR AMOUNT 05 440.01 VARIOUS STATE MAINTAINED ROADS IN THE LOUISVILLE URBANIZED AREA. OLDHAM Parent No.: SLO C 2010 \$54,000 (SUBJECT TO FISCAL CONSTRAINT PENDING MPO TIP). BULLITT 2004 05 - 440.01 Milepoints: From: To: Total \$54,000 Milepoints: From: To: Milepoints: From: To: Purpose and Need: SAFETY / BIKE/PED FACIL(O) INSTALLATION OF SIDEWALKS TO FIX GAPS IN PEDESTRIAN NETWORK ON JEFFERSON FUNDING PHASE YEAR AMOUNT 440.02 2004 05 VARIOUS STATE MAINTAINED ROADS IN THE LOUISVILLE URBANIZED AREA. OLDHAM Parent No.: SLO \$56,000 C 2011 (SUBJECT TO FISCAL CONSTRAINT PENDING MPO TIP). BULLITT 2004 05 440.02 Milepoints: From: To: Total \$56,000 To: Milepoints: From: Milepoints: From: To: Purpose and Need: SAFETY / BIKE/PED FACIL(O) **JEFFERSON** SENECA PARK LOOP EXTENSIONS (EAST AND WEST). (LOCAL MATCH)(ALL FUNDING PHASE YEAR AMOUNT 2004 05 442.00 WORK BY LOUISVILLE METRO)(2004BOPC) (SUBJECT TO FISCAL CONSTRAINT Parent No.: SLO C 2010 \$320,000 PENDING MPO TIP). \_ 965.09 2000 05 Milepoints: From: Total \$320,000 Purpose and Need: SAFETY / BIKE/PED FACIL(O) JEFFERSON SENECA PARK LOOP EXTENSIONS (EAST AND WEST). (LOCAL MATCH)(ALL FUNDING PHASE YEAR AMOUNT 442.02 2004 05 WORK BY LOUISVILLE METRO)(2004BOPC) (SUBJECT TO FISCAL CONSTRAINT Parent No.: SLO  $\mathbf{c}$ 2010 \$770,000 PENDING MPO TIP). 2004 05 . 442.00 Milepoints: From: To: Total \$770,000 Purpose and Need: SAFETY / BIKE/PED FACIL(O)

FY - 2010 THRU FY - 2012

COUNTY ITEM NO. & PARENT NO. ROUTE LENGTH DESCRIPTION FUND-SCHEDULING INFORMATION KY-2053 .300 MT. WASHINGTON ROAD (KY-2053) SECTION 1; FROM PRESTON TO MAPLE WAY. FUNDING PHASE YEAR AMOUNT JEFFERSON 2004 05 443.10 (KYTC MATCH)(2004BOPC)(FUNDING SUBJECT TO FISCAL CONSTRAINT PENDING Parent No.: SLO D 2010 \$320,000 MPO TIP) 2004 05 \_ 443.00 Milepoints: From:0 To: .343 SLO 2010 \$490,000 Purpose and Need: RELIABILITY / RECONSTRUCTION(O) U SLO 2010 \$120,000 Total \$930,000 KY-2053 2.460 MT. WASHINGTON ROAD (KY-2053) SECTION 2; FROM MAPLE WAY TO CEDAR FUNDING PHASE YEAR JEFFERSON 2004 05 443.20 AMOUNT CREEK RD. (KYTC MATCH)(2004BOPC)(FUNDING SUBJECT TO FISCAL Parent No.: SLO D 2010 \$290,000 CONSTRAINT PENDING MPO TIP) 2004 05 \_ 443.00 Milepoints: From:.343 To: 2.804 Total \$290,000 Purpose and Need: RELIABILITY / RECONSTRUCTION(O) RECONSTRUCT INTERSECTION OF KY-155 AND KY-148. (SUBJECT TO FISCAL JEFFERSON KY-155 .756 FUNDING PHASE YEAR AMOUNT 2000 05 446.00 CONSTRAINT PENDING MPO TIP). Parent No.: 2010 \$638,000 SLO R Milepoints: From: 3.947 To: 4.703 . 965.09 Purpose and Need: RELIABILITY / SAFETY(P) SLO U 2011 \$374,000 SLO  $\mathbf{c}$ 2012 \$1,034,000 Total \$2,046,000 KY-155 JEFFERSON CONSTRUCT LEFT TURN LANE ON KY 155 (TAYLORSVILLE RD.) AT OLD HEADY FUNDING PHASE YEAR AMOUNT 2008 05 464.00 ROAD, 1.6 MILES NORTHWEST OF THE I-265 UNDERPASS IN LOUISVILLE. Parent No.: SLO 2011 \$250,000 (2008BOPC) 2004 05 \_ 965.12 Milepoints: From:7.5 To: 7.58 SLO U 2011 \$130,000 Purpose and Need: RELIABILITY / MATCHED FED FUNDS(O) 2012 \$1,000,000 SLO Total \$1,380,000 LOUISVILLE MEDICAL CENTER DEVELOPMENT CORPORATION PROJECT, FUNDING PHASE YEAR JEFFERSON 2004 05 502.00 AMOUNT KENTUCKY. (05KYD-KY092)(ALL WORK BY LMCDC VIA AN INTERAGENCY Parent No.: KYD C 2010 \$491,964 AGREEMENT) 2004 05 502.00 Milepoints: From: Total \$491,964 Purpose and Need: RELIABILITY / MATCHED FED FUNDS(O) LOUISVILLE WATERFRONT PARK JOINTLY WITH INDIANA; CONSTRUCT **JEFFERSON** 508.10 FUNDING PHASE YEAR AMOUNT 2010 05 PEDESTRIAN FACILITIES ON "BIG FOUR" BRIDGE OVER THE OHIO RIVER. Parent No.: SPP  $\mathbf{c}$ 2012 (KENTUCKY'S SHARE OF PROJECT)(10CCR) \$12,000,000 . 508.10 2010 05 Milepoints: From: To: Total \$12,000,000 Purpose and Need: SAFETY / BIKE/PED FACIL(O) CONSTRUCT SHARED USE PATH FROM NEIGHBORHOOD SIDEWALK TO REAR OF JEFFERSON FUNDING PHASE YEAR AMOUNT 2004 05 513.00 SCHOOL PROPERTY, AND PROVIDE OUTDOOR CLASSROOM AMENITIES ALONG Parent No.: SLO 2010 \$12,500 THE SHARED USE PATH. PROJECT WILL INCLUDE WETLAND RESTORATION ON 2004 05 965.12 SCHOOL SITE. SLO C 2011 \$70,000 Milepoints: From: To: Total \$82,500 Purpose and Need: SAFETY / MATCHED FED FUNDS(O) LOUISVILLE BRIDGES: OVERALL PROJECT MITIGATION JEFFERSON 2006 05 700.02 FUNDING PHASE YEAR AMOUNT REQUIREMENTS.(CRAFTSMAN TRAINING) Parent No.: STP 2011 \$1,560,000 D Milepoints: From: 2006 05 . 700.02 Purpose and Need: RELIABILITY / ENVIRO MITIGATION(P) Total \$1,560,000 LOUISVILLE BRIDGES; OVERALL MISC DESIGN ACTIVITIES FUNDING PHASE YEAR AMOUNT **JEFFERSON** 2006 05 700.03 Milepoints: From: Parent No.: D 2012 \$8,100,000 Purpose and Need: RELIABILITY / ENVIRO MITIGATION(P) . 700.03 Total \$8,100,000

06 JUL 2010

#### KENTUCKY TRANSPORTATION CABINET SIX YEAR HIGHWAY PLAN

FY - 2010 THRU FY - 201

COUNTY ITEM NO. & PARENT NO. ROUTE LENGTH DESCRIPTION FUND-SCHEDULING INFORMATION JEFFERSON LOUISVILLE BRIDGES; SECTION ONE - KENNEDY INTERCHANGE DESIGN (GEC). FUNDING PHASE YEAR AMOUNT 05 701.00 (2008BOPC)(08CCR)(10CCR) Parent No.: GV1 2010 \$7,500,000 D Milepoints: From: To: 2006 05 . 711.20 Purpose and Need: RELIABILITY / I-CHANGE RECONST(O) Total \$7,500,000 LOUISVILLE BRIDGES: SECTION ONE - KENNEDY INTERCHANGE DESIGN. JEFFERSON FUNDING PHASE YEAR AMOUNT 2006 05 711.20 (08CCR)(10CCR) Parent No.: GV1 D 2010 \$7,950,000 Milepoints: From: To: 2006 05 . 711.20 Purpose and Need: RELIABILITY / I-CHANGE RECONST(O) Total \$7,950,000 LOUISVILLE BRIDGES: SECTION ONE - KENNEDY INTERCHANGE DESIGN. JEFFERSON 2006 05 711.30 FUNDING PHASE YEAR AMOUNT (08CCR)(10CCR) Parent No.: GV2 D 2011 \$62,400,000 Milepoints: From: 2006 05 . 711.30 Purpose and Need: RELIABILITY / I-CHANGE RECONST(O) Total \$62,400,000 I-65 LOUISVILLE BRIDGES; SECTION ONE - KENNEDY INTERCHANGE RIGHT OF WAY. FUNDING PHASE YEAR JEFFERSON 05 \_ 712.11 AMOUNT (08CCR)(2008BOPC)(10CCR) Parent No.: GV1 R 2010 \$38,550,000 Milepoints: From: 2006 05 . 712.10 Purpose and Need: RELIABILITY / I-CHANGE RECONST(O) Total \$38,550,000 LOUISVILLE BRIDGES: SECTION ONE - KENNEDY INTERCHANGE RIGHT OF JEFFERSON FUNDING PHASE YEAR AMOUNT 2006 05 712.30 WAY.(10CCR) Parent No.: GV2 R 2011 \$14,200,000 Milepoints: From: 2006 05 . 712.30 Purpose and Need: RELIABILITY / I-CHANGE RECONST(O) Total \$14,200,000 LOUISVILLE BRIDGES; SECTION ONE - KENNEDY INTERCHANGE RIGHT OF WAY. **JEFFERSON** 2006 . 712.40 FUNDING PHASE YEAR AMOUNT 05 Milepoints: From: To: Parent No.: IM 2011 \$12,300,000 Purpose and Need: RELIABILITY / I-CHANGE RECONST(O) 2006 05 . 712.40 Total \$12,300,000 LOUISVILLE BRIDGES: SECTION ONE - KENNEDY INTERCHANGE RIGHT OF WAY. FUNDING JEFFERSON PHASE YEAR AMOUNT 05 \_ 712.41 Milepoints: From: Parent No.: NH 2011 \$15,100,000 Purpose and Need: RELIABILITY / I-CHANGE RECONST(O) 2010 05 \_ 712.41 Total \$15,100,000 LOUISVILLE BRIDGES: SECTION ONE - KENNEDY INTERCHANGE FUNDING PHASE YEAR AMOUNT **JEFFERSON** 2006 05 713.00 UTILITIES.(10CCR) Parent No.: GV1 U 2010 \$800,000 Milepoints: From: To: 2006 05 . 713.00 Purpose and Need: RELIABILITY / I-CHANGE RECONST(O) Total \$800,000 **JEFFERSON** 2006 . 713.10 LOUISVILLE BRIDGES; SECTION ONE - KENNEDY INTERCHANGE UTILITIES. FUNDING PHASE YEAR AMOUNT 05 Milepoints: From: Parent No.: IM H 2011 \$11,700,000 05 . 713.10 Purpose and Need: RELIABILITY / I-CHANGE RECONST(O) 2006 Total \$11,700,000 LOUISVILLE BRIDGES; SECTION ONE - KENNEDY INTERCHANGE UTILITIES. FUNDING JEFFERSON PHASE YEAR AMOUNT \_ 713.20 Milepoints: From: To: \$14,300,000 Parent No.: NH U 2011 Purpose and Need: RELIABILITY / I-CHANGE RECONST(O) 2008 05 . 713.20 Total \$14,300,000

COUNTY	ITEM	NO. & PARENT NO.	ROUTE	LENGTH	DESCRIPTION	F	UND-SCHEDU	LING INFORMATION	1
JEFFERSON	2006	05 _ 715.20	-		UISVILLE BRIDGES; SECTION ONE - KENNEDY INTERCHANGE NSTRUCTION. (08CCR)	FUNDING		YEAR	AMOUNT
	2006	Parent No.: 05 _ 715.20		Mile	points: From: To: ose and Need: RELIABILITY / I-CHANGE RECONST(O)	IM	C Tota	2012 1	\$22,500,000 \$22,500,000
JEFFERSON	2006	05 _ 715.21 Parent No.:	-		UISVILLE BRIDGES; SECTION ONE - KENNEDY INTERCHANGE NSTRUCTION. (08CCR)	FUNDING		YEAR	AMOUNT
	2006	05 . 715.21			points: From: To: lose and Need: RELIABILITY / I-CHANGE RECONST(O)	NH	C Total	2012 I	\$27,500,000 \$27,500,000
JEFFERSON	2006	05 _ 721.30 Parent No.:	-		UISVILLE BRIDGES; SECTION TWO - DOWNTOWN BRIDGE DESIGN (KY ARE). (08CCR)(10CCR)			YEAR	AMOUNT
	2006	05 _ 721.30			points: From: To: ose and Need: RELIABILITY / NEW ROUTE(O)	GV1	D Tota	2010 I	\$4,000,000 \$4,000,000
JEFFERSON	2010	05 _ 721.40 Parent No.:	-	SHA	UISVILLE BRIDGES; SECTION TWO - DOWNTOWN BRIDGE DESIGN (KY ARE). (08CCR)(10CCR)			YEAR	AMOUNT
	2010	05 - 721.40			points: From: To: cose and Need: RELIABILITY / NEW ROUTE(O)	GV2	D Tota	2011 I	\$7,800,000 \$7,800,000
JEFFERSON	2006	05 _ 731.20	-		UISVILLE BRIDGES; SECTION FOUR - EAST END BRIDGE APPROACH DE CCR)(10CCR)			YEAR	AMOUNT
	2006	Parent No.: 05 _ 731.20		Mile	points: From: To: ose and Need: RELIABILITY / NEW ROUTE(O)	GV1	D Tota	2010 I	\$15,300,000 \$15,300,000
JEFFERSON	2006	05 _ 731.30	-		UISVILLE BRIDGES; SECTION FOUR - EAST END BRIDGE APPROACH DE CCR)(10CCR)	ESIGN. FUNDING	PHASE	YEAR	AMOUNT
	2006	Parent No.: 05 _ 731.30		Mile	points: From: To: ose and Need: RELIABILITY / NEW ROUTE(O)	GV2	D Tota	2011 I	\$15,600,000 \$15,600,000
JEFFERSON	2006	05 _ 732.20	-		UISVILLE BRIDGES; SECTION FOUR - EAST END BRIDGE APPROACH RI Y. (08CCR)(10CCR)			YEAR	AMOUNT
	2006	Parent No.: 05 _ 732.20		Mile	points: From: To: ose and Need: RELIABILITY / NEW ROUTE(O)	GV1	R Tota	2010 I	\$20,000,000 \$20,000,000
JEFFERSON	2006	05 _ 733.20	-		UISVILLE BRIDGES; SECTION FOUR - EAST END BRIDGE APPROACH UT CCR)(10CCR)		PHASE	YEAR	AMOUNT
	2006	Parent No.: 05 _ 733.20		Mile	points: From: To: ose and Need: RELIABILITY / NEW ROUTE(O)	GV2	U Tota	2011 I	\$31,200,000 \$31,200,000
JEFFERSON	2006	05 _ 735.40	-		UISVILLE BRIDGES; SECTION FOUR - EAST END BRIDGE APPROACH NSTRUCTION.	FUNDING		YEAR	AMOUNT
	2006	Parent No.: 05 _ 735.40		Mile	points: From: To: ose and Need: RELIABILITY / NEW ROUTE(O)	IF	C Tota	2012 I	\$81,100,000 \$81,100,000
JEFFERSON	2006	05 _ 741.20	-		UISVILLE BRIDGES; SECTION FIVE - EAST END OHIO RIVER BRIDGE DI CCR)(10CCR)	ESIGN. FUNDING	PHASE	YEAR	AMOUNT
	2006	Parent No.: 05 _ 741.20		Mile	points: From: To: ose and Need: RELIABILITY / NEW ROUTE(O)	GV1	D Tota	2010 I	\$5,700,000 \$5,700,000

FY - 2010 THRU FY - 2012

COUNTY ITEM NO. & PARENT NO. ROUTE LENGTH DESCRIPTION FUND-SCHEDULING INFORMATION LOUISVILLE BRIDGES; SECTION FIVE - EAST END OHIO RIVER BRIDGE FUNDING PHASE YEAR AMOUNT JEFFERSON 2006 05 \_ 745.00 CONSTRUCTION. Parent No.: IF \$43,300,000 C 2012 Milepoints: From: To: 2006 05 . 745.00 Purpose and Need: RELIABILITY / NEW ROUTE(O) Total \$43,300,000 I-264 2.291 REPAIR AND GRIND PAVEMENT ON WESTBOUND I-264 FROM MP 18.41 TO MP JEFFERSON FUNDING PHASE YEAR AMOUNT 2010 05 802.00 Parent No.: IM  $\mathbf{c}$ 2011 \$1,079,000 Milepoints: From:18.41 To: 20.701 2010 05 . 802.00 Purpose and Need: RELIABILITY / PAVEMENT REHAB-INT(P) Total \$1,079,000 JEFFERSON 2.291 REPAIR AND GRIND I-264 EASTBOUND FROM MP 18.41 TO 20.701 2010 05 803.00 I-264 FUNDING PHASE YEAR AMOUNT Milepoints: From:18.41 To: 20.701 Parent No.: IM C 2011 \$2,506,000 Purpose and Need: RELIABILITY / PAVEMENT REHAB-INT(P) 2010 05 \_ 803.00 Total \$2,506,000 US-42 1.000 US 42, ADD FIFTH (5TH) LANE FOR LEFT TURNS FROM HARRODS CREEK BRIDGE FUNDING JEFFERSON 05 972.00 PHASE YEAR AMOUNT TO RIVER ROAD.(10CCR) Parent No.: SPP R 2010 \$3,150,000 Milepoints: From: 9.628 To: 10.548 99 . 134.00 SPP  $\mathbf{U}$ 2010 \$1,040,000 Purpose and Need: SAFETY / SAFETY-HAZARD ELIM(P) SPP  $\mathbf{C}$ 2012 \$3,790,000 Total \$7,980,000 LOUISVILLE INCIDENT MANAGEMENT PROGRAM (TRIMARC) CONSTRUCTION. FUNDING PHASE JEFFERSON YEAR AMOUNT 1996 05 . 1012.12 (KYTC SHARE) Parent No.: CM 2010 \$1,410,000 Milepoints: From: To: 1996 05 . 1012.01 Purpose and Need: RELIABILITY / CONGESTION MITIGTN(O) Total \$1,410,000 REPLACE BRIDGE AND APPROACHES ON ECHO TRAIL OVER BRUSH RUN (C48) 200 JEFFERSON CR-1037H .100 FUNDING PHASE YEAR AMOUNT 2004 05 \_ 1047.00 FT. NORTH OF JCT. KY-1819. (SR=32.2): (056C00048N) Parent No.: BRZ C 2011 \$550,000 Milepoints: From:.033 To: .041 2004 05 \_ 1047.00 Purpose and Need: RELIABILITY / BRIDGE REPLACEMENT(P) Total \$550,000 CS-1020C .100 REPLACE BRIDGE AND APPROACHES ON WOOD ROAD OVER MIDDLE FORK OF **JEFFERSON** . 1048.00 FUNDING PHASE YEAR AMOUNT 05 BEARGRASS CREEK (C163) 0.2 MILE NORTH OF WHIPPS MILL. (SR=22.8): Parent No.: BRZ C 2010 \$480,000 (056C00163N) 2004 05 . 1048.00 Milepoints: From:.35 To: .45 Total \$480,000 Purpose and Need: RELIABILITY / BRIDGE REPLACEMENT(P) REPLACE BRIDGE AND APPROACHES ON OLD LAGRANGE ROAD OVER BRANCH CR-1010C .100 JEFFERSON 2004 05 1049.00 FUNDING PHASE YEAR AMOUNT OF GOOSE CREEK (C88) 0.3 MILE EAST OF LYNDON LANE (KY-2050). (SR=4.0): Parent No.: BRZ 2010 R \$70,000 (056C00088N) . 1049.00 2004 05 Milepoints: From:.34 To: .344 BRZ H 2010 \$90,000 Purpose and Need: RELIABILITY / BRIDGE REPLACEMENT(P) BRZ C 2010 \$450,000 Total \$610,000 US-42 .100 REPLACE BRIDGE AND APPROACHES OVER BEARGRASS CREEK ON EAST MAIN FUNDING PHASE YEAR JEFFERSON 2008 05 1052.00 AMOUNT STREET 0.25 MILE EAST OF US 31E (BAXTER AVE.) (B347) (SR=25.3), (056B00347N) Parent No.: \$150,000 BRO D 2010 Milepoints: From: .254 To: .265 05 . 1052.00 Purpose and Need: SAFETY / BRIDGE REPLACEMENT(P) BRO U 2012 \$50,000 Total \$200,000

## KENTUCKY TRANSPORTATION CABINET SIX YEAR HIGHWAY PLAN

FY - 2010 THRU FY - 2012

DESCRIPTION

COUNTY

ITEM NO. & PARENT NO.

ROUTE LENGTH

.100 CR-1019 REPLACE BRIDGE ON CR-1019 (MP 0.179) OVER BEE LICK CREEK; .4 MI NE-FUNDING PHASE YEAR AMOUNT JEFFERSON 2010 05 1061.00 MANSLICK RD-K2055; (STRUCTURALLY DEFICIENT, SR=4) 056C00104N Parent No.: BRZ 2012 \$200,000 D 2010 05 . 1061.00 Milepoints: From:.129 To: .229 Total \$200,000 Purpose and Need: RELIABILITY / BRIDGE REPLACEMENT(P) OLMSTED PARKS HISTORIC BRIDGES: REHABILITATE 11 BRIDGES THROUGH FUNDING PHASE YEAR **JEFFERSON** AMOUNT 2010 05 1062.00 OLMSTED PARK: (056C00032N, 056C00031N, 056C00026N, 056C00027N, 056C00028N, Parent No.: BRZ 2012 \$200,000 056C00030N, 056C00029N, 056C00034N, 056C00033N, 056C00139N, 056C00138N) 2010 05 \_ 1062.00 Milepoints: From: To: Total \$200,000 Purpose and Need: RELIABILITY / BRIDGE REHAB(P) JEFFERSON I-264 SHAWNEE EXPRESSWAY LANDSCAPING; I-264 AT DIXIE HIGHWAY. (2004BOPC) FUNDING PHASE YEAR 2000.76 AMOUNT 2004 05 Milepoints: From:7.4 To: 7.455 Parent No.: IM C 2011 \$1,020,000 Purpose and Need: RELIABILITY / TRANSP ENHANCEMENT(P) 2002 05 . 2000.70 Total \$1,020,000 I-264 7.800 SHAWNEE EXPRESSWAY LANDSCAPING; I-264 FENCING PROJECT. FUNDING PHASE YEAR AMOUNT JEFFERSON 05 \_ 2000.77 (2002BOPC)(10CCR) Parent No.: IM C 2011 \$110,000 Milepoints: From:.46 To: 8.22 05 \_ 2000.70 Purpose and Need: RELIABILITY / TRANSP ENHANCEMENT(P) Total \$110,000 JEFFERSON I-64 4.300 MILL 1" THIN OVERLAY ON I-64 FROM MP 20.765 IN JEFFERSON COUNTY TO MP FUNDING PHASE YEAR AMOUNT 2004 05 2038.00 25.094 IN SHELBY COUNTY. SHELBY Parent No.: IM С 2010 \$3,330,000 Milepoints: From: 20.765 To: 23.974 2004 05 \_ 2040.00 Milepoints: From:23.974 To: 25.094 Total \$3,330,000 Purpose and Need: RELIABILITY / PAVEMENT REHAB-INT(P) JEFFERSON I-65 SCOPING STUDY USING CURRENT STANDARDS/POLICIES TO EVALUATE SIGNING FUNDING PHASE YEAR AMOUNT 2043.01 2006 05 AND LIGHTING FOR I-65 FROM MP 128.13 TO MP 131.289 (2006BOPC). Parent No.: STP 2010 \$100,000 Milepoints: From:128.13 To: 131.289 2004 99 . 224.03 Purpose and Need: RELIABILITY / SCOPING STUDY DD (O) Total \$100,000 PAVEMENT REHAB CONSISTING OF DIAMOND GRIND ON KY 1703 IN BOTH **JEFFERSON** 2702.00 KY-1703 .810 FUNDING PHASE YEAR AMOUNT 2006 05 DIRECTIONS FROM MP 1.751 TO MP 2.561. (2006BOPC) (07PMP) Parent No.: SP C 2010 \$430,000 Milepoints: From:1.751 To: 2.561 2006 99 278.14 Purpose and Need: RELIABILITY / PAVEMENT REHAB-PRI(P) Total \$430,000 KY-155 IMPROVE STREETSCAPE, RECONSTRUCT SIDEWALKS, AND ENHANCE JEFFERSON \_ 3013.00 FUNDING PHASE YEAR AMOUNT LANDSCAPING FROM COLLEGE DRIVE TO RUCKRIEGEL PARKWAY (KIPDA ID Parent No.: SLO C 2010 \$840,000 1581)(2008BOPC)(FUNDING SUBJECT TO FISCAL CONSTRAINT) 2008 . 3013.00 05 Milepoints: From: 8.925 To: 9.77 Total \$840,000 Purpose and Need: SAFETY / BIKE/PED FACIL(O) WIDEN BLUE LICK ROAD FROM BULLITT COUNTY LINE NORTH TO THE SNYDER KY-1450 1.900 FUNDING PHASE YEAR AMOUNT JEFFERSON 2008 05 8010.00 FREEWAY (LOU T.I.P.) (CCN) Parent No.: SP R 2010 \$4,635,000 Milepoints: From:0 To: 3.542 05 \_ 8010.00 Purpose and Need: RELIABILITY / MAJOR WIDENING(O) Total \$4,635,000

### KENTUCKY TRANSPORTATION CABINET SIX YEAR HIGHWAY PLAN

FY - 2010 THRU FY - 2012

DESCRIPTION

COUNTY

ITEM NO. & PARENT NO.

ROUTE LENGTH

FUNDING PHASE CR-1007G WIDEN BUECHEL BANK RD. TO 3 LANES FROM GE APPLIANCE PARK TO YEAR AMOUNT JEFFERSON 05 8105.00 BUECHEL BYPASS. (02CCN)(08CCR)(10CCR) Parent No.: SPR \$1,030,000 R 2010 Milepoints: From:.114 To: 1.004 2002 05 8105.00 Purpose and Need: RELIABILITY / MINOR WIDENING(O) SPR U 2010 \$420,000 SPP  $\mathbf{C}$ 2012 \$2,600,000 Total \$4,050,000 INSTALL SOUND BARRIER ON THE NORTHSIDE OF WATTERSON EXPRESSWAY JEFFERSON I-264 FUNDING PHASE YEAR AMOUNT 2002 05 8106.00 FROM THE WEST SIDE OF THE NEWBURG INTERCHANGE GOING 1,000 FEET Parent No.: SP C 2010 \$290,000 WEST. (02CCN) 2002 05 8106.00 Milepoints: From:14.06 To: 14.25 Total \$290,000 Purpose and Need: RELIABILITY / ENVIRO MITIGATION(P) JEFFERSON KY-1819 2.500 RECONSTRUCT BILLTOWN ROAD, (04CCN)(06CCN)(08CCR)(10CCR) FUNDING PHASE YEAR AMOUNT 2004 05 8203.00 Milepoints: From: 5.125 To: 7.669 Parent No.: SPB 2010 \$1,580,000 R Purpose and Need: RELIABILITY / RECONSTRUCTION(O) 2004 . 8203.00 SPB U 2010 \$2,000,000 SP  $\mathbf{c}$ 2011 \$5,000,000 Total \$8,580,000 KY-2053 IMPROVE AND WIDEN MT WASHINGTON ROAD FROM PRESTON HIGHWAY TO JEFFERSON FUNDING PHASE YEAR AMOUNT 2010 05 8205.10 PENN RUN CREEK BRIDGE. (10CCN) Parent No.: SB2 D 2011 \$550,000 Milepoints: From: To: 2010 05 . 8205.10 Purpose and Need: RELIABILITY / MINOR WIDENING(O) SP R 2011 \$2,500,000 2011 \$1,700,000 Total \$4,750,000 KY-2053 IMPROVE AND WIDEN MT. WASHINGTON ROAD FROM PENN RUN CREEK BRIDGE FUNDING PHASE YEAR AMOUNT JEFFERSON 2010 05 8205.20 TO CEDAR CREEK ROAD. (10CCN) Parent No.: SP 2012 D \$650,000 Milepoints: From: To: 2010 05 . 8205.20 Purpose and Need: RELIABILITY / MINOR WIDENING(O) SP R 2012 \$1,500,000 SP П 2012 \$1,300,000 Total \$3,450,000 JEFFERSON KY-2053 DESIGN AND CONSTRUCT (PHASE 1) OF A NEW NORTH/SOUTH PARK ROAD WEST FUNDING PHASE YEAR AMOUNT 8400.00 2008 05 OF MCNEELY LAKE FROM COOPER CHAPEL ROAD TO MT. WASHINGTON ROAD. Parent No.: SP D 2010 \$1,102,500 (08CCN) 05 . 8400.00 SP R 2011 \$364,600 Milepoints: From: To: SP U 2011 \$303,900 Purpose and Need: RELIABILITY / NEW ROUTE(O) Total \$1,771,000 KY-2053 JEFFERSON 05 \_ 8401.00 DESIGN AND CONSTRUCT (PHASE 2) CONNECTION FROM SOUTH MCNEELY LAKE FUNDING PHASE YEAR AMOUNT 2008 ACCESS AREA TO PHASE 1. (08CCN) Parent No.: D 2012 \$911,600 Milepoints: From: . 8401.00 2008 05 Purpose and Need: RELIABILITY / NEW ROUTE(O) Total \$911,600 KY-841 .100 INSTALL SOUND BARRIER ON BOTH SIDES OF KY-841 AT WATSONVILLE ROAD. FUNDING PHASE YEAR JEFFERSON . 8403.00 AMOUNT Parent No.: SPR C 2010 \$2,435,300 2008 05 . 8403.00 Milepoints: From:3.55 To: 3.85 Total \$2,435,300 Purpose and Need: RELIABILITY / ENVIRO MITIGATION(P)

COUNTY	ITEM	NO. & PARENT NO.	ROUTE	LENGT	H DESCRIPTION	FU	JND-SCHEDU	LING INFORMA	ATION
JEFFERSON	2008	05 _ 8404.00	I-264		INSTALL SOUND BARRIER ON NORTH SIDE OF 1-264 AT CORVAIR COURT. (08CCN)	FUNDING	PHASE	YEAR	AMOUNT
	2008	Parent No.: 05 _ 8404.00			Milepoints: From:8.5 To: 9.1 Purpose and Need: RELIABILITY / ENVIRO MITIGATION(P)	SPB	C Total	2010	\$2,221,448 \$2,221,448
JEFFERSON	2008	05 _ 8408.00 Parent No.:	KY-1931	2.600	WIDEN GREENWOOD ROAD FROM GREENBELT HWY TO DIXIE HWY (US-31W) (5- LANE IMPROVEMENT) (98CCR)(R-04DEOB)(04CCR) (08CCN)	FUNDING SP	PHASE R	YEAR 2010	AMOUNT \$3,200,000
	2008 05 . 8408.00	05 _ 8408.00	98.00		Milepoints: From:.54 To: 3.139 Purpose and Need: RELIABILITY / MINOR WIDENING(O)	SP SP	U C Total	2011 2012	\$3,500,000 \$10,000,000 \$16,700,000
JEFFERSON	2008 2008	05 _ 8410.00 Parent No.: 05 _ 8410.00	1-265	.400	DESIGN AND CONSTRUCT A SOUND BARRIER WALL ALONG THE NORTH SIDE OF THE GENE SNYDER FREEWAY BETWEEN MILEPOST 12.3 AND 12.7 TO REDUCE NOISE AT THE WESLEY MANOR RETIREMENT COMMUNITY. (08CCN)  Milepoints: From:12.3 To: 12.7	FUNDING SP	PHASE C Total	YEAR 2010	AMOUNT \$856,000 \$856,000
JEFFERSON	2008 2008	05 _ 8412.00 Parent No.: 05 _ 8412.00	-		Purpose and Need: RELIABILITY / ENVIRO MITIGATION(P)  CONSTRUCT A RAILROAD SAFETY CROSSING, IMPROVE LIGHTING, ERECT SIGNALS, AND ROADWAY CROSSINGS FROM THE OHIO RIVER BRIDGE CROSSING SOUTH OF ALGONQUIN PARKWAY AND THE UNIVERSITY OF LOUISVILLE. (08CCN)	FUNDING HES	PHASE C Total	YEAR 2010	AMOUNT \$200,000 \$200,000
					Milepoints: From: To: Purpose and Need: SAFETY / SAFETY-RR PROTECTN(P)				
JEFFERSON	2008 2008	05 _ 8413.00 Parent No.: 05 _ 8413.00	I-264	.100	DESIGN AND CONSTRUCT A SOUND BARRIER BETWEEN BARDSTOWN ROAD AND NEWBURG ROAD. (08CCN)  Milepoints: From:14.45 To: 15.5  Purpose and Need: RELIABILITY / ENVIRO MITIGATION(P)	FUNDING SPB	PHASE C Total	YEAR 2010	\$1,000,000 \$1,000,000
JEFFERSON	2008 2008	05 _ 8414.00 Parent No.: 05 _ 8414.00	CS-1040F	1.700	RELOCATE CRITTENDEN DRIVE/LOUISVILLE REGIONAL AIRPORT AUTHORITY TO ALLOW FOR CONSTRUCTION FOR A TAXIWAY TO ACCOMMODATE GROUP 6 AIRCRAFT FOR THE UPS WORLDPORT EXPANSION. (08CCN)(10CCN) Milepoints: From:.8 To: 1.8 Purpose and Need: RELIABILITY / RELOCATION(O)	FUNDING SB2	PHASE C Total	YEAR 2011	AMOUNT \$3,000,000 \$3,000,000
JEFFERSON	2008	05 _ 8501.00 Parent No.: 05 _ 8501.00	KY-2055		CONSTRUCT ROUNDABOUT AT WEST MANSLICK ROAD AND MT. HOLLY ROAD AT THE INTERSECTIONS OF FAIRDALE AND MITCHELL ROAD AS WELL AS PAVEMENT REHABILITATION (06CCN). (10CCR) Milepoints: From:1.36 To: 1.42 Purpose and Need: RELIABILITY / RECONSTRUCTION(O)	FUNDING STP STP STP	PHASE  R  U  C	YEAR 2010 2010 2011	AMOUNT \$300,000 \$1,500,000 \$2,800,000 \$4,600,000
JEFFERSON	2008 2008	05 _ 8502.00 Parent No.: 05 _ 8502.00	KY-1020		WIDEN KY-1020, NATIONAL TURNPIKE, FROM FAIRDALE ROAD TO SOUTH PARK ROAD, A DISTANCE OF FROM MP .615 TO MP 2.669. (08CCN) Milepoints: From:.615 To: 2.669 Purpose and Need: RELIABILITY / MAJOR WIDENING(O)	FUNDING SP	PHASE D Total	YEAR 2010	AMOUNT \$1,350,000 \$1,350,000
JEFFERSON	2008 2008	05 _ 8503.00 Parent No.: 05 _ 8503.00	KY-2055		WIDEN KY-2055 (MT. HOLLY ROAD) FROM NATIONAL TURNPIKE TO FAIRDALE ROAD. (08CCN) Milepoints: From:0 To: 1.36 Purpose and Need: RELIABILITY / MAJOR WIDENING(O)	FUNDING SP	PHASE D Total	YEAR 2010	AMOUNT \$1,050,000 \$1,050,000

COUNTY	ITEM NO. & PARENT NO.	ROUTE	LENGTH	DESCRIPTION	FUND-SCHEDULING INFORMATION	
JEFFERSON	2008 05 . 8504.00 Parent No.: 2008 05 . 8504.00	CS-1078K	1	CONSTRUCT A NEW ACCESS ROAD BEGINNING WHERE MORRMAN ROAD CROSSES LOWER RIVER ROAD (KY-1230) AND TRAVELING NORTHWEST INTO FARNSLEY-MOREMAN LANDING PROPERTY. (08CCN)(10CCR) Milepoints: From:0 To: .235 Purpose and Need: RELIABILITY / TRANSP ENHANCEMENT(P)	FUNDING PHASE YEAR SB2 C 2010 Total	AMOUNT \$620,000 \$620,000
JEFFERSON	2008 05 . 8506.00 Parent No.: 2008 05 . 8506.00	KY-1931	]	CONSTRUCT A LEFT TURN LANE AT ST. ANDREWS CHURCH ROAD AND ST. ANTHONY ROAD. (08CCN)(10CCR) Milepoints: From: 4.27 To: 4.37 Purpose and Need: SAFETY / SAFETY(P)	FUNDING PHASE YEAR  SPB U 2010  SPB C 2010  Total	\$105,000 \$150,000 \$255,000
JEFFERSON	2008 05 . 8507.00 Parent No.: 2008 05 . 8507.00	US-31W	1	MAKE BEAUTIFICATION AND IMPROVEMENTS ON DIXIE HIGHWAY AT THE WATTERSON EXPRESSWAY EXCHANGE. (08CCN) Milepoints: From:14.5 To: 14.9 Purpose and Need: RELIABILITY / TRANSP ENHANCEMENT(P)	FUNDING PHASE YEAR  SPB C 2010  Total	AMOUNT \$102,000 \$102,000
JEFFERSON	2008 05 . 8508.00 Parent No.: 2008 05 . 8508.00	1-264	1	CONSTRUCT A SOUND BARRIER ON THE WATTERSON EXPRESSWAY FROM MP 5 TO MP 7.5. (08CCN) (10CCR) Milepoints: From: 5 To: 7.5 Purpose and Need: RELIABILITY / ENVIRO MITIGATION(P)	SPB C 2010	AMOUNT \$2,960,000 \$2,960,000
JEFFERSON	2008 05 . 8513.00 Parent No.: 2008 05 . 8513.00	KY-22	]	DISPENSE TIRE GRIP ANTI-SKID MATERIAL ON KY-22 NEAR TEN BROECK. (08CCN) Milepoints: From: 2.85 To: 2.95 Purpose and Need: SAFETY / SAFETY(P)	FUNDING PHASE YEAR  SP C 2010  Total	AMOUNT \$160,000 \$160,000
JEFFERSON	2010 05 . 8601.00 Parent No.: 2010 05 . 8601.00	KY-1447	1	EXTEND THE EXISTING SOUND BARRIER WALL ON THE WEST SIDE OF THE WESTPORT ROAD INTERCHANGE. THE WALL SHALL EXTEND APPROXIMATELY 2900' AND BE 16' HIGH. (10CCN)(10CCR) Milepoints: From: To: Purpose and Need: RELIABILITY / ENVIRO MITIGATION(P)	SP C 2012	AMOUNT \$1,392,000 \$1,392,000
JEFFERSON	2010 05 _ 8611.00 Parent No.: 2010 05 _ 8611.00	KY-2053	1	IMPROVE AND WIDEN MT. WASHINGTON ROAD FROM PRESTON HIGHWAY TO PENN RUN CREEK BRIDGE. (10CCN) Milepoints: From:0 To: 1.501 Purpose and Need: RELIABILITY / RECONSTRUCTION(O)	STP D 2011 SP R 2011 SP U 2011	\$550,000 \$2,500,000 \$1,700,000 \$4,750,000
JEFFERSON	2010 05 . 8612.00 Parent No.: 2010 05 . 8612.00	KY-2053	1	IMPROVE AND WIDEN MT. WASHINGTON ROAD FROM PENN RUN CREEK BRIDGE TO CEDAR CREEK ROAD. (10CCN) Milepoints: From:0 To: 1.501 Purpose and Need: RELIABILITY / RECONSTRUCTION(O)	SP D 2012 SP R 2012 SP U 2012	AMOUNT \$650,000 \$1,500,000 \$1,300,000 \$3,450,000
JEFFERSON	2010 05 _ 8613.00 Parent No.: 2010 05 _ 8613.00	I-265	1	DESIGN AND CONSTRUCT A SOUND BARRIER ALONG THE SOUTH SIDE OF THE GENE SNYDER FREEWAY BETWEEN MILEPOSTS 13.6 AND 14.0 FOR APPROXIMATELY 2100 FEET. (10CCN) Milepoints: From:13.6 To: 14 Purpose and Need: RELIABILITY / ENVIRO MITIGATION(P)	SB2 D 2010 SB2 C 2010	AMOUNT \$250,000 \$850,000 \$1,100,000

FY - 2010 THRU FY - 2012

COUNTY ITEM NO. & PARENT NO. ROUTE LENGTH DESCRIPTION FUND-SCHEDULING INFORMATION CONSTRUCT NEW DRIVES, PARKING, AND WALKWAYS AT FARNSLEY-MOREMAN FUNDING PHASE YEAR AMOUNT JEFFERSON 2010 05 8614.00 LANDING, (10CCN) Parent No.: SLO \$326,332 C 2012 Milepoints: From: To: 2010 05 . 8614.00 Purpose and Need: RELIABILITY / TRANSP ENHANCEMENT(P) Total \$326,332 .085 RESURFACE PRESTON STREET FROM MAIN TO MARKET STREETS. (10CCN) JEFFERSON FUNDING PHASE YEAR AMOUNT 2010 05 8632.00 Milepoints: From:13.068 To: 12.983 Parent No.:  $\mathbf{c}$ 2011 \$150,000 Purpose and Need: RELIABILITY / RESURFACING(P) 2010 . 8632.00 05 Total \$150,000 REPLACE OLD WOODEN BARRIER ON SOUTHSIDE OF WATTERSON EXPRESSWAY JEFFERSON .907 2010 05 8633.00 I-264 FUNDING PHASE YEAR AMOUNT BETWEEN TAYLOR BOULEVARD AND SOUTHERN PARKWAY. (10CCN) Parent No.: SR2 C 2011 \$770,000 Milepoints: From: 9.146 To: 10.053 2010 05 \_ 8633.00 Purpose and Need: RELIABILITY / ENVIRO MITIGATION(P) Total \$770,000 REBUILD THE ENTRANCE TO THE PEDESTRIAN OVERPASS ON TAYLOR FUNDING JEFFERSON 05 8634.00 PHASE YEAR AMOUNT BOULEVARD OVER THE WATTERSON EXPRESSWAY, (10CCN) Parent No.: SB2 C 2011 \$250,000 Milepoints: From: To: 2010 05 . 8634.00 Purpose and Need: RELIABILITY / TRANSP ENHANCEMENT(P) Total \$250,000 4.300 EAST NICHOLASVILLE BYPASS SECTION I; FROM US-27 NORTH OF JESSAMINE FUNDING PHASE YEAR AMOUNT 2000 07 87.10 NICHOLASVILLE, EXTENDING SOUTHEASTERLY TO KY-39. Parent No.: STP R 2011 \$35,890,000 (2000BOP)(04CCR)(06CCR)(08CCR)(10CCR) 1998 07 \_ 87.02 Milepoints: From: To: 2012 SP U \$1,130,000 Purpose and Need: RELIABILITY / NEW ROUTE(O) Total \$37,020,000 CONSTRUCT PEDESTRIAN MALL AND STREETSCAPE IMPROVEMENTS ON JESSAMINE 237.00 FUNDING PHASE YEAR AMOUNT 2004 07 LEXINGTON, COLLEGE, WALNUT AND GILESPIE STS, WILMORE. (2005HPP-Parent No.: KY123)(MOA WITH WILMORE). HPP C 2010 \$2,347,287 2004 07 \_ 237.00 Total \$2,347,287 Milepoints: From: To: Purpose and Need: SAFETY / BIKE/PED FACIL(O) KY-129 WILMORE DOWNTOWN DRAINAGE AND STREET IMPROVEMENTS. FUNDING PHASE YEAR AMOUNT JESSAMINE 07 396.00 (2008BOPC)(FUNDING SUBJECT TO FISCAL CONSTRAINT PENDING MPO TIP) Parent No.: SLX 2010 \$50,000 Milepoints: From: To: 2008 07 . 396.00 Purpose and Need: RELIABILITY / MATCHED FED FUNDS(O) U 2010 \$125,000 SLX SLX C 2010 \$275,000 Total \$450,000 KY-29 TURN LANES AT W. JESSAMINE HIGH SCHOOL AND E. JESSAMINE MIDDLE FUNDING PHASE YEAR AMOUNT JESSAMINE 2008 07 397.00 SCHOOL. (2008BOPC)(FUNDING SUBJECT TO FISCAL CONSTRAINT PENDING MPO Parent No.: SLX  $\mathbf{c}$ 2010 \$20,000 2008 07 . 397.00 Milepoints: From:8.15 To: 8.31 Total \$20,000 Purpose and Need: SAFETY / SAFETY(P) CULVERT REPLACEMENT ON KY 169, 0.500 MILE WEST OF US 68, (2008BOPC) JESSAMINE KY-169 FUNDING PHASE YEAR AMOUNT 07 398.00 (FUNDING SUBJECT TO FISCAL CONSTRAINT PENDING MPO TIP) Parent No.: SLX 2010 R \$40,000 Milepoints: From:14.85 To: 14.95 398.00 Purpose and Need: RELIABILITY / CULVERT REPLACMENT(P) SLX U 2010 \$100,000 SLX  $\mathbf{c}$ 2010 \$220,000 Total \$360,000

### KENTUCKY TRANSPORTATION CABINET SIX YEAR HIGHWAY PLAN

2010 THRU FY-

DESCRIPTION

COUNTY

ITEM NO. & PARENT NO.

ROUTE LENGTH JESSAMINE 2.660 EAST NICHOLASVILLE BY-PASS PHASE II FROM KY-39 EXTENDING FUNDING PHASE YEAR AMOUNT 2006 07 8305.00 SOUTHEASTERLY TO US-27 SOUTH OF NICHOLASVILLE. (06CCN)(08CCR)(10CCR) Parent No.: SPP 2012 \$4,000,000 R Milepoints: From: To: 2006 07 . 8305.00 Purpose and Need: RELIABILITY / NEW ROUTE(O) SPP U 2012 \$2,000,000 Total \$6,000,000 JESSAMINE US-27 CONSTRUCT A NEW 4 LANE CONNECTOR BETWEEN US-27 AND I-75, (08CCN) FUNDING PHASE YEAR AMOUNT 2008 07 8404.00 Milepoints: From: Parent No.: STP 2010 \$500,000 Purpose and Need: RELIABILITY / NEW ROUTE(O) 2008 07 \_ 8404.00 STP D 2010 \$16,000,000 Total \$16,500,000 JOHNSON .500 NEW CONSTRUCTION OF A BRIDGE OVER LEVISA FORK OF THE BIG SANDY FUNDING PHASE YEAR AMOUNT 12 . 133.00 2002 RIVER FROM KY-40 TO CONCORD @ KY-1145. (08CCR) Parent No.: SPB C 2010 \$3,600,000 Milepoints: From: To: 2002 12 . 133.00 Purpose and Need: RELIABILITY / NEW ROUTE(O) Total \$3,600,000 KY-172 FEDERAL HIGHWAY FUNDS DEDICATED TO RECONSTRUCT STONE COAL ROAD FUNDING PHASE YEAR AMOUNT JOHNSON 2008 12 . 134.02 IN JOHNSON COUNTY. ("KYD" FUNDS NOT AVAILABLE FOR ADDITIONAL Parent No.: KYD 2012 C \$45,762 AMOUNT NEEDED TO COVER COST) 2002 12 . 134.00 Milepoints: From: 9.132 To: 9.232 Total \$45,762 Purpose and Need: RELIABILITY / RECONSTRUCTION(O) KY-3387 .100 REPLACE BRIDGE AND APPROACHES ON KY-3387 OVER FROGONERY BRANCH FUNDING PHASE JOHNSON YEAR AMOUNT 2004 12 . 1086.00 (B66). (SR=5.9): (058B00066N) Parent No.: BRX R 2010 \$230,000 Milepoints: From:.549 To: .555 2004 12 . 1086.00 BRX U 2010 \$160,000 Purpose and Need: RELIABILITY / BRIDGE REPLACEMENT(P) C BRX \$350,000 2011 Total \$740,000 JOHNSON KY-321 1.250 CORRECT ROCKFALL HAZARD @ MP 1.80 TO 3.05. (04CCR)(10CCR) FUNDING PHASE YEAR AMOUNT 1998 12 5008.00 Milepoints: From:1.8 Parent No.: SP 2010 \$210,000 Purpose and Need: SAFETY / ROCKFALL MITIGTN(P) 1998 12 \_ 5008.00 SP U 2010 \$420,000 SP  $\mathbf{c}$ 2012 \$12,000,000 Total \$12,630,000 TRANSPORTATION IMPROVEMENTS TO BRENT SPENCE BRIDGE. (2005HPP-KENTON I-75 FUNDING PHASE YEAR AMOUNT 2004 06 \_ 17.04 KY154)(SEE 6-17.03 FOR ADDITIONAL 2005HPP FUNDING): (059B00046N) Parent No.: \$16,540,000 HPP 2010 2004 06 . 17.04 Milepoints: From:191.277 To: 191.777 HPP U 2010 \$4,300,000 Purpose and Need: RELIABILITY / BRIDGE REPLACEMENT(P) Total \$20,840,000 I-75 BRENT SPENCE BRIDGE RELOCATION PROJECT (ADDITIONAL UTILITY FUNDING PHASE KENTON 06 \_ 17.09 YEAR AMOUNT FUNDS)(10CCR) Parent No.: SB2 U 2012 \$6,520,000 Milepoints: From:191.277 To: 191.777 2010 06 . 17.09 Purpose and Need: RELIABILITY / RELOCATION(O) Total \$6,520,000

## KENTUCKY TRANSPORTATION CABINET SIX YEAR HIGHWAY PLAN

FY - 2010 THRU FY - 2012

DESCRIPTION

COUNTY

ITEM NO. & PARENT NO.

ROUTE LENGTH

KY-536 4.500 RECONSTRUCT KY-536 TO A 4 LANE URBAN SECTION FROM THE BOONE COUNTY FUNDING PHASE YEAR AMOUNT KENTON 2000 06 \_ 162.01 LINE TO KY-17 (MP 0.0 TO MP 4.5), (00CCR)(04CCN)(06CCR)(2006BOPC)(PHASE I Parent No.: SP \$22,050,000 R 2010 DESIGN SHOWN UNDER 6-162.00) 2000 06 . 162.00 Milepoints: From:0 To: 4.476 SP U 2010 \$4,160,000 Purpose and Need: RELIABILITY / RECONSTRUCTION(O) Total \$26,210,000 KENTON KY-16 1.600 RECONSTRUCT KY-16 (TAYLOR MILL ROAD) FROM HANDS PIKE TO THE SOUTH FUNDING PHASE YEAR AMOUNT 2002 06 344.21 INTERSECTION WITH OLD TAYLOR MILL ROAD. (SECTION 2) (2002BOP)(08CCR) Parent No.: SPB 2010 \$7,800,000 Milepoints: From: 9.323 To: 10.279 \_ 344.00 Purpose and Need: RELIABILITY / RELOCATION(O) Total \$7,800,000 RECONSTRUCT KY-16 (TAYLOR MILL ROAD) FROM BLACKSTONE COURT TO I-KENTON \_ 344.50 KY-16 FUNDING PHASE YEAR AMOUNT 2008 06 275. (SECTION 1C) SEE 6-344.11 FOR R AND U PHASES)(2008BOPC)(10CCR) Parent No.: SB2 C 2011 \$6,800,000 Milepoints: From: To: . 344.11 2002 06 Purpose and Need: RELIABILITY / RELOCATION(O) Total \$6,800,000 KY-1303 EXTEND THE RIGHT TURN LANE ON NORTHBOUND TURKEYFOOT ROAD (KY-FUNDING PHASE YEAR KENTON 06 . 361.00 AMOUNT 1303) TO THE I-275 EASTBOUND RAMP. (2006BOPC) Parent No.: CM C 2010 \$1,310,000 Milepoints: From: 5.55 To: 5.609 2000 99 219.06 Purpose and Need: RELIABILITY / CONGESTION MITIGTN(O) Total \$1,310,000 KY-1303 WIDEN THE I-275 WESTBOUND ON RAMP FROM TURKEYFOOT ROAD (KY-1303) TO KENTON FUNDING PHASE YEAR AMOUNT 2006 06 362.00 ALLOW A DUAL LEFT TURN LANE FROM NORTHBOUND TURKEYFOOT ROAD. Parent No.: CM $\mathbf{c}$ 2010 \$750,000 (2006BOPC). . 219.06 Milepoints: From: 5.7 To: 5.797 Total \$750,000 Purpose and Need: RELIABILITY / CONGESTION MITIGTN(O) US-25 CONSTRUCT A RIGHT TURN LANE ON US-25 (DIXIE HIGHWAY) AT THE DUDLEY FUNDING PHASE YEAR AMOUNT KENTON 2006 \_ 363.00 PIKE INTERSECTION. (2006BOPC). Parent No.: CMC 2010 \$1,240,000 Milepoints: From:7.1 To: 7.15 . 219.06 Purpose and Need: RELIABILITY / CONGESTION MITIGTN(O) Total \$1,240,000 WEST 15TH STREET: REPLACE BRIDGE AND APPROACHES OVER CSX RR IN KENTON CS-2097 .100 FUNDING PHASE YEAR AMOUNT 2008 1070.00 06 COVINGTON (C29). (SR=3.9): (059C00029N) Parent No.: BRZ 2011 \$200,000 Milepoints: From:.164 To: .198 2008 . 1070.00 Purpose and Need: SAFETY / BRIDGE REPLACEMENT(P) Total \$200,000 KY-1120 .100 REPLACE BRIDGE ON KY-1120 (MP 0.621) OVER CSX RAILROAD; 11TH ST E OF FUNDING PHASE YEAR KENTON AMOUNT 2010 06 1075.00 RUSSELL ST; (STRUCTURALLY DEFICIENT, SR=3) 059B00083N Parent No.: BRO D 2012 \$170,000 2010 1075.00 06 Milepoints: From:.571 To:.671 Total \$170,000 Purpose and Need: RELIABILITY / BRIDGE REPLACEMENT(P) KENTON KY-371 SCOPING STUDY FOR AMSTERDAM ROAD. (06CCN)(08CCR) FUNDING PHASE YEAR AMOUNT 2006 8305.00 06 Milepoints: From:4.536 To: 5.591 Parent No.: SPB 2010 \$110,000 Purpose and Need: RELIABILITY / SCOPING STUDY(O) 2006 . 8305.00 06 Total \$110,000

06 JUL 2010

COUNTY	ITEM	NO. & PARENT NO.	ROUTE	LENGTE	DESCRIPTION	FU	JND-SCHEDU	LING INFO	RMATION
KENTON	2006	06 _ 8307.00 Parent No.:	KY-1501		SCOPING STUDY FOR HANDS PIKE. (06CCN)(08CCN) Milepoints: From:0 To: 2.519	FUNDING	PHASE	YEAR	AMOUNT
	2006	06 . 8307.00			Purpose and Need: RELIABILITY / SCOPING STUDY(O)	SPB SPP	D R	2010 2011	\$1,000,000
						SPP	K U	2011	\$2,500,000 \$1,100,000
						SPP	c	2011	\$6,000,000
						511	Tota		
							1014		\$10,600,000
KENTON	2008	06 _ 8401.00	KY-8	.300	LUDLOW STREETSCAPE REVITALIZATION AND BEAUTIFICATION PROJECT	FUNDING	PHASE	YEAR	AMOUNT
RENTON	2000	Parent No.:			ALONG KY-8 BETWEEN ELM STREET AND CARNEAL STREET. (08CCN)	SP	C	2010	\$150,000
	2008	06 _ 8401.00			Milepoints: From:4.369 To: 4.686	31	Tota		
					Purpose and Need: RELIABILITY / TRANSP ENHANCEMENT(P)		101a	ı	\$150,000
			GE 2102	400					
KENTON	2008	06 _ 8402.00	CS-2103	.400	GRIND AND RESURFACE MADISON AVENUE FROM 12TH STREET TO 16TH STREET IN COVINGTON. (08CCN)	FUNDING	PHASE	YEAR	AMOUNT
	2008	Parent No.: 06 _ 8402.00			Million during Francis 220 True FIRE	SP	C	2010	\$175,000
	2000	00 1 0402.00			Milepoints: From:.338 To:.775 Purpose and Need: RELIABILITY / RESURFACING(P)		Tota	l	\$175,000
KENTON	2008	06 _ 8405.00	KY-3187	.234	IMPROVE KY-3187 BETWEEN FARRELL ROAD AND HIGHLAND PIKE. (08CCN)	FUNDING	PHASE	YEAR	AMOUNT
		Parent No.:			Milepoints: From:.72 To: .954 Purpose and Need: RELIABILITY / PLANNING-OKI(O)	SPB	P	2010	\$200,000
	2008	06 _ 8405.00			1 in pose and veed. RELIABILITY / TEANVING-ORI(O)		Tota	l	\$200,000
									-
KENTON	2008	06 _ 8407.00	US-25	.497	IMPROVE SAFETY ALONG DIXIE HIGHWAY IN PARK HILLS BY CONSTRUCTING	FUNDING	PHASE	YEAR	AMOUNT
		Parent No.:			SIDEWALKS, LANDSCAPING, DRAINAGE AND CONNECT ST. JAMES AVENUE TO ARLINGTON ROAD WITH A SIDEWALK. (08CCN)	SP	С	2010	\$300,000
	2008	06 _ 8407.00			Milepoints: From:11.178 To: 11.675		Tota	I	\$300,000
					Purpose and Need: SAFETY / SAFETY(P)				
KENTON	2008	06 _ 8409.00	KY-8		IMPROVE SAFETY ALONG HIGHWAY AVENUE BETWEEN SWAIN COURT AND	FUNDING	PHASE	YEAR	AMOUNT
		Parent No.:			EASTERN AVENUE IN COVINGTON BY REPLACING SIDEWALKS, CONSTRUCTING NEW SIDEWALKS, INSTALLING NEW CURBS, STABILIZING SLIDE AREA, AND	SP	С	2010	\$250,000
	2008	06 . 8409.00			FENCE REMOVAL. (08CCN)		Tota		\$250,000
					Milepoints: From: 5.903 To: 6.232 Purpose and Need: SAFETY / SAFETY(P)				<b>\$200,000</b>
					Turpose and Accus (MEDITA)				
KENTON	2008	06 _ 8410.00	CS-6504		RESURFACE MAIN STREET AND HIGHWATER ROAD IN BROMLEY. (08CCN)	FUNDING	PHASE	YEAR	AMOUNT
		Parent No.:			Milepoints: From:0 To: .232	SP	С	2010	\$500,000
	2008	06 _ 8410.00			Purpose and Need: RELIABILITY / RESURFACING(P)		Tota	l	\$500,000
KENTON	2008	06 _ 8411.00	CS-7900	.184	RESURFACE KUHRS LANE IN KENTONVILLE. (08CCN)	FUNDING	PHASE	YEAR	AMOUNT
		Parent No.:			Milepoints: From:0 To:.184	SP	С	2010	\$100,000
	2008	06 . 8411.00			Purpose and Need: RELIABILITY / RESURFACING(P)		Tota		\$100,000
									Ψ130,000
KNOTT	2000	12 _ 283.40	CS-1012	.500	IMPROVEMENTS TO KY-550 IN HINDMAN; CONSTRUCT NEW BRIDGE OVER	FUNDING	PHASE	YEAR	AMOUNT
	2000	Parent No.:			TROUBLESOME CREEK AT THE NEW ARTS AND CRAFTS COLLEGE @ KY 160.	SP	R	2010	\$530,000
	1998	12 . 283.00			Milepoints: From:0 To: .061 Purpose and Need: SAFETY / SAFETY(P)	SP SP	C C	2010	\$1,630,000
					I in pose and i rect. Six 211 / Six 211(1)	51	Tota		\$2,160,000
							1314	-	\$2,100,000

### KENTUCKY TRANSPORTATION CABINET SIX YEAR HIGHWAY PLAN

2010 THRU FY-

DESCRIPTION

COUNTY

ITEM NO. & PARENT NO.

ROUTE LENGTH KY-1098 .100 REPLACE BRIDGE AND APPROACHES ON KY-1098 OVER MIDDLE FORK OF FUNDING PHASE YEAR AMOUNT KNOTT 2004 12 1080.00 QUICKSAND (B55). (SR=48.0): (060B00055N) Parent No.: BRX \$550,000 C 2010 Milepoints: From:.048 To: .084 2004 12 \_ 1080.00 Purpose and Need: RELIABILITY / BRIDGE REPLACEMENT(P) Total \$550,000 CR-1137 .100 REPLACE BRIDGE AND APPROACHES ON CR-5137 OVER STEER FORK (C62). KNOTT FUNDING PHASE YEAR AMOUNT 2004 12 \_ 1082.00 (SR=14.7): (060C00062N) Parent No.: BRZ 2010 \$230,000 Milepoints: From:0 To: .039 2004 12 . 1082.00 BRZ Purpose and Need: RELIABILITY / BRIDGE REPLACEMENT(P) U 2010 \$210,000 BRZ 2011 \$470,000 Total \$910,000 CR-1002 HEMP PATCH BRANCH ROAD BRIDGE AND APPROACHES OVER CANEY CREEK KNOTT .100 FUNDING PHASE YEAR 2000 12 4092.00 AMOUNT (C1) (OFF NHS) (FD04) (2000BOP)(08CCR); (060C00001N) Parent No.: SPB  $\mathbf{c}$ 2010 \$340,000 Milepoints: From:.043 To:.059 . 335.00 1998 99 Purpose and Need: RELIABILITY / BRIDGE REPLACEMENT(P) Total \$340,000 KY-1231 1.000 NEW CONSTRUCTION OF ONE MILE STRETCH OF KY-1231 BEGINNING AT BRIDGE KNOTT FUNDING PHASE YEAR AMOUNT 12 8200.00 AFTER LEAVING KY-550. (04CCN)(06CCR)(08CCR)(10CCR) Parent No.: SPB 2010 \$530,000 12 . 8200.00 Milepoints: From: 6.982 To: 7.982 SPB U 2010 \$260,000 Purpose and Need: RELIABILITY / RESURFACING(P) SB2 C 2011 \$1,130,000 Total \$1,920,000 KY-1393 2.800 SPOT IMPROVEMENTS ON KY-1393 FROM KY-582 TO KY-899. (06CCN) (10CCR) KNOTT FUNDING PHASE YEAR AMOUNT 2006 12 \_ 8301.00 Milepoints: From:0 To: 2.757 Parent No.: SP C 2010 \$6,000,000 Purpose and Need: RELIABILITY / RECONSTRUCTION(O) 2006 12 \_ 8301.00 Total \$6,000,000 KY-11 .100 WIDENING OF KY-11 RAILROAD BRIDGE AT US-25E.(08CCR): (061B00068N) KNOX FUNDING PHASE YEAR AMOUNT 2006 11 \_ 150.00 Milepoints: From:10.074 To: 10.107 Parent No.: SPB 2010 \$140,000 R Purpose and Need: RELIABILITY / BRIDGE REPLACEMENT(P) 2006 11 . 150.00 SPB U 2010 \$200,000 SPB  $\mathbf{C}$ 2010 \$1,350,000 Total \$1,690,000 **KY-6** .100 REPLACE BRIDGE AND APPROACHES ON KY-6 OVER LYNN CAMP CREEK (B42) KNOX 2008 11 \_ 1075.00 FUNDING PHASE YEAR AMOUNT 0.24 MILE EAST OF KNOX/WHITLEY COUNTY LINE. (SR=23.4): (061B00042N) Parent No.: BRX 2010 \$25,000 D Milepoints: From:.238 To: .248 2008 11 . 1075.00 BRX R 2012 Purpose and Need: SAFETY / BRIDGE REPLACEMENT(P) \$100,000 U \$75,000 BRX 2012 Total \$200,000 **KY-6** .100 REPLACE BRIDGE AND APPROACHES ON KY-6 OVER STEWARTS CREEK (B43) 0.27 KNOX FUNDING PHASE YEAR AMOUNT 2008 11 \_ 1076.00 MILE WEST OF KY-3436.(SR=23.4). (061B00043N) Parent No.: BRX D 2010 \$250,000 Milepoints: From:.825 To: .833 2008 11 . 1076.00 BRX 2012 Purpose and Need: SAFETY / BRIDGE REPLACEMENT(P) \$100,000 BRX 2012 \$75,000 Total \$425,000

### KENTUCKY TRANSPORTATION CABINET SIX YEAR HIGHWAY PLAN

FY - 2010 THRU FY - 201

DESCRIPTION

COUNTY

ITEM NO. & PARENT NO.

ROUTE LENGTH

.100 KNOX KY-2418 REPLACE BRIDGE AND APPROACHES ON KY-2418 OVER LITTLE RICHLAND FUNDING PHASE YEAR AMOUNT 11 \_ 1077.00 CREEK(B01) 0.6 MILE SE OF US-25E. (SR=25.6): (061B00001N) Parent No.: BRX 2010 \$290,000 D Milepoints: From:.07 To: .078 2008 11 . 1077.00 Purpose and Need: SAFETY / BRIDGE REPLACEMENT(P) BRX R 2012 \$70,000 BRX U 2012 \$70,000 Total \$430,000 KY-3437 .100 REPLACE BRIDGE ON KY-3437 (MP 1.639) OVER EAST FORK BIG INDIAN CREEK; FUNDING PHASE YEAR AMOUNT KNOX 2010 11 \_ 1082.00 .100 MILE WEST OF KY 1232 AT GRAY; (STRUCTURALLY DEFICIENT, SR=19.3) Parent No.: BRX D 2012 \$120,000 061B00086N 2010 11 \_ 1082.00 Milepoints: From:1.589 To: 1.689 Total \$120,000 Purpose and Need: RELIABILITY / BRIDGE REPLACEMENT(P) .100 REPLACE BRIDGE ON CR-1067 (MP 0.237) OVER COLLINS FORK: .2 MI SE-KY 11 KNOX CR-1067 FUNDING PHASE YEAR AMOUNT 2010 11 \_ 1084.00 @GREEN RD.; (STRUCTURALLY DEFICIENT, SR=18.1) 061C00023N Parent No.: BRZ D 2012 \$200,000 2010 11 . 1084.00 Milepoints: From:.187 To:.287 Total \$200,000 Purpose and Need: RELIABILITY / BRIDGE REPLACEMENT(P) KY-223 .100 REPLACE ROAD FORK BRIDGE AT DEWITT. (SR=55.1)(04CCN) (08CCR): FUNDING PHASE YEAR AMOUNT KNOX 11 \_ 8200.00 (061B00026N) Parent No.: BRX R 2010 \$190,000 2004 11 . 8200.00 Milepoints: From: 3.911 To: 3.933 BRX U 2010 \$110,000 Purpose and Need: RELIABILITY / BRIDGE REPLACEMENT(P) BRX  $\mathbf{C}$ 2011 \$760,000 Total \$1,060,000 AMOUNT CONSTRUCT A NEW ACCESS ROAD FROM US-25E EAST TO THE WEST KNOX FUNDING PHASE YEAR KNOX 2008 11 . 8512.00 ANNEX BUILDING. (08CCN) Parent No.: SPB C 2010 \$125,000 Milepoints: From: To: 2008 11 . 8512.00 Purpose and Need: RELIABILITY / NEW ROUTE(O) Total \$125,000 KNOX CR-1305F REPLACE THE BRIDGE ON CR-1305. (08CCN): (061C00045N) FUNDING PHASE YEAR AMOUNT 2008 11 8513.00 Milepoints: From:.303 To: .343 Parent No.: SPB C 2010 \$250,000 Purpose and Need: RELIABILITY / BRIDGE REPLACEMENT(P) 2008 11 . 8513.00 Total \$250,000 PROVIDE PAVEMENT REHAB FROM TREUHAFT TO KY-225. (10CCN) KY-225 FUNDING PHASE YEAR AMOUNT KNOX 2010 11 . 8636.00 Milepoints: From: To: Parent No.: SB2 C 2012 \$350,000 Purpose and Need: RELIABILITY / PAVEMENT REHAB-PRI(P) 2010 11 . 8636.00 Total \$350,000 KY-225 CONSTRUCT A NEW ACCESS ROUTE FROM KY-225 TO THE RAILROAD TRACKS. FUNDING PHASE YEAR KNOX AMOUNT 2010 11 . 8637.00 (10CCN) Parent No.: SB2 2012 \$400,000 Milepoints: From: To: 2010 11 . 8637.00 Purpose and Need: RELIABILITY / NEW ROUTE(O) Total \$400,000 CONSTRUCT A NEW ROUTE FROM THE RAILROAD TRACKS TO BUILDING SITES KNOX FUNDING PHASE YEAR AMOUNT 2010 11 \_ 8638.00 IN THE BUSINESS PARK. (10CCN) Parent No.: SB2 \$830,000 C 2012 Milepoints: From: To: 2010 11 . 8638.00 Purpose and Need: RELIABILITY / NEW ROUTE(O) Total \$830,000

FY - 2010 THRU FY - 201

COUNTY ITEM NO. & PARENT NO. ROUTE LENGTH DESCRIPTION FUND-SCHEDULING INFORMATION US-31E CONDUCT CURVE REPAIR AND REHAB WORK TO PAVEMENT ON US-31E FUNDING PHASE YEAR AMOUNT LARUE 2008 04 8504.00 BETWEEN NEW HAVEN AND HODGENVILLE, (08CCN)(10CCR) NELSON Parent No.: SPB \$2,000,000 C 2010 Milepoints: From:10.2 To: 20.651 2008 04 . 8504.00 Milepoints: From:0 To: 1 Total \$2,000,000 Purpose and Need: RELIABILITY / PAVEMENT REHAB-PRI(P) KY-222 SCOPING STUDY FOR REHABILITATION AND IMPROVEMENTS PLANNING FOR KY FUNDING YEAR LARUE 2008 8505.00 PHASE AMOUNT 222. (08CCN) Parent No.: SP 2010 \$200,000 Milepoints: From: To: 8505.00 2008 Purpose and Need: RELIABILITY / SCOPING STUDY(O) Total \$200,000 I-75 CORRIDOR BORDER BETWEEN EXIT 38 AND EXIT 41. (2006KYD) (ALL PHASE 1 LAUREL 3.000 FUNDING PHASE YEAR AMOUNT 2004 11 . 139.01 WORK BY COUNTY PER AGREEMENT) Parent No.: KYD C 2010 \$861,300 Milepoints: From: To: 2004 11 . 139.01 Purpose and Need: RELIABILITY / NEW ROUTE(O) Total \$861,300 I-75 I-75 LONDON, KENTUCKY; CORRIDOR BETWEEN EXIT 38 AND EXIT 41 LAUREL 2004 FUNDING PHASE YEAR AMOUNT 11 \_ 139.02 PRELIMINARY ENGINEERING AND ENVIRONMENTAL PHASE FOR Parent No.: KYD C 2010 \$983,928 CONSTRUCTION OF A FRONTAGE ROAD. (05KYD-KY090) 2004 11 . 146.00 Milepoints: From: To: Total \$983,928 Purpose and Need: RELIABILITY / NEW ROUTE(O) US-25 CONGESTION RELIEF; WIDEN US-25 TO 5 LANES FROM KY-1006 TO KY-2069, LAUREL US-25 .500 FUNDING PHASE YEAR AMOUNT 2006 11 . 147.00 CONSTRUCT A CONNECTOR FROM US-25 TO KY-229, IMPROVE KY-229 UP TO KY-Parent No.: SB2 D 2010 \$3,130,000 192 AND CONSTRUCT A BACK ENTRANCE TO THE SCHOOL FROM KY-192 2006 11 . 147.00 BYPASS.(06CCR)(10CCR) SP 2012 \$2,000,000 Milepoints: From: 9.028 To: 9.53 SP 2012 \$800,000 Purpose and Need: RELIABILITY / MAJOR WIDENING(O) Total \$5,930,000 US-25 .500 CONSTRUCT A BACK ENTRANCE TO SOUTH LAUREL HIGH SCHOOL WITH FUNDING YEAR LAUREL 11 \_ 147.10 PHASE AMOUNT CONNECTIONS TO KY 192 AND KY 363. (06CCR)(2006BOPC).(10CCR) Parent No.: SPP 2010 \$1,510,000 Milepoints: From: To: 2006 11 . 147.00 SPP U Purpose and Need: RELIABILITY / NEW ROUTE(O) 2010 \$150,000 SPP  $\mathbf{c}$ 2012 \$4,650,000 Total \$6,310,000 KY-363 CONSTRUCT A ROUNDABOUT ON KY-363 AT KY-1006. (06CCR) LAUREL FUNDING PHASE YEAR AMOUNT 2004 11 \_ 904.01 Milepoints: From:9.1 Parent No.: HES R 2010 \$580,000 Purpose and Need: SAFETY / SAFETY-HAZARD ELIM(P) 2000 11 \_ 904.00 HES U 2010 \$640,000  $\mathbf{c}$ HES 2011 \$1,170,000 Total \$2,390,000 KY-490 .100 REPLACE BRIDGE OVER ROCKCASTLE RIVER (B04) AT THE ROCKCASTLE-FUNDING PHASE LAUREL YEAR AMOUNT 2002 11 \_ 1060.00 LAUREL COUNTY LINE. (SR=11.4): (063B00004N)(10CCR) ROCKCASTLE Parent No.: BRO R 2010 \$80,000 Milepoints: From:11.49 To: 11.509 2002 11 . 1060.00 BRO  $\mathbf{U}$ 2010 \$80,000 Milepoints: From:0 To: .019 C Purpose and Need; RELIABILITY / BRIDGE REPLACEMENT(P) BRO 2011 \$1,670,000 Total \$1,830,000

Total

\$640,000

## KENTUCKY TRANSPORTATION CABINET SIX YEAR HIGHWAY PLAN

FY - 2010 THRU FY - 2012

COUNTY ITEM NO. & PARENT NO. ROUTE LENGTH DESCRIPTION FUND-SCHEDULING INFORMATION FUNDING PHASE KY-578 .100 REPLACE BRIDGE ON KY-578 (MP 5.154) OVER RACCOON CREEK; .10 MI W OF W-YEAR AMOUNT LAUREL 2010 11 \_ 1080.00 JCT KY 638: (STRUCTURALLY DEFICIENT, SR=24.9) 063B00069N Parent No.: BRX 2012 \$130,000 D 11 . 1080.00 2010 Milepoints: From: 5.104 To: 5.204 Total \$130,000 Purpose and Need: RELIABILITY / BRIDGE REPLACEMENT(P) US-25 INCREASE CAPACITY OF THE ROBINSON CREEK BRIDGE ON US-25 AT MILEPOST FUNDING PHASE YEAR LAUREL AMOUNT 2006 11 8305.00 3.28. (06CCN): (063B00024N)(10CCR) Parent No.: SP 2010 \$80,000 Milepoints: From: 3.299 To: 3.326 11 \_ 8305.00 2006 Purpose and Need: RELIABILITY / BRIDGE REHAB(P) SP U 2010 \$80,000 SP C 2012 \$3,790,000 Total \$3,950,000 CONSTRUCTION OF A FRONTAGE ROAD ALONG I-75 BETWEEN EXITS 38 AND 41 LAUREL KY-80 FUNDING PHASE YEAR AMOUNT 2008 11 \_ 8514.00 AT LONDON (FUNDS TO SUPPLEMENT PROJECT NUMBER 11-139) (08CCN) Parent No.: SB2 C 2010 \$12,800,000 Milepoints: From: To: 2008 11 . 8514.00 Purpose and Need: NEW ROUTES / NEW ROUTE(O) Total \$12,800,000 WIDEN 5TH STREET FROM MEYER BAKER RD TO THE KY-192 BYPASS (10CCN) FUNDING PHASE YEAR LAUREL 2010 11 . 8514.10 AMOUNT Milepoints: From: To: Parent No.: SB2 2010 \$1,000,000 Purpose and Need: RELIABILITY / MAJOR WIDENING(O) 2010 11 . 8514.10 Total \$1,000,000 US-23 .100 CONSTRUCT INTERCHANGE AT US-23/KY-3 INTERSECTION AT LOUISA FUNDING PHASE LAWRENCE 1996 12 \_ 3.00 YEAR AMOUNT Milepoints: From:18.36 To: 18.46 Parent No.: SP R 2010 \$2,900,000 Purpose and Need: RELIABILITY / NEW INTERCHANGE(O) 12 . 3.00 SP U 2011 \$850,000 SP C 2012 \$14,600,000 Total \$18,350,000 KY-32 4.000 LOUISA-SANDY HOOK ROAD; RECONSTRUCT A PRIORITY SECTION OF KY-32 FUNDING PHASE YEAR AMOUNT LAWRENCE 1998 12 \_ 284.00 BETWEEN THE END OF CORPS OF ENGRS RECONSTRUCTION AT YATESVILLE Parent No.: \$20,250,000 STP C 2011 LAKE AND US-23. (04CCR)(06CCR)(08CCR) 1998 12 . 284.00 Milepoints: From:23.64 To: 27.64 Total \$20,250,000 Purpose and Need: RELIABILITY / RECONSTRUCTION(O) REPLACE BRIDGE ON PR-1116 (MP 0.015) OVER ROCKCASTLE CREEK; .034 MI W PR-1116 .100 FUNDING PHASE YEAR AMOUNT LAWRENCE 2010 12 . 1106.00 JCT KY 3; (STRUCTURALLY DEFICIENT, SR=18.4) 064C00073N Parent No.: BRZ 2012 \$140,000 D 2010 12 . 1106.00 Milepoints: From:0 Total \$140,000 Purpose and Need: RELIABILITY / BRIDGE REPLACEMENT(P) SIGHT DISTANCE IMPROVEMENTS ON KY-581 FROM KY-645, EXTENDING SOUTH KY-581 .400 FUNDING LAWRENCE 12 \_ 8117.00 PHASE YEAR AMOUNT 2000' TOWARDS PAINTSVILLE. (02CCNFD04) Parent No.: SP R 2010 \$110,000 Milepoints: From:4.815 To: 5.194 12 8117.00 SP U 2010 \$60,000 Purpose and Need: SAFETY / SAFETY(P) SP  $\mathbf{c}$ 2012 \$470,000

FY - 2010 THRU FY - 2012

COUNTY ITEM NO. & PARENT NO. ROUTE LENGTH DESCRIPTION FUND-SCHEDULING INFORMATION KY-32 1.500 RECONSTRUCT A PRIORITY SECTION OF KY-32 BEGINNING AT MILEPOST 27.64. FUNDING PHASE YEAR AMOUNT LAWRENCE 2008 12 \_ 8405.00 (08CCN)(10CCR) Parent No.: STP D 2010 \$500,000 Milepoints: From:27.64 To: 29.162 2008 12 . 8405.00 Purpose and Need: RELIABILITY / RECONSTRUCTION(O) STP 2010 \$1,500,000 STP U 2010 \$1,000,000 STP  $\mathbf{c}$ 2011 \$4,500,000 Total \$7,500,000 KY-52 KY 52 PROJECT, CITY OF BEATTYVILLE: WIDEN AND ADD SIDEWALKS. (2006KYD) LEE FUNDING PHASE YEAR AMOUNT 2006 10 \_ 142.00 Milepoints: From:11.7 Parent No.: KYD  $\mathbf{c}$ 2010 \$602,910 Purpose and Need: RELIABILITY / MINOR WIDENING(O) 2004 10 \_ 274.01 Total \$602,910 I-75 TO MOUNTAIN PARKWAY; RECONSTRUCT KY-11 FROM KY-30 AT LEVI IN KY-11 4.200 LEE \_ 292.10 FUNDING PHASE YEAR AMOUNT 2004 10 OWSLEY COUNTY TO 0.5 MILE SOUTH OF KY-587 IN LEE COUNTY, (06CCR)(10CCR) OWSLEY Parent No.: SPP 2011 \$3,990,000 Milepoints: From:0 10 . 292.00 1996 U SPP 2011 \$1,560,000 Milepoints: From:14.343 To: 17.444 Purpose and Need: RELIABILITY / RECONSTRUCTION(O) SP  $\mathbf{C}$ 2012 \$15,400,000 Total \$20,950,000 LEE CR-1224 .100 REPLACE BRIDGE ON CR-1224 (MP 0.102) OVER ELK LICK BR-ELK CK: .1 MI-W JCT FUNDING 10 \_ 1091.00 PHASE YEAR AMOUNT CR 5212; (FUNCTIONALLY OBSOLETE, SR=21.9) 065C00023N Parent No.: RR7 2012 \$120,000 2010 10 . 1091.00 Milepoints: From:.052 To:.152 Total \$120,000 Purpose and Need: RELIABILITY / BRIDGE REPLACEMENT(P) US-421 2.100 CONSTRUCT HYDEN BYPASS FROM LESLIE COUNTY HIGH SCHOOL TO HYDEN FUNDING LESLIE 1996 11 \_ 12.00 PHASE YEAR AMOUNT SPUR (KY-118).(00CCR) (04CCN)(10CCR) Parent No.: SP R 2011 \$3,630,000 Milepoints: From: To: 1996 11 . 12.00 SP U 2011 \$600,000 Purpose and Need: RELIABILITY / NEW ROUTE(O) Total \$4,230,000 CR-1214 LESLIE .100 REPLACE BRIDGE AND APPROACHES ON CR-1214 OVER BEECH FORK (C24). FUNDING PHASE YEAR AMOUNT 2004 11 1067.00 (SR=6.0)(PROJECT FUNDING CONTINGENT UPON BRIDGE POSTING COMPLIANCE): Parent No.: BRZ R 2010 \$230,000 (066C00024N) 2004 11 . 1067.00 Milepoints: From:.024 To:.064 BRZ U 2010 \$120,000 Purpose and Need: RELIABILITY / BRIDGE REPLACEMENT(P) BRZ 2011 \$490,000 Total \$840,000 CR-1241 .100 REPLACE BRIDGE AND APPROACHES ON CR-1241 OVER BEECH FORK (C25). FUNDING PHASE YEAR AMOUNT LESLIE 11 . 1068.00 2004 (SR=3.0)(PROJECT FUNDING CONTINGENT UPON BRIDGE POSTING COMPLIANCE): Parent No.: BRZ R 2010 \$230,000 (066C00025N) 2004 11 . 1068.00 Milepoints: From:.006 To: .016 BRZ U 2010 \$120,000 Purpose and Need: RELIABILITY / BRIDGE REPLACEMENT(P) BRZ C 2011 \$440,000 Total \$790,000 US-421 .100 REPLACE BRIDGE AND APPROACHES ON US-421 OVER STINNET CREEK (B08) 0.028 FUNDING PHASE YEAR LESLIE 11 \_ 1078.00 AMOUNT MILE SOUTH OF KY-406 NEAR STINNETT.(SR=26.0) (10CCR) Parent No.: BRO D 2011 \$400,000 Milepoints: From:15.137 To: 15.177 2008 11 \_ 1078.00 Purpose and Need: SAFETY / BRIDGE REPLACEMENT(P) Total \$400,000

FY - 2010 THRU FY - 201

COUNTY ITEM NO. & PARENT NO. ROUTE LENGTH DESCRIPTION FUND-SCHEDULING INFORMATION LESLIE US-421 1.000 LANDSLIDE REPAIR ON US-421 FROM 0.2 MILE SOUTH JCT. KY-406 AT STINNETT FUNDING PHASE YEAR AMOUNT 2002 11 \_ 5010.00 NORTH 1.0 MILE, (2002BOPC) (10CCR) Parent No.: SPP \$130,000 D 2010 Milepoints: From:15 To: 16 99 5006.00 Purpose and Need: RELIABILITY / LANDSLIDE REPAIR(P) SPP R 2011 \$130,000 SPP U 2011 \$50,000 SPP  $\mathbf{c}$ 2012 \$530,000 Total \$840,000 KY-1482 CONSTRUCT A NEW APPROACH FROM KY-1482 ONTO THE HAL ROGERS LESLIE FUNDING PHASE YEAR AMOUNT 2008 11 . 8516.00 PARKWAY AT MP 39. (08CCN)(10CCR) Parent No.: SB2  $\mathbf{c}$ 2010 \$2,500,000 Milepoints: From:.09 To: .19 2008 11 . 8516.00 Purpose and Need: RELIABILITY / NEW ROUTE(O) Total \$2,500,000 CONSTRUCT A NEW HIGH WATER BRIDGE ON KY-699. (08CCN): KY-699 LESLIE FUNDING PHASE YEAR AMOUNT 2008 11 . 8519.00 (066B00056N)(10CCR) Parent No.: BRX R 2010 \$50,000 Milepoints: From:4.8 To: 4.815 11 . 8519.00 2008 U BRX 2010 Purpose and Need: RELIABILITY / BRIDGE REPLACEMENT(P) \$50,000 BRX  $\mathbf{C}$ 2010 \$650,000 Total \$750,000 LETCHER KY-15 1.000 HAZARD-WHITESBURG: CONSTRUCT NEW INTERSECTION WITH LEFT TURN FUNDING 1998 12 . 121.00 PHASE YEAR AMOUNT LANES AT KY-160 NEAR VAN. Parent No.: HES  $\mathbf{c}$ 2010 \$1,230,000 Milepoints: From: 5.725 To: 6.725 1998 12 . 121.00 Purpose and Need: SAFETY / SAFETY(P) Total \$1,230,000 LETCHER US-119 3.480 HARLAN-WHITESBURG; PINE MOUNTAIN; PARTRIDGE TO OVEN FORK; FUNDING PHASE YEAR AMOUNT 2000 12 . 311.30 BEGINNING 1.3 MILES EAST OF THE HARLAN COUNTY LINE TO 1.71 MILES EAST Parent No.: APD 2010 \$3,150,000 OF KY-3404 NEAR JOE DAY BRANCH, (R/W FOR SECTIONS 1A & 1B) (F16) 1998 12 . 311.10 (2000BOPP) Total \$3,150,000 Milepoints: From: To: Purpose and Need: RELIABILITY / RELOCATION(O) LETCHER US-119 1.240 HARLAN-WHITESBURG; PINE MOUNTAIN; PARTRIDGE TO OVEN FORK SECTION FUNDING PHASE YEAR AMOUNT 2004 12 . 311.35 2; US-119 RELOCATION FROM 1000 FEET WEST JCT, KY-3404 TO 1.0 MILE Parent No.: APD C 2010 \$20,670,000 SOUTHWEST MAGGARD BRANCH ROAD. (F16) (2004BOPC)(GRADE & 2000 12 . 311.30 DRAIN)(CONST. SEQUENCE 3) Total \$20,670,000 Milepoints: From: To: Purpose and Need: RELIABILITY / RELOCATION(O) LETCHER US-119 3.010 HARLAN-WHITESBURG; PINE MOUNTAIN; PARTRIDGE TO OVEN FORK SECTION FUNDING PHASE YEAR AMOUNT 2004 12 . 311.36 3; US-119 RELOCATION FROM 1.0 MILE SOUTHWEST MAGGARD BRANCH ROAD Parent No.: APD C 2010 \$52,940,000 TO 0.1 MILE WEST OF BROWN BRANCH. (F16) (2004BOPC)(GRADE & 2000 12 . 311.30 DRAIN)(CONST. SEQUENCE 2) Total \$52,940,000 Milepoints: From: To: Purpose and Need: RELIABILITY / RELOCATION(O) LETCHER US-119 2.860 HARLAN-WHITESBURG; PINE MOUNTAIN; PARTRIDGE TO OVEN FORK; FUNDING PHASE YEAR AMOUNT 2000 12 \_ 311.70 BEGINNING 1.71 MILES EAST OF KY-3404 NEAR JOE DAY BRANCH TO THE Parent No.: APD 2010 \$3,310,000 COMMUNITY OF OVEN FORK. (R/W FOR SECTIONS 3 & 4) (F16) (2000BOP) 1998 12 . 311.10 Milepoints: From: To: Total \$3,310,000

Purpose and Need: RELIABILITY / RELOCATION(O)

COUNTY	ITEM NO. & PARE	ENT NO. ROUTE	LENGTH	DESCRIPTION	FI	JND-SCHEDU	LING INFO	RMATION
LETCHER	1998 12 . 3 Parent No.: 1996 12 . 3	:	4.300	HARLAN-WHITESBURG; PINE MOUNTAIN; OVEN FORK TO WHITESBURG (F16.1) Milepoints: From: To: Purpose and Need: RELIABILITY / RECONSTRUCTION(O)	FUNDING APD	PHASE D Tota	YEAR 2012	AMOUNT \$4,180,000 \$4,180,000
LETCHER	2002 12 . 10 Parent No.: 2002 12 . 10	:	.100	REPLACE BRIDGE OVER CRAFTS COLLY CREEK (C15) 0.1 MI W KY-2034. (SR=7.6): (067C00015N) Milepoints: From:0 To: .033 Purpose and Need: RELIABILITY / BRIDGE REPLACEMENT(P)	FUNDING BRZ	PHASE C Tota	YEAR 2010	AMOUNT \$360,000 \$360,000
LETCHER	2004 12 _ 10 Parent No.: 2004 12 _ 10	:	.100	REPLACE BRIDGE AND APPROACHES ON CR-1376 OVER NORTH FORK KENTUCKY RIVER (C46). (SR=7.8): (067C00046N) Milepoints: From:.005 To:.036 Purpose and Need: RELIABILITY / BRIDGE REPLACEMENT(P)	FUNDING BRZ	PHASE C Tota	YEAR 2010	AMOUNT \$1,410,000 \$1,410,000
LETCHER	2008 12 . 10 Parent No.: 2008 12 . 10	:	.100	PACIES BRANCH ROAD; REPLACE BRIDGE AND APPROACHES OVER KINGS CREEK (C27) 0.05 MILE NW OF KY-160. (SR=2.0): (067C00027N) Milepoints: From:.051 To:.057 Purpose and Need: SAFETY / BRIDGE REPLACEMENT(P)	FUNDING BRZ	PHASE D Tota	YEAR 2011	AMOUNT \$300,000 \$300,000
LETCHER	2008 12 _ 10 Parent No. 2008 12 _ 10	:	.100	REPLACE BRIDGE AND APPROACHES ON KY-343 OVER WRIGHT FORK (B79) 50 FEET NE OF HAYMOND HILL ROAD. (SR=3.0): (067B00079N) Milepoints: From:.638 To:.645 Purpose and Need: SAFETY / BRIDGE REPLACEMENT(P)	FUNDING BRX BRX	PHASE  R  U  Tota	YEAR 2012 2012	AMOUNT \$150,000 \$150,000 \$300,000
LETCHER	2008 12 _ 10 Parent No.: 2008 12 _ 10	:	.100	BIG BLUE BLVD; REPLACE BRIDGE OVER ROCKHOUSE CREEK (C35) 0.05 MILE SE OF KY-7. (SR=5.0): (067C00035N) Milepoints: From:.055 To:.067 Purpose and Need: SAFETY / BRIDGE REPLACEMENT(P)	FUNDING BRZ	PHASE D Tota	YEAR 2011	AMOUNT \$320,000 \$320,000
LETCHER	2008 12 _ 10 Parent No.: 2008 12 _ 10	:	.100	REPLACE BRIDGE AND APPROACHES ON KY-343 OVER WRIGHT FORK (B15) 30 FEET EAST OF MASTERS DRIVE. (SR=7.0): (067B00015N) Milepoints: From:1.621 To: 1.627 Purpose and Need: SAFETY / BRIDGE REPLACEMENT(P)	FUNDING BRX BRX	PHASE  R U  Tota	YEAR 2012 2012	AMOUNT \$200,000 \$200,000 \$400,000
LETCHER	2010 12 _ 1: Parent No.: 2010 12 _ 1:	:	.100	REPLACE BRIDGE ON CS-2026 OVER (MP 0.032) ELKHORN CREEK; AT EAST JENKINS; (STRUCTURALLY DEFICIENT, SR=13) 067C00058N  Milepoints: From:0 To: .1  Purpose and Need: RELIABILITY / BRIDGE REPLACEMENT(P)	FUNDING BRZ	PHASE D Tota	YEAR 2012	AMOUNT \$110,000 \$110,000
LETCHER	2010 12 11 Parent No.: 2010 12 11	:	.100	REPLACE BRIDGE ON CR-1841 (MP 0.015) OVER NORTH FORK KY RIVER; 1 MI N JCT KY 1862; (STRUCTURALLY DEFICIENT, SR=15.7) 067C00063N  Milepoints: From:0 To: .1  Purpose and Need: RELIABILITY / BRIDGE REPLACEMENT(P)	FUNDING BRZ	PHASE D Tota	YEAR 2012	AMOUNT \$130,000 \$130,000
LEWIS	2010 09 _ 10 Parent No.: 2010 09 _ 10		.100	REPLACE BRIDGE ON CR-1068 (MP 0.225) OVER TOWN BRANCH; 3.5 MI EAST OF JCT KY 59; (STRUCTURALLY DEFICIENT, SR=9.5) 068C00061N  Milepoints: From:.175 To:.275  Purpose and Need: RELIABILITY / BRIDGE REPLACEMENT(P)	FUNDING BRZ	PHASE D Tota	YEAR 2012	AMOUNT \$110,000 \$110,000

FY - 2010 THRU FY - 2012

COUNTY ITEM NO. & PARENT NO. ROUTE LENGTH DESCRIPTION FUND-SCHEDULING INFORMATION LEWIS CR-1127 RECONSTRUCT CR-1127 (STRAIGHT FORK ROAD) FROM ITS INTERSECTION WITH FUNDING PHASE YEAR AMOUNT 2008 09 8405.00 KY-59 AND EXTENDING APPROXIMATELY 2100', (08CCN) Parent No.: SPR \$200,000 D 2010 Milepoints: From:0 To: .4 2008 09 . 8405.00 Purpose and Need: RELIABILITY / RECONSTRUCTION(O) SPR 2010 \$50,000 SPB U 2010 \$30,000 SPB C 2010 \$2,000,000 Total \$2,280,000 KY-57 CONSTRUCT A NEW BRIDGE CROSSING THE NORTH FORK OF THE LICKING LEWIS FUNDING PHASE YEAR AMOUNT \_ 8507.00 2008 09 RIVER AT THE LEWIS-FLEMING COUNTY LINE. (08CCN): (068B00027N) FLEMING Parent No.: SP D 2010 \$500,000 Milepoints: From:0 To: .031 2008 09 8507.00 SP  $\mathbf{C}$ 2010 \$4,500,000 Milepoints: From:18.686 To: 18.71 Purpose and Need: RELIABILITY / BRIDGE REPLACEMENT(P) Total \$5,000,000 LINCOLN KY-698 WIDEN AND RECONSTRUCT KY 698 AT MASON GAP ROAD, LINCOLN COUNTY. FUNDING PHASE YEAR AMOUNT 2004 08 \_ 141.00 (2005HPP-KY142) Parent No.: HPP C 2010 \$438,904 . 141.00 2004 08 Milepoints: From:10.251 To: 10.8 Total \$438,904 Purpose and Need: RELIABILITY / RECONSTRUCTION(O) KY-78 HORIZONTAL/VERTICAL REALIGNMENT AND SIGHT DISTANCE IMPROVEMENT LINCOLN .450 FUNDING PHASE YEAR AMOUNT 2004 08 907.00 ON KY-78 1.5 MILES EAST OF TURNERSVILLE. B/C=2.11 (2004BOPC) Parent No.: HES 2010 \$80,000 Milepoints: From:8.2 To: 8.65 354.07 2004 99 Purpose and Need: SAFETY / SAFETY-HAZARD ELIM(P) HES U 2010 \$110,000 HES 2011 \$870,000 Total \$1,060,000 KY-78 REPLACE BRIDGE ON KY-78 (MP 11.216) OVER PEVYHOUSE BRANCH; .30 MI WEST FUNDING PHASE YEAR AMOUNT LINCOLN 2010 08 . 1049.00 OF JCT KY 300; (STRUCTURALLY DEFICIENT, SR=43.3) 069B00027N Parent No.: BRO 2010 D \$130,000 . 1049.00 2010 08 Milepoints: From:11.166 To: 11.266 R 2012 BRO \$75,000 Purpose and Need: RELIABILITY / BRIDGE REPLACEMENT(P) BRO U 2012 \$50,000 Total \$255,000 CR-1024 2.573 RECONSTRUCT SAYLOR ROAD. (10CCN) FUNDING PHASE YEAR AMOUNT LINCOLN 2010 08 8630.00 Milepoints: From:0 To: 2.573 Parent No.: SB2 C 2011 \$150,000 Purpose and Need: RELIABILITY / RECONSTRUCTION(O) 2010 08 . 8630.00 Total \$150,000 US-150 .036 CONSTRUCT TWO TURN LANES FROM US-150 SOUTHWARD ONTO CRAWFORD FUNDING PHASE YEAR AMOUNT LINCOLN 8631.00 2010 08 AND NORTHWARD ONTO CARMEN. (10CCN) Parent No.: SR2 C 2011 \$100,000 Milepoints: From: 2.485 To: 2.521 2010 . 8631.00 08 Purpose and Need: SAFETY / SAFETY(P) Total \$100,000 US-60 2.100 PADUCAH-HENDERSON: RECONSTRUCT FROM 0.5 MILES EAST OF DYER HILL LIVINGSTON FUNDING PHASE YEAR AMOUNT 01 \_ 184.00 MINE ROAD TO LIVINGSTON CENTRAL MIDDLE SCHOOL(10CCR) Parent No.: STP 2011 U \$2,190,000 Milepoints: From:17.163 To: 19.3 1996 01 . 184.00 STP  $\mathbf{C}$ Purpose and Need: RELIABILITY / RECONSTRUCTION(O) 2012 \$11,250,000 Total \$13,440,000

FY - 2010 THRU FY - 2012

COUNTY ITEM NO. & PARENT NO. ROUTE LENGTH DESCRIPTION FUND-SCHEDULING INFORMATION US-60 .862 SMITHLAND-PADUCAH BRIDGE AND APPROACHES OVER TENNESSEE RIVER AT FUNDING PHASE YEAR AMOUNT LIVINGSTON 2010 01 \_ 8601.00 MCCRACKEN COUNTY LINE PHASE II ADDITIONAL FUNDING. (10CCN) MCCRACKEN Parent No.: BRO \$20,000,000 C 2011 Milepoints: From:0 To: .489 2010 01 . 8601.00 Milepoints: From:19.513 To: 19.886 Total \$20,000,000 Purpose and Need: RELIABILITY / BRIDGE REPLACEMENT(P) US-60 .862 SMITHLAND-PADUCAH BRIDGE AND APPROACHES OVER TENNESSEE RIVER AT FUNDING YEAR LIVINGSTON 2010 8602.00 PHASE AMOUNT MCCRACKEN COUNTY LINE PHASE II ADDITIONAL FUNDING. (10CCN) MCCRACKEN Parent No.: BRO C 2012 \$45,000,000 Milepoints: From:0 To: .489 . 8602.00 2010 Milepoints: From:19.513 To: 19.886 Total \$45,000,000 Purpose and Need; RELIABILITY / BRIDGE REPLACEMENT(P) .750 CONSTRUCT CONNECTOR BETWEEN RUSSELLVILLE BYPASS AND KY-100 EAST FUNDING PHASE YEAR LOGAN AMOUNT 1996 03 . 148.00 OF RUSSELLVILLE. (PE & ENV. UNDER 3-311.01)(08CCR) Parent No.: SPB 2010 \$4,480,000 Milepoints: From: To: . 148.00 Purpose and Need: RELIABILITY / NEW ROUTE(O) Total \$4,480,000 LOGAN 2000 03 . 273.01 US-431 4.400 RECONSTRUCT/RELOCATE AND CONTINUE FOUR LANING OF US-431 FROM THE FUNDING PHASE YEAR AMOUNT END OF THE EXISTING FOUR-LANE NORTH OF EPLEYS TO APPROXIMATELY 1.5 Parent No.: SPP D 2011 \$1,560,000 MILES NORTH OF KY-106 EAST (NORTH OF LEWISBURG). 2000 03 . 273.00 (06CCR)(2002BOPC)(10CCR) Total \$1,560,000 Milepoints: From:21.965 To: 26.871 Purpose and Need: RELIABILITY / RECONSTRUCTION(O) US-68X RECONSTRUCTION TO IMPROVE GEOMETRICS OF THE US 68X AND KY 2146 FUNDING PHASE LOGAN YEAR AMOUNT 03 \_ 903.00 INTERSECTION IN RUSSELLVILLE, (2008BOPC)(10CCR) Parent No.: HES 2010 R \$20,000 Milepoints: From:1.477 To: 1.577 \_ 905.02 SP U 2010 \$10,000 Purpose and Need: SAFETY / SAFETY-HAZARD ELIM(P) SP  $\mathbf{C}$ 2010 \$275,000 Total \$305,000 KY-79 .670 RECONSTRUCT KY-79 AT MOTTS LICK CREEK (DAVENPORT HILL) NORTHEAST FUNDING PHASE LOGAN 1068.00 YEAR AMOUNT 2004 03 OF RUSSELLVILLE INCLUDING BRIDGE REPLACEMENT (B09). (2004BOPC): Parent No.: SPP 2011 \$830,000 (071B00009N)(10CCR) 99 \_ 86.09 Milepoints: From:6.3 To: 6.97 SPP  $\mathbf{U}$ 2011 \$440,000 Purpose and Need: RELIABILITY / BRIDGE REPLACEMENT(P) 2012 SP \$4,030,000 Total \$5,300,000 REPLACE BRIDGE ON KY-664 (MP 3.298) OVER PLEASANT RUN CREEK; 2.3 MI N.W. KY-664 LOGAN 1073.00 .100 FUNDING PHASE YEAR AMOUNT 2010 03 OF JCT KY 663; (STRUCTURALLY DEFICIENT, SR=29.8) 071B00040N Parent No.: BRX 2012 \$150,000 D 2010 03 . 1073.00 Milepoints: From:3.248 To: 3.348 Total \$150,000 Purpose and Need: RELIABILITY / BRIDGE REPLACEMENT(P) RECONSTRUCT/RELOCATE AND CONTINUE FOUR-LANING OF US-431 FROM US-431 4,400 FUNDING PHASE LOGAN 2006 0.3 8309.00 YEAR AMOUNT APPROXIMATELY 1.5 MILES NORTH OF KY-106 EAST (NORTH OF LEWISBURG) TO MUHLENBERG Parent No.: SP 2010 \$2,600,000 WK-9001/WENDELL FORD WESTERN KENTUCKY PARKWAY. (06CCN) 8309.00 2006 03 Milepoints: From:26.871 To: 32.15 Total \$2,600,000 Milepoints: From:0 To: 17.25 Purpose and Need: RELIABILITY / RECONSTRUCTION(O)

Total

\$14,090,000

## KENTUCKY TRANSPORTATION CABINET SIX YEAR HIGHWAY PLAN

FY - 2010 THRU FY - 201

COUNTY ITEM NO. & PARENT NO. ROUTE LENGTH DESCRIPTION FUND-SCHEDULING INFORMATION CONSTRUCT TURN LANES AT US-62/KY-93. (06CCN)(08CCR)(10CCR) LYON US-62 .100 FUNDING PHASE YEAR AMOUNT 2006 01 \_ 8302.00 Milepoints: From:8.875 To: 8.975 Parent No.: SPB 2010 \$320,000 H Purpose and Need: RELIABILITY / MINOR WIDENING(O) 01 \_ 8302.00 2006 SPR C 2010 \$670,000 Total \$990,000 LYON KY-9001 RECONSTRUCT ELEMENTS OF EXISTING WESTERN KENTUCKY PARKWAY FUNDING PHASE YEAR AMOUNT \_ 389.00 2010 99 BETWEEN MP 0.0 AND MP 37.0 TO UPGRADE GEOMETRICS TO INTERSTATE CALDWELL Parent No.: \$8,000,000 NH 2012 STANDARDS (I-69 CORRIDOR IMPROVEMENT) HOPKINS 2010 99 . 389.00 Milepoints: From:0 To: 37 Total \$8,000,000 Milepoints: From: To: Milepoints: From: To: Purpose and Need: RELIABILITY / RECONSTRUCTION(O) 3.600 CONSTRUCT 4-LANE BEREA BYPASS SECTION 2; FROM 150' EAST OF US-25, SE TO FUNDING PHASE YEAR AMOUNT MADISON 2004 07 \_ 192.20 KY-21. (2004BOPC)(08CCR) Parent No.: C 2010 \$17,530,000 Milepoints: From: . 192.00 2000 Purpose and Need: RELIABILITY / NEW ROUTE(O) Total \$17,530,000 COMPREHENSIVE TRAFFIC STUDY FOR INTERSECTION OF MAIN STREET AND MADISON KY-595 FUNDING PHASE YEAR AMOUNT \_ 236.00 2004 07 BEREA COLLEGE CAMPUS, BEREA. (2005HPP-KY112)(MOA WITH BEREA). Parent No.: HPP C 2010 \$431,951 2004 07 \_ 236.00 Milepoints: From: 2.565 To: 2.665 Total \$431,951 Purpose and Need: RELIABILITY / SCOPING STUDY(O) KY-21 IMPROVE PROSPECT STREET PEDESTRIAN ACCESS, BEREA. (SEE 7-8503.00 FOR FUNDING PHASE YEAR AMOUNT MADISON 2004 07 \_ 239.00 STP FUNDS)(2005HPP-KY128)(MOA WITH BEREA). Parent No.: HPP С 2010 \$1,282,780 2004 07 \_ 239.00 Milepoints: From: 9.115 To: 9.189 Total \$1,282,780 Purpose and Need: SAFETY / BIKE/PED FACIL(O) US-25 3.500 WIDEN US-25 FROM US-421 NORTH TO KY-876. STATE TO PROVIDE DESIGN AND PHASE FUNDING YEAR AMOUNT MADISON 2004 07 251.01 PLANS, AND FUNDS FOR THIS PROJECT ARE REQUESTED TO BE PAID TO THE Parent No.: HPP C 2010 \$719,920 MADISON COUNTY FISCAL COURT, WHICH SHALL COORDINATE THE PROJECT. 2004 07 \_ 251.01 (2005HPP-KY110)(06CCR) Total \$719,920 Milepoints: From:11.903 To: 15.442 Purpose and Need: RELIABILITY / MAJOR WIDENING(O) US-25 .700 PRIORITY SECTION III: WIDEN US 25 TO 4 LANES FROM US 421 TO 1500' SOUTH OF FUNDING MADISON PHASE 2006 07 251.10 YEAR AMOUNT DUNCANNON LANE. (2006BOPC) Parent No.: SP 2010 \$2,890,000 Milepoints: From:11.903 To: 12.744 251.50 2004 SP U 2010 \$2,290,000 Purpose and Need: RELIABILITY / MAJOR WIDENING(O) SP C 2012 \$8,330,000 Total \$13,510,000 US-25 2.140 PRIORITY SECTION II: WIDEN US-25 FROM 1500' SOUTH OF DUNCANNON ROAD MADISON 251.40 FUNDING PHASE YEAR AMOUNT 2006 07 TO PUMPKIN RUN. (2006BOPC)(08CCR)(10CCR) Parent No.: NHG R 2010 \$4,310,000 Milepoints: From:12.744 To: 14.883 07 . 251.50 2004 Purpose and Need: RELIABILITY / MAJOR WIDENING(O) NHG  $\mathbf{U}$ 2010 \$3,020,000 NH 2010 \$6,760,000

06 JUL 2010

# KENTUCKY TRANSPORTATION CABINET SIX YEAR HIGHWAY PLAN

					F1 - 2010 IHKU F1 - 2012				
COUNTY	ITEM	NO. & PARENT NO.	ROUTE	LENGTI	H DESCRIPTION	F	UND-SCHEDU	JLING INFOR	RMATION
MADISON	2006 2004	07 _ 251.70 Parent No.: 07 _ 251.50	US-25	.560	PRIORITY SECTION I: WIDEN US-25 FROM PUMPKIN RUN TO KY-876. (2006BOPC)("KYD" FUNDS FOR R, U AND C PHASES TO BE PROVIDED JAN 09 BY DEPARTMENT OF DEFENSE ACCESS ROAD (7C10) FUNDING AS PER AGREEMENT)(08CCR) Milepoints: From:14.883 To: 15.442	FUNDING KYD	PHASE C Tota	YEAR 2010	AMOUNT \$12,000,000 \$12,000,000
					Purpose and Need: RELIABILITY / MAJOR WIDENING(O)				
MADISON	2002	07 _ 8103.00 Parent No.:	KY-1983	2.000	WIDEN MENELAUS ROAD FROM KY-595 TO MAYDE ROAD. (02CCN) ALL WORK DONE BY THE CITY OF BEREA.(08CCR)(10CCN) Milepoints: From:0 To: 1.847	FUNDING SPB	PHASE C	YEAR 2010	AMOUNT \$2,380,000
	2002	07 . 8103.00			Purpose and Need: RELIABILITY / MAJOR WIDENING(O)		Tota	ıl	\$2,380,000
MADISON	2008	07 _ 8304.51	KY-876		RECONSTRUCT/IMPROVE KY-876 BARNES MILL ROAD-HILL SECTION. FUNDS FOR THIS PROJECT ARE REQUESTED TO BE PAID TO THE MADISON COUNTY	FUNDING	PHASE	YEAR	AMOUNT
	2006	Parent No.: 07 _ 8304.00			FISCAL COURT WHICH SHALL COORDINATE THE PROJECT. (AGREEMENT WITH	SPB	С	2010	\$400,000
	2000	07 . 8304.00			COUNTY)(SUPPLEMENTAL FUNDING FOR 07-8304.5)(08CCN) Milepoints: From: 2.653 To: 3.803		Tota	ı	\$400,000
					Purpose and Need: RELIABILITY / RECONSTRUCTION(O)				
MADISON	2008	07 _ 8400.00	KY-627	.100	RELOCATE COLONEL ROAD AND SIMPSON ROAD AND IMPLEMENT	FUNDING	PHASE	YEAR	AMOUNT
		Parent No.:			OPERATIONAL IMPROVEMENTS ALONG KY-627 TO IMPROVE TRAFFIC FLOW IN THE VICINITY OF THE KY-627/I-75 INTERCHANGE.(08CCN)(10CCR)	SPB	D	2010	\$250,000
	2008 07 - 8400.00			Milepoints: From:.193 To: .293	SP	R	2010	\$2,500,000	
					Purpose and Need: RELIABILITY / RELOCATION(O)	SP	U	2010	\$4,100,000
						SP	C	2011	\$2,000,000
							Tota	ıl	\$8,850,000
			KY-627	100	DECONSTRUCT AND HUDDING THE VICES BRIDGE OVER 1.57 TO THE LANGUE		PY . GP	**************************************	
MADISON	2008	07 _ 8403.00 Parent No.:	KY-02/	.100	RECONSTRUCT AND WIDEN THE KY-627 BRIDGE OVER I-75 TO FIVE LANES TO IMPROVE TRAFFIC CONGESTION AND IMPROVE SAFETY. (B40) (08CCN)(10CCR)	FUNDING		YEAR	AMOUNT
	2008	07 . 8403.00			Milepoints: From:.073 To:.193	STP STP	R U	2011 2011	\$1,300,000 \$1,600,000
					Purpose and Need: RELIABILITY / MAJOR WIDENING(O)	STP	C	2011	\$13,000,000
						511	Tota		\$15,900,000
									<b>\$13,700,000</b>
MADISON	2008	07 _ 8503.00	KY-21		IMPROVE PROSPECT STREET PEDESTRIAN ACCESS BEREA. (2005HPP-KY128)	FUNDING	PHASE	YEAR	AMOUNT
		Parent No.:			(MOA WITH BEREA) (SUPPLEMENTAL FUNDING FOR 07-239) (08CCN) Milepoints: From: 9.115 To: 9.189	STP	С	2010	\$370,000
	2008	07 _ 8503.00			Purpose and Need: SAFETY / BIKE/PED FACIL(O)		Tota	ıl	\$370,000
MADISON	2008	07 _ 8504.00	CS-2060		IMPROVE BRATCHER LANE FROM KY-594 TO BRYON AVENUE. (08CCN)(10CCR)	FUNDING	PHASE	YEAR	AMOUNT
	2000	Parent No.:			Milepoints: From:.388 To:.864 Purpose and Need: SAFETY / SAFETY-HAZARD ELIM(P)	SPB	R	2010	\$150,000
	2008	07 _ 8504.00			Turpose and Need, GAFETT / SAFETT-HAZARD ELIM(T)	SPB	U	2010	\$100,000
						SPP	C	2011	\$815,000
							Tota	d 	\$1,065,000
MADISON	2008	07 _ 8505.00	US-25		IMPROVE ROADWAY, SIDEWALKS, AND BIKE PATHS ON US-25 BETWEEN ELLIPSE	FUNDING	PHASE	YEAR	AMOUNT
	2000	Parent No.:	<del></del>		STREET TO GLADES ROAD AND THEN CONTINUES ON TO THE BEREA BYPASS.	SPB	R	2010	\$100,000
	2008	07 _ 8505.00			(08CCN)(10CCR) Milepoints: From:4.644 To: 5.856	SPB	U	2010	\$500,000
					Purpose and Need: SAFETY / SAFETY(P)	SP	C	2011	\$4,600,000
							Tota		\$5,200,000
									,0,000

06 JUL 2010

COUNTY	ITEM NO. & PARENT NO.	ROUTE	LENGT	H DESCRIPTION	FUND-SCHEDULING INFORMAT	ION
MADISON	2010 07 . 8634.00 Parent No.: 2010 07 . 8634.00	US-25	.559	ADDITIONAL FUNDING FOR PROJECT ID# 07-251.70 TO IMPROVE DRAINAGE ISSUES WITH THE PROJECT. (10CCN) Milepoints: From:14.883 To: 15.442 Purpose and Need: RELIABILITY / DRAINAGE IMPROVE(P)	FUNDING PHASE YEAR SB2 C 2011 Total	AMOUNT \$250,000 \$250,000
MADISON	2010 07 . 8635.00 Parent No.: 2010 07 . 8635.00	KY-1983	1.847	SUPPLEMENTAL FUNDING NEEDED TO COMPLETE PROJECT ID#07-8103. (10CCN) Milepoints: From:0 To: 1.847 Purpose and Need: RELIABILITY / MAJOR WIDENING(O)	FUNDING PHASE YEAR  SB2 C 2011  Total	AMOUNT \$3,000,000 \$3,000,000
MADISON	2010 07 . 8636.00 Parent No.: 2010 07 . 8636.00	KY-876	2.350	IMPROVE KY-876 TO SILVER CREEK BRIDGE BETWEEN THE HILL AND THE WINERY. (FUNDS SHALL BE PAID TO THE MADISON FISCAL COURT WHICH SHALL COORDINATE THE PROJECT). (10CCN) Milepoints: From:0 To: 2.35 Purpose and Need: RELIABILITY / SPOT IMPROVEMENTS(O)	FUNDING PHASE YEAR  SB2 C 2011  Total	AMOUNT \$1,000,000 \$1,000,000
MADISON	2010 07 . 8637.00 Parent No.: 2010 07 . 8637.00	KY-3055	1.593	RECONSTRUCT WHITE HALL SHRINE ROAD FROM US-25 TO PARK ENTRANCE. (10CCN) Milepoints: From:0 To: 1.593 Purpose and Need: RELIABILITY / RECONSTRUCTION(O)	FUNDING PHASE YEAR  SB2 C 2011  Total	\$1,000,000 \$1,000,000
MAGOFFIN	2006 10 - 140.00 Parent No.: 2006 10 - 140.00	KY-9009	1.100	MOUNTAIN PARKWAY WIDENING AND SAFETY IMPROVEMENTS FROM MP 74.5, LICKING RIVER BRIDGE, TO MP 75.6, KY-3048/US-460. (08CCR)(10CCR) Milepoints: From:74.5 To: 75.6 Purpose and Need: SAFETY / SAFETY(P)	FUNDING PHASE YEAR  SPB R 2011  SPB U 2011  SPP C 2012  Total	AMOUNT \$560,000 \$330,000 \$15,750,000 \$16,640,000
MAGOFFIN	2010 10 . 1092.00 Parent No.: 2010 10 . 1092.00	CR-1756	.100	REPLACE BRIDGE ON CR-1756 (MP 0.031) OVER TRACE FORK; .08 MI-N JCT KY 542; (STRUCTURALLY DEFICIENT, SR=17.3) 077C00048N  Milepoints: From:0 To: .1  Purpose and Need: RELIABILITY / BRIDGE REPLACEMENT(P)	FUNDING PHASE YEAR BRZ D 2012 Total	AMOUNT \$120,000 \$120,000
MAGOFFIN BREATHITT	2006 10 . 8308.00 Parent No.: 2006 10 . 8308.00	KY-30	1.270	RECONSTRUCT KY-30 AT THE BREATHITT/MAGOFFIN COUNTY LINE BEGINNING AT MILEPOST 37 IN BREATHITT COUNTY TO MILEPOST 0.75 IN MAGOFFIN COUNTY. (06CCN)(10CCR) Milepoints: From:0 To: .75 Milepoints: From:37 To: 37.522 Purpose and Need: RELIABILITY / RECONSTRUCTION(O)	FUNDING	AMOUNT \$270,000 \$160,000 \$8,120,000 \$8,550,000
MARION	2002 04 - 192.20 Parent No.: 1996 04 - 192.00	US-68	2.240	LEBANON-DANVILLE (SECTION 2); RECONSTRUCTION OF US-68 FROM 4600' WEST OF HOURIGAN LANE TO 1200' WEST OF BEECH FORK CHURCH ROAD. (2002BOPC)(CONSTRUCTION SEQUENCE 3)(10CCR) Milepoints: From:18.163 To: 20.404 Purpose and Need: RELIABILITY / RECONSTRUCTION(O)	FUNDING PHASE YEAR  SPP C 2010  Total	AMOUNT \$10,660,000 \$10,660,000
MARION BOYLE	2002 04 . 192.30 Parent No.: 1996 04 . 192.00	US-68	2.800	LEBANON-DANVILLE (SECTION 3); RECONSTRUCTION OF US-68 FROM KY-243 TO 1.5 MI EAST OF THE BOYLE COUNTY LINE. (2002BOPC)(CONSTRUCTION SEQUENCE 2)(08CCR) Milepoints: From:22.412 To: 23.814 Milepoints: From:0 To: 1.5 Purpose and Need: RELIABILITY / RECONSTRUCTION(O)	FUNDING PHASE YEAR  SPB C 2010  Total	\$9,620,000 \$9,620,000

## KENTUCKY TRANSPORTATION CABINET SIX YEAR HIGHWAY PLAN

FY - 2010 THRU FY - 2012

DESCRIPTION

COUNTY

ITEM NO. & PARENT NO.

ROUTE LENGTH

KY-1195 .100 REPLACE BRIDGE ON KY-1195 (MP 0.884) OVER CARTWRIGHTS CREEK; .80 MI FUNDING PHASE YEAR AMOUNT MARION 2010 04 1066.00 NORTH OF JCT US 68: (STRUCTURALLY DEFICIENT, SR=43.3) 078B00051N Parent No.: BRX 2012 \$150,000 D 2010 04 . 1066.00 Milepoints: From:.834 To: .934 Total \$150,000 Purpose and Need: RELIABILITY / BRIDGE REPLACEMENT(P) KY-49 2.500 RECONSTRUCT KY-49 FROM LEBANON TO THE CANEY CREEK BRIDGE. (06CCN) FUNDING PHASE YEAR MARION AMOUNT 2006 04 8304.00 Milepoints: From:13 To: 15.5 Parent No.: SP 2010 \$1,660,000 Purpose and Need: RELIABILITY / RECONSTRUCTION(O) 8304.00 2006 04 SP  $\mathbf{U}$ \$820,000 2010 SP  $\mathbf{C}$ 2012 \$8,440,000 Total \$10,920,000 IMPROVEMENTS TO US-68 TO PROVIDE LEFT TURN LANES FOR MARSHALL CO. MARSHALL US-68 1.200 FUNDING PHASE YEAR AMOUNT 2000 01 \_ 117.00 HIGH SCHOOL AND CHRISTIAN FELLOWSHIP HIGH SCHOOL.(08CCR) Parent No.: 2010 \$1,050,000 SPB R Milepoints: From:10.635 To: 10.701 2000 01 . 117.00 Purpose and Need: SAFETY / SAFETY(P) SPB U 2010 \$1,040,000 SPB  $\mathbf{c}$ 2011 \$2,930,000 Total \$5,020,000  ${\bf CADIZ\text{-}AURORA; BRIDGE\ OVER\ KY.\ LAKE\ (ESTIMATED\ CONSTRUCTION\ PHASE}$ US-68 MARSHALL 1.200 FUNDING PHASE YEAR AMOUNT 1996 01 \_ 180.70 COST IS \$165 MILLION): (079B00023N)(10CCR) TRIGG Parent No.: GVR  $\mathbf{U}$ 2011 \$330,000 Milepoints: From:27.801 To: 28.146 1996 01 \_ 180.70 GVR C 2012 \$99,990,000 Milepoints: From:0 To: .378 Purpose and Need: RELIABILITY / BRIDGE REPLACEMENT(P) Total \$100,320,000 1.200 US-68 CADIZ-AURORA; BRIDGE OVER KY. LAKE (ADDITIONAL FUNDING FOR C FUNDING MARSHALL 01 \_ 180.71 PHASE YEAR AMOUNT PHASE)(10CCR) TRIGG Parent No.: GVR C 2012 \$65,000,000 Milepoints: From:27.801 To: 28.146 1996 01 . 180.70 Milenoints: From:0 To: .378 Total \$65,000,000 Purpose and Need: RELIABILITY / PREFINANCD CONVRSN(O) WIDEN KY-348 TO 4 LANES BETWEEN PURCHASE PARKWAY AND US-641. KY-348 1.750 FUNDING PHASE YEAR MARSHALL 01 \_ 8002.00 AMOUNT (00CCN)(06CCR)(INCLUDES DESIGN FOR 1-8101.00)(RU-04DEOB) Parent No.: 2012 SP C \$11,820,000 Milepoints: From:7.463 To: 8.325 01 \_ 8002.00 Purpose and Need: RELIABILITY / MAJOR WIDENING(O) Total \$11,820,000 JC-9003 JULIAN M. CARROLL PKWY: RECONSTRUCT INTERCHANGE AT KY-348 IN MARSHALL FUNDING PHASE YEAR AMOUNT 2002 01 \_ 8101.00 BENTON. (02CCN)(06CCR)(DESIGN INCLUDED UNDER 1-8002.00)(08CCR)(I-69 Parent No.: SPB 2010 \$2,320,000 CORRIDOR IMPROVEMENT)(10CCR) 2002 01 . 8101.00 Milepoints: From:42.5 To: 42.6  $\mathbf{U}$ 2010 \$1,880,000 SPB Purpose and Need: ECONOMIC DEVELOPMENT / I-CHANGE RECONST(O) SP C 2012 \$21,600,000 Total \$25,800,000 KY-40 1.600 INEZ TO WARFIELD (SECTION 1-3); FR EXISTING KY-40, EXTENDING EAST 1.5 PHASE MARTIN FUNDING YEAR AMOUNT 1998 12 . 154.04 MILES ALONG LITTLE BLACKLOG FORK INCLUDING MAINLINE BRIDGE OVER Parent No.: STP C 2012 \$39,100,000 EXISTING KY-40 AND EAST SIDE I-CHNG RAMPS. [STA. 3+293.000 TO STA. 5+800.000 1998 12 . 154.02 (METRIC)] Total \$39,100,000 (10CCR) Milepoints: From: To: Purpose and Need: RELIABILITY / RELOCATION(O)

06 JUL 2010

COUNTY	ITEM NO. 8	& PARENT NO.	ROUTE	LENGTI	DESCRIPTION	F	JND-SCHEDU	LING INFOR	MATION
MARTIN	Par	_ 154.11 ent No.: _ 154.10	KY-40	2.000	INEZ TO WARFIELD (SECTION 2-1): FROM LITTLE BLACKLOG TO BOOTH FORK. [STA. 190+00 TO STA. 298+00 (ENGLISH)] (2002BOP) Milepoints: From:  Purpose and Need: RELIABILITY / RELOCATION(O)	FUNDING SP	PHASE C Tota	YEAR 2010	AMOUNT \$45,000,000 \$45,000,000
MARTIN	Par	_ 1083.00 ent No.: _ 1083.00	CR-1351	.100	REPLACE BRIDGE AND APPROACHES ON CR-1351 OVER ROCKCASTLE CREEK (C52)(TO BE LET WITH 12-1087.00). (SR=23.5) Milepoints: From:.004 To:.03 Purpose and Need: RELIABILITY / BRIDGE REPLACEMENT(P)	FUNDING BRZ BRZ BRZ	PHASE  R  U  C	YEAR 2010 2010 2010	AMOUNT \$160,000 \$160,000 \$510,000 \$830,000
MARTIN	Par	_ 1087.00 ent No.: _ 1087.00	KY-3411	.100	REPLACE BRIDGE AND APPROACHES ON KY-3411 OVER ROCKCASTLE CREEK (B27)(TO BE LET WITH 12-1083.00). (SR=3.1): (080B00027N) Milepoints: From:.168 To:.187 Purpose and Need: RELIABILITY / BRIDGE REPLACEMENT(P)	FUNDING BRX BRX BRX	PHASE  R  U  C	YEAR 2010 2010 2011	AMOUNT \$340,000 \$220,000 \$660,000 \$1,220,000
MARTIN	Par	_ 1092.00 ent No.: _ 1092.00	PR-1015	.100	REPLACE BRIDGE AND APPROACHES ON PR-1015 OVER ROCKCASTLE CREEK (C26) 275 FEET WEST JCT. KY-3 JUST SOUTH OF CROOKED RUN ROAD. (SR=2.0): (080C00026N) Milepoints: From:0 To: .028 Purpose and Need: SAFETY / BRIDGE REPLACEMENT(P)	FUNDING BRZ	PHASE C Tota	YEAR 2012	\$90,000 \$90,000
MARTIN	2000 12 Par 1998 99	_ 4093.00 ent No.: _ 335.00	CR-1215	.100	SETSER BRANCH ROAD BRIDGE AND APPROACHES OVER MIDDLE FORK OF ROCKCASTLE CREEK (C43) (OFF NHS) (FD04) (2000BOP): (080C00043N) Milepoints: From:.047 To:.054 Purpose and Need: RELIABILITY / BRIDGE REPLACEMENT(P)	FUNDING SP	PHASE C Tota	YEAR 2010	AMOUNT \$320,000 \$320,000
MARTIN	Par	_ 8400.00 ent No.: _ 8400.00	KY-40		INEZ TO WARFIELD (SECTION 1-2): PROPOSED INTERCHANGE OVER EXISTING KY-40 INCLUDING RAMPS AND BRIDGE. (ADDITIONAL FUNDING FOR C PHASE). (08CCN) Milepoints: From: To: Purpose and Need: RELIABILITY / RELOCATION(O)	FUNDING STP	PHASE C Tota	YEAR 2010	AMOUNT \$10,000,000 \$10,000,000
MASON	1998 09 Par 1998 09	_ 124.01 ent No.: _ 124.00	US-68	3.800	PARIS-MAYSVILLE; RELOCATE US-68 FROM 1 MILE S OF WASHINGTON TO THE AA HIGHWAY OPPOSITE NEW MAYSVILLE BRIDGE APPROACH. (02CCR)(06CCR)(10CCR) Milepoints: From: To: Purpose and Need: RELIABILITY / RELOCATION(O)	FUNDING NH	PHASE C Tota	YEAR 2011	AMOUNT \$7,000,000 \$7,000,000
MASON	2000 09 Par 1998 09	_ 124.02 ent No.: _ 124.01	US-68	3.800	PARIS-MAYSVILLE; RELOCATE US-68 FROM 1 MILE S OF WASHINGTON TO THE AA HIGHWAY OPPOSITE NEW MAYSVILLE BRIDGE APPROACH (ADDITIONAL FUNDING FOR C PHASE). (06CCR)(10CCN) Milepoints: From: To: Purpose and Need: RELIABILITY / PREFINANCD CONVRSN(O)	FUNDING NH	PHASE C Tota	YEAR 2012	AMOUNT \$15,000,000 \$15,000,000
MASON	2004 09 Par 1998 09	. 147.20 ent No.: . 147.11	US-68	2.700	NEW FULLY CONTROLLED ACCESS ROUTE FROM US 68 NEAR WASHINGTON EAST TO KY 11 INCLUDING A NEW I-CHNG AT KY 11. (PRIORITY SECTION)(2004BOPC)(06CCR) Milepoints: From: To: Purpose and Need: RELIABILITY / NEW ROUTE(O)	FUNDING SP SP SP	PHASE  D  R  U  Tota	YEAR 2010 2012 2012	AMOUNT \$780,000 \$1,580,000 \$1,820,000 \$4,180,000

FUND-SCHEDULING INFORMATION

06 JUL 2010

FY - 2010 THRU FY - 2012

DESCRIPTION

COUNTY

ITEM NO. & PARENT NO.

ROUTE LENGTH

COUNTY	11 E.W	NO. & PARENT NO.	KOUTE	LENGIN	DESCRIPTION	FC	ND-SCHEDU	LING INFORMA	TION
MASON	2004	09 _ 147.60 Parent No.:	US-68	2.900	NEW FULLY CONTROLLED ACCESS ROUTE FROM KY 11 NORTHEAST TO KY 9 (AA HWY) INCLUDING NEW I-CHNG AT KY 9. (2004BOPC)(06CCR) Milepoints: From: To:	FUNDING SP	PHASE D	YEAR 2010	AMOUNT \$780,000
	1998	09 . 147.11			Milepoints: From: To: Purpose and Need: RELIABILITY / NEW ROUTE(O)	SP	R	2012	\$1,580,000
					Turpose and rect. Relatibility / relative Note 12(0)	SP	U	2012	\$1,820,000
						52	Tota		
							1 ota	I	\$4,180,000
MASON	2000	09 _ 169.00	KY-9	3.500	WIDEN THE AA HWY TO 4-LANES FROM THE NEW MAYSVILLE BRIDGE	FUNDING	PHASE	YEAR	AMOUNT
		Parent No.:			APPROACH INTERSECTION WEST TO KY-10 (FERNLEAF-GERMANTOWN RD). (00CCR) (04CCN)(06CCR)(08CCR)(10CCR)	NHG	R	2010	\$1,580,000
	2000	09 _ 169.00			Milepoints: From:10.256 To: 13.987	NHG	U	2010	\$1,040,000
					Purpose and Need: RELIABILITY / MAJOR WIDENING(O)	SPP	C	2012	\$9,360,000
						511	Tota		
							1 ota	I	\$11,980,000
MASON	2008	09 _ 202.00	KY-11		REPAIR BRIDGE ON KY-11 OVER CSX RAILROAD AND STRODES RUN PIKE USING	FUNDING	PHASE	YEAR	AMOUNT
		Parent No.:			HIGH STRENGTH STEEL REINFORCED POLYMER (SRP) FIBERS. (FY09 IBRD	KYD	С	2010	\$210,000
	2008	09 _ 202.00			DISCRETIONARY PROJECT): (081B00049N)		Tota		
					Milepoints: From: 5.08 To: 5.129		1014	1	\$210,000
					Purpose and Need: RELIABILITY / BRIDGE REHAB(P)				
MASON	2006	09 _ 8303.00	KY-1448	1.600	RECONSTRUCT/IMPROVE KY-1448/MAPLELEAF ROAD FROM KY-9 TO US-68.	FUNDING	PHASE	YEAR	AMOUNT
		Parent No.:			(06CCN)(08CCR)(10CCR)	SPB	R	2010	\$1,100,000
	2006	09 . 8303.00			Milepoints: From: 5.423 To: 7.003 Purpose and Need: RELIABILITY / RECONSTRUCTION(O)	SPB	U	2010	\$700,000
					1 utpose and recu. Reliability / Reconstruction(o)	SPP	C	2012	\$3,700,000
						511	Tota		
							1 ota	1	\$5,500,000
MASON	2008	09 _ 8505.00	KY-3161		CONSTRUCT A NEW ACCESS ROAD VIA KY-3161 (CARMUESE LINE). (08CCN)	FUNDING	PHASE	YEAR	AMOUNT
		Parent No.:			Milepoints: From:0 To: .579	SPB	D	2010	\$500,000
	2008	09 . 8505.00			Purpose and Need: RELIABILITY / DESIGN ENGINEERING(O)	512			
							Tota	l	\$500,000
MCCRACKEN	2000	01 _ 2.00	I-24	1.000	I-24 BRIDGE OVER THE OHIO RIVER @ PADUCAH (B100); JOINT PROJECT WITH	FUNDING	PHASE	YEAR	AMOUNT
	2000	Parent No.:			ILLINOIS TO MITIGATE SCOUR (073B00100N)	IM	C	2010	\$260,000
	2000	01 _ 2.00			Milepoints: From:0 To: 1.067	11V1			
					Purpose and Need: SAFETY / BRIDGE INSPECTION(P)		Tota	I	\$260,000
MCCRACKEN	1998	01 11510	US-60	1.600	PADUCAH-WICKLIFFE; 4-LANE US-60 FROM BETHEL CHURCH ROAD TO KY-1154	FUNDING	PHASE	YEAR	AMOUNT
MICCRACKEN	1998	01 _ 115.10 Parent No.:	00 00	1.000	(MARTIN MARIETTA) (04CCR) (TO BE LET WITH 11-115.00).(10CCR)				
	1998	01 . 115.10			Milepoints: From:.4 To: 1.968	SPP	R	2010	\$2,100,000
					Purpose and Need: RELIABILITY / MAJOR WIDENING(O)	SPP	U	2010	\$2,600,000
						SPP	C	2012	\$10,130,000
							Tota	l	\$14,830,000
MCCRACKEN	2008	01 _ 122.01	-		PADUCAH WATERFRONT DEVELOPMENT PROJECT. (2006KYD)	FUNDING	PHASE	YEAR	AMOUNT
MCCRACKEN	2000	Parent No.:			Milepoints: From: To:				
	2004	01 . 122.00			Purpose and Need: RELIABILITY / TRANSP ENHANCEMENT(P)	KYD	C	2010	\$6,196,900
1							Tota	1	\$6,196,900

06 JUL 2010

COUNTY	ITEM	NO. & PARENT NO.	ROUTE	LENGT	H DESCRIPTION	FU	ND-SCHEDU	LING INFORM	ATION
MCCRACKEN	2006	01 _ 123.00	KY-998		OLIVET CHURCH ROAD (KY-998) FROM FIVE-LANE SECTION TO US-60. (06CCR)(08CCR)	FUNDING	PHASE	YEAR	AMOUNT
	2006	Parent No.: 01 _ 123.00			Milepoints: From: To: Purpose and Need: ECONOMIC DEVELOPMENT / RECONSTRUCTION(O)	SPB	C Total	2010	\$4,680,000 \$4,680,000
MCCRACKEN	2006	01 _ 125.00	US-60	1.307	US-60 FROM MT. OLIVET CHURCH ROAD TO 0.1 MILE EAST OF I-24.(10CCR) Milepoints: From: 9.58 To: 10.887	FUNDING	PHASE	YEAR	AMOUNT
	2006	Parent No.: 01 _ 125.00			Purpose and Need: RELIABILITY / SCOPING STUDY DP (O)	SPP	P Total	2010	\$260,000 \$260,000
MCCRACKEN	2002	01 _ 310.10 Parent No.:		1.500	PADUCAH OUTER LOOP (PRIORITY SECTION 1); FROM KY-1322 (LOVELACEVILLE ROAD) TO US-62 (BLANDVILLE ROAD). (GRADE & DRAIN AND INC. SURFACE)	FUNDING	PHASE	YEAR	AMOUNT
	1996	01 _ 310.01			(2002BOPC) Milepoints: From: To: Purpose and Need: RELIABILITY / NEW ROUTE(O)	SP SP	R U Total	2010 2010	\$2,210,000 \$2,170,000 \$4,380,000
MCCRACKEN	2002	01 _ 310.30	-	2.000	PADUCAH OUTER LOOP (PRIORITY SECTION 2); FROM US-45 (PADUCAH-	FUNDING	PHASE	YEAR	AMOUNT
	1996	Parent No.: 01 _ 310.01			MAYFIELD ROAD) TO KY-1322 (LOVELACEVILLE ROAD). (GRADE & DRAIN AND INC. SURFACE) (2002BOPC) Milepoints: From: To: Purpose and Need: RELIABILITY / NEW ROUTE(O)	SP SP	R U	2010 2010	\$4,410,000 \$2,170,000
					rurpose anu reeu: RELIABILITT / NEW ROUTE(O)		Total		\$6,580,000
MCCRACKEN	2002	01 _ 310.50 Parent No.:	-	2.500	PADUCAH OUTER LOOP (PRIORITY SECTION 3); FROM US-62 (BLANDVILLE ROAD) TO US-60 (PADUCAH-WICKLIFFE ROAD). (GRADE & DRAIN AND INC. SURFACE) (2002BOPC)	FUNDING SP	PHASE R	YEAR 2010	AMOUNT \$4,410,000
1	1996	01 _ 310.01			Milepoints: From: To: Purpose and Need: RELIABILITY / NEW ROUTE(O)	SP	U Total	2010	\$3,790,000 \$8,200,000
MCCRACKEN	2002	01 _ 1014.00	KY-1014	.100	REPLACE BRIDGE OVER BLIZZARD BOTTOM DITCH (B12) 0.65MI S OF JCT. KY-999. (SR=8.8): (073B00012N)(10CCR)	FUNDING	PHASE	YEAR	AMOUNT
	2002	Parent No.: 01 _ 1014.00			Milepoints: From:1.324 To: 1.336 Purpose and Need: RELIABILITY / BRIDGE REPLACEMENT(P)	BRX BRX	U C Total	2010 2010	\$140,000 \$470,000 \$610,000
MCCRACKEN	2008	01 1055 00	US-62	.100	REPLACE BRIDGE AND APPROACHES ON US-62 OVER SUGG CREEK (B24) 0.2 MILE	FUNDING	PHASE	YEAR	AMOUNT
MCCRACKEN	2008	01 _ 1055.00 Parent No.: 01 _ 1055.00	05-02	.100	NORTH OF WOBLE ROAD. (SR=29.5): (073B00024N)  Milepoints: From: 884 To: .892  Purpose and Need: SAFETY / BRIDGE REPLACEMENT(P)	BRO BRO	D R	2010 2012	\$300,000 \$250,000
					Turpose and Necu. SAFETT / BAIDGE REFLACE/MENT(I)	BRO	U Total	2012	\$350,000 \$350,000 \$900,000
MCCRACKEN	2002	01 _ 1115.08	US-60	.600	SMITHLAND-PADUCAH BRIDGE & APPROACHES OVER THE TENNESSEE RIVER	FUNDING	PHASE	YEAR	AMOUNT
LIVINGSTON	1996	Parent No.: 01 . 1115.00		1000	AT THE LIVINGSTON/MCCRACKEN CO. LINE PHASE II; CONSTRUCT MAIN SPAN ABUTMENTS, APPROACHES AND SUPERSTRUCTURE. (2004BOPC): (073B00004N)(10CCR) Milepoints: From:19.673 To: 19.886	BRO	C Total	2010	\$10,000,000 \$10,000,000
					Milepoints: From:0 To: .4 Purpose and Need: RELIABILITY / BRIDGE REPLACEMENT(P)				
MCCRACKEN	2010	01 _ 1135.00 Parent No.:	KY-348	.100	REPLACE BRIDGE ON KY-348 (MP 6.061) OVER CAMP CREEK; .02 MI NORTH OF JCT KY 168; (STRUCTURALLY DEFICIENT, SR=4). 073B00099N	FUNDING BRO	PHASE D	YEAR 2012	AMOUNT \$170,000
	2010	01 _ 1135.00			Milepoints: From:6.011 To: 6.111 Purpose and Need:	DAO	Total		\$170,000

06 JUL 2010

COUNTY	ITEM NO. & PAR	ENT NO. ROUTE	LENGT	H DESCRIPTION	FU	ND-SCHEDU	LING INFORM	ATION
MCCRACKEN	2006 01 . 2 Parent No		2.200	PAVEMENT REHAB CONSISTING OF DIAMOND GRINDING ON US 60 EB AND WB FROM MP 11.092 TO MP 13.34. (2006BOPC) (07PMP)(08CCR)	FUNDING	PHASE	YEAR	AMOUNT
		: :78.14		Milepoints: From:11.092 To: 13.34 Purpose and Need: RELIABILITY / PAVEMENT REHAB-PRI(P)	SPB	C Tota	2010 I	\$1,170,000 \$1,170,000
MCCRACKEN	2000 01 _ 8		.100	I-24; CONSTRUCT NEW INTERCHANGE AT KY-994 (OLD MAYFIELD ROAD) SE OF PADUCAH. (00CCN)	FUNDING	PHASE	YEAR	AMOUNT
	Parent No 2000 01 _ 8	: 003.00		Milepoints: From:8.56 To: 8.66	SP	R	2010	\$6,620,000
	2000 01 . 6	003.00		Purpose and Need: RELIABILITY / NEW INTERCHANGE(O)	SP	U C	2010	\$3,940,000
					SP	Tota	2012 I	\$30,420,000 \$40,980,000
MCCRACKEN	2008 01 . 8	503.00 US-62		RECONSTRUCT FRIENDSHIP ROAD INTERSECTION WITH US-62. (08CCN)	FUNDING	PHASE	YEAR	AMOUNT
	Parent No			Milepoints: From:10.7 To: 10.8	SPB	С	2011	\$920,000
	2008 01 . 8	503.00		Purpose and Need: RELIABILITY / RECONSTRUCTION(O)		Tota	ı	\$920,000
MCCRACKEN	2010 01 . 8	630.00		CONSTRUCT MAXON ROAD. (10CCN)	FUNDING	PHASE	YEAR	AMOUNT
	Parent No			Milepoints: From: To:	SB2	C	2012	\$5,000,000
	2010 01 . 8	630.00		Purpose and Need: RELIABILITY / NEW ROUTE(O)		Tota	l	\$5,000,000
MCCREARY	2010 11 .	184.00 KY-92		RECONSTRUCT KY-92 FROM KY-592 IN MCCREARY COUNTY TO CORNBREAD	FUNDING	PHASE	YEAR	AMOUNT
WHITLEY	Parent No	:		BRANCH IN WHITLEY COUNTY.(10CCN) Milepoints: From:21.512 To: 25.737	SPP	D	2011	\$1,000,000
	2010 11 .	84.00		Milepoints: From:0 To: 4.4	SPP	R	2011	\$7,000,000
				Purpose and Need: RELIABILITY / RECONSTRUCTION(O)	SP	U	2012	\$3,000,000
					SP	C	2012	\$45,000,000
						Tota	<u> </u>	\$56,000,000
MCLEAN		400.00 US-431	.100	SPOT IMPROVEMENTS AT THE INTERSECTION OF US-431 AND KY-250. (08CCN) Milepoints: From:9.8 To: 9.9	FUNDING	PHASE	YEAR	AMOUNT
	Parent No 2008 02 . 8	: 400.00		Purpose and Need: SAFETY / SPOT IMPROVEMENTS(O)	SPB	D	2010	\$100,000
					SPB SPB	R U	2010 2010	\$200,000 \$180,000
					SB2	c	2011	\$500,000
						Tota	1	\$980,000
MCLEAN	2008 02 _ 8	401.00 US-431	5.500	RECONSTRUCT AND WIDEN FROM MUHLENBERG OIL TO LIVERMORE.	FUNDING	PHASE	YEAR	AMOUNT
	Parent No			(08CCN)(10CCR) Milepoints: From:0 To: 5.5	SPB	D	2010	\$250,000
	2008 02 . 8	401.00		Purpose and Need: RELIABILITY / RECONSTRUCTION(O)	SB2	R	2011	\$1,500,000
					SB2	U	2011	\$1,250,000
					SP	C Total	2012 I	\$4,000,000 \$7,000,000
MEADE	2000	997 23 KY-313	3,500	KY-313 EXTENSION FROM ROLLING HILLS DRIVE TO NORTHERN FLAHERTY	EUNIDANG	DILAGE	VEAD	AMOIDE
MEADE	2000 04 . Parent No	271.23	3.300	CONNECTOR WITH A TEMPORARY KY-144 CONNECTION. (SECTION 2)	FUNDING	PHASE	YEAR	AMOUNT
	2000 04 .			(2006BOPC)(BRAC)(10CCR) Milepoints: From: To: Purpose and Need: RELIABILITY / NEW ROUTE(O)	BR2	C Tota	2011 I	\$11,040,000 \$11,040,000

06 JUL 2010

COUNTY	ITEM NO. & PAREN	T NO. ROUTE	LENGTI	DESCRIPTION	FU	ND-SCHEDU	LING INFORM	ATION
MEADE	2000 04 _ 297 Parent No.: 2000 04 _ 297		2.400	KY-313 EXTENSION FROM THE NORTHERN FLAHERTY CONNECTOR TO THE US 60 FRONTAGE ROAD CONNECTION WITH A TEMPORARY US 60 CONNECTION. (SECTION 3) (2006BOPC) (BRAC)(10CCR) Milepoints: From: To: Purpose and Need: RELIABILITY / NEW ROUTE(O)	FUNDING BR2	PHASE C Total	YEAR 2011	AMOUNT \$8,890,000 \$8,890,000
MEADE	2000 04 . 297 Parent No.: 2000 04 . 297		4.400	KY-313 EXTENSION; US-60 FRONTAGE ROAD CONNECTOR TO THE NORTHERN KY-448 BUCK GROVE CONNECTOR. (SECTION II) (FORMERLY 98 SYP ITEM NO. 4-53.00)(08CCR)(10CCR) Milepoints: From: To: Purpose and Need: RELIABILITY / NEW ROUTE(O)	FUNDING SPB SPB SP	PHASE  R U C	YEAR 2010 2010 2012	AMOUNT \$9,270,000 \$1,130,000 \$13,400,000 \$23,800,000
MEADE	2000 04 . 297 Parent No.: 2000 04 . 297		2.300	KY-313 EXTENSION FROM THE NORTHERN KY-448 BUCK GROVE CONNECTOR TO KY-1638. (SECTION II) (FORMERLY 98 SYP ITEM NO. 4-53.00) Milepoints: From: To: Purpose and Need: RELIABILITY / NEW ROUTE(O)	FUNDING SP SP	PHASE  R  U  Total	YEAR 2012 2012	AMOUNT \$6,950,000 \$1,410,000 \$8,360,000
MEADE	1998 04 _ 700 Parent No.: 1998 04 _ 700		2.100	REROUTE KY-933 FROM THE INTERSECTION OF KY-448 AND BERRYMAN ROAD NORTHEAST TO THE INTERSECTION OF BUTTERMILK FALLS ROAD. (98CCN)(00CCR)(08CCR) Milepoints: From: To: Purpose and Need: RELIABILITY / RELOCATION(O)	FUNDING SPB	PHASE C Total	YEAR 2010	AMOUNT \$7,390,000 \$7,390,000
MENIFEE	1996 10 . 117 Parent No.: 1996 10 . 117		3.500	FRENCHBURG-WEST LIBERTY; RECONSTRUCT US-460 FR KY-3338 S OF FRENCHBURG TO 0.8MI S KY-1242 AT MARIBA (08CCR)(10CCR) Milepoints: From:10.234 To: 13.752 Purpose and Need: RELIABILITY / RECONSTRUCTION(O)	FUNDING SB2	PHASE C Total	YEAR 2011	AMOUNT \$13,850,000 \$13,850,000
MENIFEE	2010 10 . 109 Parent No.: 2010 10 . 109		.100	REPLACE BRIDGE ON KY-36 (MP 6.081) OVER BEAVER CREEK IN FRENCHBURG; .05 MI NORTH OF JCT US-460; (STRUCTURALLY DEFICIENT, SR=39.7) 083B00001N Milepoints: From:6.031 To: 6.131 Purpose and Need: RELIABILITY / BRIDGE REPLACEMENT(P)	FUNDING BRO	PHASE D Total	YEAR 2012	AMOUNT \$210,000 \$210,000
MENIFEE	2000 10 . 800 Parent No.: 2000 10 . 800		2.000	RECONSTRUCT KY-36 FROM .277 MILE WEST OF STONEQUARRY ROAD TO .039 MILE EAST OF SUITER BRANCH ROAD. (00CCN)(06CCR)(10CCR) Milepoints: From:2 To: 4 Purpose and Need: RELIABILITY / RECONSTRUCTION(O)	FUNDING SP SP	PHASE  R C Total	YEAR 2011 2012	AMOUNT \$1,050,000 \$4,330,000 \$5,380,000
MERCER GARRARD	2008 07 . 111 Parent No.: 2008 07 . 1110		.100	REPLACE BRIDGE AND APPROACHES ON KY-152 OVER HERRINGTON LAKE AT THE MERCER/GARRARD COUNTY LINE (B05). (SR=3.0); (084B00005N) Milepoints: From:18.818 To: 18.894 Milepoints: From:0 To: .076 Purpose and Need: SAFETY / BRIDGE REPLACEMENT(P)	FUNDING BRO BRO BRO	PHASE D R U Total	YEAR 2010 2012 2012	AMOUNT \$1,000,000 \$500,000 \$400,000 \$1,900,000
MERCER	2008 07 . 111 Parent No.: 2008 07 . 111		.100	DEEP CREEK ROAD; REPLACE BRIDGE AND APPROACHES OVER CHAPLIN RIVER 0.38 MILE SOUTH OF KY-152 (C13). (SR=0.0): (084C00013N) Milepoints: From: 2.217 To: 2.261 Purpose and Need: SAFETY / BRIDGE REPLACEMENT(P)	FUNDING BRZ BRZ	PHASE  D  R  Total	YEAR 2011 2012	AMOUNT \$150,000 \$100,000 \$250,000

06 JUL 2010

## KENTUCKY TRANSPORTATION CABINET SIX YEAR HIGHWAY PLAN

FY - 2010 THRU FY - 2012

COUNTY ITEM NO. & PARENT NO. ROUTE LENGTH DESCRIPTION FUND-SCHEDULING INFORMATION CR-1310 .100 CENTRAL PIKE; REPLACE BRIDGE AND APPROACHES OVER THOMPSON CREEK FUNDING PHASE YEAR AMOUNT MERCER 07 \_ 1118.00 0.4 MILE EAST OF KY-390 (C28). (SR=14.6): (084C00028N) Parent No.: BRX D 2010 \$90,000 Milepoints: From:.407 To:.426 2008 07 \_ 1118.00 Purpose and Need: SAFETY / BRIDGE REPLACEMENT(P) BRX 2012 \$100,000 BRX U 2012 \$100,000 Total \$290,000 SPOT IMPROVEMENTS ALONG KY-90 BETWEEN THE BARREN COUNTY LINE AND KY-90 FUNDING PHASE YEAR AMOUNT METCALFE 2006 03 . 112.10 THE CUMBERLAND COUNTY LINE. (06CCR)(2006BOPC)(08CCR) Parent No.: STP C 2010 \$5,000,000 Milepoints: From:0 To: 11.719 2000 08 \_ 136.00 Purpose and Need: RELIABILITY / SPOT IMPROVEMENTS(O) Total \$5,000,000 **US-68** CONSTRUCT TWO-WAY LEFT TURN LANE AND INSTALL RAISED PAVEMENT METCALFE .700 FUNDING PHASE YEAR 2004 0.3 \_ 900.00 AMOUNT MARKERS ON US-68 FROM MAJESTIC DRIVE TO THE BRIDGE OVER ROGER'S Parent No.: SP 2010 \$300,000 CREEK. (2004BOPC) (10CCR) 2004 99 . 354.07 Milepoints: From:7 To: 7.7 SP U 2010 \$400,000 Purpose and Need: SAFETY / SAFETY(P) SP  $\mathbf{C}$ 2011 \$900,000 Total \$1,600,000 CS-1053 .100 REPLACE BRIDGE ON CS-1053 (MP 0.327) OVER CLAY LICK CREEK; 0.4 MI SOUTH FUNDING PHASE YEAR AMOUNT METCALFE 2010 03 . 1075.00 OF JCT US 68; (STRUCTURALLY DEFICIENT, SR=33.1) 085C00007N Parent No.: BRZ \$150,000 D 2012 2010 03 . 1075.00 Milepoints: From:.277 To:.377 Total \$150,000 Purpose and Need: RELIABILITY / BRIDGE REPLACEMENT(P) .200 DESIGN AN INTERCHANGE FROM US-68 SOUTH ONTO THE CUMBERLAND US-68 FUNDING METCALFE 8505.00 PHASE YEAR AMOUNT 2008 03 PARKWAY. (08CCN)(10CCN) Parent No.: 2011 \$1,500,000 SPB D Milepoints: From:9.9 2008 03 . 8505.00 SB2 R 2011 \$1,000,000 Purpose and Need: RELIABILITY / DESIGN ENGINEERING(O) SB2 U 2012 \$700,000 Total \$3,200,000 8.300 DESIGN A NEW INTERCHANGE FROM KY-90/KY-163 TO THE EDMONTON WEST METCALFE KY-163 FUNDING PHASE YEAR AMOUNT 2008 03 8506.00 BYPASS HEADING NORTH TO US-68. (08CCN)(10CCN) Parent No.: SPB D 2011 \$1,500,000 Milepoints: From:3.223 To: 11.489 2008 03 8500.00 Purpose and Need: RELIABILITY / DESIGN ENGINEERING(O) SB2 R 2011 \$2,200,000 SB2  $\mathbf{U}$ 2012 \$1,600,000 Total \$5,300,000 KY-214 OPERATION OF TURKEY NECK BEND FERRY. FUNDING PHASE YEAR AMOUNT MONROE 03 . 128.02 2010 Milepoints: From:1.737 To: 1.837 Parent No.: \$444,000 SP C 2011 Purpose and Need: RELIABILITY / FERRY OPERATION(P) 2010 03 . 128.02 Total \$444,000 KY-214 OPERATION OF TURKEY NECK BEND FERRY. MONROE FUNDING PHASE YEAR AMOUNT 03 128.03 Milepoints: From:1.737 To: 1.837 Parent No.: SP 2012 C \$444,000 Purpose and Need: RELIABILITY / FERRY OPERATION(P) 2010 03 . 128.03 Total \$444,000

06 JUL 2010

# KENTUCKY TRANSPORTATION CABINET SIX YEAR HIGHWAY PLAN

COUNTY ITEM NO. & PARENT NO.			ROUTE		DESCRIPTION	FU	FUND-SCHEDULING INFORMATION			
MONROE	Parent	_ 130.00	KY-214	.100	TURKEY NECK BEND FERRY BARGE TUGBOAT- REPLACE AGING FERRY AND TRAILER. Milepoints: From: 1.737 To: 1.837 Purpose and Need: RELIABILITY / FERRY OPERATION(P)	FUNDING FS	PHASE C Total	YEAR 2010	AMOUNT \$300,000 \$300,000	
MONROE	Parent		KY-163	4.810	TOMPKINSVILLE - KY-90 (SECTION 1 SURFACE): FROM 0.34 MI SOUTH OF BUSHONG ROAD, EXTENDING NORTHERLY TO 0.68MI SOUTH OF CYCLONE ROAD (FINAL SURFACING). (02CCR)(2002BOP)(10CCR) Milepoints: From:12.75 To: 17.45 Purpose and Need: RELIABILITY / RELOCATION(O)	FUNDING STP	PHASE C Total	YEAR 2010	AMOUNT \$4,660,000 \$4,660,000	
MONROE METCALFE	Parent	_ 270.50	KY-163	3.950	TOMPKINSVILLE - KY-90 (SECTION 2): FROM 0.68 MI SOUTH OF CYCLONE ROAD IN MONROE COUNTY, EXTENDING NORTHERLY TO KY-90 IN METCALFE COUNTY (GRADE, DRAIN AND INC. SURFACE). (02CCR) (2002BOP)(10CCR) Milepoints: From:17.45 To: 18.188 Milepoints: From:0 To: 3.223 Purpose and Need: RELIABILITY / RELOCATION(O)	FUNDING STP	PHASE C Total	YEAR 2010	AMOUNT \$9,410,000 \$9,410,000	
MONROE METCALFE	Parent	- 270.57	KY-163	3.610	TOMPKINSVILLE - KY-90 (SECTION 2 SURFACE): FROM 0.68 MI SOUTH OF CYCLONE ROAD IN MONROE COUNTY, EXTENDING NORTHERLY TO KY-90 IN METCALFE COUNTY (FINAL SURFACING). (02CCR)(06CCR) (2002BOP)(10CCR) Milepoints: From: 17.45 To: 18.188  Milepoints: From: 0 To: 3.223  Purpose and Need: RELIABILITY / RELOCATION(O)	FUNDING STP	PHASE C Total	YEAR 2011	AMOUNT \$4,660,000 \$4,660,000	
MONROE	Parent	- 7020.01 No.: - 7020.00	-		CONSTRUCT NEW ROUTE FOR THE EAST TOMPKINSVILLE BYPASS.  (98CCN)(02CCR) (2002BOPC)(DESIGN "STP" FUNDING SHALL BE SUPPLEMENTAL  TO THE AUTHORIZED AMOUNT ALREADY EXPENDED ON THIS  PROJECT).(08CCR)(10CCR)  Milepoints: From: To:  Purpose and Need: RELIABILITY / NEW ROUTE(O)	FUNDING STP STP STP	PHASE  R U C	YEAR 2010 2010 2012	AMOUNT \$4,200,000 \$3,250,000 \$13,500,000 \$20,950,000	
MONTGOMERY	Parent	_ 240.00	KY-1991	1.800	WIDEN KY-1991 FROM MAYSVILLE ROAD TO MIDLAND TRAIL INDUSTRIAL PARK, MONTGOMERY COUNTY. (SEE 7-8501.00 FOR "SPB" FUNDS) (2005HPP-KY129)  Milepoints: From:0 To: 1.768 Purpose and Need: RELIABILITY / MAJOR WIDENING(O)	FUNDING HPP	PHASE C Total	YEAR 2010	AMOUNT \$749,899 \$749,899	
MONTGOMERY	Parent		KY-11	.800	WIDEN KY 11 FROM U.S. 460 TO THE MOUNT STERLING BYPASS, MONTGOMERY COUNTY. (2005HPP-KY136)(AGREEMENT WITH COUNTY IN PLACE).  Milepoints: From: 9.246 To: 10.007  Purpose and Need: RELIABILITY / MAJOR WIDENING(O)	FUNDING HPP	PHASE C Total	YEAR 2010	AMOUNT \$581,799 \$581,799	
MONTGOMERY	Parent	. 317.00	KY-11	5.000	I-64 - FLEMINGSBURG; RECONSTRUCT US 460 & KY-11 FROM NORTH OF INTERSTATE 64 (AT 7-124.00) TO 1.0 MILE SOUTH OF THE BATH COUNTY LINE. (98CCR) (SEE 7-317.10,7-317.20 AND 7-317.30 FOR BREAK OUT SECTIONS)(2006BOPP) Milepoints: From: To: Purpose and Need: RELIABILITY / MAJOR WIDENING(O)	FUNDING SB2	PHASE C Total	YEAR 2011	AMOUNT \$19,690,000 \$19,690,000	
MONTGOMERY	Parent	- 1125.00	CR-1008	.100	REPLACE BRIDGE ON CR-1008 (MP 4.284) OVER STEPSTONE CREEK; .2MI S-STEPSTONE @BATH CL; (STRUCTURALLY DEFICIENT, SR=32.9) 087C00006N  Milepoints: From:4.234 To: 4.334  Purpose and Need: RELIABILITY / BRIDGE REPLACEMENT(P)	FUNDING BRZ	PHASE D Total	YEAR 2012	AMOUNT \$145,000 \$145,000	

06 JUL 2010

COUNTY	ITEM	NO. & PARENT NO.	ROUTE	LENGT	H DESCRIPTION	FUND-SCHEDULING INFORMATION				
MONTGOMERY	2008	07 _ 8501.00 Parent No.:	KY-1991		WIDEN KY-1991 FROM MAYSVILLE ROAD TO MIDLAND TRAIL INDUSTRIAL PARK. (2005HPP-KY129) TO BE DONE IN CONJUNCTION WITH 7-240.00. (08CCN) Milepoints: From:0 To: 1.768	FUNDING SPB	PHASE C	YEAR 2010	AMOUNT \$1,600,000	
	2008	07 _ 8501.00			Purpose and Need: RELIABILITY / MINOR WIDENING(O)		Total			
MONTGOMERY	2010 2010	07 _ 8640.00 Parent No.: 07 _ 8640.00	US-460	3.388	RESURFACE US-460 FROM KY-686 TO CAMARGO. (10CCN) Milepoints: From:10.828 To: 14.216 Purpose and Need: RELIABILITY / RESURFACING(P)	FUNDING	PHASE	YEAR	AMOUNT	
						SB2	С	2011	\$1,400,000	
							Total			
MONTGOMERY	2010	07 _ 8641.00	-		CONSTRUCT A NEW PARK ENTRANCE TO HERB BOTTS MEMORIAL PARK.	FUNDING	PHASE	YEAR	AMOUNT	
		Parent No.:			(10CCN) Milepoints: From: To:	SB2	C	2011	\$300,000	
	2010	07 _ 8641.00			Purpose and Need: SAFETY / SAFETY(P)		Total			
MORGAN	2000	10 _ 8003.00	KY-172	2.600	IMPROVE ALIGNMENT ON KY 172 FROM MP 10.4 TO MP 13. (00CCN)(08CCR)(10CCR) Milepoints: From:10.4 To: 13 Purpose and Need: RELIABILITY / SPOT IMPROVEMENTS(O)	FUNDING	PHASE	YEAR	AMOUNT	
		Parent No.:				SB2	С	2011	\$7,680,000	
	2000	10 . 8003.00					Tota	al	\$7,680,000	
MORGAN	2002	10 _ 8100.00 Parent No.: 10 _ 8100.00	KY-172	3.000	IMPROVE ALIGNMENT ON KY-172 FROM MP 5 TO MP 8.	FUNDING PE	PHASE	YEAR	AMOUNT	
	2002				(02CCN)(06CCR)(08CCR)(10CCR) Milepoints: From:5 To: 8 Purpose and Need: RELIABILITY / SPOT IMPROVEMENTS(O)	SB2	R	2012	\$1,580,000	
						SB2	U	2012	\$520,000	
							\$2,100,000			
MORGAN	2006	10 _ 8300.00	arent No.:	3.000	RECONSTRUCT KY-172 FROM MILEPOST 2 TO MILEPOST 5. (06CCN)(08CCR) Milepoints: From:2 To: 5 Purpose and Need: RELIABILITY / RECONSTRUCTION(O)	FUNDING	PHASE	YEAR	AMOUNT	
		Parent No.:				SPB	R	2010	\$1,890,000	
	2006	10 . 8300.00				SPB	U	2010	\$820,000	
						SB2	C	2012	\$9,230,000	
							Tota	al	\$11,940,000	
MORGAN	2006	10 _ 8301.00 KY-172	2.400	RECONSTRUCT KY-172 FROM MILEPOST 8.0 TO MILEPOST 10.4.	FUNDING	PHASE	YEAR	AMOUNT		
	•005	Parent No.:			(06CCN)(08CCR)(10CCR) Milepoints: From:8 To: 10.4	SB2	R	2012	\$1,470,000	
	2006	10 . 8301.00			Purpose and Need: RELIABILITY / RECONSTRUCTION(O)	SB2	U	2012	\$650,000	
							Tota	al	\$2,120,000	
MORGAN	2006	10 _ 8302.00 Parent No.: 10 _ 8302.00	US-460	.500	RECONSTRUCT AND STRAIGHTEN CURVE IN US-460 FROM MILEPOST 1.6 TO MILEPOST 2.1. (06CCN) Milepoints: From:1.6 To: 2.1	FUNDING	PHASE	YEAR	AMOUNT	
	2006					SP	D	2010	\$290,000	
	2000	10 . 8302.00			Purpose and Need: RELIABILITY / RECONSTRUCTION(O)	SP	R	2011	\$60,000	
						SP SP	U C	2011 2012	\$60,000 \$1,040,000	
						Sr	C Tota			
							1012		\$1,450,000	

## KENTUCKY TRANSPORTATION CABINET SIX YEAR HIGHWAY PLAN

FY - 2010 THRU FY - 2012

DESCRIPTION

COUNTY

ITEM NO. & PARENT NO.

ROUTE LENGTH

FUNDING PHASE KY-7 2.950 RECONSTRUCT KY-7 FROM MILE POST 2.9 TO MILE POST 5.85 (JUNCTION 519 TO YEAR AMOUNT MORGAN 2008 10 \_ 8402.00 SOUTH SIDE OF WRIGLEY HILL), (08CCN) Parent No.: SP \$900,000 D 2010 2008 10 . 8402.00 \$1,800,000 Milepoints: From: 2.9 To: 5.85 SP R 2010 Purpose and Need: RELIABILITY / RECONSTRUCTION(O) SP U 2011 \$500,000 SP C 2012 \$8,000,000 Total \$11,200,000 US-62 .100 RECONSTRUCT THE US-62/KY-181 INTERSECTION BY ADDING TURN LANES TO MUHLENBERG FUNDING PHASE YEAR AMOUNT 2002 02 \_ 138.10 IMPROVE EFFICIENCY AND SAFETY. (2004BOPC)(08CCN) Parent No.: SPB  $\mathbf{c}$ 2010 \$740,000 Milepoints: From:10.348 To: 10.448 2000 02 \_ 138.00 Purpose and Need: RELIABILITY / SPOT IMPROVEMENTS(O) Total \$740,000 US-62 .100 RECONSTRUCT THE US-62/KY-171 INTERSECTION BY ADDING TURN LANES TO MUHLENBERG 2002 . 138.20 FUNDING PHASE YEAR AMOUNT 02 IMPROVE EFFICIENCY AND SAFETY. (2004BOPC) Parent No.: SPB C 2010 \$1,160,000 Milepoints: From: 9.756 To: 9.856 2000 02 . 138.00 Purpose and Need: RELIABILITY / SPOT IMPROVEMENTS(O) Total \$1,160,000 US-431 .300 IMPROVE RAILROAD CROSSING AT MP 15.674 BETWEEN CENTRAL CITY AND FUNDING MUHLENBERG PHASE YEAR AMOUNT 02 \_ 160.00 DRAKESBORO. (04CCR) Parent No.: SP 2010 \$630,000 D Milepoints: From:15.524 To: 15.824 2004 02 . 160.00 Purpose and Need: SAFETY / SAFETY(P) SP 2012 \$450,000 SP U 2012 \$330,000 Total \$1,410,000 MUHLENBERG 976.00 US-431 .300 US431 @ SOUTH CARROLLTON MP 23.0 TO 23.3, HORIZONTAL & VERTICAL FUNDING PHASE YEAR AMOUNT 2002 02 REALIGNMENT, SHOULDER WIDENING, & INSTALL GUARDRAIL (B/C=1.9) (D-Parent No.: HES 2010 \$500,000 DISTRICT, C-CONTRACTOR) (2002BOP) 99 353.00 Milepoints: From:23 To: 23.3 HES  $\mathbf{U}$ 2010 \$100,000 Purpose and Need: SAFETY / SAFETY-HAZARD ELIM(P) HES 2011 \$790,000 Total \$1,390,000 US-62 WIDEN US-62 FROM WAL-MART TO US-431. (08CCN)(10CCR) MUHLENBERG 2008 02 \_ 8506.00 FUNDING PHASE YEAR AMOUNT Milepoints: From:15.979 To: 16.471 Parent No.: SPB D 2010 \$1,450,000 Purpose and Need: RELIABILITY / MAJOR WIDENING(O) 2008 02 . 8506.00 R 2012 SPP \$4,000,000  $\mathbf{U}$ SPP 2012 \$3,000,000 SP  $\mathbf{C}$ 2012 \$9,500,000 Total \$17,950,000 US-31E 3.700 BARDSTOWN-LOUISVILLE: WIDENING AND ACCESS MANAGEMENT FUNDING PHASE YEAR AMOUNT NELSON 2004 04 287.10 IMPROVEMENTS ON US-31E BETWEEN NAZARETH DRIVE AND KY-509. (2004BOPC) Parent No.: SP R 2010 \$4,750,000 Milepoints: From:16.835 To: 20.536 \_ 287.30 Purpose and Need: RELIABILITY / RELOCATION(O) SP 2010 \$2,440,000 U SP C 2012 \$25,510,000 Total \$32,700,000

Total

\$550,000

## KENTUCKY TRANSPORTATION CABINET SIX YEAR HIGHWAY PLAN

FY - 2010 THRU FY - 2012

ITEM NO. & PARENT NO. COUNTY ROUTE LENGTH DESCRIPTION FUND-SCHEDULING INFORMATION NELSON US-150 .100 REPLACE BRIDGE ON US-150 (MP 7.656) OVER BEECH FORK; ON WASHINGTON -FUNDING PHASE YEAR AMOUNT 2010 04 1068.00 NELSON CL; (STRUCTURALLY DEFICIENT, SR=45.8) 090B00028N Parent No.: BRO \$490,000 D 2010 2010 04 . 1068.00 Milepoints: From: 7.606 To: 7.706 BRO 2012 \$180,000 Purpose and Need: RELIABILITY / BRIDGE REPLACEMENT(P) BRO U 2012 \$75,000 Total \$745,000 BG-9002 10.700 STRUCTURAL OVERLAY ON THE MARTHA LAYNE COLLINS BLUEGRASS FUNDING PHASE YEAR AMOUNT NELSON 2006 04 2038.00 PARKWAY EB & WB FROM BEGIN PCC PAVEMENT MP 24.24 TO MP 34.94.(10CCR) Parent No.: SB2 C 2011 \$4,400,000 Milepoints: From:24.24 To: 34.94 2006 04 2038.00 Purpose and Need: RELIABILITY / PAVEMENT REHAB-PRK(P) Total \$4,400,000 **US-62** NELSON .100 ADD TURN LANE AT US-62 AND KY-245. (06CCN) (10CCR) FUNDING PHASE YEAR 2006 04 8305.00 AMOUNT Milepoints: From:15.869 To: 15.969 Parent No.: SPP  $\mathbf{c}$ 2012 \$1,880,000 Purpose and Need: RELIABILITY / RECONSTRUCTION(O) 04 . 8305.00 2006 Total \$1,880,000 US-150 1.300 WIDEN US-150 FROM KY-49 NEAR KY-245/WAL-MART WIDENING. (06CCN) NELSON FUNDING PHASE YEAR AMOUNT 2006 04 8308.10 Milepoints: From:.44 To: 1.697 Parent No.: SP 2010 \$520,000 D Purpose and Need: RELIABILITY / MAJOR WIDENING(O) 04 . 8308.00 SP R 2012 \$3,420,000 SP U 2012 \$550,000 Total \$4,490,000 US-150 .600 WIDEN US-150 FROM NEAR KY-245 THROUGH THE BLUEGRASS PARKWAY NELSON FUNDING PHASE YEAR AMOUNT 2006 04 8309.10 INTERCHANGE TO JUST PAST LESLIE BALLARD ROAD. (06CCN)(2006BOPC) Parent No.: SP D 2010 \$1,040,000 Milepoints: From:1.697 To: 2.285 2006 04 8309.00 SP 2012 Purpose and Need: RELIABILITY / MAJOR WIDENING(O) R \$3,150,000 SP 2012 \$1,090,000 Total \$5,280,000 NICHOLAS US-68 3.800 PARIS-MAYSVILLE ROAD; RECONSTRUCT FROM MILLERSBURG TO KY-32 AT FUNDING PHASE YEAR AMOUNT 2000 . 310.30 07 CARLISLE Parent No.: NHG R 2010 \$3,490,000 (SECTION 3). (08CCR) 1996 07 . 310.01 To: 4.827 Milepoints: From:.4 NHG U 2010 \$7,580,000 Purpose and Need: RELIABILITY / MAJOR WIDENING(O) SP  $\mathbf{C}$ 2012 \$33,540,000 Total \$44,610,000 KY-32 .100 REPLACE BRIDGE ON KY-32 (MP 13.896) OVER TTI RR & SCRUBGRASS CREEK; 4.2 FUNDING PHASE YEAR AMOUNT NICHOLAS 2010 09 1074.00 MILE NORTHEAST OFJCT KY 1455; (FUNCTIONALLY OBSOLETE, SR=49.2) Parent No.: BRO D 2010 \$200,000 091B00008N 2010 \_ 1074.00 Milepoints: From:13.846 To: 13.946 BRO 2012 \$250,000 Purpose and Need: RELIABILITY / BRIDGE REPLACEMENT(P) BRO U 2012 \$100,000

06 JUL 2010

COUNTY	ITEM NO. & PARENT	NO. ROUTE	LENGTH	DESCRIPTION	F	FUND-SCHEDULING INFORMATION			
NICHOLAS	2008 09 . 8503.0 Parent No.: 2008 09 . 8503.0			REPLACE BRIDGE AND APPROACHES ON KY-1285 OVER NORTH FORK SOMERSET CREEK (B04) 2.6 MILES NORTH JCT. KY-57. (SR=33.9) (08CCN): (091B00004N)(10CCR) Milepoints: From:2.609 To: 2.649 Purpose and Need: RELIABILITY / BRIDGE REPLACEMENT(P)	FUNDING BRX BRX BRX	PHASE  D  R  U	YEAR 2010 2011 2011	AMOUNT \$90,000 \$100,000 \$100,000	
					BRX	C Tota	2012 1	\$300,000 \$590,000	
NICHOLAS	2010 09 . 8630.0 Parent No.: 2010 09 . 8630.0			WEST END PARK PARKING LOT PAVING. (10CCN) Milepoints: From: To: Purpose and Need: SAFETY / SAFETY(P)	FUNDING SB2	PHASE C Total	YEAR 2011	AMOUNT \$100,000 \$100,000	
NICHOLAS	2010 09 . 8631.0 Parent No.: 2010 09 . 8631.0		.040	REHAB BRIDGE OVER CASSIDY CREEK. (10CCN) Milepoints: From:5.16 To: 5.2 Purpose and Need: RELIABILITY / BRIDGE REHAB(P)	FUNDING SB2	PHASE C Tota	YEAR 2011	AMOUNT \$10,000 \$10,000	
NICHOLAS	2010 09 - 8632.0 Parent No.: 2010 09 - 8632.0			REHAB WATKINS LANE BRIDGE OVER CASSIDY CREEK. (10CCN) Milepoints: From:0 To:.03 Purpose and Need: RELIABILITY / BRIDGE REHAB(P)	FUNDING SB2	PHASE C Total	YEAR 2011	\$25,000 \$25,000	
NICHOLAS	2010 09 . 8633.0 Parent No.: 2010 09 . 8633.0			RELOCATE HILDRETH SCHOOL TO NICHOLAS COUNTY SCHOOL BOARD PROPERTY. (10CCN) Milepoints: From: To: Purpose and Need: RELIABILITY / RELOCATION(O)	FUNDING SB2	PHASE C Tota	YEAR 2011	AMOUNT \$65,000 \$65,000	
оню	2004 02 - 987.0 Parent No.: 2004 02 - 987.0		.400	WIDEN US-231 TO 3 LANES AT THE WESTERN KENTUCKY PARKWAY INTERCHANGE AND NORTHWARD. Milepoints: From:6.75 To: 7.124 Purpose and Need: SAFETY / SAFETY-HAZARD ELIM(P)	FUNDING HES HES	PHASE  R  U  C	YEAR 2010 2010 2010	AMOUNT \$80,000 \$210,000 \$1,300,000	
оню	2010 02 _ 1071.0 Parent No.: 2010 02 _ 1071.0		.100	REPLACE BRIDGE ON US-62 (MP 12.264) OVER MUDDY CK.; .4 MI W OF JCT KY 1543; (STRUCTURALLY DEFICIENT, SR=49.3) 092B00034N  Milepoints: From:12.264 To: 12.364  Purpose and Need: RELIABILITY / BRIDGE REPLACEMENT(P)	FUNDING BRO BRO BRO	PHASE  D  R  U  Tota	YEAR 2010 2012 2012	\$1,590,000  AMOUNT \$200,000 \$100,000 \$75,000	
оню	2010 02 _ 1077.0 Parent No.: 2010 02 _ 1077.0		.100	REPLACE BRIDGE ON CR-1194 (MP 0.079) OVER THREELICK CREEK; .15 MI W JCT CR 5172; (STRUCTURALLY DEFICIENT, SR=2) 092C00128N  Milepoints: From:.029 To:.129  Purpose and Need: RELIABILITY / BRIDGE REPLACEMENT(P)	FUNDING BRZ	PHASE D Tota	YEAR 2012	AMOUNT \$120,000 \$120,000	
оню	2008 02 . 8508.6 Parent No.: 2008 02 . 8508.6			IMPROVE LIGHTING AT THE EXCHANGE FROM THE WESTERN KENTUCKY PARKWAY ONTO THE WILLIAM H. NATCHER PARKWAY. (08CCN) Milepoints: From:76.3 To: 77.2 Purpose and Need: SAFETY / LIGHTING(P)	FUNDING NHG	PHASE C Total	YEAR 2010	AMOUNT \$500,000 \$500,000	

## KENTUCKY TRANSPORTATION CABINET SIX YEAR HIGHWAY PLAN

FY - 2010 THRU FY - 2012

DESCRIPTION

ITEM NO. & PARENT NO.

ROUTE LENGTH

COUNTY

KY-393 RECONSTRUCT FROM NORTHERN RAMP OF I-71 TO NORTH OF KY-146 KY-393 1.243 FUNDING PHASE YEAR AMOUNT OLDHAM 2000 05 \_ 234.00 (STATIONS 10+100 TO 12+100)(DESIGN UNDER 5-230.00) Parent No.: STP \$9,310,000 C 2010 Milepoints: From:4.672 To: 5.868 05 \_ 230.00 Purpose and Need: RELIABILITY / MAJOR WIDENING(O) Total \$9,310,000 KY-22 RECONSTRUCT KY-22 TO 3-LANES FROM KY-329 TO KY-329B AND TO 3-LANES OLDHAM FUNDING PHASE YEAR AMOUNT 2004 05 304.10 FROM KY-329B TO ABBOTT LANE. ("BRIDGE HILL")(2004BOPC)(08CCR)(10CCR) Parent No.: SPB R 2010 \$2,100,000 Milepoints: From:3.25 To: 5.32 05 . 304.01 Purpose and Need: RELIABILITY / MAJOR WIDENING(O) SPB U 2010 \$2,080,000 SP 2011 \$9,740,000 Total \$13,920,000 RECONSTRUCT KY-22 TO 5-LANES FROM ABBOTT LANE TO PROPOSED KY-393 KY-22 OLDHAM 2,200 FUNDING PHASE YEAR 2004 05 \_ 304.20 AMOUNT INTERSECTION AND CONTINUING WITH 3-LANES TO EXISTING KY-393. Parent No.: SP D 2010 \$840,000 (2004BOPC) 1996 05 . 304.01 Milepoints: From: 5.32 To: 7.5 SP R 2012 \$3,310,000 Purpose and Need: RELIABILITY / MAJOR WIDENING(O) SP U 2012 \$2,170,000 Total \$6,320,000 5.000 CONSTRUCT NEW ROUTE FROM OLD HENRY INTERCHANGE AT I-265 TO FUNDING PHASE YEAR AMOUNT OLDHAM 1996 05 \_ 367.00 CRESTWOOD BYPASS. (98CCR)(2004BOPP)(10CCN) JEFFERSON Parent No.: \$8,000,000 SR2 R 2011 Milepoints: From: To: 05 \_ 367.00 SB2 U 2012 \$3,300,000 Milepoints: From: To: SP  $\mathbf{C}$ 2012 \$4,000,000 Purpose and Need: RELIABILITY / NEW ROUTE(O) Total \$15,300,000 CR-1002 .750 CONSTRUCT AN UNINTERRUPTED RAIL UNDERPASS WEST OF LAGRANGE. FUNDING PHASE YEAR AMOUNT OLDHAM 2004 05 434.00 (LOCAL MATCH)(ALL WORK BY OLDHAM COUNTY) (SUBJECT TO FISCAL Parent No.: SLO 2010 \$3,032,000 CONSTRAINT PENDING MPO TIP). 2004 05 . 434.00 SLO U 2011 \$1,240,000 Milepoints: From:0 To: .747 2012 \$8,662,000 SLO Purpose and Need: SAFETY / SAFETY(P) Total \$12,934,000 US-42 OLDHAM 2004 05 441.01 .900 RECONSTRUCT US-42 FROM THE JEFFERSON/OLDHAM COUNTY LINE TO FUNDING PHASE YEAR AMOUNT RIDGEMOOR DRIVE. (2004BOPC) (SUBJECT TO FISCAL CONSTRAINT PENDING Parent No.: SLO D 2010 \$180,000 MPO TIP). 2004 05 . 441.00 Milepoints: From:0 To: .942 SLO R 2010 \$2,205,000 Purpose and Need: RELIABILITY / RECONSTRUCTION(O) SLO  $\mathbf{U}$ 2010 \$811,000  $\mathbf{C}$ SLO 2012 \$3,600,000 Total \$6,796,000 KY-53 ACCESS MANAGEMENT AND INTERSECTION/SIGNAL IMPROVEMENTS TO FUNDING PHASE YEAR OLDHAM AMOUNT 2004 05 444.00 PROVIDE CONGESTION RELIEF ON KY-53 FROM DOWNTOWN LAGRANGE TO I-71. Parent No.: CM $\mathbf{C}$ 2010 \$1,120,000 (2004BOPC) 99 . 219.05 Milepoints: From:6.488 To: 7.137 Total \$1,120,000 Purpose and Need: RELIABILITY / CONGESTION MITIGTN(O)

## KENTUCKY TRANSPORTATION CABINET SIX YEAR HIGHWAY PLAN

FY - 2010 THRU FY - 2012

DESCRIPTION

ITEM NO. & PARENT NO.

ROUTE LENGTH

COUNTY

KY-22 INTERSECTION IMPROVEMENT AT KY 22 AND KY 329 IN CRESTWOOD. (ALL FUNDING PHASE YEAR AMOUNT OLDHAM 2004 05 \_ 449.00 WORK BY KYTC)(2006BOPC)(FUNDING SUBJECT TO FISCAL CONSTRAINT Parent No.: SLO \$579,000 R 2011 PENDING MPO TIP) 2004 05 . 965.12 Milepoints: From:3.15 To: 3.35 SLO  $\mathbf{U}$ 2011 \$563,000 Purpose and Need: RELIABILITY / RECONSTRUCTION(O) SLO  $\mathbf{C}$ 2012 \$1,688,000 Total \$2,830,000 KY-1793 .350 CORRECT ROCKFALL HAZARD @ MP 1.8 TO MP 2.15(10CCR) FUNDING PHASE YEAR AMOUNT OLDHAM 1998 05 5005.00 Milepoints: From:1.8 To: 2.15 Parent No.: SP R 2010 \$790,000 Purpose and Need: SAFETY / ROCKFALL MITIGTN(P) 1998 05 5005.00 SP  $\mathbf{U}$ 2010 \$30,000 SP 2011 \$1,460,000 Total \$2,280,000 LANDSLIDE REPAIR ON WESTPORT ROAD (KY-524) FROM JCT. US-42 WEST, OLDHAM KY-524 1.000 FUNDING PHASE YEAR AMOUNT 2002 05 5013.00 NORTH 1.0 MILE. (2002BOPC) Parent No.: SP R 2010 \$110,000 Milepoints: From:0 . 5006.00 QQ SP U Purpose and Need: RELIABILITY / LANDSLIDE REPAIR(P) 2010 \$80,000 SP \$1,000,000 2011 Total \$1,190,000 CONSTRUCT NEW I-71 OVERPASS WITH APPROACHES FROM COMMERCE FUNDING YEAR OLDHAM 8201.01 PHASE AMOUNT 05 PARKWAY TO PEAK ROAD. (06CCR) Parent No.: SP 2010 \$1,050,000 8201.00 Milepoints: From: SP U 2010 \$1,040,000 Purpose and Need: RELIABILITY / NEW INTERCHANGE(O) SP  $\mathbf{c}$ 2012 \$11,440,000 Total \$13,530,000 OLDHAM I-71 SPOT IMPROVEMENTS AND PAVEMENT REHAB ON I-71. (08CCN) FUNDING PHASE YEAR AMOUNT 2008 05 8510.00 Milepoints: From: Parent No.: IMG 2010 \$6,000,000 Purpose and Need: RELIABILITY / PAVEMENT REHAB-INT(P) 2008 05 . 8510.00 Total \$6,000,000 KY-22 RECONSTRUCT KY-22 AT KY-227 AT END OF NEW CONSTRUCTION TO KY-845. OWEN 2006 198.00 4.700 FUNDING PHASE YEAR AMOUNT 06 (06CCR)(08CCN) Parent No.: SP R 2010 \$2,030,000 Milepoints: From:10.795 To: 15.407 2006 . 198.00 06 Purpose and Need: RELIABILITY / RECONSTRUCTION(O) SP U 2010 \$1,130,000 SP  $\mathbf{c}$ 2012 \$24,340,000 Total \$27,500,000 KY-355 .100 REPLACE BRIDGE AND APPROACHES ON KY-355 OVER LITTLE TWIN CREEK 380 FUNDING PHASE YEAR OWEN 2008 1066.00 AMOUNT FEET SOUTHEAST OF KY-355/KY-325 INTERSECTION (B09). (SR=30.3): (094B00009N) Parent No.: BRX R 2011 \$80,000 Milepoints: From:13.511 To: 13.547 . 1066.00 BRX U 2011 Purpose and Need: SAFETY / BRIDGE REPLACEMENT(P) \$50,000 BRX C 2012 \$935,000 Total \$1,065,000

## KENTUCKY TRANSPORTATION CABINET SIX YEAR HIGHWAY PLAN

THRU FY - 2012 FY -

COUNTY	ITEM	NO. & PARENT NO.	ROUTE	LENGTI	H DESCRIPTION	FU	ND-SCHEDU	JLING INFORM	ATION
OWSLEY	1996	10 _ 279.51	KY-30	6.200	KY30 (PRIORITY SECTION); FROM JCT. KY-847 AT TRAVELLERS REST TO KY-11 AT LEVI. (08CCN)(10CCR)	FUNDING	PHASE	YEAR	AMOUNT
	1996	Parent No.: 10 _ 279.50			Milepoints: From: To:	SPB	R	2011	\$3,310,000
	1990	10 . 279.50			Purpose and Need: RELIABILITY / RELOCATION(O)	SPB	U	2011	\$550,000
						SP	C	2012	\$29,250,000
							Tota	1	\$33,110,000
OWSLEY	2008	10 _ 1084.00	KY-30	.100	REPLACE BRIDGE AND APPROACHES ON KY-30 OVER LITTLE STURGEON CREEK	FUNDING	PHASE	YEAR	AMOUNT
		Parent No.:			(B13) 40 FEET EAST OF LITTLE STURGEON CREEK ROAD. (SR=8.7): (095B00013N)  Milepoints: From: 5.074 To: 5.086	BRO	R	2011	\$50,000
	2008	10 _ 1084.00			Purpose and Need: SAFETY / BRIDGE REPLACEMENT(P)	BRO	U	2011	\$50,000
						BRO	С	2012	\$620,000
							Tota	ıl	\$720,000
OWSLEY	2010	10 1003.00	CR-1136	.100	REPLACE BRIDGE ON CR-1136 (MP 0.437) OVER S. FORK KY. RIVER; .4 MI E OF JCT	FUNDING	PHASE	YEAR	AMOUNT
OWSLEI	2010	10 . 1093.00	CK-1150	.100	KY 11; (STRUCTURALLY DEFICIENT, SR=15.8) 095C00007N				
	2010	Parent No.: 10 _ 1093.00			Milandra, France 207 Tr., 407	BRZ	D	2012	\$150,000
	2010	10 1 10,50,00			Milepoints: From:.387 To:.487 Purpose and Need: RELIABILITY / BRIDGE REPLACEMENT(P)		Tota	ıl	\$150,000
PENDLETON	2000	06 _ 1048.00	KY-22	.100	REPLACE BRIDGE & APPROACHES AT SOUTH FORK LICKING RIVER 1.0 MI E US-	FUNDING	PHASE	YEAR	AMOUNT
		Parent No.:			27 (B07). (SR=13.4): (096B00007N)	BRO	С	2011	\$8,320,000
	2000	06 . 1048.00			Milepoints: From:11.402 To: 11.461 Purpose and Need: RELIABILITY / BRIDGE REPLACEMENT(P)	BRO	Tota		\$8,320,000
PENDLETON	2010	06 _ 1071.00	KY-3185	.100	REPLACE BRIDGE ON KY-3185 (MP 1.535) OVER LICK CREEK; 1.6 MI NE - JCT KY	FUNDING	PHASE	YEAR	AMOUNT
LINDELTON	2010	Parent No.:			17; (STRUCTURALLY DEFICIENT, SR=13.7) 096B00038N	BRX	D	2012	\$130,000
	2010	06 . 1071.00			Milepoints: From:1.485 To: 1.585	BKA			
					Purpose and Need: RELIABILITY / BRIDGE REPLACEMENT(P)		Tota		\$130,000
PENDLETON	2010	06 _ 1073.00	KY-159	.100	REPLACE BRIDGE ON KY-159 (MP 3.639) OVER KINCAID CREEK; .2 MI. SOUTH OF	FUNDING	PHASE	YEAR	AMOUNT
		Parent No.:			JCT.KY 609; (STRUCTURALLY DEFICIENT, SR=24.4) 096B00004N	BRX	D	2012	\$240,000
	2010	06 _ 1073.00			Milepoints: From: 3.589 To: 3.689 Purpose and Need: RELIABILITY / BRIDGE REPLACEMENT(P)		Tota	ıl	\$240,000
PENDLETON	2008	06 _ 8508.00	US-22		SCOPING STUDY US-22 FROM WILLIAMSTOWN TO FALMOUTH INCLUDING SPUR	FUNDING	PHASE	YEAR	AMOUNT
		Parent No.:			TO KY-330. (08CCN)(10CCR)	SP	D	2010	\$250,000
	2008	06 _ 8508.00			Milepoints: From: To: Purpose and Need: RELIABILITY / DESIGN ENGINEERING(O)	<u> </u>	Tota		\$250,000
PENDLETON	2008	06 _ 8509.00	KY-9		SCOPING STUDY FROM BUTLER TO KY-9/AA HIGHWAY. (08CCN)(10CCR)	FUNDING	PHASE	YEAR	AMOUNT
		Parent No.:			Milepoints: From: To:	SP	P	2010	\$200,000
	2008	06 _ 8509.00			Purpose and Need: RELIABILITY / DESIGN ENGINEERING(O)		Tota	ı	\$200,000
			HR-9006	400	CAPETY IMPROVEMENTS AT AN AST EVER SO ON THE WAY ROOTING TO ANY	[			
PERRY	1998	10 . 122.00	HK-9000	.400	SAFETY IMPROVEMENTS AT KY-451 (EXIT 56) ON THE HAL ROGERS (DANIEL BOONE) PARKWAY.(10CCR)	FUNDING	PHASE	YEAR	AMOUNT
	1998	Parent No.: 10 _ 122.00			Milepoints: From:56.2 To: 56.8	SB2	C	2012	\$4,680,000
	1220	10 . 122.00			Purpose and Need: RELIABILITY / RECONSTRUCTION(O)		Tota	ıl	\$4,680,000

06 JUL 2010

COUNTY	ITEM NO. & PARENT	NO. ROUTE	LENGTI	H DESCRIPTION	FU	JND-SCHEDU	JLING INFO	RMATION
PERRY	2008 10 1082 Parent No.: 2008 10 1082.		.100	REPLACE BRIDGE AND APPROACHES ON KY-80 AT THE CSX RAILROAD AND KENTUCKY RIVER (B29). (SR=6.5): (097B00029N)(10CCR) Milepoints: From:7.091 To: 7.177 Purpose and Need: RELIABILITY / BRIDGE REPLACEMENT(P)	FUNDING BRO BRO	PHASE R U	YEAR 2012 2012	AMOUNT \$570,000 \$500,000 \$1,070,000
PERRY	2010 10 . 1087 Parent No.: 2010 10 . 1087.		.100	REPLACE BRIDGE ON KY-476 (MP 18.37) OVER TROUBLESOME CREEK; .05 MILE SOUTH OF JCT KY 267; (STRUCTURALLY DEFICIENT, SR=32.2) 097B000008N Milepoints: From:18.32 To: 18.42 Purpose and Need: RELIABILITY / BRIDGE REPLACEMENT(P)	FUNDING BRO BRO BRO	PHASE  D  R  U  Tota	YEAR 2010 2012 2012	AMOUNT \$250,000 \$150,000 \$25,000 \$425,000
PERRY	2010 10 . 1088 Parent No.: 2010 10 . 1088.		.100	REPLACE BRIDGE ON KY-451 (MP 0.054) OVER CSX RAILROAD AND NORTH FORK KENTUCKY RIVER; 100 MILE NORTH OF JCT KY-15; (STRUCTURALLY DEFICIENT, SR=37.4) 097B00016N Milepoints: From:.004 To:.104 Purpose and Need: RELIABILITY / BRIDGE REPLACEMENT(P)	FUNDING BRO BRO BRO	PHASE  D  R  U  Tota	YEAR 2010 2012 2012	AMOUNT \$300,000 \$100,000 \$125,000 \$525,000
PERRY	1998 10 . 5005 Parent No.: 1998 10 . 5005.		.200	CORRECT ROCKFALL HAZARD @ MP 8.3 TO 8.5.(08CCR) Milepoints: From:8.3 To: 8.5 Purpose and Need: SAFETY / ROCKFALL MITIGTN(P)	FUNDING SPB	PHASE C Tota	YEAR 2010	AMOUNT \$2,590,000 \$2,590,000
PERRY	2008 10 . 8502 Parent No.: 2008 10 . 8502			CONSTRUCT A LOW WATER BRIDGE AT DUNRAVEN. (08CCN): (097C00040N) Milepoints: From: 2.45 To: 2.49 Purpose and Need: RELIABILITY / BRIDGE REPLACEMENT(P)	FUNDING SPB SPB SPB	PHASE  R U C	YEAR 2010 2010 2010	AMOUNT \$50,000 \$50,000 \$1,250,000 \$1,350,000
PIKE	2004 12 . 66.0 Parent No.: 2004 12 . 66.0			I-66 PIKE COUNTY, KENTUCKY. (05KYD-KY088) Milepoints: From: To: Purpose and Need: RELIABILITY / NEW ROUTE(O)	FUNDING KYD	PHASE C Tota	YEAR 2010	AMOUNT \$983,928 \$983,928
PIKE	1998 12 . 263.  Parent No.: 1998 12 . 263.		.400	PIKEVILLE TO VA. STATE LINE; US-460/US-23 INTERCHANGE (D, R & U INCLUDED IN SECTION 1-ITEM NO. 263.10) Milepoints: From: To: Purpose and Need: ECONOMIC DEVELOPMENT / I-CHANGE RECONST(O)	FUNDING APD	PHASE C Tota	YEAR 2012	AMOUNT \$27,040,000 \$27,040,000
PIKE	2000 12 . 263. Parent No.: 2000 12 . 263.		1.300	PIKEVILLE TO VA. STATE LINE; US-460/KY-80 FROM GREASY CREEK TO SNAKE BRANCH. (SECTION 3) GRADE & DRAIN ONLY (WILL BE LET WITH 12- 263.08).(10CCR) Milepoints: From: To: Purpose and Need: RELIABILITY / RELOCATION(O)	FUNDING APD	PHASE C Tota	YEAR 2010	AMOUNT \$27,040,000 \$27,040,000
PIKE	2000 12 . 263. Parent No.: 2000 12 . 263.		4.500	PIKEVILLE TO VA. STATE LINE; US-460/KY-80 FROM GREASY CREEK TO KY-195. (SURFACING FOR SECTIONS 3, 4A, 4B & 5) (2000BOP) Milepoints: From: To: Purpose and Need: RELIABILITY / SURFACE(O)	FUNDING APD	PHASE C Tota	YEAR 2011	AMOUNT \$21,640,000 \$21,640,000

## KENTUCKY TRANSPORTATION CABINET SIX YEAR HIGHWAY PLAN

				F1 - 2010 THRU F1 - 2012				
COUNTY	ITEM NO. & PARENT NO.	ROUTE	LENGT	H DESCRIPTION	FU	JND-SCHEDU	JLING INFORM	IATION
PIKE	2000 12 . 263.61 Parent No.: 2000 12 . 263.60	US-460	1.700	PIKEVILLE TO VA. STATE LINE; US-460/KY-80 FROM KY-195 TO EAST OF POND CREEK - SECTION 6A (D, R & U INCLUDED IN SECTION 6-ITEM NO. 263.60) GRADE, DRAIN & INC. SRF. Milepoints: From: To: Purpose and Need: RELIABILITY / RELOCATION(O)	FUNDING APD	PHASE C Tota	YEAR 2011	AMOUNT \$25,000,000 \$25,000,000
PIKE	2004 12 . 263.62 Parent No.: 2000 12 . 263.61	CR-1641	.100	CONSTRUCT A BRIDGE AND APPROACHES ON POND CREEK ROAD OVER RUSSELL FORK AND CSX RAILROAD @ US-460/KY-80 NEAR DRAFFIN. (2004BOPC) Milepoints: From:.125 To: .225 Purpose and Need: RELIABILITY / BRIDGE REPLACEMENT(P)	FUNDING APD	PHASE C Tota	YEAR 2010	AMOUNT \$8,220,000 \$8,220,000
PIKE	2000 12 . 263.72 Parent No.: 2000 12 . 263.70	US-460	.600	PIKEVILLE TO VA. STATE LINE; US-460/KY-80 FROM KY-80 AT BEAVER CREEK TO EAST OF BEAVER BOTTOM (SECTION 7A) GRADE, DRAIN & INC. SRF. (2000BOP) Milepoints: From: To: Purpose and Need: RELIABILITY / RELOCATION(O)	FUNDING APD	PHASE C Tota	YEAR 2010	AMOUNT \$57,200,000 \$57,200,000
PIKE	2000 12 . 263.80 Parent No.: 1998 12 . 263.24	US-460	2.700	PIKEVILLE TO VA. STATE LINE; US-460/KY-80 FROM BEAVER CREEK NEAR FLAT FORK TO VIRGINIA STATE LINE (SECTION 8).  Milepoints: From: To:  Purpose and Need: RELIABILITY / RELOCATION(O)	FUNDING APD	PHASE C Tota	YEAR 2010	AMOUNT \$73,840,000 \$73,840,000
PIKE	2000 12 . 263.89 Parent No.: 2000 12 . 263.80	US-460	4.500	PIKEVILLE TO VA. STATE LINE; US-460/KY-80 FROM KY-80 AT BEAVER CREEK TO VIRGINIA STATE LINE (SURFACING FOR SECTIONS 7A, 7B, 8 & 9V) (2000BOP) Milepoints: From: To: Purpose and Need: RELIABILITY / SURFACE(O)	FUNDING APD	PHASE C Tota	YEAR 2012	AMOUNT \$18,250,000 \$18,250,000
PIKE	2000 12 . 276.00 Parent No.: 2000 12 . 276.00	-		CONSTRUCT BRIDGE AT POTTER FLATS NEAR ELKHORN CITY.(10CCR) Milepoints: From: To: Purpose and Need: RELIABILITY / NEW ROUTE(O)	FUNDING SP SP SP	PHASE  R  U  C	YEAR 2010 2010 2011	AMOUNT \$120,000 \$60,000 \$2,810,000 \$2,990,000
PIKE	1998 12 . 281.00 Parent No.: 1998 12 . 281.00	KY-194	.700	CURVE REVISION AND PASSING LANES ON KY-194 NEAR DESKINS BRANCH (08CCR) Milepoints: From:21.3 To: 22 Purpose and Need: SAFETY / SAFETY(P)	FUNDING SPB SPB SP	PHASE  R U C	YEAR 2010 2010 2012	AMOUNT \$830,000 \$330,000 \$4,950,000 \$6,110,000
PIKE	2002 12 . 298.30 Parent No.: 1996 12 . 298.00	KY-199	1.400	KY-199 SPOT IMPROVEMENT (PRIORITY 3); IMPROVE INTERSECTION WITH KY- 1056 AND RELOCATE PORTIONS OF KY-199 ALONG OLD NORFOLK SOUTHERN RAILROAD BED @ MCANDREWS. (2002BOPC) (08CCR)(10CCR) Milepoints: From:7.9 To: 9.3 Purpose and Need: RELIABILITY / RECONSTRUCTION(O)	FUNDING SPB SPB SP	PHASE  R U C	YEAR 2010 2010 2012	AMOUNT \$1,450,000 \$710,000 \$6,440,000
PIKE	2002 12 298.40 Parent No.: 1996 12 298.00	KY-199	1.000	KY-199 SPOT IMPROVEMENT (PRIORITY 2); RELOCATE PORTIONS OF KY-199 ALONG OLD NORFOLK SOUTHERN RAILROAD BED @ STONE. (2002BOPC)(08CCR) Milepoints: From:9.5 To: 10.5 Purpose and Need: RELIABILITY / RECONSTRUCTION(O)	FUNDING SP	PHASE C Tota	YEAR 2010	AMOUNT \$4,120,000 \$4,120,000

06 JUL 2010

COUNTY	ITEM NO. & PARENT NO.	ROUTE	LENGT	H DESCRIPTION	FUND-SCHED	JLING INFORMA	ATION
PIKE	2002 12 _ 1070.00	KY-80	.100	REPLACE BRIDGE OVER CSX RR & RUSSELL FORK (B137) 0.4 MI S OF JCT. KY-197. (SR=33.8): (098B00137N)	FUNDING PHASE	YEAR	AMOUNT
	Parent No.: 2002 12 . 1070.00			Milepoints: From: 3.598 To: 3.739 Purpose and Need: RELIABILITY / BRIDGE REPLACEMENT(P)	BRO C	2010 al	\$8,320,000 \$8,320,000
PIKE	2004 12 _ 1076.00	KY-199	.100	REPLACE BRIDGE AND APPROACHES ON KY-199 OVER POND CREEK (B33)(TO BE LET WITH 12-1089.00). (SR=46.8): (098B00033N)	FUNDING PHASE	YEAR	AMOUNT
	Parent No.: 2004 12 . 1076.00			Milepoints: From:8.633 To: 8.643 Purpose and Need: RELIABILITY / BRIDGE REPLACEMENT(P)	BRO C	2010 al	\$960,000 \$960,000
PIKE	2004 12 _ 1089.00	KY-199	.100	REPLACE BRIDGE AND APPROACHES ON KY-199 OVER POND CREEK (B34) (TO BE LET WITH 12-1076.00). (SR=20.5): (098B00034N)	FUNDING PHASE	YEAR	AMOUNT
	Parent No.: 2004 12 _ 1089.00			Milepoints: From:8.199 To: 8.207 Purpose and Need: RELIABILITY / BRIDGE REPLACEMENT(P)	BRO C Tota	2010 I	\$1,300,000 \$1,300,000
PIKE	2004 12 _ 1090.00	CR-1291	.100	REPLACE BRIDGE AND APPROACHES ON LONG BRANCH ROAD OVER ISLAND CREEK (C64) 0.1 MILE SOUTH JCT. KY-3416 NEAR PIGEON. (SR=3.0): (098C00064N)	FUNDING PHASE	YEAR	AMOUNT
	Parent No.: 2004 12 - 1090.00			Milepoints: From:.042 To:.05 Purpose and Need: RELIABILITY / BRIDGE REPLACEMENT(P)	BRZ C	2010 al	\$430,000 \$430,000
PIKE	2008 12 _ 1098.00	CR-1584	.100	RATTLESNAKE BRANCH ROAD; REPLACE BRIDGE AND APPROACHES OVER JOHNS CREEK (C152) 0.05 MILE NE OF KY-632. (SR-7.4): (098C00152N)	FUNDING PHASE	YEAR	AMOUNT
	Parent No.: 2008 12 . 1098.00			Milepoints: From: 056 To: .064 Purpose and Need: SAFETY / BRIDGE REPLACEMENT(P)	BRZ D Tota	2011 al	\$320,000 \$320,000
PIKE	2006 12 _ 1100.00	CR-1270		REPLACE BRIDGE OVER SHELBY CREEK 121 FEET WEST OF KY 122.	FUNDING PHASE	YEAR	AMOUNT
	Parent No.: 2006 99 . 1074.01			(C00093N)(2006BOPC): (098C00093N) Milepoints: From:.005 To:.045 Purpose and Need: RELIABILITY / BRIDGE REPLACEMENT(P)	BRZ R BRZ U	2010 2010	\$75,000 \$125,000
					BRZ C	2011 al	\$585,000 \$785,000
PIKE	2010 12 _ 1101.00	KY-1426	.100	REPLACE BRIDGE ON KY-1426 (MP 17.294) OVER BENT BRANCH; 0.4 MILES EAST OF NORTHEAST JCT KY 194; (STRUCTURALLY DEFICIENT, SR=4) 098B00014N	FUNDING PHASE	YEAR	AMOUNT
	Parent No.: 2010 12 - 1101.00			Milepoints: From:17.244 To: 17.344 Purpose and Need: RELIABILITY / BRIDGE REPLACEMENT(P)	BRX D	2012 al	\$140,000 \$140,000
PIKE	2010 12 _ 1102.00	KY-1426	.100	REPLACE BRIDGE ON KY-1426 (MP 17.957) OVER BENT BRANCH; 1.1 MILE EAST OF NORTHEAST JCT KY 194; (STRUCTURALLY DEFICIENT, SR=4) 098B00015N	FUNDING PHASE	YEAR	AMOUNT
	Parent No.: 2010 12 - 1102.00			Milepoints: From:17.907 To: 18.007 Purpose and Need: RELIABILITY / BRIDGE REPLACEMENT(P)	BRX D  Tota	2012 al	\$140,000 \$140,000
PIKE	2010 12 _ 1103.00	KY-80	.100	REPLACE BRIDGE ON KY-80 (MP 2.172) OVER BEAVER CREEK; NORTH AT JCT KY- 1373 AT CEDARVILLE; (STRUCTURALLY DEFICIENT, SR=12.5) 098B00052N	FUNDING PHASE	YEAR	AMOUNT
	Parent No.: 2010 12 . 1103.00			Milepoints: From:2.122 To: 2.222 Purpose and Need: RELIABILITY / BRIDGE REPLACEMENT(P)	BRO D	2012 al	\$140,000 \$140,000
PIKE	2010 12 _ 1104.00	KY-610	.100	REPLACE BRIDGE ON KY-610 (MP 8.146) OVER LONG FORK; .1 MI S OF JCT KY-1469; (STRUCTURALLY DEFICIENT, SR=32) 098B00069N	FUNDING PHASE	YEAR	AMOUNT
	Parent No.: 2010 12 _ 1104.00			Milepoints: From: 8.096 To: 8.196  Purpose and Need: RELIABILITY / BRIDGE REPLACEMENT(P)	BRO D	2012 al	\$180,000 \$180,000

06 JUL 2010

COUNTY	ITEM NO. & PARENT NO	o. ROUTE	LENGT	H DESCRIPTION	FUND-	SCHEDUL	ING INFORM	MATION
PIKE	2010 12 _ 1105.00 Parent No.:	KY-1469	.100	REPLACE BRIDGE ON KY-1469 (MP 5.243) OVER MARSHALL'S BRANCH; .72 MI E. JCT KY-3414; (STRUCTURALLY DEFICIENT, SR=7.5) 098B00242N		HASE D	YEAR 2012	AMOUNT \$120,000
	2010 12 . 1105.00			Milepoints: From:5.193 To: 5.293 Purpose and Need: RELIABILITY / BRIDGE REPLACEMENT(P)	BRO	Total	2012	\$120,000
PIKE	2010 12 . 1109.00 Parent No.:	CR-1584	.100	REPLACE BRIDGE ON CR-1584 (MP 0.06) OVER JOHNS CREEK; .05 MI NORTH JCT KY-632; (STRUCTURALLY DEFICIENT, SR=7.4) 098C00152N		HASE D	YEAR 2012	AMOUNT \$120,000
	2010 12 1109.00			Milepoints: From:.01 To:.11 Purpose and Need: RELIABILITY / BRIDGE REPLACEMENT(P)		Total		\$120,000
PIKE	1998 12 _ 4089.00 Parent No.:	PR-1103	.100	BLUE HEAD BRANCH ROAD, BRIDGE AND APPROACHES OVER ELKHORN CREEK (C45) (OFF NHS) (FD04) (2000BOP): (098C00045N) Milepoints: From: .01 To: .019		HASE C	YEAR 2010	AMOUNT \$210,000
	2006 99 . 335.01			Purpose and Need: RELIABILITY / BRIDGE REPLACEMENT(P)		Total		\$210,000
PIKE	2006 12 4305.00	KY-1056		GUARDRAIL REPLACEMENT ON KY-1056 FROM HATFIELD BRANCH CULVERT EXTENDING EAST TO 0.11 MILE WEST OF RIVER ROAD. (2006BOPC)		HASE	YEAR	AMOUNT
	Parent No.: 2006 99 _ 375.01			Milepoints: From:7.609 To: 11.3 Purpose and Need: SAFETY / GUARDRAIL REPLCMNT(P)	SP	C Total	2010	\$370,000 \$370,000
PIKE	2002 12 _ 5011.00	US-460	2.000	CORRECT EMBANKMENT FAILURE ON US-460 FROM 1.4 MILES WEST OF KY-195 (MP 8.00) TO BLAIR ADKINS ROAD (MP 10.00). (2002BOP)	FUNDING PI	HASE	YEAR	AMOUNT
	Parent No.: 1998 99 _ 5006.00			Milepoints: From:8 To: 10 Purpose and Need: RELIABILITY / LANDSLIDE REPAIR(P)	SP	C Total	2010	\$2,400,000 \$2,400,000
PIKE	2002 12 _ 8101.00	KY-3419	.100	REPLACEMENT OF BRIDGE ON KY-3419 OVER SMITH FORK AT THE INTERSECTION OF KY-632. (02CCN)(06CCN) (08CCR): (098B00248N)(10CCR)		HASE	YEAR	AMOUNT
	Parent No.: 2002 12 . 8101.00			Milepoints: From:4.67 To: 4.71 Purpose and Need: RELIABILITY / BRIDGE REPLACEMENT(P)	SPB	R U C	2010 2010 2011	\$170,000 \$170,000 \$790,000
						Total	·	\$1,130,000
PIKE	2008 12 _ 8500.00	KY-3218		IMPROVE AIRPORT ACCESS ROAD FROM KY-2061. (08CCN) Milepoints: From:0 To: .713		HASE	YEAR	AMOUNT
	Parent No.: 2008 12 _ 8500.00			Purpose and Need: RELIABILITY / SURFACE(O)	SPB	C Total	2010	\$4,000,000 \$4,000,000
PIKE	2008 12 _ 8501.00	CS-1192		THOMPSON ROAD WIDENING PROJECT FROM US-23 TO NEAR THE US-119 CONNECTOR, (WORK TO BE PERFORMED BY THE CITY OF PIKEVILLE AS PER	FUNDING PI	HASE	YEAR	AMOUNT
	Parent No.: 2008 12 _ 8501.00			AGREEMENT) (SUPPLEMENTAL FUNDING FOR PROJECT 12-143). (08CCN) Milepoints: From:0 To: .793 Purpose and Need: RELIABILITY / RECONSTRUCTION(O)	SPB	C Total	2010	\$556,000 \$556,000
PIKE	2010 12 _ 8631.00	US-460	1.029	RECONSTRUCT CURVE ON US-460 AT MILLARD MIDDLE SCHOOL. (10CCN)	FUNDING PI	HASE	YEAR	AMOUNT
	Parent No.: 2010 12 8631.00			Milepoints: From:6.657 To: 7.686 Purpose and Need: SAFETY / SAFETY-HAZARD ELIM(P)	SPP	C Total	2011	\$7,000,000 \$7,000,000
POWELL	2004 10 _ 138.00	KY-9000		CONSTRUCT WESTBOUND ACCESS TO MOUNTAIN PARKWAY FROM EXIT 18 (KY	FUNDING PI	HASE	YEAR	AMOUNT
	Parent No.: 2004 10 . 138.00			1057), POWELL COUNTY. (SEE 10-8500.00 FOR "NH" FUNDS)(2005HPP-KY121)  Milepoints: From:18.4 To: 18.5		C Total	2010	\$1,002,767
				Purpose and Need:		10tal		\$1,002,767

## KENTUCKY TRANSPORTATION CABINET SIX YEAR HIGHWAY PLAN

COUNTY	ITEM NO. & PARENT	NO. ROUTE	LENGT	H DESCRIPTION	F	UND-SCHEDU	ULING INFOR	MATION
POWELL	2008 10 . 1085.00 Parent No.: 2008 10 . 1085.00		.100	REPLACE BRIDGE AND APPROACHES ON KY-11 OVER MIDDLE FORK OF RED RIVER (B39) SE OF BERT T COMBS MOUNTAIN PARKWAY UNDERPASS. (SR=15.7): (099B00039N) Milepoints: From:4.108 To: 4.12 Purpose and Need: SAFETY / BRIDGE REPLACEMENT(P)	FUNDING BRO BRO BRO	PHASE  R  U  C	YEAR 2011 2011 2012	\$50,000 \$50,000 \$80,000 \$740,000 \$870,000
POWELL	2008 10 8500.00 Parent No.: 2008 10 8500.00			CONSTRUCT WESTBOUND ACCESS TO MOUNTAIN PARKWAY FROM EXIT 18 (KY-1057). (2005HPP-KY121) (08CCN) Milepoints: From:18.4 To: 18.5 Purpose and Need: RELIABILITY / NEW INTERCHANGE(O)	FUNDING NHG NHG NHG	PHASE  R U C	YEAR 2010 2010 2010	AMOUNT \$10,000 \$20,000 \$1,629,000 \$1,659,000
PULASKI LAUREL	2004 08 . 59.11 Parent No.: 2004 08 . 59.11	I-66	25.000	I-66 SOMERSET TO LONDON. (2006KYD)(10CCR) Milepoints: From: To: Milepoints: From: To: Purpose and Need: RELIABILITY / PE & ENVIRONMENTAL(O)	FUNDING KYD	PHASE C Tota	YEAR 2010	AMOUNT \$3,192,694 \$3,192,694
PULASKI	2004 08 . 59.21 Parent No.: 2004 08 . 59.21	I-66	10.000	I-66 NORTHERN BYPASS AROUND SOMERSET. (2006KYD) Milepoints: From: To: Purpose and Need: RELIABILITY / NEW ROUTE(O)	FUNDING KYD	PHASE C Tota	YEAR 2010	AMOUNT \$2,858,313 \$2,858,313
PULASKI	2006 08 . 121.00 Parent No.: 2006 08 . 121.00		.500	HORIZONTAL AND VERTICAL REALIGNMENT OF KY-196 AT WHITE OAK CREEK FROM 1.0 MILE E OF WARNER ROAD TO 0.3 MILE W OF SIEVERS ROAD.(10CCR) Milepoints: From:7.7 To: 8.2 Purpose and Need: SAFETY / SAFETY(P)	FUNDING SP SP SP	PHASE  R U C	YEAR 2010 2010 2011	AMOUNT \$60,000 \$180,000 \$820,000
PULASKI	2006 08 . 147.00 Parent No.: 2006 99 . 376.01	US-27	.900	MEDIAN SAFETY IMPROVEMENTS WITH LEFT-TURN LANES ON US-27 FROM 0.05 MILE NORTH OF LOST LODGE ROAD TO BOAT DOCK ROAD. (2006BOPC)(10CCR) Milepoints: From:10.43 To: 11.374 Purpose and Need: SAFETY / SAFETY-HAZARD ELIM(P)	FUNDING SP	PHASE C Tota	YEAR 2010	AMOUNT \$470,000 \$470,000
PULASKI	2008 08 - 908.00 Parent No.: 2008 99 - 905.03		.158	CONSTRUCT TWO WAY LEFT TURN LANE IN PULASKI COUNTY ON US-27 FROM KY-80 BYPASS TO TURNER STREET (WORK WILL BE CONDUCTED WITH STATE FORCES). (2008BOPC) Milepoints: From:16.862 To: 17.02 Purpose and Need: SAFETY / SAFETY(P)	FUNDING HES	PHASE C Tota	YEAR 2010	AMOUNT \$34,000 \$34,000
PULASKI	2008 08 2 909.00 Parent No.: 2008 99 2 903.03			RECONSTRUCTION OF KY-80 AND US-461 INTERSECTION TO IMPROVE TRAFFIC FLOW FROM MP 27.82 TO MP 28.30. (2008BOPC). Milepoints: From:27.82 To: 28.3 Purpose and Need: SAFETY / SAFETY-HAZARD ELIM(P)	FUNDING HES	PHASE C Tota	YEAR 2010	AMOUNT \$715,000 \$715,000

#### KENTUCKY TRANSPORTATION CABINET SIX YEAR HIGHWAY PLAN

FY - 2010 THRU FY - 2012

DESCRIPTION

COUNTY

ITEM NO. & PARENT NO.

ROUTE LENGTH

FUNDING PHASE KY-1677 .100 REPLACE BRIDGE AND APPROACHES ON KY-1677 OVER SINKING VALLEY CREEK YEAR AMOUNT PULASKI 2004 08 1042.00 (B23), (SR=11.5); (100B00023N) Parent No.: BRX \$300,000 R 2010 Milepoints: From: 5.007 To: 5.017 2004 08 . 1042.00 Purpose and Need: RELIABILITY / BRIDGE REPLACEMENT(P) BRX U 2010 \$180,000 BRX  $\mathbf{C}$ 2011 \$680,000 Total \$1,160,000 SOMERSET-LONDON ROAD (KY-80) WESTBOUND LANES ONLY, FROM KY-80B KY-80 6.540 FUNDING PHASE YEAR AMOUNT PULASKI 2006 08 2007.00 BYPASS (MP 21.579) TO KY- 461(MP 28.119). (2006BOPC) Parent No.: SP C 2010 \$1,050,000 Milepoints: From:21.579 To: 28.119 2006 99 278.14 Purpose and Need: RELIABILITY / PAVEMENT REHAB-PRI(P) Total \$1,050,000 US-27 CORRECT ROCKFALL HAZARD @ MP 4.7 TO 5.05 (BOTH SIDES OF PULASKI .400 FUNDING PHASE YEAR 1998 08 5003.00 AMOUNT ROADWAY)(10CCR) Parent No.: SP  $\mathbf{c}$ 2010 \$2,810,000 Milepoints: From:4.7 To: 5.05 . 5003.00 1998 08 Purpose and Need: SAFETY / ROCKFALL MITIGTN(P) Total \$2,810,000 LN-9008 .200 CORRECT ROCKFALL HAZARD @ MP 84.6 TO 84.8 (BOTH SIDES OF PULASKI FUNDING PHASE YEAR AMOUNT 1998 08 5004.00 ROADWAY)(10CCR) Parent No.: SP  $\mathbf{c}$ 2010 \$3,790,000 Milepoints: From:84.6 To: 84.8 08 . 5004.00 Purpose and Need: SAFETY / ROCKFALL MITIGTN(P) Total \$3,790,000 US-27 .346 CONSTRUCT DUAL LEFT TURN LANES/MEDIAN CROSSOVER WITH TRAFFIC FUNDING PHASE YEAR PULASKI AMOUNT 8633.00 2010 08 SIGNALS ON US-27 AT MP 14.151. (10CCN) Parent No.: SB2 2010 \$570,000 Milepoints: From:14.013 To: 14.359 2010 08 . 8633.00 Purpose and Need: SAFETY / SAFETY-HAZARD ELIM(P) Total \$570,000 SPOT IMPROVEMENTS ON ENTIRE LENGTHS OF KY-616 AND KY-617 IN ROBERTSON KY-616 FUNDING PHASE YEAR AMOUNT 2008 8506.00 06 ROBERTSON COUNTY, (08CCN)(10CCN) Parent No.: SPB C 2010 \$625,000 Milepoints: From: To: 8506.00 2008 06 Purpose and Need: RELIABILITY / DESIGN ENGINEERING(O) Total \$625,000 US-62 SPOT IMPROVEMENTS ON US-62 EAST TO MASON COUNTY LINE AND US-62 WEST ROBERTSON . 8507.00 FUNDING PHASE YEAR AMOUNT TO THE HARRISON COUNTY LINE. (08CCN) (10CCR) Parent No.: STP C 2010 \$300,000 Milepoints: From: To: 2008 06 . 8507.00 Purpose and Need: RELIABILITY / DESIGN ENGINEERING(O) Total \$300,000 ROCKCASTLE I-75 4.500 I-75 IN ROCKCASTLE COUNTY, KENTUCKY (MILEPOINT 64.5 TO MILEPOINT 69.0), FUNDING PHASE YEAR AMOUNT 2004 08 6.02 4.5 MILES, (04KYD-KY070) Parent No.: KYD 2010 \$1,500,000 C Milepoints: From:64.5 To: 69 2004 08 Purpose and Need: RELIABILITY / MAJOR WIDENING(O) Total \$1,500,000 ROCKCASTLE I-75 13.250 I-75 IN ROCKCASTLE COUNTY, KENTUCKY. (05KYD) FUNDING PHASE YEAR AMOUNT 2004 08 6.03 Milepoints: From:55.745 To: 69 Parent No.: KYD C 2010 \$855,000 Purpose and Need: RELIABILITY / MAJOR WIDENING(O) 2004 08 . 6.03 Total \$855,000

Page: 103 06 JUL 2010

COUNTY	ITEM	NO. & PARENT NO.	ROUTE	LENGTH	DESCRIPTION	FU	IND-SCHEDU	LING INFO	RMATION
ROCKCASTLE	2004 2004	08 _ 1043.00 Parent No.: 08 _ 1043.00	KY-1786	.100	REPLACE BRIDGE AND APPROACHES ON KY-1786 OVER ROUNDSTONE CREEK (B49). (SR=12.4): (102B00049N)(10CCR) Milepoints: From:.142 To:.148 Purpose and Need: RELIABILITY / BRIDGE REPLACEMENT(P)	FUNDING BRX BRX BRX	PHASE  R U C	YEAR 2010 2010 2010	\$230,000 \$170,000 \$510,000 \$910,000
ROCKCASTLE	2002 1998	08 _ 5009.00 Parent No.: 99 _ 5006.00	KY-1329	6.000	LANDSLIDE REPAIR ON KY-1329 FROM LUNER ROAD AT THE LAUREL COUNTY LINE, NORTHEAST TO JCT. US-25. (2002BOPC) Milepoints: From:0 To: 5.599 Purpose and Need: RELIABILITY / LANDSLIDE REPAIR(P)	FUNDING SP SP SP	PHASE  R U C	YEAR 2010 2010 2011	AMOUNT \$60,000 \$60,000 \$870,000 \$990,000
ROCKCASTLE LAUREL WHITLEY	2008 2008	08 _ 8501.00 Parent No.: 08 _ 8501.00	1-75		ERECT SAFETY CABLE MEDIAN GUARDRAILS AT VARIOUS POINTS FROM SOUTHERN ROCKCASTLE COUNTY TO THE TENNESSEE STATE LINE. (08CCN)(10CCR) Milepoints: From: To: Milepoints: From: 28.4 To: 48 Milepoints: From: To: Purpose and Need: SAFETY / SAFETY(P)	FUNDING IMG	PHASE C Tota	YEAR 2010	AMOUNT \$1,587,000 \$1,587,000
ROCKCASTLE	2008	08 _ 8507.00 Parent No.: -	US-25		CONSTRUCT A TURN LANE, PURCHASE RIGHT-OF-WAY, AND INSTALL A TURN SIGNAL AT THE INTERSECTION OF US-25 (RICHMOND STREET) WITH SCHOOL STREET AND NEWCOMB STREET. (PAID TO THE CITY OF MT. VERNON). (08CCN) Milepoints: From:14.25 To:14.35 Purpose and Need: SAFETY / SAFETY(P)	FUNDING SPB	PHASE C Tota	YEAR 2010	AMOUNT \$200,000 \$200,000
ROCKCASTLE	2010 2010	08 _ 8632.00 Parent No.: 08 _ 8632.00	KY-1249	16,506	MAKE SPOT IMPROVEMENTS AND ERECT GUARDRAIL ON KY-1249 FROM THE INTERSECTION OF US-25/US-150 SOUTHWARD. (10CCN) Milepoints: From:0 To: 16.506 Purpose and Need: SAFETY / SAFETY-HAZARD ELIM(P)	FUNDING SB2	PHASE C Tota	YEAR 2011	AMOUNT \$2,000,000 \$2,000,000
ROCKCASTLE	2010 2010	08 _ 8634.00 Parent No.: 08 _ 8634.00	US-25	.100	ADDITIONAL FUNDING FOR PROJECT ID# 8-8507 TO CONSTRUCT A TURN LANE, PURCHASE RIGHT-OF-WAY, AND INSTALL A TURN SIGNAL AT THE INTERSECTION OF US-25 (RICHMOND STREET) WITH SCHOOL STREET AND NEWCOMB STREET. (PAID TO THE CITY OF MT. VERNON). (10CCN) Milepoints: From:14.25 To: 14.35 Purpose and Need: SAFETY / SAFETY(P)	FUNDING SB2	PHASE C Tota	YEAR 2011	AMOUNT \$100,000 \$100,000
ROWAN ELLIOTT	2006 2006	09 . 192.01 Parent No.: 09 . 192.00	KY-32		RECONSTRUCT KY-32 FROM KY-504 NEAR ELLIOTTVILLE TO KY-7 NEAR NEWFOUNDLAND. (PRIORITY SECTION I)(06CCR) (08CCR) (10CCR) Milepoints: From: 16.619 To: 21.636 Milepoints: From: 0 To: 8.656 Purpose and Need: RELIABILITY / RECONSTRUCTION(O)	FUNDING STP STP	PHASE  D  R	YEAR 2010 2012	AMOUNT \$3,800,000 \$4,800,000 \$8,600,000
ROWAN ELLIOTT	2010 2010	09 - 192.03 Parent No.: 09 - 192.03	KY-32		RECONSTRUCT KY-32 FROM KY-504 NEAR ELLIOTTVILLE TO KY-7 NEAR NEWFOUNDLAND. (ADDITIONAL DESIGN AND R/W FUNDING) (10CCR) Milepoints: From:16.619 To: 21.636 Milepoints: From:0 To: 8.656 Purpose and Need: RELIABILITY / RECONSTRUCTION(O)	FUNDING STP	PHASE D Tota	YEAR 2012	AMOUNT \$2,600,000 \$2,600,000

#### KENTUCKY TRANSPORTATION CABINET SIX YEAR HIGHWAY PLAN

2010 THRU FY-

DESCRIPTION

COUNTY

ITEM NO. & PARENT NO. ROUTE LENGTH .250 ROWAN CS-1088 IMPROVE ACCESS TO THE ST. CLAIRE MEDICAL CENTER IN MOREHEAD BY FUNDING PHASE YEAR AMOUNT 2006 09 \_ 197.00 RELOCATING THE EXISTING SECOND ST./KY-32 INTERSECTION TO ALIGN WITH Parent No.: SB2 \$1,670,000 C 2010 WEST SUN ST. AND CONTINUING EAST 0.25 MILE TOWARD REAR LYONS AVE. 2006 99 \_ 339.04 (2006BOPC)(10CCR) Total \$1,670,000 Milepoints: From:0 To: .25 Purpose and Need: SAFETY / SAFETY(P) ROWAN 3.200 NEW ROUTE FROM US-60/KY-32 EAST OF MOREHEAD TO I-64 INCLUDING A NEW FUNDING PHASE YEAR AMOUNT 2000 09 301.10 INTERCHANGE, (98CCN)(08CCR) Parent No.: SP R 2010 \$2,940,000 Milepoints: From: To: 09 . 301.00 Purpose and Need: RELIABILITY / NEW ROUTE(O) SP U 2010 \$1,280,000 Total \$4,220,000 ROWAN US-60 .100 REPLACE BRIDGE AND APPROACHES ON US-60 OVER HAYS BRANCH (B06). FUNDING PHASE YEAR AMOUNT 2004 1061.00 09 (SR=13.3): (103B00006N) Parent No.: BRO R 2010 \$690,000 Milepoints: From:14.918 To: 14.925 2004 09 . 1061.00 Purpose and Need: RELIABILITY / BRIDGE REPLACEMENT(P) BRO U 2010 \$150,000 C BRO 2011 \$440,000 Total \$1,280,000 REPLACE BRIDGE ON KY-32 (MP 13.289) OVER SEAYS BRANCH: 3.5 MI W OF JCT KY-32 .100 ROWAN FUNDING PHASE YEAR AMOUNT 09 1076.00 KY 504; (STRUCTURALLY DEFICIENT, SR=40) 103B00013N Parent No.: BRO D 2012 \$130,000 2010 09 . 1076.00 Milepoints: From:13.239 To: 13.339 Total \$130,000 Purpose and Need: RELIABILITY / BRIDGE REPLACEMENT(P) KY-211 1.200 LANDSLIDE REPAIR ON KY-211 FROM THE NORTH BANK OF LICKING RIVER. ROWAN FUNDING PHASE YEAR AMOUNT 09 5012.00 NORTHWEST TO THE FLEMING COUNTY LINE. (2002BOPC) Parent No.: SP \$80,000 D 2010 Milepoints: From:0 To: 1.217 99 5006.00 Purpose and Need: RELIABILITY / LANDSLIDE REPAIR(P) SP R 2011 \$60,000 SP U 2011 \$30,000  $\mathbf{c}$ SP 2012 \$2,250,000 Total \$2,420,000 KY-519 2.000 WIDEN KY-519 FROM THE INTERSECTION OF KY-801 AND EXTENDING 2.0 MILES FUNDING PHASE YEAR ROWAN AMOUNT 1998 09 7030.00 NORTH. (98CCN) (08CCR) Parent No.: SPB 2010 \$1,150,000 Milepoints: From: 2.464 To: 4.464 . 7030.00 U 2010 Purpose and Need: RELIABILITY / MINOR WIDENING(O) SPB \$110,000 SB2 2011 \$11,500,000 Total \$12,760,000 US-60 1.100 RECONSTRUCT US-60 FROM WEST OF GLENWOOD HOLLOW ROAD TO EAST OF ROWAN 8401.00 FUNDING PHASE YEAR AMOUNT 2008 09 KY-3296. THE PROJECT SHALL INCLUDE 12' LANES, WIDE PAVED SHOULDERS, Parent No.: SP D 2010 \$500,000 UNOBSTRUCTED CLEAR ZONES, FLATTER VERTICAL GRADES, AND GENTLY 8401.00 2008 09 HORIZONTAL CURVES. (08CCN) SP R 2011 \$750,000 Milepoints: From:16 To: 17.112 SP U 2011 \$700,000 Purpose and Need: SAFETY / SAFETY(P) SP \$5,500,000 2012 Total \$7,450,000

#### KENTUCKY TRANSPORTATION CABINET SIX YEAR HIGHWAY PLAN

FY - 2010 THRU FY - 201

COUNTY ITEM NO. & PARENT NO. ROUTE LENGTH DESCRIPTION FUND-SCHEDULING INFORMATION FUNDING PHASE KY-377 15.300 RECONSTRUCT KY-377 FROM KY-32 TO THE LEWIS COUNTY LINE TO IMPROVE YEAR AMOUNT ROWAN 2008 09 8406.00 SAFETY, CAPACITY, EFFICIENCY, AND HIGHWAY SYSTEMS CONNECTIVITY IN Parent No.: SB2 \$4,428,600 R 2010 PREPARATION OF A NEW INTERCHANGE ON I-64 AT MP 3.1. (08CCN)(10CCR) 2008 09 . 8406.00 To: 15.339 Milepoints: From:0 SB2 U 2011 \$2,631,800 Purpose and Need: RELIABILITY / RECONSTRUCTION(O) Total \$7,060,400 RUSSELL US-127 3.300 US-127 FROM KY-55 NEAR FREEDOM TO THE JAMESTOWN BYPASS, (PHASE II FUNDING PHASE YEAR AMOUNT \_ 108.00 2000 08 DESIGN ONLY. PHASE I DESIGN SHOWN UNDER 8-115.00) (00CCR) (08CCR)(10CCR) Parent No.: SPB 2010 \$3,050,000 Milepoints: From: 8.129 To: 11.573 2000 . 108.00 Purpose and Need: RELIABILITY / RECONSTRUCTION(O) SPB U 2011 \$1,560,000 SB2 2012 \$13,390,000 Total \$18,000,000 KY-76 REPLACE BRIDGE AND APPROACHES ON KY-76 OVER COOPER CREEK (B11). PHASE RUSSELL . 1044.00 .100 FUNDING YEAR AMOUNT 2004 08 (06CCR)(SR=40.3); (104B00011N) Parent No.: BRO 2010 \$50,000 Milepoints: From: 7.013 To: 7.021 2004 08 . 1044.00 Purpose and Need: RELIABILITY / BRIDGE REPLACEMENT(P) BRO U 2010 \$60,000 BRO C 2010 \$210,000 Total \$320,000 CONSTRUCT A NEW INTERCHANGE AT THE CUMBERLAND PARKWAY LN-9008 FUNDING PHASE 8502.00 YEAR AMOUNT RUSSELL 2008 INTERSECTION WITH KY-910 AT WINDSOR. (08CCN)(10CCR) Parent No.: SR2 D 2011 \$730,000 Milepoints: From: 70.5 To: 70.9 8502.00 Purpose and Need: ECONOMIC DEVELOPMENT / I-CHANGE RECONST(O) SB2  $\mathbf{c}$ 2011 \$1,770,000 Total \$2,500,000 US-127 RECONSTRUCT INTERCHANGE RAMPS FROM US-127 ON THE CUMBERLAND FUNDING PHASE YEAR RUSSELL AMOUNT 2008 08 8504.00 PARKWAY, (08CCN) (10CCR) Parent No.: SPB 2010 \$300,000 Milepoints: From:17.7 To: 18.1 2008 . 8504.00 Purpose and Need: RELIABILITY / NEW ROUTE(O) 2010 SPB U \$300,000 SPB 2010 \$1,750,000 Total \$2,350,000 CONDUCT A SCOPING STUDY ON US 127 TO BUILD A NEW BRIDGE OVER LAKE **US-127** 1.592 RUSSELL FUNDING PHASE YEAR AMOUNT 2010 08 8620.00 CUMBERLAND FROM CLINTON COUNTY TO RUSSELL COUNTY. (10CCN) Parent No.: SB2 D 2011 \$3,000,000 Milepoints: From: 923 To: 2.515 8620.00 2010 08 Purpose and Need: RELIABILITY / SCOPING STUDY(O) Total \$3,000,000 6.300 GEORGETOWN NORTHWEST BYPASS FROM U.S. 460 EAST TO I-75 NORTH, SCOTT FUNDING PHASE YEAR SCOTT 1996 AMOUNT 102.01 COUNTY. (04CCR)(2005HPP-KY122)(SEE 7-102.10 & 7-102.50 FOR "STP" COMPONENT) Parent No.: HPP  $\mathbf{c}$ 2010 \$1,335,481 Milepoints: From: To: 1996 07 . 102.01 Purpose and Need: RELIABILITY / BYPASS(O) Total \$1,335,481 SCOTT 2.800 GEORGETOWN NORTHWEST BYPASS (PRIORITY SECTION); FROM US-460, EAST FUNDING PHASE YEAR AMOUNT 2004 07 . 102.10 TO KY-32. (2004BOPC)(SEE 7-102.01 FOR "HPP" COMPONENT) (08CCR)(10CCR) Parent No.: SPB 2010 \$2,370,000 Milepoints: From: To: 07 . 102.01 Purpose and Need: RELIABILITY / BYPASS(O) SPB U 2010 \$1,980,000 STP 2012 \$13,500,000 Total \$17,850,000

06 JUL 2010

COUNTY	ITEM NO. & PARENT NO.	ROUTE	LENGTI	H DESCRIPTION	FU	ND-SCHEDU	JLING INFOR	RMATION
SCOTT	2004 07 . 102.50 Parent No.: 1996 07 . 102.01	-	4.700	GEORGETOWN NORTHWEST BYPASS; FROM KY-32, EAST TO I-75. (04CCR)(2004BOPC)(SEE 7-102.01 FOR "HPP" COMPONENT)(10CCR) Milepoints: From: To: Purpose and Need: RELIABILITY / BYPASS(O)	FUNDING STP STP	PHASE R U	YEAR 2012 2012	AMOUNT \$4,140,000 \$3,360,000 \$7,500,000
SCOTT FAYETTE	2006 07 . 122.50 Parent No.: 1996 07 . 122.00	US-25	2.700	LEXINGTON-GEORGETOWN; RECONSTRUCT AND WIDEN US-25 FROM 1400' SOUTH OF IRONWORKS ROAD TO ETTER LANE IN GEORGETOWN. Milepoints: From:0 To: 1.904 Milepoints: From:21.415 To: 22.286 Purpose and Need: RELIABILITY / MAJOR WIDENING(O)	FUNDING SP	PHASE C Tota	YEAR 2012	AMOUNT \$16,650,000 \$16,650,000
SCOTT	1996 07 212.00 Parent No.: 1996 07 212.00	US-460	1.600	RECONSTRUCT US-460 FROM KY-227 AT GREAT CROSSING TO GEORGETOWN BYPASS. (04CCR)(10CCR) Milepoints: From:7.055 To: 8.583 Purpose and Need: RELIABILITY / RECONSTRUCTION(O)	FUNDING STP STP STP	PHASE  R U C	YEAR 2010 2010 2012	\$1,000,000 \$500,000 \$7,000,000 \$8,500,000
SCOTT	2004 07 . 344.00 Parent No.: 2004 07 . 344.00	US-460	.500	RECONSTRUCT US-460 WEST OF GEORGETOWN TO ELIMINATE 'S' CURVE 0.2 MILE WEST OF CANE RUN ROAD. (08CCR)(10CCR) Milepoints: From:6 To: 6.5 Purpose and Need: SAFETY / SAFETY(P)	FUNDING SB2	PHASE C Tota	YEAR 2010	AMOUNT \$3,780,000 \$3,780,000
SCOTT	2006 07 . 8306.00 Parent No.: 2006 07 . 8306.00	KY-620	1.370	WIDEN/IMPROVE SHOULDERS ON KY-620. (06CCN) (08CCR) Milepoints: From:11.26 To: 12.63 Purpose and Need: RELIABILITY / MAJOR WIDENING(O)	FUNDING SPB	PHASE C Tota	YEAR 2010	AMOUNT \$1,560,000 \$1,560,000
SHELBY	2004 05 . 65.25 Parent No.: 2004 05 . 65.20	I-64	4.800	RECONSTRUCT I-64/KY 1848 INTERCHANGE IN SHELBY COUNTY TO IMPROVE ACCESS CONTROL. (SEE 5-65.21 FOR R PHASE INFORMATION) (2008BOPC) Milepoints: From:27.361 To: 27.786 Purpose and Need: RELIABILITY / MAJOR WIDENING(O)	FUNDING NH NH NH	PHASE  D  U  C	YEAR 2010 2011 2012	AMOUNT \$100,000 \$1,220,000 \$2,200,000 \$3,520,000
SHELBY	2000 05 _ 348.01 Parent No.: 2000 05 _ 348.00	KY-1848	1.000	5-LANE KY-1848 FROM THE I-64 INTERCHANGE TO US-60 AT SIMPSONVILLE. (02KYD)(NCPD)(2004BOPC) (08CCR)(10CCR) Milepoints: From: 5.054 To: 6.025 Purpose and Need: RELIABILITY / MAJOR WIDENING(O)	FUNDING STP STP SB2	PHASE  R U C	YEAR 2010 2010 2012	AMOUNT \$2,840,000 \$1,560,000 \$7,320,000 \$11,720,000
SHELBY	2002 05 _ 997.00 Parent No.: 1998 99 _ 353.00	KY-395	.600	KY-395 @ 1-64, HORIZONTAL/VERTICAL REALIGNMENT & CONSTRUCT LEFT TURN LANE ON KY395 AT FLYING J, SHOULDER WIDENING (B/C=3.2) (D-CONSLT, C-CONTRACTOR) (2002BOP)(10CCR) Milepoints: From:8.352 To: 9 Purpose and Need: SAFETY / SAFETY-HAZARD ELIM(P)	FUNDING HES	PHASE C Tota	YEAR 2010	AMOUNT \$920,000 \$920,000
SHELBY	2002 05 1041.00  Parent No.: 2002 05 1041.00	CR-1329	.100	REPLACE BRIDGE OVER CLEAR CREEK (C47) 0.1MI N OF WASHINGTON STREET/US-60W. (SR=17.7) (10CCN) Milepoints: From:.395 To:.413 Purpose and Need: RELIABILITY / BRIDGE REPLACEMENT(P)	FUNDING BRX	PHASE C Tota	YEAR 2010	AMOUNT \$940,000 \$940,000

06 JUL 2010

COUNTY	ITEM	NO. & PARENT NO.	ROUTE	LENGTH	DESCRIPTION	FU	JND-SCHEDU	JLING INFOR	MATION
SHELBY	2008	05 . 1053.00	KY-362	.100	REPLACE BRIDGE AND APPROACHES OVER JUNKINS RUN 0.765 MILE EAST OF	FUNDING	PHASE	YEAR	AMOUNT
		Parent No.:			WEBB ROAD (B27) (SR=21.9). (106B00027N)	BRX	D	2010	\$150,000
	2008	05 . 1053.00			Milepoints: From: 6.23 To: 6.234 Purpose and Need: SAFETY / BRIDGE REPLACEMENT(P)	BRX	R	2012	\$200,000
					Tapose and recording 211 / Stab of Ref 21.02.02.02.02	BRX	U	2012	\$100,000
							Tota		\$450,000
SHELBY	2010	05 _ 1060.00	KY-53	.100	REPLACE BRIDGE ON KY-53 (MP 11.366) OVER FOX RUN CREEK; 3.0 MI NORTH OF JCT US-60W; (STRUCTURALLY DEFICIENT, SR=38.9) 106B00031N	FUNDING	PHASE	YEAR	AMOUNT
	****	Parent No.:			JCI CO-00W, (SIRCCI CRALLI DEFICIENT, SR-30.7) 100B0005IN	BRO	D	2012	\$110,000
	2010	05 _ 1060.00			Milepoints: From:11.316 To: 11.416 Purpose and Need: RELIABILITY / BRIDGE REPLACEMENT(P)		Tota	d	\$110,000
			7.64	4.250					
SHELBY	2004	05 _ 2035.40	I-64	4.370	PAVEMENT REHAB AND BRIDGE WIDENING ON I-64 FROM MP 43.33 TO MP 47.70. (2004BOPC)(DESIGN FUNDING COVERS 5-2035.70 SECTION ALSO)	FUNDING		YEAR	AMOUNT
FRANKLIN	2004	Parent No.: 05 _ 2035.02			Milepoints: From:43.33 To: 46.303	IM	R	2011	\$110,000
	2004	05 . 2035.02			Milepoints: From:46.303 To: 47.7	IM	U	2011	\$110,000
					Purpose and Need: RELIABILITY / PAVEMENT REHAB-INT(P)		Tota	l	\$220,000
SHELBY	2004	05 _ 2042.00	I-64	6.750	MILL 1" INTERMEDIATE OVERLAY ON I-64 FROM MP 25,094 TO MP 31,842, (10CCR)	FUNDING	PHASE	YEAR	AMOUNT
		Parent No.:			Milepoints: From:25.094 To: 31.842	IM	С	2011	\$3,900,000
	2004	05 _ 2042.00			Purpose and Need: RELIABILITY / PAVEMENT REHAB-INT(P)	1.12	Total		
									\$3,900,000
CHELDY	2000	05 0511 00	KY-53	1.900	WIDEN KY-53 TO FOUR LANES FROM I-64 TO US-60. (08CCN)(10CCN)	FUNDING	PHASE	YEAR	AMOUNT
SHELBY	2008	05 _ 8511.00 Parent No.:	11-55	1.700	Milepoints: From: 6.064 To: 8.006				
		08 . 8511.00			Purpose and Need: RELIABILITY / DESIGN ENGINEERING(O)	STP STP	D	2011	\$1,000,000
						STP	R U	2011 2011	\$2,000,000 \$2,000,000
						STP	C	2011	\$2,000,000
						311	Tota		
									\$14,000,000
SIMPSON	2004	03 _ 8.10	US-31W	1.981	US-31W SECTION 1: FROM TENNESSEE STATE LINE TO SOUTH OF 1-65	FUNDING	PHASE	YEAR	AMOUNT
		Parent No.:			INTERCHANGE. (04CCR) (08CCR)(10CCR) Milepoints: From:0 To: 1.981	STP	R	2010	\$1,550,000
	1996	03 _ 8.00			Purpose and Need: RELIABILITY / MAJOR WIDENING(O)	STP	U	2010	\$1,860,000
						STP	C	2012	\$8,100,000
							Total	ıl	\$11,510,000
SIMPSON	2004	0.70	US-31W	2.600	US-31W SECTION 3: FROM NORTH OF 1-65 INTERCHANGE TO KY-1008 AT	FUNDING	PHASE	YEAR	AMOUNT
SIMIFSON	2004	03 _ 8.30 Parent No.:	05 5111	2.000	FRANKLIN. (04CCR) (08CCR)(10CCR)		C		
	1996	03 _ 8.00			Milepoints: From: 2.732 To: 5.273 Purpose and Need: RELIABILITY / MAJOR WIDENING(O)	SP		2011	\$10,470,000
					1 ut pose and Need; RELIADILIT 1 / MAJOR WIDENING(U)		Tota	ı	\$10,470,000
SIMPSON	2000	03 _ 106.00	KY-1008	2.800	FRANKLIN NORTHWEST BYPASS; EXTEND KY-1008 FROM US-31W TO KY-100	FUNDING	PHASE	YEAR	AMOUNT
	2000	Parent No.:			WEST. (2002BOPP)(10CCR)	STP	D	2010	\$400,000
	2000	03 . 106.00			Milepoints: From: To: Purpose and Need: RELIABILITY / PHASE I DESIGN(O)	SIP SP	R	2010	\$3,000,000 \$3,000,000
					rurpose and recu; RELIABILITT / FRASE T DESIGN(U)	SP SP	K U	2011	\$3,000,000 \$2,500,000
						SP SP	C	2011	\$2,500,000 \$11,500,000
						51	Tota		
							1 ota		\$17,400,000

06 JUL 2010

FY - 2010 THRU FY - 2012

ROUTE LENGTH DESCRIPTION FUND-SCHEDULING INFORMATION

COUNTY	ITEM NO. & PARENT NO.	ROUTE	LENGT	H DESCRIPTION	FU	IND-SCHEDU	ULING INFORMA	TION
SIMPSON	2006 03 _ 124.00	KY-100	1.340	WIDEN KY-100 FROM I-65 TO RV PARK.	FUNDING	PHASE	YEAR	AMOUNT
	Parent No.:			Milepoints: From:12.191 To: 13.534  Purpose and Need: RELIABILITY / MAJOR WIDENING(O)	SP	R	2010	\$3,150,000
	2006 03 . 124.00			Turpose and Need, RELIABILITY / MAJOR WIDEMNO(O)	SP	U	2010	\$2,600,000
					SP	C	2012	\$11,250,000
						Tota	d	\$17,000,000
SIMPSON	2006 03 . 8306.00	KY-100	3.400	RECONSTRUCTION AND WIDENING KY-100 FROM I-65 TO KY-622. (06CCN)(10CCR)	FUNDING	PHASE	YEAR	AMOUNT
	Parent No.:			Milepoints: From:13.534 To: 16.34	STP	R	2010	\$2,210,000
	2006 03 _ 8306.00			Purpose and Need: RELIABILITY / RECONSTRUCTION(O)	STP	U	2010	\$1,560,000
					SP	C	2012	\$6,420,000
						Tota	ıl	\$10,190,000
SIMPSON	2006 03 _ 8307.00	KY-100	2.300	MAJOR WIDENING TO FOUR LANES FROM KY-1008 IN FRANKLIN TO I-65. (06CCN)	FUNDING	PHASE	YEAR	AMOUNT
	Parent No.:			Milepoints: From:10.715 To: 12.191	STP	D	2010	\$900,000
	2006 03 . 8307.00			Purpose and Need: RELIABILITY / MAJOR WIDENING(O)	511	Tota		
								\$900,000
SPENCER	2006 05 _ 395.00	KY-44		KY-44 WIDENING FROM OAK TREE WAY TO KY-1633. (08CCR)	FUNDING	PHASE	YEAR	AMOUNT
	Parent No.:			Milepoints: From: 7.45 To: 8.45	SPB	R	2010	\$270,000
	2006 05 . 395.00			Purpose and Need: RELIABILITY / RECONSTRUCTION(O)	SPB	U	2010	\$255,000
					SPB	C	2011	\$4,400,000
						Tota	ıl	\$4,925,000
SPENCER	2000 05 _ 1033.00	KY-55	.200	REPLACE SALT RIVER BRIDGE IN TAYLORSVILLE (B04). (SR=41.2) (08CCR):	FUNDING	PHASE	YEAR	AMOUNT
	Parent No.:			(108B00004N)(10CCR)	BRO	R	2011	\$1,060,000
	2000 05 . 1033.00			Milepoints: From: 6.228 To: 6.311 Purpose and Need: RELIABILITY / BRIDGE REPLACEMENT(P)	BRO	U	2011	\$520,000
				Turpose and Need, REDINDERT ( ) BRIDGE REAL ENCES. (1)	BRO	c	2011	\$4,440,000
						Tota		\$6,020,000
SPENCER	2010 05 1055.00	KY-3192	.100	REPLACE BRIDGE ON KY-3192 (MP 0.058) OVER ELK CREEK; .1 MI WEST OF JCT	FUNDING	PHASE	YEAR	AMOUNT
SIENCER	Parent No.:			KY-1633; (STRUCTURALLY DEFICIENT, SR=49.3) 108B00013N				
	2010 05 . 1055.00			Milepoints: From:.008 To:.108	BRX	D	2012	\$160,000
				Purpose and Need: RELIABILITY / BRIDGE REPLACEMENT(P)		Tota	ll 	\$160,000
TAYLOR	2006 04 . 142.10	KY-555		PRIORITY SECTION OF THE HEARTLAND PARKWAY (CAMPBELLSVILLE BYPASS).	FUNDING	PHASE	YEAR	AMOUNT
	Parent No.:			(2005HPP-KY127)(2006BOPC)(FUNDS NOT CURRENTLY AVAILABLE FOR R, U & C)	HPP	С	2010	\$3,819,200
	2004 04 - 142.00			Milepoints: From: To: Purpose and Need: RELIABILITY / MAJOR WIDENING(O)		Tota	ıl	\$3,819,200
TAYLOR	2002 04 1058.00	CR-1236	.100	REPLACE BRIDGE OVER GREEN RIVER (C15) 0.75MI SW OF N-JCT. KY-55. (SR=25.2):	FUNDING	PHASE	YEAR	AMOUNT
	Parent No.:			(109C00015N)	BRZ	R	2010	
	2002 04 1058.00			Milepoints: From: 2.317 To: 2.349	BRZ	K C	2010	\$60,000 \$1,090,000
				Purpose and Need: RELIABILITY / BRIDGE REPLACEMENT(P)	DKL			
						Tota	ıı	\$1,150,000

06 JUL 2010

COUNTY	ITEM N	NO. & PARENT NO.	ROUTE	LENGT	H DESCRIPTION	FU	IND-SCHEDU	LING INFORMA	ATION
TODD	2008	03 _ 8401.00	KY-181	.150	RECONSTRUCT AND WIDEN FROM ELKTON COURTHOUSE NORTH TO US-68/80. (08CCN) (10CCR)	FUNDING	PHASE	YEAR	AMOUNT
	•000	Parent No.:			Milepoints: From:11.95 To: 12.1	SPP	D	2011	\$420,000
	2008	03 . 8401.00			Purpose and Need: RELIABILITY / CONGESTION MITIGTN(O)	SPP	R	2011	\$560,000
						SP	U	2012	\$870,000
						SP	C	2012	\$2,250,000
							Tota	l	\$4,100,000
TODD	2010	03 _ 8630.00	US-41	.207	STUDY AND DESIGN AN INTERSECTION OF US-41, US-79, AND KY-181. (10CCN)	FUNDING	PHASE	YEAR	AMOUNT
		Parent No.:			Milepoints: From:2.3 To: 2.507	SB2	P	2011	\$100,000
	2010	03 _ 8630.00			Purpose and Need: RELIABILITY / DESIGN ENGINEERING(O)		Tota	I	\$100,000
TODD	2010	03 _ 8631.00	_		IMPROVE CURBING, GUTTERING, AND PAVEMENT IN PATRIOT PARK. (10CCN)	FUNDING	PHASE	YEAR	AMOUNT
TODD	2010	Parent No.:			Milepoints: From: To:	SB2	C	2011	\$590,000
	2010	03 . 8631.00			Purpose and Need: RELIABILITY / TRANSP ENHANCEMENT(P)	302			
							Tota	<u> </u>	\$590,000
TRIGG	1996	01 _ 180.10	US-68	1.358	CADIZ-AURORA; FROM 200 METERS WEST OF KY-1489 TO 200 METERS WEST OF	FUNDING	PHASE	YEAR	AMOUNT
		Parent No.:			PETE LIGHT SPRING ROAD.(10CCR) Milepoints: From:11,382 To: 12,74	NH	R	2012	\$1,660,000
	1996	01 . 180.10			Purpose and Need: RELIABILITY / MAJOR WIDENING(O)	NH	U	2012	\$3,810,000
							Tota	I	\$5,470,000
TRIGG	1996	01 _ 180.11	US-68	3.110	CADIZ-AURORA; FROM 200 METERS WEST OF PETE LIGHT SPRING ROAD.TO	FUNDING	PHASE	YEAR	AMOUNT
		Parent No.:			CADIZ BYPASS (GRADE, DRAIN & SURFACE)(10CCR) Milepoints: From:12.74 To: 16.35	NH	R	2011	\$1,930,000
	1996	01 _ 180.11			Purpose and Need: RELIABILITY / MAJOR WIDENING(O)	NH	U	2012	\$3,810,000
					•		Tota	Ī	\$5,740,000
TRIGG	1996	01 _ 180.51	US-68	3.100	CADIZ-AURORA; FROM EAST END OF LAKE BARKLEY BRIDGE TO 200 METERS	FUNDING	PHASE	YEAR	AMOUNT
111100	1770	Parent No.:			WEST OF KY-1489 (08CCR)(10CCR)	NHG	R	2010	\$5,250,000
	1996	01 . 180.51			Milepoints: From:8.284 To: 11.382 Purpose and Need: RELIABILITY / MAJOR WIDENING(O)	NHG	U	2010	\$3,380,000
					Turpose and Need, REDIADIEIT / MAJOR WIDEMNO(O)	NH	C	2011	\$11,700,000
							Tota		\$20,330,000
TRICC	1007	01 100 (0	US-68	.600	CADIZ-AURORA; BRIDGE OVER LAKE BARKLEY (TOTAL CONSTRUCTION COST IS	FUNDING	PHASE	YEAR	AMOUNT
TRIGG	1996	01 _ 180.60 Parent No.:	05-00	.000	\$165 MILLION)(2006BOPP): (111B00020N)(10CCR)				
	1996	01 . 180.60			Milepoints: From: 8.284 To: 8.872	GVR GVR	U	2010	\$330,000
					Purpose and Need: RELIABILITY / BRIDGE REPLACEMENT(P)	GVK	C Tota	2011 I	\$99,990,000 \$100,320,000
TRIGG	1996	01 . 180.61	US-68	.600	CADIZ-AURORA; BRIDGE OVER LAKE BARKLEY (ADDITIONAL FUNDING FOR C	FUNDING	PHASE	YEAR	AMOUNT
		Parent No.:			PHASE)(10CCR) Milepoints: From:8.284 To: 8.872	GVR	С	2011	\$25,000,000
	1996	01 . 180.60			Milepoints: From:8.284 10: 8.872  Purpose and Need: RELIABILITY / PREFINANCD CONVRSN(P)	~	Tota		\$25,000,000
					F		1014	•	\$45,000,000

## KENTUCKY TRANSPORTATION CABINET SIX YEAR HIGHWAY PLAN

FY - 2010 THRU FY - 2012

DESCRIPTION

COUNTY

ITEM NO. & PARENT NO.

ROUTE LENGTH

FUNDING PHASE TRIGG US-68 .600 CADIZ-AURORA; BRIDGE OVER LAKE BARKLEY (ADDITIONAL FUNDING FOR C YEAR AMOUNT 1998 01 . 180.62 PHASE)(10CCR) Parent No.: GVR 2012 \$40,000,000 C Milepoints: From:8.284 To: 8.872 1996 01 . 180.60 Purpose and Need: RELIABILITY / PREFINANCD CONVRSN(P) Total \$40,000,000 KY-1585 .100 REPLACE BRIDGE ON KY-1585 (MP 4.87) OVER SINKING FORK: .3 MI. NORTH OF AMOUNT TRIGG 01 \_ 1133.00 FUNDING PHASE YEAR 2010 HWY. 272 JCT.; (STRUCTURALLY DEFICIENT, SR=19.7) 111B00054N Parent No.: BRX D 2012 \$140,000 2010 01 . 1133.00 Milepoints: From:4.82 To: 4.92 Total \$140,000 Purpose and Need: RELIABILITY / BRIDGE REPLACEMENT(P) US-421 .600 NEW MILTON-MADISON BRIDGE AND APPROACHES. (KENTUCKY'S SHARE): FUNDING PHASE YEAR AMOUNT TRIMBLE 2000 05 \_ 135.80 (112B00001N)(10CCR) Parent No.: BRO \$6,950,000 R 2010 Milepoints: From:18.776 To: 19.198 05 . 135.70 \$3,380,000 Purpose and Need: RELIABILITY / BRIDGE REPLACEMENT(P) BRO U 2010 BRO 2011 \$60,000,000 Total \$70,330,000 US-421 .600 NEW MILTON-MADISON BRIDGE APPROACHES. (10CCR) FUNDING PHASE YEAR AMOUNT TRIMBLE 2004 05 \_ 135.81 Milepoints: From:18.776 To: 19.198 Parent No.: SPP 2012 \$2,500,000 Purpose and Need: RELIABILITY / BRIDGE REPLACEMENT(P) 2000 05 . 135.80 Total \$2,500,000 KY-625 PROVIDE SPOT IMPROVEMENTS ON THE A LOW WATER CROSSING ON KY-625. FUNDING PHASE YEAR TRIMBLE 05 \_ 8512.00 AMOUNT (08CCN)(10CCN) Parent No.: SP C 2010 \$500,000 Milepoints: From: 8512.00 Purpose and Need: SAFETY / SAFETY-HAZARD ELIM(P) Total \$500,000 UNION US-60 4.300 PADUCAH-HENDERSON: RECONSTRUCT US-60 FROM WAVERLY BYPASS TO FUNDING PHASE YEAR . 79.20 AMOUNT 1998 02 CORYDON BYPASS. (PRIORITY SECTION)(08CCR) HENDERSON Parent No.: \$1,800,000 SPB D 2010 Milepoints: From:23.231 To: 26.069 02 . 79.00 SP \$5,680,000 R 2012 Milepoints: From:0 To: 1.428 SP U 2012 \$2,250,000 Purpose and Need: RELIABILITY / RECONSTRUCTION(O) Total \$9,730,000 PADUCAH-HENDERSON; MORGANFIELD BYPASS TO WAVERLY (08CCR) US-60 3,700 FUNDING PHASE YEAR UNION 1996 AMOUNT 02 \_ 122.01 Parent No.: Milepoints: From:17.8 To: 21.5 STP 2010 \$3,860,000 Purpose and Need: RELIABILITY / MAJOR WIDENING(O) 1996 02 \_ 122.01 STP U 2010 \$2,710,000 SP  $\mathbf{c}$ 2012 \$24,980,000 Total \$31,550,000 US-60 2.300 PADUCAH-HENDERSON; WAVERLY BYPASS FUNDING UNION 02 \_ 123.01 PHASE YEAR AMOUNT Milepoints: From: To: Parent No.: SP 2010 \$1,730,000 R Purpose and Need: RELIABILITY / BYPASS(O) 02 . 123.01 SP U 2010 \$1,360,000 SP  $\mathbf{C}$ 2012 \$18,260,000 Total \$21,350,000 FY - 2010 THRU FY - 2012

06 JUL 2010

COUNTY	ITEM NO. & PARENT NO.	ROUTE	LENGTI	H DESCRIPTION	FU	ND-SCHEDU	LING INFORMA	ΓΙΟΝ
UNION	2000 02 . 139.00 Parent No.: 2000 02 . 139.00	US-60	.300	CONSTRUCT NEW US-60 BYPASS OF SULLIVAN. (04CCN) Milepoints: From:1.398 To: 1.6 Purpose and Need: RELIABILITY / NEW ROUTE(O)	FUNDING SP	PHASE D Total	YEAR 2011	AMOUNT \$1,000,000 \$1,000,000
UNION	2006 02 . 310.10 Parent No.: 2000 02 . 310.01	KY-56	4.300	KY-56 FROM JUST WEST OF KY-360 TO THE MORGANFIELD BYPASS; WIDENING, ADDING SHOULDERS AND ELIMINATING HORIZONTAL & VERTICAL DEFICIENCIES.(10CCR) Milepoints: From:7.182 To: 11.5 Purpose and Need: RELIABILITY / MINOR WIDENING(O)	FUNDING STP	PHASE C Total	YEAR 2010	AMOUNT \$9,740,000 \$9,740,000
UNION	2010 02 . 1073.00 Parent No.: 2010 02 . 1073.00	KY-359	.100	REPLACE BRIDGE ON KY-359 (MP 0.971) OVER LOST CREEK; .95 MI N.E. OF JCT US-60; (FUNCTIONALLY OBSOLETE, SR=48.6) 113B00006N Milepoints: From:.921 To: 1.021 Purpose and Need: RELIABILITY / BRIDGE REPLACEMENT(P)	FUNDING BRO	PHASE D Total	YEAR 2012	AMOUNT \$150,000 \$150,000
UNION	2010 02 . 1074.00 Parent No.: 2010 02 . 1074.00	KY-359	.100	REPLACE BRIDGE ON KY-359 (MP 1.193) OVER SINKING CREEK; 1.1 MI N.E. OF JCT US-60; (FUNCTIONALLY OBSOLETE, SR=48.6) 113B00007N  Milepoints: From:1.143 To: 1.243  Purpose and Need: RELIABILITY / BRIDGE REPLACEMENT(P)	FUNDING BRO	PHASE D Total	YEAR 2012	AMOUNT \$150,000 \$150,000
UNION	2010 02 _ 8636.00 Parent No.: 2010 02 _ 8636.00		.084	CONSTRUCT CENTER TURN LANE AT UNION COUNTY HOSPITAL AND NEW UNION COUNTY TECHNOLOGY CENTER. (10CCN) Milepoints: From:12.318 To: 12.402 Purpose and Need: RELIABILITY / NEW ROUTE(O)	FUNDING SB2 SB2 SB2 SB2 SB2	PHASE  D  R  U  C	YEAR 2011 2011 2011 2011	\$250,000 \$350,000 \$400,000 \$1,600,000 \$2,600,000
WARREN	2004 03 - 16.02 Parent No.: 2004 03 - 16.02	I-65		CONSTRUCTION OF INTERCHANGE CONNECTING US-31W TO I-65 AT MILE MARKER 32 IN WARREN COUNTY. (2005HPP-KY137)(SEE 3-16.00 FOR "SP" COMPONENT)  Milepoints: From: To: Purpose and Need: RELIABILITY / NEW INTERCHANGE(O)	FUNDING HPP	PHASE C Total	YEAR 2010	AMOUNT \$1,439,839 \$1,439,839
WARREN	2004 03 . 16.03 Parent No.: 2004 03 . 16.03	I-65		CONSTRUCTION OF NEW I-65 INTERCHANGE IN WARREN COUNTY, (2005HPP-KY150)(SEE 3-16.00 FOR "SP" COMPONENT)  Milepoints: From: To: Purpose and Need: RELIABILITY / NEW INTERCHANGE(O)	FUNDING HPP	PHASE C Total	YEAR 2010	AMOUNT \$20,697,699 \$20,697,699
WARREN	2004 03 - 16.04 Parent No.: 2004 03 - 16.04	1-65		CONSTRUCTION OF NEW I-65 INTERCHANGE IN WARREN COUNTY, KENTUCKY. (2005HPP-KY164)  Milepoints: From: To: Purpose and Need: RELIABILITY / NEW INTERCHANGE(O)	FUNDING HPP	PHASE C Total	YEAR 2010	AMOUNT \$10,873,668 \$10,873,668
WARREN	2004 03 . 16.11 Parent No.: 2004 03 . 16.11	-		KENTUCKY TRIMODAL TRANSPARK. (04KYD)  Milepoints: From: To: Purpose and Need: RELIABILITY / NEW ROUTE(O)	FUNDING KYD	PHASE C Total	YEAR 2010	AMOUNT \$5,250,000 \$5,250,000

## KENTUCKY TRANSPORTATION CABINET SIX YEAR HIGHWAY PLAN

FY - 2010 THRU FY - 2012

DESCRIPTION

COUNTY

ITEM NO. & PARENT NO.

ROUTE LENGTH

US-68 1.100 4 LANE US-68, US-31W TO TRANSPARK ENTRANCE ON US-68, KENTUCKY. (05KYD) FUNDING PHASE YEAR AMOUNT WARREN 2004 03 . 16.12 Parent No.: KYD \$1,967,856 C 2010 Milepoints: From:15.248 To: 16.7 2004 03 . 16.12 Purpose and Need: RELIABILITY / NEW ROUTE(O) Total \$1,967,856 I-65 .600 RECONSTRUCT I-65/US-231 (SCOTTSVILLE ROAD) INTERCHANGE AT BOWLING WARREN FUNDING PHASE YEAR AMOUNT 2002 03 \_ 17.00 GREEN. (02CCR)(06CCR)(PHASE I DESIGN INCLUDED WITH 3-9.00) (08CCR) Parent No.: NHG R 2010 \$530,000 Milepoints: From:22.088 To: 22.624 2002 03 . 17.00 Purpose and Need: ECONOMIC DEVELOPMENT / I-CHANGE RECONST(O) NHG U 2010 \$520,000 NH 2012 \$14,000,000 Total \$15,050,000 SURFACING FOR THE EXTENSION OF WILLIAM H. NATCHER PARKWAY TO US-231 WARREN 1.900 FUNDING PHASE YEAR 1996 0.3 AMOUNT 53.10 AT DYE FORD RD. (SEE 5-53.00 FOR GRADE AND DRAIN PORTION)(2008BOPC) Parent No.: STP  $\mathbf{c}$ 2012 \$13,000,000 Milepoints: From: To: 1996 03 . 53.00 Purpose and Need: RELIABILITY / NEW ROUTE(O) Total \$13,000,000 KY-884 .300 IMPROVE THREE SPRINGS ROAD TO REDUCE CONGESTION AT INTERSECTION WARREN FUNDING PHASE YEAR AMOUNT 2006 03 102.10 WITH SCOTTSVILLE ROAD. (08CCR)(10CCR) Parent No.: SPB 2010 \$2,730,000 Milepoints: From:9.331 To: 9.631 03 . 102.10 SPB U \$2,500,000 2010 Purpose and Need: RELIABILITY / MAJOR WIDENING(O) SPP C 2012 \$5,800,000 Total \$11,030,000 KY-101 2.700 RECONSTRUCT KY-101 FROM SMITHS GROVE NORTH TO US-31W. WARREN FUNDING PHASE YEAR \_ 109.00 AMOUNT 2000 03 (00CCR)(04CCR)(06CCR)(FUNDING SWAP WITH 11-20.00) Parent No.: SP R 2010 \$3,310,000 Milepoints: From: 8.979 To: 11.641 2000 03 \_ 109.00 SP Purpose and Need: RELIABILITY / RECONSTRUCTION(O) U 2010 \$1,300,000 SP 2012 \$11,720,000 Total \$16,330,000 WARREN KY-185 5.600 RECONSTRUCT KY-185 FROM NORTH OF THE JUNCTION WITH KY-263 NEAR FUNDING PHASE YEAR AMOUNT 2000 \_ 110.00 0.3 RICHARDSVILLE (MP 6.29) TO THE BUTLER COUNTY LINE (MP 11.913). Parent No.: SPP R 2011 \$3,880,000 (02CCR)(04CCR)(06CCR)(10CCR)03 . 110.00 2000 Milepoints: From:6.29 To: 11.913 SPP U 2011 \$2,250,000 Purpose and Need: RELIABILITY / RECONSTRUCTION(O) Total \$6,130,000 US-31W .070 CONSTRUCT ROUNDABOUT AT US-31W BYPASS AND CHESTNUT WARREN 2006 FUNDING PHASE YEAR AMOUNT 03 \_ 131.00 STREET/UNIVERSITY BLVD/LOVING WAY.(06CCR) (08CCR) (10CCR) Parent No.: 2010 \$470,000 SPB Milepoints: From:11.805 To: 11.878 03 \_ 131.00 Purpose and Need: SAFETY / SAFETY(P) SPB U 2010 \$760,000 SB2  $\mathbf{c}$ 2011 \$2,200,000 Total \$3,430,000 KY-2158 1.400 WIDEN CUMBERLAND TRACE FROM US-231 TO 1.4 MILE NORTH OF US-231 FUNDING PHASE YEAR AMOUNT WARREN 1998 03 316.00 "DESIGN BEING DONE UNDER 3-252,00" (08CCR) Parent No.: SPB C 2010 \$4,330,000 Milepoints: From:0 To: 1.4 1998 03 . 316.00 Purpose and Need: RELIABILITY / MAJOR WIDENING(O) Total \$4,330,000

## KENTUCKY TRANSPORTATION CABINET SIX YEAR HIGHWAY PLAN

FY - 2010 THRU FY - 2012

DESCRIPTION

COUNTY

ITEM NO. & PARENT NO.

ROUTE LENGTH

US-31W 2.100 BOWLING GREEN-FRANKLIN ROAD; WIDEN US31W WEST OF THE NATCHER FUNDING PHASE YEAR AMOUNT WARREN 1998 03 . 317.00 PARKWAY TO DILLARD ROAD.(10CCR) Parent No.: STP \$14,180,000 C 2012 Milepoints: From: 6.684 To: 8.788 1998 03 . 317.00 Purpose and Need: RELIABILITY / MAJOR WIDENING(O) Total \$14,180,000 WESTERN KENTUCKY UNIVERSITY (WKU)- COMMUNITY BIKEWAY PROJECT. WARREN FUNDING PHASE YEAR AMOUNT 2008 03 594.00 CONSTRUCTION OF 4.5 MILES OF BICYCLE AND PEDESTRIAN PATHS TO Parent No.: KYD  $\mathbf{c}$ 2010 \$950,000 CONNECT WKU CAMPUS WITH RECREATIONAL FACILITIES, BUSINESSES, AND 03 . 594.00 LOCAL PUBLIC SCHOOLS WITHIN THE CITY OF BOWLING GREEN. Total \$950,000 Milepoints: From: To: Purpose and Need: SAFETY / BIKE/PED FACIL(O) WEST BOGLE ROAD; REPLACE BRIDGE AND APPROACHES OVER RJC RAILROAD WARREN 03 . 1070.00 CR-1301 .100 FUNDING PHASE YEAR AMOUNT 2008 0.20 MILE SOUTHEAST OF US-68 (C7). (SR=16.5): (114C00007N) Parent No.: BRZ D 2011 \$160,000 Milepoints: From:.222 To: .232 2008 03 . 1070.00 Purpose and Need: SAFETY / BRIDGE REPLACEMENT(P) Total \$160,000 I-65 CONSTRUCT NORTH EXTENSION OF HENNESEY PARKWAY (I-66) FROM I-65 TO FUNDING PHASE YEAR WARREN 2010 8632.00 AMOUNT NATCHER PARKWAY TO COMPLETE THE BYPASS, (10CCN) Parent No.: SR2 D 2011 \$500,000 Milepoints: From: To: 2010 03 . 8632.00 Purpose and Need: RELIABILITY / AIR QUALITY(P) Total \$500,000 US-150 .100 REPLACE BRIDGE ON US-150 (MP 0.085) OVER CARTWRIGHT CREEK: .1 MI EAST WASHINGTON FUNDING PHASE YEAR AMOUNT 2010 04 1069.00 OF NELSON CL; (STRUCTURALLY DEFICIENT, SR=41.1) 115B00022N Parent No.: BRO D 2010 \$250,000 2010 04 1069.00 Milepoints: From:.035 To:.135 BRO R 2012 \$120,000 Purpose and Need: RELIABILITY / BRIDGE REPLACEMENT(P) BRO 2012 \$75,000 Total \$445,000 KY-90 14.000 WIDEN KY 90 TO ADD PASSING LANES BETWEEN MONTICELLO AND THE FUNDING PHASE WAYNE . 109.10 YEAR AMOUNT 2004 08 PULASKI CO. LINE. (04CCN) (08CCR)(10CCN) Parent No.: SPR D 2011 \$760,000 Milepoints: From:11.034 To: 25.235 . 109.00 2000 08 2011 \$1,500,000 Purpose and Need: RELIABILITY / MAJOR WIDENING(O) SB2 SB2 U 2011 \$1,500,000 SP 2012 \$6,260,000 Total \$10,020,000 KY-90 14.000 WIDEN KY 90 TO ADD PASSING LANES BETWEEN MONTICELLO AND THE WAYNE 2004 \_ 109.10 FUNDING PHASE YEAR AMOUNT PULASKI CO. LINE. (04CCN) (08CCR)(10CCN) Parent No.: SPB 2011 \$760,000 D Milepoints: From:11.034 To: 25.235 \_ 109.00 SB2 R 2011 Purpose and Need: SAFETY / MAJOR WIDENING(O) \$1,500,000 U \$1,500,000 SB2 2011 SP  $\mathbf{C}$ 2012 \$6,260,000 Total \$10,020,000 WIDEN WASHMAN LANE FROM COLUMBIA AVENUE TO THE BYPASS IN WAYNE CS-1125 .860 FUNDING PHASE YEAR AMOUNT . 110.00 2000 08 MONTICELLO. (08CCR)(10CCR) Parent No.: SPB 2010 \$210,000 Milepoints: From:0 To: .863 08 . 110.00 Purpose and Need: RELIABILITY / MINOR WIDENING(O) SPB U 2010 \$80,000 SPB 2011 \$290,000 Total \$580,000

## KENTUCKY TRANSPORTATION CABINET SIX YEAR HIGHWAY PLAN

FY - 2010 THRU FY - 2012

DESCRIPTION

COUNTY

ITEM NO. & PARENT NO.

ROUTE LENGTH

.100 CR-1136 REPLACE BRIDGE ON CR-1136 (MP 0.225) OVER LITTLE SOUTH FORK RIVER; 0.25 FUNDING PHASE YEAR AMOUNT WAYNE 2010 08 1050.00 MI SE OF JCT CR-5137; (STRUCTURALLY DEFICIENT, SR=16.6) 116C00007N Parent No.: BRZ \$175,000 D 2012 2010 08 . 1050.00 Milepoints: From:.175 To: .275 Total \$175,000 Purpose and Need: RELIABILITY / BRIDGE REPLACEMENT(P) CR-1700 .100 REPLACE BRIDGE ON CR-1700 (MP 0.008) OVER DRY HOLLOW CREEK: 15' E. JCT FUNDING PHASE YEAR WAYNE . 1051.00 AMOUNT 2010 08 CR-5213; (STRUCTURALLY DEFICIENT, SR=5.6) 116C00040N Parent No.: BRZ 2012 \$175,000 2010 08 \_ 1051.00 Milepoints: From:0 To: .1 Total \$175,000 Purpose and Need: RELIABILITY / BRIDGE REPLACEMENT(P) SCOPING STUDY FOR DESIGN LOCATION OF A BRIDGE ON KY-92 AT LAKE WAYNE KY-92 FUNDING PHASE YEAR AMOUNT 8303.00 2006 08 CUMBERLAND. (06CCN)(10CCR) Parent No.: SPP 2010 \$520,000 Milepoints: From: 2006 08 . 8303.00 Purpose and Need: RELIABILITY / SCOPING STUDY(O) Total \$520,000 US-41A 4.000 RECONSTRUCT US-41A BETWEEN PROVIDENCE AND DIXON FUNDING PHASE YEAR AMOUNT WEBSTER 02 \_ 143.00 (04CCN)(08CCR)(10CCR) Parent No.: SPB \$1,760,000 D 2010 Milepoints: From: 8.363 To: 12.363 02 \_ 143.00 Purpose and Need: RELIABILITY / NEW ROUTE(O) \$2,000,000 SP R 2011 SP U 2011 \$2,200,000 SP  $\mathbf{c}$ 2012 \$15,000,000 Total \$20,960,000 I-69 DESIGN INTERCHANGE FOR PENNYRILE PARKWAY. (I-69 CORRIDOR FUNDING PHASE YEAR WEBSTER AMOUNT 2010 02 \_ 8637.00 IMPROVEMENT). (10CCN) Parent No.: SB2 2011 \$1,500,000 Milepoints: From: 2010 02 . 8637.00 Purpose and Need: RELIABILITY / DESIGN ENGINEERING(O) Total \$1,500,000 WHITLEY KY-92 .100 REPLACE BRIDGE OVER JELLICO CREEK; .80 MILE EAST OF KY 1898 (B00022N). FUNDING PHASE YEAR AMOUNT 2010 11 \_ 1081.00 Milepoints: From:3 To: 3.03 Parent No.: BRO D 2010 \$350,000 Purpose and Need: RELIABILITY / BRIDGE REPLACEMENT(P) 11 \_ 1081.00 2010 BRO R 2012 \$175,000  $\mathbf{U}$ 2012 \$100,000 BRO  $\mathbf{C}$ BRO 2012 \$2,500,000 Total \$3,125,000 REPLACE BRIDGE ON CR-1184 (MP 0.139) OVER PATTERSON CREEK: .2 MI EAST OF WHITLEY CR-1184 FUNDING PHASE YEAR AMOUNT 2010 11 . 1085.00 JCT KY 904; (STRUCTURALLY DEFICIENT, SR=16.5) 118C00012N Parent No.: BRZ D 2012 \$250,000 11 . 1085.00 Milepoints: From:.089 To: .189 Total \$250,000 Purpose and Need: RELIABILITY / BRIDGE REPLACEMENT(P) WHITLEY KY-2386 .400 RECONSTRUCT KY-2386 SOUTH OF BAILEY'S CURVE TO THE INTERSECTION OF FUNDING PHASE YEAR AMOUNT 11 \_ 8306.00 SOUTH 2ND STREET BY STRAIGHTENING AND RAISING ABOVE THE FLOOD Parent No.: 2010 SPP R \$1,450,000 PLAIN. (06CCN)(10CCR) 11 . 8306.00 Milepoints: From:.05 To: .459 SPP U 2010 \$660,000 Purpose and Need: RELIABILITY / RECONSTRUCTION(O) SPP  $\mathbf{c}$ 2012 \$4,100,000 Total \$6,210,000

## KENTUCKY TRANSPORTATION CABINET SIX YEAR HIGHWAY PLAN

FY - 2010 THRU FY - 2012

DESCRIPTION

COUNTY

ITEM NO. & PARENT NO.

ROUTE LENGTH

WHITLEY CONSTRUCT A NEW ACCESS ROAD INTO THE CORBIN REGIONAL CENTER. FUNDING PHASE YEAR AMOUNT 11 \_ 8520.00 (08CCN) Parent No.: SPB С 2010 \$300,000 Milepoints: From: To: 2008 11 . 8520.00 Purpose and Need: RELIABILITY / NEW ROUTE(O) Total \$300,000 KY-191 .100 REPLACE BRIDGE AND APPROACHES ON KY-191 OVER RED RIVER AT HAZEL AMOUNT WOLFE FUNDING PHASE YEAR 2008 10 \_ 1086.00 GREEN (B02). (SR=21.2) (08CCR): (119B00002N) Parent No.: BRX 2011 \$75,000 Milepoints: From:10.04 To: 10.076 10 . 1086.00 BRX U 2011 Purpose and Need: SAFETY / BRIDGE REPLACEMENT(P) \$75,000 Total \$150,000 RECONSTRUCT KY-205 FROM THE WOLFE/BREATHITT CO. LINE TO THE WOLFE 2002 KY-205 6.390 FUNDING PHASE YEAR AMOUNT 10 . 8101.00 MOUNTAIN PARKWAY (PHASE 1). (02CCN)(06CCR)(08CCR)(10CCR) Parent No.: SPB R 2011 \$2,630,000 Milepoints: From:0 To: 6.394 2002 10 . 8101.00 Purpose and Need: RELIABILITY / RECONSTRUCTION(O) SPB  $\mathbf{U}$ 2011 \$1,560,000 SPP C 2012 \$21,060,000 Total \$25,250,000 KY-191 4.000 HILL AND CURVE CORRECTION ON KY-191 BETWEEN HAZEL GREEN AND KY-205. FUNDING WOLFE PHASE YEAR 10 \_ 8102.00 AMOUNT (02CCN)(08CCR)(10CCR) Parent No.: SP \$3,973,000 2011 Milepoints: From:10.256 To: 14.298 2002 10 . 8102.00 SP U 2011 \$1,513,000 Purpose and Need: SAFETY / SAFETY(P) SP C 2012 \$9,953,000 Total \$15,439,000 NORTHWEST VERSAILLES MOBILITY CORRIDOR. (06CCR)(10CCN) WOODFORD FUNDING PHASE YEAR AMOUNT 2006 07 \_ 345.00 Milepoints: From: Parent No.: SP D 2012 \$500,000 Purpose and Need: RELIABILITY / NEW ROUTE(O) 2006 99 . 357.09 Total \$500,000 9.400 PAVEMENT REHAB ON US-60 FROM THE FRANKLIN COUNTY LINE TO US-60X (MP WOODFORD US-60 FUNDING PHASE YEAR AMOUNT 2004 07 \_ 2021.00 9.385) IN VERSAILLES. (2006BOPC)(08CCR) Parent No.: NHG \$2,290,000 C 2010 Milepoints: From:0 To: 9.385 99 . 278.14 2006 Purpose and Need: RELIABILITY / PAVEMENT REHAB-PRI(P) Total \$2,290,000 KY-1659 .040 REPLACE THE MCCRACKEN PIKE BRIDGE ON MILLVILLE ROAD. (10CCN) FUNDING PHASE YEAR AMOUNT WOODFORD 2010 07 8638.00 Milepoints: From:8.914 To: 8.954 Parent No.: SB2 \$250,000 C 2011 Purpose and Need: RELIABILITY / BRIDGE REPLACEMENT(P) 07 \_ 8638.00 2010 Total \$250,000 WOODFORD CR-1015 .023 REPLACE THE WEISENBURG MILL ROAD BRIDGE AT THE WOODFORD/SCOTT FUNDING PHASE YEAR 07 \_ 8642.00 AMOUNT 2010 COUNTY LINE, (10CCN) Parent No.: SB2  $\mathbf{c}$ 2011 \$750,000 Milepoints: From: 2.499 To: 2.522 2010 07 \_ 8642.00 Purpose and Need: RELIABILITY / BRIDGE REPLACEMENT(P) Total \$750,000

## KENTUCKY TRANSPORTATION CABINET SIX YEAR HIGHWAY PLAN

FY - 2010 THRU FY - 2012

DESCRIPTION

COUNTY

ITEM NO. & PARENT NO.

ROUTE LENGTH

ZVARIOUS BRIDGE REPAIRS ON VARIOUS BRIDGES ON THE INTERSTATE HIGHWAY FUNDING PHASE YEAR AMOUNT 2004 99 65.07 SYSTEM. Parent No.: IM С 2010 \$3,500,000 Milepoints: From: To: 2004 99 - 65.07 Purpose and Need: RELIABILITY / BRIDGE REHAB(P) Total \$3,500,000 BRIDGE REPAIRS ON VARIOUS BRIDGES ON THE INTERSTATE HIGHWAY ZVARIOUS FUNDING PHASE YEAR AMOUNT 2004 99 65.08 SYSTEM. Parent No.: IM 2011 \$3,500,000 Milepoints: From: To: 2004 99 . 65.08 Purpose and Need: RELIABILITY / BRIDGE REHAB(P) Total \$3,500,000 BRIDGE REPAIRS ON VARIOUS BRIDGES ON THE INTERSTATE HIGHWAY ZVARIOUS 2004 99 65.09 FUNDING PHASE YEAR AMOUNT Parent No.: IM C 2012 \$3,500,000 Milepoints: From: To: 2004 99 65.09 Purpose and Need: RELIABILITY / BRIDGE REHAB(P) Total \$3,500,000 FUNDS SET ASIDE FOR STREAM BANKING, WETLAND BANKING AND OTHER FUNDING PHASE YEAR ZVARIOUS \_ 152.09 AMOUNT ENVIRONMENTAL ENHANCEMENT OPPORTUNITIES ASSOCIATED WITH Parent No.: SP C 2010 \$6,000,000 HIGHWAY PROJECT DEVELOPMENT. 2008 99 . 152.09 Milepoints: From: To: Total \$6,000,000 Purpose and Need: RELIABILITY / ENVIRO MITIGATION(P) STATEWIDE TRANSPORTATION ENHANCEMENT (98CCR) FUNDING PHASE YEAR ZVARIOUS 2004 195.12 AMOUNT Milepoints: From: To: Parent No.: TE С 2010 \$12,800,000 Purpose and Need: RELIABILITY / TRANSP ENHANCEMENT(P) 2004 99 \_ 195.12 Total \$12,800,000 STATEWIDE TRANSPORTATION ENHANCEMENT (98CCR) FUNDING PHASE YEAR AMOUNT ZVARIOUS 2006 . 195.13 Milepoints: From: Parent No.: TE  $\mathbf{c}$ 2011 \$12,800,000 Purpose and Need: RELIABILITY / TRANSP ENHANCEMENT(P) . 195.13 2006 Total \$12,800,000 STATEWIDE TRANSPORTATION ENHANCEMENT (98CCR) ZVARIOUS FUNDING PHASE YEAR AMOUNT . 195.14 2006 99 Milepoints: From: Parent No.: TE  $\mathbf{c}$ 2012 \$12,800,000 Purpose and Need: RELIABILITY / TRANSP ENHANCEMENT(P) 2006 99 . 195.14 Total \$12,800,000 ZVARIOUS NON-ATTAINMENT AREAS STATEWIDE CMAQ FUNDED PROJECTS FUNDING PHASE YEAR AMOUNT 99 219.08 Milepoints: From: To: Parent No.: CM С 2010 \$18,600,000 Purpose and Need: RELIABILITY / CONGESTION MITIGTN(O) 2002 99 . 219.08 Total \$18,600,000 NON-ATTAINMENT AREAS STATEWIDE CMAQ FUNDED PROJECTS FUNDING PHASE YEAR AMOUNT ZVARIOUS 2004 99 219.09 Milepoints: From: Parent No.: CM $\mathbf{c}$ 2011 \$10,300,000 Purpose and Need: RELIABILITY / CONGESTION MITIGTN(O) 219.09 2004 Total \$10,300,000 NON-ATTAINMENT AREAS STATEWIDE CMAQ FUNDED PROJECTS FUNDING PHASE YEAR ZVARIOUS AMOUNT 2004 219.10 99 Milepoints: From: Parent No.:  $\mathbf{CM}$  $\mathbf{C}$ 2012 \$12,900,000 Purpose and Need: RELIABILITY / CONGESTION MITIGTN(O) 2004 99 . 219.10 Total \$12,900,000

#### KENTUCKY TRANSPORTATION CABINET SIX YEAR HIGHWAY PLAN

FY - 2010 THRU FY - 2012

DESCRIPTION

COUNTY

ITEM NO. & PARENT NO.

ROUTE LENGTH

ZVARIOUS ENVIRONMENTAL SITE INVESTIGATIONS AND CLEANUPS ALONG HIGHWAYS FUNDING PHASE YEAR AMOUNT 2006 99 \_ 235.74 RIGHT OF WAY, (2006BOPP) Parent No.: SP С 2010 \$150,000 Milepoints: From: To: 2006 99 \_ 235.74 Purpose and Need: RELIABILITY / ENVIRO MITIGATION(P) Total \$150,000 STATEWIDE ROADWAY SIGN AND SIGN SUPPORT REHABILITATION. (2006BOPP) ZVARIOUS 253.03 FUNDING PHASE YEAR AMOUNT 2004 99 Milepoints: From: Parent No.: SP 2010 \$620,000 Purpose and Need: RELIABILITY / SIGN SUPPORTS(P) 2004 99 \_ 253.03 Total \$620,000 SIGNAL SYSTEM UPGRADES. ZVARIOUS 302.08 2004 99 FUNDING PHASE YEAR AMOUNT Milepoints: From: Parent No.: STP C 2010 \$1,000,000 Purpose and Need: RELIABILITY / SIGNAL SYS IMPROVE(P) . 302.08 2004 99 Total \$1,000,000 STATEWIDE BRIDGE INSPECTION FUNDING PHASE YEAR AMOUNT ZVARIOUS \_ 327.06 Milepoints: From: To: Parent No.: BRO C 2010 \$2,300,000 Purpose and Need: SAFETY / BRIDGE INSPECTION(P) 2004 99 . 327.06 Total \$2,300,000 STATEWIDE BRIDGE INSPECTION ZVARIOUS FUNDING PHASE YEAR AMOUNT 2006 99 . 327.07 Milepoints: From: Parent No.: BRO  $\mathbf{c}$ 2011 \$2,300,000 Purpose and Need: SAFETY / BRIDGE INSPECTION(P) 2006 99 . 327.07 Total \$2,300,000 . 327.08 STATEWIDE BRIDGE INSPECTION ZVARIOUS 2006 FUNDING PHASE YEAR AMOUNT 99 Milepoints: From: To: Parent No.: BRO C 2012 \$2,300,000 Purpose and Need: SAFETY / BRIDGE INSPECTION(P) 2006 99 . 327.07 Total \$2,300,000 STATEWIDE FOREST HIGHWAY FUNDS FUNDING PHASE YEAR ZVARIOUS AMOUNT \_ 333.06 Milepoints: From: Parent No.: FH  $\mathbf{c}$ 2010 \$500,000 Purpose and Need: RELIABILITY / FOREST HIGHWAY(P) . 333.06 2004 Total \$500,000 STATEWIDE FOREST HIGHWAY FUNDS FUNDING PHASE YEAR AMOUNT ZVARIOUS 2006 99 \_ 333.07 Milepoints: From: Parent No.: FH 2011 \$500,000 Purpose and Need: RELIABILITY / FOREST HIGHWAY(P) . 333.07 2006 99 Total \$500,000 ZVARIOUS 2006 . 333.08 STATEWIDE FOREST HIGHWAY FUNDS FUNDING PHASE YEAR AMOUNT 99 Milepoints: From: Parent No.: FH 2012 \$500,000 C Purpose and Need: RELIABILITY / FOREST HIGHWAY(P) . 333.08 2006 99 Total \$500,000 STATEWIDE I-STATE ROUTES FUNDING ZVARIOUS PHASE YEAR AMOUNT 337.05 Milepoints: From: To: \$20,000,000 Parent No.: IM C 2010 Purpose and Need: RELIABILITY / PAVEMENT REHAB-INT(P) 2004 99 . 337.05 Total \$20,000,000

#### KENTUCKY TRANSPORTATION CABINET SIX YEAR HIGHWAY PLAN

FY - 2010 THRU FY - 2012

DESCRIPTION

COUNTY

ITEM NO. & PARENT NO.

ROUTE LENGTH

ZVARIOUS STATEWIDE I-STATE ROUTES(10CCR) FUNDING PHASE YEAR AMOUNT 99 \_ 337.06 Milepoints: From: Parent No.: IM С 2011 \$11,000,000 Purpose and Need: RELIABILITY / PAVEMENT REHAB-INT(P) 2004 . 337.06 99 Total \$11,000,000 STATEWIDE I-STATE ROUTES ZVARIOUS \_ 337.08 FUNDING PHASE YEAR AMOUNT 2008 99 Milepoints: From: Parent No.: IM 2012 \$15,000,000 Purpose and Need: RELIABILITY / PAVEMENT REHAB-INT(P) 2008 99 \_ 337.08 Total \$15,000,000 STATEWIDE HIGHWAY PROJECT PLANNING ACTIVITIES (PRE-DESIGN STUDIES) ZVARIOUS . 339.04 FUNDING 2006 99 PHASE YEAR AMOUNT Milepoints: From: Parent No.: SP C 2010 \$500,000 Purpose and Need: RELIABILITY / STRATGIC CORR STDY(O) 339.04 2006 99 Total \$500,000 URBAN TRANSPORTATION STUDIES FOR AREAS WITH 5,000 TO 50,000 FUNDING PHASE YEAR AMOUNT ZVARIOUS 341.04 POPULATION. (2006BOPP) Parent No.: SP C 2010 \$275,000 Milepoints: From: 2006 99 . 341.04 Purpose and Need: RELIABILITY / SMALL URB STDY UPD(O) Total \$275,000 STATEWIDE OFF-SYSTEM BRIDGE INSPECTION ZVARIOUS FUNDING PHASE YEAR AMOUNT 2004 99 . 346.06 Milepoints: From: Parent No.: BRZ 2010 \$800,000 Purpose and Need: SAFETY / BRIDGE INSPECTION(P) 2004 99 . 346.06 Total \$800,000 STATEWIDE OFF-SYSTEM BRIDGE INSPECTION ZVARIOUS 2006 . 346.07 FUNDING PHASE YEAR AMOUNT 99 Milepoints: From: To: Parent No.: BRZ C 2011 \$800,000 Purpose and Need: SAFETY / BRIDGE INSPECTION(P) 2006 99 . 346.07 Total \$800,000 STATEWIDE OFF-SYSTEM BRIDGE INSPECTION FUNDING PHASE YEAR ZVARIOUS AMOUNT 346.08 Milepoints: From: To: Parent No.: BRZ  $\mathbf{c}$ 2012 \$800,000 Purpose and Need: SAFETY / BRIDGE INSPECTION(P) 346.08 2006 Total \$800,000 RAIL PROTECTION ON VARIOUS ROUTES FUNDING PHASE YEAR AMOUNT ZVARIOUS 2004 99 352.06 Milepoints: From: Parent No.: RRP 2010 \$1,800,000 Purpose and Need: SAFETY / SAFETY-RR PROTECTN(P) . 352.06 2004 99 Total \$1,800,000 ZVARIOUS 2006 . 352.07 RAIL PROTECTION ON VARIOUS ROUTES FUNDING PHASE YEAR AMOUNT 99 Milepoints: From: Parent No.: RRP 2011 \$1,800,000 C Purpose and Need: SAFETY / SAFETY-RR PROTECTN(P) . 352.07 2006 99 Total \$1,800,000 RAIL PROTECTION ON VARIOUS ROUTES ZVARIOUS 352.08 FUNDING PHASE YEAR AMOUNT Milepoints: From: To: \$1,800,000 Parent No.: RRP C 2012 Purpose and Need: SAFETY / SAFETY-RR PROTECTN(P) 2006 99 . 352.08 Total \$1,800,000

## KENTUCKY TRANSPORTATION CABINET SIX YEAR HIGHWAY PLAN

FY - 2010 THRU FY - 2012

COUNTY ITEM NO. & PARENT NO. ROUTE LENGTH DESCRIPTION FUND-SCHEDULING INFORMATION ZVARIOUS STATEWIDE SAFETY PROGRAM. FUNDING PHASE YEAR AMOUNT 2004 99 354.06 Milepoints: From: To: Parent No.: HES 2010 \$13,700,000 C Purpose and Need: SAFETY / SAFETY-HAZARD ELIM(P) 2004 99 . 354.06 Total \$13,700,000 RAIL SEPARATION ON VARIOUS ROUTES (PREFINANCE CONVERSION) ZVARIOUS FUNDING PHASE YEAR AMOUNT 2006 99 356.05 Milepoints: From: Parent No.: RRS  $\mathbf{c}$ 2010 \$2,000,000 Purpose and Need: SAFETY / SAFETY-RR SEPARATN(P) 2006 99 . 356.05 Total \$2,000,000 RAIL SEPARATION ON VARIOUS ROUTES (PREFINANCE CONVERSION) ZVARIOUS 2006 99 356.06 FUNDING PHASE YEAR AMOUNT Milepoints: From: Parent No.: RRS C 2011 \$2,000,000 Purpose and Need: SAFETY / SAFETY-RR SEPARATN(P) 2006 99 356.06 Total \$2,000,000 REPLACE TYPE 7/TEXAS TWIST GUARDRAIL ON INTERSTATES AND PARKWAYS. FUNDING PHASE YEAR ZVARIOUS 383.01 AMOUNT Milepoints: From: Parent No.: NH  $\mathbf{c}$ 2010 \$2,000,000 Purpose and Need: SAFETY / GUARDRAIL REPLCMNT(P) 2008 99 . 383.01 Total \$2,000,000 REPLACE TYPE 7/TEXAS TWIST GUARDRAIL ON INTERSTATES AND PARKWAYS. ZVARIOUS FUNDING PHASE YEAR AMOUNT 2008 99 383.02 Milepoints: From: Parent No.: NH  $\mathbf{c}$ 2011 \$2,000,000 Purpose and Need: SAFETY / GUARDRAIL REPLCMNT(P) . 383.02 2008 99 Total \$2,000,000 . 383.03 REPLACE TYPE 7/TEXAS TWIST GUARDRAIL ON INTERSTATES AND PARKWAYS. ZVARIOUS 2008 FUNDING PHASE YEAR AMOUNT 99 Milepoints: From: Parent No.: NH C 2012 \$2,000,000 Purpose and Need: SAFETY / GUARDRAIL REPLCMNT(P) 2008 99 . 383.03 Total \$2,000,000 IMPLEMENTATION OF THE SMALL MUNICIPAL SEPARATE STORM SEWER FUNDING PHASE YEAR ZVARIOUS AMOUNT 384.00 SYSTEMS (MS4) WATER QUALITY PROGRAM. Parent No.: SP  $\mathbf{c}$ 2010 \$5,600,000 Milepoints: From: To: . 384.00 2008 Purpose and Need: RELIABILITY / ENVIRO MITIGATION(P) Total \$5,600,000 OHIO RIVER BRIDGES FRACTURE CRITICAL. FUNDING PHASE YEAR AMOUNT ZVARIOUS 2010 99 388.00 Milepoints: From: Parent No.: BRO 2010 \$1,200,000 Purpose and Need: SAFETY / BRIDGE INSPECTION(P) . 388.00 2010 99 Total \$1,200,000 ZVARIOUS 2010 . 388.01 OHIO RIVER BRIDGES FRACTURE CRITICAL. FUNDING PHASE YEAR AMOUNT 99 Milepoints: From: Parent No.: BRO C 2011 \$1,200,000 . 388.01 Purpose and Need: SAFETY / BRIDGE INSPECTION(P) 2010 99 Total \$1,200,000 OHIO RIVER BRIDGES FRACTURE CRITICAL. ZVARIOUS FUNDING PHASE YEAR AMOUNT 388.02 Milepoints: From: To: Parent No.: BRO C 2012 \$1,200,000 Purpose and Need: SAFETY / BRIDGE INSPECTION(P) 2010 99 . 388.02 Total \$1,200,000

#### KENTUCKY TRANSPORTATION CABINET SIX YEAR HIGHWAY PLAN

FY - 2010 THRU FY - 2012

COUNTY ITEM NO. & PARENT NO. ROUTE LENGTH DESCRIPTION FUND-SCHEDULING INFORMATION ZVARIOUS 507.01 KY-9009 BERT COMBS MOUNTAIN PARKWAY CORRIDOR ROADSIDE SAFETY AND FUNDING PHASE YEAR AMOUNT 2006 99 PRESERVATION ACTIVITIES. Parent No.: SP С 2010 \$537,020 Milepoints: From: To: 507.01 2006 99 Purpose and Need: SAFETY / SAFETY(P) Total \$537,020 DRIVER EDUCATION DRIVE SMART. ZVARIOUS \_ 900.04 FUNDING PHASE YEAR AMOUNT 2008 99 Milepoints: From: Parent No.: HES 2010 \$2,000,000 Purpose and Need: SAFETY / SAFETY-HAZARD ELIM(P) 2008 99 . 900.04 Total \$2,000,000 ZVARIOUS WORK ZONE SAFETY (REQ) 2006 901.04 FUNDING PHASE YEAR AMOUNT Milepoints: From: Parent No.: HES C 2011 \$100,000 Purpose and Need: SAFETY / SAFETY-HAZARD ELIM(P) . 901.04 2006 99 Total \$100,000 STATEWIDE SAFETY PROGRAM. FUNDING PHASE YEAR AMOUNT ZVARIOUS 911.00 Milepoints: From: To: Parent No.: HES C 2011 \$16,000,000 Purpose and Need: SAFETY / SAFETY-HAZARD ELIM(P) 2006 99 \_ 911.00 Total \$16,000,000 STATEWIDE SAFETY PROGRAM. ZVARIOUS FUNDING PHASE YEAR AMOUNT 2006 99 911.01 Milepoints: From: Parent No.: HES  $\mathbf{c}$ 2012 \$22,100,000 Purpose and Need: SAFETY / SAFETY-HAZARD ELIM(P) 2006 99 . 911.01 Total \$22,100,000 STATEWIDE UNDERWATER BRIDGE INSPECTION ZVARIOUS 2004 . 1063.06 FUNDING PHASE YEAR AMOUNT 99 Milepoints: From: To: Parent No.: BRX C 2010 \$300,000 Purpose and Need: SAFETY / BRIDGE INSPECTION(P) 2004 99 . 1063.06 Total \$300,000 STATEWIDE UNDERWATER BRIDGE INSPECTION FUNDING PHASE YEAR ZVARIOUS 1063.07 AMOUNT Milepoints: From: To: Parent No.: BRX  $\mathbf{c}$ 2011 \$300,000 Purpose and Need: SAFETY / BRIDGE INSPECTION(P) 2006 1063.07 Total \$300,000 STATEWIDE UNDERWATER BRIDGE INSPECTION FUNDING PHASE YEAR AMOUNT ZVARIOUS 2006 99 1063.08 Milepoints: From: Parent No.: BRX 2012 \$300,000 Purpose and Need: SAFETY / BRIDGE INSPECTION(P) . 1063.08 2006 99 Total \$300,000 ESTABLISH STATEWIDE PROGRAM TO FUND BRIDGE SCOUR COUNTER-ZVARIOUS 2000 . 1071.00 FUNDING PHASE YEAR AMOUNT 99 MEASURES FOR STATE-MAINTAINED BRIDGES Parent No.: BRO \$2,000,000 C 2010 Milepoints: From: . 1071.00 2000 99 Purpose and Need: SAFETY / BRIDGE INSPECTION(P) Total \$2,000,000 STATEWIDE "BRO" FUNDS. ZVARIOUS 1073.01 FUNDING PHASE YEAR AMOUNT Milepoints: From: To: \$16,000,000 Parent No.: BRO C 2010 Purpose and Need: RELIABILITY / BRIDGE REPLACEMENT(P) 2004 99 . 1073.01 Total \$16,000,000

#### KENTUCKY TRANSPORTATION CABINET SIX YEAR HIGHWAY PLAN

FY - 2010 THRU FY - 201

DESCRIPTION

COUNTY

ITEM NO. & PARENT NO.

ROUTE LENGTH

FUNDING PHASE ZVARIOUS STATEWIDE OFF SYSTEM BRIDGE REPLACEMENT PROJECTS. YEAR AMOUNT 2004 99 1074.02 Milepoints: From: Parent No.: BRZ 2012 \$1,500,000 C Purpose and Need: RELIABILITY / BRIDGE REPLACEMENT(P) 2004 99 1074.02 Total \$1,500,000 STATEWIDE OFF SYSTEM BRIDGE REPLACEMENT PROJECTS. ZVARIOUS FUNDING PHASE YEAR AMOUNT 2004 99 1074.03 Milepoints: From: Parent No.: BRZ  $\mathbf{c}$ 2010 \$5,000,000 Purpose and Need: RELIABILITY / BRIDGE REPLACEMENT(P) 2004 99 . 1074.03 Total \$5,000,000 STATEWIDE "BRX" FUNDS. ZVARIOUS 2004 99 . 1075.00 FUNDING PHASE YEAR AMOUNT Milepoints: From: Parent No.: BRX C 2010 \$5,500,000 Purpose and Need: RELIABILITY / BRIDGE REPLACEMENT(P) \_ 1075.00 2004 99 Total \$5,500,000 STATEWIDE "BRX" FUNDS. FUNDING PHASE YEAR ZVARIOUS \_ 1075.02 AMOUNT Milepoints: From: To: Parent No.: BRX C 2012 \$2,000,000 Purpose and Need: RELIABILITY / BRIDGE REPLACEMENT(P) 2004 99 . 1075.02 Total \$2,000,000 ITS (STATEWIDE PROJECT) REFERENCE MARKERS IN HIGHWAY DISTRICTS ZVARIOUS FUNDING PHASE YEAR AMOUNT 2006 99 1080.00 3,4,5,6,7,8, AND 11. (2006BOPC). Parent No.: SP D 2010 \$300,000 Milepoints: From: 2004 99 Purpose and Need: RELIABILITY / ITS(P) Total \$300,000 I-275 22.605 BREAKOUT FROM ZVARIOUS 99-374 MEDIAN CABLE GUARD. (BOONE 6-2800) ZVARIOUS 2010 8000.00 FUNDING PHASE YEAR AMOUNT 99 Parent No.: IM C 2011 \$2,790,000 Milepoints: From:1.582 To: 13.858 2010 . 8000.00 99 Purpose and Need: SAFETY / SAFETY(P) Total \$2,790,000 WN-9007 6.220 BREAKOUT FROM ZVARIOUS 99-337, INTERMEDIATE OVERLAY ON WILLIAM FUNDING PHASE YEAR ZVARIOUS AMOUNT 99 8001.00 NATCHER PARKWAY (BUTLER 3-2023). (10CCN) Parent No.: NH  $\mathbf{c}$ 2011 \$7,720,000 Milepoints: From:26.42 To: 32.64 8001.00 2010 Purpose and Need: RELIABILITY / PAVEMENT REHAB-PRK(P) Total \$7,720,000 I-275 1.836 BREAKOUT FROM ZVARIOUS 99-337. (CAMPBELL 6-2020) (10CCN) FUNDING PHASE YEAR AMOUNT ZVARIOUS 2010 99 8002.00 Milepoints: From:73.55 To: 75.386 Parent No.: IM 2011 \$1,980,000 Purpose and Need: RELIABILITY / PAVEMENT REHAB-INT(P) 2010 99 . 8002.00 Total \$1,980,000 I-275 2.800 ZVARIOUS 2010 8003.00 BREAKOUT FROM ZVARIOUS 99-337. (CAMPBELL 6-2025) (10CCN) FUNDING PHASE YEAR AMOUNT 99 Milepoints: From:77.023 To: 77.579 Parent No.: IM C 2011 \$3,020,000 . 8003.00 Purpose and Need: RELIABILITY / PAVEMENT REHAB-INT(P) 2010 99 Total \$3,020,000 I-275 1.637 ZVARIOUS BREAKOUT FROM ZVARIOUS 99-337. (CAMPBELL 6-2026) (10CCN) FUNDING PHASE YEAR AMOUNT 8004.00 Milepoints: From:75.386 To: 77.023 IM C 2011 \$11,500,000 Purpose and Need: RELIABILITY / PAVEMENT REHAB-INT(P) 2010 99 . 8004.00 Total \$11,500,000

06 JUL 2010

COUNTY	ITEM NO. & PARENT NO	. ROUTE	LENGT	H DESCRIPTION	FUND-SCHEDULIN	G INFORMATION
ZVARIOUS	2010 99 . 8005.00 Parent No.:	I-64	1.283	BREAKOUT FROM ZVARIOUS 99-337. (FAYETTE 7-2017) (10CCN) Milepoints: From:81.037 To: 82.32 Purpose and Need: RELIABILITY / PAVEMENT REHAB-INT(P)		EAR AMOUNT 2011 \$690,000
	2010 99 _ 8005.00			Turpose and Need, KELIADILITI / TAVENIENT KEHAD-INT(1)	Total	\$690,000
ZVARIOUS	2010 99 _ 8006.00	I-71	10.200	BREAKOUT FROM ZVARIOUS 99-337. (GALLATIN 6-801) (10CCN) Milepoints: From:59.7 To: 69.9		EAR AMOUNT
	Parent No.: 2010 99 _ 8006.00			Milepoints: From:59.7 To: 69.9 Purpose and Need: RELIABILITY / PAVEMENT REHAB-INT(P)	IM C Total	2011 \$12,700,000 \$12,700,000
ZVARIOUS	2010 99 _ 8007.00	I-71	7.820	BREAKOUT FROM ZVARIOUS 99-337. (GALLATIN 6-802) (10CCN)	FUNDING PHASE Y	EAR AMOUNT
	Parent No.: 2010 99 8007.00			Milepoints: From:69.9 To: 77.72  Purpose and Need: RELIABILITY / PAVEMENT REHAB-INT(P)	IM C Total	2011 \$3,920,000 \$3,920,000
ZVARIOUS	2010 99 8008.00	1-65	4.985	BREAKOUT FROM ZVARIOUS 99-337. (HARDIN 4-2027) (10CCN)	FUNDING PHASE Y	EAR AMOUNT
Zvindoes	Parent No.: 2010 99 . 8008.00			Milepoints: From:85.595 To: 90.58 Purpose and Need: RELIABILITY / PAVEMENT REHAB-INT(P)		2011 \$3,900,000 \$3,900,000
ZWA DYONG		I-65	11.900	DDE AVOUT EDOM TVADIOUS ON 227 /HADT 4 900\ /10CCN\		
ZVARIOUS	2010 99 8009.00  Parent No.: 2010 99 8009.00	1-05	11.900	BREAKOUT FROM ZVARIOUS 99-337. (HART 4-800) (10CCN) Milepoints: From:64.2 To: 76.1 Purpose and Need: RELIABILITY / PAVEMENT REHAB-INT(P)	IM C	EAR AMOUNT 2011 \$4,165,000
	2010 33 2 0003.00				Total	\$4,165,000
ZVARIOUS	2010 99 _ 8010.00 Parent No.:	AU-9005	7.133	BREAKOUT FROM ZVARIOUS 99-337. (HENDERSON 2-2040) (10CCN) Milepoints: From:8.75 To: 15.883		EAR AMOUNT 2011 \$7,000,000
	2010 99 . 8010.00			Purpose and Need: RELIABILITY / PAVEMENT REHAB-PRK(P)	Total	\$7,000,000
ZVARIOUS	2010 99 _ 8011.00	I-264	4.660	BREAKOUT FROM ZVARIOUS 99-337. (JEFFERSON 5-2046) (10CCN)		EAR AMOUNT
	Parent No.: 2010 99 8011.00			Milepoints: From:8.04 To: 12.7 Purpose and Need: RELIABILITY / PAVEMENT REHAB-INT(P)	IM C Total	2011 \$3,500,000 \$3,500,000
ZVARIOUS	2010 99 _ 8012.00	I-71	5.550	BREAKOUT FROM ZVARIOUS 99-337. (JEFFERSON 5-2053) (10CCN)	FUNDING PHASE Y	EAR AMOUNT
	Parent No.: 2010 99 . 8012.00			Milepoints: From:0 To: 5.55 Purpose and Need: RELIABILITY / PAVEMENT REHAB-INT(P)	IM C Total	\$5,000,000 \$5,000,000
ZVARIOUS	2010 99 _ 8013.00	1-265	1.250	BREAKOUT FROM ZVARIOUS 99-337. (JEFFERSON 5-2054) (10CCN)	FUNDING PHASE Y	EAR AMOUNT
	Parent No.: 2010 99 . 8013.00			Milepoints: From:25.35 To: 26.6 Purpose and Need: RELIABILITY / PAVEMENT REHAB-INT(P)	IM C	2011 \$1,040,000 \$1,040,000
ZVA DVOVS		1-265	3.170	DDE AVOUT EDOM TVADIOUS OF 227 / HEFERDON 5 2055 / (1000 N)	ELINIDADO DE ASSESSIBLES	
ZVARIOUS	2010 99 8014.00  Parent No.:	1-205	3.170	BREAKOUT FROM ZVARIOUS 99-337. (JEFFERSON 5-2055) (10CCN) Milepoints: From:26.6 To: 29.77 Purpose and Need: RELIABILITY / PAVEMENT REHAB-INT(P)		EAR AMOUNT 2011 \$2,773,000
	2010 99 _ 8014.00			- arpose and seed REPERFERENCE ( TEXT EMPERI REALISE TEXT)	Total	\$2,773,000

06 JUL 2010

COUNTY	ITEM NO. & PARENT NO.	ROUTE	LENGTI	I DESCRIPTION	FUND-SCHEDULING INFORMATION	
ZVARIOUS	2010 99 8015.00 Parent No.: 2010 99 8015.00	1-75	.470	BREAKOUT FROM ZVARIOUS 99-337. (KENTON 6-2019) (10CCN) Milepoints: From:190.75 To: 191.22 Purpose and Need: RELIABILITY / PAVEMENT REHAB-INT(P)	IM C 2011 \$7	OUNT 700,000 700,000
ZVARIOUS	2010 99 . 8016.00 Parent No.: 2010 99 . 8016.00	I-75	2.420	BREAKOUT FROM ZVARIOUS 99-337. (KENTON 6-2022) (10CCN) Milepoints: From:188.334 To: 190.754 Purpose and Need: RELIABILITY / PAVEMENT REHAB-INT(P)	IM C 2011 \$11,6	OUNT 000,000
ZVARIOUS	2010 99 8017.00 Parent No.: 2010 99 8017.00	1-75	1.384	BREAKOUT FROM ZVARIOUS 99-337. (KENTON 6-2023) (10CCN) Milepoints: From:186.95 To: 188.334 Purpose and Need: RELIABILITY / PAVEMENT REHAB-INT(P)	IM C 2011 \$2,9	OUNT 900,000 900,000
ZVARIOUS	2010 99 8018.00  Parent No.: 2010 99 8018.00	I-275	3.000	BREAKOUT FROM ZVARIOUS 99-337. (KENTON 6-2024) (10CCN) Milepoints: From:1.054 To: 1.582 Purpose and Need: RELIABILITY / PAVEMENT REHAB-INT(P)	IM C 2011 \$1,6	OUNT 670,000 570,000
ZVARIOUS	2010 99 8019.00  Parent No.: 2010 99 8019.00	1-275	2.355	BREAKOUT FROM ZVARIOUS 99-337. (KENTON 6-2027) (10CCN) Milepoints: From:80.12 To: 82.475 Purpose and Need: RELIABILITY / PAVEMENT REHAB-INT(P)	IM C 2011 \$2,6	OUNT 600,000 500,000
ZVARIOUS	2010 99 8020.00 Parent No.: 2010 99 8020.00	1-65	7.000	BREAKOUT FROM ZVARIOUS 99-337. (LARUE 4-2028) (10CCN) Milepoints: From:78.601 To: 78.661 Purpose and Need: RELIABILITY / PAVEMENT REHAB-INT(P)	IM C 2011 \$5,4	OUNT 460,000 460,000
ZVARIOUS	2010 99 8021.00 Parent No.: 2010 99 8021.00	1-24	,911	BREAKOUT FROM ZVARIOUS 99-337. (LIVINGSTON 1-2015) (10CCN) Milepoints: From: 29.543 To: 30.454 Purpose and Need: RELIABILITY / PAVEMENT REHAB-INT(P)	IM C 2011 \$1,5	OUNT 560,000 560,000
ZVARIOUS	2010 99 . 8022.00 Parent No.: 2010 99 . 8022.00	I-24	2.578	BREAKOUT FROM ZVARIOUS 99-337. (MARSHALL 1-2017) (10CCN) Milepoints: From: 26.558 To: 29.136 Purpose and Need: RELIABILITY / PAVEMENT REHAB-INT(P)	IM C 2011 \$3,6	OUNT 000,000 000,000
ZVARIOUS	2010 99 8023.00 Parent No.: 2010 99 8023.00	I-24	.900	BREAKOUT FROM ZVARIOUS 99-337. (MCCRACKEN 1-2014) (10CCN) Milepoints: From:16.27 To: 17.32 Purpose and Need: RELIABILITY / PAVEMENT REHAB-INT(P)	IM C 2011 \$7,8	OUNT 800,000
ZVARIOUS	2010 99 . 8024.00 Parent No.: 2010 99 . 8024.00	BG-9002	10.700	BREAKOUT FROM ZVARIOUS 99-337. (NELSON 4-2038) (10CCN) Milepoints: From:24.24 To: 34.94 Purpose and Need: RELIABILITY / PAVEMENT REHAB-PRK(P)	NH C 2011 \$4,5	OUNT   500,000   500,000

#### KENTUCKY TRANSPORTATION CABINET SIX YEAR HIGHWAY PLAN

FY - 2010 THRU FY - 2012

DESCRIPTION

COUNTY

ITEM NO. & PARENT NO.

ROUTE LENGTH

ZVARIOUS I-75 15.900 BREAKOUT FROM ZVARIOUS 99-374. MEDIAN CABLE GUARD. (WHITLEY 11-2800) FUNDING PHASE YEAR AMOUNT 2010 99 8025.00 Parent No.: IM С 2011 \$2,385,000 Milepoints: From:9.3 To: 25.2 2010 8025.00 99 Purpose and Need: RELIABILITY / SAFETY(P) Total \$2,385,000 SCHOOL TURN LANE PROJECTS. (08CCN) ZVARIOUS 8500.00 FUNDING PHASE YEAR AMOUNT 2008 99 Milepoints: From: Parent No.: SP 2010 \$5,000,000 Purpose and Need: SAFETY / SAFETY(P) 2008 99 . 8500.00 Total \$5,000,000 GARVEE BOND DEBT SERVICE FOR I-64. (JM03-FD53 "IM" COMPONENT) ZVARIOUS I-64 2006 9064.00 FUNDING PHASE YEAR AMOUNT Milepoints: From: Parent No.: IM C 2010 \$1,600,000 Purpose and Need: RELIABILITY / MAJOR WIDENING(O) 9064.00 2006 99 Total \$1,600,000 I-64 GARVEE BOND DEBT SERVICE FOR I-64. (JM03-FD53 "NH" COMPONENT) FUNDING PHASE YEAR AMOUNT ZVARIOUS 9064.01 Milepoints: From: Parent No.: NH C 2010 \$2,400,000 Purpose and Need: RELIABILITY / MAJOR WIDENING(O) 2006 9064.01 Total \$2,400,000 I-64 GARVEE BOND DEBT SERVICE FOR I-64. (JM03-FD53 "IM" COMPONENT) ZVARIOUS FUNDING PHASE YEAR AMOUNT 2006 99 9064.02 Milepoints: From: Parent No.: IM 2011 \$1,600,000 Purpose and Need: RELIABILITY / MAJOR WIDENING(O) 2006 99 . 9064.02 Total \$1,600,000 I-64 GARVEE BOND DEBT SERVICE FOR I-64. (JM03-FD53 "NH" COMPONENT) ZVARIOUS 2006 9064.03 FUNDING PHASE YEAR AMOUNT 99 Milepoints: From: Parent No.: NH C 2011 \$2,400,000 Purpose and Need: RELIABILITY / MAJOR WIDENING(O) 2006 99 . 9064.03 Total \$2,400,000 I-64 GARVEE BOND DEBT SERVICE FOR I-64. (JM03-FD53 "IM" COMPONENT) FUNDING PHASE YEAR AMOUNT ZVARIOUS 9064.04 Milepoints: From: Parent No.: IM 2012  $\mathbf{c}$ \$1,600,000 Purpose and Need: RELIABILITY / MAJOR WIDENING(O) 2006 9064.04 Total \$1,600,000 I-64 GARVEE BOND DEBT SERVICE FOR I-64. (JM03-FD53 "NH" COMPONENT) FUNDING PHASE YEAR AMOUNT ZVARIOUS 2006 99 9064.05 Milepoints: From: Parent No.: NH 2012 \$2,400,000 Purpose and Need: RELIABILITY / MAJOR WIDENING(O) . 9064.05 2006 99 Total \$2,400,000 I-65 ZVARIOUS 2006 9065.06 GARVEE BOND DEBT SERVICE FOR I-65. (JM01-FD53 "IM" COMPONENT) FUNDING PHASE YEAR AMOUNT 99 Milepoints: From: Parent No.: IM \$8,400,000 C 2010 Purpose and Need: RELIABILITY / MAJOR WIDENING(O) . 9065.06 2006 99 Total \$8,400,000 I-65 GARVEE BOND DEBT SERVICE FOR I-65. (JM01-FD53 "NH" COMPONENT) FUNDING ZVARIOUS 9065.07 PHASE YEAR AMOUNT Milepoints: From: Parent No.: NH C 2010 \$12,500,000 Purpose and Need: RELIABILITY / MAJOR WIDENING(O) 2006 . 9065.07 Total \$12,500,000

06 JUL 2010

COUNTY	ITEM	NO. & PARENT NO.	ROUTE	LENGTH DESCRIPTION	FUN	ND-SCHEDU	ULING INFOR	MATION	
ZVARIOUS	2006	99 _ 9065.08	I-65	GARVEE BOND DEBT SERVICE FOR I-65. (JM01-FD53 "IM" COMPONENT)	FUNDING	PHASE	YEAR	AMOUNT	
	2006	Parent No.:		Milepoints: From: To: Purpose and Need: RELIABILITY / MAJOR WIDENING(O)	IM	C	2011	\$8,400,000	
	2006	99 _ 9065.08		Turpose and Acta Additional 17 Aminor (FIDEATAGO)		Tota	al	\$8,400,000	
ZVARIOUS	2006	99 _ 9065.09	I-65	GARVEE BOND DEBT SERVICE FOR I-65. (JM01-FD53 "NH" COMPONENT)	FUNDING	PHASE	YEAR	AMOUNT	
		Parent No.:		Milepoints: From: To:	NH	С	2011	\$12,500,000	
	2006	99 _ 9065.09		Purpose and Need: RELIABILITY / MAJOR WIDENING(O)		Tota	al	\$12,500,000	
ZVARIOUS	2006	99 _ 9065.10	1-65	GARVEE BOND DEBT SERVICE FOR I-65. (JM01-FD53 "IM" COMPONENT)	FUNDING	PHASE	YEAR	AMOUNT	
ZVARIOUS	2000	Parent No.:		Milepoints: From: To:	IM	C	2012	\$8,400,000	
	2006	99 _ 9065.10		Purpose and Need: RELIABILITY / MAJOR WIDENING(O)	1.11	Tota		\$8,400,000	
			1-65	CADATE BOND DEDT SERVICE FOR LCC (MAY EDGA INVITED ON DON'T)	[ <del></del>				
ZVARIOUS	2006	99 _ 9065.11	1-05	GARVEE BOND DEBT SERVICE FOR I-65. (JM01-FD53 "NH" COMPONENT)  Milepoints: From: To:	FUNDING	PHASE	YEAR	AMOUNT	
	2006	99 . 9065.11	Parent No.: 99 _ 9065.11	Purpose and Need: RELIABILITY / MAJOR WIDENING(O)	NH	C	2012	\$12,500,000	
						Tota	ai	\$12,500,000	
ZVARIOUS	2006	99 _ 9075.06	I-75	GARVEE BOND DEBT SERVICE FOR I-75. (JM02-FD53 "IM" COMPONENT)	FUNDING	PHASE	YEAR	AMOUNT	
		Parent No.:		Milepoints: From: To:	IM	С	2010	\$7,800,000	
	2006	99 . 9075.06		Purpose and Need: RELIABILITY / MAJOR WIDENING(O)		Tota	al	\$7,800,000	
ZVARIOUS	2006	99 _ 9075.07	I-75	GARVEE BOND DEBT SERVICE FOR 1-75. (JM02-FD53 "NH" COMPONENT)	FUNDING	PHASE	YEAR	AMOUNT	
Zvillages	2000	Parent No.:		Milepoints: From: To:	NH	C	2010	\$11,700,000	
	2006	99 . 9075.07		Purpose and Need: RELIABILITY / MAJOR WIDENING(O)		Tota	al	\$11,700,000	
ZNI A DIOLIG	****		I-75	GARVEE BOND DEBT SERVICE FOR 1-75. (JM02-FD53 "IM" COMPONENT)	FUNDING	PHASE	YEAR	AMOUNT	
ZVARIOUS	2006	99 _ 9075.08 Parent No.:	1-73	Milepoints: From: To:	IM	С	2011	\$7,800,000	
			Purpose and Need: RELIABILITY / MAJOR WIDENING(O)	11/1	\$7,800,000				
ZVARIOUS	2006	99 _ 9075.09	I-75	GARVEE BOND DEBT SERVICE FOR I-75. (JM02-FD53 "NH" COMPONENT)	FUNDING	PHASE	YEAR	AMOUNT	
	2006	Parent No.: 99 _ 9075.09		Milepoints: From: To: Purpose and Need: RELIABILITY / MAJOR WIDENING(O)	NH	C	2011	\$11,700,000	
						Tota	al	\$11,700,000	
ZVARIOUS	2006	99 _ 9075.10	I-75	GARVEE BOND DEBT SERVICE FOR 1-75. (JM02-FD53 "IM" COMPONENT)	FUNDING	PHASE	YEAR	AMOUNT	
	****	Parent No.:		Milepoints: From: To: Purpose and Need: RELIABILITY / MAJOR WIDENING(O)	IM	С	2012	\$7,800,000	
	2006	99 . 9075.10		1 utpose and recu, reliability / major widering(0)	LIABILITY / MAJOR WIDENING(O)  Total				
ZVARIOUS	2006	99 _ 9075.11	I-75	GARVEE BOND DEBT SERVICE FOR 1-75. (JM02-FD53 "NH" COMPONENT)	FUNDING	PHASE	YEAR	AMOUNT	
	2000	Parent No.:		Milepoints: From: To:	NH	C	2012	\$11,700,000	
	2006	99 . 9075.11		Purpose and Need: RELIABILITY / MAJOR WIDENING(O)	•	Tota		\$11,700,000	
								Ψ <b>11</b> , 00,000	

06 JUL 2010

11

#### KENTUCKY TRANSPORTATION CABINET SIX YEAR HIGHWAY PLAN

FY - 2010 THRU FY - 2012

COUNTY ITEM NO. & PARENT NO. ROUTE LENGTH DESCRIPTION FUND-SCHEDULING INFORMATION I-65 GARVEE BOND DEBT SERVICE FOR LOUISVILLE BRIDGES PROJECT. (JZ1-FD53 FUNDING PHASE YEAR AMOUNT ZVARIOUS 2008 99 9659.00 "IM" COMPONENT) Parent No.: IM 2010 \$600,000 2008 99 . 9659.00 Milepoints: From: To: Total \$600,000 Purpose and Need: RELIABILITY / MAJOR WIDENING(O) GARVEE BOND DEBT SERVICE FOR LOUISVILLE BRIDGES PROJECT, (JZ1-FD53 FUNDING PHASE YEAR ZVARIOUS AMOUNT 2008 99 9659.01 "NH" COMPONENT) Parent No.: NH 2010 \$1,300,000 2008 9659.01 99 Milepoints: From: To: Total \$1,300,000 Purpose and Need: RELIABILITY / NEW ROUTE(O) ZVARIOUS GARVEE BOND DEBT SERVICE FOR LOUISVILLE BRIDGES PROJECT. (JZ1-FD53 FUNDING PHASE YEAR AMOUNT 2008 99 9659.02 "STP" COMPONENT) Parent No.: STP C 2010 \$100,000 2008 99 . 9659.02 Milepoints: From: To: Total \$100,000 Purpose and Need: RELIABILITY / NEW ROUTE(O) GARVEE BOND DEBT SERVICE FOR LOUISVILLE BRIDGES PROJECT. (JZ1-FD53 ZVARIOUS FUNDING PHASE YEAR AMOUNT 9659.03 2008 99 "IM" COMPONENT) Parent No.: IM 2011 \$1,300,000 . 9659.03 2008 99 Milepoints: From: To: Total \$1,300,000 Purpose and Need: RELIABILITY / NEW ROUTE(O) GARVEE BOND DEBT SERVICE FOR LOUISVILLE BRIDGES PROJECT. (JZ1-FD53 FUNDING PHASE YEAR AMOUNT ZVARIOUS 2008 99 9659.04 "NH" COMPONENT) Parent No.: NH \$2,600,000 C 2011 2008 99 . 9659.02 Milepoints: From: To: Total \$2,600,000 Purpose and Need: RELIABILITY / NEW ROUTE(O) GARVEE BOND DEBT SERVICE FOR LOUISVILLE BRIDGES PROJECT, (JZ1-FD53 ZVARIOUS FUNDING PHASE YEAR 2008 99 9659.05 AMOUNT "STP" COMPONENT) Parent No.: STP  $\mathbf{c}$ 2011 \$100,000 2008 99 9659.05 Milepoints: From: Total \$100,000 Purpose and Need: RELIABILITY / NEW ROUTE(O) GARVEE BOND DEBT SERVICE FOR LOUISVILLE BRIDGES PROJECT. (JZ1-FD53 FUNDING PHASE YEAR ZVARIOUS AMOUNT 9659.06 "IM" COMPONENT) Parent No.: IM С 2012 \$1,300,000 2008 . 9659.02 Milepoints: From: To: Total \$1,300,000 Purpose and Need: RELIABILITY / NEW ROUTE(O) GARVEE BOND DEBT SERVICE FOR LOUISVILLE BRIDGES PROJECT. (JZ1-FD53 ZVARIOUS FUNDING PHASE YEAR AMOUNT 9659.07 "NH" COMPONENT) Parent No.: NH C 2012 \$2,600,000 2008 99 . 9659.07 Milepoints: From: To: Total \$2,600,000 Purpose and Need: RELIABILITY / NEW ROUTE(O) GARVEE BOND DEBT SERVICE FOR LOUISVILLE BRIDGES PROJECT. (JZ1-FD53 ZVARIOUS 2010 99 9659.08 FUNDING PHASE YEAR AMOUNT "STP" COMPONENT) Parent No.: STP 2012 C \$100,000 . 9659.08 2010 99 Milenoints: From: To: Total \$100,000 Purpose and Need: RELIABILITY / NEW ROUTE(O) ER-9004 GARVEE BOND DEBT SERVICE FOR LOUISVILLE BRIDGES PROJECT. (JZ2-FD53 ZVARIOUS FUNDING PHASE YEAR AMOUNT 2010 99 9659.60 "IM" COMPONENT) Parent No.: IM  $\mathbf{C}$ 2012 \$7,700,000 . 9659.60 2010 99 Milepoints: From: To: Total \$7,700,000 Purpose and Need: RELIABILITY / RECONSTRUCTION(O)

KENTUCKY TRANSPORTATION CABINET SIX YEAR HIGHWAY PLAN

Page: 12

06 JUL 2010 THRU FY - 2012

COUNTY	ITEM NO. & PARENT NO.	ROUTE	LENGTH	DESCRIPTION	FUND-

FY -

COUNTY	ITEM	NO. &	PARENT NO.	ROUTE	LENGTH	DESCRIPTION		FU	ND-SCHEDU	LING INFOR	MATION
ZVARIOUS	2010 99 <sub>-</sub> 9659.61 EB-9004			GARVEE BOND DEBT SERVICE FOR LOUISVILLE BRIDGES PROJECT. (JZ2-FD53 "NH" COMPONENT)		FUNDING	PHASE	YEAR	AMOUNT		
	2010	Pare 99	nt No.: _ 9659.61			Milepoints: From: To: Purpose and Need: RELIABILITY / RECONSTRUCTION(O)		NH	C Total	2012 I	\$9,400,000 \$9,400,000

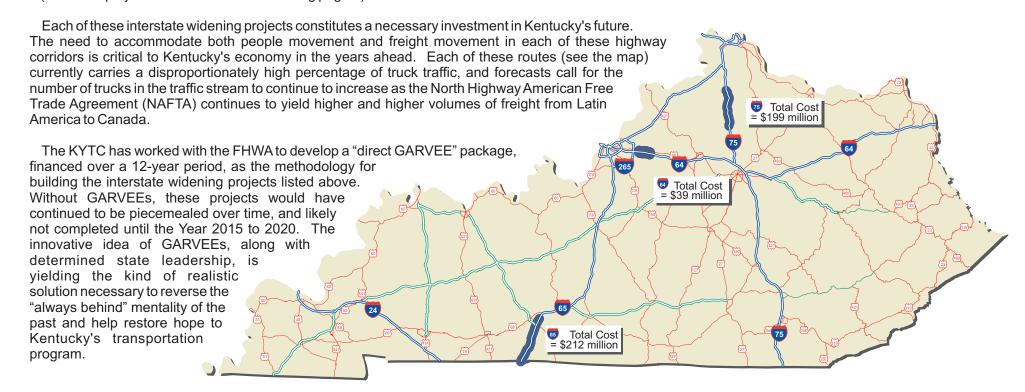
# APPENDIX A "GARVEE" Status

uring the 2005 and 2006 legislative sessions, the KYTC was provided enabling legislation and approval to pursue a specific group of interstate widening projects through \$440 million of innovative financing known as "Grant Anticipation Revenue Vehicles (GARVEEs)." This financing technique is permitted by federal law and involves the commitment of future federal-aid appropriations as leveraging for current year highway improvements. The primary benefit of such an arrangement is that major highway improvements can be purchased at today's prices and paid for with interest over a multi-year timeframe. The application of the GARVEE principle is very similar to home mortgage financing but is used to purchase major highway investments when "pay-as-you-go" is not the desirable course.

As permitted by the 2005 and 2006 General Assembly, the KYTC has let to construction the following major interstate widening projects:

- Interstate 65: Widen to six lanes from the Tennessee State line to Bowling Green (total cost \$212 million)
- Interstate 75: Widen to six lanes from the end of the current six-lane section in northern Scott County to the current six-lane section south of KY 22 in Grant County (total cost \$199 million)
- Interstate 64: Widen to six lanes from the Snyder Freeway in Jefferson County toward Shelbyville in Shelby County (total cost \$39 million)

(GARVEE projects are shown on the following pages.)



# LISTING OF AWARDED GARVEE BOND PROGRAM PROJECTS (AS OF JANUARY 25, 2010)

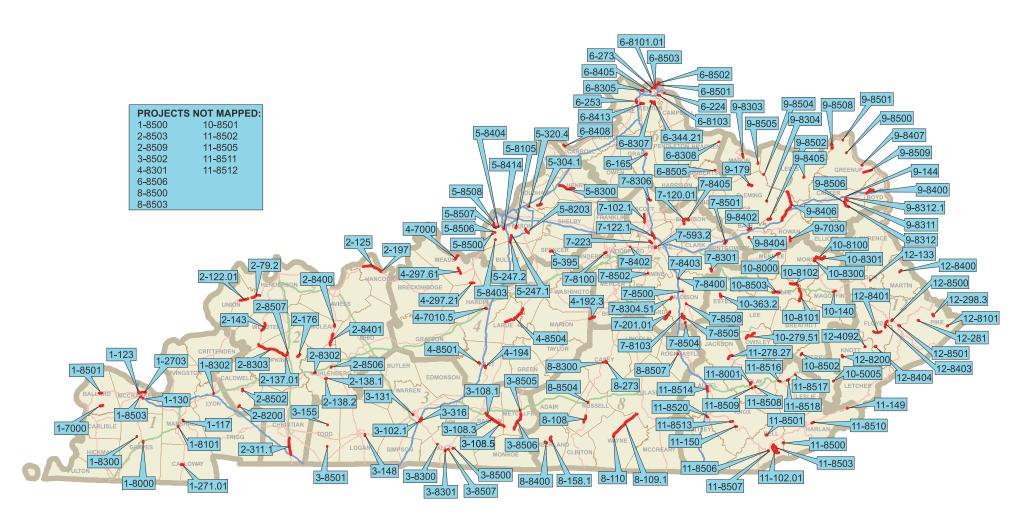
LETTING DATE	DIST ITEMNO	COUNTY	PREFIX ROUTENO	TYPE OF WORK	PROJECT DESCRIPTION	PHASE	FUND	AMOUNT
06-SEP-05	3 9.01	WARREN	I 65	MAJOR WIDENING(O)	TENN. STATE LINE- ELIZABETHTOWN; WIDEN I-65 TO 6-LANES FROM SIMS RD TO 1.53MI SOUTH OF THE BARREN RIVER BRIDGES INCLUDING INTERCHANGE AT WILLIAM H. NATCHER PARKWAY. (IM SHARE)(GARVEE)	С	JM1	31,074,548
11-MAY-06	3 10.15	SIMPSON	I 65	MAJOR WIDENING(O)	WIDEN I-65 TO 6 LANES FROM 0.23 MI SOUTH OF THE TENNESSEE STATE LINE TO 0.9 MI SOUTH OF THE KY-100 INTERCHANGE. (GARVEE-JM01 COMPONENT)	С	JM1	49,007,395
26-FEB-07	3 10.35	SIMPSON	1 65	MAJOR WIDENING(O)	WIDEN I-65 TO 6 LANES FROM 0.9 MI SOUTH OF KY-100 INTERCHANGE TO 1.07 MI SOUTH OF SALEM ROAD. (GARVEE-JM01 COMPONENT)	С	JM1	60,372,953
25-JUL-07	3 10.41	SIMPSON / WARREN	1 65	MAJOR WIDENING(O)	WIDEN I-65 TO 6 LANES FROM 1.07 MI SOUTH OF SALEM ROAD TO 0.14 MI NORTH OF KY-240. (GARVEE-JM01 COMPONENT)(2006BOPP)	С	JM1	42,075,769
19-NOV-07	3 10.51	WARREN	1 65	MAJOR WIDENING(O)	WIDEN I-65 TO 6 LANES FROM 0.14 MI NORTH OF KY-240 TO 0.14 MI NORTH OF SIMS ROAD. (GARVEE-JM01 COMPONENT)	С	JM1	29,399,070
30-JUN-05	6 72.06	GRANT	1 75	MAJOR WIDENING(O)	LEXINGTON-COVINGTON; FROM SOUTH OF KY-36 (MP 153.30) TO 0.8MI SOUTH OF KY-22 (MP 157.70). (CONSTRUCTION SECTION-1C) (NH SHARE) (INCLUDES MAINLINE PAVING OF I-75 THROUGH BARNES PIKE I-CHNG)(JM02)		JM2	25,825,000

## LISTING OF AWARDED GARVEE BOND PROGRAM PROJECTS (AS OF JANUARY 25, 2010)

LETTING DATE	DIST ITEMNO	COUNTY	PREFIX ROUTENO	TYPE OF WORK	PROJECT DESCRIPTION	PHASE	FUND	AMOUNT
03-NOV-06	6 72.14	GRANT	1 75	MAJOR WIDENING(O)	LEXINGTON-COVINGTON; FROM HEEKIN PIKE UNDERPASS, N TO 0.8MI S OF KY-36 (CONSTRUCTION SECTION-2A) (GARVEE-JM02 COMPONENT)	С	JM2	14,238,802
22-NOV-06	6 72.2	SCOTT	1 75	MAJOR WIDENING(O)	LEXINGTON-COVINGTON; FROM SOUTH OF POKEBERRY RD TO GRANT CO LINE. (SECTION-3) (GARVEE-JM02 COMPONENT)	С	JM2	56,955,101
05-OCT-07	6 72.16	GRANT	1 75	MAJOR WIDENING(O)	LEXINGTON-COVINGTON; FROM THE KEEFER ROAD UNDERPASS, N TO THE HEEKIN PIKE UNDERPASS. (CONSTRUCTION SECTION-2B) (GARVEE-JM02 COMPONENT)	С	JM2	64,613,537
05-OCT-07	6 72.18	GRANT	1 75	MAJOR WIDENING(O)	LEXINGTON-COVINGTON; FROM GRANT CO LINE TO THE KEEFER ROAD UNDERPASS. (CONSTRUCTION SECTION-2C) (GARVEE-JM02 COMPONENT)	С	JM2	37,126,842
29-Oct-09	5 65.20	JEFFERSON	1 64	MAJOR WIDENING(O)	WIDEN I-64 TO 6-LANES FROM 0.77 MILE WEST OF THE JEFFERSON/SHELBY COUNTY LINE TO JUST WEST OF THE EASTBOUND REST AREA.	С	JM3	39,238,234

#### APPENDIX B 2009 BOND PROGRAM "SPB" PROJECT STATUS

uring the 2009 legislative session, the KYTC was authorized to sell State Road Bonds in the amount of \$400 million to supplement state revenues dedicated to the state projects (SP) element of the Highway Plan. This was deemed necessary because the projects' costs contained in the Highway Plan exceeded revenue expectations by \$3 billion due to a failed effort to increase the state gas tax in the Year 2000. At this time, the KYTC has obligated \$125 million toward "SPB" projects as shown in the map below.



COUNTY	ITEM ID	PREFIX	ROUTE NO	SUFF LEN	GTH	BMP1	EMP1	TYPEWORK	PRECON DESCRIPTION	PHASE	FUND	YEAR	SYP AMOUNT	STAGE
ALLEN	3-8300	KY	1332	0	.1	5.806	5.906	, ,	REALIGN AND IMPROVE INTERSECTION OF KY-1332 WITH OLD US-231 (KY3241) IN ALLEN COUNTY OPPOSITE OF DRY RIDGE ROAD. (06CCN) (08CCR)	R	SPB	2009		AUTHORIZED
ALLEN	3-8300	KY	1332	0	.1	5.806	5.906	,	REALIGN AND IMPROVE INTERSECTION OF KY-1332 WITH OLD US-231 (KY3241) IN ALLEN COUNTY OPPOSITE OF DRY RIDGE ROAD. (06CCN) (08CCR)	U	SPB	2009	90,000	AUTHORIZED
ALLEN	3-8300	KY	1332	0	.1	5.806	5.906	, ,	REALIGN AND IMPROVE INTERSECTION OF KY-1332 WITH OLD US-231 (KY3241) IN ALLEN COUNTY OPPOSITE OF DRY RIDGE ROAD. (06CCN) (08CCR)	С	SPB	2009	280,000	ESTIMATED
ALLEN	3-8301	US	31	E 0	.4	7.415	7.85		CONSTRUCT A TWO WAY LEFT TURN LANE ON US-31E FROM KY- 100 TO THE EXISTING ALLEN CO. PRIMARY CENTER ENTRANCE AND WIDEN OLIVER ST TO THREE LANES FOR THE ALLEN COUNTY INTERMEDIATE CENTER ENTRANCE TO US-31E. (06CCN) (08CCR)	С	SPB	2009	280,000	AUTHORIZED
ALLEN	3-8500	KY	98					SAFETY-HAZARD ELIM(P)	RECONSTRUCT CURVE AT BAYS FORK (08CCN)	D	SPB	2009	100,000	AUTHORIZED
ALLEN	3-8500	KY	98						RECONSTRUCT CURVE AT BAYS FORK. (08CCN)	R	SPB	2009	375,000	ESTIMATED
ALLEN	3-8500	KY	98					SAFETY-HAZARD ELIM	RECONSTRUCT CURVE AT BAYS FORK. (08CCN)	U	SPB	2009	375,000	ESTIMATED
ALLEN	3-8500	KY	98					SAFETY-HAZARD ELIM	RECONSTRUCT CURVE AT BAYS FORK. (08CCN)	С	SPB	2009	700,000	ESTIMATED
ALLEN	3-8502								INDUSTRIAL PARK ACCESS ROADS. (08CCN)	С	SPB	2009	450,000	AUTHORIZED
ALLEN	3-8507	CS	1105			0.151	0.251	RELOCATION(O)	REALIGN WOOD STREET TO INTERSECT WITH KY 100 AND IMPROVE WOOD STREET UP TO.10 MILE FROM THE INTERSECTION TO PROVIDE BETTER ACCESS FOR TRUCKS TO BUSINESS PROPERTIES WITHIN THE COUNTY. (08CCN)	D	SPB	2009	50,000	AUTHORIZED

COUNTY	ITEM ID	PREFIX	ROUTE NO	SUFF	LENGTH	BMP1	EMP1	TYPEWORK	PRECON DESCRIPTION	PHASE	FUND	YEAR	SYP AMOUNT	STAGE
ALLEN	3-8507	CS	1105			0.151	0.251	RELOCATION(O)	REALIGN WOOD STREET TO INTERSECT WITH KY 100 AND IMPROVE WOOD STREET UP TO.10 MILE FROM THE INTERSECTION TO PROVIDE BETTER ACCESS FOR TRUCKS TO BUSINESS PROPERTIES WITHIN THE COUNTY. (08CCN)	R	SPB	2009	60,000	ESTIMATED
ALLEN	3-8507		1105			0.151		RELOCATION(O)	REALIGN WOOD STREET TO INTERSECT WITH KY 100 AND IMPROVE WOOD STREET UP TO.10 MILE FROM THE INTERSECTION TO PROVIDE BETTER ACCESS FOR TRUCKS TO BUSINESS PROPERTIES WITHIN THE COUNTY. (08CCN)	U	SPB	2009	60,000	ESTIMATED
ALLEN	3-8507	CS	1105			0.151		RELOCATION(O)	REALIGN WOOD STREET TO INTERSECT WITH KY 100 AND IMPROVE WOOD STREET UP TO.10 MILE FROM THE INTERSECTION TO PROVIDE BETTER ACCESS FOR TRUCKS TO BUSINESS PROPERTIES WITHIN THE COUNTY. (08CCN)	С	SPB	2009	275,000	ESTIMATED
ANDERSON	7-8100	US			0.9			SAFETY(P)	WIDENING AND IMPROVEMENTS ON US-62 FROM 0.103 MILE WEST OF THE NEW SCHOOL ENTRANCE/WESTWOOD ESTATES TO 0.095 MILE EAST OF US-127B (LAWRENCEBURG BYPASS). (02CCN)(04CCN)(08CCR)	D	SPB	2009		AUTHORIZED
ANDERSON	7-8100	US	62		0.9	17.251	18.167	SAFETY(P)	WIDENING AND IMPROVEMENTS ON US-62 FROM 0.103 MILE WEST OF THE NEW SCHOOL ENTRANCE/WESTWOOD ESTATES TO 0.095 MILE EAST OF US-127B (LAWRENCEBURG BYPASS). (02CCN)(04CCN)(08CCR)	R	SPB	2009	1,200,000	ESTIMATED

COUNTY	ITEM ID	PREFIX	ROUTE NO	SUFF LENGTH	BMP1	EMP1	TYPEWORK	PRECON DESCRIPTION	PHASE	FUND	YEAR	SYP AMOUNT	STAGE
ANDERSON	7-8100	US	62	0.9			SAFETY(P)	WIDENING AND IMPROVEMENTS ON US-62 FROM 0.103 MILE WEST OF THE NEW SCHOOL ENTRANCE/WESTWOOD ESTATES TO 0.095 MILE EAST OF US-127B (LAWRENCEBURG BYPASS). (02CCN)(04CCN)(08CCR)	U	SPB	2009	1,700,000	ESTIMATED
ANDERSON	7-8100	US	62	0.9	17.251	18.167	SAFETY(P)	WIDENING AND IMPROVEMENTS ON US-62 FROM 0.103 MILE WEST OF THE NEW SCHOOL ENTRANCE/WESTWOOD ESTATES TO 0.095 MILE EAST OF US-127B (LAWRENCEBURG BYPASS). (02CCN)(04CCN)(08CCR)	O	SPB	2009	2,260,000	ESTIMATED
BALLARD	1-7000	KY	286		4.9	6.389	RECONSTRUCTION(O)	STRAIGHTEN TWO CURVES ON KY 286 FIVE MILES EAST OF WICKLIFFE (98CCN)(00CCR)(08CCR)	С	SPB	2009	4,870,000	ESTIMATED
BALLARD	1-8501	US	60		9.87		SAFETY-HAZARD ELIM(P)	RECONSTRUCT TURN LANE AT BALLARD COUNTY HIGH SCHOOL. (08CCN)	D	SPB	2009		AUTHORIZED
BALLARD	1-8501	US	60		9.87	10.03	SAFETY-HAZARD ELIM	RECONSTRUCT TURN LANE AT BALLARD COUNTY HIGH SCHOOL. (08CCN)	С	SPB	2009	1,900,000	ESTIMATED
BARREN	3-108.1	KY	90	2.65	11.131	13.978	SPOT IMPROVEMENTS	PRIORITY SECTION 1: RECONSTRUCT KY-90 EAST OF GLASGOW FROM THE LOUIE B. NUNN PARKWAY TO APPROX. 0.57 MILE EAST OF KY-2198 (LICK BRANCH ROAD). (2002BOPC)(06CCR)(08CCR)	R	SPB	2009	2,500,000	AUTHORIZED
BARREN	3-108.1	КҮ	90	2.65	11.131	13.978	SPOT IMPROVEMENTS		U	SPB	2009	2,600,000	AUTHORIZED

COUNTY	ITEM ID	PREFIX	ROUTE NO	SUFF LE	ENGTH	BMP1	EMP1	TYPEWORK	PRECON DESCRIPTION	PHASE	FUND	YEAR	SYP AMOUNT	STAGE
BARREN	3-108.3	КҮ	90		4.41	13.978	18.413		PRIORITY SECTION 2: RECONSTRUCT KY-90 EAST OF GLASGOW FROM APPROX. 0.57 MILE EAST OF KY-2198 (LICK BRANCH ROAD) TO APPROX. 0.38 MILE EAST OF KY-839. (2002BOPC)(08CCR)	R	SPB	2009	2,000,000	ESTIMATED
BARREN	3-108.3		90		4.41				RECONSTRUCT KY-90 EAST OF GLASGOW FROM APPROX. 0.57 MILE EAST OF KY-2198 (LICK BRANCH ROAD) TO APPROX. 0.38 MILE EAST OF KY-839. (2002BOPC)(08CCR)	U	SPB	2009	2,600,000	ESTIMATED
BARREN	3-108.5	KY	90		3.59	18.413	22.022		PRIORITY SECTION 3: RECONSTRUCT KY-90 EAST OF GLASGOW FROM APPROX. 0.38 MILE EAST OF KY-839 TO THE METCALFE COUNTY LINE. (2002BOPC)(08CCR)	R	SPB	2009	1,330,000	ESTIMATED
BARREN	3-108.5	KY	90		3.59	18.413	22.022		PRIORITY SECTION 3: RECONSTRUCT KY-90 EAST OF GLASGOW FROM APPROX. 0.38 MILE EAST OF KY-839 TO THE METCALFE COUNTY LINE. (2002BOPC)(08CCR)	U	SPB	2009	1,630,000	ESTIMATED
BATH	9-8402	KY	111		1.9	0		, ,	STUDY FOR RECONSTRUCTION FROM US-60 IN OWINGSVILLE NORTH TO PRICKLY ASH ROAD. (08CCN)	Р	SPB	2009	100,000	ESTIMATED
BATH	9-8404	KY	965		0.1	7.147	7.247		RECONSTRUCT CURVE AT .8 MILE SOUTH OF KY-36. (08CCN)	D	SPB	2009	77,000	ESTIMATED
BATH	9-8404	KY	965		0.1	7.147	7.247		RECONSTRUCT CURVE AT .8 MILE SOUTH OF KY-36. (08CCN)	R	SPB	2009	196,000	ESTIMATED
BELL	11-102.01				0.5			NEW ROUTE(O)	CONSTRUCT ROADWAY APPROACHES FROM 1.1 MILES EAST OF US-119 TO THE ASHER INDUSTRIAL SITE. (04CCN)(06CCR)(2006BOPP)(08CC R)	R	SPB	2009	30,000	ESTIMATED

								, 10 0. 0, 11 0, 11 1	2, 20.0					
COUNTY	ITEM ID	PREFIX	ROUTE NO	SUFF	LENGTH	BMP1	EMP1	TYPEWORK	PRECON DESCRIPTION	PHASE	FUND	YEAR	SYP AMOUNT	STAGE
BELL	11-102.01				0.5			NEW ROUTE(O)	CONSTRUCT ROADWAY APPROACHES FROM 1.1 MILES EAST OF US-119 TO THE ASHER INDUSTRIAL SITE. (04CCN)(06CCR)(2006BOPP)(08CC R)	U	SPB	2009	60,000	ESTIMATED
BELL	11-102.01				0.5				CONSTRUCT ROADWAY APPROACHES FROM 1.1 MILES EAST OF US-119 TO THE ASHER INDUSTRIAL SITE. (04CCN)(06CCR)(2006BOPP)(08CC R)	С	SPB	2009	8,430,000	ESTIMATED
BELL	11-8500		72			2			ERECT GUARDRAIL ON ALVA ROAD FROM MP 2.0 TO MP 2.725 AT VARIOUS LOCATIONS. APPROXIMATELY 2,000 LINEAR FEET. (08CCN)	С	SPB	2009	13,400	AWARDED
BELL	11-8501	KY	66			5.66	6.249	GUARDRAIL REPLCMN	ERECT GUARDRAIL ON MANCHESTER ROAD FROM MP 5.66 TO MP 6.249 AT TWO LOCATIONS, APPROXIMATELY 1500 LINEAR FEET. (08CCN)	С	SPB	2009	10,000	AWARDED
BELL	11-8502	KY	441						ERECT GUARDRAIL AT THE KY 441 BELTLINE IN MIDDLESBORO FROM MP 2.55 TO MP 23.389 AT VARIOUS LOCATIONS, APPROXIMATELY 1500 LINEAR FEET. (08CCN)	С	SPB	2009	10,000	AWARDED
BELL	11-8503		987			6.837	13.827	GUARDRAIL REPLCMN	ERECT GUARDRAIL ON KY 987 ON BROWNIES CREEK ROAD FROM MP 6.837 TO MP 13.827 AT VARIOUS LOCATIONS, APPROXIMATELY 6,200 LINEAR FEET. (08CCN)	С	SPB	2009	41,600	AWARDED
BELL	11-8505	KÝ	1534						SPOT IMPROVEMENTS SHIFTING THE EXISTING CENTERLINE ALLOWING PROPER CLEARANCE FOR GUARDRAIL. OVERLAY PAVEMENT THROUGHTOUT THE PROJECT. PROVIDE MINOR DITCH IMPROVEMENTS AND REMOVE OBSTRUCTIONS FROM THE CLEAR ZONE. (08CCN)	D	SPB	2009	200,000	AUTHORIZED

COUNTY	ITEM ID	PREFIX	ROUTE	SUFF	LENGTH	BMP1	EMP1	TYPEWORK	PRECON DESCRIPTION	PHASE	FUND	YEAR	SYP	STAGE
BELL	11-8505		NO 1534						SPOT IMPROVEMENTS SHIFTING	R	SPB		AMOUNT 100,000	ESTIMATED
	11 3000		1901						THE EXISTING CENTERLINE ALLOWING PROPER CLEARANCE FOR GUARDRAIL. OVERLAY PAVEMENT THROUGHTOUT THE PROJECT. PROVIDE MINOR DITCH IMPROVEMENTS AND REMOVE OBSTRUCTIONS FROM THE CLEAR ZONE. (08CCN)		0. 1	2000	100,000	2011111112
BELL	11-8505	КҮ	1534					SPOT IMPROVEMENTS	SPOT IMPROVEMENTS SHIFTING THE EXISTING CENTERLINE ALLOWING PROPER CLEARANCE FOR GUARDRAIL. OVERLAY PAVEMENT THROUGHTOUT THE PROJECT. PROVIDE MINOR DITCH IMPROVEMENTS AND REMOVE OBSTRUCTIONS FROM THE CLEAR ZONE. (08CCN)	O	SPB	2009	100,000	ESTIMATED
BELL	11-8505	КҮ	1534						SPOT IMPROVEMENTS SHIFTING THE EXISTING CENTERLINE ALLOWING PROPER CLEARANCE FOR GUARDRAIL. OVERLAY PAVEMENT THROUGHTOUT THE PROJECT. PROVIDE MINOR DITCH IMPROVEMENTS AND REMOVE OBSTRUCTIONS FROM THE CLEAR ZONE. (08CCN)	С	SPB	2009	976,000	ESTIMATED
BELL	11-8506	KY	1534			4	4.108		REMOVE MATERIAL TO IMPROVE SIGHT DISTANCE AND SAFETY AT MP 4.108	С	SPB	2009	20,000	AUTHORIZED
BELL	11-8507		1534			5.7	5.84	SAFETY-RR SEPARATN(P)	CONSTRUCT ROADWAY ON RAILROAD RIGHT OF WAY AND CONSTRUCT A NEW RAILROAD CROSSING AT THE END OF THE CUMBERLAND RIVER BRIDGE. (08CCN)	D	SPB	2009	10,000	ESTIMATED
BELL	11-8507	KY	1534			5.7	5.84	SAFETY-RR SEPARATI	CONSTRUCT ROADWAY ON RAILROAD RIGHT OF WAY AND CONSTRUCT A NEW RAILROAD CROSSING AT THE END OF THE CUMBERLAND RIVER BRIDGE. (08CCN)	R	SPB	2009	20,000	ESTIMATED

COUNTY	ITEM ID	PREFIX	ROUTE NO	SUFF	LENGTH	BMP1	EMP1	TYPEWORK	PRECON DESCRIPTION	PHASE	FUND	YEAR	SYP AMOUNT	STAGE
BELL	11-8507	KY	1534			5.7	5.84		CONSTRUCT ROADWAY ON RAILROAD RIGHT OF WAY AND CONSTRUCT A NEW RAILROAD CROSSING AT THE END OF THE CUMBERLAND RIVER BRIDGE. (08CCN)	U	SPB	2009	10,000	ESTIMATED
BELL	11-8507	KY	1534			5.7	5.84		CONSTRUCT ROADWAY ON RAILROAD RIGHT OF WAY AND CONSTRUCT A NEW RAILROAD CROSSING AT THE END OF THE CUMBERLAND RIVER BRIDGE. (08CCN)	С	SPB	2009	190,000	ESTIMATED
BOONE	6-253		3157		1.5	0	1.52	IMPROVEMENTS(O)	MALL ROAD IMPROVEMENTS. (08CCR)	D	SPB	2009		AUTHORIZED
BOONE	6-253	KY	3157		1.5	0	1.52	SPOT IMPROVEMENTS	MALL ROAD IMPROVEMENTS. (08CCR)	С	SPB	2009	13,000,000	AUTHORIZED
BOONE	6-8413	KY	1829		1.9	1.5	1.93	,	WIDEN INDUSTRIAL ROAD (KY- 1829) FROM US-42 IN FLORENCE TO TURKEYFOOT ROAD. (FUNDS TRANSFERRED FROM 6- 300.00)(TO BE ADMINISTERED BY BOONE COUNTY AS PER AGREEMENT)(2002BOP) (08CCN)	O	SPB	2009	8,150,000	ESTIMATED
BOURBON	7-120.01							<i>、,</i>	BOURBON COUNTY INDUSTRIAL PARK ACCESS ROAD. (SPECIAL FEDERAL APPROPRIATION OF "KYD" FUNDS REQUIRED: FUNDS NOT CURRENTLY AVAILABLE)(06CCN)(08CCR)	С	SPB	2009	1,000,000	AUTHORIZED
BOURBON	7-8405	US	68		6.1	2.36	8.5		UPGRADE AND IMPROVE SECTIONS OF US-68 WHICH SHALL BE LIMITED TO SECTIONS WHICH HAVE EXISTING APPROVED RIGHT-OF-WAYS. (08CCN)	D	SPB	2009		AUTHORIZED
BOURBON	7-8405	US	68		6.1	2.36	8.5		UPGRADE AND IMPROVE SECTIONS OF US-68 WHICH SHALL BE LIMITED TO SECTIONS WHICH HAVE EXISTING APPROVED RIGHT-OF-WAYS. (08CCN)	С	SPB	2009	11,000,000	ESTIMATED

COLINITY	ITEM ID	DDEELV	POLITE	CLIEE	LENCTH	DMD4	EMD4	TYPEWORK	DDECON DECORIDATION	DLIACE	FLIND	VEAD	CVD	CTACE
COUNTY	HEMID	PREFIX	NO	SUFF	LENGTH	BIMPT	EMP1	TYPEWORK	PRECON DESCRIPTION	PHASE	FUND	YEAR	SYP AMOUNT	STAGE
BOYD	9-8400	US	60		3.8	0.2	4.02	CONGESTION MITIGTN(O)	US 60 FROM I-64 AT INTERCHANGE 181 (MP 0.2) EXTENDING NORTHERLY TO THE KY 180 (MP 4.02) INTERSECTION AT CANNONSBURG CONSISTING OF 4 DRIVING LANES WITH WIDE, DGA SHOULDERS. (08CCN)	D	SPB	2009		AUTHORIZED
BOYD	9-8400	US	60		3.8	0.2	4.02	CONGESTION MITIGTN	US 60 FROM I-64 AT INTERCHANGE 181 (MP 0.2) EXTENDING NORTHERLY TO THE KY 180 (MP 4.02) INTERSECTION AT CANNONSBURG CONSISTING OF 4 DRIVING LANES WITH WIDE, DGA SHOULDERS. (08CCN)	R	SPB	2009	4,700,000	ESTIMATED
BRACKEN	6-8308	КҮ	9			3.1	3.2	RECONSTRUCTION(O)	RECONSTRUCT KY-9/AA HIGHWAY INCLUDING GILLESPIE ROAD ADJACENT TO THE BRACKEN COUNTY INDUSTRIAL PARK AND THE EAST AND WEST ENTRANCES TO THE INDUSTRIAL PARK. (06CCN)(08CCR)	R	SPB	2009	60,000	ESTIMATED
BRACKEN	6-8308	КҮ	9			3.1	3.2	RECONSTRUCTION(O)	RECONSTRUCT KY-9/AA HIGHWAY INCLUDING GILLESPIE ROAD ADJACENT TO THE BRACKEN COUNTY INDUSTRIAL PARK AND THE EAST AND WEST ENTRANCES TO THE INDUSTRIAL PARK. (06CCN)(08CCR)	U	SPB	2009	60,000	ESTIMATED
BRACKEN	6-8308	КҮ	9			3.1	3.2	RECONSTRUCTION(O)	RECONSTRUCT KY-9/AA HIGHWAY INCLUDING GILLESPIE ROAD ADJACENT TO THE BRACKEN COUNTY INDUSTRIAL PARK AND THE EAST AND WEST ENTRANCES TO THE INDUSTRIAL PARK. (06CCN)(08CCR)	С	SPB	2009	980,000	ESTIMATED
BRECKINRIDGE	4-8301	KY	86					SPOT IMPROVEMENTS	SPOT IMPROVEMENTS ON KY-86. (06CCN)(08CCR)	Р	SPB	2009	250,000	ESTIMATED

COUNTY	ITEM ID	DDEEIY	POLITE	SUFF LEN	JCTL	DMD1	EMD1	TYPEWORK	PRECON DESCRIPTION	DHASE	ELIND	YEAR	SYP	STAGE
COUNTY	IILWID	FRLIA	NO	SUFF LEI	NGIN	DIVIFI	CIVIFI	TTPEWORK	FRECON DESCRIPTION	FIIAGL	FUND	IEAR	AMOUNT	STAGE
BRECKINRIDGE	4-8301	KY							SPOT IMPROVEMENTS ON KY-86. (06CCN)(08CCR)	С	SPB	2009	1,000,000	ESTIMATED
CALDWELL	2-8200		139		0.1	5.513		REPLACEMENT(P)	REPLACE BRIDGE OVER DRY CREEK AT MP 5.513 (BRIDGE # BOOO35). (04CCN)(FUNDING CHANGED TO 'SP' DUE TO NOT QUALIFYING FOR FEDERAL-AID BRIDGE REPLACEMENT FUNDS)(SR-67.5)(08CCR)	R	SPB	2009		AUTHORIZED
CALDWELL	2-8200	KY	139		0.1	5.513	5.525		REPLACE BRIDGE OVER DRY CREEK AT MP 5.513 (BRIDGE # BOOO35). (04CCN)(FUNDING CHANGED TO 'SP' DUE TO NOT QUALIFYING FOR FEDERAL-AID BRIDGE REPLACEMENT FUNDS)(SR-67.5)(08CCR)	С	SPB	2009	260,000	ESTIMATED
CALDWELL	2-8502	KY	91					RELOCATION(O)	REALIGN FOOT OF EAGLE STREET (APPROXIMATELY 125 FEET) TO INSERTION WITH HOPKINSVILLE STREET THROUGH RECENTLY VACATED PROPERTY AT EASTERN BEGINNING OF PRINCETON BUSINESS DISTRICT. (08CCN)	D	SPB	2009	100,000	ESTIMATED
CALLOWAY	1-271.01	KY	121	0	.75	14.075	15.133	,	5-LANE KY-121 FROM US-641 TO COLDWATER ROAD IN MURRAY. (SEE 1-271.10 & 1-271.20 FOR C PHASE)(2008BOPP)(08CCR)	D	SPB	2009		AUTHORIZED
CALLOWAY	1-271.01		121	0	.75			,	5-LANE KY-121 FROM US-641 TO COLDWATER ROAD IN MURRAY. (SEE 1-271.10 & 1-271.20 FOR C PHASE)(2008BOPP)(08CCR)	R	SPB	2009		AUTHORIZED
CALLOWAY	1-271.01		121	0	.75	14.075		,	5-LANE KY-121 FROM US-641 TO COLDWATER ROAD IN MURRAY. (SEE 1-271.10 & 1-271.20 FOR C PHASE)(2008BOPP)(08CCR)	O	SPB	2009		REESTIMATED
CAMPBELL	6-224	KY	8		0.1	8.978	9.215	SAFETY(P)	PROVIDE TURN LANE ON KY-8 AT KY-1998 EAST OF FT. THOMAS. (06CCR)(08CCR)	R	SPB	2009	208,000	AUTHORIZED
CAMPBELL	6-224	KY			0.1	8.978			PROVIDE TURN LANE ON KY-8 AT KY-1998 EAST OF FT. THOMAS. (06CCR)(08CCR)	U	SPB	2009	208,000	AUTHORIZED
CAMPBELL	6-224	KY	8	(	0.1	8.978	9.215	SAFETY(P)	PROVIDE TURN LANE ON KY-8 AT KY-1998 EAST OF FT. THOMAS. (06CCR)(08CCR)	С	SPB	2009	2,170,000	ESTIMATED

COUNTY	ITEM ID	PREFIX	ROUTE NO	SUFF	LENGTH	BMP1	EMP1	TYPEWORK	PRECON DESCRIPTION	PHASE	FUND	YEAR	SYP AMOUNT	STAGE
CAMPBELL	6-8101.01	KY	9					, ,	KY-9 RECONSTRUCTION ALONG A NEW ROUTE FROM MP 21.643 TO KY-8 NEAR THE 4TH STREET BRIDGE. (02CCN)(2004BOPC)(08CCR)	U	SPB	2010	5,200,000	ESTIMATED
CAMPBELL	6-8103	KY	2345		0.65	0.615	1.263	,	RECONSTRUCT KY-2345 (JOHN'S HILL ROAD) FROM MP 0.615 TO MP 1.263 INCLUDING REROUTING UNIVERSITY DRIVE FROM NUNN DRIVE TO KY-2345. (02CCN)(2006BOPP)(08CCR)	R	SPB	2009	2,260,000	AUTHORIZED
CAMPBELL	6-8103		2345		0.65	0.615		<i>、,</i>	RECONSTRUCT KY-2345 (JOHN'S HILL ROAD) FROM MP 0.615 TO MP 1.263 INCLUDING REROUTING UNIVERSITY DRIVE FROM NUNN DRIVE TO KY-2345. (02CCN)(2006BOPP)(08CCR)	D	SPB	2009	,	AUTHORIZED
CAMPBELL	6-8103	KY	2345		0.65	0.615	1.263	,	RECONSTRUCT KY-2345 (JOHN'S HILL ROAD) FROM MP 0.615 TO MP 1.263 INCLUDING REROUTING UNIVERSITY DRIVE FROM NUNN DRIVE TO KY-2345. (02CCN)(2006BOPP)(08CCR)	С	SPB	2009	5,000,000	ESTIMATED
CAMPBELL	6-8501	CS	2046			0	0.529	PAVEMENT REHAB-PR	PAVEMENT REHAB ON COVERT RUN STREET IN BELLEVUE. (08CCN)	O	SPB	2009	350,000	AUTHORIZED
CAMPBELL	6-8502							, ,	RESURFACE THIRD AVENUE, DAYTON PIKE (TO FORT THOMAS CITY LIMITS), BELMONT STREET AND VINE STREET. (08CCN)	С	SPB	2009	150,000	AUTHORIZED
CAMPBELL	6-8503							SAFETY(P)	REPAVE AND IMPROVE CURBING ON LINDEN AVENUE IN SOUTHGATE. (08CCN)	O	SPB	2009	400,000	AUTHORIZED
CARROLL	6-8408	KY			0.04	4.952		SAFETY(P)	REPLACE THE BRIDGE AND APPROACH ON KY-36 OVER LOCUST CREEK. (08HCN)	D	SPB	2009	650,000	ESTIMATED
CARROLL	6-8408	KY			0.04	4.952		SAFETY(P)	REPLACE THE BRIDGE AND APPROACH ON KY-36 OVER LOCUST CREEK. (08HCN)	R	SPB	2009	200,000	ESTIMATED
CARROLL	6-8408	KY	36		0.04	4.952	4.992	SAFETY(P)	REPLACE THE BRIDGE AND APPROACH ON KY-36 OVER LOCUST CREEK. (08HCN)	U	SPB	2009	350,000	ESTIMATED

COUNTY	ITEM ID	PREFIX	ROUTE NO	SUFF LENGTH	BMP1	EMP1	TYPEWORK	PRECON DESCRIPTION	PHASE	FUND	YEAR	SYP AMOUNT	STAGE
CARROLL	6-8408	KY	36	0.04	4.952	4.992	SAFETY(P)	REPLACE THE BRIDGE AND APPROACH ON KY-36 OVER LOCUST CREEK. (08HCN)	С	SPB	2009	3,500,000	ESTIMATED
CARTER	9-144	KY		0.98	10.318	10.865	MAJOR WIDENING(O)	KY1/7 (CAROL MALONE BLVD.) WIDENING FROM LITTLE SANDY RIVER BRIDGE TO ACADEMIC PARKWAY. (08CCR)	С	SPB	2009	2,600,000	ESTIMATED
CARTER	9-8311	KY			10.08		SAFETY(P)	SAFETY IMPROVEMENTS AT THE EAST CARTER HIGH SCHOOL. (06CCN)(08CCR)	R	SPB	2009	110,000	ESTIMATED
CARTER	9-8311	KY			10.08		SAFETY(P)	SAFETY IMPROVEMENTS AT THE EAST CARTER HIGH SCHOOL. (06CCN)(08CCR)	U	SPB	2009	110,000	ESTIMATED
CARTER	9-8311	KY			10.08		SAFETY(P)	SAFETY IMPROVEMENTS AT THE EAST CARTER HIGH SCHOOL. (06CCN)(08CCR)	С	SPB	2009	820,000	ESTIMATED
CARTER	9-8312		773	3.4	0.1	3.505	SAFETY(P)	SAFETY IMPROVEMENTS TO KY- 773 FROM KY-7 TO KY-1. (06CCN)(08CCR)	D	SPB	2009	1,040,000	AUTHORIZED
CARTER	9-8312.1	KY	773	0.1	0	0.1	SAFETY(P)	SAFETY IMPROVEMENTS TO KY- 773 AT KY-7: ADD LEFT-TURN LANE AND IMPROVE SIGHT DISTANCE ON KY-7. (06CCN)(2006BOPC)(08CCR)	D	SPB	2009	150,000	AUTHORIZED
CARTER	9-8312.1	KY	773	0.1	0	0.1	SAFETY(P)	SAFETY IMPROVEMENTS TO KY- 773 AT KY-7: ADD LEFT-TURN LANE AND IMPROVE SIGHT DISTANCE ON KY-7. (06CCN)(2006BOPC)(08CCR)	R	SPB	2009	50,000	ESTIMATED
CARTER	9-8312.1	KY	773	0.1	0	0.1	SAFETY(P)	SAFETY IMPROVEMENTS TO KY- 773 AT KY-7: ADD LEFT-TURN LANE AND IMPROVE SIGHT DISTANCE ON KY-7. (06CCN)(2006BOPC)(08CCR)	C	SPB	2009	50,000	ESTIMATED
CARTER	9-8312.1	KY	773	0.1	0	0.1	SAFETY(P)	SAFETY IMPROVEMENTS TO KY- 773 AT KY-7: ADD LEFT-TURN LANE AND IMPROVE SIGHT DISTANCE ON KY-7. (06CCN)(2006BOPC)(08CCR)	С	SPB	2009	500,000	ESTIMATED
CARTER	9-8506	KY	773		1	1.3	DESIGN ENGINEERING(O)	DESIGN BRIDGES IN CONJUNCTION WITH PROJECT 9- 8312. (08CCN)	D	SPB	2009	600,000	AUTHORIZED

COUNTY	ITEM ID	PREFIX	ROUTE NO	SUFF	LENGTH	BMP1	EMP1	TYPEWORK	PRECON DESCRIPTION	PHASE	FUND	YEAR	SYP	STAGE
CASEY	8-273	KY	1649		1	0	1	SAFETY(P)	CORRECT HORIZONTAL CURVATURE AND IMPROVE VERTICAL GRADE ON KY-1649 FROM KY-70, SOUTHEAST 1.0 MILE. (04CCR)(06CCR)(08CCR)	D	SPB	2009	AMOUNT	AUTHORIZED
CASEY	8-273	KY	1649		1	0	1	SAFETY(P)	CORRECT HORIZONTAL CURVATURE AND IMPROVE VERTICAL GRADE ON KY-1649 FROM KY-70, SOUTHEAST 1.0 MILE. (04CCR)(06CCR)(08CCR)	R	SPB	2009	580,000	AUTHORIZED
CASEY	8-273		1649		1	0	1	SAFETY(P)	CORRECT HORIZONTAL CURVATURE AND IMPROVE VERTICAL GRADE ON KY-1649 FROM KY-70, SOUTHEAST 1.0 MILE. (04CCR)(06CCR)(08CCR)	U	SPB	2009	370,000	AUTHORIZED
CASEY	8-273	KY	1649		1	0	1	SAFETY(P)	CORRECT HORIZONTAL CURVATURE AND IMPROVE VERTICAL GRADE ON KY-1649 FROM KY-70, SOUTHEAST 1.0 MILE. (04CCR)(06CCR)(08CCR)	С	SPB	2009	5,980,000	ESTIMATED
CASEY	8-8300	US	127		0.1	13.1	13.2	MINOR WIDENING(O)	CONSTRUCT TURNING LANE IN FRONT OF THE NEW AG EXPO CENTER. (06CCN)(08CCR)	R	SPB	2009	160,000	ESTIMATED
CASEY	8-8300	US	127		0.1	13.1	13.2	MINOR WIDENING(O)	CONSTRUCT TURNING LANE IN FRONT OF THE NEW AG EXPO CENTER. (06CCN)(08CCR)	U	SPB	2009	320,000	ESTIMATED
CASEY	8-8300	US	127		0.1	13.1	13.2	MINOR WIDENING(O)	CONSTRUCT TURNING LÂNE IN FRONT OF THE NEW AG EXPO CENTER. (06CCN)(08CCR)	С	SPB	2009	260,000	ESTIMATED
CHRISTIAN	2-311.1	US		A	7.8	4.427		SAFETY(P)	MODERNIZE US-41A FROM I-24 TO LOVERS LANE BY ADDING SHOULDERS AND TURN LANES. (PRIORITY SECTION)(08CCR)	R	SPB	2009	2,210,000	ESTIMATED
CHRISTIAN	2-311.1	US	41	A	7.8	4.427	12.157	SAFETY(P)	MODERNIZE US-41A FROM I-24 TO LOVERS LANE BY ADDING SHOULDERS AND TURN LANES. (PRIORITY SECTION)(08CCR)	U	SPB	2009	7,670,000	ESTIMATED
CHRISTIAN	2-8503	KY	189					SAFETY-HAZARD ELIM(P)	STABILIZE KY-189 FOR 3 MILES NEAR MORMON CHURCH. (08CCN)	D	SPB	2009	150,000	ESTIMATED
CHRISTIAN	2-8509							NEW ROUTE(O)	EXTEND MURRAY STATE UNIVERSITY'S JAMES E. BRUCE CONVENTION CENTER DRIVE. (08CCN)	С	SPB	2009	373,000	ESTIMATED

									-,					
COUNTY	ITEM ID	PREFIX	ROUTE NO	SUFF	LENGTH	BMP1	EMP1	TYPEWORK	PRECON DESCRIPTION	PHASE	FUND	YEAR	SYP AMOUNT	STAGE
CLARK	7-8301		89			5.02			WIDEN KY-89 WINCHESTER- IRVINE ROAD: SECTION FOUR FROM MILEPOST 5.02 TO MILEPOST 6.53. (06CCN)(08CCR)	R	SPB	2009		AUTHORIZED
CLARK	7-8301	KY				5.02		-(-,	WIDEN KY-89 WINCHESTER- IRVINE ROAD: SECTION FOUR FROM MILEPOST 5.02 TO MILEPOST 6.53. (06CCN)(08CCR)	U	SPB	2009	870,000	ESTIMATED
CLAY	11-8001		2432		1.23	0.351		,	RECONSTRUCT KY-2432 FROM SECOND STREET IN EAST MANCHESTER NORTH TO THE LEFT FORK OF COAL HOLLOW ROAD (MP 1.58) (00CCN)(06CCR)(08CCR)	R	SPB	2009	2,100,000	ESTIMATED
CLAY	11-8001	KY	2432		1.23	0.351	1.58	,	RECONSTRUCT KY-2432 FROM SECOND STREET IN EAST MANCHESTER NORTH TO THE LEFT FORK OF COAL HOLLOW ROAD (MP 1.58) (00CCN)(06CCR)(08CCR)	U	SPB	2009	520,000	ESTIMATED
CLAY	11-8508								CONSTRUCT A NEW ACCESS ROAD TO CLAY COUNTY HIGH SCHOOL. (08CCN)	С	SPB	2009	250,000	AUTHORIZED
CLAY	11-8509	KY	1999					( )	CONSTRUCT A NEW ACCESS ROAD FROM KY-1999 ONTO THE DANIEL BOONE PARKWAY. (08CCN)	С	SPB	2009	1,260,000	ESTIMATED
CUMBERLAND	8-158.1		61		2.6	14.3		,	BURKESVILLE-COLUMBIA RD (SECTION 1); KY-61 FROM BURKESVILLE, NORTHERLY TO 0.5 MILE SOUTH JCT. KY-704. (2004BOPC)(08CCR)	R	SPB	2009		AUTHORIZED
CUMBERLAND	8-158.1	KY			2.6	14.3		,	BURKESVILLE-COLUMBIA RD (SECTION 1); KY-61 FROM BURKESVILLE, NORTHERLY TO 0.5 MILE SOUTH JCT. KY-704. (2004BOPC)(08CCR)	U	SPB	2009		AUTHORIZED
CUMBERLAND	8-8400	KY	90		1.4	10.422	11.855		RELOCATE KY-90 ON NEW ALIGNMENT FROM NORRIS BRANCH ROAD TO OWENS ROAD TO ELIMINATE CURVE AT KY-691 BETWEEN MILEPOSTS 10.422 AND 11.855. (08CCN)	С	SPB	2009	12,550,000	ESTIMATED

COUNTY	ITEM ID	PREFIX	ROUTE NO	SUFF LENGTH	BMP1	EMP1	TYPEWORK	PRECON DESCRIPTION	PHASE	FUND	YEAR	SYP AMOUNT	STAGE
ESTILL	10-363.2		89	1.7			,	RECONST. KY-89 FROM THE IRVINE BY-PASS TO 2000' NORTH OF THE ESTILL CO. HIGH SCHOOL (PRIORITY SECTION). (SEE 10-363.21 FOR "HPP" COMPONENT)(08CCR)	D	SPB			AUTHORIZED
ESTILL	10-363.2	KY	89	1.7	12.811	14.578	RECONSTRUCTION(O)	RECONST. KY-89 FROM THE IRVINE BY-PASS TO 2000' NORTH OF THE ESTILL CO. HIGH SCHOOL (PRIORITY SECTION). (SEE 10-363.21 FOR "HPP" COMPONENT)(08CCR)	С	SPB	2009	3,630,000	ESTIMATED
FAYETTE	7-122.1	US	25	3.2	18.264		,	RECONSTRUCT/WIDEN US-25 FROM SPURR ROAD SOUTH OF I- 75 TO 1400 FEET SOUTH OF IRONWORKS ROAD. (06CCN)(08CCR)	R	SPB	2009	11,030,000	ESTIMATED
FAYETTE	7-223	US	421	1.5	2.296	3.842	,	LEESTOWN ROAD; WIDEN TO 4 LANES FROM EXISTING 4-LANE NEAR NEW CIRCLE ROAD TO MASTERSON PARK (LFUCG T.I.P.). (SEE 7-223.02 FOR "SLX" COMPONENT)(08CCR)	С	SPB	2009	8,980,000	ESTIMATED
FAYETTE	7-593.2						NEW ROUTE(O)	NEWTOWN PIKE EXTENSION - PRIORITY 3: FROM VERSAILLES ROAD TO BROADWAY. (PHASE II)(08CCR)	R	SPB	2009	8,970,000	ESTIMATED
FLEMING	9-179			1.5				EXTEND THE FLEMINGSBURG BYPASS TO THE TOLLESBORO- MT. CARMEL ROAD (KY-57). (00CCR)(08CCR)(08CCR)	R	SPB	2009	1,050,000	ESTIMATED
FLEMING	9-179			1.5				EXTEND THE FLEMINGSBURG BYPASS TO THE TOLLESBORO- MT. CARMEL ROAD (KY-57). (00CCR)(08CCR)(08CCR)	U	SPB		210,000	ESTIMATED
FLEMING	9-8304		32	0.4	20.7		,	RECONSTRUCT CURVE ON KY-32 NEAR WARD ELEMENTARY SCHOOL. (06CCN)(08CCR)	R	SPB	2009	·	AUTHORIZED
FLEMING	9-8304	KY	32	0.4	20.7	21.1	, ,	RECONSTRUCT CURVE ON KY-32 NEAR WARD ELEMENTARY SCHOOL. (06CCN)(08CCR)	U	SPB	2009	275,000	AUTHORIZED

COUNTY	ITEM ID	PREFIX	ROUTE NO	SUFF	LENGTH	BMP1	EMP1	TYPEWORK	PRECON DESCRIPTION	PHASE	FUND	YEAR	SYP AMOUNT	STAGE
FLEMING	9-8504	KY	989			0.97	1	, ,	RECONSTRUCT BRIDGE APPROACHES FROM BOURTONVILLE TO PLEASUREVILLE BRIDGE. (08CCN)	С	SPB	2009	200,000	ESTIMATED
FLOYD	12-8401	KY	122					` ,	MINNIE-HAROLD CONNECTOR FROM KY-122 AT MINNIE TO LITTLE MUD CREEK ROAD. (08CCN) (SEE 12-301.10 FOR AUTHORIZATION OF R/W AND UTILITY SPB FUNDING)	R	SPB	2009	7,000,000	AUTHORIZED
FLOYD	12-8401		122					· ,	MINNIE-HAROLD CONNECTOR FROM KY-122 AT MINNIE TO LITTLE MUD CREEK ROAD. (08CCN) (SEE 12-301.10 FOR AUTHORIZATION OF R/W AND UTILITY SPB FUNDING)	U	SPB	2009	3,000,000	AUTHORIZED
FLOYD	12-8403	KY	979					` <i>`</i>	MINNIE-HAROLD CONNECTOR; RECONSTRUCT ALONG KY-979 FROM MOUTH OF TACKETT BRANCH TO HAROLD, WITH A CONNECTOR TO KY-979 (SECTION 3). (08CCN)	С	SPB	2009	3,300,000	AWARDED
FLOYD	12-8404	KY	122		8.0	27	27.8		KY-80- HI HAT ROAD; RELOCATE KY-122 AT MEADE HILL. (08CCN)	С	SPB	2009	7,665,000	ESTIMATED
GARRARD	7-201.01	KY	52		4.5	13.28	16.624	RECONSTRUCTION(O)	RECONSTRUCT KY-52 FROM KY- 954 IN GARRARD COUNTY TO WALLACE MILL ROAD IN MADISON COUNTY. (00CCR)(02CCR)(06CCR)(2004BOP C)(08CCR)	D	SPB	2009	900,000	AUTHORIZED
GRANT	6-165	KY	22		1.1			RELOCATION(O)	RELOCATION OF KY22 FROM US25 TO I-75 VIA BARNES ROAD CORRIDOR (3-LANE IMPROVEMENT)(08CCR)	С	SPB	2009	5,200,000	ESTIMATED
GRAVES	1-8000	US						,	WIDEN US-45 TO 4 LANES FROM OAK GROVE CREEK TO JULIAN M. CARROLL PARKWAY (PURCHASE PARKWAY). (00CCN)(06CCR)(08CCR)	С	SPB		9,000,000	ESTIMATED
GRAVES	1-8300	KY	121		0.2	13.399	13.599	, ,	RECONSTRUCT INTERSECTION OF KY-121 AND KY-440. (06CCN)(08CCR)	D	SPB	2009	230,000	AUTHORIZED

COUNTY	ITEM ID	PREFIX	ROUTE NO	SUFF L	ENGTH	BMP1	EMP1	TYPEWORK	PRECON DESCRIPTION	PHASE	FUND	YEAR	SYP AMOUNT	STAGE
GREEN	8-8500	US	68					ENGINEERING(O)	REDSIGN THE "S CURVE" ON US- 68 BETWEEN GREENSBURG AND EDMONTON. THIS PROJECT REPLACES 8-8500 WHICH WAS INCORRECTLY IDENTIFIED IN THE 2008 HIGHWAY PLAN BY THE CONGRESSIONAL COMMITTEE. PLEASE SEE 4-8506.00 (08CCN)	D	SPB	2009		AUTHORIZED
GREEN	8-8500	US							REDSIGN THE "S CURVE" ON US- 68 BETWEEN GREENSBURG AND EDMONTON. THIS PROJECT WAS INCORRECTLY IDENTIFIED BY THE CONGRESSIONAL COMMITTEE IN THE 2008 HIGHWAY PLAN. PLEASE SEE 4- 8506.00 (08CCN)	С	SPB		1,500,000	ESTIMATED
GREENUP	9-8407	KY	3105		0.1	0	0.114	SAFETY(P)	RECONSTRUCT FROM KY-3105 TO US-23 IN RACELAND. (08CCN)	D	SPB	2009		AUTHORIZED
GREENUP	9-8407	KY	3105		0.1	0	0.114	SAFETY(P)	RECONSTRUCT FROM KY-3105 TO US-23 IN RACELAND. (08CCN)	R	SPB	2009	510,000	ESTIMATED
GREENUP	9-8407	KY	3105		0.1	0	0.114	SAFETY(P)	RECONSTRUCT FROM KY-3105 TO US-23 IN RACELAND. (08CCN)	U	SPB	2009	175,000	ESTIMATED
GREENUP	9-8407	KY	3105		0.1	0	0.114	SAFETY(P)	RECONSTRUCT FROM KY-3105 TO US-23 IN RACELAND. (08CCN)	С	SPB	2009	1,300,000	ESTIMATED
GREENUP	9-8500	KY				11.5		( )	REPAIR LANDSLIDE ON KY-7 BETWEEN MP 11.5 AND MP 11.7. (08CCN)	D	SPB	2009	175,000	ESTIMATED
GREENUP	9-8500	KY	7			11.5	11.7		REPAIR LANDSLIDE ON KY-7 BETWEEN MP 11.5 AND MP 11.7. (08CCN)	R	SPB	2009	60,000	ESTIMATED
GREENUP	9-8500	KY				11.5	11.7	( )	REPAIR LANDSLIDE ON KY-7 BETWEEN MP 11.5 AND MP 11.7. (08CCN)	U	SPB	2009	1,000,000	ESTIMATED
GREENUP	9-8500	KY	7			11.5	11.7	LANDSLIDE REPAIR(P)	REPAIR LANDSLIDE ON KY-7 BETWEEN MP 11.5 AND MP 11.7. (08CCN)	С	SPB	2009	50,000	ESTIMATED
GREENUP	9-8501	KY	7			19.3	19.4		REPAIR LANDSLIDE ON KY 7 BETWEEN MP 19.3 AND MP 19.4. (08CCN)	D	SPB	2009	75,000	ESTIMATED

OOLINITY	ITEM ID	DDEELV	DOLLTE	OLIEE	LENOTH	DMD4	EMBA	TVPEWORK	PRESON RESORIBIION	DLIAGE	ELINID	\/E	O)/D	07405
COUNTY	HEMID	PREFIX	NO NO	SUFF	LENGTH	BMP1	EMP1	TYPEWORK	PRECON DESCRIPTION	PHASE	FUND	YEAR	SYP AMOUNT	STAGE
GREENUP	9-8501	KY	7			19.3	19.4	,	REPAIR LANDSLIDE ON KY 7 BETWEEN MP 19.3 AND MP 19.4. (08CCN)	R	SPB	2009	25,000	ESTIMATED
GREENUP	9-8501	KY				19.3	19.4	,	REPAIR LANDSLIDE ON KY 7 BETWEEN MP 19.3 AND MP 19.4. (08CCN)	U	SPB	2009	200,000	ESTIMATED
GREENUP	9-8501	KY				19.3	19.4	, ,	REPAIR LANDSLIDE ON KY 7 BETWEEN MP 19.3 AND MP 19.4. (08CCN)	С	SPB	2009	75,000	ESTIMATED
GREENUP	9-8509	KY	207					NEW ROUTE(O)	CONSTRUCT A NEW CONNECTOR ROAD CONNECTING FLATWOODS AT KY-207 AND KY-693 AND THE INDUSTRIAL PARKWAY CONNECTOR BETWEEN I-64 AND US-60. (08CCN)	D	SPB	2009	950,000	AUTHORIZED
HANCOCK	2-125	US	60		6.5	0	4.23	MAJOR WIDENING(O)	WIDEN US-60 TO 4-LANES NEAR HAWESVILLE TO LEWISPORT. (08CCR)	D	SPB	2009	1,000,000	ESTIMATED
HANCOCK	2-197	KY	69					RECONSTRUCTION(O)	IMPROVE CONNECTION BETWEEN US-60 AND CANNELTON DAM APPROACH. (06CCR)(08CCR)	R	SPB	2009	1,770,000	ESTIMATED
HANCOCK	2-197	KY	69					RECONSTRUCTION(O)	IMPROVE CONNECTION BETWEEN US-60 AND CANNELTON DAM APPROACH. (06CCR)(08CCR)	U	SPB	2009	760,000	ESTIMATED
HARDIN	4-297.21	KY	313		1.8			NEW ROUTE(O)	KY 313 EXTENSION FROM KY 1500 TO ROLLING HILLS DRIVE WITH A TEMPORARY KY 144 CONNECTION. (SECTION 1) (2006BOPC)(BRAC)(08CCR)	R	BRAC	2009		AUTHORIZED
HARDIN	4-297.21	KY	313		1.8			NEW ROUTE(O)	KY 313 EXTENSION FROM KY 1500 TO ROLLING HILLS DRIVE WITH A TEMPORARY KY 144 CONNECTION. (SECTION 1) (2006BOPC)(BRAC)(08CCR)	U	BRAC	2009	490,000	AUTHORIZED
HARDIN	4-7010.5		3005		1			NEW ROUTE(O)	EXTEND RING ROAD (KY 3005) FROM GAITHER STATION ROAD TO THE WESTERN KENTUCKY PARKWAY. (2006BOPC)(08CCR)	С	SPB	2009	15,800,000	ESTIMATED
HARLAN	11-149		1926			0		SAFETY(P)	KINGDOM COME STATE PARK ACCESS ROAD. (08CCR)	R	SPB	2009	90,000	ESTIMATED
HARLAN	11-149	KY	1926			0	0.284	SAFETY(P)	KINGDOM COME STATE PARK ACCESS ROAD. (08CCR)	U	SPB	2009	210,000	ESTIMATED

COUNTY	ITEM ID	PREFIX	ROUTE NO	SUFF	LENGTH	BMP1	EMP1	TYPEWORK	PRECON DESCRIPTION	PHASE	FUND	YEAR	SYP AMOUNT	STAGE
HARLAN	11-8510	CR	1336			0	0.065	BRIDGE REHAB(P)	RECONSTRUCT LOW WATER BRIDGE OVER POOR FORK CUMBERLAND RIVER ON CR 1336 JUST SOUTH OF JCT. US-119 NORTHEAST OF HARLAN. (08CCN)	С	SPB	2009	500,000	ESTIMATED
HARLAN	11-8511	KY	119					MINOR WIDENING(O)	MAKE VARIOUS SPOT IMPROVEMENTS ON US-119 AND PROVIDE SUFFICIENT PASSING BAY LANES TO IMPROVE TRAFFIC FLOW. (08CCN)	D	SPB	2009		AUTHORIZED
HARLAN	11-8511	KY	119					MINOR WIDENING(O)	MAKE VARIOUS SPOT IMPROVEMENTS ON US-119 AND PROVIDE SUFFICIENT PASSING BAY LANES TO IMPROVE TRAFFIC FLOW. (08CCN)	O	SPB	2009	3,000,000	ESTIMATED
HART	4-194	US	31	W	1.2	10.949	12.149	MINOR WIDENING(O)	WIDEN US-31W TO THREE LANES, INCLUDING CURB & GUTTER AND SIDEWALKS, FROM NEW ROAD TO LOUISVILLE BEDDING CO. IN MUNFORDVILLE NORTH TO I-65. (R-04DEOB)(08CCR)	O	SPB	2009	4,160,000	ESTIMATED
HART	4-8501	KY	88			12.447	13.428	RECONSTRUCTION(O)	RECONSTRUCT AND MAKE SAFETY IMPROVEMENTS BY REALIGNING AND ADDING/WIDENING SHOULDERS ON KY-88 FROM LOGSDON VALLEY ROAD TO COUNTRY BARN ROAD. (08CCN)	D	SPB	2009	500,000	AUTHORIZED
HENRY	5-8300	KY	146		7.6	2.169	9.828	RECONSTRUCTION(O)	MAJOR RECONSTRUCTION OF KY- 146 BETWEEN NEW CASTLE AT US-421 AND PENDLETON AT KY- 153. (06CCN)(08CCR)	D	SPB	2009	1,170,000	AUTHORIZED
HOPKINS	2-137.01	US	41	А	3.6	0	3.426	MAJOR WIDENING(O)	WIDEN US-41A TO 5-LANES FROM US-41 WEST TO KINGDOM HALL ROAD IN MADISONVILLE. (2002BOPC)(04CCR)(SEE 2-137.02 FOR "HPP" COMPONENT)(08CCR)	D	SPB	2009	2,080,000	AUTHORIZED

								710 01 07 11 107 11 11 21	3, 2010					
COUNTY	ITEM ID	PREFIX	ROUTE NO	SUFF	LENGTH	BMP1	EMP1	TYPEWORK	PRECON DESCRIPTION	PHASE	FUND	YEAR	SYP AMOUNT	STAGE
HOPKINS	2-176		85		1.7	0		, ,	RECONSTRUCT KY-85 FROM KY- 70 EAST TO AIRPORT ROAD AT ANTON. (08CCR)	D	SPB	2009	650,000	ESTIMATED
HOPKINS	2-8303	US	41	A		3.426	13.278	, ,	SCOPING STUDY FOR MAJOR RECONSTRUCTION/WIDENING US- 41A FROM KINGDOM HALL RD. IN HOPKINS CO. TO KY-670 IN WEBSTER CO. (06CCN)(08CCR)	Р	SPB	2009	250,000	ESTIMATED
HOPKINS	2-8507		3052			0	0.2		CONSTRUCT A LEFT TURN LANE BY PROVIDING A THREE LANE CURVE ON KY-3052. (08CCN)	D	SPB	2009		AUTHORIZED
HOPKINS	2-8507		3052			0	0.2		CONSTRUCT A LEFT TURN LANE BY PROVIDING A THREE LANE CURVE ON KY-3052. (08CCN)	С	SPB	2009	1,350,000	ESTIMATED
JACKSON	11-278.27	KY	30		2.9			, ,	I-75 TO MOUNTAIN PARKWAY; RELOCATE KY-30 FROM 0.3MI W OF WELCHBURG ROAD E TO US- 421 NEAR TYNER. (03KYD)(U- 04DEOB)(04CCR)(08CCN)	U	SPB	2009	·	AUTHORIZED
JEFFERSON	5-247.1	KY	1450		1.6	1.873	3.542		WIDEN BLUE LICK ROAD FROM SNYDER FREEWAY NORTH TO KY- 61 (LOU T.I.P.) (SECTION 2) (RU- 04DEOB)(08CCR)	R	SPB	2009	9,560,000	REESTIMATED
JEFFERSON	5-247.2	KY	1450		1.9	0	1.873		WIDEN BLUE LICK ROAD FROM BULLITT COUNTY LINE NORTH TO THE SNYDER FREEWAY (LOU T.I.P.)(08CCR)	R	SPB	2009	9,270,000	ESTIMATED
JEFFERSON	5-320.4		22		0.2	5.185		, ,	RECONSTRUCT KY-22 FROM HITT ROAD TO MURPHY LANE. (DESIGN AND ROW BY AGREEMENT WITH METRO LOUISVILLE; UTILITIES AND CONSTRUCTION BY KYTC) (TO BE LET WITH 5-320.20 AND 5- 320.30)(06CCN) (2004BOPC)(08CCR)	С	SPB	2009	920,000	ESTIMATED
JEFFERSON	5-8105	CR	1007	G		0.114	1.004		WIDEN BUECHEL BANK RD. TO 3 LANES FROM GE APPLIANCE PARK TO BUECHEL BYPASS. (02CCN)(08CCR)	R	SPB	2009	1,030,000	ESTIMATED
JEFFERSON	5-8105	CR	1007	G		0.114	1.004		WIDEN BUECHEL BANK RD. TO 3 LANES FROM GE APPLIANCE PARK TO BUECHEL BYPASS. (02CCN)(08CCR)	U	SPB	2009	420,000	ESTIMATED

COUNTY	ITEM ID	PREFIX	ROUTE NO	SUFF	LENGTH	BMP1	EMP1	TYPEWORK	PRECON DESCRIPTION	PHASE	FUND	YEAR	SYP AMOUNT	STAGE
JEFFERSON	5-8203		1819		2.5	5.125		,	RECONSTRUCT BILLTOWN ROAD. (04CCN)(06CCN)(08CCR)	R	SPB	2009	2,000,000	ESTIMATED
JEFFERSON	5-8203	KY	1819		2.5	5.125		,	RECONSTRUCT BILLTOWN ROAD. (04CCN)(06CCN)(08CCR)	U	SPB	2009	2,000,000	ESTIMATED
JEFFERSON	5-8403	I	265		0.1	3.55		ENVIRO MITIGATION(P)	INSTALL SOUND BARRIER ON BOTH SIDES OF I-265 AT WATSONVILLE ROAD. (08CCN)	D	SPB	2009		AUTHORIZED
JEFFERSON	5-8403	I	265		0.1	3.55	3.65		INSTALL SOUND BARRIER ON BOTH SIDES OF I-265 AT WATSONVILLE ROAD. (08CCN)	С	SPB	2009	2,435,300	ESTIMATED
JEFFERSON	5-8404	ı	265			8.5		ENVIRO MITIGATION(P)	INSTALL SOUND BARRIER ON NORTH SIDE OF I-265 AT CORVAIR COURT. (08CCN)	D	SPB	2009		AUTHORIZED
JEFFERSON	5-8404	I	265			8.5	8.6	ENVIRO MITIGATION(P	INSTALL SOUND BARRIER ON NORTH SIDE OF I-265 AT CORVAIR COURT. (08CCN)	С	SPB	2009	2,221,448	ESTIMATED
JEFFERSON	5-8413	'	264		0.1	14.45	14.55		DESIGN AND CONSTRUCT A SOUND BARRIER BETWEEN BARDSTOWN ROAD AND NEWBURG ROAD. (08CCN)	D	SPB	2009		AUTHORIZED
JEFFERSON	5-8414	CS	1040	F	1.7			RELOCATION(O)	RELOCATE CRITTENDEN DRIVE/LOUISVILLE REGIONAL AIRPORT AUTHORITY TO ALLOW FOR CONSTRUCTION FOR A TAXIWAY TO ACCOMMODATE GROUP 6 AIRCRAFT FOR THE UPS WORLDPORT EXPANSION. (08CCN)	O	SPB	2009	2,000,000	AUTHORIZED
JEFFERSON	5-8500							SAFETY-HAZARD ELIM	CONSTRUCT A LEFT TURN LANE AT GREENWOOD ROAD. (08CCN)	С	SPB	2009	300,000	ESTIMATED
JEFFERSON	5-8506		1931			4.27	4.37	SAFETY(P)	CONSTRUCT A LEFT TURN LANE AT ST. ANDREWS CHURCH ROAD AND ST. ANTHONY ROAD. (08CCN)	С	SPB	2009	150,000	ESTIMATED
JEFFERSON	5-8507	US		W		14.5	14.9		MAKE BEAUTIFICATION AND IMPROVEMENTS ON DIXIE HIGHWAY AT THE WATTERSON EXPRESSWAY EXCHANGE.	O	SPB	2009	102,000	ESTIMATED
JEFFERSON	5-8508	1	264			3		ENVIRO MITIGATION(P)	CONSTRUCT A SOUND BARRIER ON NORTH SIDE OF THE WATTERSON EXPRESSWAY FROM MP 5 TO MP 7.5. (08CCN)	D	SPB	2009		AUTHORIZED

									-,					
COUNTY	ITEM ID	PREFIX	ROUTE NO	SUFF	LENGTH	BMP1	EMP1	TYPEWORK	PRECON DESCRIPTION	PHASE	FUND	YEAR	SYP AMOUNT	STAGE
JEFFERSON	5-8508	ı	264			3	5	ENVIRO MITIGATION(P	CONSTRUCT A SOUND BARRIER ON NORTH SIDE OF THE WATTERSON EXPRESSWAY FROM MP 5 TO MP 7.5. (08CCN)	С	SPB	2009	3,000,000	ESTIMATED
JESSAMINE	7-8502	US	27	X		2.112	2.322		RECONSTRUCT MAIN STREET FROM OAK STREET TO CHESTNUT STREET IN DOWNTOWN NICHOLASVILLE. THE PROJECT SHALL ALSO INCLUDE NECESSARY DRAINAGE, SIDEWALKS, AND UTILTIY RELOCATION. (08CCN)	С	SPB			AUTHORIZED
JOHNSON	12-133				0.5			NEW ROUTE(O)	NEW CONSTRUCTION OF A BRIDGE OVER LEVISA FORK OF THE BIG SANDY RIVER FROM KY- 40 TO CONCORD @ KY-1145. (08CCR)	R	SPB			AUTHORIZED
JOHNSON	12-133				0.5			NEW ROUTE(O)	NEW CONSTRUCTION OF A BRIDGE OVER LEVISA FORK OF THE BIG SANDY RIVER FROM KY- 40 TO CONCORD @ KY-1145. (08CCR)	U	SPB	2009	160,000	AUTHORIZED
JOHNSON	12-133				0.5			NEW ROUTE(O)	NEW CONSTRUCTION OF A BRIDGE OVER LEVISA FORK OF THE BIG SANDY RIVER FROM KY- 40 TO CONCORD @ KY-1145. (08CCR)	O	SPB	2009	3,600,000	ESTIMATED
KENTON	6-273		1120		0.47	0		` <i>'</i>	RECONSTRUCT 12TH ST. FR I-75 TO RUSSELL STREET. SECTION 1 (OKI T.I.P.)(SUBJECT TO FISCAL CONSTRAINT PENDING MPO TIP)(08CCR)(\$7,586,554 OF OKI ARRA MPO STIMULUS FUNDS FOR C PHASE)	C	OKI FS		7,400,000	AWARDED
KENTON	6-273.1	KY	1120		0.47	0	0.47	MINOR WIDENING(O)	RECONSTRUCT 12TH ST. FR RUSSELL STREET TO SCOTT STREET. SECTION 2 PLEASE SEE 6-273 FOR SECTON 1 (\$7,586,554 OF OKI ARRA MPO STIMULUS FUNDS FOR C PHASE SECTION 1)	С	SPB	2009		AWARDED

COUNTY	ITEM ID	PREFIX	ROUTE NO	SUFF LENGTH	BMP1	EMP1	TYPEWORK	PRECON DESCRIPTION	PHASE	FUND	YEAR	SYP AMOUNT	STAGE
KENTON	6-344.21	KY	16	1.6	9.323	10.618		RECONSTRUCT KY-16 (TAYLOR MILL ROAD) FROM HANDS PIKE TO THE SOUTH INTERSECTION WITH OLD TAYLOR MILL ROAD. (SECTION 2) (2002BOP)(08CCR)	С	SPB	2009	7,660,000	ESTIMATED
KENTON	6-8305	KY	371		4.536	5.591	SCOPING STUDY(O)	SCOPING STUDY FOR AMSTERDAM ROAD. (06CCN)(08CCR)	Р	SPB	2009	110,000	ESTIMATED
KENTON	6-8307	KY	1501		0		( )	SCOPING STUDY FOR HANDS PIKE. (06CCN)(08CCN)	D	SPB	2009	1,000,000	ESTIMATED
KENTON	6-8405	KY	3187	0.234	0.72			IMPROVE KY-3187 BETWEEN FARRELL ROAD AND HIGHLAND PIKE. (08CCN)	Р	SPB	2009	200,000	ESTIMATED
KNOTT	12-4092	CR	1002	0.1	0.043	0.059		HEMP PATCH BRANCH ROAD BRIDGE AND APPROACHES OVER CANEY CREEK (C1) (OFF NHS) (FD04) (2000BOP)(08CCR)	С	SPB	2009	340,000	ESTIMATED
KNOTT	12-8200	KY	1231	1	6.982	7.982	RESURFACING(P)	NEW CONSTRUCTION OF ONE MILE STRETCH OF KY-1231 BEGINNING AT BRIDGE AFTER LEAVING KY-550. (04CCN)(06CCR)(08CCR)	R	SPB	2009	530,000	ESTIMATED
KNOTT	12-8200	KY	1231	1	6.982	7.982	RESURFACING(P)	NEW CONSTRUCTION OF ONE MILE STRETCH OF KY-1231 BEGINNING AT BRIDGE AFTER LEAVING KY-550. (04CCN)(06CCR)(08CCR)	U	SPB	2009	260,000	ESTIMATED
KNOX	11-150	KY	11	0.1	10.074	10.107		WIDENING OF KY-11 RAILROAD BRIDGE AT US-25E.(08CCR)	D	SPB	2009		AUTHORIZED
KNOX	11-150	KY		0.1	10.074		BRIDGE REPLACÉMEN	WIDENING OF KY-11 RAILROAD BRIDGE AT US-25E.(08CCR)	R	SPB	2009	110,000	ESTIMATED
KNOX	11-150	KY		0.1	10.074			WIDENING OF KY-11 RAILROAD BRIDGE AT US-25E.(08CCR)	U	SPB	2009	160,000	ESTIMATED
KNOX	11-150	KY		0.1	10.074	10.107		WIDENING OF KY-11 RAILROAD BRIDGE AT US-25E.(08CCR)	С	SPB	2009	420,000	ESTIMATED
KNOX	11-8512		25					CONSTRUCT A NEW ACCESS ROAD FROM KY-25 EAST TO THE WEST KNOX ANNEX BUILDING. (08CCN)	С	SPB	2009	125,000	ESTIMATED
KNOX	11-8513		1305	F	0.303		REPLACEMENT(P)	REPLACE THE BRIDGE ON CR- 1305. (08CCN)	D	SPB	2009		AUTHORIZED
KNOX	11-8513	CR	1305	F	0.303	0.343	BRIDGE REPLACEMEN	REPLACE THE BRIDGE ON CR- 1305. (08CCN)	С	SPB	2009	250,000	ESTIMATED

COUNTY	ITEM ID	PREFIX	ROUTE NO	SUFF	LENGTH	BMP1	EMP1	TYPEWORK	PRECON DESCRIPTION	PHASE	FUND	YEAR	SYP AMOUNT	STAGE
LARUE	4-8504	US	31	E		10.2	20.651	PRI(P)	CONDUCT CURVE REPAIR AND REHAB WORK TO PAVEMENT ON US-31E BETWEEN NEW HAVEN AND HODGENVILLE. (08CCN)	D	SPB	2009		AUTHORIZED
LARUE	4-8504	US	31	E		10.2	20.651		CONDUCT CURVE REPAIR AND REHAB WORK TO PAVEMENT ON US-31E BETWEEN NEW HAVEN AND HODGENVILLE. (08CCN)	С	SPB	2009	2,000,000	ESTIMATED
LAUREL	11-8514		80					<b>、</b> ,	CONSTRUCTION OF A FRONTAGE ROAD ALONG I-75 BETWEEN EXITS 38 AND 41 AT LONDON (FUNDS TO SUPPLEMENT PROJECT NUMBER 11-139) (08CCN)	С	SPB	2009	12,800,000	ESTIMATED
LESLIE	11-8516	KY	1482						CONSTRUCT A NEW APPROACH FROM KY-1482 ONTO THE HAL ROGERS PARKWAY AT MP 39. (08CCN)	O	SPB	2009	1,748,000	ESTIMATED
LESLIE	11-8517	KY	3424					( )	CONSTRUCT A NEW APPROACH FROM KY-3424 ONTO THE HAL ROGERS PARKWAY AT MP 45.7. (08CCN)	O	SPB	2009	677,400	ESTIMATED
LESLIE	11-8518	KY	6272						CONSTRUCT A NEW APPROACH FROM KY-6272 ONTO THE HAL ROGERS PARKWAY AT MP 42.7. (08CCN)	С	SPB	2009	638,300	ESTIMATED
LEWIS	9-8405		1127			0	0.4	<i>、,</i>	RECONSTRUCT CR-1127 (STRAIGHT FORK ROAD) FROM ITS INTERSECTION WITH KY-59 AND EXTENDING APPROXIMATELY 2100'. (08CCN)	D	SPB	2009	ŕ	AUTHORIZED
LEWIS	9-8405		1127			0	0.4	,	RECONSTRUCT CR-1127 (STRAIGHT FORK ROAD) FROM ITS INTERSECTION WITH KY-59 AND EXTENDING APPROXIMATELY 2100'. (08CCN)	R	SPB	2009	50,000	ESTIMATED
LEWIS	9-8405	CR	1127			0	0.4	,	RECONSTRUCT CR-1127 (STRAIGHT FORK ROAD) FROM ITS INTERSECTION WITH KY-59 AND EXTENDING APPROXIMATELY 2100'. (08CCN)	U	SPB	2009	30,000	ESTIMATED

COUNTY	ITEM ID	PREFIX		SUFF	LENGTH	BMP1	EMP1	TYPEWORK	PRECON DESCRIPTION	PHASE	FUND	YEAR	SYP	STAGE
LEWIS	9-8405	CR	NO 1127			0	0.4	RECONSTRUCTION(O)	RECONSTRUCT CR-1127 (STRAIGHT FORK ROAD) FROM ITS INTERSECTION WITH KY-59 AND EXTENDING	С	SPB	2009	AMOUNT 2,000,000	ESTIMATED
LEWIS	9-8508	CR	1026					,	APPROXIMATELY 2100'. (08CCN) RECONSTRUCT ALONG CR-1026 TO ENSURE THAT THE ROUTE IS OUT OF THE FLOODPLAIN. (08CCN)	С	SPB	2009	175,000	AUTHORIZED
LIVINGSTON	1-8500	US	60					SPOT IMPROVEMENTS		С	SPB	2009	1,000,000	AWARDED
LOGAN	3-148				0.75			NEW ROUTE(O)	CONSTRUCT CONNECTOR BETWEEN RUSSELLVILLE BYPASS AND KY-100 EAST OF RUSSELLVILLE. (PE & ENV. UNDER 3-311.01)(08CCR)	С	SPB	2009	4,160,000	ESTIMATED
LYON	1-8302	US	62		0.1	8.875	8.975	MINOR WIDENING(O)	CONSTRUCT TURN LANÉS AT US- 62/KY-93. (06CCN)(08CCR)	R	SPB	2009	160,000	ESTIMATED
LYON	1-8302	US	62		0.1	8.875	8.975		CONSTRUCT TURN LANES AT US- 62/KY-93. (06CCN)(08CCR)	U	SPB	2009	320,000	ESTIMATED
LYON	1-8302	US	62		0.1	8.875	8.975	MINOR WIDENING(O)	CONSTRUCT TURN LANES AT US- 62/KY-93. (06CCN)(08CCR)	С	SPB	2009	490,000	ESTIMATED
MADISON	7-8103	KY	1983		2	0	1.847	, ,	WIDEN MENELAUS ROAD TO FIVE LANES FROM KY-595 TO MAYDE ROAD. (02CCN) ALL WORK DONE BY THE CITY OF BEREA.(08CCR)	С	SPB	2009	2,380,000	AUTHORIZED
MADISON	7-8304.51	KY	876			2.69	3.84		RECONSTRUCT/IMPROVE KY-876 BARNES MILL ROAD-HILL SECTION. FUNDS FOR THIS PROJECT ARE REQUESTED TO BE PAID TO THE MADISON COUNTY FISCAL COURT WHICH SHALL COORDINATE THE PROJECT. (AGREEMENT WITH COUNTY)(SUPPLEMENTAL FUNDING FOR 07-8304.5)(08CCN)	С	SPB	2009	400,000	ESTIMATED
MADISON	7-8400	KY	627		0.1	0.193	0.293	RELOCATION(O)	RELOCATE COLONEL ROAD AND SIMPSON ROAD AND IMPLEMENT OPERATIONAL IMPROVEMENTS ALONG KY-627 TO IMPROVE TRAFFIC FLOW IN THE VICINITY OF THE KY-627/I-75 INTERCHANGE.(08CCN)	D	SPB	2009	250,000	ESTIMATED

COUNTY	ITEM ID	PREFIX	ROUTE NO	SUFF LENGTH	BMP1	EMP1	TYPEWORK	PRECON DESCRIPTION	PHASE	FUND	YEAR	SYP AMOUNT	STAGE
MADISON	7-8403	KY	627	0.1	0.073	0.193	MAJOR WIDENING(O)	RECONSTRUCT AND WIDEN THE KY-627 BRIDGE OVER I-75 TO FIVE LANES TO IMPROVE TRAFFIC CONGESTION AND IMPROVE SAFETY. (B40) (08CCN)	D	SPB	2009		AUTHORIZED
MADISON	7-8500						SAFETY(P)	CONSTRUCT A LEFT TURN LANE AND ERECT TRAFFIC SIGNALS AT THE THIRD STREET AND BOONE'S TRAIL INTERSECTION. (PAID TO THE MADISON COUNTY FISCAL COURT) (08CCN)	С	SPB	2009	1,700,000	AUTHORIZED
MADISON	7-8504	CS	2060		0.388	0.864		IMPROVE BRATCHER LANE FROM KY-594 TO BRYON AVENUE. (08CCN)	R	SPB	2009	150,000	ESTIMATED
MADISON	7-8504		2060		0.388	0.864		IMPROVE BRATCHER LANE FROM KY-594 TO BRYON AVENUE. (08CCN)	U	SPB	2009	100,000	ESTIMATED
MADISON	7-8505	US	25		4.644	5.856	SAFETY(P)	IMPROVE ROADWAY, SIDEWALKS, AND BIKE PATHS ON US-25 BETWEEN ELLIPSE STREET TO GLADES ROAD AND THEN CONTINUES ON TO THE BEREA BYPASS. (08CCN)	О	SPB	2009	350,000	AUTHORIZED
MADISON	7-8505	US	25		4.644	5.856	SAFETY(P)	IMPROVE ROADWAY, SIDEWALKS, AND BIKE PATHS ON US-25 BETWEEN ELLIPSE STREET TO GLADES ROAD AND THEN CONTINUES ON TO THE BEREA BYPASS. (08CCN)	R	SPB	2009	100,000	ESTIMATED
MADISON	7-8505	US	25		4.644	5.856	SAFETY(P)	IMPROVE ROADWAY, SIDEWALKS, AND BIKE PATHS ON US-25 BETWEEN ELLIPSE STREET TO GLADES ROAD AND THEN CONTINUES ON TO THE BEREA BYPASS. (08CCN)	C	SPB	2009	500,000	ESTIMATED
MADISON	7-8508	US	421		9.563	9.614	SAFETY(P)	LENGTHEN TURN LANES AT US- 421 AND KINGSTON ELEMENTARY SCHOOL. (PAID TO THE MADISON COUNTY FISCAL COURT WHICH SHALL COORDINATE THE PROJECT). (08CCN)	C	SPB	2009	400,000	AUTHORIZED

COUNTY	ITEM ID	PREFIX	ROUTE NO	SUFF LENGTH	BMP1	EMP1	TYPEWORK	PRECON DESCRIPTION	PHASE	FUND	YEAR	SYP AMOUNT	STAGE
MAGOFFIN	10-140	KY	9009	1.1	74.5	75.6	SAFETY(P)	MOUNTAIN PARKWAY WIDENING AND SAFETY IMPROVEMENTS FROM MP 74.5, LICKING RIVER BRIDGE, TO MP 75.6, KY-3048/US- 460. (08CCR)	R	SPB	2009	560,000	ESTIMATED
MAGOFFIN	10-140	KY	9009	1.1	74.5	75.6	SAFETY(P)	MOUNTAIN PARKWAY WIDENING AND SAFETY IMPROVEMENTS FROM MP 74.5, LICKING RIVER BRIDGE, TO MP 75.6, KY-3048/US- 460. (08CCR)	U	SPB	2009	330,000	ESTIMATED
MARION	4-192.3	US	68	2.8	22.522	23.819	RECONSTRUCTION(O)	LEBANON-DANVILLE (SECTION 3); RECONSTRUCTION OF US-68 FROM KY-243 TO 1.5 MI EAST OF THE BOYLE COUNTY LINE. (2002BOPC)(CONSTRUCTION SEQUENCE 2)(08CCR)	С	SPB	2009	9,620,000	ESTIMATED
MARSHALL	1-117	US	68	1.2	10.635	10.701	SAFETY(P)	IMPROVEMENTS TO US-68 TO PROVIDE LEFT TURN LANES FOR MARSHALL CO. HIGH SCHOOL AND CHRISTIAN FELLOWSHIP HIGH SCHOOL.(08CCR)	R	SPB	2009	1,000,000	ESTIMATED
MARSHALL	1-117	US	68	1.2	10.635	10.701	SAFETY(P)	IMPROVEMENTS TO US-68 TO PROVIDE LEFT TURN LANES FOR MARSHALL CO. HIGH SCHOOL AND CHRISTIAN FELLOWSHIP HIGH SCHOOL.(08CCR)	U	SPB	2009	1,000,000	ESTIMATED
MARSHALL	1-117	US	68	1.2	10.635	10.701	SAFETY(P)	IMPROVEMENTS TO US-68 TO PROVIDE LEFT TURN LANES FOR MARSHALL CO. HIGH SCHOOL AND CHRISTIAN FELLOWSHIP HIGH SCHOOL.(08CCR)	С	SPB	2009	3,000,000	ESTIMATED
MARSHALL	1-8101	JC	9003	0.1	42.5	42.6	I-CHANGE RECONST(C	JULIAN M. CARROLL PKWY: RECONSTRUCT INTERCHANGE AT KY-348 IN BENTON. (02CCN)(06CCR)(DESIGN INCLUDED UNDER 1- 8002.00)(08CCR)	R	SPB	2009	2,210,000	ESTIMATED

COUNTY	ITEM ID	PREFIX		SUFF I	LENGTH	BMP1	EMP1	TYPEWORK	PRECON DESCRIPTION	PHASE	FUND	YEAR	SYP	STAGE
MARSHALL	1-8101	JC	NO 9003		0.1	42.5	42.6		JULIAN M. CARROLL PKWY: RECONSTRUCT INTERCHANGE AT KY-348 IN BENTON. (02CCN)(06CCR)(DESIGN INCLUDED UNDER 1- 8002.00)(08CCR)	U	SPB	2009	AMOUNT 1,630,000	ESTIMATED
MARTIN	12-8400	KY	40					,	INEZ TO WARFIELD (SECTION 1-2; PROPOSED INTERCHANGE OVER EXISTING KY-40 INCLUDING RAMPS AND BRIDGE (ADDITIONAL FUNDING FOR C PHASE). (08CCN)	С	SPB	2009	10,000,000	ESTIMATED
MASON	9-8303	KY	1448		1.6	5.423	7.003	,	RECONSTRUCT/IMPROVE KY- 1448/MAPLELEAF ROAD FROM KY- 9 TO US-68. (06CCN)(08CCR)	D	SPB	2009	570,000	AUTHORIZED
MASON	9-8303		1448		1.6	5.423		RECONSTRUCTION(O)	RECONSTRUCT/IMPROVE KY- 1448/MAPLELEAF ROAD FROM KY- 9 TO US-68. (06CCN)(08CCR)	R	SPB	2009	1,100,000	ESTIMATED
MASON	9-8303		1448		1.6	5.423		,	RECONSTRUCT/IMPROVE KY- 1448/MAPLELEAF ROAD FROM KY- 9 TO US-68. (06CCN)(08CCR)	U	SPB	2009	700,000	ESTIMATED
MASON	9-8505		3161			0	0.579	ENGINEERING(O)	CONSTRUCT A NEW ACCESS ROAD VIA KY-3161 (CARMUESE LINE). (08CCN)	D	SPB	2009	500,000	AUTHORIZED
MCCRACKEN	1-123		998						OLIVET CHURCH ROAD (KY-998) FROM FIVE-LANE SECTION TO US- 60. (06CCR)(08CCR)	С	SPB	2009	4,680,000	ESTIMATED
MCCRACKEN	1-130		3074			0			SAFETY PROJECT AT THE BLEICH ROAD/US 45 INTERSECTION TO IMPROVE TURNING RADIUS AND PROVIDE RIGHT TURN LANE ON BLEICH ROAD. (2006BOPC)(08CCN)	С	SPB	2009	·	AUTHORIZED
MCCRACKEN	1-2703	US	60		2.2	11.092	13.34		PAVEMENT REHAB CONSISTING OF DIAMOND GRINDING ON US 60 EB AND WB FROM MP 11.092 TO MP 13.34. (2006BOPC) (07PMP)(08CCR)	С	SPB	2009	1,170,000	ESTIMATED
MCCRACKEN	1-8503	US				10.7		, , , , , , , , , , , , , , , , , , ,	RECONSTRUCT FRIENDSHIP ROAD INTERSECTION WITH US- 62. (08CCN)	D	SPB	2009		AUTHORIZED
MCCRACKEN	1-8503	US	62			10.7	10.8	,	RECONSTRUCT FRIENDSHIP ROAD INTERSECTION WITH US- 62. (08CCN)	С	SPB	2009	1,170,000	ESTIMATED

COUNTY	ITEM ID	PREFIX	ROUTE NO	SUFF LENGTH	BMP1	EMP1	TYPEWORK	PRECON DESCRIPTION	PHASE	FUND	YEAR	SYP AMOUNT	STAGE
MCLEAN	2-8400		431	0.1	9.8	9.9	SPOT IMPROVEMENTS(O)	SPOT IMPROVEMENTS AT THE INTERSECTION OF US-431 AND KY-250. (08CCN)	D	SPB		100,000	ESTIMATED
MCLEAN	2-8400	US	431	0.1	9.8	9.9	SPOT IMPROVEMENTS	SPOT IMPROVEMENTS AT THE INTERSECTION OF US-431 AND KY-250. (08CCN)	R	SPB	2009	200,000	ESTIMATED
MCLEAN	2-8400	US	431	0.1	9.8	9.9	SPOT IMPROVEMENTS	SPOT IMPROVEMENTS AT THE INTERSECTION OF US-431 AND KY-250. (08CCN)	U	SPB	2009	180,000	ESTIMATED
MCLEAN	2-8401	US	431	5.5	0	5.5	RECONSTRUCTION(O)	RECONSTRUCT AND WIDEN FROM MUHLENBERG OIL TO LIVERMORE. (08CCN)	D	SPB	2009	250,000	ESTIMATED
MEADE	4-297.61		313	4.4			NEW ROUTE(O)	KY-313 EXTENSION; US60 FRONTAGE ROAD CONNECTOR TO THE NORTHERN KY448 BUCK GROVE CONNECTOR. (SECTION II) (FORMERLY 98 SYP ITEM NO. 4- 53.00)(08CCR)	R	SPB	2009	9,270,000	ESTIMATED
MEADE	4-297.61	KY	313	4.4			NEW ROUTE(O)	KY-313 EXTENSION; US60 FRONTAGE ROAD CONNECTOR TO THE NORTHERN KY448 BUCK GROVE CONNECTOR. (SECTION II) (FORMERLY 98 SYP ITEM NO. 4- 53.00)(08CCR)	U	SPB	2009	1,130,000	ESTIMATED
MEADE	4-7000	KY	933	2.1			RELOCATION(O)	REROUTE KY933 FROM THE INTERSECTION OF KY448 AND BERRYMAN ROAD NORTHEAST TO THE INTERSECTION OF BUTTERMILK FALLS ROAD. (98CCN)(00CCR)(08CCR)	D	SPB	2009		AUTHORIZED
MEADE	4-7000		933	2.1			RELOCATION(O)	REROUTE KY933 FROM THE INTERSECTION OF KY448 AND BERRYMAN ROAD NORTHEAST TO THE INTERSECTION OF BUTTERMILK FALLS ROAD. (98CCN)(00CCR)(08CCR)	С	SPB	2009	8,160,000	ESTIMATED
MENIFEE	10-8000		1274	1.5	6.5	8	,	KY 1274; IMPROVE EXISTING ALIGNMENT AND MITIGATE ROCKFALL FROM MP 6.5 TO MP 8.0 (00CCN)(08CCR)	С	SPB	2009	4,680,000	AWARDED
METCALFE	3-8505	US	68				DESIGN ENGINEERING(O)	NEW INTERCHANGE AT US 68 EAST AND THE LOUIE B. NUNN (CUMBERLAND) PARKWAY. (08CCN)	D	SPB	2009	1,500,000	AUTHORIZED

COUNTY	ITEM ID	PREFIX	ROUTE NO	SUFF LEN	NGTH	BMP1	EMP1	TYPEWORK	PRECON DESCRIPTION	PHASE	FUND	YEAR	SYP AMOUNT	STAGE
METCALFE	3-8506	KY	90					ENGINEERING(O)	IMPROVE KY 163 CORRIDOR FROM INTERSECTION WITH KY 90 TO US 68 EAST INCLUDING NEW ROUTE OF WEST EDMONTON BYPASS. (08CCN)	D	SPB	2009		AUTHORIZED
MONTGOMERY	7-8501	KY	1991			0	1.768	,	WIDEN KY-1991 FROM MAYSVILLE ROAD TO MIDLAND TRAIL INDUSTRIAL PARK. (2005HPP- KY129) TO BE DONE IN CONJUNCTION WITH 7-240.00. (08CCN)	С	SPB	2009	1,600,000	ESTIMATED
MORGAN	10-8100	KY	172		3	5	8		IMPROVE ALIGNMENT ON KY-172 FROM MP 5 TO MP 8. (02CCN)(06CCR)(08CCR)	D	SPB	2009	630,000	AUTHORIZED
MORGAN	10-8300	KY	172		3	2	5		RECONSTRUCT KY-172 FROM MILEPOST 2 TO MILEPOST 5. (06CCN)(08CCR)	D	SPB	2009		AUTHORIZED
MORGAN	10-8300	KY	172		3	2	5		RECONSTRUCT KY-172 FROM MILEPOST 2 TO MILEPOST 5. (06CCN)(08CCR)	R	SPB	2009	1,890,000	ESTIMATED
MORGAN	10-8300	KY	172		3	2	5		RECONSTRUCT KY-172 FROM MILEPOST 2 TO MILEPOST 5. (06CCN)(08CCR)	U	SPB	2009	820,000	ESTIMATED
MORGAN	10-8301	KY	172	2	2.4	8	10.4		RECONSTRUCT KY-172 FROM MILEPOST 8.0 TO MILEPOST 10.4. (06CCN)(08CCR)	D	SPB	2009	520,000	AUTHORIZED
MUHLENBERG	2-138.1	US	62	(	0.1	10.348	10.448	SPOT IMPROVEMENTS	RECONSTRUCT THE US-62/KY-181 INTERSECTION BY ADDING TURN LANES TO IMPROVE EFFICIENCY AND SAFETY. (2004BOPC)(08CCN)	С	SPB	2009	680,000	ESTIMATED
MUHLENBERG	2-138.2	US	62	(	0.1	9.756	9.856		RECONSTRUCT THE US-62/KY-171 INTERSECTION BY ADDING TURN LANES TO IMPROVE EFFICIENCY AND SAFETY. (2004BOPC)	С	SPB	2009	1,070,000	ESTIMATED
MUHLENBERG	2-8302		9001			47.7	48.4		INSTALL LIGHTING AT WESTERN KENTUCKY PARKWAY AT THE GRAHAM OFF-RAMP. (06CCN)(08CCR)	С	SPB	2009	550,000	AWARDED
MUHLENBERG	2-8506	US	62			15.979	16.471		WIDEN US-62 FROM WAL-MART TO US-431. (08CCN)	D	SPB	2009	1,450,000	AUTHORIZED

COUNTY	ITEM ID	PREFIX	ROUTE NO	SUFF	LENGTH	BMP1	EMP1	TYPEWORK	PRECON DESCRIPTION	PHASE	FUND	YEAR	SYP AMOUNT	STAGE
OLDHAM	5-304.1	KY			2.1	3.25	5.32	,	RECONSTRUCT KY-22 TO 3- LANES FROM KY-329 TO KY-329B AND TO 5-LANES FROM KY-329B TO ABBOTT LANE. (2004BOPC)(08CCR)	R	SPB	2009	2,100,000	ESTIMATED
OLDHAM	5-304.1	KY			2.1	3.25	5.32	,	RECONSTRUCT KY-22 TO 3- LANES FROM KY-329 TO KY-329B AND TO 5-LANES FROM KY-329B TO ABBOTT LANE. (2004BOPC)(08CCR)	U	SPB	2009	2,080,000	ESTIMATED
OWSLEY	10-279.51	KY	30		6.2				KY30 (PRIORITY SECTION); FROM JCT. KY-847 AT TRAVELLERS REST TO KY-11 AT LEVI. (08CCN)	R	SPB	2009	3,310,000	ESTIMATED
OWSLEY	10-279.51	KY	30		6.2			, ,	KY30 (PRIORITY SECTION); FROM JCT. KY-847 AT TRAVELLERS REST TO KY-11 AT LEVI. (08CCN)	U	SPB	2009	550,000	ESTIMATED
PERRY	10-5005	KY	7		0.2	8.3	8.5		CORRECT ROCKFALL HAZARD @ MP 8.3 TO 8.5.(08CCR)	С	SPB	2009	2,590,000	ESTIMATED
PERRY	10-8501	KY	15					, <i>,</i>	CONSTRUCT ACCELERATION LANES ON KY-15 AT VARIOUS POINTS TO IMPROVE TRAFFIC FLOW. (08CCN)	С	SPB	2009	700,000	AUTHORIZED
PERRY	10-8502							=	CONSTRUCT A LOW WATER BRIDGE AT DUNRAVEN. (08CCN)	D	SPB	2009	200,000	AUTHORIZED
PERRY	10-8502							BRIDGE REPLACEMEN	CONSTRUCT A LOW WATER BRIDGE AT DUNRAVEN. (08CCN)	R	SPB	2009	50,000	ESTIMATED
PERRY	10-8502								CONSTRUCT A LOW WATER BRIDGE AT DUNRAVEN. (08CCN)	U	SPB	2009	50,000	ESTIMATED
PERRY	10-8502							BRIDGE REPLACEMEN	CONSTRUCT A LOW WATER BRIDGE AT DUNRAVEN. (08CCN)	С	SPB	2009	1,250,000	ESTIMATED
PIKE	12-281		194		0.7	21.3	22	SAFETY(P)	CURVE REVISION AND PASSING LANES ON KY-194 NEAR DESKINS BRANCH (08CCR)	R	SPB	2009	830,000	ESTIMATED
PIKE	12-281	KY	194		0.7	21.3	22		CURVE REVISION AND PASSING LANES ON KY-194 NEAR DESKINS BRANCH (08CCR)	U	SPB	2009	330,000	ESTIMATED

COUNTY	ITEM ID	PREFIX	ROUTE NO	SUFF LENGTH	BMP1	EMP1	TYPEWORK	PRECON DESCRIPTION	PHASE	FUND	YEAR	SYP AMOUNT	STAGE
PIKE	12-298.3	KY	199	1.4	7.9	9.3	, ,	KY-199 SPOT IMPROVEMENT (PRIORITY 3); IMPROVE INTERSECTION WITH KY-1056 AND RELOCATE PORTIONS OF KY- 199 ALONG OLD NORFOLK SOUTHERN RAILROAD BED @ MCANDREWS. (2002BOPC) (08CCR)	R	SPB	2009	1,450,000	ESTIMATED
PIKE	12-298.3	KY	199	1.4	7.9	9.3	,	KY-199 SPOT IMPROVEMENT (PRIORITY 3); IMPROVE INTERSECTION WITH KY-1056 AND RELOCATE PORTIONS OF KY- 199 ALONG OLD NORFOLK SOUTHERN RAILROAD BED @ MCANDREWS. (2002BOPC) (08CCR)	U	SPB	2009	710,000	ESTIMATED
PIKE	12-8101	KY	3419	0.1	4.67	4.71	REPLACEMENT(P)	REPLACEMENT OF BRIDGE ON KY 3419 OVER SMITH FORK AT THE INTERSECTION OF KY-632. (02CCN)(06CCN) (08CCR)	D	SPB	2009	320,000	AUTHORIZED
PIKE	12-8101	KY	3419	0.1	4.67	4.71		REPLACEMENT OF BRIDGE ON KY 3419 OVER SMITH FORK AT THE INTERSECTION OF KY-632. (02CCN)(06CCN) (08CCR)	R	SPB	2009	170,000	ESTIMATED
PIKE	12-8101	KY	3419	0.1	4.67	4.71		REPLACEMENT OF BRIDGE ON KY 3419 OVER SMITH FORK AT THE INTERSECTION OF KY-632. (02CCN)(06CCN) (08CCR)	U	SPB	2009	170,000	ESTIMATED
PIKE	12-8101	KY	3419	0.1	4.67	4.71		REPLACEMENT OF BRIDGE ON KY 3419 OVER SMITH FORK AT THE INTERSECTION OF KY-632. (02CCN)(06CCN) (08CCR)	С	SPB	2009	790,000	ESTIMATED
PIKE	12-8500	KY	3218		0	0.713	` ,	IMPROVE AIRPORT ACCESS ROAD FROM KY-2061. (08CCN)	С	SPB	2009	4,000,000	ESTIMATED
PIKE	12-8501	CS	1192		0	0.793	RECONSTRUCTION(O)	THOMPSON ROAD WIDENING PROJECT FROM US-23 TO NEAR THE US-119 CONNECTOR. (WORK TO BE PERFORMED BY THE CITY OF PIKEVILLE AS PER AGREEMENT) (SUPPLEMENTAL FUNDING FOR PROJECT 12-143). (08CCN)	С	SPB	2009	556,000	ESTIMATED

									-,					
COUNTY	ITEM ID	PREFIX	ROUTE NO	SUFF	LENGTH	BMP1	EMP1	TYPEWORK	PRECON DESCRIPTION	PHASE	FUND	YEAR	SYP AMOUNT	STAGE
ROBERTSON	6-8505	KY	616			7.1	7.3		KY-616 FROM 0.6 MILES NORTH OF US-62 AT MP 7.1 TO MP 7.3 RECONSTRUCT CURVE, HORIZONTAL AND VERTICAL REALIGNMENT, AND IMPROVE SIGHT DISTANCE. (SUPPLEMENTAL FUNDING TO ALREADY AUTHORIZED PROJECT). (08CCN)	O	SPB	2009	475,000	ESTIMATED
ROBERTSON	6-8506	KY	616					DESIGN ENGINEERING(O)	SCOPING STUDY FOR SPOT IMPROVEMENTS ON ENTIRE LENGTHS OF KY-616 AND KY-617 IN ROBERTSON COUNTY. (08CCN)	О	SPB	2009	200,000	AUTHORIZED
ROCKCASTLE	8-8503	US	150					NEW ROUTE(O)	PROVIDE FUNDS TO THE ROCKCASTLE COUNTY FISCAL COURT FOR THE CONSTRUCTION OF A NEW ACCESS ROAD, LIGHTING, AND DRAINAGE FOR THE INDUSTRIAL PARK ON US- 150. (08CCN)	O	SPB	2009	1,300,000	AUTHORIZED
ROCKCASTLE	8-8507	US	25			14.25	14.35	SAFETY(P)	CONSTRUCT A TURN LANE, PURCHASE RIGHT-OF-WAY, AND INSTALL A TURN SIGNAL AT THE INTERSECTION OF US-25 (RICHMOND STREET) WITH SCHOOL STREET AND NEWCOMB STREET. (PAID TO THE CITY OF MT. VERNON). (08CCN)	C	SPB	2009	200,000	ESTIMATED
ROWAN	9-7030	KY	519		2	2.464	4.464	MINOR WIDENING(O)	WIDEN KY-519 FROM THE INTERSECTION OF KY-801 AND EXTENDING 2.0 MILES NORTH. (98CCN) (08CCR)	R	SPB	2009	770,000	ESTIMATED
ROWAN	9-7030	KY	519		2	2.464	4.464	MINOR WIDENING(O)	WIDEN KY-519 FROM THE INTERSECTION OF KY-801 AND EXTENDING 2.0 MILES NORTH. (98CCN) (08CCR)	U	SPB	2009	110,000	ESTIMATED

COUNTY	ITEM ID	PREFIX	ROUTE NO	SUFF LENGTH	BMP1	EMP1	TYPEWORK	PRECON DESCRIPTION	PHASE	FUND	YEAR	SYP AMOUNT	STAGE
ROWAN	9-8406	KY	377	15.3	0	15.339	RECONSTRUCTION(O)	RECONSTRUCT KY-377 FROM KY- 32 TO THE LEWIS COUNTY LINE TO IMPROVE SAFETY, CAPACITY, EFFICIENCY, AND HIGHWAY SYSTEMS CONNECTIVITY IN PREPARATION OF A NEW INTERCHANGE ON I-64 AT MP 3.1. (08CCN)	Р	SPB	2009		REESTIMATED
ROWAN	9-8406	KY	377	15.3	0	15.339	RECONSTRUCTION(O)	RECONSTRUCT KY-377 FROM KY- 32 TO THE LEWIS COUNTY LINE TO IMPROVE SAFETY, CAPACITY, EFFICIENCY, AND HIGHWAY SYSTEMS CONNECTIVITY IN PREPARATION OF A NEW INTERCHANGE ON I-64 AT MP 3.1. (08CCN)	D	SPB	2009	1,216,650	AUTHORIZED
ROWAN	9-8502	KY	801				SURFACE(O)	AIRPORT ROAD ACCESS FROM KY-801. (08CCN)	D	SPB	2009	150,000	AUTHORIZED
ROWAN	9-8502	KY	801				SURFACE(O)	AIRPORT ROAD ACCESS FROM KY-801. (08CCN)	С	SPB	2009	1,850,000	AUTHORIZED
RUSSELL	8-108	US	127	3.3	8.129	11.573	RECONSTRUCTION(O)	US127 FROM KY-55 NEAR FREEDOM TO THE JAMESTOWN BYPASS. (PHASE II DESIGN ONLY. PHASE I DESIGN SHOWN UNDER 8-115.00) (00CCR) (08CCR)	R	SPB	2009	2,630,000	ESTIMATED
RUSSELL	8-108	US	127	3.3	8.129	11.573	RECONSTRUCTION(O)	US127 FROM KY-55 NEAR FREEDOM TO THE JAMESTOWN BYPASS. (PHASE II DESIGN ONLY. PHASE I DESIGN SHOWN UNDER 8-115.00) (00CCR) (08CCR)	C	SPB	2009	1,560,000	ESTIMATED
RUSSELL	8-8504	US	127		17.7	18.1	NEW ROUTE(O)	CONSTRUCT A NEW INTERCHANGE FROM US-127 ON THE CUMBERLAND PARKWAY. (08CCN)	D	SPB	2009	250,000	AUTHORIZED
RUSSELL	8-8504	US	127		17.7	18.1	NEW ROUTE(O)	CONSTRUCT A NEW INTERCHANGE FROM US-127 ON THE CUMBERLAND PARKWAY. (08CCN)	R	SPB	2009	300,000	ESTIMATED

COUNTY	ITEM ID	PREFIX	ROUTE	SUFF	LENGTH	BMP1	EMP1	TYPEWORK	PRECON DESCRIPTION	PHASE	FUND	YEAR	SYP	STAGE
BUIGOSU	0.0504		NO			4	10.1	NEW BOUTE(O)			0.00	0000	AMOUNT	FOTILIATED
RUSSELL	8-8504	US	127			17.7	18.1	NEW ROUTE(O)	CONSTRUCT A NEW INTERCHANGE FROM US-127 ON	U	SPB	2009	300,000	ESTIMATED
									THE CUMBERLAND PARKWAY.					
									(08CCN)					
RUSSELL	8-8504	US	127			17.7	18.1	NEW ROUTE(O)	CONSTRUCT A NEW	С	SPB	2009	1,750,000	ESTIMATED
									INTERCHANGE FROM US-127 ON					
									THE CUMBERLAND PARKWAY.					
									(08CCN)					
SCOTT	7-102.1				2.8			BYPASS(O)	GEORGETOWN NORTHWEST	R	SPB	2009	2,370,000	ESTIMATED
									BYPASS (PRIORITY SECTION);					
									FROM US-460, EAST TO KY-32.					
									(2004BOPC)(SEE 7-102.01 FOR "HPP" COMPONENT) (08CCR)					
SCOTT	7-102.1				2.8			BYPASS(O)	GEORGETOWN NORTHWEST	U	SPB	2009	1,980,000	ESTIMATED
100011	7 102.1				2.0			B117(00(0)	BYPASS (PRIORITY SECTION);		0. 5	2000	1,500,000	LOTIMIXTED
									FROM US-460, EAST TO KY-32.					
									(2004BOPC)(SEE 7-102.01 FOR					
									"HPP" COMPONENT) (08CCR)					
SCOTT	7-8306	KY	620		1.37	11.26	12.63	` ,	WIDEN/IMPROVE SHOULDERS ON	С	SPB	2009	1,560,000	ESTIMATED
									KY-620. (06CCN) (08CCR)					
SPENCER	5-395	KY	44			7.45	8.45		KY-44 WIDENING FROM OAK	С	SPB	2009	7,320,000	ESTIMATED
TODD	0.455	107	404			10.1	40.5		TREE WAY TO KY-1633. (08CCR)	0	000	0000	050 000	ALITUODIZED
TODD	3-155	KY	181			18.4	18.5	SAFETY(P)	CONSTRUCT A LEFT-TURN LANE ON KY 181 AT ENTRANCE TO	С	SPB	2009	250,000	AUTHORIZED
									NORTH TODD ELEMENTARY					
									SCHOOL, NORTH OF KY 507					
									INTERSECTION. (08CCN)					
TODD	3-8501	KY	181			8.5	8.6	SAFETY(P)	CONSTRUCT A LEFT TURN LANE	R	SPB	2009		AUTHORIZED
								, ,	FROM KY-181 INTO SOUTH TODD					
									ELEMENTARY SCHOOL. (08CCN)					
TODD	3-8501	KY	181			8.5	8.6	SAFETY(P)	CONSTRUCT A LEFT TURN LANE	U	SPB	2009		AUTHORIZED
									FROM KY-181 INTO SOUTH TODD					
									ELEMENTARY SCHOOL. (08CCN)					
TODD	3-8501	ΚV	181			8.5	8.6	SAFETY(P)	CONSTRUCT A LEFT TURN LANE	С	SPB	2009	250,000	AUTHORIZED
.000	0 0001	I IXI				0.0	0.0		FROM KY-181 INTO SOUTH TODD		0, 0	2003	200,000	ASTRONIZED
									ELEMENTARY SCHOOL. (08CCN)					
									(,,,,,,,,,,,,,,,,,,,,,,,,,,,,,,,,,,,,,,					
UNION	2-79.2	US	60		4.3	23.231	26.069	RECONSTRUCTION(O)	PADUCAH-HENDERSON;	D	SPB	2009	2,080,000	ESTIMATED
									RECONSTRUCT US60 FROM					
									WAVERLY BYPASS TO CORYDON					
									BYPASS. (PRIORITY					
									SECTION)(08CCR)					

COUNTY	ITEM ID	PREFIX	ROUTE NO	SUFF	LENGTH	BMP1	EMP1	TYPEWORK	PRECON DESCRIPTION	PHASE	FUND	YEAR	SYP AMOUNT	STAGE
UNION	2-122.01	US	60		3.7	17.8	21.5	MAJOR WIDENING(O)	PADUCAH-HENDERSON; MORGANFIELD BYPASS TO WAVERLY (08CCR)	R	SPB	2009	3,860,000	ESTIMATED
UNION	2-122.01	US	60		3.7	17.8	21.5	MAJOR WIDENING(O)	PADUCAH-HENDERSON; MORGANFIELD BYPASS TO WAVERLY (08CCR)	U	SPB	2009	2,710,000	ESTIMATED
WARREN	3-102.1	KY	884		1.2	8.622	9.631	MAJOR WIDENING(O)	IMPROVE THREE SPRINGS ROAD TO REDUCE CONGESTION AT INTERSECTION WITH SCOTTSVILLE ROAD. (08CCR)	R	SPB	2009	1,050,000	ESTIMATED
WARREN	3-102.1	KY	884		1.2	8.622	9.631	MAJOR WIDENING(O)	IMPROVE THREE SPRINGS ROAD TO REDUCE CONGESTION AT INTERSECTION WITH SCOTTSVILLE ROAD. (08CCR)	U	SPB	2009	1,040,000	ESTIMATED
WARREN	3-131	US	31	W	0.07	11.805	11.878	SAFETY(P)	CONSTRUCT INTERSECTION IMPROVEMENTS AT US-31W BYPASS AND CHESTNUT STREET/UNIVERSITY BLVD/LOVING WAY.(06CCR) (08CCR)	R	SPB	2009	470,000	ESTIMATED
WARREN	3-131	US	31	W	0.07	11.805	11.878	SAFETY(P)	CONSTRUCT INTERSECTION IMPROVEMENTS AT US-31W BYPASS AND CHESTNUT STREET/UNIVERSITY BLVD/LOVING WAY.(06CCR) (08CCR)	U	SPB	2009	760,000	ESTIMATED
WARREN	3-316	KY	2158		1.4	0	1.4	MAJOR WIDENING(O)	WIDEN CUMBERLAND TRACE FROM US 231 TO 1.4 MILE NORTH OF US 231 "DESIGN BEING DONE UNDER 3-252.00" (08CCR)	С	SPB	2009	4,330,000	ESTIMATED
WAYNE	8-109.1	KY	90		14	11.034	25.235	SAFETY(P)	COMPLETE DESIGN ON KY 90 TO ADD PASSING LANES BETWEEN MONTICELLO AND THE PULASKI CO. LINE. (04CCN) (08CCR)	D	SPB	2009	760,000	AUTHORIZED
WAYNE	8-110	CS	1125		0.86	0	0.863	MINOR WIDENING(O)	WIDEN WASHMAN LANE FROM COLUMBIA AVENUE TO THE BYPASS IN MONTICELLO. (08CCR)	D	SPB	2009	110,000	AUTHORIZED

COUNTY	COUNTY ITEM ID PREFIX ROUTE SUFF LENGTH BMP1 EMP1 TYPEWORK PRECON DESCRIPTION PHASE FUND YEAR SYP STAGE									OTA CE				
COUNTY	HEMID	PREFIA	NO	SUFF	LENGIH	BIMPT	EMPT	TYPEWORK	PRECON DESCRIPTION	PHASE	FUND	YEAR	SYP AMOUNT	STAGE
WAYNE	8-110	CS	1125		0.86	0	0.863	( )	WIDEN WASHMAN LANE FROM COLUMBIA AVENUE TO THE BYPASS IN MONTICELLO. (08CCR)	R	SPB	2009	210,000	ESTIMATED
WAYNE	8-110	CS	1125		0.86	0	0.863		WIDEN WASHMAN LANE FROM COLUMBIA AVENUE TO THE BYPASS IN MONTICELLO. (08CCR)	U	SPB	2009	80,000	ESTIMATED
WEBSTER	2-143	US	41	А	4	8.363	12.363	NEW ROUTE(O)	RECONSTRUCT US 41A BETWEEN PROVIDENCE AND DIXON (04CCN)(08CCR)	D	SPB	2009	1,760,000	ESTIMATED
WHITLEY	11-8520								CONSTRUCT A NEW ACCESS ROAD INTO THE CORBIN REGIONAL CENTER. (08CCN)	С	SPB	2009	300,000	ESTIMATED
WOLFE	10-8101	KY	205		6.39	0	6.394	RECONSTRUCTION(O)	RECONSTRUCT KY-205 FROM THE WOLFE/BREATHITT CO. LINE TO THE MOUNTAIN PARKWAY (PHASE 1). (02CCN)(06CCR)(08CCR)	R	SPB	2009	2,630,000	ESTIMATED
WOLFE	10-8101	KY	205		6.39	0	6.394	RECONSTRUCTION(O)	RECONSTRUCT KY-205 FROM THE WOLFE/BREATHITT CO. LINE TO THE MOUNTAIN PARKWAY (PHASE 1). (02CCN)(06CCR)(08CCR)	U	SPB	2009	1,560,000	ESTIMATED
WOLFE	10-8102	KY	191		4	10.256	14.298	SAFETY(P)	HILL AND CURVE CORRECTION ON KY-191 BETWEEN HAZEL GREEN AND KY-205. (02CCN)(08CCR)	D	SPB	2009	260,000	AUTHORIZED
WOLFE	10-8503	KY	9009			43.1	46.2	<b>、</b>	MOUNTAIN PARKWAY WIDENING AND SAFETY IMPROVEMENTS FROM MP 43.1 TO MP 46.2 (KY-191 OVERPASS). (FUNDING TO SUPPLEMENT PROJECT 10-139.00 WHICH WAS LET ON OCTOBER 19, 2007.) (08CCN)	С	SPB	2009	20,000,000	AUTHORIZED
WOODFORD	7-292.10	CS	1021					NEW ROUTE(O)	CROSSFIELD DRIVE EXTENSION COMPLETION. (08CCN) (FUNDING MOVED TO 7-8402)	R	SPB	2009		AUTHORIZED
WOODFORD	7-292.10		1021						CROSSFIELD DRIVE EXTENSION COMPLETION. (08CCN) (FUNDING MOVED TO 7-8402)	U	SPB	2009		AUTHORIZED
WOODFORD	7-292.10	CS	1021						CROSSFIELD DRIVE EXTENSION COMPLETION. (08CCN) (FUNDING MOVED TO 7-8402)	С	SPB	2009		AUTHORIZED

COUNTY	ITEM ID	PREFIX	ROUTE NO	SUFF	LENGTH	BMP1	EMP1	TYPEWORK	PRECON DESCRIPTION	PHASE	FUND	YEAR	SYP AMOUNT	STAGE
WOODFORD	7-8402	CS	1021					NEW ROUTE(O)	CROSSFIELD DRIVE EXTENSION COMPLETION. (08CCN) (FUNDING MOVED TO 7-292.10)	R	SPB	2009	3,000,000	REESTIMATED
WOODFORD	7-8402	CS	1021					NEW ROUTE(O)	CROSSFIELD DRIVE EXTENSION COMPLETION. (08CCN) (FUNDING MOVED TO 7-292.10)	U	SPB	2009	800,000	REESTIMATED
WOODFORD	7-8402	CS	1021					NEW ROUTE(O)	CROSSFIELD DRIVE EXTENSION COMPLETION. (08CCN) (FUNDING MOVED TO 7-292.10)	С	SPB	2009	2,000,000	REESTIMATED

#### APPENDIX C KENTUCKY'S "MEGA-PROJECTS"

As the 2010 Enacted Biennial Highway Plan was developed, strong consideration was given to the funding needs associated with four "Mega-Projects" located in Kentucky. The term "Mega-Project" is a reference to the fact that each project will cost near, or in excess of, \$1 billion. As the following map shows, these projects are (1) the Louisville Bridges project, (2) the Interstate 71/75 Brent Spence Bridge congestion relief project in northern Kentucky, (3) the Proposed Interstate 66 project in southeastern Kentucky, and (4) the Proposed Interstate 69 project in far western Kentucky. Each of these projects would be an expensive, but welcome, addition to Kentucky's highway system.

Each of the four "Mega-Projects" is underway, with varying levels of progress achieved. This appendix provides a description, an approximate total cost, and a brief report on the progress to-date for each project.

#### The Louisville Bridges

The Louisville Bridges project is located in the Louisville metropolitan area and involves a two-part approach to resolving traffic congestion problems in the region. The existing highway network features a myriad of interstate highway facilities (Interstates 64, 65, and 71) that all meet in a tangled maze of ramps known locally as "Spaghetti Junction" in downtown Louisville. Immediately associated with Spaghetti Junction is the Interstate 65 Kennedy Bridge, which links downtown Louisville with Jeffersonville, Indiana. Since there are no true outer beltways linking the Kentucky and Indiana portions of the Greater Louisville Area, virtually all north-south and east-west traffic is forced through Spaghetti Junction. This creates traffic delays of major proportions during peak morning and afternoon rush hours.

While Spaghetti Junction and the Kennedy Bridge certainly need to be modernized, transportation professionals understand that a major culprit in downtown Louisville's traffic congestion is the absence of a "relief valve." To truly accommodate future traffic in the Louisville area, it is essential to connect together the dangling ends of Interstate 265 east of Louisville. This can be accomplished by building a new bridge over the Ohio River in the vicinity of Prospect, Kentucky, and Utica, Indiana. This new "East End Bridge" would provide an alternative route to Spaghetti Junction and would work in concert with the "Downtown Bridge" to move traffic efficiently through the region.

Much work has been done over the past few years to complete an Environmental Impact Statement for the Louisville Bridges project and design work is now fully underway. In addition, a Louisville Bridge Initial Financial Plan was prepared and approved by FHWA. The costs for this project over the multi-year project life are expected to approach \$4.1 billion. Recognizing the dependence of each bridge on the other, a careful balance has been crafted to pursue both new bridges in a harmonious manner. Of principal concern to the FHWA is the manner in which each state will deliver funds to the continuing project development effort. Indiana has accommodated their share of the Louisville Bridges in their Ten-Year Highway Plan. This edition of Kentucky's Highway Plan contains \$536 million of traditional federal-aid highway funding and if a legislatively-enabled bi-state authority can develop an innovative funding concept for the project, \$1.4 billion of innovative finance funding through the Year 2016. This represents Kentucky's strong commitment toward the Louisville Bridges Project.

#### The Interstate 71/75 Brent Spence Bridge

The Interstate 71/75 Brent Spence Bridge is the focal point for some of the heaviest traffic volumes in Kentucky as these two major north-south interstates cross the Ohio River between Covington, Kentucky and Cincinnati, Ohio. This bridge not only serves traffic between two major urban centers, but it also connects the downtown areas with one of the world's busiest airports, the Greater Cincinnati/Northern Kentucky Airport located in Boone County, Kentucky. In recent years, the existing double-deck bridge has been "re-striped" to carry additional lanes of traffic and, although the bridge is still structurally strong as indicated by its sufficiency rating of 64.0 out of a possible 100 points, it is functionally outdated.

Recognizing the old bridge's inability to meet today's traffic demands, and knowing that the situation will only worsen in the years ahead, metropolitan transportation planners are working with the KYTC and the Ohio Department of Transportation (ODOT) to craft a reasonable solution. Design studies are currently underway to narrow the options for a new Ohio River bridge, from which further project development work can determine the most desirable means of solving the traffic problem at this location. There are environmental issues, downtown redevelopment concerns, and physical alignment constraints that work together to make this a very challenging project. Accordingly, one of the most challenging considerations will be the project cost, which is estimated at over \$2 billion. Kentucky's share of the project cost is estimated to be over \$1 billion, with approximately \$30 million currently available through federal congressional earmark funding for design, right-of-way, and utility phases. Additional funding is made available for this project in the 2010 Enacted Biennial Highway Plan, but traditional funding will not be sufficient to fully cover Kentucky's share of costs for this project.

#### **Proposed Interstate 66**

The Proposed Interstate 66 (TransAmerica) Corridor in southeastern Kentucky extends from Interstate 65 near Bowling Green along the Cumberland Parkway to west of Somerset, from which it departs and extends north and east around Somerset, then along KY 80 and south to Interstate 75 south of London. From Interstate 75, the Corridor extends eastward along the Hal Rogers Parkway to Hazard before heading east to US 23 south of Pikeville. From US 23 south of Pikeville, the Proposed Interstate 66 would extend across the rugged mountainous terrain of Pike County to the existing US 52 (Proposed Interstate 74 Corridor) near Matewan, West Virginia. Along this course, the Proposed Interstate 66 would pass through some of the most severely economically distressed counties in Appalachia.

At the present time, there are three independent segments of the Proposed Interstate 66 that are involved in some degree of highway project development. The first of these segments is the north bypass of Somerset, which will serve to provide a high-speed connection from the Cumberland Parkway to KY 80 east of Somerset. Preliminary engineering and environmental studies have been completed, with design and right-of-way activity scheduled to proceed in the very near future. The Cumberland Parkway to US 27 segment of this project is under construction, and the Somerset southwest bypass is also under construction. These two projects together will offer a US 27 west bypass of Somerset. The section of the north bypass from US 27 to KY 80 east of Somerset is currently in the right-of-way and utility phase of the project.

The second active Proposed Interstate 66 project in southeastern Kentucky is the connector between KY 80 east of Somerset and Interstate 75 south of London. Preliminary engineering, environmental work, and the financial plan are currently on hold for this section, pending resolution of funding issues. There are many environmental issues associated with this project including involvement with the Daniel Boone National Forest, a wild and scenic stretch of the Rockcastle River, and numerous cliffline, cave, and cultural/historic concerns. There has been, and will continue to be, considerable public involvement and coordination with resource agencies to minimize the environmental effects of this project. The total estimated cost of the Somerset to London section of the Proposed Interstate 66 is over \$500 million.

The third section of the Proposed Interstate 66 that is being developed is the portion of the route between US 23 south of Pikeville and US 52 (Proposed Interstate 74) in West Virginia. An Environmental Impact Statement for this segment of Interstate 66 has been completed, and the preliminary right-of-way plans have been completed for a 6-mile section in Pike County. While environmental issues have proven to be minimal in the Pike County area, the rugged terrain makes this one of the most expensive sections of the Proposed Interstate 66 to build. It is expected that it will cost more than \$1 billion to complete this connection between US 23 and US 52.

#### **Proposed Interstate 69**

The Proposed Interstate 69 is being pursued in some manner by every state it traverses, from south Texas to the Michigan border with Canada. The impetus for Interstate 69 is Latin American trade and the overland transportation need to link Latin America with Canada and the northeastern United States. The states involved in this project are Texas, Louisiana, Arkansas, Mississippi, Tennessee, Kentucky, Indiana, and Michigan. An Environmental Impact Statement has been prepared for the entire route, with the "purpose and need" of the project focused squarely on freight movement.

In Kentucky, Interstate 69 will follow the existing Purchase Parkway from the Tennessee State line to Interstate 24, then Interstate 24 to the Western Kentucky Parkway, then the Western Kentucky Parkway to the Pennyrile Parkway, then the Pennyrile Parkway north to Henderson. At Henderson, a new route (including a new Ohio River bridge) will be required to connect to Interstate 64 in southern Indiana. Both Tennessee and Indiana are actively engaged in pursuing their own segments of Interstate 69, and each state has cooperated in studies to assess connections at the state lines.

For Interstate 69 to become fully functional in Kentucky, it is expected that the existing parkway system will have to be upgraded. The Purchase, Western Kentucky, and Pennyrile Parkways are all limited access, four-lane divided Brent Spence Bridge highways, but there are spot locations where access control would have to be tightened and shoulder widths, clear zones, and bridge dimensions addressed before interstate highway design standards are achieved in full. It is expected that such upgrades could cost \$700 million or more if full federal interstate standards are to be achieved. The 2010 Enacted Biennial Highway Plan Louisville Bridges includes several smaller projects aimed at gaining approval for formal federal I-69 designation. At Henderson, the new route and its new Ohio River bridge will likely cost an additional \$800 million to complete. The KYTC has recently completed a study of the parkway upgrade needs from Interstate 24 to Henderson and has worked with Indiana to develop a Draft Environmental Impact Statement for the new Ohio River crossing at Henderson. Continuing work In Western Ky on the Interstate 69 connection between Through Southern Ky Kentucky and Indiana will depend upon the financial support that can be garnered for the project through federal reauthorization and appropriations processes.