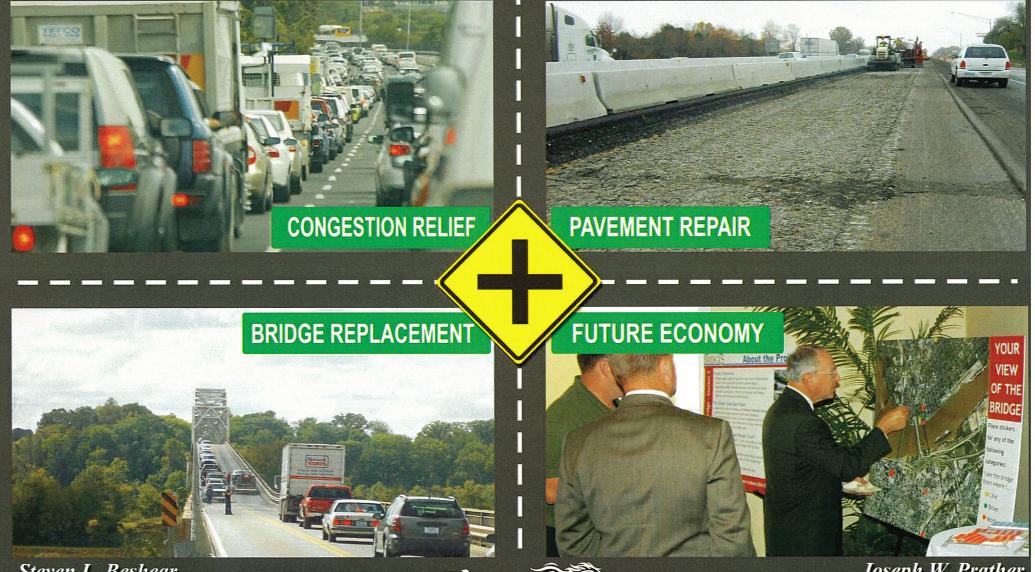
Kentucky's 2008 Highway Plan As Approved by the 2009 General Assembly "Transportation at a Crossroads: Choosing the Right Path for Kentucky"



Steven L. Beshear Governor Commonwealth of Kentucky



Joseph W. Prather Secretary Kentucky Transportation Cabinet



TRANSPORTATION CABINET Frankfort, Kentucky 40622 www.transportation.ky.gov/

Joe W. Prather Secretary

June 10, 2009

TO: Recipients of the Kentucky Transportation Cabinet's 2008 Highway Plan as approved by the 2009 General Assembly

Steven L. Beshear

Governor

On behalf of Governor Steve Beshear, the Kentucky Transportation Cabinet (KYTC) is pleased to present the 2008 Highway Plan, as approved by the 2009 General Assembly. As required by the *Kentucky Revised Statutes, Chapter 176*, this Plan is the vehicle through which major highway improvement projects scheduled for the upcoming biennium are submitted to the Kentucky General Assembly for approval. It also outlines the intent of the KYTC to pursue a specific list of projects over the coming years.

The Executive Budget, which was enacted by the 2008 General Assembly through HB 406 and modified by the 2009 General Assembly, works to meet the many challenges and obligations that lie ahead to the extent that available revenues will permit. This is certainly true of the state Road Fund which is facing steep declines in revenues and ever-increasing road construction prices. The prices associated with steel, asphalt, and other road-building materials have soared by 40% over the past few years.

As we assess the Transportation Cabinet's ability to meet future highway needs, we must recognize that when projects cost more, careful choices must be made about the type and extent of road system improvements we pursue. Kentucky's highway infrastructure represents a huge public capital investment that must be protected. Accordingly, the *2008 Highway Plan*, as approved by the 2009 General Assembly, contains many priority operational, maintenance, safety, pavement restoration, and bridge repair projects. As important as upgrading our existing infrastructure is today, the need is also great to adequately provide for the economy of tomorrow. Nowhere else in the state does that ring more true than in Louisville, Kentucky's largest city and premier economic engine.



An Equal Opportunity Employer M/F/D

Recipients of the Kentucky Transportation Cabinet's 2008 Highway Plan as approved by the 2009 General Assembly Page 2 June 10, 2009

Without significant investment in a \$4.1 billion project designed to complete I-265 east of the city, reconstruct the aging Kennedy Interchange, and build a new downtown I-65 Ohio River crossing, Louisville will become an interstate freight bottleneck rather than the economic hub it can become if such investments are made. It is against the backdrop of carefully weighed maintenance, operational, safety, and economic issues that this Highway Plan was developed.

Including the remaining dollars for Fiscal Year 2009 and looking ahead through the Year 2014, the *2008 Highway Plan*, as approved by the 2009 General Assembly, is based on expectations that \$5.6 billion of state and federal highway dollars will be available to address transportation needs throughout the state during that time frame. It is necessary to note that the annual funding expectations for this edition of the Highway Plan have been balanced against projects scheduled for that year for every category except the State Construction Program (SP). As a result of Executive and Legislative Branch decisions dating back to the Year 2000, the SP Account has not been fiscally balanced for the past four editions of the Highway Plan. Our efforts to also factor inflation into the costs of projects throughout the *2008 Highway Plan* have now yielded an SP Account that contains over \$3 billion more in projects than funding exists to finance. In truth, the SP Account is essentially a "15-Year Plan" rather than a "Six-Year Plan."

Providing a safe and reliable transportation system that delivers economic opportunity and enhances the quality of life for all Kentuckians is the objective of the KYTC. The *2008 Highway Plan*, as approved by the 2009 General Assembly, provides a road map that is built around this objective in order to responsibly address our transportation system priorities within the funding resources available. It is the desire of Governor Beshear that we manage the responsibility for Kentucky's road network effectively and above reproach. We assure the citizens of the Commonwealth that we are working honorably, every day, to rebuild trust and credibility in Kentucky's highway programs.

Sincerely Joe Prather Secretary



KENTUCKY 2008 HIGHWAY PLAN As approved by the 2009 General Assembly

http://transportation.ky.gov/progmgmt/08highwayplan.html

"To provide a safe, secure, and reliable highway system that ensures the efficient mobility of people and goods, thereby enhancing both the quality of life and the economic vitality of the Commonwealth."

JUNE 2009



KENTUCKY TRANSPORTATION CABINET DEPARTMENT OF HIGHWAYS 2008 HIGHWAY PLAN As approved by the 2009 General Assembly

TABLE OF CONTENTS

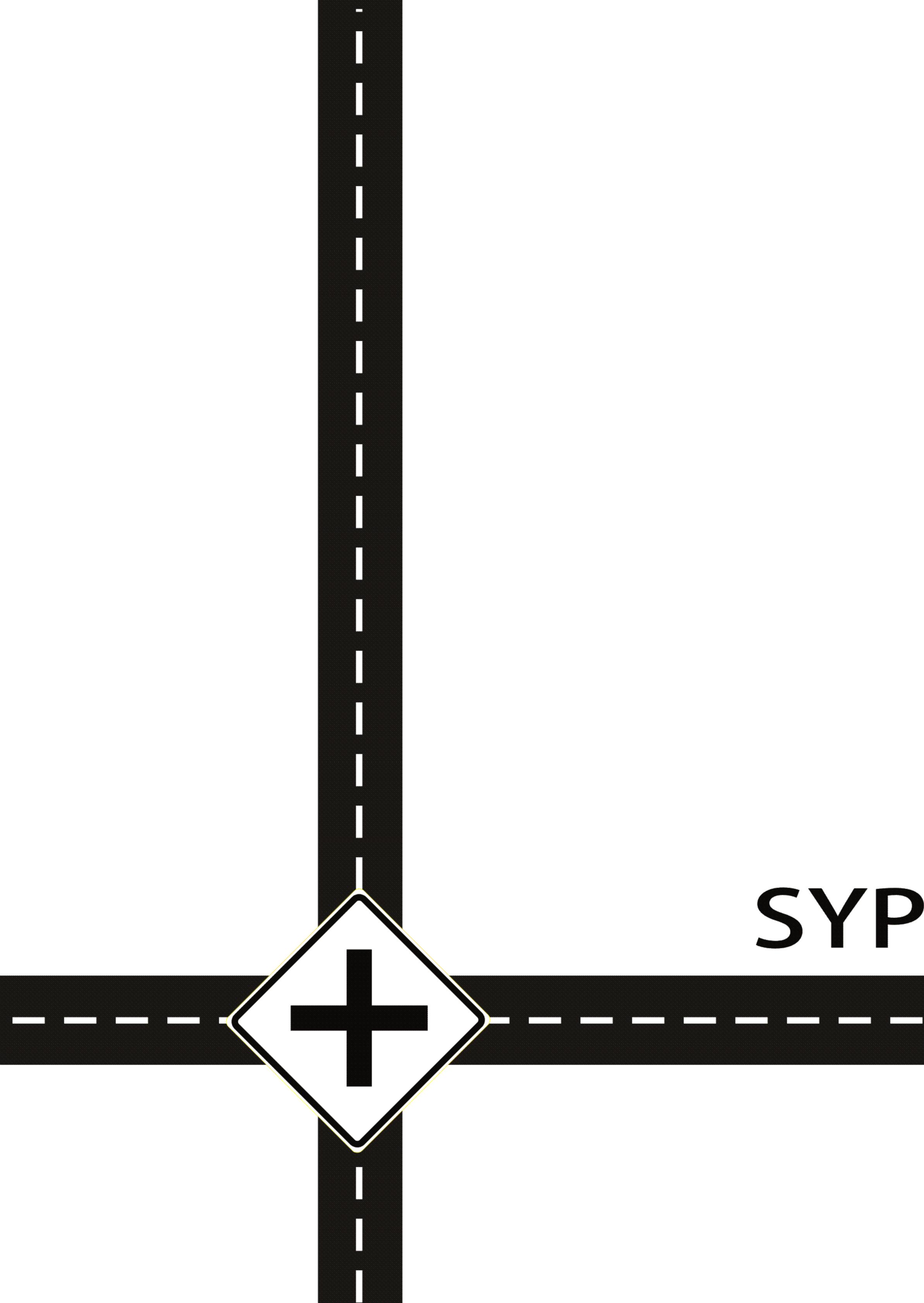
- I. THE PROBLEM: "DOES THE PUBLIC UNDERSTAND?"
- II. THE ISSUES: "HOW DO WE ATTAIN PUBLIC TRUST?"
- III. INCOME VS. OUTGO: "HOW CAN REALITY TEMPER PUBLIC EXPECTATIONS?"
- IV. THE TRUTH: "THIS IS NOT A SIX-YEAR PLAN!"
- V. LOCATION MAPS BY HIGHWAY DISTRICT
- VI. PROJECT LISTING BY COUNTY

APPENDICES

- APPENDIX A: GARVEE PROGRAM STATUS
- APPENDIX B: 2006 BOND PROGRAM STATUS
- APPENDIX C: MEGA-PROJECT STATUS

LIST OF FIGURES


- FIGURE 1: OVERVIEW OF TRANSPORTATION FUNDING IN KENTUCKY
- FIGURE 2: 2008 HIGHWAY PLAN FUNDING BY CATEGORY
- FIGURE 3: 2008 HIGHWAY PLAN FUNDING LEVELS, OVERALL STATE AND FEDERAL
- FIGURE 4: 2008 HIGHWAY PLAN FUNDING LEVELS, FEDERAL PROGRAM BREAKDOWN BY YEAR
- FIGURE 5: PROJECTED FY 2008-2010 NET ROAD FUND CASH BALANCE
- FIGURE 6: FY 2008-2014 LOUISVILLE BRIDGES PROJECTED OUTLAYS





SYP NARRATIVE





I. The Problem: "Does the Public Understand?"

or the past 50 years, Kentucky has constructed a federal and state subsidized highway and bridge network that appears to provide unlimited access and mobility at no cost. The public tends to think about travel on the highway system in the context of the trip being made. Whether it is to work, to school, to shop, to vacation, or to leisure activities, we assume that when we pull out of our driveways that we are going to be able to travel safely, while tolerating some degree of acceptable congestion, to our chosen destination via the highway network. We have grown to take for granted "usability" of the highway system because it has never been endangered. If there was a pothole to be fixed, it was fixed. If there were new traffic signals or signs needed, they appeared. If new highway capacity was needed to make our trip easier, it miraculously appeared or was at least in the "talking" stages of being planned for the future. Even with no new revenue growth, roads and bridges were maintained and new capacity was added to the network. It was just a matter of where the priorities for spending money were, as determined by transportation agencies, Congress, and state legislatures.

For the most part, Kentucky's citizens do not have a clear understanding of how motor fuel taxes and user fees are included in the price of a gallon of gasoline. This creates unique difficulties for transportation agencies when the public watches the price of a gallon of gas steadily climb as they have in the past few years to almost \$4 per gallon and then fall to \$1.50 per gallon in a matter of weeks. The public is unable to fully appreciate that the 38 cents per gallon that goes to state and federal tax coffers has remained relatively constant for decades. While there are other factors that serve to boost gasoline prices, the tax burden always seems to be a major point of contention. Although taxes on motor fuels are actually user fees, these have become invisible to the consumer since the fees are blended with the purchase price for a gallon of fuel. Therefore, the public perception is skewed by higher gas prices, even though governments do not proportionately share in those price increases. Studies have shown that the public wants government to invest properly in transportation infrastructure, as long as that investment generates visibly better roads and bridges. The real "disconnect" occurs when the public cannot fully appreciate how the primary method of tax collection (the gas tax) is shrouded in prices at the pump that can change by as much as 25 cents on any given day.

In this fast paced world, our citizens have largely taken for granted the provision of a safe and convenient highway network. Until the recent tragedy of the Minneapolis bridge collapse, transportation agencies were plodding along, stretching rapidly-devaluing highway dollars as far as they could. The Minneapolis tragedy brought a realization that aging highway infrastructure must be properly maintained. This caused the transportation community to be even more diligent to ensure that our roads and bridges are indeed as safe as they can be. Transportation has a tremendous ability to influence our daily lives way beyond our trip experiences. Every delivered good and service has a transportation component. From the food, clothes, and appliances bought from grocery and retail stores, to the medical services, cell phones, IPods, computers, and internet purchases delivered by UPS and others, every part of our "Quality of Life" is a result of the accessibility and mobility that the highway network provides. Kentuckians have gotten used to a very good highway system, and it is difficult for anyone to envision our lives with a highway network that is less effective than it is today.

Across Kentucky, our citizens are realizing that aging pavements, bridges, and signal systems need attention. Often our highways are in reasonable repair, but just do not have enough lanes to handle the traffic demand. Communities that desire to improve their economic fortunes see their hopes dampened by the lack of access in rural areas or overwhelming congestion in urban centers. Whether the issue is the condition of the pavement on I-75, the narrow bridges on US 68/KY 80 at Lake Barkley and Kentucky Lake, or the need to construct the Louisville Bridges Project to bolster the state's most powerful economic engine, Kentucky is indeed at a transportation crossroads. Does the public understand this problem? We believe the answer is "no." It is the Kentucky Transportation Cabinet's (KYTC) challenge to engage the public in the debate that is necessary to choose the right path for the future.

II. The Issue: "How do we attain Public Trust?"

irst and foremost, the Highway Plan process in Kentucky must prove itself trustworthy by delivering quality transportation projects on time and within budget. This is not easily done; it takes time and repeated performance to overcome past problems. The KYTC, Congress, and the General Assembly must be honest and transparent in the decisions that are made regarding our highway system and the plans that are made to keep it functional. We must be accountable for our actions, and it is the goal of the KYTC to develop performance measures that can be shared with the public to ensure that we are earning the right to pursue needed highway improvements on their behalf. Together with Congress and the General Assembly, we can and must keep customer service as our primary objective. Only then will our customers, the traveling public, allow us to regain their confidence. It is our goal to carry transportation issues to the public, enlist public support and understanding, and deliver projects and programs that meet the funding levels at our disposal thereby creating the Public Trust that is an integral part of Kentucky's future economic success.

III. Revenue Estimates and Assumptions: "How can reality temper Public Expectations?"

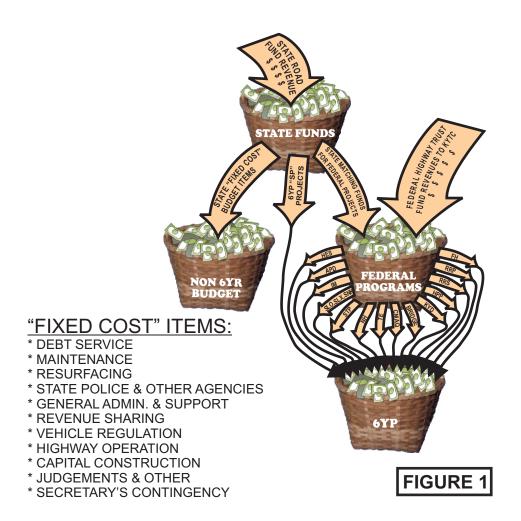
ne of the greatest challenges confronting the KYTC is "managing public expectations." As discussed in previous sections, highway maintenance costs are far from routine when a major bridge can cost \$200 million to replace, a mile of interstate highway pavement can cost \$5 to \$10 million to repair, and the overall identified highway needs across the Commonwealth total more than \$50 billion. In the face of these overwhelming basic needs, at least four "Mega-Projects" have been initiated with no clear way to fund those projects. Past highway plans have permitted the unrestrained pursuit of such needs to the point that the 2008/2009 Highway Plan is under-funded by over \$3 billion. In this funding environment, the public is bound to be frustrated by the government's inability to meet such highway needs satisfactorily. Managing expectations is a difficult challenge when the needs are great, patience is exhausted, and satisfaction is less than immediate. This is the backdrop against which the 2008/2009 Highway Plan was developed.

The 2008/2009 Highway Plan is predicated upon a number of assumptions about the revenue stream that is expected for future federal and state highway construction programs administered by the KYTC. An illustration of the funding process is shown as **Figure 1**, with the area of emphasis for this particular document being those funding elements that contribute directly to the Highway Plan. The discussion that follows is given as an overview of the scope and magnitude of these assumptions.

As shown in **Figure 2**, both federal and state Highway Plan revenue sources have been considered, and projections made, based on the most reliable financial information available. The relative proportions of federal and state highway funds made available to the KYTC for major highway projects are displayed in **Figure 3**. These charts show that state funds comprise less than one-fifth of the total dollars expected to be made available for major highway improvements in Kentucky between 2009 and 2014.

Consistent with past trends and current forecasts, this edition of the Highway Plan is being developed on the basis of the current federal transportation authorization act, SAFETEA-LU, and state revenue estimates consistent with projections made by the Consensus Forecast Group (CFG). The CFG is a committee of specially-designated experts whose revenue forecasts are used by the Executive Branch and the General Assembly to craft the biennial state budget.

It is important to note that the ability of the Cabinet to undertake major new state-funded projects is a function of



available Road Fund cash and the careful management of Road Fund expenses "on the margin." The Cabinet is committed to managing cash to a "floor" of \$100 million. The cash management process currently yields daily cash balances for internal use, and provides information for monthly meetings where estimated future cash outlays can be updated and project funding decisions can be refreshed. As the KYTC continues to gain experience with this process, our confidence is growing in both the methodology and the resulting cash flow decisions.

2008/2009 HIGHWAY PROGRAM ANTICIPATED FUNDING LEVELS



FEDERAL AND STATE HIGHWAY FUNDING LEVELS AVAILABLE FOR OBLIGATION FROM 2009 THRU 2014



(as estimated by the Kentucky Transportation Cabinet)

A. Federal Revenue Estimates and Assumptions

The 2009-2014 federal revenue forecasts are based on revenues to be made available by the American Recovery and Reinvestment Act (ARRA) of 2009 and on the Safe, Accountable, Flexible, Efficient Transportation Equity Act; A Legacy for Users (SAFETEA-LU), the most recent transportation reauthorization act. SAFETEA-LU was enacted by the United States Congress in 2005 and provided identified levels of funding dedicated to each state through 2009. These state-specific levels of funding were broken down into individual program funding categories as determined by SAFETEA-LU's application to Federal Highway Trust Fund formulas. For the purposes of this edition of the Highway Plan, fiscal years 2010 through 2014 were assumed to be equivalent to those for FY 2009, the last year of SAFETEA-LU. The 2009 Kentucky General Assembly also made available the option to use \$231 million of

Funding Category	EV 2000	EX 2010	EV 2011	EV 2012	EV 2013	EV 2014	2009-2014 TOTAL FUNDING		
Appalachian Development (APD)*	85.4	85.4	85.4	85.4	85.4	85.4	512.4		
ARRA Federal Stimulus (FS)	421.0	0.0	0.0	0.0	0.0	0.0	421.0		
Bridge Replacement On-System (BRO)**	45.9	48.2	48.2	48.2	48.2	48.2	286.9		
Bridge Replacement On/Off (BRX)**	14.1	14.8	14.8	14.8	14.8	14.8	88.1		
Bridge Replacement Off (BRZ)**	10.6	11.1	11.1	11.1	11.1	11.1	66.1		
Congestion Mitigation (CMAQ)**	12.3	12.9	12.9	12.9	12.9	12.9	76.8		
Forest Highways (FH)	0.5	0.5	0.5	0.5	0.5	0.5	3.0		
Interstate Maintenance (IM)**	116.5	122.4	122.4	122.4	122.4	122.4	728.5		
National Highways (NH)**	134.5	141.3	141.3	141.3	141.3	141.3	841.0		
Rail Protect. Devices (RRP)	1.8	1.8	1.8	1.8	1.8	1.8	10.8		
Rail Separation (RRS)	1.8	1.8	1.8	1.8	1.8	1.8	10.8		
Hazard Elimination (HES)	19.5	20.4	20.4	20.4	20.4	20.4	121.5		
STP-Henderson (SHN)	0.4	0.4	0.4	0.4	0.4	0.4	2.4		
STP-Louisville (SLO)	13.1	13.8	13.8	13.8	13.8	13.8	82.1		
STP-Lexington (SLX)	4.5	4.7	4.7	4.7	4.7	4.7	28.0		
STP-Northern Kentucky (SNK)	4.9	5.1	5.1	5.1	5.1	5.1	30.4		
Surface Transportation (STP)***	132.0	138.6	138.6	138.6	138.6	138.6	825.0		
Transportation Enhancement (TE)	13.0	13.7	13.7	13.7	13.7	13.7	81.5		
High Priority Projects (HPP)	54.7	40.5	39.5	4.1	0.0	0.0	138.8		
Kentucky Appropriations Earmarks (KYD)	0.0	0.0	0.0	0.0	0.0	0.0	0.0		
Subtotal Federal Program	\$1,086.5	\$677.4	\$676.4	\$641.0	\$636.9	\$636.9	\$4,355.1		
*Includes 20% state match **Reflects 2% takedown for SPR; toll credits for match ***Reflects 2% takedown for SPR; 10% set aside for TE Program									

GARVEE (Grant Anticipated Revenue Vehicle) bond proceeds to support the Louisville Bridges Project (see Section III, Part C of this narrative).

Figure 4 shows the final federal fund target amounts used to fiscally balance the 2008/2009 Highway Plan. According to these estimates of category-by-category funding expectations, the total federal-aid dollars flowing to the Highway Plan from FY 2009 through FY 2014 is anticipated to be about \$4.3 billion. Combined with the remaining federal FY 2008 funds, the federal projects in this document total about \$4.9 billion. It is possible that the final federal appropriations may be altered significantly over the next few years if Congress fails to enact adjustments to the Federal Highway Trust Fund. Beginning in FY 2009, the projected Highway Account balance is below the amount needed to keep the program running at current levels and could result in a cut of 40% to FY 2010 funding levels alone. Such a reduction would return Kentucky's federal-aid highway program to pre-1998 levels. Each year that Congress allows the situation to continue, the problem will deepen. It should be understood that all of the federal programs outlined in this edition of the Highway Plan are predicated upon the assumption that Congress will address the Federal Highway Trust Fund problem, as the failure to do so will lead to potentially catastrophic results to the nation's highway system.

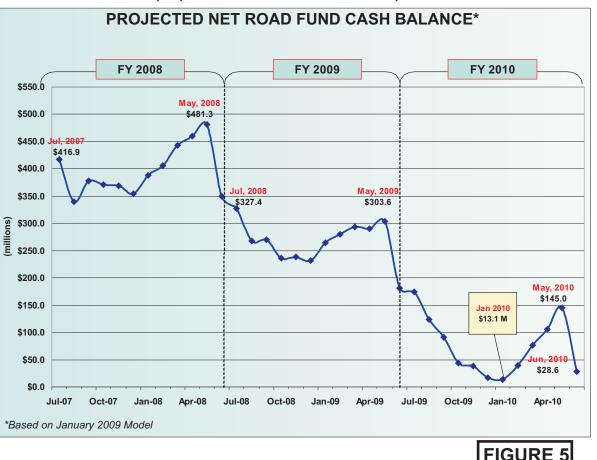
Kentucky's federal highway program will be largely matched with "toll credits." These credits are attributed to Kentucky by federal highway law in accordance with calculations that consider past levels of state fund investment, such as state-sponsored toll roads, in the federal highway system. Toll credits do not generate cash and cannot be accounted as such. They do, however, permit the KYTC the flexibility to use 100% federal funding on federal-aid projects. By doing so, the KYTC can allocate more of its own funding for state "SP" projects under complete state control and supervision, as defined below in "Section III, Part B."

B. State Fund ("SP") Revenue Estimates and Assumptions

A forecast of \$851.9 million in state Road Fund cash is expected to be available to support new "SP" project obligations over the life of the 2008/2009 Highway Plan. This amount is based on a number of assumptions about project cost payouts, revenues accruing to the Road Fund, non-Six-Year Plan costs, state matching fund payouts, unexpected cost increases, and project change orders. It would be too exhaustive to attempt to describe each of these issues in detail and, for the purposes of this document, it is important to underline that the

"SP" obligation targets derived through this model are only targets. The actual decisions about when to obligate "SP" dollars and how much "SP" work can be afforded at any point in time will be made by the Secretary of Transportation and based on monthly cash management evaluations he receives from the KYTC's "Authorization Review Team (ART)."

The ART consists of the Cabinet's Chief of Staff. the State Highway Engineer and his deputies, and the KYTC Budget Director. These individuals meet on a monthly basis to carefully evaluate actual expenditures for the prior month and planned expenditures for upcoming months relative to the future fiscal capacity calculated from ongoing project and program cost projections. Everv planned "SP" project funding decision undergoes a rigorous two-part assessment in which the following questions are asked: (1) is the project ready to move forward from the project development standpoint, and (2) can we afford to move the project forward considering the cash flow implications of doing so? Only a satisfactory response to both questions permits a project to move forward in the funding process.



During the past two years, the ART has permitted the authorization of \$2.6 billion in construction awards, as well as hundreds of millions of dollars more in preconstruction, maintenance, and other highway program activities. As a result, a serious cash flow issue has emerged in recent months as budget projections and major design/build project costs became known. **Figure 5** shows that the current monthly Road Fund cash balance is running at about \$275 to \$300 million, but as already authorized project costs are paid in the months ahead, we expect to see a considerable dip in the cash availability to a low point of about \$13.1 million in January, 2010. The ART is taking the necessary steps to reassess all planned program outlays and will determine the optimum manner to assure that the October 2009 low balance is not permitted to occur. Necessary actions may require the de-obligation of active projects, expedited closing of old, completed projects, or stretching out the payments for some of the larger projects being constructed. Our goal is to return the cash balance to the \$100 million baseline as quickly as possible.

In summary, all of the KYTC's best projections of revenues and program costs indicate that additional "SP" obligations will be possible in the following amounts for each fiscal year (please note that the cash conditions described in the previous paragraph will result in zero dollars available for state-funded Highway Plan projects in FYs 2009, 2010, and 2011):

2009	\$0 Million
2010	\$0 Million
2011	\$0 Million
2012	\$80 Million
2013	\$125 Million
2014	\$205 Million
Total for 6 Years	\$410 Million

In addition to the "SP" funds contained in this Highway Plan, the 2009 General Assembly authorized \$400 million of state bond projects to be financed in FY 2009 and FY 2010. The projects to be funded are identified by the acronym "SPB" and were over-programmed by the General Assembly by approximately 25% to allow for projects whose schedules may slip.

C. Federal and State Estimates and Assumptions in Concert

Federal and state highway project funding for FY 2009 through FY 2014 totals \$5.6 billion. If we add the carry-over state and federal funding from FY 2008, the total revenue expectation that supports projects in this edition of the Highway Plan is \$6.1 billion. It is important to note that Kentucky has utilized federal pre-financing provisions heavily and continues to roll a consistent level of these carry-forward obligations from year-to-year. At the end of FY 2007, Kentucky had pre-financed some \$500 million in federally funded projects, supporting the associated project billings from State Road Fund cash until the federal share of these costs can be billed to the federal government the following year. By using this funding mechanism, Kentucky has maximized its ability to return federal dollars to the state more quickly, while at the same time accelerating many federal highway projects. Federal pre-financing requires that the Road Fund keep approximately \$50 million on hand to cover the advance state fund outlays in support of the federal program acceleration. The Cabinet must continually monitor the "net cash balance" which results from month-to-month consideration of this federal program flexibility.

It is also important to note that the KYTC will explore all opportunities to use innovative financing options permitted under federal transportation law. In particular, we will seek to continue the use of GARVEEs (Grant Anticipated Revenue Vehicles) to accelerate federal funding of major projects where those projects buy essential improvements that we would otherwise have to save for to be able to afford. GARVEEs use the principle of guaranteed future federal-aid highway revenues as a mechanism to support the sale of revenue bonds for specific projects. The status of \$440 million of GARVEE projects authorized by the 2005 General Assembly is outlined in Appendix A of this document. As we look forward, it is the KYTC's goal to continue to exercise this program when prudent, and the funding horizon indicates that we may desire to use GARVEEs in 2009 to finance a portion of the Louisville Bridges Project, as well as to finance the \$290 million necessary to fund the US 68/KY 80 bridges over Kentucky Lake and Lake Barkley. The projections for the debt service required for these projects in FY 2011 through FY 2014 are listed as appropriate in this document under Jefferson, Trigg, and Marshall Counties.

Appendix B of this document contains a report on the status of Road Fund bonds also authorized by the 2005 and 2006 General Assemblies. These road bonds were sold for the expressed purpose of funding "SP" projects that had been presented in the 2004 Six-Year Highway Plan, as amended by the 2005 state legislature, and the 2006 Highway Plan. The total amount of bond funding authorized for "SP" projects by the 2005 and 2006 General Assemblies was \$650 million. These funds have been fully obligated to projects.

Appendix C of the 2008/2009 Highway Plan contains a status report for "Mega-Projects" that the KYTC is involved with at this time. These "Mega-Projects" are (1) the Louisville Bridges, (2) the I-75/71 Brent Spence Bridge in Northern Kentucky, (3) the proposed routing of I-66 through Kentucky, and (4) the proposed I-69 improvements through western Kentucky. A discussion of the funding and project development parameters for each "Mega-Project" is provided in Appendix C.

many years and has progressed to the point that substantial capital outlays will be required in this edition of the Highway Plan. As mentioned previously in this section, the KYTC anticipates using \$231 million in GARVEE Bond proceeds to help support these costs during the FY 2009-2010 Biennium. Also contained in the overall funding of the 2008/2009 Highway Plan for the Louisville Bridges project is the anticipation of selling an

Louisville Bridges Projected Outlays (\$ Millions)										
TRADITIONAL FUNDS	2008	2009	2010	2011	2012	2013	2014	TOTAL		
Interstate Maintenance (IM)	0.0	0.0	0.0	0.0	0.0	0.0	0.0	0.0		
National Highways (NH)	0.0	0.0	0.0	7.2	4.5	1.0	1.1	13.8		
Surface Transportation (STP)	0.0	0.0	0.0	0.0	0.0	0.0	0.0	0.0		
ACTUAL 6YP OUTLAYS (W/GARVEE DEBT SERVICE)	56.5	103.9	71.1	40.5	24.8	144.9	141.6	583.3		
6YP Buying Power w/GARVEE	56.5	103.9	71.1	47.7	29.3	145.9	142.7	597.1		
INNOVATIVE FINANCING	2008	2009	2010	2011	2012	2013	2014	TOTAL		
Innovative Finance (IF)	0.0	0.0	0.0	89.8	218.3	312.5	224.3	844.9		
COMBINED FUNDING	2008	2009	2010	2011	2012	2013	2014	TOTAL		
GRAND TOTAL ALL SOURCES	56.5	103.9	71.1	137.5	247.6	458.4	367.0	1,442.0		

One "Mega-Project" stands clearly in front of the rest in this document. The Louisville Bridges Project has been under development for

additional \$352 million of GARVEE Bonds between FY 2011 and FY 2014 to fund design, mitigation, and other phases of the project. There is also an additional \$14 million of traditional federal National Highways (NH) funding to be made available after the year 2010 to augment the use of GARVEE Bonds. We have also included in this Highway Plan \$845 million of "Innovative Financing" for this project that is expected to be provided through enabling legislation to be considered by the 2010 Kentucky General Assembly. The KYTC has made it clear in testimony before legislative committees that we cannot afford the Louisville Bridges Project without significant funding possibilities, other "Mega-Projects" watched to determine if there is hope for a future funding avenue, or whether their project will be indefinitely postponed. For the Louisville Bridges Project, funding amounts from all sources total \$1.44 billion, and are tabulated in Figure 6.

As the 2008/2009 Highway Plan was developed, it was recognized that the state-funded "SP" projects in the Plan do not match expected state fund revenues for FY 2009-2014. The "SP" projects in this edition of the Plan carry all of the Governor's originally recommended projects from February 2008, as well as, carry forward all previously enacted projects as the "SP priorities of record" to manage future revenues against. During the 2008/2009 Legislative Session, the General Assembly prioritized over \$400 million of "SP" projects to be paid for with new state bond proceeds. These projects are listed with the fund source "SPB." Even with the addition of two new years worth of state and federal funding, the revenue gap is still a huge problem and must be recognized as state and federal cost accountability issues are considered. Of particular concern is the application of "fiscal constraint" to the federal-aid highway element of the highway plan, which is required by federal law to be fiscally balanced.

Immediately upon completion of the state legislative process, the KYTC will seek to incorporate the subset of federal projects from the 2008/2009 Highway Plan into the current Statewide Transportation Improvement Program (STIP) and present those to the Federal Highway Administration (FHWA) for approval. Fiscal constraint is an increasingly important consideration for federal agencies, and the STIP is the document through which fiscal constraint is measured. Any state legislative efforts that result in the over-programming of the federal element of the Highway Plan cannot be accommodated by the federal rules governing the STIP process. Failure to gain FHWA approval would result in the suspension of the annual federal-aid program and its \$650 million (approximate) annual budget to Kentucky.

IV. The Truth: "This is not a 'Six-Year' Highway Plan"

Since 1982, the Kentucky Transportation Cabinet has been required by Kentucky Revised Statutes (KRS), Chapter 176, to submit a fiscally-balanced Six-Year Highway Plan to the state General Assembly for approval with each Executive Budget submitted by the Governor. Prior to the Year 2000, the Highway Plan was submitted in accordance with state law, and the list of projects contained in the Plan was constrained by the state and federal funding anticipated for each of the six years featured in the document.


In the Year 2000, the FY 2002-2007 edition of the Highway Plan was built upon the assumption that a 7-cents-per-gallon gasoline tax increase would be enacted by the 2000 General Assembly, and that 6 cents of that tax increase would go directly to support FY 2002-2007 Highway Plan projects. The additional 6-cents per gallon would have generated approximately \$180 million in new Road Fund revenues annually, and would have totaled \$1.08 billion over the six-year period. When the 7-cent-per-gallon gas tax increase failed to be ratified by the 2000 General

Assembly, neither the Executive Branch nor the Legislative Branch desired to be responsible for the removal of \$1.08 billion of projects from the Highway Plan. Rather, the KYTC was given the directive by the General Assembly to move from an "obligation-based" method of authorizing project expenditures to a "cash flow" method of managing Road Fund dollars in an effort to squeeze as much out of the available Road Fund cash as possible. Since 2000, each edition of the Highway Plan has yielded a progressively rising level of project commitments that are unsupported by sufficient Road Fund moneys and are increasingly subjected to inflationary effects. In the past three years alone, inflation has increased individual project costs by more than 40%, and the total amount that the state-funded portion of the Highway Plan is under-funded now exceeds \$3 billion.

Does the public truly understand the nature of the problem presented by a grossly under-funded Highway Plan? The average citizen likely does not. When a Highway Plan is prepared by the KYTC and enacted by the General Assembly, the public expects that the projects within that plan will be built within a reasonable amount of time. When the Highway Plan is under-funded by over \$3 billion in a funding category where state construction revenues accrue at a rate of about \$200 million annually, we no longer have a "six-year" plan. In fact, the "State Projects (SP)" section of the Highway Plan is more correctly a "15-year" plan. Even though the federal projects are fiscally constrained each year as required by federal law, the problems associated with an over-burdened "SP" account necessitate that the KYTC refrain from addressing the projects in this book as a "six-year plan." In truth, this document is nothing more than this edition's title reflects: a "Highway Plan."

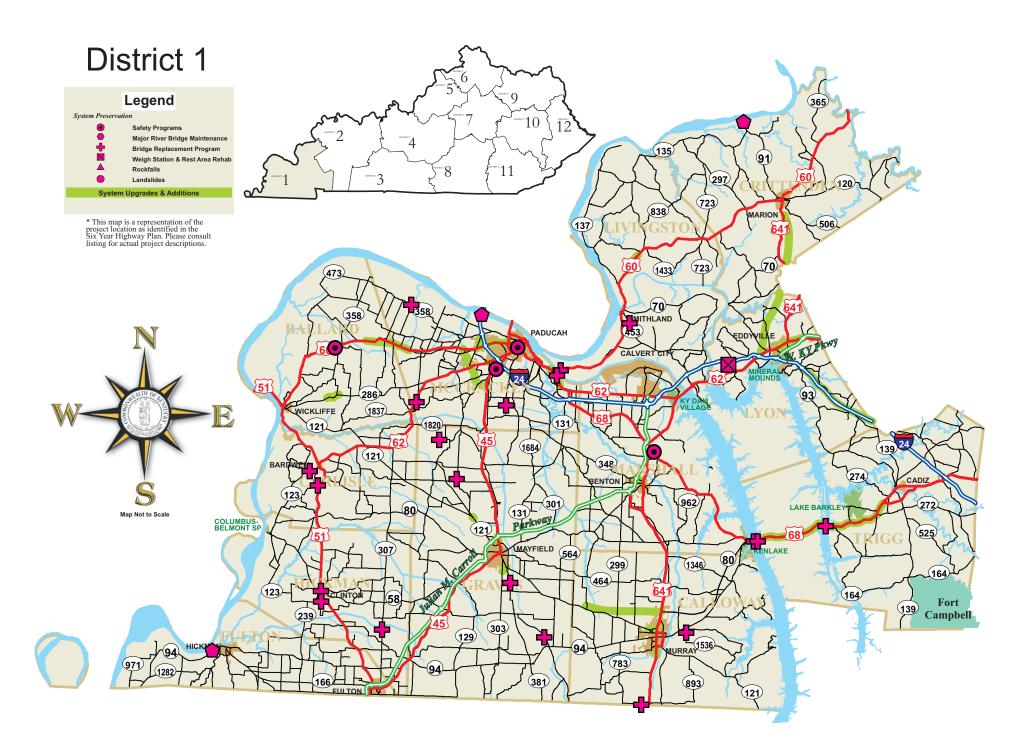
APPENDICES

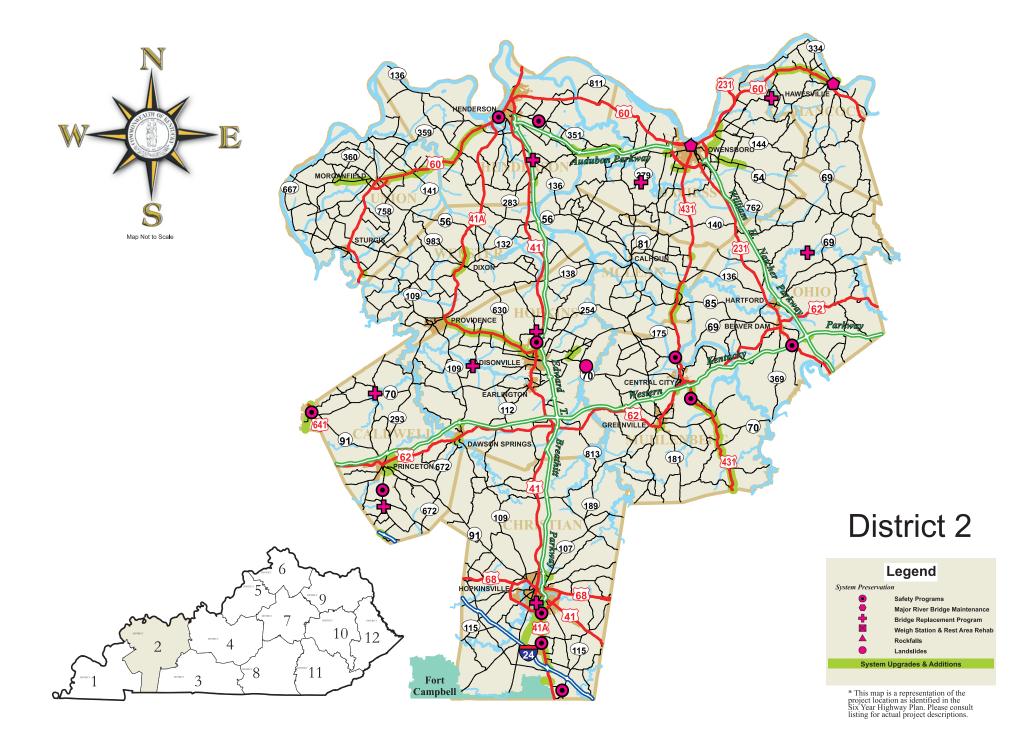
Appendix A: GARVEE Program Status Appendix B: 2005 and 2006 Bond Program Status Appendix C: "Mega-Projects" Status

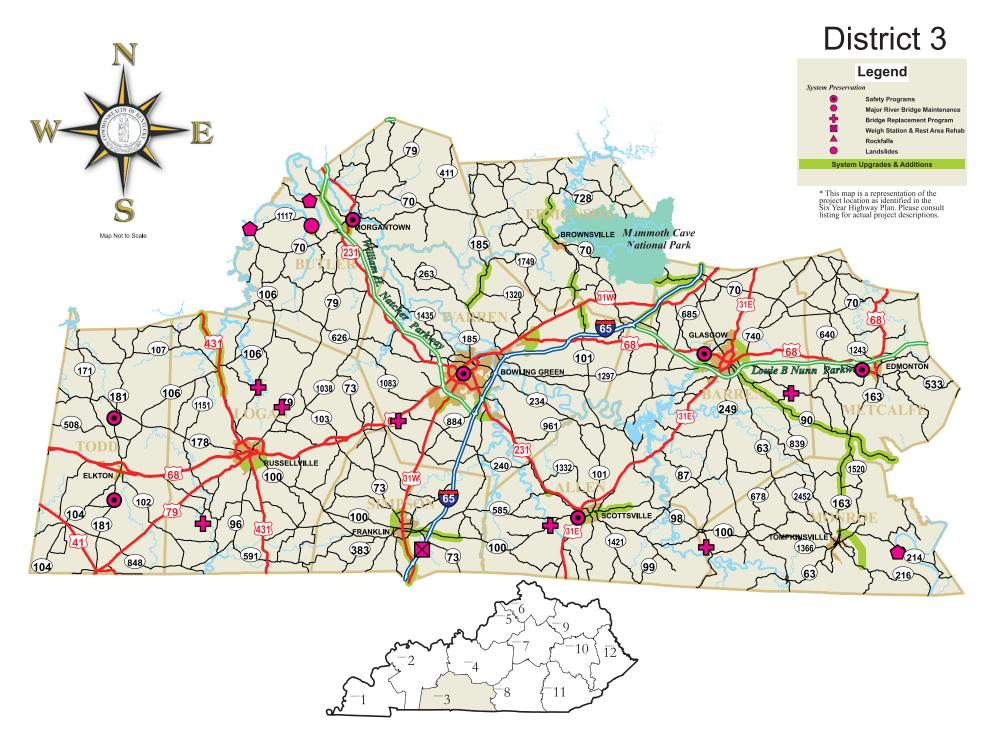


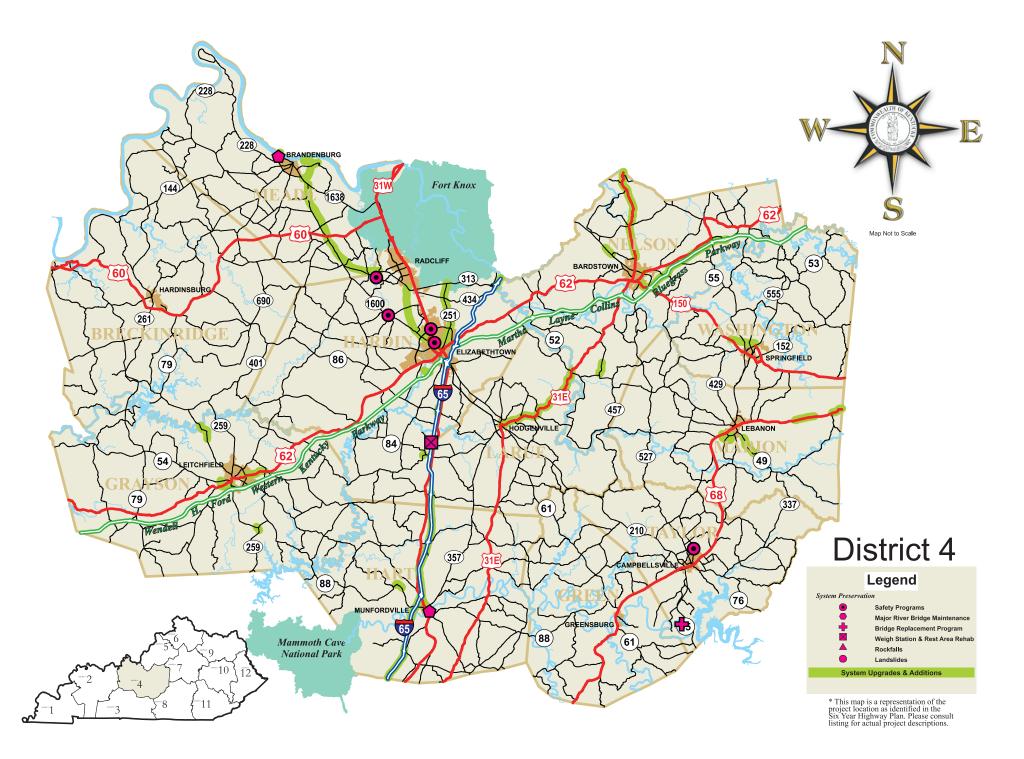
PROJECT LISTING AND LOCATION MAPS

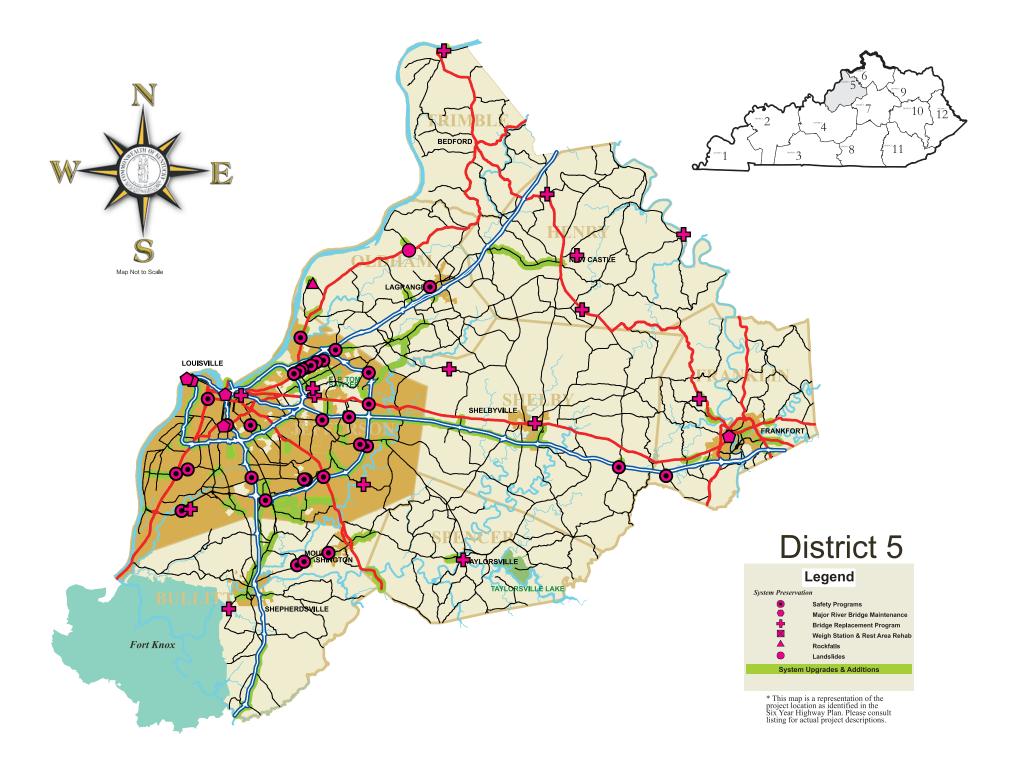


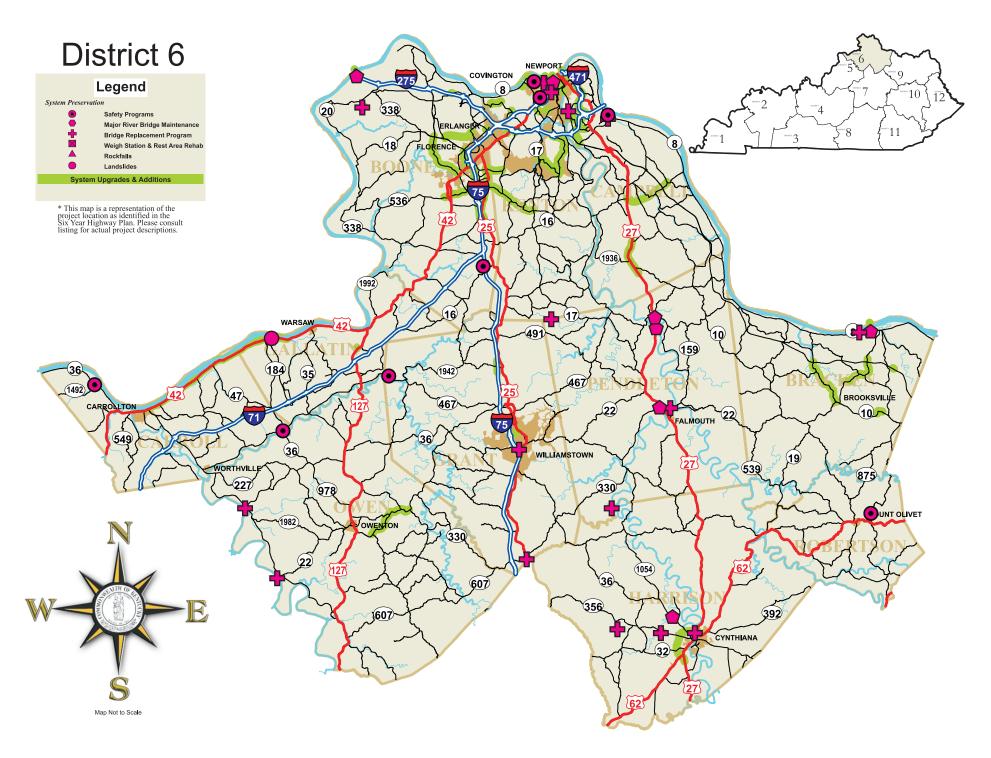


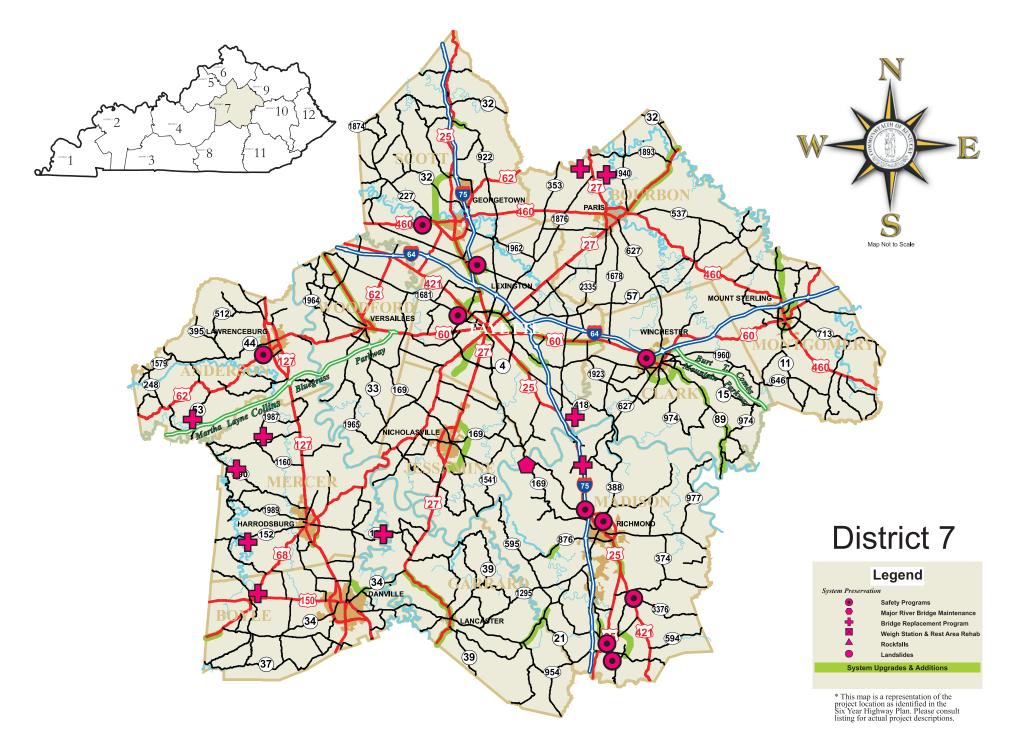


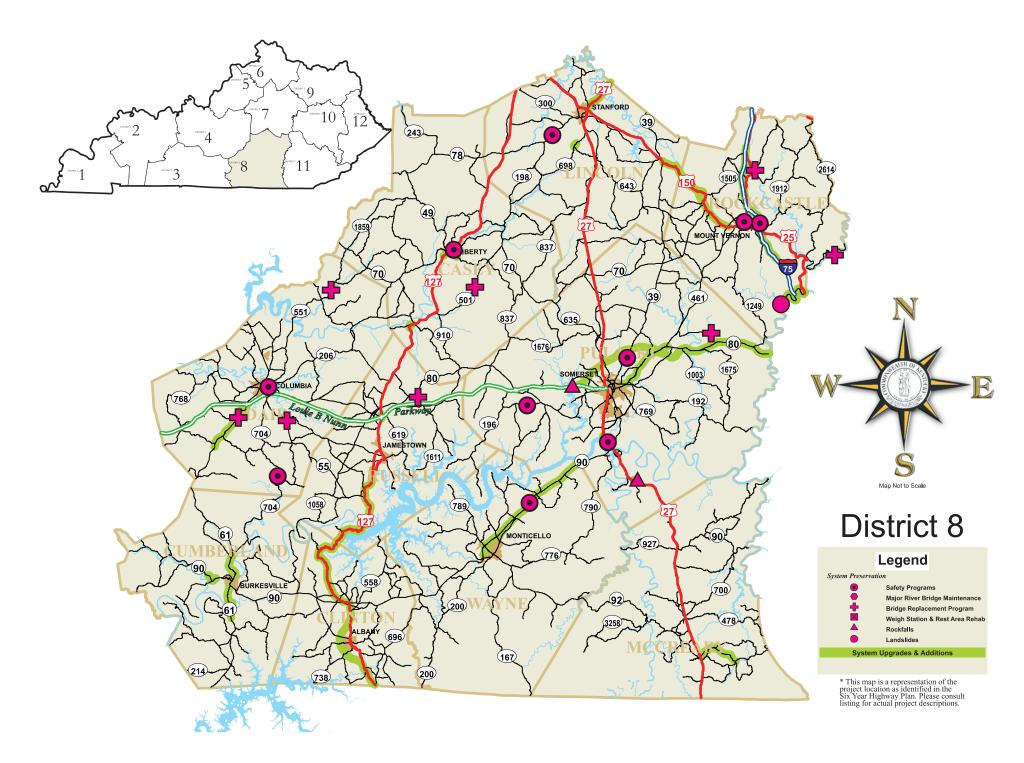


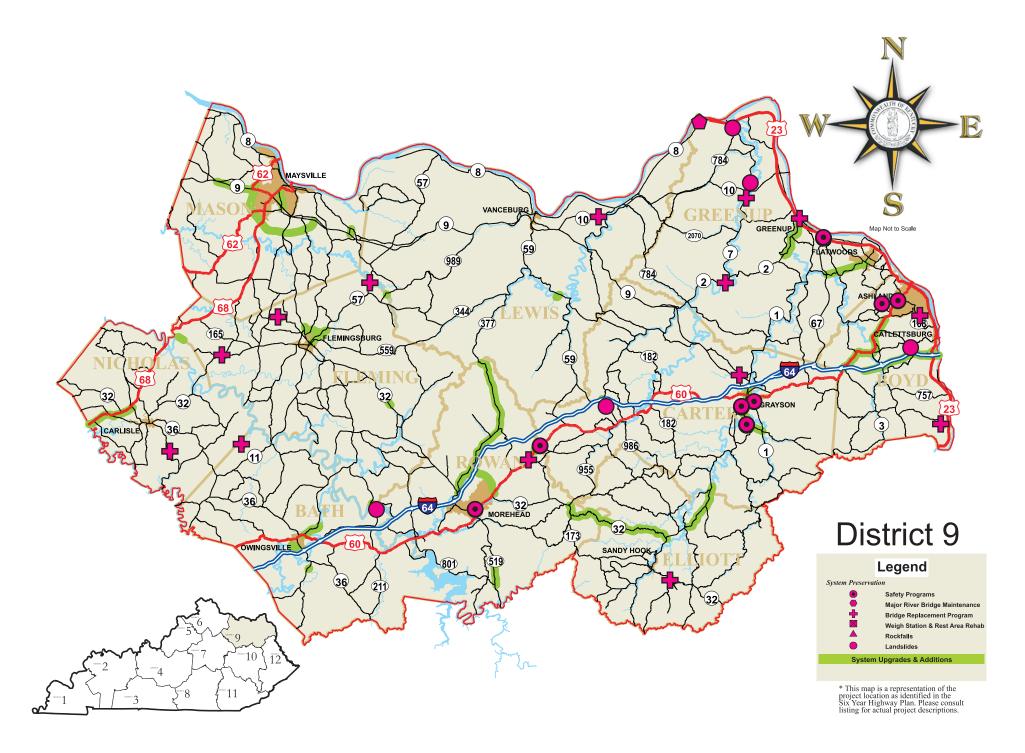


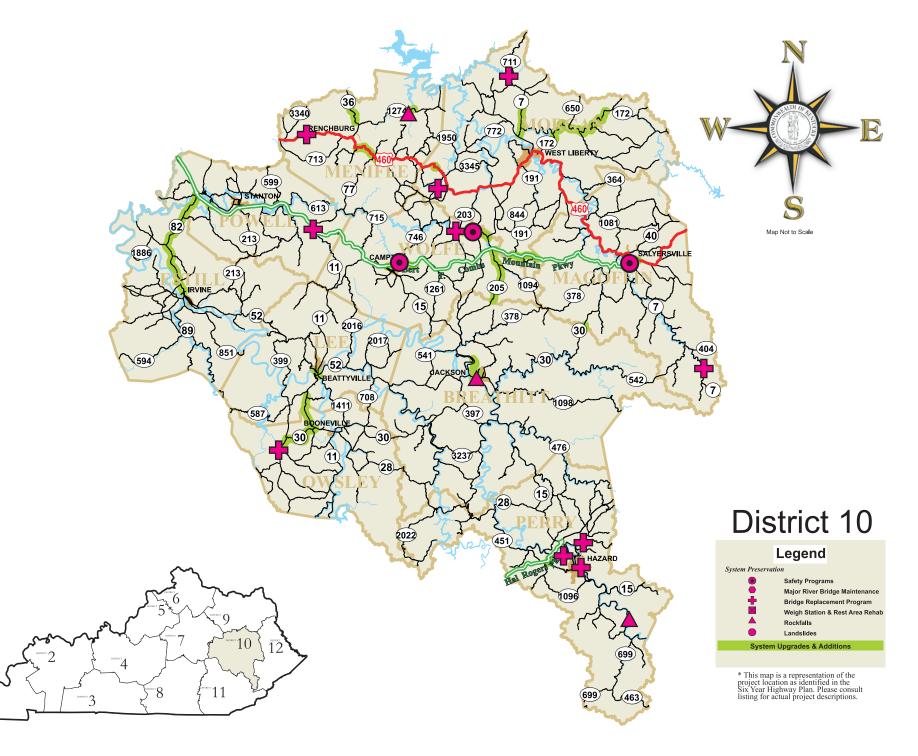


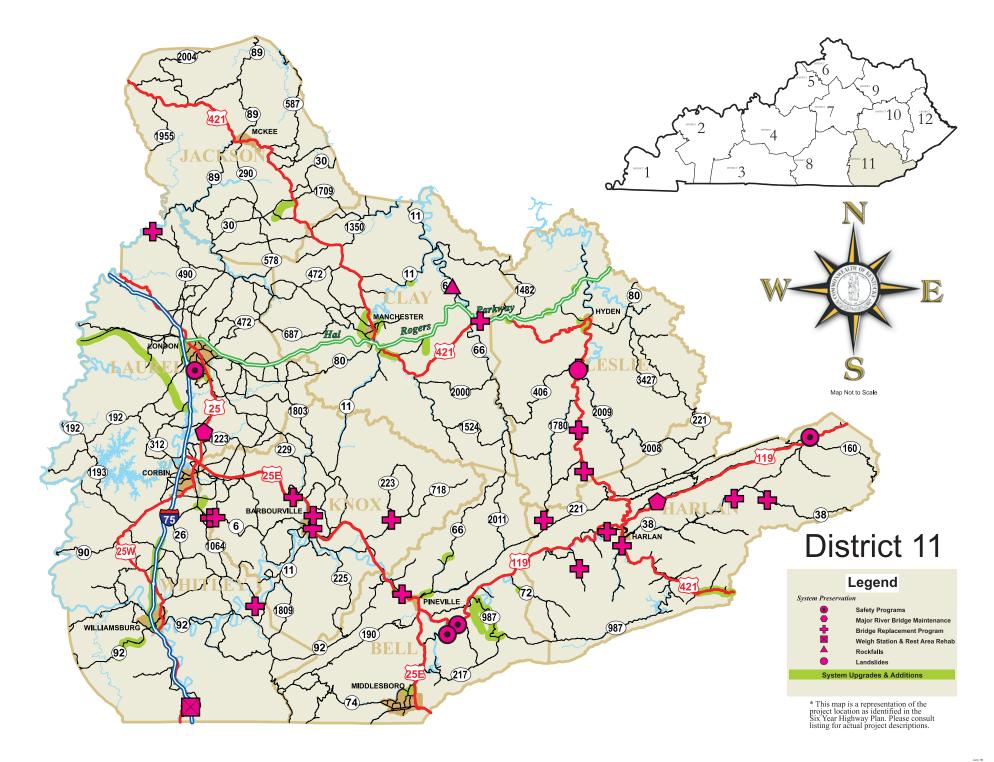






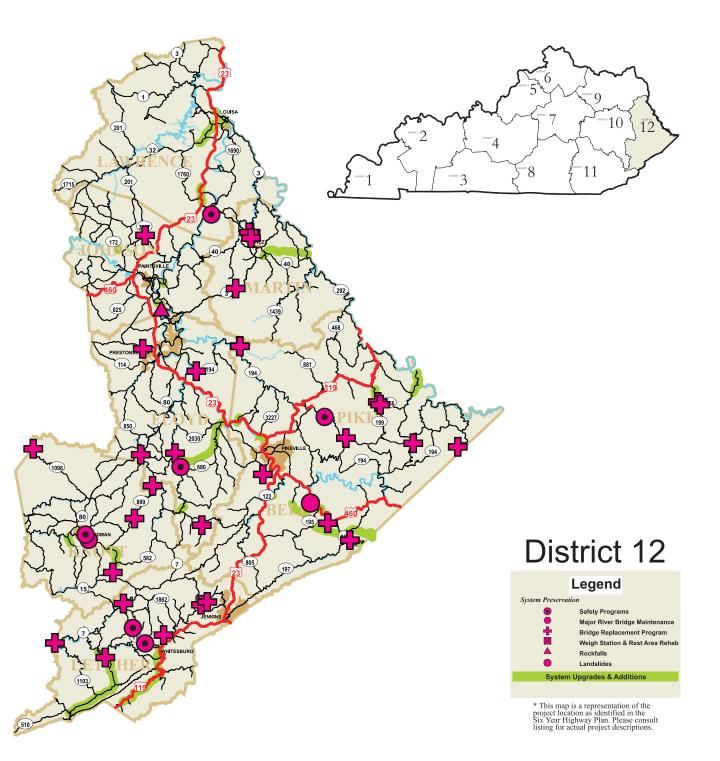




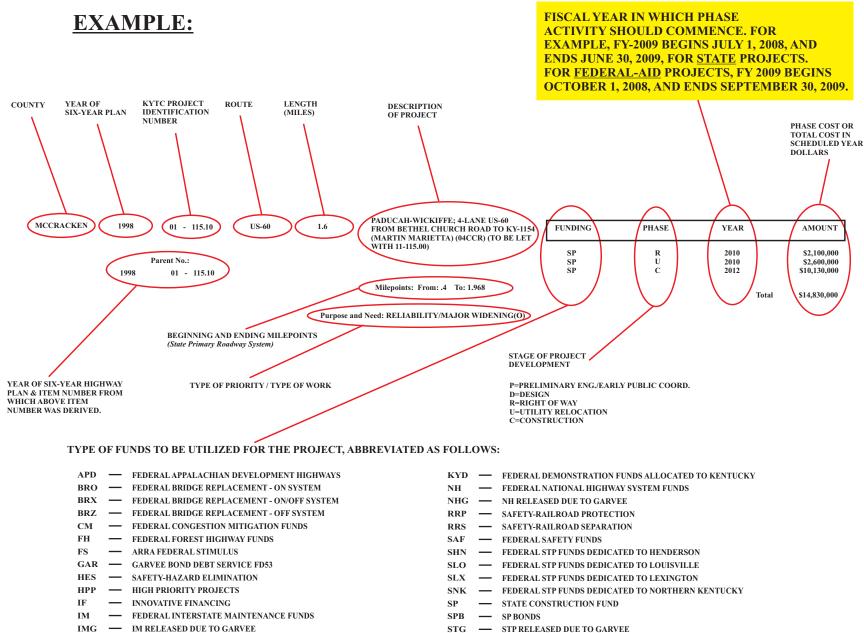




Map Not to Scale



KEY TO INTERPRETING THE INFORMATION PRESENTED FOR HIGHWAY PLAN PROJECTS



- JM4 GARVEE BONDS LOUISVILLE BRIDGES
- JM5 GARVEE BONDS US-68/KY-80 LAKE BARKLEY AND KY LAKE BRIDGES
- STP FEDERAL STATEWIDE TRANSPORTATION PROGRAM FUNDS
- TE ---- FEDERAL TRANSPORTATION ENHANCEMENT PROGRAM FUNDS

FY - 2008 THRU FY - 2014

09 JUN 2009

COUNTY	ITEM	NO. & PARENT NO.	ROUTE	LENGT	H DESCRIPTION	FU	JND-SCHEDU	LING INFORMA	TION
ADAIR	2000	08 _ 118.00	KY-704	.600	RECONSTRUCT KY-704 10 MILES SOUTH OF COLUMBIA TO ELIMINATE TWO DANGEROUS CURVES AND INSTALL GUARDRAIL.	FUNDING	PHASE	YEAR	AMOUN
		Parent No.:			Milepoints: From:2.504 To: 3.25	SP	R	2010	\$210,0
	2000	08 . 118.00			Purpose and Need: SAFETY / SAFETY(P)	SP	С	2011	\$2,920,0
							Tota	1	\$3,130,00
ADAIR	2006	08 _ 146.00	-		SCOPING STUDY FOR EASTERN COLUMBIA BYPASS.	FUNDING	PHASE	YEAR	AMOUN
		Parent No.:			Milepoints: From: To:	SP	Р	2010	\$210,0
	2006	08 _ 146.00			Purpose and Need: RELIABILITY / SCOPING STUDY(O)		Tota	1	\$210,0
ADAIR	2000	08 _ 162.10	KY-61	6.350	RECONSTRUCT KY-61 FROM SPARKSVILLE TO 1000 FEET SOUTH OF THE LOUIE B.	FUNDING	PHASE	YEAR	AMOUN
		Parent No.:			NUNN PARKWAY (CUMBERLAND PKWY) - CONSTRUCTION SEQUENCE 3. (SECTION 1) (98CCR)	SP	С	2010	\$24,970,0
	1998	08 _ 162.00			Milepoints: From:4.4 To: 10.571		Tota		\$24,970,0
					Purpose and Need: RELIABILITY / RECONSTRUCTION(O)		1014		\$24,970,0
ADAIR	2002	08 _ 1035.00	KY-551	.100	REPLACE BRIDGE OVER TRIBUTARY OF CASEY CREEK (B75) 0.64MI S KY-1742. (SR=48.6)	FUNDING	PHASE	YEAR	AMOUN
		Parent No.:			(SK=46.0) Milepoints: From:14.045 To: 14.085	BRX	R	2008	\$60,0
	2002	08 . 1035.00			Purpose and Need: RELIABILITY / BRIDGE REPLACEMENT(P)	BRX	U	2008	\$20,0
						BRX	С	2009	\$320,0
							Tota	1	\$400,0
ADAIR	2004	08 _ 1039.00	CR-1289	.100	REPLACE BRIDGE AND APPROACHES ON CR-5289 OVER BRUSH CREEK (C15).	FUNDING	PHASE	YEAR	AMOUN
	Parent No.:	Parent No.:			(SR=13.8) Milepoints: From:.227 To: .237	BRZ	С	2009	\$320,0
	2004	08 . 1039.00			Purpose and Need: RELIABILITY / BRIDGE REPLACEMENT(P)		Tota	1	\$320,0
ADAIR	2008	08 _ 8505.00	KY-206		IMPROVE SIGHT DISTANCE ON KY-206 NEAR KY 3491. (08CCN)	FUNDING	PHASE	YEAR	AMOUN
	2000	Parent No.:			Milepoints: From:.75 To: .85	STP	D	2009	\$150,0
	2008	08 _ 8505.00			Purpose and Need: SAFETY / SAFETY-HAZARD ELIM(P)	STP	R	2010	\$50,0
						STP	U	2010	\$330,0
						STP	С	2010	\$500,0
							Tota	1	\$1,030,00
ADAIR	2008	08 _ 8506.00	КҮ-55		CONSTRUCT A NEW BRIDGE ON KY-55 CROSSING GLENNS FORK CREEK. (08CCN)	FUNDING	PHASE	YEAR	AMOUN
		Parent No.:			Milepoints: From:6.315 To: 6.355	SP	D	2010	\$300,0
	2008	08 _ 8506.00			Purpose and Need: RELIABILITY / BRIDGE REPLACEMENT(P)	SP	R	2010	\$180,0
						SP	U	2010	\$200,0
							Tota	1	\$680,0
ALLEN	2002	03 _ 8100.00	КҮ-100		REPLACE BRIDGE AND APPROACHES OVER TRAMMEL CREEK ON KY-100 (B14).	FUNDING	Tota PHASE	l YEAR	
ALLEN	2002	03 _ 8100.00 Parent No.:	KY-100		REPLACE BRIDGE AND APPROACHES OVER TRAMMEL CREEK ON KY-100 (B14). (02CCN) (08CCR) Milepoints: From:9.178 To: 9.248	FUNDING			\$680,0 AMOUN \$4,170,0

09 JUN 2009

					FI - 2008 IHRU FI - 2014				
COUNTY	ITEM	NO. & PARENT NO.	ROUTE	LENGTH	H DESCRIPTION	FU	JND-SCHEDU	LING INFORMA	TION
ALLEN	2006	03 _ 8300.00	KY-1332	.100	REALIGN AND IMPROVE INTERSECTION OF KY-1332 WITH OLD US-231 (KY3241) IN ALLEN COUNTY OPPOSITE OF DRY RIDGE ROAD. (06CCN) (08CCR)	FUNDING	PHASE	YEAR	AMOUN
	2007	Parent No.:			Milepoints: From:5.806 To: 5.906	SPB	R	2009	\$110,0
	2006	03 _ 8300.00			Purpose and Need: RELIABILITY / RECONSTRUCTION(O)	SPB	U	2009	\$90,0
						SPB	С	2009	\$280,00
							Tota	1	\$480,00
ALLEN	2006	03 _ 8301.00	US-31E	.400	CONSTRUCT A TWO WAY LEFT TURN LANE ON US-31E FROM KY-100 TO THE	FUNDING	PHASE	YEAR	AMOUN
		Parent No.:			EXISTING ALLEN CO. PRIMARY CENTER ENTRANCE AND WIDEN OLIVER ST TO THREE LANES FOR THE ALLEN COUNTY INTERMEDIATE CENTER ENTRANCE TO	SPB	С	2009	\$280,0
	2006	03 _ 8301.00			US-31E. (06CCN) (08CCR)		Tota	1	\$280,00
					Milepoints: From:7.415 To: 7.85 Purpose and Need: SAFETY / SAFETY(P)				. ,
ALLEN	2006	02 8205 00	KY-100	1.340	RECONSTRUCTION OF KY-100 TO THREE LANES WITH URBAN SECTION FROM	FUNDING	PHASE	YEAR	AMOUN
ALLEN	2006	03 _ 8305.00 Parent No.:	11-100	1.040	KY-3500 TO KY 980 IN SCOTTSVILLE. (06CCN)	SP	D	2010	
	2006	03 _ 8305.00			Milepoints: From:13.1 To: 14.441 Purpose and Need: RELIABILITY / RECONSTRUCTION(O)	SP			\$120,00
					rurpose anu Neeu: KELIABILITT / KECONSTRUCTION(O)		Tota	1	\$120,00
ALLEN	2008	08 03 _ 8400.00 KY-98 Parent No.:		CONDUCT A SCOPING STUDY ON THE FIRST FOUR MILES OF KY-98 IN	FUNDING	PHASE	YEAR	AMOUN	
			Parent No.:	SCOTTSVIL	SCOTTSVILLE. (08CCN)	SP	Р	2009	\$500,00
	2008	03 _ 8400.00			Milepoints: From:0 To: 4 Purpose and Need: RELIABILITY / SCOPING STUDY(O)		Tota	1	\$500,00
ALLEN	2008	03 _ 8500.00	KY-98		RECONSTRUCT CURVE, (08CCN)	FUNDING	PHASE	YEAR	AMOUN
		Parent No.:			Milepoints: From: To:	SPB	D	2009	\$100,00
	2008	03 _ 8500.00			Purpose and Need: SAFETY / SAFETY-HAZARD ELIM(P)	SPB	R	2009	\$375,00
						SPB	U	2009	\$375,0
						SPB	С	2009	\$700,0
							Tota	1	\$1,550,00
ALLEN	2008	03 _ 8502.00	-		INDUSTRIAL PARK ACCESS ROADS. (08CCN)	FUNDING	PHASE	YEAR	AMOUN
ALLEN	2008	Parent No.:			Milepoints: From: To:	SPB	C	2009	\$450,00
	2008	03 . 8502.00			Purpose and Need: RELIABILITY / SURFACE(O)	51 B	C Tota		
							10ta	1	\$450,00
ALLEN	2008	03 _ 8507.00	CS-1105		REALIGN WOOD STREET TO INTERSECT WITH KY 100 AND IMPROVE WOOD	FUNDING	PHASE	YEAR	AMOUN
		Parent No.:			STREET UP TO.10 MILE FROM THE INTERSECTION TO PROVIDE BETTER ACCESS FOR TRUCKS TO BUSINESS PROPERTIES WITHIN THE COUNTY. (08CCN)	SPB	D	2009	\$50,00
	2008	03 _ 8507.00			Milepoints: From: 151 To: .251	SPB	R	2009	\$60,0
					Purpose and Need: RELIABILITY / RELOCATION(O)	SPB	U	2009	\$60,00
						SPB	С	2009	\$275,0
							Tota	1	\$445,00
ANDERSON	2002	07 _ 1109.00	CR-1223	.100 REPLACE BRIDGE OVER BEAVER CREEK (C14) 1.0MI SE JCT, CR-1221.	REPLACE BRIDGE OVER BEAVER CREEK (C14) 1.0MI SE JCT. CR-1221.	FUNDING	PHASE	YEAR	AMOUN
	2002	07 _ 1109.00 Parent No.:			(SR=29.9)(2005HPP-KY116)(SUPPLEMENTAL "HPP" FUNDS FOR CONSTRUCTION)	НРР	R	2008	\$33,4
	2002	07 _ 1109.00			Milepoints: From:1.191 To: 1.202 Purpose and Need: RELIABILITY / BRIDGE REPLACEMENT(P)	НРР	к U	2008	\$33,4 \$100,0
	2002 07 1105.00			i urpose anu vecu, RELIADILII I / DRIDOE REI LACEMENT(F)	111.1	U	2000	\$100,0	
						HPP	С	2009	\$468,60

FY - 2008 THRU FY - 2014

COUNTY	ITEM	NO. & PARENT NO.	ROUTE	LENGTH	DESCRIPTION	FU	JND-SCHEDUL	ING INFORM	IATION
ANDERSON	2004	07 _ 1109.01 Parent No.:	CR-1223	.100	REPLACE BRIDGE AND APPROACHES ON SEARCY SCHOOL ROAD OVER BEAVER CREEK, ANDERSON COUNTY. (SUPPLEMENTAL "BRZ" FUNDS FOR CONSTRUCTION)	FUNDING BRZ	PHASE	YEAR 2008	AMOUNT \$131,400
	2004	07 . 1109.01			Milepoints: From:1.191 To: 1.202 Purpose and Need: RELIABILITY / BRIDGE REPLACEMENT(P)		Total		\$131,400
ANDERSON	2002	07 _ 8100.00	US-62	.900	WIDENING AND IMPROVEMENTS ON US-62 FROM 0.103 MILE WEST OF THE NEW SCHOOL ENTRANCE/WESTWOOD ESTATES TO 0.095 MILE EAST OF US-127B	FUNDING	PHASE	YEAR	AMOUNT
	2002	Parent No.:			(LAWRENCEBURG BYPASS). (02CCN)(04CCN)(08CCR)	SPB	R	2009	\$1,200,000
	2002	07 _ 8100.00			Milepoints: From:17.251 To: 18.167 Purpose and Need: SAFETY / SAFETY(P)	SPB	U	2009	\$1,700,000
						SPB	C Total	2009	\$2,260,000 \$5,160,000
BALLARD	1998	01 _ 115.00	US-60	3.700	PADUCAH-WICKLIFFE RD; 4-LANE US-60 FROM 1 MILE EAST OF DENIS JONES ROAD TO BETHEL CHURCH ROAD (INCLUDES KEVIL BYPASS)(TO BE LET WITH	FUNDING	PHASE	YEAR	AMOUNT
MCCRACKEN	1998	Parent No.: 01 _ 115.00			115.10) (06CCR).	SP	R	2010	\$9,980,000
	1996	01 . 115.00			Milepoints: From: To: Milepoints: From:0 To: 4	SP	U	2010	\$5,720,000
					Purpose and Need: RELIABILITY / MAJOR WIDENING(O)		Total		\$15,700,000
BALLARD	2000	01 7000 00	KY-286		STRAIGHTEN TWO CURVES ON KY 286 FIVE MILES EAST OF WICKLIFFE	FUNDING	PHASE	YEAR	AMOUNT
BALLARD	2000	01 _ 7000.00 Parent No.:	11-200		(98CCN)(00CCR)(08CCR)	SPB	C	2009	\$4,870,000
	2000	01 _ 7000.00			Milepoints: From:4.9 To: 6.389 Purpose and Need: RELIABILITY / RECONSTRUCTION(O)	бгв	Total	2009	\$4,870,000
BALLARD	2008	01 _ 8501.00	US-60		RECONSTRUCT TURN LANE AT BALLARD COUNTY HIGH SCHOOL. (08CCN)	FUNDING	PHASE	YEAR	AMOUNT
		Parent No.:			Milepoints: From:9.87 To: 10.03 Purpose and Need: SAFETY / SAFETY-HAZARD ELIM(P)	SPB	С	2009	\$1,900,000
	2008	01 _ 8501.00			Turpose and vecu. SAFETT / SAFETT-HALARD ELIVI(T)		Total		\$1,900,000
BARREN	2000	03 _ 13.00	1-65	5.000	TENN. STATE LINE-ELIZABETHTOWN; WIDEN TO 6-LANES FROM 0.6MI N OF THE	FUNDING	PHASE	YEAR	AMOUNT
	2000	Parent No.:			KY 255 I-CHNG (B48) TO 1.0MI S OF THE HART CO. LINE.	SP	R	2014	\$500,000
	2000	03 _ 13.00			Milepoints: From:48 To:53 Purpose and Need: RELIABILITY / MAJOR WIDENING(O)		Total		\$500,000
				- 000		[
BARREN HART	2000	03 _ 14.00 Parent No.:	I-65	5.000	TENN. STATE LINE-ELIZABETHTOWN; WIDEN TO 6-LANES FROM 1.0MI S OF THE HART CO. LINE TO 0.4MI N OF THE KY 218 I-CHNG.	FUNDING	PHASE	YEAR	AMOUNT
IIAKI	2000	03 _ 14.00			Milepoints: From:53 To: 53.956	SP	R	2011	\$500,000
					Milepoints: From:53.956 To:58 Purpose and Need: RELIABILITY / MAJOR WIDENING(O)		Total		\$500,000
BARREN	2000	03 _ 108.10	KY-90	2.650	PRIORITY SECTION 1: RECONSTRUCT KY-90 EAST OF GLASGOW FROM THE	FUNDING	PHASE	YEAR	AMOUNT
	2000	Parent No.:			LOUIE B. NUNN PARKWAY TO APPROX. 0.57 MILE EAST OF KY-2198 (LICK BRANCH ROAD). (2002BOPC)(06CCR)(08CCR)	SPB	U	2009	\$2,600,000
	2000	03 . 108.00			Milepoints: From:11.131 To: 13.978	SP	c	2011	\$9,000,000
					Purpose and Need: RELIABILITY / SPOT IMPROVEMENTS(O)		Total		\$11,600,000
BARREN	2000	03 _ 108.30	KY-90	4.410	PRIORITY SECTION 2: RECONSTRUCT KY-90 EAST OF GLASGOW FROM APPROX.	FUNDING	PHASE	YEAR	AMOUNT
	2000	05 _ 108.50 Parent No.:		. =	0.57 MILE EAST OF KY-2198 (LICK BRANCH ROAD) TO APPROX. 0.38 MILE EAST OF	SPB	R	2009	\$2,000,000
	2000	03 _ 108.00			KY-839. (2002BOPC)(08CCR) Milepoints: From:13.978 To: 18.413	SPB	K U	2009	\$2,600,000
					Purpose and Need: RELIABILITY / SPOT IMPROVEMENTS(O)	SP	c	2005	\$8,440,000
							Total		\$13,040,000
									\$20,010,000

FY - 2008 THRU FY - 2014

COUNTY	ITEM NO. & PARENT NO	. ROUTE	LENGTI	H DESCRIPTION	FU	ND-SCHEDU	LING INFORM	ATION
BARREN	2000 03 _ 108.50 Parent No.:	KY-90	3.590	PRIORITY SECTION 3: RECONSTRUCT KY-90 EAST OF GLASGOW FROM APPROX. 0.38 MILE EAST OF KY-839 TO THE METCALFE COUNTY LINE. (2002BOPC)(08CCR) Milepoints: From:18.413 To: 22.022	FUNDING SPB	PHASE R	YEAR 2009	AMOUNT \$1,330,000
	2000 03 . 108.00			Purpose and Need: RELIABILITY / SPOT IMPROVEMENTS(O)	SPB	U	2009	\$1,630,000
					SP	С	2011	\$7,020,000
						Tota	1	\$9,980,000
BARREN	2006 03 143.00	US-68	.500	US 68 AT HIGHLAND GLEN INDUSTRIAL PARK, BARREN COUNTY. (TO BE LET WITH 3-8200.00)(2006KYD)(2006BOPC)	FUNDING	PHASE	YEAR	AMOUNT
	Parent No.: 2004 03 _ 8200.01			Milepoints: From:9.8 To: 9.9	KYD	С	2009	\$200,000
	2004 03 0200.01			Purpose and Need: SAFETY / SAFETY(P)		Tota	1	\$200,000
BARREN	2000 03 _ 185.01	KY-70	5.500	KY70 FROM I-65 IN CAVE CITY TO THE PARK ENTRANCE AT CHAUMONT	FUNDING	PHASE	YEAR	AMOUNT
EDMONSON	Parent No.:			(SPECIAL FEDERAL APPROPRIATION OF PUBLIC LANDS FUNDS REQUIRED: FUNDS NOT CURRENTLY AVAILABLE FOR R, U & C),(98KYD)	HPP	D	2008	\$390,000
	1998 03 . 185.00			Milepoints: From:0 To: 5.246		Tota	1	\$390,000
				Milepoints: From:17.062 To: 17.169				\$570,000
				Purpose and Need: RELIABILITY / RECONSTRUCTION(O)				
BARREN	2004 03 _ 192.10	-	2.200	GLASGOW OUTER LOOP (PRIORITY SECTION): FROM US-31E TO US-68.	FUNDING	PHASE	YEAR	AMOUNT
	Parent No.:			Milepoints: From: To: Purpose and Need: RELIABILITY / NEW ROUTE(O)	STP	U	2009	\$1,460,000
	1996 03 . 192.01			rurpose and Need: KELIADILITT / NEW KOUTE(O)	STP	С	2010	\$10,350,000
						Tota	1	\$11,810,000
BARREN	2004 03 _ 192.15	-	1.200	GLASGOW OUTER LOOP FR US-68 TO THE LOUIE B. NUNN PARKWAY EAST OF	FUNDING	PHASE	YEAR	AMOUNT
	Parent No.:			GLASGOW. (08CCR) Milepoints: From: To:	FS	С	2009	\$17,200,000
	1996 03 . 192.01			Purpose and Need: RELIABILITY / NEW ROUTE(O)		Tota	1	\$17,200,000
D (DDEN		KY-1330	.100	REPLACE BRIDGE AND APPROACHES ON KY-1330 OVER LICK FORK CREEK (B41).	FUNDING	PHASE	YEAR	MOUNT
BARREN	2004 03 _ 1065.00 Parent No.:	K1-1550	.100	(SR=38.0)				AMOUNT
	2004 03 . 1065.00			Milepoints: From:2.209 To: 2.219	BRX	U	2008	\$100,000
				Purpose and Need: RELIABILITY / BRIDGE REPLACEMENT(P)	BRX	C Tota	2009 1	\$950,000 \$1,050,000
							-	\$1,050,000
BARREN	2006 03 _ 2030.00	US-68	1.240	PAVEMENT REHABILITATION ALONG COLUMBIA AVENUE BEGINNING AT	FUNDING	PHASE	YEAR	AMOUNT
	Parent No.:			INTERSECTION WITH DAVIS STREET EXTENDING NORTH TO GLASGOW HIGH SCHOOL. (2006BOPC)	SP	С	2010	\$544,500
	2006 99 278.14			Milepoints: From:13.226 To: 14.318 Purpose and Need: RELIABILITY / PAVEMENT REHAB-PRI(P)		Tota	1	\$544,500
BARREN	1998 03 _ 7000.00	-	2.000	CONSTRUCT OUTER LOOP AROUND GLASGOW FROM US 68, WEST OF GLASGOW	FUNDING	PHASE	YEAR	AMOUNT
	Parent No.:			TO THE LOUIE B. NUNN PARKWAY (CUMBERLAND PARKWAY), WEST OF GLASGOW , INCLUDING AN INTERCHANGE AT THE LOUIE B. NUNN PKWY.	SP	С	2010	\$22,570,000
	1998 03 . 7000.00			(98CCN)(RU-04DEOB) Milepoints: From: To: Purpose and Need: RELIABILITY / NEW ROUTE(O)	~-	Tota		\$22,570,000

FY - 2008 THRU FY - 2014

COUNTY	ITEM NO. & PARENT NO	. ROUTE	LENGT	H DESCRIPTION	FU	UND-SCHED	ULING INFOR	MATION
BATH	2002 09 1057.00 Parent No.: 2002 09 1057.00	CR-1309	.100	REPLACE BRIDGE OVER BRANCH OF LITTLE FLAT CREEK (C16) 2.5MI NORTH SW- JCT. KY-11. (SR=19.6) Milepoints: From:4.266 To: 4.306 Purpose and Need: RELIABILITY / BRIDGE REPLACEMENT(P)	FUNDING BRZ BRZ BRZ	PHASE R U C Tota	YEAR 2008 2008 2009 al	AMOUNT \$30,000 \$40,000 \$630,000 \$700,000
BATH	2008 09 8402.00 Parent No.: 2008 09 8402.00	KY-111	1.900	STUDY FOR RECONSTRUCTION FROM US-60 IN OWINGSVILLE NORTH TO PRICKLY ASH ROAD. (08CCN) Milepoints: From:0 To: 1.909 Purpose and Need: RELIABILITY / SCOPING STUDY(O)	FUNDING SPB SP	PHASE P D Tota	YEAR 2009 2009 al	AMOUNT \$100,000 \$600,000 \$700,000
BATH	2008 09 . 8403.00 Parent No.: 2008 09 . 8403.00	-		NEW CONSTRUCTION FROM KENDALL SPRINGS ROAD TO BATH COUNTY HIGH SCHOOL IN OWINGSVILLE. (08CCN) Milepoints: From: To: Purpose and Need: RELIABILITY / NEW ROUTE(O)	FUNDING SP SP	PHASE P D Tota	YEAR 2009 2010 al	AMOUNT \$240,000 \$1,200,000 \$1,440,000
BATH	2008 09 8404.00 Parent No.: 2008 09 8404.00	KY-965	.100	RECONSTRUCT CURVE AT .8 MILE SOUTH OF KY-36. (08CCN) Milepoints: From:7.147 To: 7.247 Purpose and Need: RELIABILITY / RECONSTRUCTION(O)	FUNDING SPB SPB	PHASE D R Tota	YEAR 2009 2009 al	AMOUNT \$77,000 \$196,000 \$273,000
BELL	2004 11 . 102.01 Parent No.: 2000 11 . 102.00	-	.500	CONSTRUCT ROADWAY APPROACHES FROM 1.1 MILES EAST OF US-119 TO THE ASHER INDUSTRIAL SITE. (04CCN)(06CCR)(2006BOPP)(08CCR) Milepoints: From: To: Purpose and Need: ECONOMIC DEVELOPMENT / NEW ROUTE(O)	FUNDING SPB SPB SPB	PHASE R U C Tot:	YEAR 2009 2009 2009 al	AMOUNT \$30,000 \$60,000 \$8,430,000 \$8,520,000
BELL	2000 11 . 110.00 Parent No.: 2000 11 . 110.00	KY-441	.800	CONSTRUCT NEW ROUTE FROM KY441 TO US25E IN MIDDLESBORO. (08CCR) Milepoints: From: To: Purpose and Need: RELIABILITY / NEW ROUTE(O)	FUNDING SP SP SP SP	PHASE D R U C Tota	YEAR 2010 2011 2011 2012 al	AMOUNT \$630,000 \$1,300,000 \$650,000 \$5,100,000 \$7,680,000
BELL	1996 11 217.00 Parent No.: 1996 11 217.00	KY-66	.900	RECONSTRUCT KY-66 FR 500' S OF NCL PINEVILLE TO KY-221 Milepoints: From:.7 To: 1.557 Purpose and Need: RELIABILITY / RECONSTRUCTION(O)	FUNDING SP SP SP	PHASE R U C Tota	YEAR 2010 2010 2012 al	AMOUNT \$2,110,000 \$790,000 \$7,090,000 \$9,990,000

FY - 2008 THRU FY - 2014

COUNTY	ITEM NO. & PARENT NO.	ROUTE	LENGTH DESCRIPTION	FUND-SCHEDULING INFORMATION	
BELL	2004 11 _ 1063.00	US-25E	.100 REPLACE BRIDGE AND APPROACHES ON US-25E OVER TURKEY CREEK SLOUGH (B02), (SR=29.5)	FUNDING PHASE YEAR	AMOUNT
l .	Parent No.:		(B02). (SR-22.5) Milepoints: From:15.994 To: 15.999	BRO R 2008	\$270,000
l .	2004 11 . 1063.00		Purpose and Need: RELIABILITY / BRIDGE REPLACEMENT(P)	BRO U 2008	\$210,000
				BRO C 2010	\$650,000
				Total	\$1,130,000
BELL	2008 11 _ 8500.00	KY-72	ERECT GUARDRAIL ON ALVA ROAD FROM MP 2.0 TO MP 2.725 AT VARIOUS	FUNDING PHASE YEAR	AMOUNT
l .	Parent No.:		LOCATIONS. APPROXIMATELY 2,000 LINEAR FEET. (08CCN) Milepoints: From:2 To: 2.725	SPB C 2009	\$13,400
	2008 11 _ 8500.00		Purpose and Need: SAFETY / GUARDRAIL REPLCMNT(P)	Total	\$13,400
BELL	2008 11 _ 8501.00	KY-66	ERECT GUARDRAIL ON MANCHESTER ROAD FROM MP 5.66 TO MP 6.249 AT TWO	FUNDING PHASE YEAR	AMOUNT
	Parent No.:		LOCATIONS, APPROXIMATELY 1500 LINEAR FEET. (08CCN)	SPB C 2009	\$10,000
	2008 11 . 8501.00		Milepoints: From:5.66 To: 6.249 Purpose and Need: SAFETY / GUARDRAIL REPLCMNT(P)	Total	\$10,000
·					
BELL	2008 11 _ 8502.00	KY-441	ERECT GUARDRAIL AT THE KY 441 BELTLINE IN MIDDLESBORO FROM MP 2.55	FUNDING PHASE YEAR	AMOUNT
1	Parent No.:		TO MP 23.389 AT VARIOUS LOCATIONS, APPROXIMATELY 1500 LINEAR FEET. (08CCN)	SPB C 2009	\$10,000
	2008 11 . 8502.00		Milepoints: From: To: Purpose and Need: SAFETY / GUARDRAIL REPLCMNT(P)	Total	\$10,000
			•		
BELL	2008 11 _ 8503.00	KY-987	ERECT GUARDRAIL ON KY 987 ON BROWNIES CREEK ROAD FROM MP 6.837 TO	FUNDING PHASE YEAR	AMOUNT
1	Parent No.:		MP 13.827 AT VARIOUS LOCATIONS, APPROXIMATELY 6,200 LINEAR FEET. (08CCN) Milepoints: From:6.837 To: 13.827	SPB C 2009	\$41,600
	2008 11 _ 8503.00		Purpose and Need: SAFETY / GUARDRAIL REPLCMNT(P)	Total	\$41,600
BELL	2008 11 _ 8504.00	KY-74	CONSTRUCT 400'CENTER 2-WAY TURN LANE BETWEEN THE 2 SCHOOL	FUNDING PHASE YEAR	AMOUNT
1	Parent No.:		ENTRANCES A 200' LF TURN LANE FOR EB KY74 W/45:1 TAPERS ON EACH END INSTALL ADV WARNING SCHOOL SIGNS EACH DIR TO COMPLIMENT THE	SP C 2009	\$120,000
	2008 11 . 8504.00		INSTALL ADV WARNING SCHOOL SIGNS EACH DIR TO COMPLIMENT THE EXISTING SCHOOL SIGNAGE & REDUCED SPEED LIMIT SCHOOL FLASHER.(08CCN) Milepoints: From:13.35 To: 13.47 Purpose and Need: / SAFETY(P)	Total	\$120,000
			· · · · · · · · · · · · · · · · · · ·		
BELL	2008 11 _ 8505.00	KY-1534	SPOT IMPROVEMENTS SHIFTING THE EXISTING CENTERLINE ALLOWING PROPER CLEARANCE FOR GUARDRAIL. OVERLAY PAVEMENT THROUGHTOUT	FUNDING PHASE YEAR	AMOUNT
	Parent No.: 2008 11 . 8505.00		THE PROJECT. PROVIDE MINOR DITCH IMPROVEMENTS AND REMOVE	SPB D 2009	\$200,000
	2008 11 . 8505.00		OBSTRUCTIONS FROM THE CLEAR ZONE. (08CCN) Milepoints: From: To:	SPB R 2009	\$100,000
			Purpose and Need: RELIABILITY / SPOT IMPROVEMENTS(O)	SPB U 2009	\$100,000
			•	SPB C 2009	\$976,000
ļ				Total	\$1,376,000
BELL	2008 11 _ 8506.00	KY-1534	REMOVE MATERIAL TO IMPROVE SIGHT DISTANCE AND SAFETY AT MP 4.108.	FUNDING PHASE YEAR	AMOUNT
	Parent No.:		(08CCN) Milepoints: From:4 To: 4.108	SPB C 2009	\$20,000
	2008 11 . 8506.00				

PHASE	ULING IN YEAR	NFORMATION
	YEAR	
D		R AMOUNT
	200	
R		
С	200	9 \$190,000
Tota	al	\$230,000
PHASE	YEAR	R AMOUNT
С	200	\$20,000
Tota	al	\$20,000
PHASE	YEAR	R AMOUNT
R	201	2 \$1,380,000
U	201	2 \$1,090,000
С	201	4 \$8,000,000
Tota	al	\$10,470,000
PHASE	YEAR	R AMOUNT
D	200	
		\$26,200,000
104		\$20,200,000
PHASE	YEAR	R AMOUNT
R	201	.0 \$1,930,000
U	201	.0 \$1,630,000
С	201	2 \$10,000,000
Tota	al	\$13,560,000
DUACE	VE A D	
С	201	1 \$10,250,000
Tota	al	\$10,250,000
PHASE	YEAR	R AMOUNT
c		
Tota		\$25,260,000
	YEAR	R AMOUNT
С	200	8 \$1,989,000
Tota	al	\$1,989,000
	U C Tot PHASE R U C PHASE PHASE R U C PHASE R U C PHASE R U C PHASE R U C Tot PHASE R U C C Tot PHASE R U C C Tot PHASE R U C C C C C C C C C C C C C C C C C C	R 200 U 200 C 200 Total 200 PHASE VEAR C 200 Total 200 PHASE VEAR R 201 U 201 C 201 Total 201 PHASE VEAR D 201 Total 201 C 201

COUNTY	ITEM	NO. & PARENT NO.	ROUTE	LENGT	H DESCRIPTION	FU	ND-SCHEDU	LING INFORM	ATION
BOONE	2006	06 _ 193.02 Parent No.:	-		CONSTRUCT SOUTH AIRFIELD ROAD (AKA SOUTH AIRFIELD BYPASS), BOONE COUNTY, KENTUCKY. (INITIAL "SNK" FUNDING FOR C PHASE; "HPP" FUNDING	FUNDING	PHASE	YEAR 2010	AMOUNT \$4,600,000
	2004	06 _ 193.00			SHOWN UNDER 193.00)(SUBJECT TO FISCAL CONSTRAINT PENDING MPO TIP)(08CCR) Milepoints: From: To:	SINK	C Total		\$4,600,000
					Purpose and Need: RELIABILITY / NEW ROUTE(O)				
BOONE	2006	06 _ 193.03	-		CONSTRUCT SOUTH AIRFIELD ROAD (AKA SOUTH AIRFIELD BYPASS), BOONE COUNTY, KENTUCKY. (ADDITIONAL "SNK" FUNDING FOR C PHASE)(SUBJECT TO	FUNDING	PHASE	YEAR	AMOUNT
	2006	Parent No.: 06 _ 193.01			FISCAL CONSTRAINT PENDING MPO TIP) Milepoints: From: To:	SNK	C Total	2011 I	\$2,500,000 \$2,500,000
					Purpose and Need: RELIABILITY / NEW ROUTE(O)				
BOONE	2006	06 _ 206.01 Parent No.:	KY-14	.100	CONSTRUCT RIGHT TURN LANE FOR EB KY-14 AT STEPHENSON MILL ROAD AND KY-1292 INTERSECTION JUST WEST OF I-75 IN WALTON. (2006BOPC)	FUNDING	PHASE	YEAR	AMOUNT
	2000	99 _ 219.05			Milepoints: From:8.006 To: 8.056 Purpose and Need: SAFETY / SAFETY(P)	CM CM	R U	2008 2008	\$160,000 \$110,000
					•	СМ	С	2009	\$160,000
							Total	1	\$430,000
BOONE	2008	06 _ 253.00	KY-3157	1.500	MALL ROAD IMPROVEMENTS. (08CCR)	FUNDING	PHASE	YEAR	AMOUNT
	2008	Parent No.: 06 _ 253.00			Milepoints: From:0 To: 1.52 Purpose and Need: RELIABILITY / SPOT IMPROVEMENTS(O)	SPB	С	2009	\$13,000,000
	2008	00 . 255.00			- Former (1997)		Total	1	\$13,000,000
BOONE	2006 06 . 351.10	US-25	.636	DRY RIDGE-FLORENCE ROAD; 5-LANE US-25 FROM RICHWOOD ROAD TO	FUNDING	PHASE	YEAR	AMOUNT	
	2004	Parent No.: 06 <u> 82</u> 00.10			WINNING COLORS DRIVE WITH GRADE SEPARATION OF KY-338 AT US-25 & RR OVERPASS FOR KY-338. (2004BOPC)(2006BOPC)(SEE 6-8200.10 FOR R, U & C PHASE INFORMATION)	SP	D Total	2010	\$1,790,000
					Milepoints: From:4.859 To: 5.085 Purpose and Need: RELIABILITY / MAJOR WIDENING(O)		Total	1	\$1,790,000
BOONE	2006	06 _ 351.20	US-25	2.346	DRY RIDGE-FLORENCE ROAD; 5-LANE US-25 FROM WINNING COLORS DRIVE TO BEESOM DRIVE. (2006BOPC)(SEE 6-8200.20 FOR R, U & C PHASE INFORMATION)	FUNDING	PHASE	YEAR	AMOUNT
	2004	Parent No.: 06 _ 8200.10			Milepoints: From:5.085 To: 7.431	SP	D	2010	\$1,520,000
	2001				Purpose and Need: SAFETY / MAJOR WIDENING(O)		Total	1	\$1,520,000
BOONE	2006	06 _ 351.30	US-25	.379	DRY RIDGE-FLORENCE ROAD; 5-LANE US-25 FROM BEESOM DRIVE TO ARISTOCRAT DRIVE WITH GRADE SEPARATION OF KY 536 AT US 25.	FUNDING	PHASE	YEAR	AMOUNT
	2004	Parent No.: 06 _ 8200.70			(2006DOC)(SEE 6-\$200.30 FOR R, U & C PHASE INFORMATION) Milepoints: From: 7.431 To: 7.81	SP	D	2010	\$1,660,000
					Purpose and Need: RELIABILITY / MAJOR WIDENING(O)		Total	1	\$1,660,000
BOONE	2006	06 _ 351.40	US-25	1.370	DRY RIDGE-FLORENCE ROAD; 5-LANE US-25 FROM ARISTOCRAT DRIVE TO RR	FUNDING	PHASE	YEAR	AMOUNT
	2004	Parent No.: 06 _ 8200.70			SPUR CROSSING. (2004BOPC)(2006BOPC)(SEE 6-8200.40 FOR R, U & C PHASE INFORMATION)	SP	D	2010	\$930,000
	2007				Milepoints: From:7.81 To: 9.18 Purpose and Need: RELIABILITY / MAJOR WIDENING(O)		Total	1	\$930,000
BOONE	2006	06 _ 351.50	US-25	.226	DRY RIDGE-FLORENCE ROAD; 3-LANE US-25 FRONTAGE ROAD FROM 0.11 MILE	FUNDING	PHASE	YEAR	AMOUNT
		Parent No.:			SOUTH OF KY 338 TO WINNING COLORS. (2006BOPC)(SEE 6-8200.50 FOR R, U & C PHASE INFORMATION)	SP	D	2010	\$220,000
	2004	06 _ 8200.70			Milepoints: From: To: Purpose and Need: RELIABILITY / RECONSTRUCTION(O)		Total	1	\$220,000

COUNTY	ITEM	I NO. & PARENT NO.	ROUTE	LENGTH DESCRIPTION	FUND-SCHEDULING INFORMATION	
BOONE	2004	06 _ 400.03	-	NORTHERN KENTUCKY RIDESHARE PROGRAM.	FUNDING PHASE YEAR	AMOUNT
KENTON		Parent No.:		Milepoints: From: To:	SNK C 2008	\$44,000
CAMPBELL	2004	06 _ 400.03		Milepoints: From: To:	Total	\$44,000
				Milepoints: From: To:		+,
				Purpose and Need: RELIABILITY / MATCHED FED FUNDS(O)		
BOONE	2004	06 _ 400.04	-	NORTHERN KENTUCKY RIDESHARE PROGRAM.	FUNDING PHASE YEAR	AMOUNT
KENTON		Parent No.:		Milepoints: From: To:	SNK C 2009	\$44,000
CAMPBELL	2004	06 _ 400.04		Milepoints: From: To:	Total	\$44,000
				Milepoints: From: To:	Total	\$44,000
				Purpose and Need: RELIABILITY / MATCHED FED FUNDS(O)		
BOONE	2004	06 _ 400.05	-	NORTHERN KENTUCKY RIDESHARE PROGRAM.	FUNDING PHASE YEAR	AMOUNT
KENTON		Parent No.:		Milepoints: From: To:	SNK C 2010	\$44,000
CAMPBELL	2004	06 _ 400.05		Milepoints: From: To:		
				Milepoints: From: To:	Total	\$44,000
				Purpose and Need: RELIABILITY / MATCHED FED FUNDS(O)		
BOONE	2006	06 _ 400.06		NORTHERN KENTUCKY RIDESHARE PROGRAM.	FUNDING PHASE YEAR	AMOUNT
KENTON		Parent No.:		Milepoints: From: To:	SNK C 2011	\$44,000
CAMPBELL	2006	06 _ 400.06		Milepoints: From: To:		
-				Milepoints: From: To:	Total	\$44,000
				Purpose and Need: RELIABILITY / MATCHED FED FUNDS(O)		
BOONE	2006	06 _ 400.07		NORTHERN KENTUCKY RIDESHARE PROGRAM.	FUNDING PHASE YEAR	AMOUNT
KENTON	2000	Parent No.:		Milepoints: From: To:		
CAMPBELL	2006	06 _ 400.07		Milepoints: From: To:	SNK C 2012	\$44,000
CAUNT DEEL	2000	00 - 400.07		Milepoints: From: To:	Total	\$44,000
				Purpose and Need: RELIABILITY / MATCHED FED FUNDS(O)		
DOONT				NORTHERN KENTUCKY RIDESHARE PROGRAM.		
BOONE	2008	06 _ 400.08	-	Milepoints: From: To:	FUNDING PHASE YEAR	AMOUNT
KENTON	2000	Parent No.:		-	SNK C 2013	\$44,000
CAMPBELL	2008	06 _ 400.08		Milepoints: From: To: Milepoints: From: To:	Total	\$44,000
				Purpose and Need: RELIABILITY / MATCHED FED FUNDS(O)		
BOONE	2008	06 _ 400.09	-	NORTHERN KENTUCKY RIDESHARE PROGRAM.	FUNDING PHASE YEAR	AMOUNT
KENTON		Parent No.:		Milepoints: From: To:	SNK C 2014	\$44,000
CAMPBELL	2008	06 _ 400.09		Milepoints: From: To:	Total	\$44,000
				Milepoints: From: To: Purpose and Need: RELIABILITY / MATCHED FED FUNDS(O)		. ,
BOONE	2004	06 _ 401.04	-	OKI REGIONAL TRANSPORTATION PLANNING.	FUNDING PHASE YEAR	AMOUNT
KENTON		Parent No.:		Milepoints: From: To:	SNK C 2009	\$56,000
CAMPBELL	2004	06 _ 401.04		Milepoints: From: To:	Total	
				Milepoints: From: To:	10(a)	\$56,000
				Purpose and Need: RELIABILITY / MATCHED FED FUNDS(O)		

COUNTY	ITEM	I NO. & PARENT NO.	ROUTE	LENGT	H DESCRIPT	ГІОN		FU	UND-SCHEDU	LING INFORM	ATION
BOONE	2004	06 _ 401.05	-			RANSPORTATION PLANNING.		FUNDING	PHASE	YEAR	AMOUNT
KENTON		Parent No.:			Milepoints: From:	To:		SNK	С	2010	\$56,00
CAMPBELL	2004	06 _ 401.05			Milepoints: From:	То:			Total		\$56,000
					Milepoints: From:	То:					420,000
					Purpose and Need: RE	ELIABILITY / MATCHED FED FUNDS(O)					
BOONE	2006	06 _ 401.06	-		OKI REGIONAL TR	RANSPORTATION PLANNING.		FUNDING	PHASE	YEAR	AMOUNT
KENTON		Parent No.:			Milepoints: From:	To:		SNK	С	2011	\$56,000
CAMPBELL	2006	06 . 401.06			Milepoints: From:	То:			Total		\$56,000
					Milepoints: From:	То:					\$50,000
					Purpose and Need: RE	ELIABILITY / MATCHED FED FUNDS(O)					
BOONE	2006	06 _ 401.07	-		OKI REGIONAL TR	RANSPORTATION PLANNING.		FUNDING	PHASE	YEAR	AMOUNT
KENTON		Parent No.:			Milepoints: From:	То:		SNK	С	2012	\$56,000
CAMPBELL	2006	06 . 401.07			Milepoints: From:	To:			Total		
					Milepoints: From:	To:			Total		\$56,000
					Purpose and Need: RE	ELIABILITY / MATCHED FED FUNDS(O)					
BOONE	2008	06 <u>401.08</u>	-		OKI REGIONAL TR	RANSPORTATION PLANNING.		FUNDING	PHASE	YEAR	AMOUNT
KENTON		Parent No.:			Milepoints: From:	То:		SNK	С	2013	\$56,000
CAMPBELL	2008	06 _ 401.08			Milepoints: From:	То:			Total		
					Milepoints: From:	То:			Total		\$56,000
					Purpose and Need: RE	ELIABILITY / MATCHED FED FUNDS(O)					
BOONE	2008	06 _ 401.09	-		OKI REGIONAL TR	RANSPORTATION PLANNING.		FUNDING	PHASE	YEAR	AMOUNT
KENTON		Parent No.:			Milepoints: From:	То:		SNK	С	2014	\$56,000
CAMPBELL	2008	06 . 401.09			Milepoints: From:	То:			Total		
					Milepoints: From:	То:			Total		\$56,000
					Purpose and Need: RE	ELIABILITY / MATCHED FED FUNDS(O)					
BOONE	2008	06 _ 966.05	-			ERAL-AID STP FUNDS EARMARKED FOR NKY UF	RBANIZED AREA	FUNDING	PHASE	YEAR	AMOUNT
KENTON		Parent No.:			AND SUBJECT TO I			SNK	С	2013	\$3,000,000
CAMPBELL	2008	06 . 966.05			Milepoints: From: Milepoints: From:	То: То:			Total		
					Milepoints: From:	To:			Total		\$3,000,000
					-	ELIABILITY / MATCHED FED FUNDS(O)					
BOONE	2008	06 _ 966.06	-		AND SUBJECT TO 1	ERAL-AID STP FUNDS EARMARKED FOR NKY UF MPO CONTROL		FUNDING	PHASE	YEAR	AMOUNT
KENTON CAMPBELL	2000	Parent No.:			Milepoints: From:	To:		SNK	С	2014	\$4,400,000
CAMFDELL	2008	06 _ 966.06			Milepoints: From:	To:			Total		\$4,400,000
					Milepoints: From:	То:					
					Purpose and Need: RE	ELIABILITY / MATCHED FED FUNDS(O)					
BOONE	2004	06 _ 1064.00	CR-1329	.100	REPLACE BRIDGE	E AND APPROACHES ON ASHBYS FORK ROAD O	VER ASHBYS	FUNDING	PHASE	YEAR	AMOUNT
		Parent No.:				6) 1.0 MILE SOUTHEAST JCT. KY-20. (SR=40.1)		BRZ	U	2008	\$5,000
	2004	06 . 1064.00			Milepoints: From:.77	71 To: .777 ELIABILITY / BRIDGE REPLACEMENT(P)		BRZ	c	2008	\$3,000
					r urpose and Need: KF	ELIADILII I / DRIDGE KEPLACEMENI(P)		DRL			
									Total		\$465,000

COUNTY	ITEM	NO. & PARENT NO.	ROUTE	LENGTI	H DESCRIPTION	FU	UND-SCHEDU	JLING INFORM	ATION
BOONE	2004	06 _ 8000.50	I-275		CONSTRUCT AN ENTRANCE RAMP FROM KY-20 TO EASTBOUND I-275 AND WIDENING ON KY-20 AND I-275. (2004BOPC)(KYTC SHARE @ 100%)	FUNDING	PHASE	YEAR	AMOUNT
	2002	Parent No.: 06 _ 8000.11			Milepoints: From:4.842 To: 4.942 Purpose and Need: RELIABILITY / NEW INTERCHANGE(O)	NH	C Tota	2014 I	\$11,000,000 \$11,000,000
BOONE	2004	06 _ 8001.10	KY-237	1.460	RECONSTRUCT AND WIDEN KY-237 FROM US-42 AT GUN POWDER TO WOODCREEK DRIVE (SOUTH SECTION) (PRIORITY 2). (00CCN)(08CCR)	FUNDING	PHASE	YEAR	AMOUNT
		Parent No.:			Milepoints: From:1.581 To: 3.166	FS	С	2009	\$7,200,000
	2000	06 _ 8001.00			Purpose and Need: RELIABILITY / RECONSTRUCTION(O)		Tota	1	\$7,200,000
BOONE	2004	06 _ 8001.21	KY-237	2.370	RECONSTRUCT AND WIDEN KY-237 FROM WOODCREEK DRIVE TO ROGERS LANE	FUNDING	PHASE	YEAR	AMOUNT
		Parent No.:			(MIDDLE SECTION) (PRIORITY 3). (00CCN)(2004BOPC)(08CCR) Milepoints: From: 3.166 To: 5.37	SP	R	2010	\$4,730,000
	2004	06 _ 8001.20			Purpose and Need: RELIABILITY / RECONSTRUCTION(O)	SP	U	2010	\$2,790,000
						SP	С	2012	\$7,800,000
							Tota	1	\$15,320,000
BOONE	2004	06 _ 8001.25	KY-237	.850	RECONSTRUCT AND WIDEN KY-237 FROM ROGERS LANE TO KY-18 (PRIORITY	FUNDING	PHASE	YEAR	AMOUNT
	2004	Parent No.:			SECTION). (00CCN)(2004BOPC)(08CCR)	SP	C	2010	\$18,320,000
	2004	06 . 8001.20			Milepoints: From:5.37 To: 6.262 Purpose and Need: RELIABILITY / RECONSTRUCTION(O)	51	Tota		\$18,320,000
BOONE	2004	06 _ 8200.10	US-25	.636	DRY RIDGE-FLORENCE ROAD; 5-LANE US-25 FROM RICHWOOD ROAD TO WINNING COLORS DRIVE WITH GRADE SEPARATION OF KY-338 AT US-25 & RR	FUNDING	PHASE	YEAR	AMOUNT
	2004	Parent No.:			OVERPASS FOR KY-338. (2004BOPC)(SEE 6-351.10 FOR PHASE II DESIGN)	SP	R	2010	\$1,390,000
	2004	06 _ 8200.00			Milepoints: From:4.859 To: 5.085 Purpose and Need: RELIABILITY / MAJOR WIDENING(O)	SP	U	2010	\$2,590,000
					Purpose and Need: RELIABILITY / MAJOR WIDENING(O)	SP	С	2012	\$17,210,000
							Tota	1	\$21,190,000
BOONE	2006	06 _ 8200.20	US-25	2.346	DRY RIDGE-FLORENCE ROAD; 5-LANE US-25 FROM WINNING COLORS DRIVE TO	FUNDING	PHASE	YEAR	AMOUNT
		Parent No.:			BEESOM DRIVE. (2006BOPC)(SEE 6-351.20 FOR PHASE II DESIGN) Milepoints: From:5.085 To: 7.431	SP	R	2011	\$9,120,000
	2004	06 . 8200.40			Purpose and Need: SAFETY / MAJOR WIDENING(O)	SP	U	2011	\$4,680,000
							Tota	1	\$13,800,000
BOONE	2006	06 _ 8200.30	US-25	.379	DRY RIDGE-FLORENCE ROAD; 5-LANE US-25 FROM BEESOM DRIVE TO	FUNDING	PHASE	YEAR	AMOUNT
		Parent No.:			ARISTOCRAT DRIVE WITH GRADE SEPARATION OF KY 536 AT US 25. (2006BOPC)(SEE 6-351.30 FOR PHASE II DESIGN)	SP	R	2010	\$11,700,000
	2004	06 . 8200.40			Milepoints: From:7.431 To: 7.81	SP	U	2010	\$1,690,000
					Purpose and Need: RELIABILITY / MAJOR WIDENING(O)	SP	С	2012	\$14,750,000
							Tota	1	\$28,140,000
BOONE	2004	06 _ 8200.40	US-25	1.370	DRY RIDGE-FLORENCE ROAD; 5-LANE US-25 FROM ARISTOCRAT DRIVE TO RR	FUNDING	PHASE	YEAR	AMOUNT
		Parent No.:			SPUR CROSSING. (2004BOP)(SEE 6-351.40 FOR PHASE II DESIGN) Milepoints: From:7.81 To: 9.18	SP	R	2011	\$5,840,000
	2004	06 _ 8200.00			Purpose and Need: RELIABILITY / MAJOR WIDENING(O)	SP	U	2011	\$1,410,000
							Tota	d	\$7,250,000

COUNTY	ITEM	NO. & PARENT NO.	ROUTE	LENGTH	DESCRIPTION	FU	ND-SCHEDU	LING INFORM	ATION
BOONE	2006	06 _ 8200.50	US-25	.226	DRY RIDGE-FLORENCE ROAD; 3-LANE US-25 FRONTAGE ROAD FROM 0.11 MILE SOUTH OF KY 338 TO WINNING COLORS (CONSTRUCTION SEQUENCE 1).	FUNDING	PHASE	YEAR	AMOUNT
	2004	Parent No.:			(2006BOPC)(SEE 6-351.50 FOR PHASE II DESIGN)	SP	R	2010	\$630,000
	2004	06 . 8200.70			Milepoints: From: To:	SP	U	2010	\$90,000
					Purpose and Need: RELIABILITY / RECONSTRUCTION(O)	SP	С	2011	\$1,880,000
							Total	1	\$2,600,000
BOONE	2008	06 _ 8413.00	KY-1829	1.900	WIDEN INDUSTRIAL ROAD (KY-1829) FROM US-42 IN FLORENCE TO TURKEYFOOT ROAD. (FUNDS TRANSFERRED FROM 6-300.00)(TO BE ADMINISTERED BY BOONE	FUNDING	PHASE	YEAR	AMOUNT
KENTON		Parent No.:			COUNTY AS PER AGREEMENT)(2002BOP) (08CCN)	SPB	С	2009	\$8,150,000
	2008	06 _ 8413.00					Total	1	\$8,150,000
					Milepoints: From:1.5 To: 1.93				,,
					Milepoints: From:0 To: 1.013				
					Purpose and Need: RELIABILITY / MAJOR WIDENING(O)				
BOURBON	2004	07 _ 120.00	-		BOURBON COUNTY INDUSTRIAL PARK ACCESS ROAD. (2006KYD-KY170)	FUNDING	PHASE	YEAR	AMOUNT
		Parent No.:			Milepoints: From: To: Purpose and Need: RELIABILITY / RECONSTRUCTION(O)	KYD	С	2010	\$594,000
	2004	07 . 120.00			rurpose and Need: KELIABILITY / KECONSTRUCTION(O)		Total	1	\$594,000
BOURBON	2006	07 _ 120.01	-		BOURBON COUNTY INDUSTRIAL PARK ACCESS ROAD. (SPECIAL FEDERAL APPROPRIATION OF "KYD" FUNDS REOUIRED: FUNDS NOT CURRENTLY	FUNDING	PHASE	YEAR	AMOUNT
	2007	Parent No.:			AVAILABLE)(06CCN)(08CCR)	SPB	С	2009	\$1,000,000
	2006	07 _ 120.01			Milepoints: From: To:		Total	1	\$1,000,000
					Purpose and Need: RELIABILITY / RECONSTRUCTION(O)				
BOURBON	2000	07 _ 310.10	US-68	5.000	PARIS-MAYSVILLE ROAD; RECONSTRUCT FR PARIS BYPASS TO MILLERSBURG	FUNDING	PHASE	YEAR	AMOUNT
		Parent No.:			(SECTION 1). (08CCR) Milepoints: From:2.36 To: 8.5	NHG	С	2010	\$23,090,000
	1996	07 _ 310.01			Purpose and Need: RELIABILITY / MAJOR WIDENING(O)		Total	1	\$23,090,000
			US-68	4.400					
BOURBON	2000	07 _ 310.20	05-08	4.400	PARIS-MAYSVILLE ROAD; CONSTRUCT MILLERSBURG BYPASS (SECTION 2)(08CCR)	FUNDING	PHASE	YEAR	AMOUNT
NICHOLAS	1996	Parent No.: 07 _ 310.01			Milepoints: From: To:	NHG	R	2010	\$2,480,000
	1770	07 _ 510.01			Milepoints: From: To:	NHG	U	2010	\$2,400,000
					Purpose and Need: RELIABILITY / MAJOR WIDENING(O)	SP	С	2012	\$23,680,000
							Total	1	\$28,560,000
BOURBON	2002	07 _ 1110.00	CR-1320	.100	REPLACE BRIDGE OVER STONER CREEK (C37) 2.0MI E JCT. US-27. (SR=16.4)(SEE 7-	FUNDING	PHASE	YEAR	AMOUNT
		Parent No.:			1110.01 FOR "HPP" COMPONENT) Milepoints: From:4.618 To: 4.647	BRZ	С	2008	\$1,020,000
	2002	07 _ 1110.00			Purpose and Need: RELIABILITY / BRIDGE REPLACEMENT(P)		Total	1	\$1,020,000
BOURBON	2004	07 _ 1110.01	CR-1320	.100	REPLACE BRIDGE OVER STONER CREEK, 2 MILES EAST OF U.S. 27 JUNCTION, BOURBON COUNTY. (2005HPP-KY106)(SEE 7-1110.00 FOR "BRZ" COMPONENT)	FUNDING	PHASE	YEAR	AMOUNT
		Parent No.:			BOORDOW COUNTY, (2003HIT*KI100)(SEE /*1110.00 FOK BRZ COMI UNENI)	HPP	С	2008	\$483,000
	2004	07 . 1110.01			Milepoints: From:4.618 To: 4.647		Total	1	\$483,000
					Purpose and Need: RELIABILITY / BRIDGE REPLACEMENT(P)				

Page:	13
-------	----

COUNTY	ITEM	NO. & PARENT NO.	ROUTE	LENGT	H DESCRIPTION	FU	IND-SCHEDU	JLING INFORMA	ATION
BOURBON	2008	07 _ 1119.00	CR-1308	.100	TOWNSEND VALLEY ROAD; REPLACE BRIDGE AND APPROACHES OVER TOWNSEND CREEK (C42) 1.6 MILES WEST OF JCT. US-27. (SR=32.0)	FUNDING	PHASE	YEAR	AMOUNT
		Parent No.:			Milepoints: From:1.64 To: 1.657	BRZ	D	2011	\$90,000
	2008	07 . 1119.00			Purpose and Need: SAFETY / BRIDGE REPLACEMENT(P)	BRZ	R	2012	\$135,000
						BRZ	U	2012	\$115,000
						BRZ	С	2014	\$450,000
							Tota	1	\$790,000
BOURBON	2008	07 _ 8405.00	US-68	6.100	UPGRADE AND IMPROVE SECTIONS OF US-68 WHICH SHALL BE LIMITED TO	FUNDING	PHASE	YEAR	AMOUNT
		Parent No.:			SECTIONS WHICH HAVE EXISTING APPROVED RIGHT-OF-WAYS. (08CCN)	SPB	С	2009	\$11,000,000
	2008	07 _ 8405.00			Milepoints: From:2.36 To: 8.5 Purpose and Need: RELIABILITY / SPOT IMPROVEMENTS(O)	~	Tota	1	\$11,000,000
BOYD	2004	09 _ 191.02			ASHLAND RIVERFRONT DEVELOPMENT PROJECT IN ASHLAND. (2005HPP-KY152)	FUNDING	PHASE	YEAR	AMOUNT
		Parent No.:			Milepoints: From: To:	HPP	С	2008	\$5,707,000
	2004	09 . 191.02			Purpose and Need: RELIABILITY / TRANSP ENHANCEMENT(P)		Tota		\$5,707,000
BOYD	2004	09 _ 191.03			ASHLAND RIVERFRONT DEVELOPMENT PROJECT IN ASHLAND. (2005HPP-KY152)	FUNDING	PHASE	YEAR	AMOUNT
BOID	2004	Parent No.:			Milepoints: From: To:				
	2004	09 _ 191.03			Purpose and Need: RELIABILITY / TRANSP ENHANCEMENT(P)	HPP	C Tota	2009	\$2,657,000 \$2,657,000
							100		\$2,037,000
BOYD	2006	09 _ 199.00	US-60		CONSTRUCT LEFT TURN LANES ALONG VARIOUS LOCATIONS ON US60 FROM MP 4.02 TO MP 7.90, (2006BOPC)	FUNDING	PHASE	YEAR	AMOUNT
		Parent No.:			Milepoints: From:4.02 To: 7.9	CM	U	2008	\$40,000
	2000	99 _ 219.05			Purpose and Need: RELIABILITY / CONGESTION MITIGTN(O)	CM	С	2008	\$340,000
							Tota	1	\$380,000
BOYD	2002	09 _ 993.00	US-60	.400	US60 @ HIGHLAND AVE, CONSTRUCT LEFT TURN LANES, INSTALL TRAFFIC	FUNDING	PHASE	YEAR	AMOUNT
		Parent No.:			SIGNAL, & REALIGN INTERSECTION (B/C=2.6) (D-CONSLT, C-CONTRACTOR) (2002BOP)	HES	С	2008	\$420,000
	1998	99 _ 353.00			Milepoints: From:10.2 To:10.6 Purpose and Need: SAFETY / SAFETY-HAZARD ELIM(P)		Tota	ı	\$420,000
BOYD	2000	09 _ 1050.00	KY-752	.100	REPLACE BRIDGE & APPROACHES AT DURBIN CREEK, 0.8 MILE WEST OF NEW	FUNDING	PHASE	YEAR	AMOUNT
	2000	Parent No.:			US-23 (B34) (SR=21.1)	BRX	R	2008	\$110,000
	2000	09 . 1050.00			Milepoints: From:5.131 To: 5.142 Purpose and Need: RELIABILITY / BRIDGE REPLACEMENT(P)	BRX	K U	2008	\$110,000
					i ui pose anu vietu. RELIADILITT / DRIDGE REFLACENTENT(F)	BRX	c	2008	\$470,000
						DIA	Tota		\$690,000
BOYD	2002	09 _ 1054.00	KY-168	.100	REPLACE BRIDGE OVER KEYS CREEK (B14) 2.5MI NW OF JCT. US-23. (SR=35.1)	FUNDING	PHASE	YEAR	AMOUNT
	2002	Parent No.:			Milepoints: From:2.657 To: 2.664	BRO	R	2008	\$210,000
	2002	09 . 1054.00			Purpose and Need: RELIABILITY / BRIDGE REPLACEMENT(P)	BRO	K U	2008	\$130,000
						BRO	c	2008	\$680,000
						Direct	Tota		
							1 012	μ	\$1,020,000

COUNTY	ITEM NO). & PARENT NO.	ROUTE	LENGTH	DESCRIPTION	FU	JND-SCHEDU	JLING INFORM	ATION
BOYD		09 _ 2018.00	I-64	7.800	PAVEMENT REHAB WITH INTERMEDIATE OVERLAY INCLUDING CUT SLOPE CORRECTIONS AND SLIDE REPAIRS ON I-64 FROM MP 183.585 TO MP 191.382.	FUNDING	PHASE	YEAR	AMOUNT
		Parent No.: 09 _ 2018.00			(08CCN) Milepoints: From:183.585 To: 191.382 Purpose and Need: RELIABILITY / PAVEMENT REHAB-INT(P)	IMG	C Tota	2009 1	\$15,000,000 \$15,000,000
BOYD	P	09 _ 5011.00 Parent No.: 99 _ 5006.00	KY-538	2.700	LANDSLIDE REPAIR ON KY-538 FROM 0.8 MILE SOUTHEAST JCT. KY-3294, EAST TO JCT. US-23. (2002BOPC) Milepoints: From:4.019 To: 6.683 Purpose and Need: RELIABILITY / LANDSLIDE REPAIR(P)	FUNDING SP SP SP SP	PHASE D R U C Tota	YEAR 2010 2011 2011 2012	AMOUNT \$60,00 \$120,00 \$60,00 \$240,00 \$480,000
BOYD	Р)9 _ 8201.00 Parent No.:)9 _ 8201.00	KY-766		RECONSTRUCT INTERSECTION ON KY 766 AT DAWSON LANE. (04CCN)(INCLUDES FUNDING FOR 9-8302.00 FROM 2006 SYP) Milepoints: From:.612 To:.622 Purpose and Need: SAFETY / SAFETY(P)	FUNDING SP SP	PHASE U C Tota	YEAR 2010 2011 d	AMOUNT \$520,000 \$1,250,000 \$1,770,000
BOYD	Р	09 _ 8400.00 Parent No.: 09 _ 8400.00	US-60	3.800	US 60 FROM I-64 AT INTERCHANGE 181 (MP 0.2) EXTENDING NORTHERLY TO THE KY 180 (MP 4.02) INTERSECTION AT CANNONSBURG CONSISTING OF 4 DRIVING LANES WITH WIDE, DGA SHOULDERS. (08CCN) Milepoints: From:.2 To: 4.02 Purpose and Need: RELIABILITY / CONGESTION MITIGTN(O)	FUNDING SPB SPB SP	PHASE D R U Tota	YEAR 2009 2009 2011 d	AMOUNT \$500,00 \$4,700,00 \$2,500,00 \$7,700,000
BOYLE	Р	07 210.00 Parent No.: 07 210.00	KY-2168	1.800	EXTEND NEW CONNECTOR FROM KY33 TO KY34 NE OF DANVILLE Milepoints: From: To: Purpose and Need: RELIABILITY / NEW ROUTE(O)	FUNDING SP SP SP	PHASE R U C Tota	YEAR 2010 2010 2012 d	AMOUNT \$4,730,000 \$2,190,000 \$9,050,000 \$15,970,000
BOYLE	Р	07 _ 242.00 Parent No.: 07 _ 242.00	US-68		REPLACE U.S. 68 AND U.S. 150 BRIDGE OVER CHAPLIN RIVER, PERRYVILLE. (2005HPP-KY134) (EARMARK DOES NOT COVER TOTAL CONSTRUCTION COST OF \$600,000) Milepoints: From:6.4 To: 6.418 Purpose and Need: RELIABILITY / BRIDGE REPLACEMENT(P)	FUNDING HPP HPP HPP	PHASE R U C Tota	YEAR 2009 2009 2010	AMOUNT \$80,00 \$160,00 \$101,00 \$341,00
BRACKEN	Р	06 _ 355.11 Parent No.: 06 _ 355.11	KY-8		OPERATION OF AUGUSTA FERRY. Milepoints: From: To: Purpose and Need: RELIABILITY / FERRY OPERATION(P)	FUNDING SP	PHASE C Tota	YEAR 2010 J	AMOUNT \$300,00 \$300,000

FY - 2008 THRU FY - 2014

COUNTY	ITEM NO. & PAREN	NO. ROUTE	LENGT	TH DESCRIPTION	FU	JND-SCHEDU	JLING INFORMA	TION
BRACKEN	2008 06 _ 1068	.00 CR-1023	.100	LONG STRETCH ROAD; REPLACE BRIDGEAND APPROACHES OVER TURTLE CREEK 400 FEET NORTH OF KY-8 (C03). (SR=17.7)	FUNDING	PHASE	YEAR	AMOUN
	Parent No.:			Milepoints: From: 476 To: .488	BRZ	D	2011	\$125,00
	2008 06 . 1068	.00		Purpose and Need: SAFETY / BRIDGE REPLACEMENT(P)	BRZ	R	2013	\$25,00
					BRZ	U	2013	\$5,00
					BRZ	С	2014	\$175,00
						Tota	1	\$330,000
BRACKEN	2006 06 . 8308	.00 KY-9		RECONSTRUCT KY-9/AA HIGHWAY INCLUDING GILLESPIE ROAD ADJACENT TO	FUNDING	PHASE	YEAR	AMOUN
	Parent No.:			THE BRACKEN COUNTY INDUSTRIAL PARK AND THE EAST AND WEST ENTRANCES TO THE INDUSTRIAL PARK. (06CCN)(08CCR)	SPB	R	2009	\$60,00
	2006 06 8308	.00		Milepoints: From:3.1 To: 3.2	SPB	U	2009	\$60,00
				Purpose and Need: RELIABILITY / RECONSTRUCTION(O)	SPB	С	2009	\$980,00
						Tota	1	\$1,100,000
BRACKEN	2007 07 920	00 KY-19		RECONSTRUCT KY-19 FROM THE CITY OF BROOKSVILLE SOUTH TO	FUNDING	PHASE	YEAR	AMOUNT
DRACKEN	2006 06 8309 Parent No.:	.00 11-19		POWERSVILLE. (06CCN)				
	2006 06 . 8309	.00		Milepoints: From:10.514 To: 14.093	SP	D	2011	\$1,170,00
				Purpose and Need: RELIABILITY / RECONSTRUCTION(O)		Tota	1	\$1,170,000
BRACKEN	2006 06 . 8310	.00 KY-10		SPOT IMPROVEMENTS ON KY-10 AT DELISLE CURVE. (06CCN)	FUNDING	PHASE	YEAR	AMOUNT
	Parent No.:			Milepoints: From:18.1 To: 18.7	SP	D	2010	\$290,00
	2006 06 . 8310	.00		Purpose and Need: RELIABILITY / SPOT IMPROVEMENTS(O)	SP	R	2011	\$130,00
					SP	U	2011	\$60,00
					SP	С	2012	\$5,480,00
						Tota	1	\$5,960,000
BRACKEN	2006 06 831	00 KY-1159		RECONSTRUCT KY-1159 FROM BROOKSVILLE TO KY-9/AA HIGHWAY. (06CCN)	FUNDING	PHASE	YEAR	AMOUNT
DATCREA	Parent No.:	.00		Milepoints: From:0 To: 4.359	SP	D	2010	\$1,040,00
	2006 06 . 8311	.00		Purpose and Need: RELIABILITY / RECONSTRUCTION(O)	SP	R	2010	\$1,660,00
					SP	K U	2010	\$1,690,00
					51	Tota		\$4,390,00
BREATHITT	2000 10 _ 270	60 KY-15	.430	JACKSON-CAMPTON: FROM KY-15 AT JACKSON TO A POINT 0.43 M N OF KY 15. (G&D)(TO BE LET WITH 10-270.70)(08CCR)	FUNDING	PHASE	YEAR	AMOUNT
	Parent No.:			Milepoints: From: To:	FS	С	2009	\$21,960,00
	1996 10 . 270	11		Purpose and Need: RELIABILITY / RELOCATION(O)		Tota	1	\$21,960,000
BREATHITT	2000 10 _ 270	67 KY-15	.430	JACKSON-CAMPTON (SURFACING): FROM KY-15 AT JACKSON TO A POINT 0.43 M	FUNDING	PHASE	YEAR	AMOUNT
	2000 10 _ 2/0 Parent No.:	· ·		N OF KY 15. (TO BE LET WITH 10-270.77)	SP	C	2010	\$6,190,00
	2000 10 <u>2</u> 70	60		Milepoints: From: To: Purpose and Need: RELIABILITY / SURFACE(O)	51	Tota		\$6,190,00
BREATHITT	2000 10 _ 270	70 KY-15	1.700	JACKSON-CAMPTON: FROM 0.43 M N OF KY 15 AT JACKSON TO 0.31 M S OF STILL HOUSE HOLLOW. (G&D)(TO BE LET WITH 10-270.60)(08CCR)	FUNDING	PHASE	YEAR	AMOUNT
	Parent No.:		Milepoints: From: To:			С	2009	\$21,960,00
	1996 10 . 270	11		Purpose and Need: RELIABILITY / RELOCATION(O)		Tota	1	\$21,960,000

COUNTY	ITEM	NO. & PARENT NO.	ROUTE	LENGTH	H DESCRIPTION	FUN	D-SCHEDU	LING INFORMATION	1
BREATHITT	2000 2000	10 _ 270.77 Parent No.: 10 _ 270.70	KY-15	1.700	JACKSON-CAMPTON (SURFACING): FROM 0.43 M N OF KY 15 AT JACKSON TO 0.31 M S OF STILL HOUSE HOLLOW. (TO BE LET WITH 10-270.67) Milepoints: From: To: Purpose and Need: RELIABILITY / SURFACE(O)	FUNDING SP	PHASE C Total	YEAR 2010	AMOUNT \$4,730,000 \$4,730,000
BREATHITT	2002	10 _ 5011.00	KY-3231	1.000	ROCKFALL MITIGATION ON LAKESIDE DRIVE (KY-3231) IN JACKSON FROM JCT. KY-15, NORTH TO PINE HILL DRIVE. (06CCN)(2002BOPC)	FUNDING	PHASE	YEAR	AMOUNT
	1998	Parent No.: 99 _ 5006.00			Milepoints: From:0 T0: 678 Purpose and Need: SAFETY / ROCKFALL MITIGTN(P)	SP SP SP	R U C	2010 2010 2012	\$320,000 \$210,000 \$3,250,000
							Total	l	\$3,780,000
BRECKINRIDGE	2006	04 _ 8301.00 Parent No.:	KY-86		SPOT IMPROVEMENTS ON KY-86. (06CCN)(08CCR) Milepoints: From: To: Purpose and Need: RELIABILITY / SPOT IMPROVEMENTS(O)	FUNDING SPB	PHASE P	YEAR 2009	AMOUNT \$250,000
	2006	04 _ 8301.00			rupose and Need, KELIABILATT / SLOT END KOVENENDS(0)	SPB	C Total	2009	\$1,000,000 \$1,250,000
BRECKINRIDGE	2006	04 _ 8302.00 Parent No.:	KY-259		SPOT IMPROVEMENTS ON KY-259. (06CCN) Milepoints: From: To:		PHASE	YEAR	AMOUNT
	2006	04 <u>8302.00</u>			Purpose and Need: RELIABILITY / SPOT IMPROVEMENTS(O)	SP	P Total	2010	\$110,000 \$110,000
BULLITT	2000	05 _ 117.10 Parent No.:	KY-61	2.200	KY-61 BEGINS SOUTH OF KY-44 AND ENDS NORTH OF THE NEWLY CONSTRUCTED CONESTOGA PARKWAY. (CONSTRUCTION SEQUENCE 3)		PHASE	YEAR	AMOUNT
	1996	05 _ 117.00			Milepoints: From:14.43 To: 16.667 Purpose and Need: RELIABILITY / MAJOR WIDENING(O)	SP	C Total	2010	\$8,670,000 \$8,670,000
BULLITT	2000	05 _ 117.20 Parent No.:	KY-61	1.300	KY-61 BEGINS NORTH OF CONESTOGA PARKWAY AND ENDS AT EXISTING KY-61 SOUTH OF BROOKS RUN CREEK. (CONSTRUCTION SEQUENCE 2)	FUNDING SP	PHASE	YEAR 2010	AMOUNT \$13,690,000
	1996	05 _ 117.00			Milepoints: From:16.667 To: 17.88 Purpose and Need: RELIABILITY / MAJOR WIDENING(O)	51	Total		\$13,690,000
BULLITT	2006	05 _ 117.31 Parent No.:	KY-61	1.500	KY-61 BEGINS AT EXISTING KY-61 SOUTH OF BROOKS RUN CREEK AND ENDS SOUTH OF JOHN HARPER HIGHWAY (BROOKS ROAD) (2006BOPC)		PHASE	YEAR	AMOUNT
	2000	05 . 117.30			Milepoints: From:17.88 To: 19.33 Purpose and Need: RELIABILITY / MAJOR WIDENING(O)	SP	C Total	2010	\$9,470,000 \$9,470,000
BULLITT	2006	05 _ 117.35 Parent No.:	KY-61	.700	KY-61 BEGINS SOUTH OF JOHN HARPER HIGHWAY (BROOKS ROAD) AND ENDS AT THE EXISTING 4-LANE SECTION SOUTH OF CARDINAL AVENUE.		PHASE	YEAR	AMOUNT
	2000	Parent No.: 05 . 117.30			(2006BOPC)(08CCR) Milepoints: From:19.33 To: 20.05 Purpose and Need: RELIABILITY / MAJOR WIDENING(O)	FS	C Total	2009	\$7,410,000 \$7,410,000
BULLITT	2004	05 _ 150.10	KY-44	.600	RECONSTRUCT KY-44 AT BELLS MILL ROAD. (06CCN)		PHASE	YEAR	AMOUNT
	2000	Parent No.: 05 _ 150.00			Milepoints: From:17.6 To: 18.2 Purpose and Need: SAFETY / SAFETY(P)	SP SP	R U	2010 2010	\$400,000 \$600,000
						SP	C Total	2012	\$1,170,000 \$2,170,000

COUNTY	ITEM	NO. & PARENT NO.	ROUTE	LENGTH	DESCRIPTION	FU	JND-SCHEDUI	LING INFORMATIO)N
BULLITT	2004	05 _ 150.20	KY-44	.500	RECONSTRUCT KY-44 AT BOGARD/LLOYD LANE. (06CCN)	FUNDING	PHASE	YEAR	AMOUNT
		Parent No.:			Milepoints: From:18.3 To: 18.8 Purpose and Need: SAFETY / SAFETY(P)	SP	R	2010	\$700,000
	2000	05 . 150.00			rupose and Accu. SAFETT (SAFETT(T)	SP	U	2010	\$680,000
						SP	С	2012	\$1,250,000
							Total		\$2,630,000
BULLITT	2004	05 _ 150.30	KY-44	.500	RECONSTRUCT KY-44 AT ARMSTRONG/FISHER LANE. (06CCN)	FUNDING	PHASE	YEAR	AMOUNT
		Parent No.:			Milepoints: From:20.8 To: 21.3	SP	R	2010	\$1,400,000
	2000	05 _ 150.00			Purpose and Need: SAFETY / SAFETY(P)	SP	U	2010	\$420,000
						SP	С	2012	\$1,330,000
							Total		\$3,150,000
BULLITT	200.4	05 202.00	KY-1494		KY 1494 WIDENING: RELOCATE A SECTION OF KY 1494 FROM KY-61 TO CUNDIFF	FUNDING	PHASE	YEAR	AMOUNT
BULLIII	2004	05 _ 293.00 Parent No.:	M1-1474		LANE. (MOA WITH CITY OF SHEPHERDSVILLE). (2006KYD) ("KYD" FUNDS NOT				
	2004	05 _ 293.00			AVAILABLE FOR TOTAL CONSTRUCTION COST OF 2.66 MILLION) Milepoints: From:7.153 To: 8.011	KYD	С	2008	\$148,000
					Purpose and Need: RELIABILITY / MINOR WIDENING(O)		Total		\$148,000
BULLITT	1998	05 _ 347.50	KY-44	2.000	MT. WASHINGTON-TAYLORSVILLE RD; RECONSTRUCT KY44 FROM MT.	FUNDING	PHASE	YEAR	AMOUNT
Dellin	1770	Parent No.:			WASHINGTON BYPASS EAST 2.0 MILES (04CCN)	SP	R	2010	\$890,000
	1998	05 _ 347.50			Milepoints: From:23.39 To: 25.5 Purpose and Need: RELIABILITY / RECONSTRUCTION(O)	SP	K U	2010	\$1,090,000
					Purpose and Need: RELIABILITY / RECONSTRUCTION(O)	51	Total	2010	\$1,990,000
									\$1,980,000
BULLITT	2006	05 _ 391.10 Parent No.:	KY-480	.940	WIDEN CEDAR GROVE ROAD (KY480) FROM THE NORTHBOUND I-65 RAMPS TO	FUNDING	PHASE	YEAR	AMOUNT
	2007	Parent No.:			CEDAR GROVE ELEMENTARY SCHOOL. (AS PER AGREEMENT, KYTC WILL REIMBURSE THE CITY OF SHEPHERDSVILLE UP TO \$5.7M FOR PROJECT	FS	С	2009	\$4,720,000
	2006	05 _ 391.00			ACTIVITIES)(KYTC WILL LET PROJECT)(06CCR)(2006BOPC)(08CCN) Milepoints: From:1.07 To: 2.01 Purpose and Need: / RECONSTRUCTION(O)		Total		\$4,720,000
					•				
BULLITT HARDIN	2004	05 <u>2040.00</u>	I-65	6.000	REPAIR AND GRIND PAVEMENT ON I-65 (NB AND SB) FROM MP 104.701 TO MP 110.70. (FUNDING SWAP WITH 5-2034.00 & 5-2037.00)(08CCN)	FUNDING	PHASE	YEAR	AMOUNT
HARDIN	2004	Parent No.: 05 _ 2040.00			Milepoints: From:103.308 To: 110.7	NHG	С	2009	\$10,000,000
	2004	05 . 2040.00			Milepoints: From:102.112 To: 103.308		Total		\$10,000,000
					Purpose and Need: RELIABILITY / PAVEMENT REHAB-INT(P)				
BULLITT	2004	05 _ 2049.00	I-65	4.600	REPAIR AND GRIND PAVEMENT ON I-65 FROM .16 MILE SOUTH OF KY 61 (MP	FUNDING	PHASE	YEAR	AMOUNT
		Parent No.:			118.58) TO THE BULLITT/JEFFERSON COUNTY LINE (MP 123.18). (08CCN) Milepoints: From:118.58 To: 123.18	NHG	С	2009	\$8,000,000
	2004	05 _ 2049.00			Purpose and Need: RELIABILITY / PAVEMENT REHAB-INT(P)		Total		\$8,000,000
			WW /1			[
BULLITT	2006	05 _ 2701.00	KY-61	.554	PAVEMENT REHAB CONSISTING OF DIAMOND GRIND ON KY 61 IN BOTH DIRECTIONS FROM MP 1.467 TO MP 2.021. (2006BOPC) (07PMP)	FUNDING	PHASE	YEAR	AMOUNT
	2006	Parent No.: 99 _ 278.14			Milepoints: From:1.467 To: 2.021	SP	С	2010	\$150,000
	2000	. 2/0.14			Purpose and Need: RELIABILITY / PAVEMENT REHAB-PRI(P)		Total		\$150,000
BULLITT	2006	05 _ 4000.00	KY-1494		REPLACEMENT OF BRIDGE OVER LONG LICK CREEK (B25) ON KY 1494. (FUNDING	FUNDING	PHASE	YEAR	AMOUNT
	2000	05 _ 4000.00 Parent No.:			PROVIDED THROUGH RS EMERGENCY FUNDS (CB01))(SR=31.8)(2006BOPC)				
	2006	99 . 335.01			Milepoints: From:5.53 To: 5.554	SP SP	D C	2010 2010	\$200,000 \$500,000
					Purpose and Need: RELIABILITY / BRIDGE REPLACEMENT(P)	sr		2010	. ,
							Total		\$700,000

COUNTY	ITEM	NO. & PARENT NO.	ROUTE	LENGTH	H DESCRIPTION	FU	ND-SCHEDU	LING INFORMA	TION													
BULLITT	2008	05 _ 8509.00	KY-245		WIDEN KY-245 FROM BURNHEIM FOREST TO THE COMMUNITY COLLEGE. (08CCN)	FUNDING	PHASE	YEAR	AMOUN													
	2008	Parent No.: 05 _ 8509.00			Milepoints: From: To: Purpose and Need: RELIABILITY / MINOR WIDENING(O)	STP	C Tota	2010	\$4,000,00 \$4,000,00													
BUTLER	2002	03 _ 115.00	US-231	1.700	CONSTRUCT 5-LANE CURB AND GUTTER ALONG US-231 FROM THE NATCHER	FUNDING	PHASE	YEAR	AMOUN													
		Parent No.:			PARKWAY TO BELL STREET IN DOWNTOWN MORGANTOWN. (04CCR)(06CCR) Milepoints: From:8.947 To: 10.683	STP	R	2008	\$3,630,00													
	2002	03 . 115.00			Purpose and Need: RELIABILITY / MAJOR WIDENING(O)	STP	U	2010	\$2,200,00													
						STP	С	2011	\$9,300,00													
							Tota	l	\$15,130,00													
BUTLER	2008	03 _ 125.02	KY-269		OPERATION OF REED'S FERRY AT LOGANSPORT.	FUNDING	PHASE	YEAR	AMOUN													
		Parent No.:			Milepoints: From:1.544 To: 1.644	SP	С	2010	\$262,00													
	2008	03 . 125.02			Purpose and Need: RELIABILITY / FERRY OPERATION(P)		Tota	I	\$262,00													
BUTLER	2006	03 _ 2023.00	WN-9007	6.200	INTERMEDIATE OVERLAY ON WILLIAM NATCHER PARKWAY NB & SB FROM US-	FUNDING	PHASE	YEAR	AMOUN													
		Parent No.:			231 (MP 26.42) TO GREEN RIVER BRIDGE (MP 32.644). Milepoints: From:26.42 To: 32.644	NH	С	2011	\$6,450,00													
	2006 03 -	03 _ 2023.00			Purpose and Need: RELIABILITY / PAVEMENT REHAB-PRK(P)		\$6,450,00															
BUTLER	2002	03 _ 5004.00 KY-1117		I ANDSI INF REPAID ON KV.1117 FROM 0.72 MILE SOUTHEAST OF MINING CITY	FUNDING	PHASE	YEAR	AMOUN'														
BUILER	2002	Parent No.:		1000	SOUTHEASTERLY 1.0 MILE. (2002BOPC)		D	2010														
	1998	99 _ 5006.00			Milepoints: From:8 To: 9 Purpose and Need: RELIABILITY / LANDSLIDE REPAIR(P)	SP SP	R	2010	\$110,00 \$60,00													
					r ur pose anu veeu, KELIADILITT / LANDSLIDE KETAIK(T)	SP	U	2010	\$60,00													
						SP	С	2011	\$1,170,0													
							Tota	Į	\$1,400,00													
BUTLER	2008	03 _ 8503.00	03 _ 8503.00	03 _ 8503.00	03 _ 8503.00	03 _ 8503.00	03 _ 8503.00	03 _ 8503.00		03 _ 8503.00	03 _ 8503.00					US-231		CONSTRUCT TURN LANES IN BOTH DIRECTIONS AND INSTALL PROPER	FUNDING	PHASE	YEAR	AMOUN
		Parent No.:			LIGHTING AT THE INTERSECTION OF US-231/KY-70 ON TO BOAT FACTORY ROAD. (08CCN)	STP	D	2009	\$300,00													
	2008	03 . 8503.00			Milepoints: From:11.336 To: 11.52	STP	R	2010	\$650,00													
					Purpose and Need: SAFETY / SAFETY-HAZARD ELIM(P)	STP	U	2010	\$650,00													
						STP	C Tota	2011	\$1,000,00 \$2,600,00													
									\$2,000,00													
BUTLER	2008	03 _ 8504.00	KY-369		ACQUIRE THE ROCHESTER FERRY AND PROVIDE FUNDING FOR ITS OPERATION	FUNDING	PHASE	YEAR	AMOUN													
		Parent No.:			BY THE BUTLER AND OHIO COUNTY FERRY AUTHORITY. (08CCN) Milepoints: From:.526 To:.626	SP	С	2010	\$300,0													
	2008	03 _ 8504.00			Purpose and Need: RELIABILITY / FERRY OPERATION(P)		Tota	l	\$300,00													
CALDWELL	2006	01 _ 187.50	187.50 US-641 RELOCATION OF US-641 PHASE II FROM FREDONIA TO I-24 AT THE WESTERN			FUNDING	PHASE	YEAR	AMOUN													
LYON		Parent No.:			KENTUCKY PARKWAY. (06CCN) Milepoints: From: To:	SP	D	2010	\$3,250,0													
	2006	01 _ 187.50			Milepoints: From: To:	SP	R	2010	\$6,950,0													
					Purpose and Need: RELIABILITY / RELOCATION(O)	SP	U	2012	\$3,510,0													
							Tota	l	\$13,710,00													

COUNTY	ITEM	NO. & PARENT NO.	ROUTE	LENGTH	DESCRIPTION	FU	UND-SCHEDU	LING INFORMA	TION
CALDWELL	2000 2000	02 _ 141.00 Parent No.: 02 _ 141.00	KY-139		RECONSTRUCT SUBSTANDARD CURVES @ ROCK SPRINGS HILL Milepoints: From:7.573 To: 8.173 Purpose and Need: SAFETY / SAFETY(P)	FUNDING	PHASE D Total	YEAR 2010	AMOUNT \$520,000 \$520,000
CALDWELL	2002 2002	02 . 153.00 Parent No.: 02 . 153.00	-		NEW CONNECTOR FROM HOPKINSVILLE ROAD (KY-91) TO WILSON WAREHOUSE ROAD (KY-293) NORTHEAST OF PRINCETON (TO BE LET WITH 2-193.00)(06CCR). Milepoints: From: To: Purpose and Need: RELIABILITY / NEW ROUTE(O)	FUNDING SP SP	PHASE R U Total	YEAR 2010 2010	AMOUNT \$2,320,000 \$1,690,000 \$4,010,000
CALDWELL	2004 2004	02 _ 193.00 Parent No.: 02 _ 193.00	-		SOUTHERN CONNECTOR FROM KY 139 TO KY 91, CALDWELL COUNTY. (TO BE LET WITH 2-153.00)(2005HPP-KY162) Milepoints: From: To: Purpose and Need: RELIABILITY / NEW ROUTE(O)	FUNDING	PHASE D Total	YEAR 2008	AMOUNT \$860,000 \$860,000
CALDWELL	2004 2004	02 _ 901.00 Parent No.: 99 _ 354.07	US-641		MODIFY HORIZONTAL AND VERTICAL ALIGNMENT ON US-641 0.1MI NORTH JCT. KY-902 AT FREDONIA. (2004BOPC) Milepoints: From:3.15 To: 3.3 Purpose and Need: SAFETY / SAFETY-HAZARD ELIM(P)	FUNDING HES HES	PHASE R U C Total	YEAR 2008 2008 2009	AMOUNT \$60,000 \$50,000 \$300,000 \$410,000
CALDWELL	2004 2004	02 _ 1063.00 Parent No.: 02 _ 1063.00	KY-139		REPLACE 3 BRIDGES AND APPROACHES ON KY-139 NORTH OF KY-70 OVER FORK OF DONALDSON CREEK (B04)(B05) AND OVER DONALDSON CREEK (B06). (SR = 25.5, 25.5 & 24.1 RESPECTIVELY) Milepoints: From:19.865 To: 20.304 Purpose and Need: RELIABILITY / BRIDGE REPLACEMENT(P)	FUNDING BRO BRO BRO	PHASE R U C Total	YEAR 2008 2008 2009	AMOUNT \$200,000 \$190,000 \$2,010,000 \$2,400,000
CALDWELL	2004 2004	02 _ 8200.00 Parent No.: 02 _ 8200.00	KY-139	.100	REPLACE BRIDGE OVER DRY CREEK AT MP 5.513 (BRIDGE # BOOO35). (04CCN)(FUNDING CHANGED TO 'SP' DUE TO NOT QUALIFYING FOR FEDERAL-AID BRIDGE REPLACEMENT FUNDS)(SR-67.5)(08CCR) Milepoints: From:5.513 To: 5.525 Purpose and Need: RELIABILITY / BRIDGE REPLACEMENT(P)	FUNDING	PHASE C Total	YEAR 2009	AMOUNT \$260,000 \$260,000
CALDWELL	2008 2008	02 . 8502.00 Parent No.: 02 . 8502.00	KY-91		REALIGN FOOT OF EAGLE STREET (APPROXIMATELY 125 FEET) TO INSERTION WITH HOPKINSVILLE STREET THROUGH RECENTLY VACATED PROPERTY AT EASTERN BEGINNING OF PRINCETON BUSINESS DISTRICT. (08CCN) Milepoints: From: To: Purpose and Need: RELIABILITY / RELOCATION(O)	FUNDING SPB SP SP SP SP	PHASE D R U C Total	YEAR 2009 2009 2010 2010	AMOUNT \$100,000 \$300,000 \$300,000 \$300,000 \$1,000,000
CALLOWAY GRAVES	1998 1998	01 _ 181.23 Parent No.: 01 _ 181.21	KY-80		SURFACING BOTH EASTBOUND AND WESTBOUND LANES FROM KY 1836 TO BRINN ROAD. (SECTIONS III AND IV) Milepoints: From: To: Milepoints: From: To: Purpose and Need: RELIABILITY / SURFACE(O)	FUNDING	PHASE C Total	YEAR 2010	AMOUNT \$17,680,000 \$17,680,000

COUNTY	ITEM	NO. & PARENT NO.	ROUTE	LENGTI	H DESCRIPTION	FU	JND-SCHEDU	ULING INFORMA	ATION
CALLOWAY	2000	01 _ 271.01	KY-121	.750	5-LANE KY-121 FROM US-641 TO COLDWATER ROAD IN MURRAY. (08CCR)	FUNDING	PHASE	YEAR	AMOUNT
	2000	Parent No.: 01 _ 271.01			Milepoints: From:14.075 To: 15.133 Purpose and Need: RELIABILITY / RECONSTRUCTION(O)	SPB	С	2009	\$4,330,000
	2000	01 _ 271.01					Tota	d	\$4,330,000
CALLOWAY	2000	01 _ 314.10	US-641	1.000	MAJOR WIDENING FROM TENN, STATE LINE TO MURRAY PRIORITY SECTION 1;	FUNDING	PHASE	YEAR	AMOUNT
		Parent No.:			FROM CLARKS RIVER BRIDGE, NORTH 1.0 MILE TO EXISTING 4-LANE. Milepoints: From:5.666 To: 6.666	SP	U	2011	\$2,080,000
	1996	01 . 314.00			Purpose and Need: RELIABILITY / MAJOR WIDENING(O)	SP	С	2012	\$8,190,000
							Tota	d	\$10,270,000
CALLOWAY	2002	01 _ 1016.00	KY-893	.100	REPLACE BRIDGE ON KY-893 OVER UNNAMED STREAM (B60) 0.8MI W OF JCT. US-	FUNDING	PHASE	YEAR	AMOUNT
		Parent No.:			641. (SR=12.6) Milepoints: From:18.056 To: 18.096	BRO	С	2008	\$550,000
	2002	01 _ 1016.00			Purpose and Need: RELIABILITY / BRIDGE REPLACEMENT(P)		Tota	d	\$550,000
CALLOWAY	2008	01 _ 1061.00	KY-1536	.100	REPLACE BRIDGE AND APPROACHES ON KY 1536 OVER EAST FORK CLAYTON	FUNDING	PHASE	YEAR	AMOUNT
	2000	Parent No.:			CREEK (B108) 0.3 MILE SOUTH OF KY 280. (SR=27.7)(08CCR)	BRX	D	2009	\$250,000
200	2008	01 _ 1061.00			Milepoints: From:.299 To: .309 Purpose and Need: SAFETY / BRIDGE REPLACEMENT(P)	BRX	R	2013	\$500,000
						BRX	U	2013	\$400,000
							Tota	d	\$1,150,000
CALLOWAY	2008	01 _ 8502.00	-		CITY OF MURRAY BUSINESS LOOP FROM GLENDALE TO INDUSTRIAL ROAD.	FUNDING	PHASE	YEAR	AMOUNT
		Parent No.:			(08CCN)	STP	R	2009	\$1,110,000
	2008	01 _ 8502.00			Milepoints: From: To: Purpose and Need: RELIABILITY / NEW ROUTE(O)	STP	U	2009	\$1,690,000
					•	STP	С	2010	\$3,510,000
							Tota	d	\$6,310,000
CAMPBELL	1996	06 _ 46.20	US-27	2.400	PARIS-COVINGTON RD; RECONSTRUCT FROM SOUTH OF KY-154 TO CAMPBELL	FUNDING	PHASE	YEAR	AMOUNT
		Parent No.:			COUNTY PARK. (08CCR) Milepoints: From:1.9 To: 5	FS	С	2009	\$29,120,000
	1996	06 . 46.20			Purpose and Need: RELIABILITY / MAJOR WIDENING(O)		Tota	ıl	\$29,120,000
CAMPBELL	2004	06 _ 183.00	I-471		STUDY AND REHABILITATE THE I-471 CORRIDOR, CAMPBELL COUNTY,	FUNDING	PHASE	YEAR	AMOUNT
		Parent No.:			KENTUCKY. (SEE ALSO 6-8104.00)(2005HPP-KY120)	HPP	с	2008	\$1,376,000
	2004	06 . 183.00			Milepoints: From:0 To: 5.016 Purpose and Need: RELIABILITY / RECONSTRUCTION(O)		Tota	d	\$1,376,000
CAMPBELL	2006	06 _ 224.00	KY-8	.100	PROVIDE TURN LANE ON KY-8 AT KY-1998 EAST OF FT. THOMAS. (06CCR)(08CCR)	FUNDING	PHASE	YEAR	AMOUNT
CAMI BELL	2000	06 _ 224.00 Parent No.:			Milepoints: From:8.978 To: 9.215	SPB	R	2009	\$208,000
	2006	06 _ 224.00			Purpose and Need: SAFETY / SAFETY(P)	SPB	K U	2009	\$208,000
						SPB	c c	2009	
						51.0	C	2009	\$2,170,000

FY - 2008

COUNTY	ITEM	NO. & PARENT NO.	ROUTE	LENGTH	DESCRIPTION	FU	IND-SCHEDU	ULING INFORM	ATION
CAMPBELL	1996	06 _ 352.00	KY-536	3.500	EXTEND PROPOSED POND CREEK ROAD FROM US-27 TO AA HIGHWAY VIA PORTION OF KY10/KY1997 CORRIDOR (NEW KY-536)(04CCN)	FUNDING	PHASE	YEAR	AMOUNT
	1996	Parent No.: 06 _ 352.00			Milepoints: From: To:	SP	R	2010	\$4,970,000
	1990	00 _ 332.00			Purpose and Need: RELIABILITY / NEW ROUTE(O)	SP	U	2010	\$5,430,000
							Tota	ıl	\$10,400,000
CAMPBELL	2002	06 _ 1054.00	KY-2238	.100	REPLACE BRIDGE OVER THREEMILE CREEK (B59) 0.1MI SE OF KY-9 AT WILDER.	FUNDING	PHASE	YEAR	AMOUNT
		Parent No.:			(SR=22.2) Milepoints: From:2.282 To: 2.29	BRO	С	2008	\$850,000
	2002	06 _ 1054.00			Purpose and Need: RELIABILITY / BRIDGE REPLACEMENT(P)		Tota	d	\$850,000
CAMPBELL	2004	06 _ 1062.00	CR-1316	.100	REPLACE BRIDGE AND APPROACHES ON DODSWORTH LANE OVER DUCK CREEK	FUNDING	PHASE	YEAR	AMOUNT
		Parent No.:			(C29) 0.1 MILE SOUTHEAST JCT. KY-8. (SR=13.6)	BRZ	R	2008	\$210,000
	2004	06 _ 1062.00			Milepoints: From:1.186 To: 1.192 Purpose and Need: RELIABILITY / BRIDGE REPLACEMENT(P)	BRZ	U	2008	\$230,000
					· · · · · · · · · · · · · · · · · · ·	BRZ	c	2010	\$2,250,000
							Tota	d	\$2,690,000
CAMPBELL	2004	06 _ 8101.01	KY-9		KY-9 RECONSTRUCTION ALONG A NEW ROUTE FROM MP 21.643 TO KY-8 NEAR	FUNDING	PHASE	YEAR	AMOUNT
	-001	Parent No.:			THE 4TH STREET BRIDGE. (02CCN)(2004BOPC)(08CCR)	SP	R	2010	\$10,500,000
	2002	06 _ 8101.00			Milepoints: From: To: Purpose and Need: RELIABILITY / NEW ROUTE(O)	SPB	U	2010	\$5,200,000
							Tota	d	\$15,700,000
CAMPBELL	2004	2004 06 . 8101.02 KY-9		FUNDING	PHASE	YEAR	AMOUNT		
	2004	Parent No.:			COMPONENT)	KYD	C	2012	\$400,000
	2004	06 . 8101.02			Milepoints: From: To: Purpose and Need: RELIABILITY / NEW ROUTE(O)	RID	Tota		\$400,000
					•		104	•	\$ 1 00,000
CAMPBELL	2002	06 _ 8103.00	KY-2345	.650	RECONSTRUCT KY-2345 (JOHN'S HILL ROAD) FROM MP 0.615 TO MP 1.263	FUNDING	PHASE	YEAR	AMOUNT
		Parent No.:			INCLUDING REROUTING UNIVERSITY DRIVE FROM NUNN DRIVE TO KY-2345. (02CCN)(2006BOPP)(08CCR)	SPB	R	2009	\$2,260,000
	2002	06 . 8103.00			Milepoints: From:.615 To: 1.263	SPB	U	2009	\$680,000
					Purpose and Need: RELIABILITY / RECONSTRUCTION(O)	SPB	С	2009	\$5,000,000
							Tota	d	\$7,940,000
CAMPBELL	2002	06 _ 8104.00	I-471	.100	CONSTRUCT NEW I-471 SOUTHBOUND OFF-RAMP AT KY-8 (SEE ALSO 6-183.00).	FUNDING	PHASE	YEAR	AMOUNT
		Parent No.:			(02CCN)(06CCN) Milepoints: From:4.722 To: 4.822	SP	R	2010	\$2,440,000
	2002	06 _ 8104.00			Purpose and Need: RELIABILITY / NEW ROUTE(O)		Tota	d	\$2,440,000
			1.275		TRANSPORTATION DEBOURNENTS TO A A 1 277 CONSECTOR ON SPRAY	·····			
CAMPBELL	2004	06 _ 8105.01	I-275		TRANSPORTATION IMPROVEMENTS TO AAI-275 CONNECTOR, CAMPBELL COUNTY. (2005HPP-KY155)(SEE 6-8105.00 FOR "KYD" COMPONENT)(06CCR)	FUNDING	PHASE	YEAR	AMOUNT
	2004	Parent No.: 06 _ 8105.01			Milepoints: From: To:	HPP	D	2008	\$420,000
					Purpose and Need: RELIABILITY / NEW ROUTE(O)	НРР	R U	2009 2009	\$2,210,000 \$1,090,000
					•	HPP HPP	U C	2009	\$1,090,000
						111 1	C Tota		
							1012	u	\$5,160,000

COUNTY	ITEM	NO. & PARENT NO.	ROUTE	LENGTI	H DESCRIPTION	FU	ND-SCHEDU	LING INFOR	MATION
CAMPBELL	2004	06 _ 8105.02	I-275		TRANSPORTATION IMPROVEMENTS TO AA-I-275 CONNECTOR, CAMPBELL COUNTY. (2005HPP-KY166)(SEE 6-8105.00 FOR "KYD" COMPONENT)	FUNDING	PHASE	YEAR	AMOUNT
	2004	Parent No.: 06 _ 8105.02			Milepoints: From: To:	HPP	С	2010	\$6,880,000
					Purpose and Need: RELIABILITY / NEW ROUTE(O)		Total		\$6,880,000
CAMPBELL	2004	06 _ 8105.03	-		CONSTRUCT NEW TECHNOLOGY TRIANGLE ACCESS ROAD, CAMPBELL COUNTY, KENTUCKY. (2005HPP-KY126)(2006BOPC).	FUNDING	PHASE	YEAR	AMOUNT
	2004	Parent No.: 06 _ 191.00				HPP	С	2009	\$1,376,000
	2004	06 _ 191.00			Milepoints: From: To: Purpose and Need: RELIABILITY / NEW ROUTE(O)		Total		\$1,376,000
CAMPBELL	2002	06 _ 8106.00	KY-2345	1.000	CURVE AND DRAINAGE IMPROVEMENTS ON KY-2345 (JOHN'S HILL ROAD) FROM	FUNDING	PHASE	YEAR	AMOUNT
		Parent No.:			MP 2 TO MP 3. (02CCN) Milepoints: From:2 To: 3	SP	С	2010	\$210,000
	2002	06 _ 8106.00			Purpose and Need: RELIABILITY / DRAINAGE IMPROVE(P)		Total		\$210,000
CAMPBELL	2008	06 _ 8501.00	CS-2046		PAVEMENT REHAB ON COVERT RUN STREET IN BELLEVUE. (08CCN)	FUNDING	PHASE	YEAR	AMOUNT
		Parent No.:			Milepoints: From:0 To: .529	SPB	С	2009	\$350,000
	2008	06 _ 8501.00			Purpose and Need: RELIABILITY / PAVEMENT REHAB-PRI(P)		Total		\$350,000
CAMPBELL	2008	06 _ 8502.00	-		RESURFACE THIRD AVENUE, DAYTON PIKE (TO FORT THOMAS CITY LIMITS),	FUNDING	PHASE	YEAR	AMOUNT
		Parent No.:			BELMONT STREET AND VINE STREET. (08CCN) Milepoints: From: To:	SPB	С	2009	\$150,000
	2008	06 _ 8502.00			Purpose and Need: / RESURFACING(P)		Total		\$150,000
CAMPBELL	2008	06 . 8503.00	-		REPAVE AND IMPROVE CURBING ON LINDEN AVENUE IN SOUTHGATE. (08CCN)	FUNDING	PHASE	YEAR	AMOUNT
		Parent No.:			Milepoints: From: To:	SPB	С	2009	\$400,000
	2008	06 _ 8503.00			Purpose and Need: SAFETY / SAFETY(P)		Total		\$400,000
CARLISLE	2000	01 _ 1002.00	CR-1228	.100	REPLACE BRIDGE & APPROACHES AT IC (SOU) RAILROAD 0.4MI W KY-51 (C26).	FUNDING	PHASE	YEAR	AMOUNT
		Parent No.:			(SR=24.4) Milepoints: From:.595 To:.631	BRZ	С	2009	\$1,560,000
	2000	01 . 1002.00			Purpose and Need: RELIABILITY / BRIDGE REPLACEMENT(P)		Total		\$1,560,000
CARLISLE	2002	01 _ 1017.00	KY-123	.100	REPLACE BRIDGE OVER TRUMAN CREEK (B29) 1.0MI W OF JCT. US-51. (SR=18.3)	FUNDING	PHASE	YEAR	AMOUNT
		Parent No.:			Milepoints: From:6.464 To: 6.49	BRO	С	2008	\$840,000
	2002	01 _ 1017.00			Purpose and Need: RELIABILITY / BRIDGE REPLACEMENT(P)		Total		\$840,000
CARROLL	2002	06 _ 990.00	KY-47	.200	KY47 FROM MP 0.0 TO MP 0.1 @ KY36 & KY467, RECONSTRUCT RR CROSSING &	FUNDING	PHASE	YEAR	AMOUNT
	2002	Parent No.:			IMPROVE SIGHT DISTANCE (B/C=2.5) (D-DISTRICT,C-CONTRACTOR) (2002BOP)	HES	R	2008	\$160,000
	2004	99 . 354.07			Milepoints: From:0 To:.1 Purpose and Need: SAFETY / SAFETY-HAZARD ELIM(P)	HES	U	2008	\$110,000
						HES	С	2010	\$630,000
							Total		\$900,000

COUNTY	ITEM	NO. & PARENT NO.	ROUTE	LENGTH	DESCRIPTION	FUND-S	SCHEDU	LING INFOR	MATION		
CARROLL	2000	06 _ 8002.00	US-42	12.600	WIDEN 12.6 MILES OF US-42 TO 3 LANES, BETWEEN CARROLLTON AND THE NEW I-71 CONNECTOR, FROM THE MARKLAND DAM TO THE KENTUCKY SPEEDWAY	FUNDING PH	IASE	YEAR	AMOUNT		
GALLATIN	2000	Parent No.:			AT SPARTA EXIT ON I-71 (00CCN)(BOPP2006)(SEE 6-8002.10,.20,.30 FOR D,R,U AND C		R	2009	\$3,480,000		
	2000	06 _ 8002.00			PHASES)(08CCR) Milepoints: From:7.218 To: 16.5		U	2009	\$6,070,000		
					Milepoints: From: 0 To: 3.156	SP	С	2012	\$26,910,000		
					Purpose and Need: RELIABILITY / MINOR WIDENING(O)		Total		\$36,460,000		
CARROLL	2008	06 _ 8408.00	KY-36	.040	REPLACE THE BRIDGE AND APPROACH ON KY-36 OVER LOCUST CREEK. (08HCN)	FUNDING PH	IASE	YEAR	AMOUNT		
	2000	Parent No.:					D	2009	\$650,000		
	2008	06 _ 8408.00			Milepoints: From:4.952 To: 4.992 Purpose and Need: SAFETY / SAFETY(P)		R	2009	\$200,000		
					rurpose and Need: SAFETT / SAFETT(r)		r U	2009	\$350,000		
							c	2009	\$3,500,000		
						SFB	C Total		\$3,500,000		
									+ -,,		
CARTER	1998	09 _ 144.00	KY-7	.980	KY1/7 (CAROL MALONE BLVD.) WIDENING FROM LITTLE SANDY RIVER BRIDGE	FUNDING PH	IASE	YEAR	AMOUNT		
		Parent No.:			TO ACADEMIC PARKWAY. (08CCR) Milepoints: From:10.318 To: 10.865	SPB	С	2009	\$2,600,000		
	1998	09 _ 144.00			Purpose and Need: RELIABILITY / MAJOR WIDENING(O)		Total		\$2,600,000		
CARTER		2004			KY-1959	.100	REPLACE BRIDGE AND APPROACHES ON KY-1959 OVER EVERMAN CREEK (B03)	FUNDING PH	IASE	YEAR	AMOUNT
		Parent No.:			0.1 MILE SOUTH JCT. KY-7. (SR=48.4) Milepoints: From:1.158 To: 1.181	BRX	С	2009	\$420,000		
	2004	09 . 1065.00			Purpose and Need: RELIABILITY / BRIDGE REPLACEMENT(P)		Total		\$420,000		
				4 000							
CARTER	2002	09 _ 5010.00	KY-2	1.000	LANDSLIDE REPAIR ON KY-2 FROM 2.0 MILES NORTHWEST JCT. US-60 AT OLIVE HILL TO JCT. KY-59. (2002BOPC)	FUNDING PH	IASE	YEAR	AMOUNT		
	1000	Parent No.:			Milepoints: From:2 To: 3.093		R	2010	\$210,000		
	1998	99 . 5006.00			Purpose and Need: RELIABILITY / LANDSLIDE REPAIR(P)	SP	С	2011	\$220,000		
							Total		\$430,000		
CARTER	2006	09 _ 8311.00	KY-1		SAFETY IMPROVEMENTS AT THE EAST CARTER HIGH SCHOOL. (06CCN)(08CCR)	FUNDING PH	IASE	YEAR	AMOUNT		
		Parent No.:			Milepoints: From:10.08 To: 10.18	SPB	R	2009	\$110,000		
	2006	09 . 8311.00			Purpose and Need: SAFETY / SAFETY(P)		U	2009	\$110,000		
							c	2009	\$820,000		
						515	Total		\$1,040,000		
									\$1,040,000		
CARTER	2006	09 _ 8312.00	KY-773	3.400	SAFETY IMPROVEMENTS TO KY-773 FROM KY-7 TO KY-1. (06CCN)(08CCR)	FUNDING PH	IASE	YEAR	AMOUNT		
		Parent No.:			Milepoints: From:.1 To: 3.505	SPB	D	2009	\$1,040,000		
	2006	09 . 8312.00			Purpose and Need: SAFETY / SAFETY(P)		R	2011	\$1,600,000		
							U	2011	\$500,000		
							Total		\$3,140,000		
1									φ		

FY - 2008 THRU FY - 2014

COUNTY	ITEM NO. a	& PARENT NO.	ROUTE	LENGTH	I DESCRIPTION	FU	ND-SCHEDU	LING INFORMA	TION						
CARTER	2006 09	. 8312.10	KY-773	.100	SAFETY IMPROVEMENTS TO KY-773 AT KY-7: ADD LEFT-TURN LANE AND IMPROVE SIGHT DISTANCE ON KY-7. (06CCN)(2006BOPC)(08CCR)	FUNDING	PHASE	YEAR	AMOUN						
		ent No.:			Milepoints: From:0 To: 1	SPB	D	2009	\$150,0						
	2006 09	. 8312.00			Purpose and Need: SAFETY / SAFETY(P)	SPB	R	2009	\$50,0						
						SPB	U	2009	\$50,0						
						SPB	С	2009	\$500,0						
							Total	1	\$750,0						
CARTER	2008 09	8506.00	KY-773		DESIGN BRIDGES IN CONJUNCTION WITH PROJECT 8-8312. (08CCN)	FUNDING	PHASE	YEAR	AMOUN						
		ent No.:			Milepoints: From:1 To: 1.3	SPB	D	2009	\$600,0						
	2008 09				Purpose and Need: RELIABILITY / DESIGN ENGINEERING(O)	51 b	Total		\$600,0						
									. ,						
CASEY	1998 08		US-127	.600	REALIGNMENT OF US127 AT DUNNVILLE. (02CCR)(04CCR)	FUNDING	PHASE	YEAR	AMOUN						
		ent No.:			Milepoints: From:2.7 To: 3.3 Purpose and Need: RELIABILITY / RECONSTRUCTION(O)	SP	R	2010	\$1,330,0						
	1998 08	- 164.00			r ur pose and recur RELIGBILITT / RECONSTRUCTION(O)	SP	U	2010	\$750,0						
						SP	С	2012	\$6,280,0						
							Tota	1	\$8,360,0						
CASEY	2004 08	004 08 <u>273.00</u> KY-1649	1.000	CORRECT HORIZONTAL CURVATURE AND IMPROVE VERTICAL GRADE ON KY-	FUNDING	PHASE	YEAR	AMOU							
		ent No.:			1649 FROM KY-70, SOUTHEAST 1.0 MILE. (04CCR)(06CCR)(08CCR)	SPB	R	2009	\$580,						
	2004 08				Milepoints: From:0 To: 1 Purpose and Need: SAFETY / SAFETY(P)	SPB	U	2009	\$370,						
					r in pose and Need. SAFETT (SAFETT(1)	SPB	c	2009	\$5,980,						
						51 0	Total		\$6,930,0						
CASEY	2002 08	02 08 _ 1026.00 KY-501	5 _ 1026.00 KY-501	08 _ 1026.00 KY-501	08 _ 1026.00 KY-501	08 <u>1026.00</u> KY-5	8 _ 1026.00	026.00 KY-501	026.00 KY-501	.100	REPLACE BRIDGE OVER STRONG BRANCH (B54) 3.7MI SW OF JCT. KY-1649.	FUNDING	PHASE	YEAR	AMOUN
	Par	ent No.:			(SR=47.8) Milepoints: From:5.212 To: 5.218	BRX	R	2008	\$110,						
	2002 08	. 1026.00			Purpose and Need: RELIABILITY / BRIDGE REPLACEMENT(P)	BRX	U	2008	\$110,						
						BRX	С	2009	\$780,0						
							Total	I	\$1,000,0						
CLERY			US-127	.100	CONSTRUCT TURNING LANE IN FRONT OF THE NEW AG EXPO CENTER.	FUNDING	PHASE	YEAR	AMOU						
CASEY	2006 08 Bor	_ 8300.00 rent No.:	05-127	.100	(06CCN)(08CCR)										
	2006 08				Milepoints: From:13.1 To: 13.2	SPB	R	2009	\$160,0						
	2000 00	- 0000.00			Purpose and Need: RELIABILITY / MINOR WIDENING(O)	SPB	U	2009	\$320,						
						SPB	С	2009	\$260,						
							Tota	1	\$740,0						
CASEY	2008 08	_ 8502.00	LN-9008		CONSTRUCT A NEW INTERCHANGE AT THE CUMBERLAND PARKWAY	FUNDING	PHASE	YEAR	AMOU						
	Par	ent No.:			INTERSECTION WITH KY-910 AT WINDSOR. (08CCN) Milepoints: From: To:	STP	С	2010	\$500,						
	2008 08	- 8502.00			Purpose and Need: ECONOMIC DEVELOPMENT / I-CHANGE RECONST(O)		Tota	I	\$500,0						
			EB 0004	T (00		[<u></u>									
CHRISTIAN	2004 02		EB-9004	7.600	BREATHITT-PENNYRILE EXTENSION, CHRISTIAN COUNTY. (2005HPP-KY157)(SEE 2-100.50 FOR "NH" COMPONENT)	FUNDING	PHASE	YEAR	AMOU						
		rent No.:				HPP	С	2010	\$2,150,0						
	2004 02	- 100.04			Milepoints: From: To: Purpose and Need: RELIABILITY / NEW ROUTE(O)		Tota	I	\$2,150,0						

COUNTY	ITEM NO. & PARENT NO.	ROUTE	LENGTH	DESCRIPTION	FUND-SCHEDULING INFORMATION	
CHRISTIAN	2004 02 - 100.20 Parent No.: 2000 02 - 100.10	US-41A		E.T. BREATHITT (PENNYRILE) PARKWAY EXTENSION SECTION 1A; RECONSTRUCT US-41A FROM CLINIC DRIVE (INCLUDING CLINIC DR RECONSTRUCTION) TO NORTH ENTRANCE OF THE MALL. (2004BOPC)(CONSTRUCT SEQUENCE 3) Milepoints: From:13.19 To: 13.668	NH C 2012 \$1	AMOUNT 612,000,000 612,000,000
CHRISTIAN	2000 02 . 100.50 Parent No.: 1998 02 . 100.00	EB-9004	4.900	Purpose and Need: RELIABILITY / NEW ROUTE(O) E.T. BREATHITT (PENNYRILE) PARKWAY EXTENSION SECTION 2; FROM I-24, N TO LOVERS LANE INCLUDING I-24 I-CHNG AND COMPLETION OF LOVERS LANE I- CHNG. (SEE 2-100.04 FOR "HPP" COMPONENT). Milepoints: From: To: Purpose and Need: RELIABILITY / NEW ROUTE(O)	NH C 2009 \$1	AMOUNT 510,000,000 510,000,000
CHRISTIAN	2002 02 . 100.51 Parent No.: 2000 02 . 100.50	EB-9004	4.900	E.T. BREATHITT PARKWAY (PENNYRILE PARKWAY) EXTENSION SECTION 2; FROM I-24, N TO LOVERS LANE. (ADDITIONAL FUNDING FOR C PHASE) Milepoints: From: To: Purpose and Need: RELIABILITY / PREFINANCD CONVRSN(O)	NH C 2010 \$1	AMOUNT 513,000,000 513,000,000
CHRISTIAN	2006 02 . 100.52 Parent No.: 2000 02 . 100.50	EB-9004	4.900	E.T. BREATHITT PARKWAY (PENNYRILE PARKWAY) EXTENSION SECTION 2; FROM I-24, N TO LOVERS LANE. (ADDITIONAL FUNDING FOR C PHASE) Milepoints: From: To: Purpose and Need: RELIABILITY / PREFINANCD CONVRSN(O)	NH C 2011 \$1	AMOUNT 610,000,000 610,000,000
CHRISTIAN	2008 02 . 100.53 Parent No.: 2000 02 . 100.50	EB-9004	4.900	E.T. BREATHITT PARKWAY (PENNYRILE PARKWAY) EXTENSION SECTION 2; FROM I-24, N TO LOVERS LANE. (ADDITIONAL FUNDING FOR C PHASE) Milepoints: From: To: Purpose and Need: RELIABILITY / PREFINANCD CONVRSN(O)	NH C 2012 \$1	AMOUNT 611,000,000 611,000,000
CHRISTIAN	2000 02 . 136.00 Parent No.: 2000 02 . 136.00	KY-1682	4.000	EXTEND KY-1682 FROM THE E.T. BREATHITT PARKWAY TO US68/KY80 EAST OF HOPKINSVILLE (HOPKINSVILLE NORTHEAST BYPASS). Milepoints: From: To: Purpose and Need: RELIABILITY / NEW ROUTE(O)	SP D 2010 \$	AMOUNT \$1,820,000 \$1,820,000
CHRISTIAN	2002 02 - 156.00 Parent No.: 2002 02 - 156.00	KY-115	.100	RECONSTRUCT THE KY 115/KY 911 INTERSECTION IN OAKGROVE.(03KYDN)(04KYD-KY074)(05KYD) ("KYD" FUNDS NOT AVAILABLE FOR TOTAL CONSTRUCTION COST OF 2.7 MILLION) Milepoints: From:1.2 To: 1.3 Purpose and Need: SAFETY / SAFETY(P)	KYD C 2009 \$	AMOUNT \$1,500,000 \$1,500,000
CHRISTIAN	2004 02 . 174.00 Parent No.: 2004 02 . 174.00	CR-1150	1.100	FORT CAMPBELL COLE ROAD WIDENING, KENTUCKY. (05KYD) Milepoints: From:0 To: .884 Purpose and Need: RELIABILITY / RECONSTRUCTION(O)	KYD R 2008 KYD U 2008 KYD C 2010	AMOUNT \$710,000 \$210,000 \$500,000 \$1,420,000
CHRISTIAN	2008 02 . 174.01 Parent No.: 2004 02 . 174.00	CR-1150	1.100	FORT CAMPBELL COLE ROAD WIDENING, KENTUCKY. (ADDITIONAL AMOUNT NEEDED TO SUPPLEMENT "KYD" FUNDS TO COVER COST) Milepoints: From:0 To: .884 Purpose and Need: RELIABILITY / RECONSTRUCTION(O)	SP C 2010 \$	AMOUNT \$5,550,000 \$5,550,000

COUNTY	ITEM	NO. & PARENT NO.	ROUTE	LENGTI	H DESCRIPTION	F	UND-SCHED	ULING INFOR	MATION
CHRISTIAN	2004	02 _ 192.00			FORT CAMPBELL VARIABLE MESSAGE BOARD. (2006KYD)	FUNDING		YEAR	AMOUNT
	2004	Parent No.: 02 . 192.00			Milepoints: From: To: Purpose and Need: RELIABILITY / ITS(P)	KYD	С	2008	\$1,089,000
	2004	02 . 192.00					Tota	ıl	\$1,089,000
CHRISTIAN	2006	02 _ 203.00	KY-107		INTERSECTION IMPROVEMENT AT KY-107 AND KOFFMAN DRIVE JUST SOUTH OF	FUNDING	PHASE	YEAR	AMOUNT
		Parent No.:			COUNTRY CLUB LANE IN HOPKINSVILLE. (2006BOPC) Milepoints: From:16.9 To: 17	СМ	R	2008	\$240,000
	2000	99 . 219.05			Purpose and Need: RELIABILITY / CONGESTION MITIGTN(O)	СМ	U	2008	\$550,000
						СМ	С	2009	\$650,000
							Tota	ıl	\$1,440,000
CHRISTIAN	1996	02 _ 213.00	I-24	.100	MODIFY I-24/US-41A INTERCHANGE @ FORT CAMPBELL (PE & ENV SHOWN	FUNDING	PHASE	YEAR	AMOUNT
		Parent No.:			UNDER 2-311.00) Milepoints: From:85.183 To: 85.902	IM	D	2008	\$210,000
	1996	02 . 213.00			Purpose and Need: ECONOMIC DEVELOPMENT / I-CHANGE RECONST(O)	IM	R	2009	\$450,000
					•	IM	U	2009	\$170,000
						IM	С	2010	\$1,630,000
							Tota	ıl	\$2,460,000
CHRISTIAN	2004	2004 02 _ 311.10	US-41A	7.800	MODERNIZE US-41A FROM I-24 TO LOVERS LANE BY ADDING SHOULDERS AND	FUNDING	PHASE	YEAR	AMOUNT
	_000	Parent No.:			TURN LANES. (PRIORITY SECTION)(08CCR)	SPB	R	2009	\$2,210,000
	1996	02 . 311.01			Milepoints: From:4.427 To: 12.157 Purpose and Need: SAFETY / SAFETY(P)	SPB	U	2009	\$7,670,000
						SP	c	2012	\$15,750,000
							Tota		\$25,630,000
CHRISTIAN	2004	02 _ 311.20	US-41A		CORRIDOR MOBILITY IMPROVEMENTS TO US-41A BETWEEN LOVERS LANE AND SIVLEY ROAD.	FUNDING	PHASE	YEAR	AMOUNT
		Parent No.:			Milepoints: From:12.157 To: 13.19	SP	R	2010	\$790,000
	1996	02 . 311.01			Purpose and Need: SAFETY / SAFETY(P)	SP	U	2010	\$840,000
						SP	С	2012	\$5,850,000
							Tota	ıl	\$7,480,000
CHRISTIAN	2004	02 _ 1068.00	CS-1007	.100	REPLACE BRIDGE AND APPROACHES ON CR-1007 OVER SOUTH FORK OF LITTLE	FUNDING	PHASE	YEAR	AMOUNT
		Parent No.:			RIVER (C80). (SR=23.5)(08CCR) Milepoints: From:.25 To:.35	BRZ	R	2008	\$130,000
	2004	02 . 1068.00			Purpose and Need: RELIABILITY / BRIDGE REPLACEMENT(P)	BRZ	U	2008	\$110,000
						BRZ	С	2008	\$920,000
							Tota	ıl	\$1,160,000
CHRISTIAN	1998	02 _ 7010.00	KY-380		EXTEND COUNTRY CLUB LANE TO INDUSTRIAL PARK DRIVE. (98CCN)(U-04DEOB)	FUNDING	PHASE	YEAR	AMOUNT
		Parent No.:			Milepoints: From: To:	SP	R	2010	\$830,000
	1998	02 . 7010.00			Purpose and Need: RELIABILITY / NEW ROUTE(O)	SP	U	2010	\$440,000
						SP	c	2012	\$4,500,000
							Tota	તો	\$5,770,000
							100		φ3,770,000

COUNTY	ITEM	NO. & PARENT NO.	ROUTE	LENGT	H DESCRIPTION	FU	ND-SCHEDU	LING INFORMA	TION	
CHRISTIAN	2008	02 _ 8503.00	KY-189		STABILIZE KY-189 FOR 3 MILES NEAR MORMON CHURCH. (08CCN)	FUNDING	PHASE	YEAR	AMOUN	
	2000	Parent No.:			Milepoints: From: To: Purpose and Need: SAFETY / SAFETY-HAZARD ELIM(P)	SPB	D	2009	\$150,0	
	2008	02 _ 8503.00			Turpose and freed, SAFETT / SAFETT-HALARD ELEMIT)	SP	R	2010	\$100,	
						SP	U	2010	\$600,	
						SP	С	2011	\$950,0	
							Tota	1	\$1,800,0	
CHRISTIAN	2008	02 _ 8505.00	-		EXTEND LOVERS LANE AND MAKE SAFETY IMPROVEMENTS. (08CCN)	FUNDING	PHASE	YEAR	AMOUN	
		Parent No.:			Milepoints: From: To:	STP	С	2010	\$3,300,0	
	2008	02 _ 8505.00			Purpose and Need: RELIABILITY / NEW ROUTE(O)		Tota	l	\$3,300,0	
	2000	02 0500.00	_		EXTEND MURRAY STATE UNIVERSITY'S JAMES E. BRUCE CONVENTION CENTER	FUNDING	PHASE	YEAR	AMOU	
CHRISTIAN	2008	02 _ 8509.00	-		DRIVE. (08CCN)				AMOUN	
	2008	Parent No.: 02 _ 8509.00			Milepoints: From: To:	SPB	С	2009	\$373,	
	2000	02 . 0009.00			Purpose and Need: RELIABILITY / NEW ROUTE(O)		Tota	l	\$373,0	
CLARK	2000	07 _ 33.00	I-64	2.600	LEXINGTON-CATLETTSBURG; WIDEN 1-64 TO 6-LANES FROM KY-1958 (VAN	FUNDING	PHASE	YEAR	AMOU	
		Parent No.:			METER ROAD) TO THE MOUNTAIN PARKWAY. (SEE 7-33.01 & 7-33.02 FOR SUPPLEMENTAL IM & NH FUNDING FOR C PHASE)(08CCR)	IM	С	2010	\$11,500.	
	2000	07 . 33.00			Milepoints: From:95.1 To: 97.675		Total	I	\$11,500,	
					Purpose and Need: RELIABILITY / MAJOR WIDENING(O)		1000	•	\$11,500,	
CLARK			07 _ 33.01 Parent No.:	I-64	2.600	LEXINGTON-CATLETTSBURG; WIDEN 1-64 TO 6-LANES FROM KY-1958 (VAN	FUNDING	PHASE	YEAR	AMOU
					METER ROAD) TO THE MOUNTAIN PARKWAY. (IM SHARE)(08CCR) Milepoints: From:95.1 To: 97.675	IM	С	2010	\$6,850	
	2000	07 _ 33.01			Purpose and Need: RELIABILITY / MAJOR WIDENING(O)		Tota	l	\$6,850,	
CLARK	2002	07 22.02	I-64	2.600	LEXINGTON-CATLETTSBURG; WIDEN 1-64 TO 6-LANES FROM KY-1958 (VAN	FUNDING	PHASE	YEAR	AMOU	
LARK	2002	07 _ 33.02 Parent No.:	101	2.000	METER ROAD) TO THE MOUNTAIN PARKWAY. (NH SHARE)(08CCR)	NH	C	2010	\$10,000,	
	2002	07 _ 33.02			Milepoints: From:95.1 To: 97.675	INII				
					Purpose and Need: RELIABILITY / MAJOR WIDENING(O)		Tota		\$10,000,0	
CLARK	2004	07 _ 8101.01	KY-9000	.100	CONSTRUCT KIDVILLE ROAD (KY 974) INTERCHANGE AT THE MOUNTAIN	FUNDING	PHASE	YEAR	AMOU	
		Parent No.:			PARKWAY, CLARK COUNTY. (2005HPP-KY145)(SEE 7-8101.02 FOR SUPPLEMENTAL FUNDING COMPONENTS)	HPP	R	2008	\$530,	
	2004	07 _ 8101.01			Milepoints: From:10.531 To: 10.631	HPP	U	2008	\$220,	
					Purpose and Need: RELIABILITY / NEW INTERCHANGE(O)		Tota	l	\$750,	
LARK	2004	07 _ 8101.02	KY-9000	.100	INTERCHANGE AT MOUNTAIN PARKWAY AND KY-974 (KIDDVILLE RD).	FUNDING	PHASE	YEAR	AMOU	
	2004	Parent No.:			(04CCN)(SEE 7-8101.01 FOR 2005HPP COMPONENT)(08CCR)	NHG	R	2010	\$530	
	2004	07 _ 8101.02			Milepoints: From:10.531 To: 10.631	NHG	к С	2010	\$530, \$5,630,	
					Purpose and Need: RELIABILITY / NEW INTERCHANGE(O)	MIG	Total			
							1018		\$6,160,	
LARK	2006	07 _ 8301.00	KY-89		WIDEN KY-89 WINCHESTER-IRVINE ROAD: SECTION FOUR FROM MILEPOST 5.02	FUNDING	PHASE	YEAR	AMOU	
		Parent No.:			TO MILEPOST 6.53. (06CCN)(08CCR) Milepoints: From: 5 02 To: 6.53	SPB	R	2009	\$720	
	2006	07 . 8301.00		Milepoints: From:5.02 To: 6.53 Purpose and Need: RELIABILITY / MAJOR WIDENING(O)			U	2009	\$870	
					•	SP	С	2012	\$5,330	
							Tota			

COUNTY	ITEM	NO. & PARENT NO.	ROUTE	LENGT	I DESCRIPTION	FUND-SCHEDULING INFORMATION	
CLARK	2006	07 _ 8302.00	KY-89		WIDEN KY-89 WINCHESTER-IRVINE ROAD: SECTION EIGHT FROM MILEPOST 12.45 TO MILEPOST 14.32. (06CCN)		MOUNT
	2006	Parent No.: 07 _ 8302.00			Milepoints: From:12.45 To: 14.32		1,260,000
	2000	07 _ 8302.00			Purpose and Need: RELIABILITY / MAJOR WIDENING(O)		1,560,000
							3,600,000
						Total \$6	5,420,000
CLARK	2006	07 _ 8307.00	KY-89		WIDEN KY-89 WINCHESTER-IRVINE ROAD: SECTION SEVEN FROM MILEPOST	FUNDING PHASE YEAR AN	MOUNT
		Parent No.:			10.09 TO MILEPOST 10.88. (06CCN) Milepoints: From:10.09 To: 10.88	SP D 2010	\$440,000
	2006	07 _ 8307.00			Purpose and Need: RELIABILITY / MAJOR WIDENING(O)	Total	\$440,000
			KY-89	.400	WIDEN KY-89 WINCHESTER-IRVINE ROAD: SECTION SIX FROM MILEPOST 9.30 TO		(OLD)T
CLARK	2006	07 <u>8308.00</u>	K1-09	.400	MILEPOST 9.69. (06CCN)		MOUNT
	2006	Parent No.: 07 _ 8308.00			Milepoints: From:9.3 To: 9.69	SP D 2010	\$220,000
	2000	07 _ 0508.00			Purpose and Need: RELIABILITY / MAJOR WIDENING(O)	Total	\$220,000
CLARK	2006	07 _ 8309.00	KY-89	.500	WIDEN KY-89 WINCHESTER-IRVINE ROAD: SECTION FIVE FROM MILEPOST 7.02	FUNDING PHASE YEAR A	MOUNT
		Parent No.:			TO MILEPOST 7.51. (06CCN) Milepoints: From:7.02 To: 7.51	SP P 2010	\$220,000
	2006	07 . 8309.00			Purpose and Need: RELIABILITY / MAJOR WIDENING(O)		\$220,000
					•		\$220,000
CLARK	2006		KY-89	1.200	WIDEN KY-89 WINCHESTER-IRVINE ROAD: SECTION THREE FROM MILEPOST 3.06	FUNDING PHASE YEAR AN	MOUNT
		Parent No.:			TO MILEPOST 4.28. (06CCN) Milepoints: From: 3.06 To: 4.28	SP D 2010	\$550,000
	2006	07 _ 8310.00			Purpose and Need: RELIABILITY / MAJOR WIDENING(O)	Total	\$550,000
CLARK	2006	07 0211 00	KY-89	1.000	WIDEN KY-89 WINCHESTER-IRVINE ROAD: SECTION TWO FROM MILEPOST 1.96	FUNDING PHASE YEAR AI	MOUNT
CLARK	2006	07 _ 8311.00 Parent No.:	K1-07	1.000	TO MILEPOST 2.93. (06CCN)		
	2006	07 _ 8311.00			Milepoints: From:1.96 To: 2.93		\$400,000
		-			Purpose and Need: RELIABILITY / MAJOR WIDENING(O)	Total	\$400,000
CLARK	2006	07 _ 8312.00	KY-89	1.000	WIDEN KY-89 WINCHESTER-IRVINE ROAD: SECTION ONE FROM MILEPOST 0.96	FUNDING PHASE YEAR A	MOUNT
		Parent No.:			TO MILEPOST 1.96. (06CCN) Milepoints: From:.96 To: 1.96	SP D 2010	\$570,000
	2006	07 _ 8312.00			Purpose and Need: RELIABILITY / MAJOR WIDENING(O)	Total	\$570,000
CL A DV			KY-1958		CONSTRUCT NEW ROUTE TO IMPROVE SAFETY AND REDUCE CONGESTION IN		IOID IT
CLARK	2008	07 _ 8401.00	K1-1930		DOWNTOWN WINCHESTER AND PROVIDE ACCESS FROM RURAL HIGHWAYS		MOUNT
	2008	Parent No.: 07 _ 8401.00			SOUTH AND EAST OF DOWNTOWN WINCHESTER TO I-64 AND TO THE EXISTING WESTERN KY-1958 BYPASS. (08CCN)		3,041,600
	_000				WEGTERN KI*1730 D11 A55. (00001)		2,020,530
					Milepoints: From: To:),198,400 9,561,900
					Purpose and Need: RELIABILITY / NEW ROUTE(O)		,822,430
CLARK	2008	07 _ 8406.00	KY-9000		CONDUCT AN AREA SURVEY ON KY-9000 AND DIRECT FUND TO THE CLARK COUNTY FISCAL COURT TO OVERSEE PROJECT. (08CCN)		MOUNT
	2008	Parent No.: 07 _ 8406.00				SP P 2009	\$100,000
	2008	07 _ 0400.00			Milepoints: From: To: Purpose and Need: RELIABILITY / SCOPING STUDY(O)	Total	\$100,000
					rupose and recu, RELIADILITT / SCOTING STODI(0)		

COUNTY	ITEM NO. & PARENT NO	. ROUTE	LENGT	H DESCRIPTION	FL	ND-SCHEDU	ULING INFORMA	TION
CLARK	2008 07 _ 8410.00	US-60		ERECT A FOUR-WAY TRAFFIC CONTROL SIGNAL AT THE INTERSECTION OF US- 60 AND BREEZE HILL DRIVE. (08CCN)	FUNDING	PHASE	YEAR	AMOUN
	Parent No.: 2008 07 _ 8410.00				SP	С	2009	\$50,0
	2008 07 . 8410.00			Milepoints: From:4.94 To: 4.97 Purpose and Need: SAFETY / SAFETY-HAZARD ELIM(P)		Tota	al	\$50,0
CLARK	2008 07 _ 8506.00	I-64		LEXINGTON-CATLETTSBURG; WIDEN I-64 TO 6-LANES FROM KY-1958 (VAN	FUNDING	PHASE	YEAR	AMOUN
	Parent No.:			METER ROAD) TO THE MOUNTAIN PARKWAY. (SUPPLEMENTAL FUNDING FOR 7- 33). (08CCN)	NH	С	2011	\$13,600,0
	2008 07 _ 8506.00			Milepoints: From:95.1 To: 97.675 Purpose and Need: RELIABILITY / MAJOR WIDENING(O)		Tota	al	\$13,600,0
CLAY	1996 11 _ 273.01	US-421	3.600	WEST BYPASS OF MANCHESTER (GRADE, DRAIN & INCIDENTAL SURFACING).	FUNDING	PHASE	YEAR	AMOUN
CLAI	Parent No.:	00.11	21000	(RU-04DEOB)	SP	R	2010	\$5,880,0
	1996 11 . 273.01			Milepoints: From: To: Purpose and Need: RELIABILITY / BYPASS(O)	SP	K U	2010	\$2,810,0
				Turpose and Need, REELENDIATT (/ DTTA55(0)	SP	c	2010	\$48,140,0
						Tota		\$56,830,0
CLAY	2004 11 _ 1069.00	CR-1113A	.100	REPLACE BRIDGE AND APPROACHES ON CR-1113A OVER BIG CREEK (C63).	FUNDING	PHASE	YEAR	AMOUN
CLAI	2004 11 _ 1009.00 Parent No.:			(SR=4.0)(PROJECT FUNDING CONTINGENT UPON BRIDGE POSTING COMPLIANCE)	BRZ	D	2008	\$240,
	2004 11 . 1069.00			Milepoints: From:.013 To:.031 Purpose and Need: RELIABILITY / BRIDGE REPLACEMENT(P)	BRZ	R	2008	\$270,
				i u pose anu vietu. Reliabili i 7 bribole Rei Ercementi (i)	BRZ	U	2009	\$210,
					BRZ	С	2012	\$850,
						Tota	al	\$1,570,0
CLAY	1998 11 _ 5005.00	KY-66	.600	CORRECT ROCKFALL HAZARD @ MP 23.5 TO 24.1	FUNDING	PHASE	YEAR	AMOUN
	Parent No.:			Milepoints: From:23.5 To: 24.1	SP	R	2010	\$120,0
	1998 11 . 5005.00			Purpose and Need: SAFETY / ROCKFALL MITIGTN(P)	SP	U	2010	\$30,0
					SP	С	2012	\$3,960,0
						Tota	al	\$4,110,0
CLAY	2000 11 _ 8001.00	KY-2432	1.230	RECONSTRUCT KY-2432 FROM SECOND STREET IN EAST MANCHESTER NORTH	FUNDING	PHASE	YEAR	AMOUN
	Parent No.:			TO THE LEFT FORK OF COAL HOLLOW ROAD (MP 1.58) (00CCN)(06CCR)(08CCR) Milepoints: From:.351 To: 1.58	SPB	R	2009	\$2,100,0
	2000 11 . 8001.00			Purpose and Need: RELIABILITY / RECONSTRUCTION(O)	SPB	U	2009	\$520,0
					SP	С	2012	\$4,330,0
						Tota	al	\$6,950,
CLAY	2000 11 _ 8002.01	-		ACCESS FROM THE HAL ROGERS PARKWAY TO THE NEW CLAY COUNTY	FUNDING	PHASE	YEAR	AMOU
	Parent No.:			INDUSTRIAL PARK. (GRADE, DRAIN & INC. SURFACE) (01KYD)(02KYD)(03KYD)(2006BOPP) ("KYD" FUNDS NOT AVAILABLE FOR TOTAL	KYD	С	2009	\$4,500,
	2000 11 _ 8002.00			CONSTRUCTION COST OF 20 MILLION) Milepoints: From: To: Purpose and Need: RELIABILITY / NEW ROUTE(O)		Tota	al	\$4,500,0
CLAY	2006 11 _ 8002.02	-		CONSTRUCT INTERSECTION ON HAL ROGERS (DANIEL BOONE) PARKWAY TO	FUNDING	PHASE	YEAR	AMOUN
	Parent No.:			PROVIDE CONNECTOR TO KY-149 AND APPROACH FOR NEW CLAY COUNTY INDUSTRIAL PARK ACCESS ROAD. (08CCR)	STP	С	2009	\$9,000,0
	2000 11 . 8002.01			Milepoints: From: To:		Tota	al	\$9,000,0
				Purpose and Need: RELIABILITY / NEW ROUTE(O)				,,

FY - 2008 THRU FY - 2014

COUNTY	ITEM	I NO. & PARENT NO.	ROUTE	LENGT	H DESCRIPTION	FU	JND-SCHEDU	JLING INFORM	ATION
CLAY	2000	11 _ 8003.00	US-421	2.060	WIDEN US-421/KY-80 TO THREE LANES FROM KY 80 SOUTH TO KY-149 (LOCKARTS CREEK ROAD). (00CCN)	FUNDING	PHASE	YEAR	AMOUNT
	2000	Parent No.:			Milepoints: From:13.692 To: 15.751	SP	R	2010	\$6,300,000
	2000	11 . 8003.00			Purpose and Need: RELIABILITY / MINOR WIDENING(O)	SP	U	2010	\$1,560,000
						SP	С	2012	\$20,800,000
							Tota	1	\$28,660,000
CLAY	2006	11 _ 8303.00	KY-11	.100	RECONSTRUCT INTERSECTION OF KY-11 AND SUTTON BRANCH ROAD. (06CCN)	FUNDING	PHASE	YEAR	AMOUNT
		Parent No.:			Milepoints: From:14.7 To: 14.8	SP	D	2010	\$240,000
	2006	11 _ 8303.00			Purpose and Need: RELIABILITY / RECONSTRUCTION(O)	SP	R	2011	\$110,000
						SP	U	2011	\$110,000
						SP	С	2013	\$1,040,000
							Tota	1	\$1,500,000
CLAY	2008	11 _ 8508.00	-		CONSTRUCT A NEW ACCESS ROAD TO CLAY COUNTY HIGH SCHOOL. (08CCN)	FUNDING	PHASE	YEAR	AMOUNT
CLAI	2008	Parent No.:			Milepoints: From: To:				
	2008	11 . 8508.00			Purpose and Need: SAFETY / SAFETY-HAZARD ELIM(P)	SPB	C Tota	2009 I	\$250,000 \$250,000
CLAY	2008	11 _ 8509.00	KY-1999		CONSTRUCT A NEW ACCESS ROAD FROM KY-1999 ONTO THE DANIEL BOONE PARKWAY, (08CCN)	FUNDING	PHASE	YEAR	AMOUNT
	2008	Parent No.: 11 _ 8509.00			Milepoints: From: To:	SPB	С	2009	\$1,260,000
	2008	11 . 8509.00			Purpose and Need: RELIABILITY / NEW ROUTE(O)		Tota	1	\$1,260,000
CLINTON	2000	08 _ 115.10	US-127	18.000	RELOCATE US-127 FROM KY-90 NORTH TO KY-55 NEAR FREEDOM (PHASE 2).	FUNDING	PHASE	YEAR	AMOUNT
RUSSELL		Parent No.:			(00CCN)(06CCR)(08CCR) Milepoints: From:11.017 To: 20.967	STP	D	2010	\$3,640,000
	2000	08 _ 115.10			Milepoints: From:0 To: 8.129	SP	R	2012	\$15,750,000
					Purpose and Need: RELIABILITY / RELOCATION(O)	SP	U	2012	\$8,320,000
						SP	С	2014	\$99,990,000
							Tota	1	\$127,700,000
CLINTON	1998	08 _ 165.01	US-127	3.530	RECONSTRUCT US127 FROM THE ALBANY BYPASS NORTH TO KY90	FUNDING	PHASE	YEAR	AMOUNT
	1770	Parent No.:			(98CCR)(02CCR) (98KYD) (SEE 8-260.01 FOR PE & ENV)(08CCR)	FS	C	2009	\$29,210,000
	1998	08 _ 165.00			Milepoints: From: To: Purpose and Need: RELIABILITY / RELOCATION(O)	15	Tota		\$29,210,000
CLINTON	1996	08 _ 260.02	US-127	4.300	US-127 ALBANY BYPASS. (98KYD)(02CCR)(PHASE I DESIGN UNDER 8- 260.01)(2005HPP-KY139)(SEE 8-260.03 FOR "FS" COMPONENT)	FUNDING	PHASE	YEAR	AMOUNT
		Parent No.:			Milepoints: From: To:	HPP	С	2009	\$7,000,000
	1996	08 _ 260.02			Purpose and Need: RELIABILITY / BYPASS(O)		Tota	1	\$7,000,000
CLINTON	2004	08 _ 260.03	US-127	4.300	US-127 ALBANY BYPASS. (02CCR)(SEE 8-260.02 FOR "HPP" COMPONENT AND 8-	FUNDING	PHASE	YEAR	AMOUNT
CLINION	2004	08 _ 200.05 Parent No.:			260.04 FOR "KYD" COMPONENT)(04CCR)(08CCR)		C		
	1996	08 _ 260.02			Milepoints: From: To:	FS		2009	\$20,800,000
					Purpose and Need: RELIABILITY / BYPASS(O)		Tota	ıl	\$20,800,000

COUNTY	ITEM	NO. & PARENT NO.	ROUTE	LENGTH	DESCRIPTION	FU	JND-SCHEDUI	LING INFOR	RMATION
CLINTON	1996	08 <u>260.10</u>	US-127	4.100	RECONSTRUCT US-127 FROM THE TENN STATE LINE TO ALBANY BYPASS. (98KYD)(02CCR) (PE & ENV. UNDER 8-260.00)(04CCR)(08CCR)	FUNDING	PHASE	YEAR	AMOUNT
	1996	Parent No.: 08 _ 260.10			Milepoints: From: To:	STP	R	2010	\$3,650,000
	1990	08 . 200.10			Purpose and Need: RELIABILITY / RELOCATION(O)	STP	U	2010	\$3,120,000
						SP	С	2012	\$18,390,000
							Total		\$25,160,000
CRITTENDEN	2000	01 _ 187.20	US-641	5.200	RELOCATION OF US-641 FROM MARION TO FREDONIA (GRADE AND	FUNDING	PHASE	YEAR	AMOUNT
CALDWELL		Parent No.:			DRAIN)(08CCR)	STP	С	2011	\$27,040,000
	1998	01 _ 187.00			Milepoints: From: To: Milepoints: From: To:		Total		
					Purpose and Need: RELIABILITY / RELOCATION(O)		1000		\$27,040,000
CRITTENDEN	2006	01 _ 187.23	US-641	5.200	MARION TO FREDONIA; SURFACING AND INCIDENTAL GRADE AND DRAIN.	FUNDING	PHASE	YEAR	AMOUNT
CALDWELL	2000	Parent No.:			Milepoints: From: To:	SP	C	2010	\$22,500,000
	2000	01 . 187.20			Milepoints: From: To:	51		2010	
					Purpose and Need: RELIABILITY / RELOCATION(O)		Total		\$22,500,000
CRITTENDEN	2008	01 _ 326.07	KY-91	.100	OPERATION OF CAVE-IN-ROCK FERRY AT OHIO RIVER.	FUNDING	PHASE	YEAR	AMOUNT
		Parent No.:			Milepoints: From:11.162 To: 11.262	SP	С	2010	\$660,000
	2008	01 . 326.07			Purpose and Need: RELIABILITY / FERRY OPERATION(P)		Total		\$660,000
CUMBERLAND	2006	08 _ 150.00	KY-61	3.800	SHOULDER TREATMENT ON KY 61 FROM JOE SCOTT RIDGE ROAD, NORTHERLY	FUNDING	PHASE	YEAR	AMOUNT
		Parent No.:			TO 0.10 MILE SOUTH JCT. KY 90. (2006BOPC) Milepoints: From:8.926 To: 12.769	SP	С	2010	\$850,000
	2006	99 . 278.14			Purpose and Need: RELIABILITY / PAVEMENT REHAB-PRI(P)		Total		\$850,000
CUMBERLAND	2004	08 _ 158.10	KY-61	2.600	BURKESVILLE-COLUMBIA RD (SECTION 1); KY-61 FROM BURKESVILLE, NORTHERLY TO 0.5 MILE SOUTH JCT. KY-704. (2004BOPC)(08CCR)	FUNDING	PHASE	YEAR	AMOUNT
		Parent No.:			Milepoints: From:14.3 To: 16.9	SPB	R	2009	\$2,310,000
	1996	08 _ 158.04			Purpose and Need: RELIABILITY / RELOCATION(O)	SPB	U	2009	\$1,600,000
						SP	С	2011	\$12,380,000
							Total		\$16,290,000
CUMBERLAND	2008	08 _ 8400.00	KY-90	1.400	RELOCATE KY-90 ON NEW ALIGNMENT FROM NORRIS BRANCH ROAD TO OWENS	FUNDING	PHASE	YEAR	AMOUNT
	2000	Parent No.:			ROAD TO ELIMINATE CURVE AT KY-691 BETWEEN MILEPOSTS 10.422 AND 11.855.	SP	D	2009	\$1,350,000
	2008	08 . 8400.00			(08CCN)	SP	R	2009	\$1,550,000 \$1,600,000
					Milepoints: From:10.422 To: 11.855	SP SP	к U	2009	
					Purpose and Need: RELIABILITY / RELOCATION(O)	SPB	U C	2009	\$500,000 \$12,550,000
						SrB		2009	
							Total		\$16,000,000
DAVIESS	2004	02 _ 151.06	-		OWENSBORO RIVERFRONT DEVELOPMENT PROJECT IN OWENSBORO. (2005HPP-	FUNDING	PHASE	YEAR	AMOUNT
		Parent No.:			KY149) Milepoints: From: To:	HPP	С	2008	\$5,000,000
	2004	02 _ 151.06			Purpose and Need: RELIABILITY / TRANSP ENHANCEMENT(P)		Total		\$5,000,000
DAVIESS	2004	02 _ 151.07	-		OWENSBORO RIVERFRONT DEVELOPMENT PROJECT IN OWENSBORO. (2005HPP- KY149)	FUNDING	PHASE	YEAR	AMOUNT
		Parent No.:			Milepoints: From: To:	HPP	С	2009	\$5,000,000
	2004	02 . 151.07			Purpose and Need: RELIABILITY / TRANSP ENHANCEMENT(P)		Total		\$5,000,000

COUNTY	ITEM	NO. & PARENT NO.	ROUTE	LENGT	H DESCRIPTION	FU	ND-SCHEDUI	LING INFORMA	TION
DAVIESS	2004	02 _ 151.10	-		OWENSBORO RIVERFRONT DEVELOPMENT PROJECT IN OWENSBORO, KENTUCKY. (2005HPP-KY165)	FUNDING	PHASE	YEAR	AMOUNT
	2004	Parent No.: 02 _ 151.10			Milepoints: From: To: Purpose and Need: RELIABILITY / TRANSP ENHANCEMENT(P)	НРР	C Total	2009	\$2,500,000 \$2,500,000
DAVIESS	2004	02 <u>151.11</u>			OWENSBORO RIVERFRONT DEVELOPMENT PROJECT IN OWENSBORO, KENTUCKY. (2005HPP-KY165)	FUNDING	PHASE	YEAR	AMOUNT
	2004	Parent No.: 02 _ 151.11			Milepoints: From: To: Purpose and Need: RELIABILITY / TRANSP ENHANCEMENT(P)	НРР	C Total	2009	\$1,200,000 \$1,200,000
DAVIESS	2004	02 <u>167.00</u>	KY-56	.100	CONSTRUCT A ROUND-ABOUT AT THE INTERSECTION OF KY56/KY81 AND WORTHINGTON ROAD WEST OF OWENSBORO. (2004BOPC)	FUNDING	PHASE	YEAR	AMOUNT
	2000	Parent No.: 99 _ 219.05			Milepoints: From:13.966 To: 14.105 Purpose and Need: RELIABILITY / CONGESTION MITIGTN(O)	CM CM CM	R U C	2008 2008 2009	\$320,000 \$420,000 \$1,950,000
						См	C Total	2009	\$2,690,000
DAVIESS	1998	02 _ 179.00 Parent No.:	KY-2155	.900	CLEAN AND PAINT THE GLOVER CARY BRIDGE OVER THE OHIO RIVER AT OWENSBORO (B118)	FUNDING	PHASE	YEAR	AMOUNT
	1998	Parent No.: 02 _ 179.00			Milepoints: From:3.632 To: 4.427 Purpose and Need: RELIABILITY / BRIDGE PAINTING(P)	SP	C Total	2010	\$2,600,000 \$2,600,000
DAVIESS	2006	02 _ 194.00	KY-144		RECONSTRUCT KY-144 IN THE VICINITY OF PLEASANT VALLEY ROAD.	FUNDING	PHASE	YEAR	AMOUNT
	2006	Parent No.: 02 _ 194.00			Milepoints: From:6.6 To: 6.7 Purpose and Need: RELIABILITY / RECONSTRUCTION(O)	SP	C Total	2010	\$520,000 \$520,000
DAVIESS	1996	02 _ 221.00	KY-2121	1.800	WIDEN SOUTHTOWN BLVD. FROM CARTER ROAD (KY-2698) TO US-431 IN OWENSBORO	FUNDING	PHASE	YEAR	AMOUNT
	1996	Parent No.: 02 _ 221.00			Milepoints: From:0 To: 1.78 Purpose and Need: RELIABILITY / MAJOR WIDENING(O)	SP	C Total	2010	\$16,230,000 \$16,230,000
DAVIESS	2004	02 _ 287.10	US-60	2.700	RELOCATE US-60 BYPASS EAST OF OWENSBORO (EAST COUNTY CORRIDOR): FROM THE US-60B/KY-54 INTERCHANGE, EXTENDING EAST TO REID ROAD.	FUNDING	PHASE	YEAR	AMOUNT
	2000	Parent No.: 02 _ 287.01			(98KYD) (2004BOPC) Milepoints: From: To: Purpose and Need: RELIABILITY / RELOCATION(O)	STP	C Total	2012	\$7,000,000 \$7,000,000
DAVIESS	2006	02 _ 287.11	US-60	2.700	RELOCATE US-60 BYPASS EAST OF OWENSBORO (EAST COUNTY CORRIDOR): FROM THE US-60B/KY-54 INTERCHANGE, EXTENDING EAST TO REID ROAD.	FUNDING	PHASE	YEAR	AMOUNT
	2004	Parent No.: 02 _ 287.10			(ADDITIONAL FUNDING FOR C PHASE) Milepoints: From: To: Purpose and Need: RELIABILITY / PREFINANCD CONVRSN(O)	STP	C Total	2013	\$10,000,000 \$10,000,000
DAVIESS	2006	02 _ 287.12	US-60	2.700	RELOCATE US-60 BYPASS EAST OF OWENSBORO (EAST COUNTY CORRIDOR): FROM THE US-60B/KY-54 INTERCHANGE, EXTENDING EAST TO REID ROAD.	FUNDING	PHASE	YEAR	AMOUNT
	2004	Parent No.: 02 _ 287.10			(ADDITIONAL FUNDING FOR C PHASE) Milepoints: From: To: Purpose and Need: RELIABILITY / PREFINANCD CONVRSN(O)	STP	C Total	2014	\$17,620,000 \$17,620,000
DAVIESS	2004	02 _ 287.50	US-60	2.200	RELOCATE US-60 BYPASS EAST OF OWENSBORO (EAST COUNTY CORRIDOR) PRIORITY SECTION: FROM REID ROAD, EAST TO EXISTING US 60 EAST OF	FUNDING	PHASE	YEAR	AMOUNT
	2000	Parent No.: 02 _ 287.01			OWENSBORO. (98KYD)(2005HPP-KY158)(SEE 2-287.51 FOR ADDITIONAL "FS" COMPONENT)(08CCR) Milepoints: From: To:	FS	C Total	2009	\$11,000,000 \$11,000,000

COUNTY	ITEM	NO. & PARENT NO.	ROUTE	LENGTH	H DESCRIPTION	FU	ND-SCHEDU	LING INFORMA	TION
DAVIESS	2004	02 _ 287.51	US-60	2.200	RELOCATE US-60 BYPASS EAST OF OWENSBORO (EAST COUNTY CORRIDOR) PRIORITY SECTION: FROM REID ROAD, EAST TO EXISTING US 60 EAST OF	FUNDING	PHASE	YEAR	AMOUN
	2004	Parent No.: 02 _ 287.50			OWENSBORO. (2004BOPC)(SEE 2-287.50 FOR ADDITIONAL "FS" COMPONENT)(08CCR)	FS	C Tota	2009 I	\$16,200,0 \$16,200,0
					Milepoints: From: To: Purpose and Need: RELIABILITY / RELOCATION(O)				
DAVIESS	2004	02 _ 287.52	US-60	2.200	TRANSPORTATION IMPROVEMENTS TO U.S. 60 OWENSBORO, DAVIESS COUNTY. (2005HPP-KY167)(SEE 2-287.51 FOR "FS" COMPONENT)	FUNDING	PHASE	YEAR	AMOUN
		Parent No.:				HPP	С	2008	\$1,720,00
	2004	02 _ 287.52			Milepoints: From: To: Purpose and Need: RELIABILITY / RELOCATION(O)		Tota	1	\$1,720,00
DAVIESS	2008	02 _ 287.53	US-60	2.200	RELOCATE US-60 BYPASS EAST OF OWENSBORO (EAST COUNTY CORRIDOR) PRIORITY SECTION: FROM REID ROAD, EAST TO EXISTING US 60 EAST OF	FUNDING	PHASE	YEAR	AMOUN
	2004	Parent No.: 02 _ 287.51			OWENSBORO. (ADDITIONAL "STP" FUNDING FOR C PHASE)	STP	С	2011	\$10,000,0
	2004	02 _ 207.51			Milepoints: From: To: Purpose and Need: RELIABILITY / PREFINANCD CONVRSN(O)		Tota	1	\$10,000,00
DAVIESS	2008	02 _ 287.54	US-60	2.200	RELOCATE US-60 BYPASS EAST OF OWENSBORO (EAST COUNTY CORRIDOR) PRIORITY SECTION: FROM REID ROAD, EAST TO EXISTING US 60 EAST OF	FUNDING	PHASE	YEAR	AMOUN
	2004	Parent No.:			OWENSBORO. (ADDITIONAL "STP" FUNDING FOR C PHASE)	STP	С	2012	\$7,000,0
	2004	02 _ 287.51			Milepoints: From: To: Purpose and Need: RELIABILITY / PREFINANCD CONVRSN(O)		Tota	1	\$7,000,00
DAVIESS	2004	02 _ 1065.00	KY-279	.100	REPLACE BRIDGE AND APPROACHES ON KY-279 OVER BRANCH OF PANTHER	FUNDING	PHASE	YEAR	AMOUN
	2004	Parent No.:			CREEK (B120). (SR=49.5) Milepoints: From:2.381 To: 2.399	BRX	R	2008	\$100,0
	2004	02 _ 1065.00			Purpose and Need: RELIABILITY / BRIDGE REPLACEMENT(P)	BRX	U	2008	\$140,0
						BRX	C Tota	2009 I	\$1,630,00 \$1,870,00
DAVIESS	2004	02 _ 1066.00	CR-1060	.100	REPLACE BRIDGE AND APPROACHES ON CR-5060 OVER BLACKFORD CREEK	FUNDING	PHASE	YEAR	AMOUN
	2001	Parent No.:			(C18). (SR=19.9)(08CCR) Milepoints: From:1.893 To: 1.911	BRZ	R	2008	\$100,0
	2004	02 . 1066.00			Purpose and Need: RELIABILITY / BRIDGE REPLACEMENT(P)	BRZ	U	2008	\$100,00
						BRZ	С	2008	\$980,00
							Tota	1	\$1,180,00
DAVIESS	2006	02 _ 8300.00	KY-54	3.500	WIDENING KY-54 FROM THE US-60 BYPASS TO WHITESVILLE FROM MILEPOST 4.51 TO MILEPOST 8.0. (06CCN)	FUNDING	PHASE	YEAR	AMOUN
	2006	Parent No.: 02 _ 8300.00			Milepoints: From:4.51 To: 8	SP	D	2010	\$2,820,00
	2000	02 000000			Purpose and Need: RELIABILITY / MAJOR WIDENING(O)		Tota	1	\$2,820,00
DAVIESS	2008	02 _ 8504.00	US-60		RELOCATE US-60 BYPASS EAST OF OWENSBORO (EAST COUNTY CORRIDOR) PRIORITY SECTION: FROM REID ROAD EAST TO EXISTING US 60 EAST OF	FUNDING	PHASE	YEAR	AMOUN
	2008	Parent No.: 02 _ 8504.00			OWENSBORO. (98KYD) (2005HPP-KY158) (SEE 2-287.5 AND 2-287.51 FOR "FS"	НРР	С	2010	\$8,450,0
	2000	02 000000			COMPONENTS)(08CCN) Milepoints: From: To: Purpose and Need: RELIABILITY / RELOCATION(O)		Tota	1	\$8,450,00
EDMONSON	2000	03 _ 12.00	1-65	4.000	TENN. STATE LINE-ELIZABETHTOWN; WIDEN TO 6-LANES FROM KY 1339 TO 0.6MI N OF THE KY 255 I-CHNG (B48), (08CCN)	FUNDING	PHASE	YEAR	AMOUN
BARREN	2000	Parent No.:			0.6MI N OF THE KY 255 I-CHNG (B48). (08CCN) Milepoints: From:43.789 To: 45.935	IMG	С	2010	\$20,200,0
	2000	03 . 12.00			Milepoints: From:45.935 To: 48		Tota	1	\$20,200,00
					Purpose and Need: RELIABILITY / MAJOR WIDENING(O)				

COUNTY	ITEM	NO. & PARENT NO.	ROUTE	LENGTH	DESCRIPTION	FUND-SCHEDULING INFOR	MATION
EDMONSON	2002	03 _ 117.00	KY-101	2.400	WIDEN KY-101 TO MATCH PROPOSED IMPROVEMENTS BETWEEN RHODA AND	FUNDING PHASE YEAR	AMOUNT
		Parent No.:			CHALYBEATE. (02CCR)(04CCR)(06CCR)(08CCR) Milepoints: From:485 To: 2.85	FS C 2009	\$4,330,000
	2002	03 . 117.00			Purpose and Need: RELIABILITY / MINOR WIDENING(O)	Total	\$4,330,000
EDMONSON	2006	03 _ 132.00	-		MAMMOTH CAVE INTERNATIONAL BIOSPHERE RESERVE (MCIBR):	FUNDING PHASE YEAR	AMOUNT
		Parent No.:			ELIMINATION OF NOXIOUS (EXOTIC) PLANT POPULATIONS. (2006BOPC) Milepoints: From: To:	SP C 2010	\$170,000
	2006	03 . 132.00			Purpose and Need: RELIABILITY / ENVIRO MITIGATION(P)	Total	\$170,000
EDMONSON	2006	03 _ 149.00	KY-70	.360	RECONSTRUCTION OF KY 259 IN EDMONSON COUNTY FROM GREEN RIVER	FUNDING PHASE YEAR	AMOUNT
		Parent No.:			BRIDGE AT BROWNSVILLE TO KYROCK ELEMENTARY SCHOOL ("HPP" SECTION): FROM NORTH END GREEN RIVER BRIDGE AT BROWNSVILLE,	HPP D 2008	\$110,000
	2004	03 _ 7030.02			NORTHERLY 0.36 MILE. (2005HPP-KY118)(2006BOPC)	HPP R 2010	\$200,000
					Milepoints: From:10.401 To: 10.761	HPP U 2010	\$220,000
					Purpose and Need: RELIABILITY / SPOT IMPROVEMENTS(O)	НРР С 2011	\$502,000
						Total	\$1,032,000
EDMONSON	2004	03 _ 7030.10	KY-259	.900	RECONSTRUCT KY-70/KY-259 FROM 0.36 MILE NORTH GREEN RIVER BRIDGE AT	FUNDING PHASE YEAR	AMOUNT
		Parent No.:			BROWNSVILLE TO 0.42 MILE NORTH OF THE KY-70/KY-259 INTERSECTION. (06CCR)(2004BOPC)	SP R 2010	\$1,330,000
	1998	03 _ 7030.00			Milepoints: From:11.676 To: 12.096	SP U 2010	\$1,300,000
					Purpose and Need: RELIABILITY / SPOT IMPROVEMENTS(O)	SP C 2012	\$4,500,000
						Total	\$7,130,000
EDMONSON	2004	03 _ 7030.50	KY-259	3.400	RECONSTRUCT KY-259 FROM 0.42 MILE NORTH OF THE KY-70 INTERSECTION TO	FUNDING PHASE YEAR	AMOUNT
		Parent No.:			NORTH OF THE KYROCK ELEMENTARY SCHOOL (PRIORITY SECTION). (2004BOPC)	SP R 2010	\$2,100,000
	1998	03 _ 7030.00			Milepoints: From:12.096 To: 16.204	SP U 2010	\$1,460,000
					Purpose and Need: RELIABILITY / SPOT IMPROVEMENTS(O)	SP C 2012	\$18,860,000
						Total	\$22,420,000
EDMONSON	2008	03 _ 8508.00	I-65		TENN STATE LINE-ELIZABETHTOWN; WIDEN TO 6-LANES FROM KY-1339 TO 0.6	FUNDING PHASE YEAR	AMOUNT
BARREN		Parent No.:			MILES NORTH OF THE KY-255 I-CHANGE (B48). (SUPPLEMENTAL "STP" FUNDING FOR 03-12 PROJECT). (08CCN)	STP C 2010	\$6,483,000
	2008	03 _ 8508.00			Milepoints: From:45.935 To:48	Total	\$6,483,000
					Purpose and Need: RELIABILITY / MAJOR WIDENING(O)		
EDMONSON	2008	03 _ 8509.00	I-65		TENN STATE LINE-ELIZABETHTOWN; WIDEN TO 6-LANES FROM KY-1339 TO 0.6 MILES NODELLOF THE KY 255 L CHANCE (7849) (SUDDI EMENTAL UNIC) EUNDING	FUNDING PHASE YEAR	AMOUNT
BARREN		Parent No.:			MILES NORTH OF THE KY-255 I-CHANGE (B48). (SUPPLEMENTAL "NHG" FUNDING FOR 3-12 PROJECT). (08CCN)	NHG C 2010	\$23,817,000
	2008	03 _ 8509.00			Milepoints: From:43.789 To: 45.935	Total	\$23,817,000
					Milepoints: From:45.935 To: 48		
					Purpose and Need: RELIABILITY / MAJOR WIDENING(O)		
ELLIOTT	2002	09 _ 126.51	KY-7	5.200	SANDY HOOK - I-64; RECONSTRUCT KY-7 FROM 0.4 M NORTH OF KY-706 TO THE	FUNDING PHASE YEAR	AMOUNT
		Parent No.:			CARTER COUNTY LINE. (2004BOPC)(08CCR) Milepoints: From:13.47 To: 18.519	STG R 2009	\$4,130,000
	1998	09 . 126.50			Purpose and Need: RELIABILITY / RECONSTRUCTION(O)	STP U 2009	\$2,260,000
						STP C 2011	\$24,440,000
							+= -,,

COUNTY	ITEM	NO. & PARENT NO.	ROUTE	LENGTH	H DESCRIPTION	FU	JND-SCHEDU	ULING INFORMA	ATION
ELLIOTT	2004	09 _ 1058.00 Parent No.:	КҮ-32	.100	REPLACE BRIDGE AND APPROACHES ON KY-32 OVER MIDDLE FORK (B03) 0.05 MILE WEST JCT. KY-719. (SR=23.3) Milepoints: From:11.368 To: 11.392	FUNDING BRO	PHASE	YEAR 2009	AMOUN \$1,260,00
	2004	09 . 1058.00			Purpose and Need: RELIABILITY / BRIDGE REPLACEMENT(P)		Tota	ıl	\$1,260,00
ESTILL	2000	10 _ 363.10	KY-89	.900	RECONST. KY-89 FROM 260' SOUTH OF RICE ST. IN IRVINE TO THE IRVINE BY-	FUNDING	PHASE	YEAR	AMOUN
		Parent No.:			PASS. Milepoints: From:11.851 To: 12.811	SP	R	2010	\$2,100,00
	1996	10 _ 363.00			Purpose and Need: RELIABILITY / RECONSTRUCTION(O)	SP	U	2010	\$890,00
						SP	С	2012	\$3,120,0
							Tota	ป	\$6,110,00
ESTILL	2000	10 _ 363.20	KY-89	1.700	RECONST. KY-89 FROM THE IRVINE BY-PASS TO 2000' NORTH OF THE ESTILL CO. HIGH SCHOOL (PRIORITY SECTION). (SEE 10-363.21 FOR "HPP"	FUNDING	PHASE	YEAR	AMOUN
		Parent No.:			COMPONENT)(08CCR)	SPB	С	2009	\$3,630,00
	1996	10 . 363.00			Milepoints: From:12.811 To:14.578 Purpose and Need: RELIABILITY / RECONSTRUCTION(O)		Tota	al and a second s	\$3,630,00
ESTILL	2004	10 _ 363.21	KY-89	1.700	RECONSTRUCT KY 89 FROM IRVINE BYPASS TO 2000 FEET NORTH OF ESTILL COUNTY HIGH SCHOOL, ESTILL COUNTY (PRIORITY SECTION), (2005HPP-	FUNDING	PHASE	YEAR	AMOUN
	2004	Parent No.:			KY117)(SEE 10-363.20 FOR "SPB" COMPONENT)	HPP	С	2008	\$516,0
	2004	10 _ 363.21			Milepoints: From:12.881 To: 14.578 Purpose and Need: RELIABILITY / RECONSTRUCTION(O)		Tota	ıl	\$516,00
ESTILL	2006	10 _ 8306.00	KY-89		SPOT IMPROVEMENTS ON KY-89/KY-82 FROM IRVINE TO THE MOUNTAIN	FUNDING	PHASE	YEAR	AMOUN
POWELL		Parent No.:			PARKWAY. (06CCN) Milepoints: From:14.578 To: 17.903	SP	С	2010	\$1,770,0
	2006	10 . 8306.00			Milepoints: From: 0 To: 2.058		Tota	վ	\$1,770,00
					Purpose and Need: RELIABILITY / SPOT IMPROVEMENTS(O)				\$1,770,00
ESTILL	2006	10 _ 8306.10	KY-89		SPOT IMPROVEMENT ON KY 89: CORRECT SIGHT DISTANCE PROBLEM AT THE KY 89/DRY RIDGE ROAD INTERSECTION. (2006BOPC)	FUNDING	PHASE	YEAR	AMOUN
	2007	Parent No.:			Milepoints: From:15.49 To: 15.59	SP	D	2010	\$25,0
	2006	10 _ 8306.00			Purpose and Need: SAFETY / SPOT IMPROVEMENTS(O)	SP	R	2011	\$50,0
						SP	U	2011	\$40,0
						SP	С	2012	\$400,0
							Tota	ıl	\$515,00
ESTILL	2006	10 _ 8306.20	KY-89	.100	SPOT IMPROVEMENT ON KY 89: CORRECT SIGHT DISTANCE PROBLEM ON KY 89 AT A COMMERCIAL ENTRANCE 0.495 MILE SOUTH JCT, KY 794. (2006BOPC)	FUNDING	PHASE	YEAR	AMOUN
	2007	Parent No.:			Milepoints: From:15.95 To: 16.05	SP	D	2010	\$40,0
	2006	10 _ 8306.00			Purpose and Need: SAFETY / SPOT IMPROVEMENTS(O)	SP	R	2011	\$50,0
						SP	U	2011	\$85,0
						SP	C Tota	2012 al	\$600,0 \$775,00
FAYETTE	2006	07 101.00	KY-4		BRIDGE PAINTING ON NEW CIRCLE ROAD IN LEXINGTON. (2006BOPC)(08CCR)	FUNDING	PHASE	YEAR	AMOUN
FAILIL	2006	07 _ 101.00 Parent No.:			Milepoints: From: To:		C		
	2006	99 <u>67.01</u>			Purpose and Need: RELIABILITY / BRIDGE PAINTING(P)	SP		2011	\$4,160,00
							Tota	11	\$4,160,0

COUNTY	ITEM NO. & PARENT NO.	ROUTE	LENGTH	DESCRIPTION	FUND-SCHEDULING INFORMATION	
FAYETTE	2006 07 . 113.00 Parent No.: 2006 07 . 113.00	КҮ-4	1.280	NEW CIRCLE ROAD WIDENING FROM GEORGETOWN ROAD TO BOARDWALK INCLUDING NEWTOWN I-CHNG, FRONTAGE ROADS AND NE & SE QUADRANT RAMP AT GEORGETOWN ROAD. Milepoints: From:8.731 To: 10.015 Purpose and Need: RELIABILITY / MAJOR WIDENING(O)	FUNDINGPHASEYEARNHR2010NHU2010NHC2013Total	AMOUNT \$15,230,000 \$5,200,000 \$17,650,000 \$38,080,000
FAYETTE	2006 07 . 122.10 Parent No.: 2006 07 . 122.10	US-25	3.200	RECONSTRUCT/WIDEN US-25 FROM SPURR ROAD SOUTH OF I-75 TO 1400 FEET SOUTH OF IRONWORKS ROAD. (06CCN)(08CCR) Milepoints: From:18.264 To: 21.415 Purpose and Need: RELIABILITY / MAJOR WIDENING(O)	FUNDINGPHASEYEARSPBR2009SPU2010Total	AMOUNT \$11,030,000 \$3,250,000 \$14,280,000
FAYETTE	2004 07 <u>144.01</u> Parent No.: 1998 07 <u>144.00</u>	US-68	1.400	WIDEN HARRODSBURG ROAD AT NEW CIRCLE ROAD FROM CORPORATE DRIVE TO ALEXANDRIA DRIVE BY INCREASING CAPACITY UNDER THE NCR BRIDGES AND INTERSECTION IMPROVEMENTS. (06CCR) Milepoints: From:2.882 To: 3.296 Purpose and Need: RELIABILITY / MAJOR WIDENING(O)	FUNDINGPHASEYEARNHR2010NHU2010NHC2011Total	AMOUNT \$110,000 \$840,000 \$2,170,000 \$3,120,000
FAYETTE	2000 07 <u>220.00</u> Parent No.: 1996 07 <u>996.04</u>	US-25	1.000	RICHMOND ROAD MULTIUSE PATH IN LEXINGTON BETWEEN EAGLE CREEK DRIVE AND JACOBSON PARK. (LFUCG T.LP.) (LOCAL MATCH) (ALL WORK BY LFUCG) (SUBJECT TO FISCAL CONSTRAINT PENDING MPO TIP). Milepoints: From:8.4 To: 9.55 Purpose and Need: SAFETY / BIKE/PED FACIL(O)	FUNDINGPHASEYEARSLXR2008SLXC2008Total	AMOUNT \$140,000 \$580,000 \$720,000
FAYETTE	2000 07 <u>223.00</u> Parent No.: 1996 07 <u>996.04</u>	US-421	1.500	LEESTOWN ROAD; WIDEN TO 4 LANES FROM EXISTING 4-LANE NEAR NEW CIRCLE ROAD TO MASTERSON PARK (LFUCG T.I.P.). (SEE 7-223.02 FOR "SLX" COMPONENT)(08CCR) Milepoints: From:2.296 To: 3.842 Purpose and Need: RELIABILITY / MAJOR WIDENING(O)	FUNDING PHASE YEAR SPB C 2009 Total	AMOUNT \$8,980,000 \$8,980,000
FAYETTE	2004 07 223.02 Parent No.: 2000 07 223.00	US-421	1.500	LEESTOWN ROAD; WIDEN TO 4 LANES FROM EXISTING 4-LANE NEAR NEW CIRCLE ROAD TO MASTERSON PARK. (ADDITIONAL "SLX" FUNDING FOR C PHASE)(SEE 7-223.00 FOR "SPB" COMPONENT) (SUBJECT TO FISCAL CONSTRAINT PENDING MPO TIP). Milepoints: From:2.296 To: 3.842 Purpose and Need: RELIABILITY / MAJOR WIDENING(O)	FUNDINGPHASEYEARSLXC2008Total	AMOUNT \$4,490,000 \$4,490,000
FAYETTE	2000 07 224.10 Parent No.: 2000 07 224.00	CS-4174	1.900	CLAYS MILL ROAD; WIDEN FROM HARRODSBURG ROAD TO NEW CIRCLE ROAD (SECTION 1) (LFUCG T.I.P.) (LOCAL MATCH) (ALL WORK BY LFUCG) (CONSTRUCTION SEQU. 2) (SUBJECT TO FISCAL CONSTRAINT PENDING MPO TIP). Milepoints: From:0 To: 2.01 Purpose and Need: RELIABILITY / MINOR WIDENING(O)	FUNDINGPHASEYEARSLXR2008SLXU2008Total	AMOUNT \$250,000 \$280,000 \$530,000
FAYETTE	2000 07 - 224.50 Parent No.: 2000 07 - 224.00	CS-4174	1.800	CLAYS MILL ROAD; WIDEN FROM NEW CIRCLE ROAD TO TWAIN RIDGE DRIVE (SECTION 2) (LFUCG T.I.P.) (LOCAL MATCH) (ALL WORK BY LFUCG)(2004BOPP) (SUBJECT TO FISCAL CONSTRAINT PENDING MPO TIP). Milepoints: From:2.01 To: 3.883 Purpose and Need: RELIABILITY / MINOR WIDENING(O)	FUNDING PHASE YEAR SLX U 2008 Total	AMOUNT \$350,000 \$350,000

FY - 2008 THRU FY - 2014

COUNTY	ITEM	NO. & PARENT NO.	ROUTE	LENGT	H DESCRIPTION	FU	ND-SCHED	ULING INFORMA	TION
FAYETTE	2004	07 _ 224.51	CS-4174		CLAYS MILL ROAD (SECTION 2A); WIDEN FROM KEITHSHIRE WAY TO HIGBEE	FUNDING	PHASE	YEAR	AMOUN
	2000	Parent No.: 07 _ 224.50			MILL ROAD. (LFUCG T.I.P.) (LOCAL MATCH) (ALL WORK BY LFUCG)(PRIORITY SECTION) (SUBJECT TO FISCAL CONSTRAINT PENDING MPO TIP). Milepoints: From:2.684 To: 3.593 Purpose and Need: RELIABILITY / MINOR WIDENING(O)	SLX	C Tota	2008 al	\$4,160,00 \$4,160,00
					Turpose and Accu, KELIABILITT / MINOR WIDEALING(O)				
FAYETTE	2000	07 _ 224.53 Parent No.:	CS-4174	1.800	CLAYS MILL ROAD (SECTION 2B); WIDEN FROM HIGBEE MILL ROAD TO TWAIN RIDGE DRIVE. (LFUCG T.I.P.) (LOCAL MATCH) (ALL WORK BY LFUCG) (SUBJECT TO FISCAL CONSTRAINT PENDING MPO TIP).	FUNDING	PHASE	YEAR 2010	AMOUN \$4,500,0
	2000	07 _ 224.50			Milepoints: From:3.593 To: 3.883 Purpose and Need: RELIABILITY / MINOR WIDENING(O)	-	Tota		\$4,500,0
FAYETTE	2004	07 _ 224.55	CS-4174		CLAYS MILL ROAD (SECTION 2C); WIDEN FROM NEW CIRCLE ROAD TO KEITHSHIRE WAY, (LFUCG T.LP.) (LOCAL MATCH) (ALL WORK BY LFUCG)	FUNDING	PHASE	YEAR	AMOUN
	2000	Parent No.: 07 _ 224.50			(SUBJECT TO FISCAL CONSTRAINT PENDING MPO TIP). Milepoints: From:2.01 To: 2.684 Purpose and Need: RELIABILITY / MINOR WIDENING(0)	SLX	C Tota	2008 al	\$3,790,0 \$3,790,0
FAYETTE	2000	07 _ 225.00	KY-1927	1.000	LIBERTY ROAD/TODDS ROAD; WIDEN FROM 0.2MI S OF ANDOVER FOREST DRIVE/FOREST HILL DRIVE TO I-75 (SECTION 2) (LFUCG T.I.P.)(ALL WORK BY	FUNDING	PHASE	YEAR	AMOU
		Parent No.:			LFUCG)(SEE 7-590.00 FOR SECTION 1) (SUBJECT TO FISCAL CONSTRAINT PENDING	SLX	R	2008	\$2,520,
	2000	07 _ 225.00			MPO TIP). Milepoints: From:2.7 To: 3.95	SLX	U	2008	\$1,460
					Purpose and Need: RELIABILITY / MAJOR WIDENING(O)	SLX	С	2010	\$4,760
							Tota	ป	\$8,740,
FAYETTE	2004	07 _ 225.01	KY-1927	1.000	LIBERTY ROAD/TODDS ROAD; WIDEN FROM 0.2MI S OF ANDOVER FOREST DRIVE/FOREST HILL DRIVE TO 1-75 (SECTION 2), (ADDITIONAL FUNDING FOR C	FUNDING	PHASE	YEAR	AMOU
	2000	Parent No.: 07 _ 225.00			PHASE) (SUBJECT TO FISCAL CONSTRAINT PENDING MPO TIP).	SLX	С	2010	\$5,360,
	2000	···			Milepoints: From:2.7 To: 3.95 Purpose and Need: RELIABILITY / PREFINANCD CONVRSN(O)		Tota	al	\$5,360,
FAYETTE	2000	07 _ 226.01	-		CITATION BOULEVARD - PHASE II; FROM SOUTHERN RR TO LEESTOWN ROAD.	FUNDING	PHASE	YEAR	AMOU
		Parent No.:			(LFUCG T.LP.)(LOCAL MATCH) (ALL WORK BY LFUCG)(06CCR)(2006BOPP) Milepoints: From: To:	SP	U	2010	\$1,560,
	2000	07 _ 226.00			Purpose and Need: RELIABILITY / NEW ROUTE(O)		Tota	ıl	\$1,560,0
FAYETTE	2006	07 _ 226.10	-	1.700	CITATION BOULEVARD - PHASE IIA; FROM SOUTHERN RR TO MERCER ROAD.	FUNDING	PHASE	YEAR	AMOU
	2000	Parent No.:			(LFUCG T.I.P) (LOCAL MATCH) (ALL WORK BY LFUCG)(2006BOPC)(08CCR)	SP	C	2011	\$19,140,
	2000	07 _ 226.01			Milepoints: From: To: Purpose and Need: RELIABILITY / NEW ROUTE(O)		Tota		\$19,140,0
FAYETTE	2006	07 _ 226.40	-		CITATION BOULEVARD - PHASE IIB; FROM MERCER ROAD TO LEESTOWN	FUNDING	PHASE	YEAR	AMOU
		Parent No.:			ROAD/ALEXANDRIA DR. (LFUCG T.I.P) (LOCAL MATCH) (ALL WORK BY LFUCG)(2006BOPC)(08CCR)	SP	С	2011	\$2,710,
	2000	07 _ 226.01			Milepoints: From: To: Purpose and Need: RELIABILITY / NEW ROUTE(O)		Tota	վ	\$2,710,0
FAYETTE	2004	07 _ 227.07	-		VARIOUS 'SLX' CONTINUING PROGRAM PROJECTS (RIDESHARE/MOBILITY, AIR QUALITY PLANNING, TRAFFIC SIGNAL) (LFUCG T.LP.) (LOCAL MATCH) (ALL	FUNDING	PHASE	YEAR	AMOU
JESSAMINE	2004	Parent No.:			WORK BY LFUCG) (SUBJECT TO FISCAL CONSTRAINT PENDING MPO TIP).	SLX	С	2008	\$630,
	2004	07 _ 227.07			Milepoints: From: To: Milepoints: From: To:		Tota	1	\$630,0
					Purpose and Need: RELIABILITY / MATCHED FED FUNDS(O)				

COUNTY	ITEM N	O. & PARENT NO.	ROUTE	LENGTH	DESCRIPTION	FI	UND-SCHEDU	LING INFORM	ATION
FAYETTE JESSAMINE		07 _ 227.08 Parent No.: 07 _ 227.08	-		VARIOUS 'SLX' CONTINUING PROGRAM PROJECTS (RIDESHARE/MOBILITY, AIR QUALITY PLANNING, TRAFFIC SIGNAL) (LFUCG T.I.P.) (LOCAL MATCH) (ALL WORK BY LFUCG) (SUBJECT TO FISCAL CONSTRAINT PENDING MPO TIP). Milepoints: From: To:	FUNDING SLX	PHASE C Total	YEAR 2009	AMOUNT \$650,000 \$650,000
					Milepoints: From: To: Purpose and Need: RELIABILITY / MATCHED FED FUNDS(O)				
FAYETTE JESSAMINE		07 _ 227.09 Parent No.:			VARIOUS 'SLX' CONTINUING PROGRAM PROJECTS (RIDESHARE/MOBILITY, AIR QUALITY PLANNING, TRAFFIC SIGNAL) (LFUCG T.I.P.) (LOCAL MATCH) (ALL	FUNDING	PHASE	YEAR 2010	AMOUNT
		07 <u>227.09</u>			WORK BY LFUCG) (SUBJECT TO FISCAL CONSTRAINT PENDING MPO TIP). Milepoints: From: To: Milepoints: From: To: Purpose and Need: RELIABILITY / MATCHED FED FUNDS(O)	SLA	Total		\$650,000 \$650,000
FAYETTE	2002	07 _ 229.20		.300	SOUTH ELKHORN TRAIL IN LEXINGTON (PRIORITY SECTION 2); FROM JOSEPH BRYAN WAY THROUGH NS RAILROAD TUNNEL TO WAVELAND HISTORIC SITE	FUNDING	PHASE	YEAR	AMOUNT
		Parent No.: 07 _ 229.00			(ALL WORK BY LFUCG). (TOTAL COST = \$266,250) (SUBJECT TO FISCAL CONSTRAINT PENDING MPO TIP). Milepoints: From: To: Purpose and Need: SAFETY / BIKE/PED FACIL(O)	SLX	C Total	2008	\$110,000 \$110,000
FAYETTE	2004	07 _ 229.30		.300	SOUTH ELKHORN TRAIL(PRIORITY SECTION 3); FROM LOCHDALE TERRACE, EXTENDING NORTHERLY UNDER MAN O' WAR BOULEVARD TO SHILLITO	FUNDING	PHASE	YEAR	AMOUNT
		Parent No.: 07 _ 229.00			PARK.(JFUGG T.I.P.)(LOCAL MATCH)(DESIGN BY LFUCG)(ALL WORK BY LFUCG)(2004BOPC)(SUBJECT TO FISCAL CONSTRAINT PENDING MPO TIP). Milepoints: From: To: Purpose and Need: SAFETY / BIKE/PED FACIL(O)	SLX	C Total	2008	\$430,000 \$430,000
FAYETTE		07 _ 231.00 Parent No.:	CS-3817		ADD BIKE LANE ON ROSE STREET FROM ROSE LANE TO EUCLID. (LFUCG T.I.P.) (LOCAL MATCH)(ALL WORK BY LFUCG) (SUBJECT TO FISCAL CONSTRAINT	FUNDING	PHASE	YEAR 2008	AMOUNT
		07 . 231.00			PENDING MPO TIP). Milepoints: From:.504 To: .591 Purpose and Need: RELIABILITY / MATCHED FED FUNDS(O)	SLX SLX	R C Total	2008	\$30,000 \$140,000 \$170,000
FAYETTE		07 _ 266.00 Parent No.:	KY-4		KY4/US421 (LEESTOWN ROAD) INTERCHANGE: CONSTRUCT AUXILLIARY LANE FOR US-421 EXIT RAMP FROM THE INNER LOOP. (08CCR)	FUNDING	PHASE	YEAR 2009	AMOUNT \$1,040,000
		07 _ 266.00			Milepoints: From:6.963 To: 7.063 Purpose and Need: RELIABILITY / I-CHANGE RECONST(O)	MIG	Total		\$1,040,000
FAYETTE	2008	07 _ 357.07	KY-169		OPERATION OF VALLEY VIEW FERRY AT KY RIVER.	FUNDING	PHASE	YEAR	AMOUNT
MADISON		Parent No.: 07 _ 357.07			Milepoints: From:0 To:.1 Milepoints: From:12.411 To:12.449 Purpose and Need: RELIABILITY / FERRY OPERATION(P)	SP	C Total	2010	\$290,000 \$290,000
FAYETTE	2006	07 _ 368.00	KY-1973		TRAFFIC OPERATION IMPROVEMENTS FOR WORLD EQUESTRIAN GAMES.	FUNDING	PHASE	YEAR	AMOUNT
		Parent No.: 07 _ 368.00			Milepoints: From:20.244 To: 22.015 Purpose and Need: SAFETY / SAFETY(P)	SP	C Total	2010	\$4,680,000 \$4,680,000
FAYETTE		07 _ 385.00	-		KENTUCKY HORSE PARK ROAD IMPROVEMENTS FOR WORLD EQUESTRIAN GAMES. FUNDED THROUGH 2008 HB 406 CAPITAL CONSTRUCTION	FUNDING	PHASE	YEAR	AMOUNT
SCOTT		Parent No.: 07 _ 385.00			APPROPRIATION Milepoints: From: To: Milepoints: From: To:	SP	C Total	2010	\$10,300,000 \$10,300,000
	2008	07 _ 385.00			Milepoints: From: To:				

COUNTY	ITEM	NO. & PARENT NO.	ROUTE	LENGT	H DESCRIPTION	FU	ND-SCHEDU	LING INFORM	ATION
FAYETTE	2008	07 _ 386.00			BLUEGRASS AIRPORT RUNWAY EXTENSION.	FUNDING	PHASE	YEAR	AMOUNT
	2008	Parent No.: 07 _ 386.00			Milepoints: From: To: Purpose and Need: SAFETY / ECONOMIC DEVEL(O)	SP	C Tota	2010 1	\$9,000,000 \$9,000,000
FAYETTE	2006	07 _ 590.50 Parent No.:	KY-1927	.707	LIBERTY ROAD/TODDS ROAD CADENTOWN BYPASS SECTION 1B: RECONSTRUCT FROM 400 FEET NW OF MAN O WAR/TODDS ROAD INTERSECTION TO FOREST HILL DRIVE./TO BE LET BY KYTC//SEE 7-225.00 FOR SECTION	FUNDING	PHASE	YEAR 2008	AMOUNT \$1,080,000
	2006	07 _ 590.00			HILL DRIVE. (10 BE LET BY RYTC)(SEE 7-22:00 FOR SECTION 2)(2006BOPC)(SUBJECT TO FISCAL CONSTRAINT PENDING MPO TIP). Milepoints: From:2.198 To: 2.7 Purpose and Need: RELIABILITY / RECONSTRUCTION(O)	527	Tota		\$1,080,000
FAYETTE	2000	07 _ 593.01	-		NEWTOWN PIKE EXTENSION FROM WEST MAIN ST. TO SOUTH LIMESTONE STREET IN LEXINGTON. (ADDITIONAL FUNDING FOR DESIGN FOR HOUSING,	FUNDING	PHASE	YEAR	AMOUNT
	2000	Parent No.: 07 _ 593.00			SECTION 106 MITIGATION AND FINDING FOR DESIGN FOR HOUSING, SECTION 106 MITIGATION AND CLT) Milepoints: From: To: Purpose and Need: RELIABILITY / NEW ROUTE(O)	STP	D Tota	2010 1	\$2,872,400 \$2,872,400
FAYETTE	2006	07 _ 593.10			NEWTOWN PIKE EXTENSION - PRIORITY 2: REDEVELOPMENT OF SOUTHEND PARK NEIGHBORHOOD (MITIGATION AREA), (PHASE I) (2005HPP-KY114)	FUNDING	PHASE	YEAR	AMOUNT
	2004	Parent No.: 07 _ 593.02			Milepoints: From: To:	HPP	R	2008	\$2,000,000
	2004	07 . 555.02			Purpose and Need: RELIABILITY / NEW ROUTE(O)	HPP STP	U C	2008 2010	\$520,000 \$3,120,000
						511	Tota		\$5,640,000
FAYETTE	2006	07 _ 593.20	-		NEWTOWN PIKE EXTENSION - PRIORITY 3: FROM VERSAILLES ROAD TO	FUNDING	PHASE	YEAR	AMOUNT
		Parent No.:			BROADWAY. (PHASE II)(08CCR) Milepoints: From: To:	SPB	R	2009	\$8,970,000
	2004	07 _ 593.02			Purpose and Need: RELIABILITY / NEW ROUTE(O)	SP	U	2010	\$5,439,800
						SP	C Tota	2013 1	\$16,059,800 \$30,469,600
FAYETTE	2006	07 _ 593.30	-		NEWTOWN PIKE EXTENSION - PRIORITY 4: FROM EXISTING NEWTOWN PIKE &	FUNDING	PHASE	YEAR	AMOUNT
	2000	Parent No.:			PATTERSON TO SOUTH LIMESTONE. (PHASE III - SCOTT STREET CONNECTOR)	SP	R	2011	\$8,657,000
	2004	07 . 593.02			Milepoints: From: To: Purpose and Need: RELIABILITY / NEW ROUTE(O)	SP	U	2011	\$3,467,500
					-	SP	С	2014	\$10,755,200
							Tota	1	\$22,879,700
FAYETTE	2006	07 _ 593.40	-		NEWTOWN PIKE EXTENSION - PRIORITY 1: FROM MAIN STREET TO VERSAILLES ROAD. (PHASE IV) (2005HPP-KY114)(08CCR)	FUNDING	PHASE	YEAR	AMOUNT
	2004	Parent No.: 07 _ 593.02			Milepoints: From: To: Purpose and Need: RELIABILITY / NEW ROUTE(O)	FS	C Tota	2009 1	\$11,000,000 \$11,000,000
					-				¢11,000,000
FAYETTE	2000	07 _ 912.00 Parent No.:	KY-1681	.200	INTERSECTION OF KY1681 & ALEXANDRIA DRIVE AT WUB OF LEXINGTON; CONSTRUCT A ROUNDABOUT (2000BOP)(04CCR)	FUNDING	PHASE	YEAR	AMOUNT
	1996	Parent No.: 99 _ 206.20			Milepoints: From:4.5 To: 4.7	HES	C	2009	\$1,640,000
					Purpose and Need: SAFETY / SAFETY-HAZARD ELIM(P)		Tota	1	\$1,640,000

COUNTY	ITEM NO). & PARENT NO.	ROUTE	LENGTH	DESCRIPTION	FUND-SCHEDULING INFORMATION			
FAYETTE CLARK	I	07 _ 1111.00 Parent No.: 07 _ 1111.00	CR-1122	.100	REPLACE BRIDGE OVER BOONE CREEK (C10) @ THE CLARK COUNTY LINE. (SR=9.2)(ALL WORK BY LFUCG) Milepoints: From:1.729 To: 1.739 Milepoints: From:3.026 To: 3.036 Purpose and Need: RELIABILITY / BRIDGE REPLACEMENT(P)	FUNDING BRX BRX BRX	PHASE R U C Tota	YEAR 2008 2008 2009	AMOUNT \$270,000 \$110,000 \$810,000 \$1,190,000
FAYETTE	I	07 _ 8340.00 Parent No.: 07 _ 8340.00	US-60		SCOPING STUDY TO RECONSTRUCT/WIDEN US-60/WINCHESTER ROAD TO FOUR LANES. (06CCN) Milepoints: From:12.5 To: 13.4 Purpose and Need: RELIABILITY / SCOPING STUDY(O)	FUNDING SP	PHASE P Tota	YEAR 2010 al	AMOUNT \$280,000 \$280,000
FAYETTE	I	07 _ 8341.00 ² arent No.: 07 _ 8341.00	US-60	5.850	SCOPING STUDY TO RECONSTRUCT/WIDEN US-60/WINCHESTER ROAD FROM MAN-O-WAR BOULEVARD TO THE CLARK COUNTY LINE. (06CCN) Milepoints: From:13.4 To: 19.25 Purpose and Need: RELIABILITY / SCOPING STUDY(O)	FUNDING SP	PHASE P Tota	YEAR 2010 Jl	AMOUNT \$280,000 \$280,000
FAYETTE	I	07 _ 8342.00 Parent No.: 07 _ 8342.00	KY-4	3.300	SCOPING STUDY TO RECONSTRUCT/WIDEN KY-4/NEW CIRCLE ROAD FROM NEWTOWN PIKE TO WINCHESTER ROAD. (06CCN) Milepoints: From:9.4 To: 12.7 Purpose and Need: RELIABILITY / SCOPING STUDY(O)	FUNDING SP	PHASE P Tota	YEAR 2010 al	AMOUNT \$340,000 \$340,000
FAYETTE	I	07 _ 8507.00 Parent No.: 07 _ 8507.00	CS-2548		COMPLETE CONSTRUCTION ON POLO CLUB BOULEVARD AT DEERHAVEN LANE AND TODDS ROAD. (08CCN) Milepoints: From:1.997 To: 2.201 Purpose and Need: RELIABILITY / NEW ROUTE(O)	FUNDING SLX SLX SLX	PHASE D R C Tota	YEAR 2010 2010 2010 al	AMOUNT \$150,000 \$30,000 \$3,380,000 \$3,560,000
FLEMING	I	09 _ 177.00 Parent No.: 09 _ 177.00	-		EXTEND MT. TABOR ROAD TO OLD US-68 TO CREATE AN IMPOUNDMENT OF ELK CREEK. THESE FUNDS TO BE MATCHED 50/50 BY FEDERAL DOLLARS TO COMPLETELY FUND THE CONSTRUCTION OF THE DAM. (00CCR)(D-04DEOB) Milepoints: From: To: Purpose and Need: RELIABILITY / NEW ROUTE(O)	FUNDING SP SP	PHASE D C Tota	YEAR 2010 2010 al	AMOUNT \$840,000 \$4,330,000 \$5,170,000
FLEMING	I	09 _ 179.00 ² arent No.: 09 _ 179.00	-	1.500	EXTEND THE FLEMINGBURG BYPASS TO THE TOLLESBORO-MT. CARMEL ROAD (KY-57). (00CCR)(08CCR)(08CCR) Milepoints: From: To: Purpose and Need: RELIABILITY / NEW ROUTE(O)	FUNDING SPB SPB SP	PHASE R U C Tota	YEAR 2009 2009 2011	AMOUNT \$1,050,000 \$210,000 \$5,410,000 \$6,670,000
FLEMING	I	09 - 201.00 Parent No.: 99 - 152.08	-		STREAM RESTORATION ALONG CASSIDY CREEK ADJACENT KY-11 FOR DEVELOPMENT OF CREDITS FOR THE LICKING RIVER WATERSHED. (2006BOPC) Milepoints: From: To: Purpose and Need: RELIABILITY / ENVIRO MITIGATION(P)	FUNDING SP	PHASE C Tota	YEAR 2010 al	AMOUNT \$300,000 \$300,000

COUNTY	ITEM NO. & PAREN	r no. Route	LENGT	ENGTH DESCRIPTION	FU	FUND-SCHEDULING INFORMATION			
FLEMING	2004 09 <u>106</u>	.00 KY-860	.100	REPLACE BRIDGE AND APPROACHES ON KY-860 OVER JOHNSON CREEK (B54) 0.75 MILE WEST JCT. KY-1200. (SR=32.0)	FUNDING	PHASE	YEAR	AMOUN	
	Parent No.: 2004 09 . 106	00		Milepoints: From:.956 To:.96	BRX	R	2008	\$60,0	
	2004 09 . 100	.00		Purpose and Need: RELIABILITY / BRIDGE REPLACEMENT(P)	BRX	U	2008	\$50,00	
					BRX	С	2009	\$330,00	
						Tota	1	\$440,00	
FLEMING	2004 09 _ 106	.00 KY-32	.100	REPLACE BRIDGE AND APPROACHES ON KY-32 OVER T.T.I. RAILROAD (B36) 0.3	FUNDING	PHASE	YEAR	AMOUN	
	Parent No.:			MILE WEST JCT. KY-560. (SR=4.0) Milepoints: From:2.689 To: 2.702	BRX	R	2008	\$350,00	
	2004 09 1069	.00		Purpose and Need: RELIABILITY / BRIDGE REPLACEMENT(P)	BRX	U	2008	\$160,00	
					BRX	С	2009	\$500,00	
						Tota	1	\$1,010,00	
FLEMING	2006 09 - 830	.00 KY-11	.200	CONSTRUCT INDUSTRIAL PARK ENTRANCE ON KY-11. (06CCN)	FUNDING	PHASE	YEAR	AMOUN	
	Parent No.:			Milepoints: From:13.3 To: 13.5	SP	D	2010	\$520,00	
	2006 09 . 830	.00		Purpose and Need: ECONOMIC DEVELOPMENT / ECONOMIC DEVEL(O)	~-	– Tota		\$520,00	
						1014		\$520,00	
FLEMING	2006 09 830	09 _ 8304.00 KY-32	.400	.400 RECONSTRUCT CURVE ON KY-32 NEAR WARD ELEMENTARY SCHOOL. (06CCN)(08CCR)	FUNDING	PHASE	YEAR	AMOUN	
	Parent No.:			(06CCN)(08CCR) Milepoints: From:20.7 To: 21.1	SPB	R	2009	\$85,00	
	2006 09 . 8304	.00		Purpose and Need: RELIABILITY / RECONSTRUCTION(O)	SPB	U	2009	\$275,00	
					SP	С	2010	\$1,780,00	
						Tota	1	\$2,140,000	
FLEMING	2006 09 _ 830	.00 KY-57		RECONSTRUCT/IMPROVE KY-57 FROM THE FLEMING COUNTY COURTHOUSE TO	FUNDING	PHASE	YEAR	AMOUNT	
	Parent No.:			SLEEPY RUN CREEK. (06CCN)	SP	D	2011	\$300,00	
	2006 09 . 830	.00		Milepoints: From:9.798 To: 11.806 Purpose and Need: RELIABILITY / RECONSTRUCTION(O)		Tota		\$300,00	
FLEMING	2008 09 850	.00 KY-989		RECONSTRUCT BRIDGE APPROACHES FROM BOURTONVILLE TO PLEASUREVILLE BRIDGE. (08CCN)	FUNDING	PHASE	YEAR	AMOUN	
	Parent No.: 2008 09 _ 8504	00		Milepoints: From:.97 To: 1	SPB	С	2009	\$200,00	
	2008 09 . 850	.00		Purpose and Need: RELIABILITY / RECONSTRUCTION(O)		Tota	1	\$200,00	
FLOYD	1998 12 _ 301	10 KY-979	3.800	MINNIE-HAROLD CONNECTOR: FROM KY122 AT MINNIE TO LITTLE MUD CREEK	FUNDING	PHASE	YEAR	AMOUN	
	Parent No.:			RD (SECTION 1) (98CCR)(00CCR)(R-04DEOB). PROJ SHALL BE CABINET MODEL FOR PUBLIC/PRIVATE CONST PROJ CABINET	SP	R	2010	\$2,500,00	
	1996 12 . 301	00		SHALL BE CABINET MODEL FOR PUBLIC/PRIVATE CONST PROJ CABINET SHALL PREPARE PLAN TO ACCOMPLISH CONST & PRESENT TO LRC BY 1/1/10	SP	U	2010	\$500,00	
				(08CCN) Milepoints: From: To: Purpose and Need: RELIABILITY / NEW ROUTE(O)		Tota		\$3,000,00	
		20 KY-680	2.800	MINNIE-HAROLD CONNECTOR; FROM LITTLE MUD CREEK RD TO MOUTH OF TACKETT CREEK (ALT, 3B SEC, 2) PROJ SHALL BE KYTC MODEL FOR	FUNDING	PHASE	YEAR	AMOUN	
FLOYD	1998 12 _ 301								
FLOYD	Parent No.:			PUBLIC/PRIVATE CONST PROJ W/ELKHORN COAL OR SUCCESSOR KYTC SHALL	SP	R	2010	\$3,000,00	
FLOYD		00			SP SP	R U	2010 2010	\$3,000,00 \$600,00	

COUNTY	ITEM	NO. & PARENT NO.	ROUTE	LENGTH	DESCRIPTION	FI	UND-SCHED	ULING INFORM	IATION
FLOYD	2002	12 _ 1069.00	KY-1101	.100	REPLACE BRIDGE OVER LEFT FORK BEAVER CREEK (B126) 500 FEET EAST OF KY-122 AT DRIFT. (SR=16.6)	FUNDING		YEAR	AMOUNT
	2002	Parent No.: 12 _ 1069.00			Milepoints: From:.859 To:.899 Purpose and Need: RELIABILITY / BRIDGE REPLACEMENT(P)	BRX	C Tota	2008 al	\$1,250,000 \$1,250,000
FLOYD	2002	12 _ 1071.00	KY-1428	.100	REPLACE BRIDGE OVER COW CREEK (B03) 0.02MI S JCT. KY-194. (SR=31.5)	FUNDING	PHASE	YEAR	AMOUNT
		Parent No.:			Milepoints: From:8.694 To: 8.716	BRX	R	2008	\$320,000
	2002	12 _ 1071.00			Purpose and Need: RELIABILITY / BRIDGE REPLACEMENT(P)	BRX	U	2008	\$180,000
						BRX	С	2010	\$1,520,000
							Tota	ıl	\$2,020,000
FLOYD	2002	12 _ 1074.00	CR-1962	.100	REPLACE BRIDGE OVER RIGHT FORK BEAVER CREEK (C59) 300' WEST JCT. KY-7.	FUNDING	PHASE	YEAR	AMOUNT
		Parent No.:			(SR=37.2)(PROJECT FUNDING CONTINGENT UPON BRIDGE POSTING COMPLIANCE)	BRZ	D	2008	\$180,000
	2002	12 _ 1074.00			Milepoints: From:.039 To:.079	BRZ	R	2009	\$320,000
					Purpose and Need: RELIABILITY / BRIDGE REPLACEMENT(P)	BRZ	U	2009	\$160,000
						BRZ	С	2012	\$900,000
							Tota	ıl	\$1,560,000
FLOYD	2004	12 _ 1075.00	KY-194	.100	REPLACE BRIDGE AND APPROACHES ON KY-194 OVER BRUSHY CREEK (B65) AT	FUNDING	PHASE	YEAR	AMOUNT
PIKE	_001	Parent No.:			THE FLOYD/PIKE COUNTY LINE. (SR=46.5)	BRO	U	2008	\$70,000
	2004	12 . 1075.00			Milepoints: From:12.105 To: 12.155 Milepoints: From:012 To: 02	BRO	c	2000	\$730,000
					Purpose and Need: RELIABILITY / BRIDGE REPLACEMENT(P)	2110	Tota		\$800,000
FLOYD			KY-466	.100	REPLACE BRIDGE AND APPROACHES ON KY-466 OVER LEFT FORK BEAVER	FUNDING	PHASE	YEAR	AMOUNT
FLOYD	2004	12 _ 1084.00 Parent No.:	11-400	.100	CREEK (B30). (SR=37.5)				
	2004	12 . 1084.00			Milepoints: From:3.575 To: 3.583	BRX	R	2008	\$280,000
					Purpose and Need: RELIABILITY / BRIDGE REPLACEMENT(P)	BRX BRX	U C	2008 2010	\$280,000 \$1,170,000
						DKA	C Tota		\$1,730,000
			KY-777	.100	REPLACE BRIDGE AND APPROACHES ON KY-777 OVER RIGHT FORK BEAVER	FUNDING	DUACE	VEAD	AMOUNT
FLOYD	2004	12 _ 1085.00 Parent No.:	K1-///	.100	CREEK (B76). (SR=3.0)	FUNDING		YEAR	AMOUNT
	2004	Parent No.: 12 _ 1085.00			Milepoints: From:.186 To: .205	BRX	R	2009	\$280,000
	2004	1000.00			Purpose and Need: RELIABILITY / BRIDGE REPLACEMENT(P)	BRX	U C	2009	\$330,000
						BRX	C Tota	2010 al	\$1,290,000 \$1,900,000
			CD 1250	100					
FLOYD	2008	12 _ 1093.00	CR-1350	.100	MEADE BRANCH ROAD; REPLACE BRIDGE AND APPROACHES OVER ABBOTT CREEK (C31) 0.06 MILE SOUTH OF KY-1427. (SR=3.0)	FUNDING	PHASE	YEAR	AMOUNT
	2008	Parent No.: 12 . 1093.00			Milepoints: From:.064 To:.07	BRZ	D	2012	\$225,000
	2000	12 . 1095.00			Purpose and Need: SAFETY / BRIDGE REPLACEMENT(P)	BRZ	R	2014	\$175,000
						BRZ	U	2014	\$200,000
							Tota	վ	\$600,000

COUNTY	ITEM NO. &	PARENT NO.	ROUTE	LENGTH	DESCRIPTION	FU	ND-SCHEDU	LING INFORMA	ATION
FLOYD		_ 8100.00 nt No.:	KY-122	.100	CURVE REVISION TO INCLUDE IMPROVED SIGHT DISTANCE AND A LEFT TURN LANE ON KY-122 AT THE KY-680 INTERSECTION IN MCDOWELL. (02CCN)	FUNDING	PHASE	YEAR 2010	AMOUNT \$500.00
		. 8100.00			Milepoints: From:18.5 To: 18.678 Purpose and Need: SAFETY / SAFETY(P)	SP	U	2010	\$280,00
						SP	c	2012	\$3,510,00
							Tota	l	\$4,290,00
FLOYD	2008 12	. 8401.00	KY-122		MINNIE-HAROLD CONNECTOR FROM KY-122 AT MINNIE TO LITTLE MUD CREEK	FUNDING	PHASE	YEAR	AMOUN
		nt No.:			ROAD. (08CCN)	SPB	R	2009	\$7,000,00
	2008 12	_ 8401.00			Milepoints: From: To:	SPB	U	2009	\$3,000,00
					Purpose and Need: RELIABILITY / NEW ROUTE(O)		Tota	l	\$10,000,00
FLOYD	2008 12	_ 8403.00	KY-979		MINNIE-HAROLD CONNECTOR; RECONSTRUCT ALONG KY-979 FROM MOUTH OF	FUNDING	PHASE	YEAR	AMOUN
	Parer	nt No.:			TACKETT BRANCH TO HAROLD, WITH A CONNECTOR TO KY-979 (SECTION 3). (08CCN)	SPB	С	2009	\$3,300,00
	2008 12	. 8403.00			Milepoints: From: To: Purpose and Need: RELIABILITY / RECONSTRUCTION(O)		Tota	l	\$3,300,00
			KY-122						
FLOYD		_ 8404.00 at No.:	K1-122	.800	KY-80- HI HAT ROAD; RELOCATE KY-122 AT MEADE HILL. (08CCN)	FUNDING	PHASE	YEAR	AMOUN
		- 8404.00			Milepoints: From:27 To: 27.8 Purpose and Need: RELIABILITY / RELOCATION(O)	SPB	C Total	2009 I	\$7,665,00 \$7,665,00
FRANKLIN	1998 05	8 05 97.50 US-60	US-60	1.400	WIDEN US60 FROM END OF TRUCK CLIMBING LANE JUST WEST OF SOUTH	FUNDING	PHASE	YEAR	AMOUNT
		nt No.:			BENSON CREEK BRIDGE (B97) TO VICKY WAY.(04CCN) Milepoints: From:2.5 To: 3.913	SP	R	2010	\$4,410,00
	1998 05	- 97.50			Purpose and Need: RELIABILITY / MAJOR WIDENING(O)	SP	U	2010	\$2,250,00
						SP	С	2012	\$7,300,00
							Tota	l	\$13,960,00
FRANKLIN	1996 05	_ 305.01	US-421	2.300	FRANKFORT-LEXINGTON US 421, LEESTOWN ROAD; WIDEN TO 5-LANES FR WEST	FUNDING	PHASE	YEAR	AMOUNT
		nt No.:			OF US-60 TO 1600' EAST OF CHENAULT INDUSTRIAL ROAD. (SECTION 1)(08CCR) Milepoints: From:1.283 To: 3.072	FS	С	2009	\$10,400,00
	1996 05	_ 305.01			Purpose and Need: RELIABILITY / MAJOR WIDENING(O)		Tota	l	\$10,400,000
FRANKLIN	2004 05	_ 374.00	US-421	1.500	FRANKFORT-NEWCASTLE; RECONSTRUCT US-421 FROM TOP OF BALD KNOB	FUNDING	PHASE	YEAR	AMOUNT
		nt No.:			HILL AT END OF RECONSTRUCTED SECTION TO HARVIELAND ROAD. Milepoints: From:5.809 To: 7.309	SP	D	2010	\$680,00
	2004 05	. 374.00			Purpose and Need: RELIABILITY / RECONSTRUCTION(O)		Tota	I	\$680,00
FRANKLIN	2008 05	_ 600.00	US-60		ENHANCEMENT OF US 60 (EAST MAIN STREET) FROM MARTIN LUTHER KING	FUNDING	PHASE	YEAR	AMOUNT
		-			BLVD. TO SCHENKEL LANE IN FRANKFORT. (08CCR) Milanoints: From: 0.338 To: 10.148	SP	D	2010	\$500,00
	2008 05	Parent No.: 2008 05 _ 600.00			Milepoints: From:9.338 To: 10.148 Purpose and Need: SAFETY / RECONSTRUCTION(O)	SP	U	2010	\$2,000,00
						SP	С	2011	\$5,680,00
							Tota	l	\$8,180,00

COUNTY	ITEM	NO. & PARENT NO.	ROUTE	LENGTH	DESCRIPTION	FU	ND-SCHEDU	LING INFORMATIO	N
FRANKLIN	2000	05 _ 963.00	KY-151	.400	CORRECT SIGHT DISTANCE ISSUES ON KY-151 S OF I-64, IMPROVE SAFETY AND OPERATION OF I-64/KY-151 I-CHNG AND WIDEN KY-151 TO ACCOMODATE LEFT	FUNDING	PHASE	YEAR	AMOUNT
	1996	Parent No.: 99 _ 206.20			TURN LANES. (2000BOP)	HES	R	2008	\$290,000
	1330	<i>99</i> . 200.20			Milepoints: From:1.8 To: 2.2 Purpose and Need: SAFETY / SAFETY-HAZARD ELIM(P)	HES	U	2008	\$70,000
						HES	С	2010	\$1,250,000
							Total		\$1,610,000
FRANKLIN	2004	05 _ 1046.00	KY-1665	.100	REPLACE BRIDGE AND APPROACHES ON KY-1665 OVER STONEY CREEK (B48) 0.1	FUNDING	PHASE	YEAR	AMOUNT
		Parent No.:			MILE WEST JCT. US-421. (SR=27.4) Milepoints: From:11.804 To: 11.81	BRX	R	2008	\$210,000
	2004	05 _ 1046.00			Purpose and Need: RELIABILITY / BRIDGE REPLACEMENT(P)	BRX	U	2008	\$40,000
						BRX	С	2009	\$320,000
							Total	l	\$570,000
FRANKLIN	2008	05 _ 1051.00	US-60X	.100	PAINT SINGING BRIDGE OVER KENTUCKY RIVER ON BRIDGE STREET	FUNDING	PHASE	YEAR	AMOUNT
		Parent No.:			(B65)(SR=14.6). Milepoints: From:0 To: .077	BRO	D	2013	\$50,000
	2008	05 . 1051.00			Purpose and Need: SAFETY / BRIDGE PAINTING(P)	BRO	С	2014	\$850,000
							Total		\$900,000
FRANKLIN	2002	07 0101 00	I-64		CONSTRUCTION OF RETENTION/DETENTION BASIN ON 1-64 MILEPOST 58	FUNDING	PHASE	YEAR	AMOUNT
FRANKLIN	2002	05 _ 8101.00 Parent No.:	1-04		ASSOCIATED WITH FLOODING DUE TO ROAD CONSTRUCTION.				
	2002	05 _ 8101.00			(02CCN)(04CCN)(06CCN) Milepoints: From:57.6 To: 57.8	SP	С	2010	\$260,000
					Purpose and Need: RELIABILITY / DRAINAGE IMPROVE(P)		Total	1	\$260,000
FRANKLIN	2002	05 _ 8104.00	US-421		CONSTRUCTION OF RETENTION/DETENTION BASIN ON US-421 AT MILEPOST 2	FUNDING	PHASE	YEAR	AMOUNT
		Parent No.:			SOUTH SIDE ASSOCIATED WITH FLOODING DUE TO ROAD CONSTRUCTION. (02CCN)(04CCN)(06CCN)	SP	С	2010	\$520,000
	2002	05 . 8104.00			Milepoints: From:2 To: 2.1	~-	Total		\$520,000
					Purpose and Need: RELIABILITY / DRAINAGE IMPROVE(P)		1000		\$520,000
FRANKLIN	2006	05 _ 8302.00	KY-2817		RECONSTRUCT INTERSECTION OF KY-2817 (CARDWELL LANE) AND C. MICHAEL DAVENPORT DRIVE. (06CCN)	FUNDING	PHASE	YEAR	AMOUNT
		Parent No.:			Milepoints: From:2.1 To: 2.2	SP	R	2010	\$420,000
	2006	05 _ 8302.00			Purpose and Need: RELIABILITY / RECONSTRUCTION(O)	SP	U	2010	\$160,000
						SP	С	2012	\$1,090,000
							Total	[\$1,670,000
FULTON	2008	01 _ 320.07	KY-1354	.100	OPERATION OF HICKMAN FERRY AT MISSISSIPPI RIVER.	FUNDING	PHASE	YEAR	AMOUNT
		Parent No.:			Milepoints: From:0 To:.1	SP	С	2010	\$200,000
	2008	01 . 320.07			Purpose and Need: RELIABILITY / FERRY OPERATION(P)	~-	Total		\$200,000
GALLATIN	1996	06 _ 202.00	US-42	3.500	RECONSTRUCT US-42 ALONG THE OHIO RIVER TO CORRECT LANDSLIDE PROBLEMS BETWEEN MARKLAND DAM AND CRAIGS CREEK, PROJ ON HOLD	FUNDING	PHASE	YEAR	AMOUNT
		Parent No.:			PROBLEMS BE I WEEN MARKLAND DAM AND CRAIGS CREEK. PROJ ON HOLD PENDING COMPLETION OF I-71/US 42 CONNECTOR (U-04DEOB)	SP	С	2010	\$13,740,000
	1996	06 _ 202.00			Milepoints: From:3.325 To: 4.636 Purpose and Need: RELIABILITY / LANDSLIDE REPAIR(P)		Total		\$13,740,000
CALLATIN	2007	06 264.00	US-127		REHAB PAVEMENT AND BRIDGE DECK ON US-127 BIG SUGAR CREEK BRIDGE	FUNDING	PHASE	YEAR	AMOUNT
GALLATIN	2006	06 _ 264.00 Parent No.:	00-127		(B08): REMOVE BRUSH BLOCK AND PLINTH WALLS AND PLACE A NEW DECK				
	2004	99 _ 224.03			WITH BARRIER WALLS ON EXISTING BRIDGE DECK. (2006BOPC)(08CCN) Milepoints: From:3.879 To: 3.979	FS	С	2009	\$500,000
11					Purpose and Need: RELIABILITY / PAVEMENT REHAB-PRI(P)		Total		\$500,000

COUNTY	ITEM NO. & PARENT NO.	ROUTE	LENGT	H DESCRIPTION	FU	JND-SCHEDU	JLING INFORM	ATION
GARRARD	1998 07 _ 26.02 Parent No.: 1996 07 _ 26.01	US-27	5.000	US 27/KY 34 TO CAMP NELSON; CONVERT DESIGN/BUILD COSTS TO FEDERAL FUNDING. Milepoints: From:10.2 To: 15.2 Purpose and Need: RELIABILITY / PREFINANCD CONVRSN(O)	FUNDING SP	PHASE C Tota	YEAR 2009 1	AMOUNT \$30,000,000 \$30,000,000
GARRARD LINCOLN	2004 07 . 196.01 Parent No.: 2004 07 . 196.01	US-27	14.200	WIDEN U.S. 27 FROM KY 34 TO U.S. 150 BYPASS, GARRARD COUNTY AND LINCOLN COUNTY. (2005HPP-KY115)(2006BOPP) Milepoints: From:0 To: 10.331 Milepoints: From:18.155 To: 21.982 Purpose and Need: RELIABILITY / RELOCATION(O)	FUNDING	PHASE D Tota	YEAR 2008 1	AMOUNT \$1,376,000 \$1,376,000
GARRARD MADISON	2004 07 . 201.01 Parent No.: 2000 07 . 201.00	KY-52	4.500	RECONSTRUCT KY-52 FROM KY-954 IN GARRARD COUNTY TO WALLACE MILL ROAD IN MADISON COUNTY. (00CCR)(02CCR)(06CCR)(2004BOPC)(08CCR) Milepoints: From:13.28 To: 16.624 Milepoints: From:0 To: 1.17 Purpose and Need: RELIABILITY / RECONSTRUCTION(O)	FUNDING SPB STP SP SP	PHASE D R U C Tota	YEAR 2009 2010 2010 2011	AMOUNT \$900,000 \$4,410,000 \$6,530,000 \$14,850,000 \$26,690,000
GARRARD	2006 07 . 285.00 Parent No.: 2006 07 . 285.00	US-27		DEVELOP DESIGN FOR A TRAFFIC CIRCLE ON US-27 IN LANCASTER. Milepoints: From:3.009 To: 3.062 Purpose and Need: RELIABILITY / DESIGN ENGINEERING(O)	FUNDING SP	PHASE D Tota	YEAR 2010	AMOUNT \$120,000 \$120,000
GRANT	2006 06 . 112.00 Parent No.: 2006 06 . 112.00	I-75		CONSTRUCT AN INTERCHANGE ON 1-75 AT SHERMAN. (06CCN)(08CCN) Milepoints: From: 161.5 To: 162.5 Purpose and Need: ECONOMIC DEVELOPMENT / NEW INTERCHANGE(O)	FUNDING SP SP SP SP	PHASE D R U C Tota	YEAR 2009 2010 2010 2011	AMOUNT \$1,100,000 \$650,000 \$450,000 \$11,000,000 \$13,200,000
GRANT	2000 06 . 165.00 Parent No.: 2000 06 . 165.00	KY-22	1.100	RELOCATION OF KY22 FROM US25 TO I-75 VIA BARNES ROAD CORRIDOR (3-LANE IMPROVEMENT)(08CCR) Milepoints: From: To: Purpose and Need: RELIABILITY / RELOCATION(O)	FUNDING SPB	PHASE C Tota	YEAR 2009 1	AMOUNT \$5,200,000 \$5,200,000
GRANT	2004 06 . 190.00 Parent No.: 2000 99 . 86.10	CR-1312		CONSTRUCTION OF A BRIDGE ON EAGLE TUNNEL ROAD AT CSX TUNNEL NW OF JCT. KY-467 WEST OF FOLSOM. (TO BE LET BY CSX)(06CCR) Milepoints: From:.87 To:.93 Purpose and Need: SAFETY / SAFETY(P)	FUNDING SP	PHASE C Tota	YEAR 2010	AMOUNT \$1,200,000 \$1,200,000
GRANT	2000 06 . 1049.00 Parent No.: 2000 06 . 1049.00	US-25	.100	REPLACE BRIDGE & APPROACHES AT NS (CNO&TP) SYSTEM & PARK RD 0.4MI SOUTH S-JCT KY-22. (B35)(NOTE: REPLACEMENT BRIDGE RAILINGS AND ARCHITECTURAL DETAILS TO BE CONSISTENT WITH EXISTING BRIDGE)(SR=46.2)(08CCR) Milepoints: From:10.777 To: 10.891 Purpose and Need: RELIABILITY / BRIDGE REPLACEMENT(P)	FUNDING BRO	PHASE C Tota	YEAR 2009 1	AMOUNT \$6,430,000 \$6,430,000

					F1 - 2006 HIKU F1 - 2014				
COUNTY	ITEM	NO. & PARENT NO.	ROUTE	LENGT	H DESCRIPTION	FU	ND-SCHEDU	JLING INFORMA	TION
GRANT	2004	06 _ 1059.00	CS-4009	.100	REPLACE BRIDGE AND APPROACHES ON STRINGTOWN ROAD IN CORINTH OVER NORFOLK SOUTHERN RAILROAD (C11) 0.1 MILE EAST JCT. US-25. (SR=32.9)(08CCR)	FUNDING	PHASE	YEAR	AMOUN
		Parent No.:			Milepoints: From:.037 To:.063	BRZ	R	2008	\$210,0
	2004	06 . 1059.00			Purpose and Need: RELIABILITY / BRIDGE REPLACEMENT(P)	BRZ	U	2009	\$450,0
						BRZ	С	2009	\$1,030,00
							Tota	1	\$1,690,00
GRAVES	2000	01 _ 181.40	KY-121	1.000	MURRAY-MAYFIELD RD; FROM THE INTERSECTION OF THE KY 121 TRUCK	FUNDING	PHASE	YEAR	AMOUN
		Parent No.:			ROUTE EAST OF MAYFIELD, SOUTHWEST TO KY 303 (EXTENSION OF 1- 181.30)(00CCR)	SP	С	2010	\$12,380,00
	1998	01 _ 181.30			Milepoints: From: To:		Tota	1	\$12,380,00
					Purpose and Need: RELIABILITY / NEW ROUTE(O)			•	\$12,580,00
GRAVES	2002	01 _ 1041.00	CR-1430	.100	REPLACE BRIDGE OVER P&L RAILWAY (C179) 0.2MI E OF JCT. CR-5485. (SR=36.8)	FUNDING	PHASE	YEAR	AMOUN
		Parent No.:			Milepoints: From:.725 To:.759	BRZ	R	2008	\$320,00
	2002	01 . 1041.00			Purpose and Need: RELIABILITY / BRIDGE REPLACEMENT(P)	BRZ	U	2009	\$190,00
						BRZ	С	2011	\$1,690,00
							Tota	1	\$2,200,00
GRAVES	2008	01 _ 1056.00	KY-97	.100	MILE NORTH OF FRANKS ROAD. (SR=18.8)	FUNDING	PHASE	YEAR	AMOUN
GRAVES	2008	01 _ 1056.00 Parent No.:		.100					
	2008	01 _ 1056.00			Milepoints: From:8.111 To: 8.118	BRX	D	2010	\$250,0
		• • • • • • • • • • • • • • • • • • • •			Purpose and Need: SAFETY / BRIDGE REPLACEMENT(P)	BRX	R	2012	\$150,0
						BRX	U C	2012	\$150,00
						BRX	C Tota	2013	\$600,0 \$1,150,00
								u	\$1,150,00
GRAVES	2008	01 _ 1058.00	KY-945	.100	REPLACE BRIDGE AND APPROACHES ON KY-945 OVER WILSONS CREEK (B187) 0.13 MILE SOUTH OF WILSON CREEK ROAD. (SR=20.6)(08CCR)	FUNDING	PHASE	YEAR	AMOUN
		Parent No.:			Milepoints: From:5.013 To: 5.035	BRX	D	2009	\$250,00
	2008	01 . 1058.00			Purpose and Need: SAFETY / BRIDGE REPLACEMENT(P)	BRX	R	2013	\$150,00
						BRX	U	2013	\$225,0
						BRX	С	2014	\$475,0
							Tota	1	\$1,100,00
GRAVES	2008	01 _ 1060.00	KY-97	.100	REPLACE BRIDGE AND APPROACHES ON KY-97 OVER TORIAN CREEK (B46) 0.5	FUNDING	PHASE	YEAR	AMOUN
		Parent No.:			MILE SOUTH OF EAST TUCKER ROAD. (SR=21.3)(08CCR) Milepoints: From:16.612 To: 16.621	BRX	D	2009	\$250,00
	2008	01 _ 1060.00			Milepoints: From:16.612 10: 16.621 Purpose and Need: SAFETY / BRIDGE REPLACEMENT(P)	BRX	R	2013	\$200,0
						BRX	U	2013	\$300,00
						BRX	c	2014	\$800,00
							Tota	1	\$1,550,00
	• • • •	at 0000.05	115 45		WIDEN IS AS TO AT ANESS FROM OAK CROVE CREEV TO HITTAN M CARROLY	FUNDING	DUACE	VE A D	AMOUN
GRAVES	2000		8000.00 US-45	WIDEN US-45 TO 4 LANES FROM OAK GROVE CREEK TO JULIAN M. CARROLL PARKWAY (PURCHASE PARKWAY). (00CCN)(06CCR)(08CCR)			PHASE	YEAR	AMOUN
	2000	Parent No.: 2000 01 _ 8000.00	Parent No.: 01 _ 8000.00	Milepoints: From:18.371 To: 19.045	SPB	С	2009	\$9,000,00	
	2000				Purpose and Need: RELIABILITY / MAJOR WIDENING(O)		Tota	1	\$9,000,00

$ \begin{array}{cccccccccccccccccccccccccccccccccccc$	COUNTY	ITEM	NO. & PARENT NO.	ROUTE	LENGT	H DESCRIPTION	FU	IND-SCHEDU	LING INFORM	ATION
$ \begin{array}{cccccccccccccccccccccccccccccccccccc$	GRAVES	2006	01 _ 8300.00	KY-121	.200		FUNDING	PHASE	YEAR	AMOUNT
$ \begin{array}{cccccccccccccccccccccccccccccccccccc$						•	SPB	D	2009	\$230,00
$ \begin{array}{cccccccccccccccccccccccccccccccccccc$		2006	01 . 8300.00			Purpose and Need: RELIABILITY / RECONSTRUCTION(O)	SP	R	2011	\$480,00
Sector Sector<							SP	U	2011	\$300,00
$ \begin{array}{c} \begin{tabular}{l l l l l l l l l l l l l l l l l l l $							SP	С	2012	\$960,00
NRECKINENCE Image in the real strain st								Tota	1	\$1,970,000
$ \begin{array}{cccccccccccccccccccccccccccccccccccc$	GRAYSON	1998	04 _ 122.00	KY-737	2.000	LEITCHFIELD-HARNED ROAD; RECONSTRUCT KY 737 AT ROUGH RIVER.	FUNDING	PHASE	YEAR	AMOUNT
Purpose and Neet: RELIABILITY / RECONSTRUCTION(0) SP C JUI GRAYSON 2006 04 . 2000 04 . 2000 Parent No: Purpose and Neet: RELIABILITY / RECONSTRUCTION (06CCN) PROSE PLANE SP C 2010 GRAYSON 2006 04 . 2000 KV-29 REALIGN KV-299 WITH A NEW CONNECTOR TO KV-26 AT SMITTY CITY. (04CCN) PLANE PLANE YEAR 2010 Total GRAYSON 2006 04 . 8201.00 KV-29 REALIGN KV-299 WITH A NEW CONNECTOR TO KV-26 AT SMITTY CITY. (04CCN) PLANE YEAR 2010 904 04 . 8201.00 KV-29 REALIGN KV-299 WITH A NEW CONNECTOR TO KV-26 AT SMITTY CITY. (04CCN) PLANE YEAR 2010 904 04 . 8201.00 KV-29 REALIGN KV-299 WITH A NEW CONNECTOR TO KV-26 AT SMITTY CITY. (04CCN) PLANE YEAR 2010 904 04 . 8201.00 KV-49 WIDEP PORTIONS OF US 42 FROM LEITCHPIELD TO CLARKSON.080CCN) PLANE YEAR 7100 Total 9008 04 . 8502.00 WK-9001 <	BRECKINRIDGE		Parent No.:			•	SP	U	2010	\$330,000
GRAYSON 2006 0 64 308.01 308.01 4.000 Parent No: 308.01 PESIGE FOR LETCHPELD BYPASS PRIORITY SECTION. (00CCN) Purpose and Noed: RELIABILITY / NEW ROUTE(O) FULANE SP D 2000 GRAYSON 2004 0 0 580.01 KY-259 Purpose and Noed: RELIABILITY / NEW ROUTE(O) REALIGN KY-259 WITH A NEW CONNECTOR TO KY-26 AT SMITTY CITY. (04CCN) FUNDING		1998	04 _ 122.00			-	SP	С	2011	\$8,190,00
Outcome Description Description Text Text 206 04 .308.01 Purpose and Need: RELIABILITY / NEW ROUTE(O) SP D 2010 GRAYSON 206 04 .800.00 KY-259 REALIGN KY-259 WITH A NEW CONNECTOR TO KY-256 AT SMITTY CITY. (04CCN) FUNDING PHASE YEAR Parent No: Parent No: Milepoints: From: To: To: SP 0 2010 204 04 .8201.00 KY-259 REALIGN KY-259 WITH A NEW CONNECTOR TO KY-256 AT SMITTY CITY. (04CCN) FUNDING PHASE YEAR 204 03 .8201.00 KY-259 REALIGN KY-259 WITH A NEW CONNECTOR TO KY-256 AT SMITTY CITY. (04CCN) FUNDING PHASE YEAR 204 03 .821.00 WIDEN PORTIONS OF US-62 FROM LEITCHFIELD TO CLARKSON. (08CCN) FUNDING PHASE YEAR 208 04 .890.200 US-62 Purpose and Need: RELIABILITY / MINOR WIDENING(O) Toial GRAYSON 206 04 .890.200 WVS-9001 PAVEMENT REHABLITATION ON THE WESTERN KENTUCKY PARKWAY. (08CCN) <td< td=""><td></td><td></td><td></td><td></td><td></td><td>Purpose and Need: RELIABILITY / RECONSTRUCTION(O)</td><td></td><td>Tota</td><td>1</td><td>\$8,520,000</td></td<>						Purpose and Need: RELIABILITY / RECONSTRUCTION(O)		Tota	1	\$8,520,000
Parent No: 2006Parent No: Parent No: 2014Milepoints: From: TotalTe: TotalGRAYSON2014 Parent No: 201464 . \$201.00 Parent No: 2014KY-259 Parent No: Parent No: 2014REALIGN KY-259 WTHI A NEW CONNECTOR TO KY-226 AT SMITTY CITY. (04CCN) Milepoints: From: To:FUNDING PARENT REALIABILITY / NEW ROUTE(0)FUNDING PARENT REALIABILITY / NEW ROUTE(0)GRAYSON200404 . \$201.00 Parent No: 200804 . \$802.00WASSONWillepoints: From: Parent No: Parent No: Parent No: 2008WASSONUS-62 Parent No: Parent No: 	GRAYSON	2006	04 _ 308.01		4.000	DESIGN FOR LEITCHFIELD BYPASS PRIORITY SECTION. (06CCN)	FUNDING	PHASE	YEAR	AMOUNT
206 04 5 386.01 Purpose and Need: RELIABILITY / NEW ROUTE(0) Total GRAYSON 204 04 5 201.00 KV-259 REALIGN KY-259 WITH A NEW CONNECTOR TO KY-226 AT SMITTY CITY. (04CCN) FINDING FILSDING VEAR Purpose and Need: RELIABILITY / RECONSTRUCTION(O) Purpose and Need: RELIABILITY / RECONSTRUCTION(O) SP R 200 SP R 2010 SP C 2010 Purpose and Need: RELIABILITY / RECONSTRUCTION(O) Purpose and Need: RELIABILITY / RECONSTRUCTION(O) SP R 2010 SP R S02.00 US-62 WIDEN PORTIONS OF US-62 FROM LEITCHFIELD TO CLARKSON. (08CCN) FINDING FILSDING F						Milepoints: From: To:	SP	D	2010	\$1,560,000
Parent No.:		2006	04 . 308.01			Purpose and Need: RELIABILITY / NEW ROUTE(O)				\$1,560,000
Data and percent No: Description Parent No: Description Parent No: State Provide State View Parent No: GRAYSON 2068 04 . \$802.00 US-62 WIDEN PORTIONS OF US-62 FROM LEITCHIFIELD TO CLARKSON, (08CCN) Provide State Parent No: Total GRAYSON 2008 04 . \$802.00 US-62 WIDEN PORTIONS OF US-62 FROM LEITCHIFIELD TO CLARKSON, (08CCN) Provide State Parent No: 2008 04 . \$802.00 US-62 WIDEN PORTIONS OF US-62 FROM LEITCHIFIELD TO CLARKSON, (08CCN) Provide State Parent No: 2008 04 . \$802.00 US-62 WIDEN PORTIONS OF US-63 FROM LEITCHIFIELD TO CLARKSON, (08CCN) Provide State Parent No: 2008 04 . \$802.00 Parent No: Milepoints: From: To: Total Total GRAYSON 2008 04 . \$802.00 Parent No: Total Provide State Total GRAYSON 2008 04 . \$802.00 Parent No: Total Provide State Total GREEN 2006 08 . 128.11 KY-61 S100 COLUMBIA TO GREENSBURG PRIORITY				KV 250		REALION W. 250 WITH A NEW CONNECTOR TO W. 247 AT CMITTY CITY (MCCN)		DUAGE	VEAD	
204 0.3 \$201.00 Milepoints: From: 1c: 1c: </td <td rowspan="2">GRAYSON</td> <td>2004</td> <td></td> <td>K1-259</td> <td></td> <td>REALIGN KY-239 WITH A NEW CONNECTOR TO KY-226 AT SMITTY CITY. (04CCN)</td> <td></td> <td></td> <td></td> <td>AMOUNT</td>	GRAYSON	2004		K1-259		REALIGN KY-239 WITH A NEW CONNECTOR TO KY-226 AT SMITTY CITY. (04CCN)				AMOUNT
$ \begin{array}{cccccccccccccccccccccccccccccccccccc$		2004								\$1,110,000
$ \frac{1}{10000000000000000000000000000000000$		2004	03 . 8201.00			Purpose and Need: RELIABILITY / RECONSTRUCTION(O)				\$190,000
$ \begin{array}{c} GRAYSON \\ 2008 \\ 04 \\ 08 \\ 04 \\ 08 \\ 04 \\ 08 \\ 04 \\ 08 \\ 04 \\ 08 \\ 04 \\ 08 \\ 08$							SP			\$3,600,000
OWN HOW OWN WE -900 WE -9001 Purpose and Need: RELIABILITY / MINOR WIDENING(O) Nume STP C 2010 GRAYSON 2008 04 . 8502.00 WK-9001 PAVEMENT REHABILITATION ON THE WESTERN KENTUCKY PARKWAY. (08CCN) FUNDING PHASE YEAR GRAYSON 2008 04 . 8502.00 WK-9001 PAVEMENT REHABILITATION ON THE WESTERN KENTUCKY PARKWAY. (08CCN) FUNDING PHASE YEAR GREEN 2008 04 . 8503.00 WK-9001 PAVEMENT REHABILITATION ON THE WESTERN KENTUCKY PARKWAY. (08CCN) FUNDING PHASE YEAR GREEN 2008 04 . 8503.00 WK-9001 PAVEMENT REHABILITY / PAVEMENT REHAB-PRK(P) FUNDING PHASE YEAR GREEN 2006 08 . 128.11 KY-61 5.100 COLUMBIA TO GREENSBURG PRIORITY SECTION IB; KY-61 FROM KY-487 AT GRESHAM, NV TO 5000'SE OF US-68 IN GREENSBURG. (2005HPF- KY161). (2006BOPC) PHASE YEAR 2004 08 . 128.02 Milepoints: From: To: Purpose and Need: RELIABILITY / RECONSTRUCTION(O) SP C 2010 SP U 2010 SP C 2013 Total								10ta		\$4,900,000
2008 04 8502.00 Purpose and Need: RELIABILITY / MINOR WIDENING(0) SIP C 2000 GRAYSON 2008 04 . 8503.00 WK-9001 PAVEMENT REHABILITATION ON THE WESTERN KENTUCKY PARKWAY. (08CCN) FUNDING PHASE YEAR GRAYSON 2008 04 . 8503.00 WK-9001 PAVEMENT REHABILITATION ON THE WESTERN KENTUCKY PARKWAY. (08CCN) FUNDING PHASE YEAR GREEN 2006 08 . 128.11 KY-61 5.100 COLUMBIA TO GREENSBURG PRIORITY SECTION 1B; KY-61 FROM KY-487 AT FUNDING PHASE YEAR GREEN 2006 08 . 128.02 KY-61 5.100 COLUMBIA TO GREENSBURG PRIORITY SECTION 1B; KY-61 FROM KY-487 AT FUNDING PHASE YEAR Parent No.: 2004 08 . 128.02 COLUMBIA TO GREENSBURG PRIORITY SECTION 1B; KY-61 FROM KY-487 AT FUNDING PHASE YEAR Parent No.: 2004 08 . 128.02 COLUMBIA TO GREENSBURG PRIORITY SECTION 1B; KY-61 FROM KY-487 AT FUNDING PHASE YEAR GREEN 2004 08 . 128.02 SI COLUMBIA TO GREENSBURG NO SEGO US-68 IN GREENSBURG. (2005HPP-KY125)(2005HPP-KY125)(2005HP	GRAYSON	2008		US-62			FUNDING		YEAR	AMOUNT
GRAYSON 2008 04 . 8503.00 WK-9001 PAVEMENT REHABILITATION ON THE WESTERN KENTUCKY PARKWAY. (08CCN) FUNDING PHASE YEAR GRAYSON 2008 04 . 8503.00 WK-9001 PAVEMENT REHABILITATION ON THE WESTERN KENTUCKY PARKWAY. (08CCN) FS C 2009 2008 04 . 8503.00 WK-9001 PAVEMENT REHABILITATION ON THE WESTERN KENTUCKY PARKWAY. (08CCN) FS C 2009 2008 04 . 8503.00 WK-9001 PAVEMENT REHABILITATION ON THE WESTERN KENTUCKY PARKWAY. (08CCN) FS C 2009 GREEN 2006 08 . 128.11 KY-61 5.100 COLUMBIA TO GREENSBURG PRIORITY SECTION 1B; KY-61 FROM KY-487 AT GREENSBURG. (2005HPP-KY 125)(2005HPP-KY 125)(2005HPP		2000				•	STP	С	2010	\$1,500,000
All Point 100 of 1 000000 parent No.: Parent No.: Milepoints: From: To: From: To: FS C 2009 GREEN 2006 08 . 128.11 KY-61 5.100 COLUMBIA TO GREENSBURG PRIORITY SECTION 1B; KY-61 FROM KY-487 AT FUNDING PHASE YEAR GREEN 2006 08 . 128.11 KY-61 5.100 COLUMBIA TO GREENSBURG PRIORITY SECTION 1B; KY-61 FROM KY-487 AT FUNDING PHASE YEAR Milepoints: From: To: GRESHAM, NW TO 5000'SE OF US-68 IN GREENSBURG. (2005HPP-KY125)(2005HPP-KY125		2008	04 _ 8502.00					Tota	1	\$1,500,000
Index.Not. Purpose and Need: RELIABILITY / PAVEMENT REHAB-PRK(P) FS C 2005 GREEN 2006 08 128.11 KY-61 5.100 COLUMBIA TO GREENSBURG PRIORITY SECTION 1B; KY-61 FROM KY-487 AT FUNDING PHASE YEAR GREEN 2004 08 128.02 C COLUMBIA TO GREENSBURG PRIORITY SECTION 1B; KY-61 FROM KY-487 AT FUNDING PHASE YEAR Milepoints: From: To: To: SP U 2010 2004 08 128.02 Milepoints: From: To: SP U 2010 GREEN 2008 08 8500.00 US-68 REDSIGN THE "S CURVE" ON US-68 BETWEEN GREENSBURG AND EDMONTON. FUNDING PHASE YEAR GREEN 2008 08 8500.00 US-68 REDSIGN THE "S CURVE" ON US-68 BETWEEN GREENSBURG AND EDMONTON. FUNDING PHASE YEAR GREEN 2008 08 8500.00 US-68 REDSIGN THE "S CURVE" ON US-68 BETWEEN GREENSBURG AND EDMONTON. FUNDING PHASE YEAR GREEN 2008 8 \$500.00 Wilepoints: From: To: To: YEAR </td <td>GRAYSON</td> <td>2008</td> <td>04 _ 8503.00</td> <td>WK-9001</td> <td></td> <td>PAVEMENT REHABILITATION ON THE WESTERN KENTUCKY PARKWAY. (08CCN)</td> <td>FUNDING</td> <td>PHASE</td> <td>YEAR</td> <td>AMOUNT</td>	GRAYSON	2008	04 _ 8503.00	WK-9001		PAVEMENT REHABILITATION ON THE WESTERN KENTUCKY PARKWAY. (08CCN)	FUNDING	PHASE	YEAR	AMOUNT
2008 04 8503.00 Purpose and Need: RELIABILITY / PAVEMENT REHAB-PRK(P) Total GREEN 2006 08 128.11 KY-61 5.100 COLUMBIA TO GREENSBURG PRIORITY SECTION 1B; KY-61 FROM KY-487 AT GRESHAM, NW TO 5000' SE OF US-68 IN GREENSBURG. (2005HPP-KY125)(2005HPP- KY161), (2006BOPC) FUNDING PHASE YEAR 2004 08 128.02 Milepoints: From: To: To: To: GREEN 2008 8 5.000 US-68 REDSIGN THE "S CURVE" ON US-68 BETWEEN GREENSBURG AND EDMONTON. (08CCN) FUNDING PHASE YEAR GREEN 2008 8 8500.00 US-68 REDSIGN THE "S CURVE" ON US-68 BETWEEN GREENSBURG AND EDMONTON. (08CCN) FUNDING PHASE YEAR GREEN 2008 8500.00 US-68 REDSIGN THE "S CURVE" ON US-68 BETWEEN GREENSBURG AND EDMONTON. (08CCN) FUNDING PHASE YEAR Milepoints: From: To: To: Total Total			Parent No.:			Milepoints: From: To:	FS	С	2009	\$1,100,000
GRESHAM, NW TO 5000' SE OF US-68 GRESHAM, NW TO 5000' SE OF US-68 IN GREENSBURG. (2005HPP-KY125)(2005HPP- KY161), (2006BOPC) HPP R 2008 2004 08 - 128.02 Milepoints: From: To: Purpose and Need: RELIABILITY / RECONSTRUCTION(O) SP U 2010 GREEN 2008 08 - 8500.00 US-68 REDSIGN THE "S CURVE" ON US-68 BETWEEN GREENSBURG AND EDMONTON. (08CCN) FUNDING FUNDING PHASE YEAR 2008 08 - 8500.00 US-68 REDSIGN THE "S CURVE" ON US-68 BETWEEN GREENSBURG AND EDMONTON. (08CCN) FUNDING PHASE YEAR 2008 08 - 8500.00 Milepoints: From: To: To: SPB C 2009		2008	04 _ 8503.00			Purpose and Need: RELIABILITY / PAVEMENT REHAB-PRK(P)				\$1,100,000
GRESHAM, NW TO 5000' SE OF US-68 GRESHAM, NW TO 5000' SE OF US-68 IN GREENSBURG. (2005HPP-KY125)(2005HPP- KY161), (2006BOPC) HPP R 2008 2004 08 - 128.02 Milepoints: From: To: Purpose and Need: RELIABILITY / RECONSTRUCTION(O) SP U 2010 GREEN 2008 08 - 8500.00 US-68 REDSIGN THE "S CURVE" ON US-68 BETWEEN GREENSBURG AND EDMONTON. (08CCN) FUNDING FUNDING PHASE YEAR 2008 08 - 8500.00 US-68 REDSIGN THE "S CURVE" ON US-68 BETWEEN GREENSBURG AND EDMONTON. (08CCN) FUNDING PHASE YEAR 2008 08 - 8500.00 Milepoints: From: To: To: SPB C 2009	CREEN	2007	00 130 11	KV-61	5 100	COLUMBIA TO ODFENSBUIDO PDIODITY SECTION 18- KV.61 EDOM KV.487 AT	FUNDING	DUASE	VEAD	AMOUNT
2004 08 128.02 Image: From: To: Milepoints: From: To: Purpose and Need: RELIABILITY / RECONSTRUCTION(O) SP U 2010 GREEN 2008 08 8500.00 US-68 REDSIGN THE "S CURVE" ON US-68 BETWEEN GREENSBURG AND EDMONTON. (08CCN) FUNDING PHASE YEAR 2008 08 8500.00 US-68 REDSIGN THE "S CURVE" ON US-68 BETWEEN GREENSBURG AND EDMONTON. (08CCN) FUNDING PHASE YEAR 2008 08 8500.00 Milepoints: From: To: To: SPB C 2009	UREI	2000			01200	GRESHAM, NW TO 5000' SE OF US-68 IN GREENSBURG. (2005HPP-KY125)(2005HPP-				
GREEN 2008 08 - 8500.00 US-68 REDSIGN THE "S CURVE" ON US-68 BETWEEN GREENSBURG AND EDMONTON. Parent No.: 2008 08 - 8500.00 US-68 REDSIGN THE "S CURVE" ON US-68 BETWEEN GREENSBURG AND EDMONTON. Parent No.: 2008 08 - 8500.00 US-68 REDSIGN THE "S CURVE" ON US-68 BETWEEN GREENSBURG AND EDMONTON. Parent No.: 2008 08 - 8500.00 US-68 REDSIGN THE "S CURVE" ON US-68 BETWEEN GREENSBURG AND EDMONTON. Parent No.: 2008 08 - 8500.00 US-68 REDSIGN THE "S CURVE" ON US-68 BETWEEN GREENSBURG AND EDMONTON. Parent No.: 2008 08 - 8500.00 US-68 REDSIGN THE "S CURVE" ON US-68 BETWEEN GREENSBURG AND EDMONTON. Parent No.: 2008 08 - 8500.00 US-68 REDSIGN THE "S CURVE" ON US-68 BETWEEN GREENSBURG AND EDMONTON. Parent No.: 2008 08 - 8500.00 US-68 REDSIGN THE "S CURVE" ON US-68 BETWEEN GREENSBURG AND EDMONTON. Parent No.: Parent Parent Par		2004								\$1,318,000
GREEN 2008 08 8500.00 US-68 REDSIGN THE "S CURVE" ON US-68 BETWEEN GREENSBURG AND EDMONTON. FUNDING PHASE YEAR 2008 08 8500.00 Milepoints: From: To: To: SPB C 2009						•				\$1,090,000
Parent No.: (08CCN) SPB C 2009 2008 08 8500.00 Milepoints: From: To: SPB C 2009							SP			\$39,710,000 \$42,118,000
Parent No.: (08CCN) SPB C 2009 2008 08 8500.00 Milepoints: From: To: SPB C 2009										
Parent No.: Milepoints: From: To: SPB C 2009	GREEN	2008		US-08						AMOUNT
		2000					SPB	С	2009	\$1,500,000
Purpose and Need: RELIABILITY / DESIGN ENGINEERING(O) Total		2000	00 . 0500.00			Purpose and Need: RELIABILITY / DESIGN ENGINEERING(O)		Tota	1	\$1,500,000

COUNTY	ITEM	NO. & PARENT NO.	ROUTE	LENGTH	DESCRIPTION	FU	UND-SCHEDU	LING INFOR	MATION
GREENUP	1998	09 _ 109.00 Parent No.:	KY-8S	.600	CLEAN AND PAINT THE CARL D. PERKINS BRIDGE CARRYING KY-8S OVER THE OHIO RIVER BETWEEN SOUTH SHORE, KENTUCKY AND PORTSMOUTH, OHIO	FUNDING	PHASE	YEAR	AMOUNT
	1998	09 <u>109.00</u>			(ANTICIPATED PARTICIPATION FROM OHIO \$ 300,000) (B64) Milepoints: From:.042 To:.61 Purpose and Need: RELIABILITY / BRIDGE PAINTING(P)	SP	C Total	2010	\$2,710,000 \$2,710,000
GREENUP	1998	09 _ 132.00	КҮ-2	4.000	RECONSTRUCT KY-2 FROM MP 13.2 TO US-23 (MP 17.2)(08CCN)	FUNDING	PHASE	YEAR	AMOUNT
		Parent No.:			Milepoints: From:13.2 To: 17.188 Purpose and Need: RELIABILITY / PE & ENVIRONMENTAL(O)	SP	D	2010	\$1,500,000
	1998	09 _ 132.00			rurpose anu neeu: KELIABILITT / FE & ENVIKONMENTAL(O)		Total		\$1,500,000
GREENUP	1996	09 _ 1038.00	KY-2541	.100	MAIN STREET BR & APPRS AT LITTLE SANDY RIVER (B42) 0.20 S OF US-23 (SR=11.7)	FUNDING	PHASE	YEAR	AMOUNT
		Parent No.:			(08CCR). Milepoints: From:1.196 To: 1.296	BRX	R	2008	\$160,000
	1996	09 . 1038.00			Purpose and Need: RELIABILITY / BRIDGE REPLACEMENT(P)	BRX	U	2008	\$40,000
						BRX	С	2009	\$2,710,000
							Total		\$2,910,000
GREENUP	2004	09 _ 1059.00	KY-7	.100	REPLACE BRIDGE AND APPROACHES ON KY-7 OVER LEFT FORK BEECHY CREEK	FUNDING	PHASE	YEAR	AMOUNT
		Parent No.:			(B16) 2.5 MILES NORTH JCT. KY-827. (SR=41.0) Milepoints: From:9.837 To: 9.847	BRO	С	2009	\$280,000
	2004	09 _ 1059.00			Purpose and Need: RELIABILITY / BRIDGE REPLACEMENT(P)		Total		\$280,000
GREENUP	2004	09 _ 1060.00	KY-7	.100	REPLACE BRIDGE AND APPROACHES ON KY-7 OVER PLUM FORK (B24) 4.4 MILES	FUNDING	PHASE	YEAR	AMOUNT
		Parent No.:			NORTH JCT. KY-827. (SR=35.7)	BRO	С	2009	\$650,000
	2004	09 _ 1060.00			Milepoints: From:11.749 To: 11.753 Purpose and Need: RELIABILITY / BRIDGE REPLACEMENT(P)		Total		\$650,000
					•			•	
GREENUP	2006	09 _ 1071.00	CR-1283	.100	REPLACE BRIDGE AND APPROACHES ON CR-1283 OVER TYGARTS CREEK (C20)(08CCR).	FUNDING	PHASE	YEAR	AMOUNT
	2006	Parent No.:			Milepoints: From:7.406 To: 7.433	BRZ	D	2008	\$240,000
	2006	09 _ 1071.00			Purpose and Need: RELIABILITY / BRIDGE REPLACEMENT(P)	BRZ	R	2009	\$80,000
						BRZ	U	2009	\$40,000
						BRZ	С	2009	\$470,000
							Total		\$830,000
GREENUP	2008	09 _ 8407.00	KY-3105	.100	RECONSTRUCT FROM KY-3105 TO US-23 IN RACELAND. (08CCN)	FUNDING	PHASE	YEAR	AMOUNT
	2005	Parent No.:			Milepoints: From:0 To: .114	SPB	R	2009	\$510,000
	2008	09 _ 8407.00			Purpose and Need: RELIABILITY / SAFETY(P)	SPB	U	2009	\$175,000
						SPB	С	2009	\$1,300,000
							Total		\$1,985,000
GREENUP	2008	09 _ 8500.00	KY-7		REPAIR LANDSLIDE ON KY-7 BETWEEN MP 11.5 AND MP 11.7. (08CCN)	FUNDING	PHASE	YEAR	AMOUNT
		Parent No.:			Milepoints: From:11.5 To: 11.7	SPB	D	2009	\$175,000
	2008	09 _ 8500.00			Purpose and Need: RELIABILITY / LANDSLIDE REPAIR(P)	SPB	R	2009	\$60,000
						SPB	U	2009	\$1,000,000
						SPB	С	2009	\$50,000
							Total		\$1,285,000

FY - 2008 THRU FY - 2014

COUNTY	ITEM	NO. & PARENT NO.	ROUTE	LENGT	FY - 2008 THRU FY - 2014 H DESCRIPTION	F	JND-SCHEDU	JLING INFORM	ATION
GREENUP	2008	09 _ 8501.00	KY-7		REPAIR LANDSLIDE ON KY 7 BETWEEN MP 19.3 AND MP 19.4. (08CCN)	FUNDING	PHASE	YEAR	AMOUN
		Parent No.:			Milepoints: From:19.3 To: 19.4	SPB	D	2009	\$75,0
	2008	09 . 8501.00			Purpose and Need: RELIABILITY / LANDSLIDE REPAIR(P)	SPB	R	2009	\$25,0
						SPB	U	2009	\$200,0
						SPB	С	2009	\$75,0
							Tota	1	\$375,00
GREENUP	2008	09 _ 8509.00	KY-207		CONSTRUCT A NEW CONNECTOR ROAD CONNECTING FLATWOODS AT KY-207	FUNDING	PHASE	YEAR	AMOUN
		Parent No.:			AND KY-693 AND THE INDUSTRIAL PARKWAY CONNECTOR BETWEEN I-64 AND US-60. (08CCN)	SPB	D	2009	\$950,0
	2008	09 _ 8509.00			Milepoints: From: To: Purpose and Need: RELIABILITY / NEW ROUTE(O)		Tota	1	\$950,0
HANCOCK	1009	02 125.00	US-60	6.500	WIDEN US-60 TO 4-LANES NEAR HAWESVILLE TO LEWISPORT. (08CCR)	FUNDING	PHASE	YEAR	AMOUN
HANCOCK	1998	02 _ 125.00 Parent No.:	05-00	0.200	Milepoints: From:1.9 To: 10.2				
	1998	02 . 125.00			Purpose and Need: RELIABILITY / MAJOR WIDENING(O)	SPB	D	2009	\$1,000,0
	1570						Tota	1	\$1,000,0
HANCOCK	2000	02 _ 133.00	KY-69	.500	HAWESVILLE, KY - TELL CITY, IN. BRIDGE OVER THE OHIO RIVER (B43); JOINT	FUNDING	PHASE	YEAR	AMOUN
		Parent No.:			PROJECT WITH INDIANA TO PAINT THIS BRIDGE. Milepoints: From:13.622 To: 14.135	SP	С	2010	\$3,120,0
	2000	02 _ 133.00			Purpose and Need: RELIABILITY / BRIDGE PAINTING(P)		Tota	1	\$3,120,0
HANCOCK	2006	02 _ 197.00	KY-69		IMPROVE CONNECTION BETWEEN US-60 AND CANNELTON DAM APPROACH.	FUNDING	PHASE	YEAR	AMOU
HANCOCK	2000	Parent No.:			(06CCR)(08CCR)	SPB	R	2009	\$1,770,
	2006				Milepoints: From: To: Purpose and Need: RELIABILITY / RECONSTRUCTION(O)	SPB	K U	2009	\$1,770,
					rupose and Need, KELIADILITT / KECONSTRUCTION(O)	SP	c	2005	\$700, \$4,500,
						51	Tota		\$7,030,
HARDIN	2006	04 _ 20.01	I-65		IMPROVE THE SAFETY AND INCREASE THE CAPACITY OF THE I-65/KY-222	FUNDING	PHASE	YEAR	AMOU
HARDIN	2000	04 _ 20.01 Parent No.:	1 00		INTERCHANGE BASED ON EXISTING AND FUTURE NEEDS OF THE AREA.	NH	R	2008	
	2002	04 . 20.00			(2006BOPC)(08CCR) Milepoints: From:85.313 To: 86.064	NH	к U	2008	\$3,970, \$920,
					Purpose and Need: RELIABILITY / I-CHANGE RECONST(O)	NH	C C	2008	\$920, \$43,870,
						111	Tota		\$48,760,
HARDIN	2008	04 152.00	KY-251	5.300	KY-251; FROM RING ROAD TO KY-313. (BRAC)	FUNDING	PHASE	YEAR	AMOU
UARDIN	2008	04 _ 153.00 Parent No.:		2.000	Milepoints: From:2.722 To: 8.019	SP	P	2010	
	2008	04 <u>153.00</u>			Purpose and Need: RELIABILITY / SCOPING STUDY(O)	SP			\$600,
		-					Tota	1	\$600,
HARDIN	2008	04 _ 153.01	KY-251	3.600	KY-251; FROM RING ROAD TO KY-434. (BRAC)	FUNDING	PHASE	YEAR	AMOU
		Parent No.:			Milepoints: From:2.722 To: 6.326	SP	D	2012	\$3,100,
	2008	04 _ 153.00			Purpose and Need: RELIABILITY / PHASE I DESIGN(O)		Tota	1	\$3,100,
HARDIN	2008	04 _ 153.05	KY-251	1.700	KY-251; FROM KY-434 TO KY-313. (BRAC)	FUNDING	PHASE	YEAR	AMOU
		Parent No.:			Milepoints: From:6.326 To: 8.019	SP	D	2012	\$1,500
	2008	04 _ 153.00			Purpose and Need: RELIABILITY / PHASE I DESIGN(O)		Tota		\$1,500

COUNTY	ITEM NO. & PARENT NO.	ROUTE	LENGT	H DESCRIPTION	FU	JND-SCHEDU	ULING INFORM	IATION
HARDIN	2008 04 _ 154.00	US-31W		OPERATIONAL IMPROVEMENTS ON US-31W TO IMPROVE TRAFFIC FLOW. (BRAC)	FUNDING	PHASE	YEAR	AMOUNT
	Parent No.: 2008 04 . 154.00			Milepoints: From: To: Purpose and Need: RELIABILITY / CONGESTION MITIGTN(O)	SP	C Tota	2010 I	\$1,700,000 \$1,700,000
HARDIN	1996 04 <u>1</u> 90.00	US-31W	.700	WIDEN FR KY-251 TO KY-1357 IN E-TOWN. (R-04DEOB)	FUNDING	PHASE	YEAR	AMOUNT
	Parent No.:			Milepoints: From:16.943 To: 17.677 Purpose and Need: RELIABILITY / MAJOR WIDENING(O)	SP	R	2010	\$5,790,000
	1996 04 . 190.00			r urpose and Aceu, KELIADILITT / MAJOK WIDEALING(O)		Tota	d	\$5,790,000
HARDIN	2000 04 _ 286.10	I-65	.100	1-65 SOUTHBOUND PORT OF ENTRY FOR A COMMERCIAL VEHICLE MONITORING	FUNDING	PHASE	YEAR	AMOUNT
	Parent No.:			STATION. Milepoints: From:81.95 To: 82.05	IM	D	2009	\$370,000
	1996 04 _ 286.00			Purpose and Need: RELIABILITY / WEIGH STA REHAB(P)	IM	R	2010	\$90,000
					IM	U	2010	\$110,000
					IM	С	2011	\$9,570,000
						Tota	վ	\$10,140,000
HARDIN	2000 04 _ 297.21	KY-313	1.800	KY 313 EXTENSION FROM KY 1500 TO ROLLING HILLS DRIVE WITH A	FUNDING	PHASE	YEAR	AMOUNT
MEADE	Parent No.:			TEMPORARY KY 144 CONNECTION. (SECTION 1) (2006BOPC)(BRAC)(08CCR) Milepoints: From: To:	SPB	R	2009	\$4,970,000
	2000 04 . 297.20			Milepoints: From: To:	SPB	U	2009	\$490,000
				Purpose and Need: RELIABILITY / NEW ROUTE(O)	SP	С	2011	\$7,320,000
						Tota	d	\$12,780,000
HARDIN	2004 04 _ 900.00	KY-144	.300	HORIZONTAL AND VERTICAL REALIGNMENT ON KY-144 JUST WEST OF KY-1500	FUNDING	PHASE	YEAR	AMOUNT
	Parent No.:			IN VINE GROVE. (2004BOPC)(08CCR) Milepoints: From:.8 To: 1.1	HES	R	2008	\$160,000
	2004 99 354.07			Purpose and Need: SAFETY / SAFETY-HAZARD ELIM(P)	HES	U	2008	\$60,000
					FS	С	2009	\$780,000
						Tota	d	\$1,000,000
HARDIN	2004 04 _ 903.00	KY-220	.100	REALIGN KY-220 AT SOUTHEAST INTERSECTION OF KY-1600 IN RINEYVILLE.	FUNDING	PHASE	YEAR	AMOUNT
	Parent No.:			(08CCR) Milepoints: From:13.228 To: 13.328	HES	R	2008	\$80,000
	2004 04 . 903.00			Purpose and Need: SAFETY / SAFETY-HAZARD ELIM(P)	HES	U	2008	\$160,000
					FS	С	2009	\$550,000
						Tota	d	\$790,000
HARDIN	2004 04 _ 904.00	US-31W	.100	SAFETY IMPROVEMENTS ON US-31W AT RING ROAD (KY-3005) IN	FUNDING	PHASE	YEAR	AMOUNT
	Parent No.:			ELIZABETHTOWN. (2004BOPC)(08CCN) Milepoints: From:19.428 To: 19.528	FS	С	2009	\$225,000
	2004 99 354.08			Purpose and Need: SAFETY / SAFETY-HAZARD ELIM(P)		Tota	ıl	\$225,000
HARDIN	1998 04 _ 7010.50	KY-3005	1.000	EXTEND RING ROAD (KY 3005) FROM GAITHER STATION ROAD TO THE WESTERN	FUNDING	PHASE	YEAR	AMOUNT
	Parent No.:			KENTUCKY PARKWAY. (2006BOPC)(08CCR)	SPB	C	2009	\$15,800,000
	1998 04 . 7010.00			Milepoints: From: To: Purpose and Need: NEW ROUTES / NEW ROUTE(O)	51.0	Tota		
1						100	u	\$15,800,000

FY - 2008 THRU FY - 2014

COUNTY	ITEM NO.	& PARENT NO.	ROUTE	LENGTH	DESCRIPTION	F	UND-SCHED	ULING INFORM	ATION
HARDIN	1998 04	- 7020.00	KY-1600	.200	RELOCATE INTERSECTION OF WOODLAND DRIVE AT US-31W. (CITY OF E-TOWN RESPONSIBLE FOR ALL PHASES) (KYTC TO PROVIDE A TOTAL OF \$510,000 AS PER	FUNDING	PHASE	YEAR	AMOUNT
	Pa 1998 04	rent No.: - 7020.00			AGREEMENT) (98CCN)(06CCR)(REMAINING FUNDS FOR AGREEMENT) Milepoints: From:0 To: .2	SP	C Tota	2010 al	\$340,000 \$340,000
					Purpose and Need: SAFETY / SAFETY(P)				
HARDIN	1998 04	_ 7030.00	KY-251		EXTEND MILES STREET FROM PEAR ORCHARD TO RING ROAD. (98CCN)	FUNDING	PHASE	YEAR	AMOUNT
	Pa 1998 04	rent No.: 7030.00			Milepoints: From:1.185 To: 2.722 Purpose and Need: RELIABILITY / RECONSTRUCTION(O)	SP	С	2010	\$9,000,000
	1998 04	- 7030.00			Far manual ()		Tota	al	\$9,000,000
HARDIN	2004 04	8103.10	-		NEW CONNECTOR ROAD SECTION 1: FROM E'TOWN BYPASS TO RING ROAD	FUNDING	PHASE	YEAR	AMOUNT
		rent No.:			INCLUDING INTERCHANGE WITH E'TOWN BYPASS. (04CCR)(2004BOPC)(BRAC) Milepoints: From: To:	SP	R	2010	\$3,730,000
	2002 04	. 8103.00			Purpose and Need: RELIABILITY / NEW ROUTE(O)	SP	U	2010	\$1,040,000
						SP	С	2012	\$22,500,000
							Tota	al	\$27,270,000
HARDIN	2004 04	_ 8103.20	-		NEW CONNECTOR ROAD SECTION 2: FROM RING ROAD TO CECILLIANA DRIVE.	FUNDING	PHASE	YEAR	AMOUNT
		rent No.:			(BRAC) Milepoints: From: To:	SP	R	2010	\$12,130,000
	2002 04	_ 8103.00			Purpose and Need: RELIABILITY / NEW ROUTE(O)	SP	U	2010	\$1,470,000
						SP	С	2012	\$7,610,000
							Tota	al	\$21,210,000
HARDIN	2004 04	_ 8103.30	-		NEW CONNECTOR ROAD SECTION 3: FROM CECILLIANA DRIVE TO KY-220.	FUNDING	PHASE	YEAR	AMOUNT
		rent No.:			(BRAC) Milepoints: From: To:	SP	R	2010	\$5,790,000
	2002 04	. 8103.00			Purpose and Need: RELIABILITY / NEW ROUTE(O)	SP	U	2010	\$400,000
						SP	С	2012	\$14,600,000
							Tota	al	\$20,790,000
HARDIN	2004 04	_ 8103.40	-		NEW CONNECTOR ROAD SECTION 4: FROM KY-220 TO KY-313, (BRAC)	FUNDING	PHASE	YEAR	AMOUNT
		rent No.:			Milepoints: From: To:	SP	R	2010	\$4,260,000
	2002 04	8103.00			Purpose and Need: RELIABILITY / NEW ROUTE(O)	SP	U	2010	\$360,000
						SP	С	2012	\$21,520,000
							Tota	al	\$26,140,000
HARDIN	2008 04	8103.50	-		NEW CONNECTOR FROM VETERAN'S PKWY (KY 1646) TO KY-313. (BRAC)	FUNDING	PHASE	YEAR	AMOUNT
		rent No.:			Milepoints: From: To:	SP	D	2010	\$1,500,000
	2008 04	. 8103.50			Purpose and Need: RELIABILITY / NEW ROUTE(O)	SP	R	2010	\$2,700,000
						SP	U	2010	\$600,000
						SP	С	2012	\$11,000,000
							Tota	al	\$15,800,000

COUNTY	ITEM	NO. & PARENT NO.	ROUTE	LENGTH	DESCRIPTION	FU	UND-SCHEDUI	LING INFOR	MATION
HARDIN	2006	04 _ 8310.00	KY-720	.200	RECONSTRUCT/IMPROVE CURVE ON KY-720 AT HORSE SHOE BEND ROAD.	FUNDING	PHASE	YEAR	AMOUNT
		Parent No.:			(06CCN) Milepoints: From:10.4 To: 10.6	SP	R	2010	\$350,000
	2006	04 . 8310.00			Purpose and Need: RELIABILITY / RECONSTRUCTION(O)	SP	U	2010	\$80,000
						SP	С	2010	\$350,000
							Total		\$780,000
HARDIN	2008	04 _ 8500.00	-		NORTH WILSON ROAD DESIGN (BRAC). (08CCN)	FUNDING	PHASE	YEAR	AMOUNT
		Parent No.:			Milepoints: From: To:	SP	D	2010	\$700,000
	2008	04 _ 8500.00			Purpose and Need: RELIABILITY / DESIGN ENGINEERING(O)	SP	С	2010	\$3,200,000
							Total		\$3,900,000
HARLAN	2006	11 _ 149.00	KY-1926		KINGDOM COME STATE PARK ACCESS ROAD. (08CCR)	FUNDING	PHASE	YEAR	AMOUNT
HARLAN	2006	11 _ 149.00 Parent No.:	11-1/20		Milepoints: From:0 To: .284				
	2006	11 . 149.00			Purpose and Need: SAFETY / SAFETY(P)	SPB	R	2009	\$90,000
	2000					SPB SP	U C	2009 2011	\$210,000 \$3,200,000
						SP		2011	
							Total		\$3,500,000
HARLAN	2006	11 _ 269.10	US-421	3.800	HARLAN-VA. STATE LINE; RESCOPE US-421 FROM BARN BRANCH TO VIRGINIA	FUNDING	PHASE	YEAR	AMOUNT
		Parent No.:			STATE LINE.(08CCR) Milepoints: From:0 To: 3.832	SP	D	2010	\$520,000
	1996	11 _ 269.00			Purpose and Need: RELIABILITY / MAJOR WIDENING(O)	SP	С	2011	\$36,000,000
							Total		\$36,520,000
HARLAN	2002	11 _ 1058.00	KY-219	.100	REPLACE BRIDGE OVER WALLINS CREEK (B45) 2.0MI S OF JCT. KY-2007. (SR=6.0)	FUNDING	PHASE	YEAR	AMOUNT
		Parent No.:			Milepoints: From:2.489 To: 2.508	BRX	С	2008	\$690,000
	2002	11 . 1058.00			Purpose and Need: RELIABILITY / BRIDGE REPLACEMENT(P)		Total		\$690,000
			1717 413	100					
HARLAN	2002	11 _ 1061.00	KY-413	.100	REPLACE BRIDGE OVER CUMBERLAND RIVER (B89) 0.1MI N JCT. KY-840. (SR=27.3) Milepoints: From:.027 To:.071	FUNDING	PHASE	YEAR	AMOUNT
	2002	Parent No.: 11 . 1061.00			Purpose and Need: RELIABILITY / BRIDGE REPLACEMENT(P)	BRX	R	2008	\$80,000
	2002	11 . 1001.00			•	BRX	U	2008	\$160,000
						BRX	С	2009	\$1,090,000
							Total		\$1,330,000
HARLAN	2002	11 _ 1062.00	KY-1780	.100	REPLACE BRIDGE OVER SALT TRACE BRANCH (B157) 1.0MI W JCT. KY-221.	FUNDING	PHASE	YEAR	AMOUNT
		Parent No.:			(SR=10.4) Milepoints: From:1.037 To: 1.042	BRX	R	2008	\$60,000
	2002	11 . 1062.00			Purpose and Need: RELIABILITY / BRIDGE REPLACEMENT(P)	BRX	U	2008	\$30,000
						BRX	С	2009	\$370,000
							Total		\$460,000
			CR-1125	.100	REPLACE BRIDGE AND APPROACHES ON CR-5125 OVER CLOVER FORK OF	THE PROPERTY OF		VEAD	
HARLAN	2004	11 _ 1064.00	CR-1125	.100	CUMBERLAND RIVER (C30). (SR=2.0)(PROJECT FUNDING CONTINGENT UPON	FUNDING	PHASE	YEAR	AMOUNT
	2004	Parent No.: 11 . 1064.00			BRIDGE POSTING COMPLIANCE)	BRZ	D	2008	\$210,000
	2004				Milepoints: From:.003 To:.022 Purpose and Need: RELIABILITY / BRIDGE REPLACEMENT(P)	BRZ	R	2009	\$210,000
					- a pose and room REDEFIDILITY / DRIDGE REFERENCE (1)	BRZ	U	2009	\$110,000
						BRZ	С	2011	\$740,000
							Total		\$1,270,000

COUNTY	ITEM	NO. & PARENT NO.	ROUTE	LENGT	H DESCRIPTION	FU	IND-SCHEDU	JLING INFORMA	TION
HARLAN	2004	11 _ 1065.00	PR-1000	.100	REPLACE BRIDGE AND APPROACHES ON CR-1123 OVER CLOVER FORK OF CUMBERLAND RIVER (C29). (SR=3.0)(PROJECT FUNDING CONTINGENT UPON	FUNDING	PHASE	YEAR	AMOUN
		Parent No.:			BRIDGE POSTING COMPLIANCE)	BRZ	D	2008	\$260,00
	2004	11 . 1065.00			Milepoints: From:.016 To:.035	BRZ	R	2009	\$320,00
					Purpose and Need: RELIABILITY / BRIDGE REPLACEMENT(P)	BRZ	U	2009	\$160,00
						BRZ	С	2011	\$1,020,00
							Tota	1	\$1,760,000
HARLAN	2008	11 _ 1074.00	KY-3459	.100	REPLACE BRIDGE AND APPROACHES ON KY-3459 OVER MARTINS FORK	FUNDING	PHASE	YEAR	AMOUNT
		Parent No.:			CUMBERLAND RIVER (B143) 0.1 MILE WEST JCT. US-421 NEAR DRESSEN. (SR=14.6) Milepoints: From:.059 To: .095	BRX	D	2010	\$275,00
	2008	11 _ 1074.00			Purpose and Need: SAFETY / BRIDGE REPLACEMENT(P)	BRX	R	2012	\$250,00
						BRX	U	2012	\$150,00
						BRX	С	2014	\$445,00
							Tota	1	\$1,120,000
HARLAN	2008	11 _ 8510.00	CR-1336		RECONSTRUCT LOW WATER BRIDGE OVER POOR FORK CUMBERLAND RIVER	FUNDING	PHASE	YEAR	AMOUNT
	2008	Parent No.:			ON CR 1336 JUST SOUTH OF JCT. US-119 NORTHEAST OF HARLAN. (08CCN)	SPB	C	2009	\$500,00
	2008	11 . 8510.00			Milepoints: From:0 To: .065	SPB			
					Purpose and Need: RELIABILITY / BRIDGE REHAB(P)		Tota	1	\$500,00
HARLAN	2008	11 _ 8511.00	KY-119		MAKE VARIOUS SPOT IMPROVEMENTS ON KY-119 AND PROVIDE SUFFICIENT	FUNDING	PHASE	YEAR	AMOUNT
		Parent No.:			PASSING BAY LANES TO IMPROVE TRAFFIC FLOW. (08CCN) Milepoints: From: To:	SPB	С	2009	\$3,000,00
	2008	11 . 8511.00			Purpose and Need: / MINOR WIDENING(O)		Tota	ı	\$3,000,000
HARRISON	2004	06 _ 119.20	US-27	4.100	PARIS-COVINGTON; WEST US27 CYNTHIANA BYPASS SECTION 1; FROM SOUTH	FUNDING	PHASE	YEAR	AMOUNT
IIAKKISON	2004	Parent No.:	00 21		US-27 TO NORTH US-27, EXCLUDING BRIDGE OVER LICKING RIVER. (2004BOPC)				
	1996	06 _ 119.02				SP	С	2010	\$21,350,000
	1,7,0				Milepoints: From: To: Purpose and Need: RELIABILITY / BYPASS(O)		Tota	1	\$21,350,000
HARRISON	2006	06 _ 119.51	US-27	.170	PARIS-COVINGTON; WEST US27 CYNTHIANA BYPASS SECTION 2; BRIDGE	FUNDING	PHASE	YEAR	AMOUNT
		Parent No.:			CONSTRUCTION AT LICKING RIVER. (2004BOPC)	SP	С	2010	\$6,240,00
	2004	06 . 119.50			Milepoints: From: To: Purpose and Need: RELIABILITY / NEW ROUTE(O)		Tota	ı	\$6,240,000
HARRISON	2002	06 _ 1052.00	KY-356	.100	REPLACE BRIDGE OVER MILL CREEK (B30) 2.5MI W OF JCT. KY-36. (SR=33.5)	FUNDING	PHASE	YEAR	AMOUNT
	2002	Parent No.:			Milepoints: From:12.038 To: 12.066	BRX	R	2008	\$210,00
	2002	06 . 1052.00			Purpose and Need: RELIABILITY / BRIDGE REPLACEMENT(P)	BRX	U	2008	\$160,00
						BRX	c	2008	\$100,00
						DKA	Tota		\$1,350,00
	2002	0/ 1052.00	US-27	.100	REPLACE BRIDGE OVER CSX RR (B02) 0.5MI N OF N-JCT. US-62. (SR=27.2)	FUNDING	PHASE	YEAR	AMOUNT
HARRISON	2002	06 _ 1053.00	05-27	.100	REPLACE BRIDGE OVER CSA KK (B02) 0.5MI N OF N-JC1. US-02. (SK=27.2) Milepoints: From:6.222 To: 6.364				
	2002	Parent No.: 06 . 1053.00			Purpose and Need: RELIABILITY / BRIDGE REPLACEMENT(P)	BRO	С	2009	\$5,200,00
	2002	. 1055.00			-		Tota	ıl	\$5,200,000

COUNTY	ITEM	NO. & PARENT NO.	ROUTE	LENGT	H DESCRIPTION	FU	ND-SCHEDU	LING INFORMA	ATION
HARRISON PENDLETON	2004	06 _ 1061.00	CR-1319	.100	REPLACE BRIDGE AND APPROACHES ON CR-5319 OVER CROOKED CREEK (C65). (SR=10.5)	FUNDING	PHASE	YEAR	AMOUNT
TENDLETON	2004	Parent No.: 06 _ 1061.00			Milepoints: From:1.77 To: 1.789 Milepoints: From:2.268 To: 2.29 Purpose and Need: RELIABILITY / BRIDGE REPLACEMENT(P)	BRZ	C Total	2008	\$730,000 \$730,000
HARRISON	2004	06 _ 1063.00	CR-1223	.100	REPLACE BRIDGE AND APPROACHES ON TWIN CREEK ROAD OVER SOUTH FORK OF TWIN CREEK (C59) 1.0 MILE SOUTHWEST JCT. KY-356. (SR=27.2)(08CCR)	FUNDING	PHASE	YEAR	AMOUNT
	2004	Parent No.: 06 _ 1063.00			Milepoints: From: 1.08 To: 1.085 Purpose and Need: RELIABILITY / BRIDGE REPLACEMENT(P)	BRZ BRZ	U C	2008 2009	\$80,000 \$250,000
							Total		\$330,000
HARRISON	2008	06 _ 8500.00	KY-36		RECONSTRUCT BRIDGE OVER MILL CREEK ON KY-36 FOUR MILES WEST OF CYNTHIANA. (08CCN)	FUNDING	PHASE	YEAR	AMOUNT
	2008	Parent No.: 06 _ 8500.00			Milepoints: From:12.583 To: 12.623 Purpose and Need: RELIABILITY / BRIDGE REHAB(P)	SP	C Total	2010	\$1,500,000 \$1,500,000
HART	2000	04 _ 14.00	I-65	3.100	TENN. STATE LINE-ELIZABETHTOWN; WIDEN TO 6-LANES FROM 0.1MI S OF THE GREEN RIVER BRIDGE (B31) TO 0.1MI N OF THE US 31W BRIDGE (B27)(04CCN)	FUNDING	PHASE	YEAR	AMOUNT
	2000	Parent No.: 04 _ 14.00			Milepoints: From:61.2 To: 64.3 Purpose and Need: RELIABILITY / MAJOR WIDENING(O)	SP	R Total	2013	\$558,000 \$558,000
HART	2000	04 _ 15.00	I-65	6.700	TENN. STATE LINE-ELIZABETHTOWN; WIDEN TO 6-LANES FROM 0.1MI N OF THE	FUNDING	PHASE	YEAR	AMOUNT
	2000	Parent No.: 04 _ 15.00			US 31W BRIDGE (B27) TO 0.6MI N OF THE KY 728 BRIDGE. (PE & ENV UNDER 4- 10.05)(04CCN)(08CCR) Milepoints: From:64.3 To: 71	NHG SP	R U	2010 2011	\$500,000 \$550,000
					Purpose and Need: RELIABILITY / MAJOR WIDENING(O)		Total		\$1,050,000
HART LARUE	2000	04 _ 16.00 Parent No.:	I-65	5.000	TENN. STATE LINE-ELIZABETHTOWN; WIDEN TO 6-LANES FROM 0.6MI N OF THE KY 728 BRIDGE TO 0.1MI N OF KY 224. (PE & ENV UNDER 4-10.05)(04CCN)	FUNDING	PHASE	YEAR	AMOUNT
LARUE	2000	04 . 16.00			Milepoints: From:71 To: 74.622 Milepoints: From:74.622 To: 76	NH NH	R U	2009 2009	\$530,000 \$520,000
					Purpose and Need: RELIABILITY / MAJOR WIDENING(O)		Total		\$1,050,000
HART	1996	04 _ 194.00 Parent No.:	US-31W	1.200	WIDEN US-31W TO THREE LANES, INCLUDING CURB & GUTTER AND SIDEWALKS, FROM NEW ROAD TO LOUISVILLE BEDDING CO. IN MUNFORDVILLE NORTH TO I-	FUNDING	PHASE	YEAR	AMOUNT
	1996	04 <u>194.00</u>			65. (R-04DEOB)(08CCR) Milepoints: From:10.949 To: 12.149 Purpose and Need: RELIABILITY / MINOR WIDENING(O)	SPB	C Total	2009	\$4,160,000 \$4,160,000
HART	2008	04 _ 1065.00	US-31W	.100	STEEL REPAIR AND PAINT DECK TRUSS ON US-31W BRIDGE OVER GREEN RIVER	FUNDING	PHASE	YEAR	AMOUNT
	2008	Parent No.: 04 . 1065.00			SOUTHEAST OF MUNFORDVILLE (B4). Milepoints: From:10.051 To: 10.329 Purpose and Need: SAFETY / BRIDGE PAINTING(P)	BRO BRO	D C	2012 2013	\$100,000 \$2,202,000
							Total	2013	\$2,302,000
HART	2008	04 <u>8501.00</u>	KY-88		RECONSTRUCT AND MAKE SAFETY IMPROVEMENTS BY REALIGNING AND ADDING/WIDENING SHOULDERS ON KY-88 FROM HARLANS LANE TO	FUNDING	PHASE	YEAR	AMOUNT
	2008	Parent No.: 04 _ 8501.00			T.CHILDRESS ROAD. (08CCN) Milepoints: From:12.447 To: 13.428	SPB SP	D R	2009 2010	\$500,000 \$250,000
					Purpose and Need: RELIABILITY / RECONSTRUCTION(O)	SP SP	U C	2010 2012	\$350,000 \$2,500,000
							Total		\$3,600,000

COUNTY	ITEM NO. & PAREN	NO. ROUTE	LENGTH	DESCRIPTION	FI	UND-SCHED	ULING INFOR	RMATION
HENDERSON	1998 02 <u>-</u> 79.	02 US-60	3.200	PADUCAH-HENDERSON; RECONSTRUCT US60 FROM THE CORYDON BYPASS (CORYDON-GENEVA ROAD) TO THE HENDERSON BYPASS (KY425),(04CCR)	FUNDING	PHASE	YEAR	AMOUNT
	Parent No.:			Milepoints: From:5.531 To: 8.71	SP	D	2010	\$1,250,000
	1996 02 . 79.	0		Purpose and Need: RELIABILITY / RECONSTRUCTION(O)	SP	R	2012	\$4,970,000
					SP	U	2012	\$4,330,000
					SP	С	2014	\$19,890,000
						Tota	al	\$30,440,000
HENDERSON	1998 02 _ 79.	10 US-60	3.800	PADUCAH-HENDERSON; CONSTRUCT US60 BYPASS OF CORYDON.(04CCR)	FUNDING	PHASE	YEAR	AMOUNT
	Parent No.:			Milepoints: From: To:	SP	D	2010	\$1,560,000
	1996 02 _ 79.	0		Purpose and Need: RELIABILITY / NEW ROUTE(O)	SP	R	2010	\$3,310,000
					SP	U	2012	\$1,740,000
					SP	c	2012	\$21,060,000
					51			
						Tota	al	\$27,670,000
HENDERSON	2004 02 _ 152	02 -		HENDERSON RIVERFRONT DEVELOPMENT PROJECT IN HENDERSON. (2005HPP-	FUNDING	PHASE	YEAR	AMOUNT
	Parent No.:			KY153) Milepoints: From: To:	HPP	С	2008	\$5,227,000
	2004 02 . 152	02		Purpose and Need: RELIABILITY / TRANSP ENHANCEMENT(P)		Tota	al	\$5,227,000
HENDERSON	2004 02 . 152	03 -		HENDERSON RIVERFRONT DEVELOPMENT PROJECT IN HENDERSON. (2005HPP- KY153)	FUNDING	PHASE	YEAR	AMOUNT
	Parent No.:			Milepoints: From: To:	HPP	С	2009	\$2,000,000
	2004 02 . 152	03		Purpose and Need: RELIABILITY / TRANSP ENHANCEMENT(P)		Tota	al	\$2,000,000
HENDERSON	2004 02 . 152	04 -		HENDERSON RIVERFRONT DEVELOPMENT PROJECT IN HENDERSON. (2005HPP-	FUNDING	PHASE	YEAR	AMOUNT
	Parent No.:			KY153)	HPP	С	2009	\$1,320,000
	2004 02 . 152	04		Milepoints: From: To: Purpose and Need: RELIABILITY / TRANSP ENHANCEMENT(P)		Tota		\$1,320,000
HENDERSON	2006 02 _ 700	07 -		FEDERAL 'STP' FUNDS DEDICATED TO HENDERSON.	FUNDING	PHASE	YEAR	AMOUNT
	Parent No.:			Milepoints: From: To:	SHN	С	2012	\$400,000
	2006 02 . 700	07		Purpose and Need: RELIABILITY / MATCHED FED FUNDS(O)		Tota	al	\$400,000
				EEDEDAT STEP EINDE DEDICATED TO HENDEDCON	FUNDING	PHASE	YEAR	AMOUNT
HENDERSON	2008 02 . 700	08 -		FEDERAL 'STP' FUNDS DEDICATED TO HENDERSON. Milepoints: From: To:	FUNDING			AMOUNT
	Parent No.: 2008 02 700	nø		Purpose and Need: RELIABILITY / MATCHED FED FUNDS(O)	SHN	С	2013	\$400,000
	2008 02 _ 700	uo				Tota	al	\$400,000
HENDERSON	2008 02 _ 700	09 -		FEDERAL 'STP' FUNDS DEDICATED TO HENDERSON.	FUNDING	PHASE	YEAR	AMOUNT
	Parent No.:			Milepoints: From: To:	SHN	С	2014	\$400,000
	2008 02 . 700	09		Purpose and Need: RELIABILITY / MATCHED FED FUNDS(O)	SHIT			
						Tota	a1	\$400,000

Page: 55

COUNTY	ITEM	NO. & PARENT NO.	ROUTE	LENGTE	DESCRIPTION	FU	ND-SCHEDU	JLING INFORM	ATION
HENDERSON	2004	02 _ 710.00 Parent No.:	CS-1372		WIDEN WATSON LANE AT US-41 IN HENDERSON TO ACCOMMODATE TWO APPROACH LANES AND ONE RECEIVING LANE. (2004BOPC)(SUBJECT TO FISCAL	FUNDING	PHASE	YEAR	AMOUNT
	2004	02 _ 700.01			CONSTRAINT PENDING MPO TIP)(08CCR) Milanainta: Enamed 009 Tayl 147	SHN	R	2008	\$260,000
	2001				Milepoints: From:1.098 To: 1.167 Purpose and Need: RELIABILITY / MINOR WIDENING(O)	SHN	U C	2008	\$210,000
						FS		2009	\$280,000
							Tota	1	\$750,000
HENDERSON	2000	02 _ 966.00	US-41A	.100	WIDENING OF US-41A AT KY-136 IN HENDERSON TO CONSTRUCT LEFT TURN LANE (2000BOP)(SUBJECT TO FISCAL CONSTRAINT PENDING MPO TIP)(08CCR)	FUNDING	PHASE	YEAR	AMOUNT
		Parent No.:			Milepoints: From:14.48 To: 14.68	FS	С	2009	\$200,000
	1996	99 _ 206.20			Purpose and Need: SAFETY / SAFETY-HAZARD ELIM(P)		Tota	1	\$200,000
HENDERSON	2004	02 _ 966.01	US-41A	.100	WIDENING OF US-41A AT KY-136 IN HENDERSON TO CONSTRUCT LEFT TURN	FUNDING	PHASE	YEAR	AMOUNT
	-001	Parent No.:			LANE (ADDITIONAL FUNDING FOR C PHASE)(SUBJECT TO FISCAL CONSTRAINT PENDING MPO TIP)	SHN	С	2010	\$450,000
	2000	02 . 966.00			Milepoints: From:14.48 To: 14.68	SHIT	Tota		
					Purpose and Need: SAFETY / PREFINANCD CONVRSN(P)		Tota	1	\$450,000
HENDERSON	2008	02 _ 966.02	US-41A	.100	WIDENING OF US-41A AT KY-136 IN HENDERSON TO CONSTRUCT LEFT TURN	FUNDING	PHASE	YEAR	AMOUNT
		Parent No.:			LANE (ADDITIONAL FUNDING FOR C PHASE)(SUBJECT TO FISCAL CONSTRAINT PENDING MPO TIP)	SHN	С	2011	\$450,000
	2000	02 _ 966.00			Milepoints: From:14.48 To: 14.68		Tota	1	\$450,000
					Purpose and Need: SAFETY / PREFINANCD CONVRSN(P)		1002	•	\$450,000
HENDERSON	2002	02 _ 968.00	KY-351	.600	KY351 NEAR ZION, HORIZONTAL & VERTICAL REALIGNMENT, SHOULDER	FUNDING	PHASE	YEAR	AMOUNT
		Parent No.:			WIDENING, AND INSTALL GUARDRAIL (B/C=2.5) (D-DISTRICT, C-CONTRACTOR) (2002BOP)	HES	R	2008	\$90,000
	1998	99 . 353.00			Milepoints: From:4.7 To: 5.3	HES	U	2008	\$170,000
					Purpose and Need: SAFETY / SAFETY-HAZARD ELIM(P)	HES	С	2010	\$1,170,000
							Tota	1	\$1,430,000
HENDERSON	2008	02 _ 1069.00	KY-136	.100	REPLACE BRIDGE AND APPROACHES ON KY-136 OVER EAST FORK CANOE	FUNDING	PHASE	YEAR	AMOUNT
		Parent No.:			CREEK DITCH .6 MILE SOUTH OF KY 520 (B24)(SR=23.3)(08CCR).	BRX	D	2009	\$150,000
	2008	02 _ 1069.00			Milepoints: From:24.607 To: 24.612 Purpose and Need: SAFETY / BRIDGE REPLACEMENT(P)	BRX	R	2013	\$75,000
						BRX	U	2013	\$75,000
						BRX	С	2014	\$450,000
							Tota	1	\$750,000
HENDERSON	2004	02 _ 2040.00	AU-9005	7.100	REPAIR AND GRIND PAVEMENT ON THE AUDUBON PARKWAY FROM MP 8.75 TO	FUNDING	PHASE	YEAR	AMOUNT
HEIDERDUN	2004	02 _ 2040.00 Parent No.:	110 9000		15.883. (08CCR)				
	2004	02 _ 2040.00			Milepoints: From:8.75 To: 15.883	SP	С	2011	\$15,600,000
					Purpose and Need: RELIABILITY / PAVEMENT REHAB-PRK(P)		Tota	1	\$15,600,000
HENDERSON	2006	02 _ 8304.00	EB-9004		RECONSTRUCT/COMPLETE THE HALF INTERCHANGE AT EXIT 68 ON THE	FUNDING	PHASE	YEAR	AMOUNT
		Parent No.:			BREATHITT PARKWAY. (06CCN)(08CCR) Milepoints: From:68.25 To: 68.75	NHG	D	2010	\$360,000
	2006	02 . 8304.00			Purpose and Need: RELIABILITY / I-CHANGE RECONST(O)	NHG	R	2010	\$730,000
					-	NHG	U	2010	\$400,000
						SP	С	2011	\$4,680,000

COUNTY	ITEM NO. &	PARENT NO.	ROUTE	LENGTH	DESCRIPTION	FUND-SCHEDULING INFORMATION	
HENRY OWEN		_ 1031.00 nt No.:	KY-22	.635	REPLACE BRIDGE & APPROACHES OVER KENTUCKY RIVER AT GRATZ ON THE OWEN-HENRY COUNTY LINE (B15).(00CCR)(SR=36.8)	FUNDING PHASE YEAR BRO C 2010	AMOUNT \$7,280,000
		_ 1031.00			Milepoints: From:22.473 To: 22.528 Milepoints: From:0 To: .045 Purpose and Need: RELIABILITY / BRIDGE REPLACEMENT(P)		\$7,280,000
HENRY OWEN		_ 1031.01 nt No.:	KY-22	.100	REPLACE BRIDGE & APPROACHES OVER KENTUCKY RIVER AT GRATZ ON THE OWEN-HENRY COUNTY LINE (B15).(ADDITIONAL FUNDING FOR C PHASE)		AMOUNT
OWEN		. 1031.00			Milepoints: From:22.473 To: 22.522 Milepoints: From:0 To: .045 Purpose and Need: RELIABILITY / PREFINANCD CONVRSN(P)	BRO C 2011 Total	\$5,000,000 \$5,000,000
HENRY		_ 1042.00	CR-1001	.100	REPLACE BRIDGE AND APPROACHES ON FLAT ROCK ROAD (CR-5001) OVER BRANCH OF TOWN CREEK (C01) 0.6 MILE EAST JCT. KY-202. (SR=26.4)	FUNDING PHASE YEAR	AMOUNT
	Pare 2004 05	nt No.: _ 1042.00			Milepoints: From:.686 To:.692 Purpose and Need: RELIABILITY / BRIDGE REPLACEMENT(P)	BRZ C 2008 Total	\$260,000 \$260,000
HENRY		_ 1043.00 nt No.:	US-421	.100	REPLACE BRIDGE AND APPROACHES ON US-421 OVER CSX RAILROAD (B02) 0.2 MILE SOUTH OF JCT. KY-55. (SR=48.8)		AMOUNT
		. 1043.00			Milepoints: From:21.485 To: 21.509 Purpose and Need: RELIABILITY / BRIDGE REPLACEMENT(P)	BRO R 2008 BRO U 2008	\$210,000 \$160,000
						BRO C 2010	\$1,300,000
						Total	\$1,670,000
HENRY	2004 05	_ 1045.00	US-421	.100	REPLACE BRIDGE AND APPROACHES ON US-421 OVER BRANCH OF DRENNON CREEK (B19) 1.0 MILE SOUTH JCT, KY-22. (SR=47.0)	FUNDING PHASE YEAR	AMOUNT
		nt No.: _ 1045.00			Milepoints: From:9.373 To: 9.381	BRO R 2008	\$90,000
		•			Purpose and Need: RELIABILITY / BRIDGE REPLACEMENT(P)	BRO U 2008 BRO C 2009	\$160,000 \$600.000
						Total	\$850,000
HENRY	2006 05	_ 8300.00	KY-146	7.600	MAJOR RECONSTRUCTION OF KY-146 BETWEEN NEW CASTLE AT US-421 AND	FUNDING PHASE YEAR	AMOUNT
		nt No.:			PENDLETON AT KY-153. (06CCN)(08CCR) Milepoints: From:2.169 To: 9.828	SPB D 2009	\$1,170,000
	2006 05	. 8300.00			Purpose and Need: RELIABILITY / RECONSTRUCTION(O)	SP R 2011	\$3,500,000
						SP U 2011 Total	\$2,500,000 \$7,170,000
HICKMAN	2000 01	1005 00	CS-1035	.100	REPLACE BRIDGE & APPROACHES AT BRANCH OF CANE CREEK ON WATER ST	FUNDING PHASE YEAR	AMOUNT
HICKMAN		_ 1007.00 nt No.:	05-1055	.100	300' S OF DEPOT STREET IN CLINTON (C39). (SR=20.3)	BRZ C 2009	\$440,000
	2000 01	_ 1007.00			Milepoints: From:.086 To:.09 Purpose and Need: RELIABILITY / BRIDGE REPLACEMENT(P)	Total	\$440,000
HICKMAN	2002 01	. 1018.00	KY-307	.200	REPLACE 3 BRIDGES ON KY-307 OVER UNNAMED STREAM 0.95MI AND 0.84MI S OF	FUNDING PHASE YEAR	AMOUNT
		nt No.:			JCT. KY-944 (B15)(B16). (SR=15.4)(INCLUDES R, U & C PHASES FOR B14 SHOWN UNDER 1-1005.00 IN THE 2004 HIGHWAY PLAN)	BRO R 2008	\$400,000
	2002 01	. 1018.00			Milepoints: From:4.582 To: 4.847	BRO U 2008	\$370,000
					Purpose and Need: RELIABILITY / BRIDGE REPLACEMENT(P)	BRO C 2010	\$3,250,000
						Total	\$4,020,000

09 JUN 2009

$ \begin{array}{c c c c c c c } \hline \begin{tabular}{ c c c c c c c } \hline \begin{tabular}{ c c c c c c c c c c c c c c c c c c c$	COUNTY	ITEM	NO. & PARENT NO.	ROUTE	LENGTH	DESCRIPTION	FL	ND-SCHEDU	JLING INFORM	ATION
$ \begin{array}{cccccccccccccccccccccccccccccccccccc$	HICKMAN	2008	01 _ 1057.00	KY-1037	.100		FUNDING	PHASE	YEAR	AMOUNT
$ \begin{array}{cccccccccccccccccccccccccccccccccccc$			Parent No.:				BRX	D	2010	\$300,000
Number of the state		2008	01 . 1057.00			•	BRX	R	2012	\$150,000
							BRX	U	2012	\$225,000
HICKNAN 200 0.1.00200 N*455 1.0.00200 R*455 1.0.00200 1.0.00200 1.0.00200 <td></td> <td></td> <td></td> <td></td> <td></td> <td></td> <td>BRX</td> <td>C</td> <td>2013</td> <td></td>							BRX	C	2013	
$ \begin{array}{ c c c c c c c c c c c c c c c c c c c$										\$1,775,000
$ \begin{array}{ c c c c c c c c c c c c c c c c c c c$				EV 1826	100	DEDIACE DRIDCE AND ADDRAACHES ON WY 1947 OVER TOWN CREEV (259) DI	TUNDAG		VE A D	
$ \begin{array}{c ccccccccccccccccccccccccccccccccccc$	HICKMAN	2008		K1-1820	.100					
$HOPKINS 204 \ 2. \ 137,21 \ MORE NAME AND IN T / BUDDE REFLACEMENT(P) To Tell T (Souther Large Large to the "Large tend webs XM F11 / BUDDE REFLACEMENT(P) (SOUTH ALL ROAD I) (SOUTH A$		2008				•	BRX	D	2013	\$500,000
MADRING Jame MADBOOVULLE_000800VULLE_008000VULLE_00800VULLE_008000VULLE_00800VULLE_00800VULLE_008		2000	01 _ 1002.00			Purpose and Need: SAFETY / BRIDGE REPLACEMENT(P)		Tota	1	\$500,000
$ \begin{array}{cccccccccccccccccccccccccccccccccccc$	HOPKINS	2002	02 137.01	US-41A	3.600		FUNDING	PHASE	YEAR	AMOUNT
2000 0.2 137.00 Purpose and Neds RELIABILITY / MAJOR WIDENNG(0) STP R 2012 S554000 HOPKINS 2004 0.2 1.57.02 US-41A 3.000 US_41A PHASE II DESIGN AND RIGHT-OF-WAY. (2005HPF-KY155(SEE 2-137.01 FOR Purpose 2005 PLANE) FUNDING PHASE YEAR AMOUNT 'STP' COMPOSENT) 2004 0.2 1.57.02 US-41A 3.000 US_41A PHASE II DESIGN AND RIGHT-OF-WAY. (2005HPF-KY155(SEE 2-137.01 FOR "STP' COMPOSENT) FUNDING PHASE YEAR AMOUNT 'STP' COMPOSENT) 100FKINS 2004 0.2 1.57.02 US-41A 3.600 US_5HIGHWAY 4/A HOPKINS COUNTY, KENTUCKY. (05KYD-KY105/SEE 2-137.02 Purpose and Need: RELIABILITY / MAJOR WIDENNG(0) FUNDING PHASE YEAR AMOUNT KYD C 2008 95.90,00 100FKINS 204 0.2 157.03 US-41A 3.600 US-HIGHWAY 4/A HOPKINS COUNTY, KENTUCKY. (05KYD-KY105/SEE 2-137.02 FUNDING PHASE YEAR AMOUNT KYD C 2008 95.90,00 100FKINS 204 0.2 161.00 SY-1000 STO 100 STO 100 Total S200,00									2009	\$2.080.000
$ \begin{array}{cccccccccccccccccccccccccccccccccccc$		2000				•				
Index State State <th< td=""><td></td><td></td><td></td><td></td><td></td><td>rurpose and Need: KELIABILITT / MAJOK WIDENING(O)</td><td></td><td></td><td></td><td></td></th<>						rurpose and Need: KELIABILITT / MAJOK WIDENING(O)				
HOPKINS 2004 02 137.02 US-41A Parent No: 2004 3.600 02 US.41A PHASE II DESIGN AND RIGHT-OF-WAY. (2005HPF-KY155/ISEE 2-137.01 FOR Purpose and Need: RELIABILITY / MAJOR WIDENING(O) FUNDING							511			
Mint No. Date of Parent Nat: 204 Operated Nation N								Tota	1	\$10,030,000
	HOPKINS	2004	02 _ 137.02	US-41A	3.600		FUNDING	PHASE	YEAR	AMOUNT
Independent Fundio Total Total S2,700,000 Purpose and Need: RELIABILITY / MAJOR WIDENING(O) Total S2,700,000 HOPKINS 2004 02 . 137,03 US-41A 3.600 US. HIGHWAY 4IA HOPKINS COUNTY, KENTUCKY. (05KYD-KY103)(SEE 2-137,02 FOR 2005HPP COMPONENT) FUNDING PHASE YEAR AMOUNT Milepoints: From: 1.126 2004 02 . 137,03 US-41A 3.600 US. HIGHWAY 4IA HOPKINS COUNTY, KENTUCKY. (05KYD-KY103)(SEE 2-137,02 FOR 2005HPP COMPONENT) FUNDING PHASE YEAR AMOUNT MIRepoints: From: 1.126 Total S980,00 Total S980,00 Total S980,00 HOPKINS 2004 02 . 161,00 KY-1034 3.00 STUDY POSSIBILITIES FOR IMPROVING RAILROAD CROSSING ON KY-1034 AT US- 41A, MP 11.336. FUNDING PHASE YEAR AMOUNT MIRepoints: From: 1.186 Tot: 1.1486 Total S210,000 Total S210,000 Total S210,000 Total S210,000 SP U 2011 S530,000 SP U 2011 S530,000 SP U 2011 S530,000 <t< td=""><td></td><td></td><td>Parent No.:</td><td></td><td></td><td>"SIP" COMPONENT)</td><td>HPP</td><td>R</td><td>2010</td><td>\$2,700,000</td></t<>			Parent No.:			"SIP" COMPONENT)	HPP	R	2010	\$2,700,000
$ \begin{array}{cccccccccccccccccccccccccccccccccccc$		2004	02 . 137.02					Tota	1	\$2,700,000
$ \begin{array}{cccccccccccccccccccccccccccccccccccc$										
$\begin{array}{ c c c c c c } & & & & & & & & & & & & & & & & & & &$	HOPKINS	2004	02 _ 137.03	US-41A	3.600		FUNDING	PHASE	YEAR	AMOUNT
2004 02 137.03 Purpose and Need: RELIABILITY / MAJOR WIDENING(0) Total 5980,00 HOPKINS 2004 02 . 161.00 KY-1034 30 STUDY POSSIBILITIES FOR IMPROVING RAILROAD CROSSING ON KY-1034 AT US- 41A, MP 11,336. Milepoints: From:11.186 Total FUNDING PHASE YEAR AMOUNT 2004 02 . 161.00 KY-1034 30 STUDY POSSIBILITIES FOR IMPROVING RAILROAD CROSSING ON KY-1034 AT US- 41A, MP 11,336. Milepoints: From:11.186 Total SP D 2010 \$210,00 HOPKINS 2006 02 . 176,00 KY-85 1.700 RECONSTRUCT KY-85 FROM KY-70 EAST TO AIRPORT ROAD AT ANTON. (08CCR) FUNDING PHASE YEAR AMOUNT 2006 02 . 176,00 KY-85 1.700 RECONSTRUCT KY-85 FROM KY-70 EAST TO AIRPORT ROAD AT ANTON. (08CCR) FUNDING PHASE YEAR AMOUNT 2006 02 . 176,00 KY-85 1.700 RECONSTRUCT KY-85 FROM KY-70 EAST TO AIRPORT ROAD AT ANTON. (08CCR) FUNDING PHASE YEAR AMOUNT 800 02 . 176,00 C 1			Parent No.:				KYD	С	2008	\$980,000
Hor bit with and parent No.: 41A, MP 11.336. SP D 2010 \$210,00 2004 02 161.00 Purpose and Need: SAFETY / SCOPING STUDY(O) Total \$210,00 HOPKINS 2006 02 . 176.00 KY-85 1.700 RECONSTRUCT KY-85 FROM KY-70 EAST TO AIRPORT ROAD AT ANTON. (08CCR) FUNDING PHASE YEAR AMOUNT Parent No.: Parent No.: Milepoints: From:0 To: 1.72 SPB D 2009 \$650,00 2006 02 . 176.00 KY-85 Purpose and Need: ECONOMIC DEVELOPMENT / RECONSTRUCTION(O) SP R 2011 \$730,00 SP C 2012 \$650,00 SP C 2012 \$650,00 SP U 2011 \$580,00 SP C 2012 \$650,00 SP C 2012 \$650,00 SP U 2011 \$580,00 SP C 2012 \$650,00 SP C 2012 \$653,000 SP U 2011 \$580,00 SP C 2012 \$653,000 Milep		2004	02 . 137.03			•		Tota	1	\$980,000
Hor bit with and parent No.: 41A, MP 11.336. SP D 2010 \$210,00 2004 02 161.00 Purpose and Need: SAFETY / SCOPING STUDY(O) Total \$210,00 HOPKINS 2006 02 . 176.00 KY-85 1.700 RECONSTRUCT KY-85 FROM KY-70 EAST TO AIRPORT ROAD AT ANTON. (08CCR) FUNDING PHASE YEAR AMOUNT Parent No.: Parent No.: Milepoints: From:0 To: 1.72 SPB D 2009 \$650,00 2006 02 . 176.00 KY-85 Purpose and Need: ECONOMIC DEVELOPMENT / RECONSTRUCTION(O) SP R 2011 \$730,00 SP C 2012 \$650,00 SP C 2012 \$650,00 SP U 2011 \$580,00 SP C 2012 \$650,00 SP C 2012 \$650,00 SP U 2011 \$580,00 SP C 2012 \$650,00 SP C 2012 \$653,000 SP U 2011 \$580,00 SP C 2012 \$653,000 Milep	HONKING			KV 1024	200	CTUDY DOCTIDII PTIEC FOD IMBDAVING DAIL DOAD ("DOCCING ON UV 1024 AT US	FUNDING	BUACE	X/F A D	MOUNT
2004 02 161.00 161.00 11.186 161.11486 161	HOPKINS	2004		K1-1034	.300					
HOPKINS 2006 02 . 176.00 KY-85 1.700 RECONSTRUCT KY-85 FROM KY-70 EAST TO AIRPORT ROAD AT ANTON. (08CCR) Parent No.: 2006 02 . 176.00 KY-85 1.700 RECONSTRUCT KY-85 FROM KY-70 EAST TO AIRPORT ROAD AT ANTON. (08CCR) Milepoints: From:0 To: 1.72 Purpose and Need: ECONOMIC DEVELOPMENT / RECONSTRUCTION(O) HOPKINS 2004 02 . 1067.00 CR-1092 . 100 Parent No.: 2004 02 . 1067.00 PARENT PARE		2004					SP	D	2010	\$210,000
Horn is Parent No.: Milepoints: From:0 To: 1.72 SPB D 2009 \$650,000 2006 02 176.00 Purpose and Need: ECONOMIC DEVELOPMENT / RECONSTRUCTION(O) SP R 2011 \$730,000 SP C 2011 \$880,000 SP C 2012 \$663,00,000 SP C 2011 \$880,000 SP C 2012 \$663,00,000 SP C 2012 \$663,00,000 SP C 2012 \$663,00,000 HOPKINS 2004 02 1067,00 CR-1092 .100 REPLACE BRIDGE AND APPROACHES ON CR-1092 OVER CSX RAILROAD (C04). FUNDING PHASE YEAR AMOUNT Parent No.: Parent No.: Milepoints: From:1.857 To: 1.873 BRZ R 2009 \$320,000 2004 02 1067,00 Purpose and Need: RELIABILITY / BRIDGE REPLACEMENT(P) BRZ U 2009 \$320,000 BRZ C 2011 \$2,170,000 \$2,170,000 \$2,170,000 \$2,170,000		2004	02 . 101.00			Purpose and Need: SAFETY / SCOPING STUDY(O)		Tota	1	\$210,000
Parent No.: Milepoints: From:0 To: 1.72 SPB D 2009 \$650,000 2006 02 . 176.00 Purpose and Need: ECONOMIC DEVELOPMENT / RECONSTRUCTION(O) SP R 2011 \$730,000 SP U 2011 \$880,000 SP U 2011 \$880,000 SP C 2012 \$6,530,000 SP C 2012 \$6,530,000 HOPKINS 2004 02 . 1067.00 CR-1092 .100 REPLACE BRIDGE AND APPROACHES ON CR-1092 OVER CSX RAILROAD (C04). FUNDING PHASE YEAR AMOUNT Parent No.: Parent No.: Milepoints: From: 1.857 To: 1.873 BRZ R 2009 \$320,000 2004 02 . 1067.00 CR-1092 Purpose and Need: RELIABILITY / BRIDGE REPLACEMENT(P) BRZ U 2009 \$320,000 BRZ C 2011 \$2,170,000 S20,000 S20	HOPKINS	2006	02 _ 176.00	KY-85	1.700	RECONSTRUCT KY-85 FROM KY-70 EAST TO AIRPORT ROAD AT ANTON. (08CCR)	FUNDING	PHASE	YEAR	AMOUNT
2006 02 176.00 Purpose and Need: ECONOMIC DEVELOPMENT / RECONSTRUCTION(O) SP B 2005 \$50,000 SP R 2011 \$58,000 SP C 2012 \$6,330,000 SP C 2012 \$6,330,000 SP C 2012 \$6,330,000 Total S8,590,000 Total \$8,590,000 HOPKINS 2004 02 1067.00 CR-1092 .100 REPLACE BRIDGE AND APPROACHES ON CR-1092 OVER CSX RAILROAD (C04). FUNDING PHASE YEAR AMOUNT Parent No.: Parent No.: Milepoints: From:1.857 To: 1.873 BRZ R 2009 \$320,000 2004 02 1067.00 CR-1092 Need: RELIABILITY / BRIDGE REPLACEMENT(P) BRZ U 2009 \$320,000 BRZ C 2011 \$2,170,000										
SI K 2011 \$750,000 SP U 2011 \$8880,000 SP C 2012 \$6,330,000 Total \$88,590,000 HOPKINS 2004 02 1067,00 CR-1092 .100 REPLACE BRIDGE AND APPROACHES ON CR-1092 OVER CSX RAILROAD (C04). FUNDING PHASE YEAR AMOUNT (SR=48.9) Parent No.: Milepoints: From:1.857 To: 1.873 BRZ R 2009 \$320,000 2004 02 . 1067.00 Purpose and Need: RELIABILITY / BRIDGE REPLACEMENT(P) BRZ U 2009 \$320,000 BRZ C 2011 \$2,170,000		2006				Purpose and Need: ECONOMIC DEVELOPMENT / RECONSTRUCTION(O)				
HOPKINS 2004 02 1067.00 CR-1092 .100 REPLACE BRIDGE AND APPROACHES ON CR-1092 OVER CSX RAILROAD (C04). FUNDING PHASE YEAR AMOUNT Parent No.: Milepoints: From:1.857 To: 1.873 BRZ R 2009 \$320,000 2004 02 1067.00 Purpose and Need: RELIABILITY / BRIDGE REPLACEMENT(P) BRZ U 2009 \$320,000 BRZ C 2011 \$2,170,000 \$2,170										
HOPKINS 2004 02 1067.00 CR-1092 .100 REPLACE BRIDGE AND APPROACHES ON CR-1092 OVER CSX RAILROAD (C04). FUNDING PHASE YEAR AMOUNT Parent No.: Parent No.: Milepoints: From:1.857 To: 1.873 BRZ R 2009 \$320,000 2004 02 1067.00 Purpose and Need: RELIABILITY / BRIDGE REPLACEMENT(P) BRZ U 2009 \$320,000 BRZ C 2011 \$2,170,000 \$2,170,000 \$2011 \$2,170,000										
HOPKINS 2004 02 1067.00 CR-1092 .100 REPLACE BRIDGE AND APPROACHES ON CR-1092 OVER CSX RAILROAD (C04). FUNDING PHASE YEAR AMOUNT (SR=48.9) Parent No.: Milepoints: From:1.857 To: 1.873 BRZ R 2009 \$320,000 2004 02 1067.00 Purpose and Need: RELIABILITY / BRIDGE REPLACEMENT(P) BRZ U 2009 \$320,000 BRZ C 2011 \$2,170,000							51			\$8,590,000
Parent No.: (SR=48.9) 2004 02 1067.00 (SR=48.9) Milepoints: From:1.857 To: 1.873 Purpose and Need: RELIABILITY / BRIDGE REPLACEMENT(P) BRZ Q Q004 02 1067.00 BRZ C Q01 \$2,170,000										
Parent No.:Milepoints: From:1.857To: 1.873BRZR2009\$320,000200402. 1067.00Purpose and Need: RELIABILITY / BRIDGE REPLACEMENT(P)BRZU2009\$320,000BRZC2011\$2,170,000	HOPKINS	2004	02 _ 1067.00	CR-1092	.100		FUNDING	PHASE	YEAR	AMOUNT
2004 02 1067.00 Purpose and Need: RELIABILITY / BRIDGE REPLACEMENT(P) BRZ U 2009 \$320,000 BRZ C 2011 \$2,170,000			Parent No.:				BRZ	R	2009	\$320,000
		2004	02 _ 1067.00				BRZ	U	2009	\$320,000
Total \$2 sto							BRZ	С	2011	\$2,170,000
								Tota	d	\$2,810,000

					FI - 2006 HIKU FI - 2014				
COUNTY	ITEM	NO. & PARENT NO.	ROUTE	LENGT	H DESCRIPTION	FU	JND-SCHEDU	JLING INFORM	IATION
HOPKINS	2008	02 _ 1070.00	KY-502	.100	REPLACE BRIDGE AND APPROACHES ON KY-502 OVER CLEAR CREEK 1.58 MILES SOUTH OF JOHN LANSDEN ROAD (B125) (SR=25.4).	FUNDING	PHASE	YEAR	AMOUNT
		Parent No.:			Milepoints: From:3.231 To: 3.261	BRX	D	2011	\$225,00
	2008	02 . 1070.00			Purpose and Need: SAFETY / BRIDGE REPLACEMENT(P)	BRX	R	2013	\$75,00
						BRX	U	2013	\$25,00
						BRX	С	2014	\$1,000,000
							Tota	1	\$1,325,000
HOPKINS	2006	02 _ 8303.00	US-41A		SCOPING STUDY FOR MAJOR RECONSTRUCTION/WIDENING US-41A FROM	FUNDING	PHASE	YEAR	AMOUNT
WEBSTER		Parent No.:			KINGDOM HALL RD. IN HOPKINS CO. TO KY-670 IN WEBSTER CO. (06CCN)(08CCR)	SPB	Р	2009	\$250,00
	2006	02 _ 8303.00			Milepoints: From:3.426 To: 13.278 Milepoints: From:0 To: 1.324	510	- Tota		
					Purpose and Need: RELIABILITY / SCOPING STUDY(O)		1012		\$250,000
HOPKINS	2006	02 _ 8305.00	US-41	1.200	WIDEN NORTH MAIN STREET FROM HOSPITAL DRIVE TO KY-281. (06CCN)	FUNDING	PHASE	YEAR	AMOUNT
HOI KINS	2000	Parent No.:			Milepoints: From:16.989 To: 17.548	SP		2010	
	2006	02 . 8305.00			Purpose and Need: RELIABILITY / MAJOR WIDENING(O)	SP	D R	2010	\$940,000 \$830,000
						SP	K U	2011	\$350,000
						SP	c	2011 2012	\$9,000,000
						51	Tota		
							1012		\$11,860,000
HOPKINS	2008	02 _ 8500.00	KY-109		WESTERN KENTUCKY PARKWAY/KY109 INTERCHANGE IMPROVEMENTS. (08CCN)	FUNDING	PHASE	YEAR	AMOUNT
		Parent No.:			Milepoints: From:3.7 To: 4	NHG	D	2010	\$500,000
	2008	02 _ 8500.00			Purpose and Need: RELIABILITY / I-CHANGE RECONST(O)	NHG	R	2010	\$500,000
						NHG	U	2010	\$300,000
						NHG	С	2011	\$4,500,000
							Tota	1	\$5,800,000
HOPKINS	2008	02 _ 8501.00	US-62		US-62; 3-LANE FROM BOARD OF EDUCATION TO CITY PARK IN DAWSON SPRINGS.	FUNDING	PHASE	YEAR	AMOUNT
1011110	2000	Parent No.:			(08CCN)	STP	D	2010	\$250,000
	2008	02 . 8501.00			Milepoints: From:.101 To:.85 Purpose and Need: RELIABILITY / MINOR WIDENING(O)	STP	R	2010	\$500,000
						STP	U	2010	\$500,000
						SP	c	2010	\$1,500,000
							Tota		\$2,750,000
						r			
HOPKINS	2008	02 _ 8507.00	KY-3052		CONSTRUCT A LEFT TURN LANE BY PROVIDING A THREE LANE CURVE ON KY- 3052. (08CCN)	FUNDING	PHASE	YEAR	AMOUNT
	2000	Parent No.:			Milepoints: From:0 To: .2	SPB	С	2009	\$1,350,000
	2008	02 _ 8507.00			Purpose and Need: SAFETY / SAFETY-HAZARD ELIM(P)		Tota	1	\$1,350,000
JACKSON	2000	11 278 27	KY-30	2.900	I-75 TO MOUNTAIN PARKWAY; RELOCATE KY-30 FROM 0.3MI W OF WELCHBURG	FUNDING	PHASE	YEAR	AMOUNT
JACKSON	2000	11 _ 278.27 Parent No.:		2.200	ROAD E TO US-421 NEAR TYNER. (03KYD)(U-04DEOB)(04CCR)(08CCN)				
	1996	Parent No.: 11 _ 278.20			Milepoints: From: To:	STP	D	2009	\$250,000
					Purpose and Need: RELIABILITY / RELOCATION(O)	SPB SP	U	2009	\$400,000
						Sr	С	2012	\$18,310,000
							Tota	1	\$18,960,000

Page:	60
-------	----

COUNTY	ITEM	NO. & PARENT NO.	ROUTE	LENGT	H DESCRIPTION	FU	IND-SCHEDU	JLING INFORMA	TION
JEFFERSON	2000	05 _ 15.00	I-264		CLEAN AND PAINT ALL STEEL BRIDGES AND STEEL BEARINGS ON THE WATTERSON EXPRESSWAY	FUNDING	PHASE	YEAR	AMOUNT
	2000	Parent No.: 05 _ 15.00			Milepoints: From: To: Purpose and Need: RELIABILITY / BRIDGE PAINTING(P)	IM	C Tota	2010 J	\$3,790,000 \$3,790,000
JEFFERSON	2000	05 _ 21.00	I-265	.300	SNYDER FREEWAY; RECONSTRUCT 2 RAMPS AT 1-265/1-64 INTERCHANGE EAST	FUNDING	PHASE	YEAR	AMOUNT
		Parent No.:			OF LOUISVILLE. (DESIGNED WITH 5-41.00)(2006BOPP) Milepoints: From:25.3 To: 25.6	IM	R	2010	\$3,150,000
	2000	05 . 21.00			Purpose and Need: ECONOMIC DEVELOPMENT / I-CHANGE RECONST(O)	IM	U	2010	\$2,170,00
						IM	С	2012	\$10,000,000
							Tota	1	\$15,320,000
JEFFERSON	2000	05 _ 21.01	1-265	.300	WIDENING OF EXIT RAMP I-265 AND I-64, KENTUCKY. (05KYD)(FUNDS TO BE USED	FUNDING	PHASE	YEAR	AMOUNT
		Parent No.:			WITH 5-21)	KYD	С	2008	\$640,000
	2000	05 _ 21.00			Milepoints: From:25.3 To: 25.6 Purpose and Need: ECONOMIC DEVELOPMENT / I-CHANGE RECONST(O)		Tota	ı	\$640,000
JEFFERSON	2002	05 _ 21.03	I-265	.300	SNYDER FREEWAY; RECONSTRUCT 2 RAMPS AT I-265/I-64 INTERCHANGE EAST	FUNDING	PHASE	YEAR	AMOUNT
	00	Parent No.:			OF LOUISVILLE. (ADDITIONAL FUNDING FOR C PHASE)	IM	С	2013	\$15,000,000
	2000	05 _ 21.00			Milepoints: From:25.3 To: 25.6 Purpose and Need: ECONOMIC DEVELOPMENT / PREFINANCD CONVRSN(O)		Tota		\$15,000,000
JEFFERSON	2008	05 _ 21.04	1-265	.300	SNYDER FREEWAY; RECONSTRUCT 2 RAMPS AT I-265/I-64 INTERCHANGE EAST	FUNDING	PHASE	YEAR	AMOUNT
		Parent No.:			OF LOUISVILLE. (ADDITIONAL FUNDING FOR C PHASE)	IM	С	2014	\$12,000,000
	2000	05 _ 21.00			Milepoints: From:25.3 To: 25.6 Purpose and Need: ECONOMIC DEVELOPMENT / PREFINANCD CONVRSN(O)		Tota	1	\$12,000,000
JEFFERSON	2000	05 _ 28.00	I-264	.100	WATTERSON EXPWY; WESTPORT RD I-CHANGE CONSTRUCT NEW I-CHANGE AT	FUNDING	PHASE	YEAR	AMOUNT
		Parent No.:			WESTPORT RD. (2004BOPP)(2006BOPP)(TO BE LET WITH 5-28.10) Milepoints: From:20.848 To: 20.948	NH	U	2008	\$650,000
	2000	05 _ 28.00			Purpose and Need: RELIABILITY / NEW INTERCHANGE(O)	NH	С	2008	\$26,000,000
							Tota	1	\$26,650,000
JEFFERSON	2000	05 _ 28.10	KY-1447	1.000	WESTPORT ROAD HUBBARDS LANE TO WATTERSON (LOU T.I.P.) (KYTC	FUNDING	PHASE	YEAR	AMOUNT
		Parent No.:			MATCH)(TO BE LET WITH 5-28.00) (SUBJECT TO FISCAL CONSTRAINT PENDING MPO TIP).	SLO	С	2008	\$6,890,00
	2000	05 _ 28.10			Milepoints: From:.926 To: 2.002 Purpose and Need: RELIABILITY / MAJOR WIDENING(O)		Tota	1	\$6,890,000
JEFFERSON	2004	05 _ 28.70	KY-1447	6.000	LANDSCAPING FOR THE WESTPORT ROAD CORRIDOR FROM HUBBARDS LANE	FUNDING	PHASE	YEAR	AMOUNT
		Parent No.:			TO HURSTBOURNE PARKWAY. (2004BOPC) Milepoints: From:.926 To: 5.245	SP	С	2010	\$1,130,000
	2000	05 _ 28.00			Purpose and Need: RELIABILITY / TRANSP ENHANCEMENT(P)		Tota	1	\$1,130,000
JEFFERSON	2000	05 _ 41.00	I-265	.300	SNYDER FREEWAY; RECONSTRUCT I-265/US-60 INTERCHANGE TO ENHANCE	FUNDING	PHASE	YEAR	AMOUNT
		Parent No.:			CAPACITY AND SAFETY (DESIGNED WITH 5-21.00); ALT. 1 IMPROVEMENTS ON SOUTH SIDE. (2006BOPP)	IM	R	2010	\$110,000
	2000	05 . 41.00			Milepoints: From:26.645 To: 26.945	IM	U	2010	\$370,000
					Purpose and Need: ECONOMIC DEVELOPMENT / I-CHANGE RECONST(O)	IM	С	2011	\$3,680,000
							Tota	ı	\$4,160,000

Page:	61

COUNTY	ITEM	NO. & PARENT NO.	ROUTE	LENGT	H DESCRIPTION	FU	VD-SCHEDU	LING INFORMA	ATION
JEFFERSON	2004	05 _ 48.10	I-71	2.500	ADDITION OF NB AND SB AUX. LANES ON 1-71 NEAR KENNEDY, INCLUDING OPERATIONAL IMPROVEMENTS TO THE ZORN INTERCHANGE. (2004BOPC)	FUNDING	PHASE	YEAR	AMOUN
	2000	Parent No.:			Milepoints: From:0 To: 2.5	NH	R	2010	\$1,110,00
	2000	05 _ 48.02			Purpose and Need: RELIABILITY / RECONSTRUCTION(O)	NH	U	2010	\$1,090,00
						NH	С	2012	\$20,250,00
							Tota	1	\$22,450,00
JEFFERSON	2004	05 _ 48.20	I-71	2.200	ADDITION OF NB AND SB AUXILIARY LANES ON 1-71 AND 1-264 INCLUDING A	FUNDING	PHASE	YEAR	AMOUN
		Parent No.:			POSSIBLE FLYOVER FROM I-71SB TO US-42 INTERCHANGE. (2004BOPC) Milepoints: From:3.6 To: 5.8	NH	R	2012	\$2,320,00
	2000	05 _ 48.02			Purpose and Need: RELIABILITY / RECONSTRUCTION(O)	NH	U	2012	\$1,130,00
						NH	С	2014	\$15,820,00
							Tota	1	\$19,270,00
JEFFERSON	2004	05 _ 48.30	I-71	2.300	RECONSTRUCTION OF THE I-71/I-265 (SNYDER FREEWAY) INTERCHANGE.	FUNDING	PHASE	YEAR	AMOUNT
		Parent No.:			(2004BOPC)(08CCR) Milepoints: From:7.5 To: 9.8	NH	D	2011	\$2,590,00
	2000	05 _ 48.02			Purpose and Need: RELIABILITY / RECONSTRUCTION(O)		Tota	1	\$2,590,000
JEFFERSON	2004	05 _ 48.90	I-71		TRIMARC IMPROVEMENTS ON I-71 FROM NEAR KENNEDY (MP 0.00) TO THE GENE	FUNDING	PHASE	YEAR	AMOUN
JEFFERSON	2004	05 _ 48.90 Parent No.:	1-71		SNYDER FREEWAY (MP 9.80). (2004BOPC)				
	2000	05 _ 48.02			Milepoints: From:0 To: 9.8	SP	С	2011	\$6,730,00
					Purpose and Need: RELIABILITY / ITS(P)		Tota	1	\$6,730,00
JEFFERSON	2000	05 _ 52.00	I-64	.200	RE-CONSTRUCT 1-64/HURSTBOURNE PARKWAY INTERCHANGE AND RAMPS AND	FUNDING	PHASE	YEAR	AMOUN
		Parent No.:			OTHER NEEDED IMPROVEMENTS TO HURSTBOURNE PARKWAY.(08CCR) Milepoints: From:14.894 To: 15.094	IM	R	2010	\$2,210,00
	2000	05 _ 52.00			Purpose and Need: ECONOMIC DEVELOPMENT / I-CHANGE RECONST(O)	IM	U	2010	\$3,250,00
						IM	С	2010	\$10,000,00
							Tota	1	\$15,460,00
JEFFERSON	2002	05 _ 52.01	I-64	.200	RE-CONSTRUCT I-64/HURSTBOURNE PARKWAY INTERCHANGE AND RAMPS AND	FUNDING	PHASE	YEAR	AMOUN
		Parent No.:			OTHER NEEDED IMPROVEMENTS TO HURSTBOURNE PARKWAY. (ADDITIONAL FUNDING FOR C PHASE)	IM	С	2013	\$15,000,00
	2000	05 _ 52.00			Milepoints: From:14.894 To: 15.094		Total	1	\$15,000,00
					Purpose and Need: ECONOMIC DEVELOPMENT / PREFINANCD CONVRSN(O)				410,000,00
JEFFERSON	2002	05 _ 52.02	I-64	.200	RE-CONSTRUCT I-64/HURSTBOURNE PARKWAY INTERCHANGE AND RAMPS AND OTHER NEEDED IMPROVEMENTS TO HURSTBOURNE PARKWAY, (ADDITIONAL	FUNDING	PHASE	YEAR	AMOUN
		Parent No.:			FUNDING FOR C PHASE)	IM	С	2014	\$8,750,00
	2000	05 _ 52.00			Milepoints: From:14.894 To: 15.094 Purpose and Need: ECONOMIC DEVELOPMENT / PREFINANCD CONVRSN(O)		Tota	I	\$8,750,00
JEFFERSON	2000	05 _ 63.00	I-64	.300	I-64 BRIDGE (SHERMAN MINTON) OVER OHIO RIVER @ LOUISVILLE (B279); JOINT	FUNDING	PHASE	YEAR	AMOUN
9DFFER90N	2000	05 _ 03.00 Parent No.:			PROJECT WITH INDIANA TO PERFORM IN-DEPTH INSPECTION.	IM	C	2008	\$160,00
	2000	05 _ 63.00			Milepoints: From:0 To:.316 Purpose and Need: SAFETY / BRIDGE INSPECTION(P)	1141	C Total		\$160,00
JEFFERSON	2000	05 _ 64.00	I-64	.300	I-64 BRIDGE (SHERMAN MINTON) OVER THE OHIO RIVER @ LOUISVILLE (B279); JOINT PROJECT WITH INDIANA TO PAINT THIS BRIDGE.	FUNDING	PHASE	YEAR	AMOUN
	2000	Parent No.:			Milepoints: From:0 To: .316	IM	С	2008	\$4,160,00
	2000	05 _ 64.00			Purpose and Need: RELIABILITY / BRIDGE PAINTING(P)		Total	1	\$4,160,00

COUNTY	ITEM N	O. & PARENT NO.	ROUTE	LENGTH	I DESCRIPTION	FU	JND-SCHEDU	LING INFORM	ATION
JEFFERSON	2004	05 _ 65.10	I-64	4.600	WIDEN 1-64 TO 6-LANES FROM NEAR THE SNYDER FREEWAY TO 0.77 MILE WEST OF THE SHELBY COUNTY LINE. (NH PORTION)(08CCR)	FUNDING	PHASE	YEAR	AMOUNT
	2000	Parent No.: 05 _ 65.00			Milepoints: From:18.6 To: 23.2 Purpose and Need: RELIABILITY / MAJOR WIDENING(O)	NHG	C Tota	2009 I	\$24,960,000 \$24,960,000
JEFFERSON	2004	05 _ 65.11	I-64	4.600	WIDEN 1-64 TO 6-LANES FROM JUST WEST OF THE SNYDER FREEWAY TO 0.77 MILE WEST OF THE SHELBY COUNTY LINE. (IM PORTION)(08CCR)	FUNDING	PHASE	YEAR	AMOUNT
	2000	Parent No.: 05 _ 65.01			Milepoints: From:18.6 To: 23.2 Purpose and Need: RELIABILITY / MAJOR WIDENING(O)	IMG	C Tota	2009 1	\$16,640,000 \$16,640,000
JEFFERSON	2004	05 _ 65.20	I-64	4.800	WIDEN 1-64 TO 6-LANES FROM 0.77 MILE WEST OF THE JEFFERSON/SHELBY	FUNDING	PHASE	YEAR	AMOUNT
SHELBY	2000	Parent No.: 05 _ 65.00			COUNTY LINE TO JUST WEST OF THE EASTBOUND REST AREA. (2006BOPP)(NH PORTION) Milepoints: From:23.2 To: 23.974	NH	C Tota	2014 I	\$30,270,000 \$30,270,000
					Milepoints: From:23.974 To: 28 Purpose and Need: RELIABILITY / MAJOR WIDENING(O)				,
JEFFERSON SHELBY	2004	05 _ 65.21 Parent No.:	I-64	12.700	WIDEN 1-64 TO 6-LANES FROM 0.77 MILE WEST OF THE JEFFERSON/SHELBY COUNTY LINE TO 0.737 MILE EAST OF THE KY-53 INTERCHANGE AT	FUNDING	PHASE	YEAR 2009	AMOUNT \$2,840,000
	2000	05 _ 65.01			SHELBYVILLE. Milepoints: From:23.2 To: 23.974 Milepoints: From:23.974 To: 35.9	STP	U	2009	\$3,120,000
					Purpose and Need: RELIABILITY / MAJOR WIDENING(O)		Tota	1	\$5,960,000
JEFFERSON SHELBY	2006	05 _ 65.22 Parent No.:	I-64	4.800	WIDEN I-64 TO 6-LANES FROM 0.77 MILE WEST OF THE JEFFERSON/SHELBY COUNTY LINE TO JUST WEST OF THE EASTBOUND REST AREA. (2006BOPC) Milepoints: From:23.2 To: 23.974	FUNDING STP	PHASE C	YEAR 2013	AMOUNT \$20,180,000
	2004	05 _ 65.20			Milepoints: From:23.2 To: 23.974 Milepoints: From:23.974 To: 28 Purpose and Need: RELIABILITY / MAJOR WIDENING(O)		Tota		\$20,180,000
JEFFERSON	2002	05 <u>91.01</u>	CS-1001B	1.500	RIVER ROAD FROM EAST OF BEARGRASS CREEK NEAR POPE AVE. TO ZORN AVE. (03KYD)	FUNDING	PHASE	YEAR	AMOUNT
	2002	Parent No.: 05 _ 91.01			Milepoints: From:1.6 To: 2.925 Purpose and Need: RELIABILITY / MAJOR WIDENING(O)	KYD	R Tota	2008 1	\$700,000 \$700,000
JEFFERSON	2000	05 _ 91.02	CS-1001B	1.500	RIVER ROAD FROM EAST OF BEARGRASS CREEK NEAR POPE AVE. TO ZORN AVE. (LOU T.I.P.) (KYTC MATCH) (SEE 5-91.07 FOR ADDITIONAL 'KYD' FUNDING FOR R	FUNDING	PHASE	YEAR	AMOUNT
	2000	Parent No.: 05 _ 91.02			PHASE.) (SUBJECT TO FISCAL CONSTRAINT PENDING MPO TIP). Milepoints: From:1.6 To: 2.925 Purpose and Need: RELIABILITY / MAJOR WIDENING(O)	SLO SLO	R U	2008 2008	\$3,190,000 \$930,000
						SLO	C Tota	2009 1	\$7,780,000 \$11,900,000
JEFFERSON	2000	05 _ 110.00	US-31	1.100	CLEAN AND PAINT THE GEORGE ROGERS CLARK MEMORIAL BRIDGE CARRYING US-31 OVER THE OHIO RIVER BETWEEN LOUISVILLE, KENTUCKY	FUNDING	PHASE	YEAR	AMOUNT
	2000	Parent No.: 05 _ 110.00			AND JEFFERSONTOWN, INDIANA (THIS STRUCTURE IS 100% OWNED AND MAINTAINED BY KENTUCKY) (B118) Milepoints: From:0 To: 1.089 Purpose and Need: RELIABILITY / BRIDGE PAINTING(P)	SP	C Tota	2010 I	\$2,710,000 \$2,710,000

COUNTY	ITEM !	NO. & PARENT NO.	ROUTE	LENGT	H DESCRIPTION	FU	ND-SCHEDU	LING INFORM	ATION
JEFFERSON	2000	05 _ 122.00	KY-1065	.200	MAJOR REVISION OF THE INTERSECTION LOCATED AT THE OUTER LOOP, FEGENBUSH LANE, AND BEULAH CHURCH ROAD, TURN LANE TO BE COMPLETED	FUNDING	PHASE	YEAR	AMOUNT
	2000	Parent No.:			BY TRANSPORTATION CABINET PER AGREEMENT. (04CCN)(08CCR)	SP	R	2010	\$4,830,000
	2000	05 . 122.00			Milepoints: From:9.944 To: 10.009	SP	U	2010	\$2,290,000
					Purpose and Need: SAFETY / SAFETY(P)	SP	С	2012	\$4,440,000
							Tota	1	\$11,560,000
JEFFERSON	2000	05 _ 136.00	I-265		CLEAN AND PAINT ALL STEEL BRIDGES AND STEEL BEARINGS ON THE GENE	FUNDING	PHASE	YEAR	AMOUNT
		Parent No.:			SNYDER FREEWAY Milepoints: From: To:	SP	С	2010	\$3,790,000
	2000	05 _ 136.00			Purpose and Need: RELIABILITY / BRIDGE PAINTING(P)		Tota	1	\$3,790,000
JEFFERSON	2006	05 _ 159.10	I-64	.400	PRIORITY SECTION - ADD AUXILIARY LANE ON I-64WB AS IT APPROACHES I-264.	FUNDING	PHASE	YEAR	AMOUNT
	-000	Parent No.:			(2006BOPC)	IM	U	2009	\$630,000
	2000	05 . 159.00			Milepoints: From:.502 To:.779 Purpose and Need: RELIABILITY / RECONSTRUCTION(O)	IM	c	2009	\$2,200,000
							Tota		
								1	\$2,830,000
JEFFERSON	2006	05 _ 183.00	-		SIGNAL SYSTEM IMPROVEMENTS IN JEFFERSON COUNTY.	FUNDING	PHASE	YEAR	AMOUNT
		Parent No.:			Milepoints: From: To:	SP	С	2010	\$500,000
	2006	05 . 183.00			Purpose and Need: RELIABILITY / SIGNAL SYS IMPROVE(P)		Tota		\$500,000
JEFFERSON	2006	05 _ 183.01	-		SIGNAL SYSTEM IMPROVEMENTS IN JEFFERSON COUNTY. Milepoints: From: To:	FUNDING	PHASE	YEAR	AMOUNT
	2006	Parent No.: 05 _ 183.01			Milepoints: From: To: Purpose and Need: RELIABILITY / SIGNAL SYS IMPROVE(P)	SP	С	2010	\$910,000
	2000	05 _ 105.01			•		Tota	1	\$910,000
JEFFERSON	2006	05 _ 205.00	I-65		RECONSTRUCT SECOND CURVE ONLY ON I-65 SOUTHBOUND RAMP AT KY-1065	FUNDING	PHASE	YEAR	AMOUNT
		Parent No.:			(OUTER LOOP). Milepoints: From:0 To: .621	IM	С	2010	\$1,550,000
	2006	05 _ 205.00			Purpose and Need: SAFETY / SAFETY(P)		Tota	1	\$1,550,000
JEFFERSON	2006	05 _ 208.00	US-60	.100	EXTEND LEFT TURN LANE ON US-60 AT I-265 NORTHBOUND.	FUNDING	PHASE	YEAR	AMOUNT
	2000	Parent No.:			Milepoints: From:12 To: 12.1	SP	C	2010	\$90,000
	2006	05 _ 208.00			Purpose and Need: SAFETY / SAFETY(P)	51			
							Tota	1	\$90,000
JEFFERSON	2000	05 _ 247.10	KY-1450	1.600	WIDEN BLUE LICK ROAD FROM SNYDER FREEWAY NORTH TO KY-61 (LOU T.LP.)	FUNDING	PHASE	YEAR	AMOUNT
		Parent No.:			(SECTION 2) (RU-04DEOB)(08CCR) Milepoints: From:1.873 To: 3.542	SPB	R	2009	\$9,560,000
	1996	05 _ 247.00			Purpose and Need: RELIABILITY / MAJOR WIDENING(O)	SP	U	2010	\$6,600,000
						SP	С	2012	\$13,500,000
							Tota	1	\$29,660,000
JEFFERSON	2000	05 _ 247.20	KY-1450	1.900	WIDEN BLUE LICK ROAD FROM BULLITT COUNTY LINE NORTH TO THE SNYDER	FUNDING	PHASE	YEAR	AMOUNT
	-000	Parent No.:			FREEWAY (LOU T.I.P.)(08CCR)	SPB	R	2009	\$9,270,000
	1996	05 _ 247.00			Milepoints: From:0 To: 1.873 Purpose and Need: RELIABILITY / MAJOR WIDENING(O)	SP	U	2009	\$5,270,000
					rupos una recaricamenta i / major miderino(0)		Tota		
							1018	1	\$17,460,000

COUNTY	ITEM	NO. & PARENT NO.	ROUTE	LENGTH	DESCRIPTION	FU	JND-SCHEDU	LING INFORMATIO)N
JEFFERSON	2006	05 _ 254.00	KY-1747	.100	EXTEND DUAL LEFT TURN LANES ON KY-1747 (HURSTBOURNE LN) AT BUNSEN	FUNDING	PHASE	YEAR	AMOUNT
		Parent No.:			PKWY. Milepoints: From:11.409 To: 11.509	SP	D	2010	\$20,000
	2006	05 . 254.00			Purpose and Need: SAFETY / SAFETY(P)	SP	С	2010	\$210,000
							Total		\$230,000
JEFFERSON	2006	05 _ 256.00	I-264	.100	AUXILIARY LANE ON I-264 EASTBOUND AT US-42 TO RELIEVE RAMP	FUNDING	PHASE	YEAR	AMOUNT
		Parent No.:			CONGESTION.	IM	С	2010	\$1,350,000
	2006	05 _ 256.00			Milepoints: From:21.71 To: 21.81 Purpose and Need: RELIABILITY / MINOR WIDENING(O)		Total		
									\$1,350,000
JEFFERSON	2006	05 _ 263.00	I-265	.700	IMPROVE I-265/KY-61 (PRESTON HWY) INTERCHANGE AS RECOMMENDED BY KIPDA'S INTERCHANGE STUDY.	FUNDING	PHASE	YEAR	AMOUNT
		Parent No.:			Milepoints: From:11.3 To: 12	IM	С	2009	\$2,590,000
	2006	05 _ 263.00			Purpose and Need: SAFETY / SAFETY(P)		Total		\$2,590,000
JEFFERSON	2007	05 064.00	I-265	.800	IMPROVE I-265/US-31E (BARDSTOWN RD) INTERCHANGE AS RECOMMENDED BY	FUNDING	PHASE	YEAR	AMOUNT
JEFFERSON	2006	05 _ 264.00 Parent No.:	1-205	.000	KIPDA'S INTERCHANGE STUDY.				
	2006	05 _ 264.00			Milepoints: From:16.9 To: 17.7	IM	С	2008	\$1,560,000
					Purpose and Need: SAFETY / SAFETY(P)		Total		\$1,560,000
JEFFERSON	2006	05 _ 266.00	I-265	.600	IMPROVE I-265/KY-155 (TAYLORSVILLE RD) INTERCHANGE AS RECOMMENDED	FUNDING	PHASE	YEAR	AMOUNT
		Parent No.:			BY KIPDA'S INTERCHANGE STUDY. Milepoints: From:22.8 To: 23.4	IM	С	2008	\$60,000
	2006	05 . 266.00			Purpose and Need: SAFETY / SAFETY(P)		Total		\$60,000
			I-265	.500					
JEFFERSON	2006	05 _ 271.00	1-205	.500	IMPROVE I-265/KY-146 (LAGRANGE RD) INTERCHANGE AS RECOMMENDED BY KIPDA'S INTERCHANGE STUDY.	FUNDING	PHASE	YEAR	AMOUNT
	2006	Parent No.: 05 _ 271.00			Milepoints: From:30 To: 30.5	IM	С	2009	\$2,530,000
					Purpose and Need: SAFETY / SAFETY(P)		Total		\$2,530,000
JEFFERSON	2006	05 _ 284.00	KY-841	.800	IMPROVE KY-841/STONESTREET ROAD INTERCHANGE AS RECOMMENDED BY	FUNDING	PHASE	YEAR	AMOUNT
		Parent No.:			KIPDA'S INTERCHANGE STUDY. Milepoints: From:2.7 To: 3.5	STP	С	2010	\$360,000
	2006	05 _ 284.00			Purpose and Need: SAFETY / SAFETY(P)		Total		\$360,000
HEFFERSON.			I-64	.700	IMPROVE I-64/KY-913 (BLANKENBAKER RD) INTERCHANGE AS RECOMMENDED	FUNDING		YEAR	AMOUNT
JEFFERSON	2006	05 _ 286.00 Parent No.:	1-04	.700	BY KIPDA'S INTERCHANGE STUDY.		PHASE		AMOUNT
	2006	05 _ 286.00			Milepoints: From:16.8 To: 17.55	IM	С	2009	\$2,170,000
	2000	20000			Purpose and Need: SAFETY / SAFETY(P)		Total		\$2,170,000
JEFFERSON	2002	05 _ 320.20	KY-22	.520	IMPLEMENT TRAFFIC FLOW IMPROVEMENT FROM CHAMBERLAIN LANE TO KY-	FUNDING	PHASE	YEAR	AMOUNT
		Parent No.:			1694. (LOCAL PARTICIPATION)(2002BOPC)(TO BE LET WITH 5-320.30 AND 5- 320.40)(ALL WORK BY LOU.METRO).	SP	С	2010	\$5,000,000
	2000	05 . 320.00			Milepoints: From:4.03 To: 4.42 Purpose and Need: SAFETY / SAFETY(P)		Total		\$5,000,000
	_		КҮ-22	.200		TITLE		VE A D	
JEFFERSON	2004	05 _ 320.40	R1-22	.200	RECONSTRUCT KY-22 FROM HITT ROAD TO MURPHY LANE. (DESIGN AND ROW BY AGREEMENT WITH METRO LOUISVILLE; UTILITIES AND CONSTRUCTION BY	FUNDING	PHASE	YEAR	AMOUNT
		Parent No.:			KYTC) (TO BE LET WITH 5-320.20 AND 5-320.30)(06CCN) (2004BOPC)(08CCR)	SPB	С	2009	\$920,000
	2000	05 . 320.00			Milepoints: From:5.185 To: 5.639		Total		

Page: 64

FY - 2008 THRU FY - 2014

					FI - 2006 INKU FI - 2014				
COUNTY	ITEM	NO. & PARENT NO.	ROUTE	LENGT	H DESCRIPTION	FL	JND-SCHEDU	LING INFORM	ATION
IEFFERSON	2000	05 _ 323.01	KY-1931	2.600	WIDEN GREENWOOD ROAD FROM GREENBELT HWY TO DIXIE HWY (US-31W) (5- LANE IMPROVEMENT) (98CCR)(R-04DEOB)(04CCR)(BOP2006P)	FUNDING	PHASE	YEAR	AMOUNT
	2000	Parent No.:			Milepoints: From:.54 To: 3.148	SP	R	2010	\$10,480,000
	2000	05 . 323.01			Purpose and Need: RELIABILITY / MAJOR WIDENING(O)	SP	U	2010	\$3,940,000
						SP	С	2013	\$12,170,000
							Tota	1	\$26,590,000
JEFFERSON	2000	05 _ 344.01	KY-1747	1.600	WIDEN SOUTHBOUND HURSTBOURNE LANE TO 3 LANES FROM US-60 TO I-64. (06CCR)(03KYD)(2006BOPP)(SEE 5-344.02 FOR KYD C PHASE)	FUNDING	PHASE	YEAR	AMOUNT
		Parent No.:			(00CCR)(03K1D)(2006BOFF)(SEE 5-344.02 FOR KYD C PHASE) Milepoints: From:11.89 To: 13.503	SP	R	2010	\$1,680,000
	2000	05 _ 344.00			Purpose and Need: RELIABILITY / RECONSTRUCTION(O)	SP	U	2010	\$1,670,000
						SP	С	2012	\$3,960,000
							Tota	1	\$7,310,000
JEFFERSON	2006	05 _ 344.02	KY-1747	.100	SOUTHBOUND HURSTBOURNE LANE: IMPROVEMENTS TO THE US-60 AND	FUNDING	PHASE	YEAR	AMOUNT
		Parent No.:			HURSTBOURNE LANE INTERSECTION. (TOTAL KYD = 1	SP	R	2010	\$1,160,000
	2000	05 . 344.01			MILLION)(06CCR)(2006BOPC) Milepoints: From:13.453 To: 13.553	SP	U	2010	\$780,000
					Purpose and Need: RELIABILITY / RECONSTRUCTION(O)	KYD	c	2010	\$700,000
							Tota	1	\$2,640,000
JEFFERSON	2008	05 _ 344.03	KY-1747	.100	SOUTHBOUND HURSTBOURNE LANE: IMPROVEMENTS TO THE US-60 AND	FUNDING	PHASE	YEAR	AMOUNT
		Parent No.:			HURSTBOURNE LANE INTERSECTION. (ADDITIONAL AMOUNT NEEDED TO SUPPLEMENT "KYD" FUNDS TO COVER COST)	SP	С	2010	\$700,000
	2006	05 _ 344.02			Milepoints: From:13.453 To: 13.553 Purpose and Need: RELIABILITY / RECONSTRUCTION(O)		Tota	1	\$700,000
JEFFERSON	2000	05 _ 353.00	CR-1006C	.850	ENGLISH STATION ROAD IN LOUISVILLE; WIDEN TO 3 LANES FROM AVOCA	FUNDING	PHASE	YEAR	AMOUNT
		Parent No.:			ROAD TO AIKEN ROAD. (SUBJECT TO FISCAL CONSTRAINT PENDING MPO TIP).	SLO	R	2009	\$2,210,000
	1998	05 _ 965.08			Milepoints: From:.773 To: 1.236	SLO	U	2009	\$220,000
					Purpose and Need: RELIABILITY / MINOR WIDENING(O)	SLO	С	2012	\$3,290,000
							Tota	1	\$5,720,000
JEFFERSON	2004	05 _ 371.11	KY-22	.400	INTERSECTION SAFETY IMPROVEMENTS ON KY-22 AT TEN BROECK WAY	FUNDING	PHASE	YEAR	AMOUNT
	2001	Parent No.:			INCLUDING PROVIDING LEFT TURN LANES. (2004BOPC) (DESIGN SHOWN UNDER	SP	R	2010	\$740,000
	1998	05 _ 371.00			371.01). Milepoints: From:2.85 To: 2.95	SP	K U	2010	\$840.000
					Purpose and Need: SAFETY / SAFETY(P)	SP	c	2010	\$1,190,000
							Tota		\$2,770,000
IFFERRAN	200.6	05 051 12	KY-22	.400	RECONSTRUCT KY-22 AT SPRINGCREST DRIVE. (06CCN) (2004BOPC)	FUNDING	PHASE	YEAR	AMOUNT
JEFFERSON	2004	05 _ 371.12 Parent No.:	13.1-22	100	Milepoints: From: .982 To: 1.382				AMOUNT
	1998	Parent No.: 05 . 371.00			Purpose and Need: SAFETY / SAFETY(P)	SP	R	2010	\$420,000
	1770					SP	U	2010	\$630,000
						SP	С	2012	\$1,190,000
							Tota	1	\$2,240,000

COUNTY	ITEM	NO. & PARENT NO.	ROUTE	LENGTH	DESCRIPTION	FU	IND-SCHEDU	ULING INFORM	ATION
JEFFERSON	2004	05 _ 371.13	КҮ-22	.400	RECONSTRUCT KY-22 AT GOOSE CREEK ROAD. (06CCN) (2004BOPC)	FUNDING	PHASE	YEAR	AMOUNT
	1000	Parent No.:			Milepoints: From:2.13 To: 2.53 Purpose and Need: SAFETY / SAFETY(P)	SP	R	2010	\$630,000
	1998	05 . 371.00			rurpose and Need: SAFETT / SAFETT(r)	SP	U	2010	\$730,000
						SP	С	2012	\$1,250,000
							Tota	ıl	\$2,610,000
JEFFERSON	2004	05 _ 371.14	КҮ-22	.500	RECONSTRUCT KY-22 AT BARBOUR LANE. (06CCN) (2004BOPC)	FUNDING	PHASE	YEAR	AMOUNT
		Parent No.:			Milepoints: From:1.512 To: 2.012	SP	R	2010	\$690,000
	1998	05 _ 371.00			Purpose and Need: SAFETY / SAFETY(P)	SP	U	2010	\$580,000
						SP	С	2012	\$1,410,000
							Tota	ıl	\$2,680,000
JEFFERSON	2004	05 05115	KY-22	.400	RECONSTRUCT KY-22 AT A VENUE OF THE WOODS AND CHATSWORTH. (06CCN)	FUNDING	PHASE	YEAR	AMOUNT
JEFFERSON	2004	05 371.15	K1-22	.400	(2004BOPC)				
	1998	Parent No.: 05 _ 371.00			Milepoints: From:.623 To: 1.023	SP	R	2010	\$530,000
	1770	05 : 571.00			Purpose and Need: SAFETY / SAFETY(P)	SP	U	2010	\$630,000
						SP	С	2012	\$1,190,000
							Tota	al	\$2,350,000
JEFFERSON	2004	05 _ 371.16	CS-2458C	.200	INTERSECTION IMPROVEMENT ON OLD KY-22 AT HERR LANE AND THE	FUNDING	PHASE	YEAR	AMOUNT
		Parent No.:			ENTRANCE TO BALLARD HIGH SCHOOL. (06CCR)(2004BOPC) Milepoints: From:.338 To: .538	SP	R	2010	\$1,470,000
	1998	05 _ 371.00			Purpose and Need: SAFETY / SAFETY(P)	SP	U	2010	\$1,150,000
						SP	С	2012	\$1,360,000
							Tota	վ	\$3,980,000
JEFFERSON	2006	05 _ 373.01	KY-1819		CONSTRUCTION OF WATTERSON TRAIL AND PLANTSIDE DRIVE,	FUNDING	PHASE	YEAR	AMOUNT
JEFFERSON	2000	Parent No.:			JEFFERSONTOWN. (2006KYD)(SEE 5-373.00 FOR "SP" COMPONENT)	KYD	C	2010	
	2006	05 . 373.01			Milepoints: From:10.75 To: 10.85	KID			\$603,000
					Purpose and Need: RELIABILITY / RECONSTRUCTION(O)		Tota	ıl	\$603,000
JEFFERSON	2000	05 _ 378.10	I-65	.100	EXTEND/RECONSTRUCT THE I-65 SB RAMP TO BROOK STREET IN MEDICAL AREA	FUNDING	PHASE	YEAR	AMOUNT
		Parent No.:			(LOU T.I.P.) (SUBJECT TO FISCAL CONSTRAINT PENDING MPO TIP). Milepoints: From:0 To: .155	SLO	С	2009	\$4,160,000
	1998	05 _ 378.00			Purpose and Need: RELIABILITY / RECONSTRUCTION(O)		Tota	ıl	\$4,160,000
			1.65	100					
JEFFERSON	2004	05 _ 378.11	I-65	.100	RENOVATE I-65 BROOK ST. RAMP, LOUISVILLE. (2006KYD)(SEE 5-378.10 FOR "SLO" COMPONENT)	FUNDING	PHASE	YEAR	AMOUNT
	2004	Parent No.: 05 278 11			Milepoints: From:0 To: .155	KYD	С	2008	\$500,000
	2004	05 _ 378.11			Purpose and Need: RELIABILITY / RECONSTRUCTION(O)		Tota	al and a second s	\$500,000
JEFFERSON	2006	05 _ 389.00	I-264	.870	RECONSTRUCT SHAWNEE EXPRESSWAY NB RAMP TO WB I-64.	FUNDING	PHASE	YEAR	AMOUNT
JEI I EROON	2000	Parent No.:			Milepoints: From:0 To: .314	IM	C	2009	\$4,790,000
	2006	05 _ 389.00			Purpose and Need: RELIABILITY / I-CHANGE RECONST(O)	1171			
							Tota	ıl	\$4,790,000

COUNTY	ITEM	NO. & PARENT NO.	ROUTE	LENGT	H DESCRIPTION	FU	ND-SCHEDU	JLING INFORMA	FION
JEFFERSON	2004 2004	05 _ 393.02 Parent No.: 05 _ 393.02			21ST CENTURY PARKS PROJECT IN LOUISVILLE, KENTUCKY. (2005HPP-KY163) Milepoints: From: To: Purpose and Need: RELIABILITY / TRANSP ENHANCEMENT(P)	FUNDING HPP	PHASE C Tota	YEAR 2008 I	AMOUNT \$7,845,000 \$7,845,000
JEFFERSON	2004 2004	05 _ 393.03 Parent No.: 05 _ 393.03	-		21ST CENTURY PARKS PROJECT IN LOUISVILLE, KENTUCKY. (2005HPP-KY163) Milepoints: From: To: Purpose and Need: RELIABILITY / TRANSP ENHANCEMENT(P)	FUNDING HPP	PHASE C Tota	YEAR 2009	AMOUNT \$7,845,000 \$7,845,000
JEFFERSON	2008 2008	05 _ 393.04 Parent No.: 05 _ 393.04	-		21ST CENTURY PARKS PROJECT IN LOUISVILLE, KENTUCKY. (2005HPP-KY163) Milepoints: From: To: Purpose and Need: RELIABILITY / TRANSP ENHANCEMENT(P)	FUNDING HPP	PHASE C Tota	YEAR 2010 I	AMOUNT \$7,845,000 \$7,845,000
JEFFERSON	2008 2008	05 _ 393.05 Parent No.: 05 _ 393.05	-		21ST CENTURY PARKS PROJECT IN LOUISVILLE, KENTUCKY. (2005HPP-KY163) Milepoints: From: To: Purpose and Need: RELIABILITY / TRANSP ENHANCEMENT(P)	FUNDING HPP	PHASE C Tota	YEAR 2011 I	AMOUNT \$7,845,000 \$7,845,000
JEFFERSON	2000 2000	05 _ 401.00 Parent No.: 05 _ 401.00	KY-913	.600	EXTEND BLANKENBAKER ROAD FROM BLANKENBAKER ACCESS ROAD TO TAYLORSVILLE ROAD (LOU T.I.P.)(KYTC MATCH) (SUBJECT TO FISCAL CONSTRAINT PENDING MPO TIP). Milepoints: From: To: Purpose and Need: RELIABILITY / NEW ROUTE(O)	FUNDING SLO SLO	PHASE U C Tota	YEAR 2008 2009	AMOUN1 \$1,000,00 \$5,000,00 \$6,000,00
JEFFERSON	2000 2000	05 _ 403.00 Parent No.: 05 _ 403.00	CR-1002M	1.800	WIDEN COOPER CHAPEL RD ADDING TURN LANE AT INTERSECTIONS FROM PRESTON HWY TO SMYRNA RD (LOU T.LP.)(ALL WORK BY LOUISVILLE METRO)(LOCAL MATCH) (SUBJECT TO FISCAL CONSTRAINT PENDING MPO TIP). Milepoints: From:0 To: 1.853 Purpose and Need: RELIABILITY / MINOR WIDENING(O)	FUNDING SLO	PHASE C Tota	YEAR 2008	AMOUNI \$6,500,00 \$6,500,000
JEFFERSON	2004 2000	05 _ 404.01 Parent No.: 05 _ 404.00	-	2.700	EXTEND COOPER CHAPEL ROAD FROM BEULAH CHURCH ROAD TO BARDSTOWN ROAD (LOU T.I.P.) (ALL WORK BY LOUISVILLE METRO)(LOCALMATCH)(2004BOPC) (SUBJECT TO FISCAL CONSTRAINT PENDING MPO TIP). Milepoints: From: To: Purpose and Need: RELIABILITY / NEW ROUTE(O)	FUNDING SLO	PHASE R Tota	YEAR 2012 I	AMOUNT \$3,200,000 \$3,200,000
JEFFERSON	2004 2004	05 _ 413.00 Parent No.: 05 _ 413.00	US-150	.100	ALIGN INTERSECTION OF BROADWAY AND 18TH STREET IN DOWNTOWN LOUISVILLE. (TO BE LET BY LOU. METRO) (SUBJECT TO FISCAL CONSTRAINT PENDING MPO TIP). Milepoints: From:1.07 To: 1.12 Purpose and Need: SAFETY / SAFETY(P)	FUNDING SLO SLO	PHASE U C Tota	YEAR 2008 2008	AMOUNT \$60,000 \$260,000 \$320,000
JEFFERSON	2004 2004	05 _ 417.00 Parent No.: 05 _ 417.00	US-60		FRANKFORT AVENUE; REALIGN INTERSECTION WITH STILZ AND HILLCREST. (TO BE LET BY LOU METRO). (SUBJECT TO FISCAL CONSTRAINT PENDING MPO TIP). Milepoints: From:1.9 To: 2 Purpose and Need: RELIABILITY / PE & ENVIRONMENTAL(O)	FUNDING SLO	PHASE D Tota	YEAR 2008	AMOUNT \$70,000 \$70,000

09 JUN 2009

COUNTY	ITEM NO. & PARENT NO.	ROUTE	LENGTH DESCRIPTION	FUND-SCHEDULING INFORMATION
JEFFERSON	2004 05 _ 437.01 Parent No.: 2004 05 _ 437.00	KY-907	.700 WIDEN SOUTHSIDE DRIVE (KY-907) TO 5 LANES FROM NEW CUT ROAD TO NATIONAL TURNPIKE. (2004BOPC) (SUBJECT TO FISCAL CONSTRAINT PENDING MPO TIP). Milepoints: From:6.31 To: 7.036 Purpose and Need: RELIABILITY / MAJOR WIDENING(O)	FUNDING PHASE YEAR AMOUNT SLO D 2009 \$550,000 SLO R 2009 \$670,000 SLO U 2010 \$680,000 Total \$1,900,000 \$1,900,000
JEFFERSON OLDHAM BULLITT	2006 05 439.03 Parent No.: 2004 05 439.02		CONSTRUCTION OF VARIOUS SIDEWALK PROJECTS IN LOUISVILLE METRO ON VARIOUS LOCALLY MAINTAINED ROADS. (2006BOPC) (SUBJECT TO FISCAL CONSTRAINT PENDING MPO TIP). Milepoints: From: To: Milepoints: From: To: Milepoints: From: To: Purpose and Need: SAFETY / BIKE/PED FACIL(O)	FUNDINGPHASEYEARAMOUNTSLOC2008\$70,000Total\$70,000
JEFFERSON OLDHAM BULLITT	2004 05 . 440.00 Parent No.: 2004 05 . 440.00	-	INSTALLATION OF SIDEWALKS TO FIX GAPS IN PEDESTRIAN NETWORK ON VARIOUS STATE MAINTAINED ROADS IN THE LOUISVILLE URBANIZED AREA. (SUBJECT TO FISCAL CONSTRAINT PENDING MPO TIP). Milepoints: From: To: Milepoints: From: To: Milepoints: From: To: Purpose and Need: SAFETY / BIKE/PED FACIL(O)	FUNDINGPHASEYEARAMOUNTSLOC2008\$70,000Total\$70,000
JEFFERSON OLDHAM BULLITT	2004 05 . 440.01 Parent No.: 2004 05 . 440.01		INSTALLATION OF SIDEWALKS TO FIX GAPS IN PEDESTRIAN NETWORK ON VARIOUS STATE MAINTAINED ROADS IN THE LOUISVILLE URBANIZED AREA. (SUBJECT TO FISCAL CONSTRAINT PENDING MPO TIP). Milepoints: From: To: Milepoints: From: To: Milepoints: From: To: Purpose and Need: SAFETY / BIKE/PED FACIL(O)	FUNDINGPHASEYEARAMOUNTSLOC2009\$40,000Total\$40,000
JEFFERSON OLDHAM BULLITT	2004 05 - 440.02 Parent No.: 2004 05 - 440.02	-	INSTALLATION OF SIDEWALKS TO FIX GAPS IN PEDESTRIAN NETWORK ON VARIOUS STATE MAINTAINED ROADS IN THE LOUISVILLE URBANIZED AREA. (SUBJECT TO FISCAL CONSTRAINT PENDING MPO TIP). Milepoints: From: To: Milepoints: From: To: Milepoints: From: To: Purpose and Need: SAFETY / BIKE/PED FACIL(O)	FUNDINGPHASEYEARAMOUNTSLOC2010\$40,000Total\$40,000
JEFFERSON	2004 05 _ 442.00 Parent No.: 2000 05 _ 965.09		SENECA PARK LOOP EXTENSIONS (EAST AND WEST). (LOCAL MATCH)(ALL WORK BY LOUISVILLE METRO)(2004BOPC) (SUBJECT TO FISCAL CONSTRAINT PENDING MPO TIP). Milepoints: From: To: Purpose and Need: SAFETY / BIKE/PED FACIL(O)	FUNDINGPHASEYEARAMOUNTSLOC2008\$320,000Total\$320,000
JEFFERSON	2004 05 442.02 Parent No.: 2004 05 442.00	-	SENECA PARK LOOP EXTENSIONS (EAST AND WEST). (LOCAL MATCH)(ALL WORK BY LOUISVILLE METRO)(2004BOPC) (SUBJECT TO FISCAL CONSTRAINT PENDING MPO TIP). Milepoints: From: To: Purpose and Need: SAFETY / BIKE/PED FACIL(O)	FUNDINGPHASEYEARAMOUNTSLOC2008\$650,000Total\$650,000

COUNTY	ITEM	NO. & PARENT NO.	ROUTE	LENGTH	DESCRIPTION	FL	ND-SCHEDU	LING INFORMA	TION
JEFFERSON	2004	05 _ 443.10	KY-2053	.300	MT. WASHINGTON ROAD (KY-2053) SECTION 1; FROM PRESTON TO MAPLE WAY. (KYTC MATCH)(2004BOPC)	FUNDING	PHASE	YEAR	AMOUNT
		Parent No.:			Milepoints: From:0 To: .343	SLO	D	2008	\$320,000
	2004	05 _ 443.00			Purpose and Need: RELIABILITY / RECONSTRUCTION(O)	SLO	R	2009	\$490,000
						SLO	U	2010	\$120,000
							Total	1	\$930,000
JEFFERSON	2004	05 _ 443.20	KY-2053	2.460	MT. WASHINGTON ROAD (KY-2053) SECTION 2; FROM MAPLE WAY TO CEDAR	FUNDING	PHASE	YEAR	AMOUNT
		Parent No.:			CREEK RD. (KYTC MATCH)(2004BOPC)	SLO	D	2010	\$290,000
	2004	05 _ 443.00			Milepoints: From:.343 To: 2.804 Purpose and Need: RELIABILITY / RECONSTRUCTION(O)	010	Total		\$290,000
							1000	•	\$290,000
JEFFERSON	2000	05 _ 445.00	KY-2845	.200	REALIGN INTERSECTION OF KY-2845 (MANSLICK RD.) AND PENNSYLVANIA RUN	FUNDING	PHASE	YEAR	AMOUNT
		Parent No.:			RD. (SUBJECT TO FISCAL CONSTRAINT PENDING MPO TIP). Milepoints: From:2.8 To: 3	SLO	R	2008	\$210,000
	2000	05 _ 965.09			Purpose and Need: RELIABILITY / MATCHED FED FUNDS(O)	SLO	U	2010	\$60,000
					•	SLO	С	2011	\$710,000
							Total	1	\$980,000
JEFFERSON	2000	05 _ 446.00	KY-155	.756	RECONSTRUCT INTERSECTION OF KY-155 AND KY-148. (SUBJECT TO FISCAL	FUNDING	PHASE	YEAR	AMOUNT
JEFFERSON	2000		K1-155	.750	CONSTRAINT PENDING MPO TIP).				
	2000	Parent No.: 05 _ 965.09			Milepoints: From:3.947 To: 4.703	SLO	R	2010	\$580,000
	2000	05 . 905.09			Purpose and Need: RELIABILITY / MATCHED FED FUNDS(O)	SLO	U	2010	\$340,000
						SLO	С	2011	\$940,000
							Total	1	\$1,860,000
JEFFERSON	2002	05 _ 501.00			TREVILLIAN WAY. (04KYD-KY079)	FUNDING	PHASE	YEAR	AMOUNT
		Parent No.:			Milepoints: From: To:	KYD	С	2008	\$400.000
	2002	05 . 501.00			Purpose and Need: DEFINED BY CONGRESS / SAFETY(P)		Total		\$400,000
JEFFERSON	2004	05 _ 502.00	-		LOUISVILLE MEDICAL CENTER DEVELOPMENT CORPORATION PROJECT, KENTUCKY. (05KYD-KY092)(ALL WORK BY LMCDC VIA AN INTERAGENCY	FUNDING	PHASE	YEAR	AMOUNT
		Parent No.:			AGREEMENT)	KYD	С	2008	\$492,000
	2004	05 . 502.00			Milepoints: From: To:		Total	I	\$492,000
					Purpose and Need: RELIABILITY / MATCHED FED FUNDS(O)				
JEFFERSON	2004	05 _ 507.00	-		IMPROVEMENTS ALONG US 60 AT BEARGRASS CREEK, KENTUCKY: BIKE/PED	FUNDING	PHASE	YEAR	AMOUNT
		Parent No.:			FACILITIES AND CURB & DRAINAGE IMPROVEMENTS WITHIN BEARGRASS CREEK WATERSHED ALONG US 60 IN MIDDLETOWN, (05KYD-KY091)(ALL WORK	KYD	С	2008	\$295,000
	2004	05 _ 507.00			BY METRO LOUISVILLE VIA AN INTERAGENCY AGREEMENT)		Total	1	\$295,000
					Milepoints: From: To: Purpose and Need: DEFINED BY CONGRESS / BIKE/PED FACIL(O)				φ295,000
	_							XZE A P	
JEFFERSON	2006	05 710.02	-		LOUISVILLE BRIDGES; SECTION ONE - KENNEDY INTERCHANGE ENVIRONMENTAL & HISTORIC MITIGATION AND ENHANCEMENTS.(08CCR)	FUNDING	PHASE	YEAR	AMOUNT
	2006	Parent No.: 05 _ 710.02			Milepoints: From: To:	GAR	С	2008	\$8,200,000
	2000	0.5 _ /10.02			Purpose and Need: RELIABILITY / ENVIRO MITIGATION(P)		Total	1	\$8,200,000
JEFFERSON	2006	05 _ 710.03			LOUISVILLE BRIDGES; SECTION ONE - KENNEDY INTERCHANGE	FUNDING	PHASE	YEAR	AMOUNT
SEFFERSON	2000	05 _ /10.03 Parent No.:			ENVIRONMENTAL & HISTORIC MITIGATION AND ENHANCEMENTS. (08CCR)				
	2006	05 . 710.03			Milepoints: From: To:	GAR	С	2009	\$8,500,000
					Purpose and Need: RELIABILITY / ENVIRO MITIGATION(P)		Total	I	\$8,500,000

COUNTY	ITEM	NO. & PARENT NO.	ROUTE	LENGTH	DESCRIPTION	FUND-SCHEDULING INFORMA	TION
JEFFERSON	2006	05 _ 710.04 Parent No.:	-	EN	UISVILLE BRIDGES; SECTION ONE - KENNEDY INTERCHANGE VIRONMENTAL & HISTORIC MITIGATION AND ENHANCEMENTS.(08CCR)	FUNDING PHASE YEAR GAR C 2010	AMOUNT \$6,900,000
	2006	05 _ 710.04			epoints: From: To: pose and Need: RELIABILITY / ENVIRO MITIGATION(P)	Total	\$6,900,000
JEFFERSON	2006	05 _ 710.05	-		UISVILLE BRIDGES; SECTION ONE - KENNEDY INTERCHANGE VIRONMENTAL & HISTORIC MITIGATION AND ENHANCEMENTS.	FUNDING PHASE YEAR	AMOUNT
	2006	Parent No.: 05 _ 710.05		Mil	epoints: From: To: pose and Need: RELIABILITY / ENVIRO MITIGATION(P)	NH C 2011 Total	\$7,150,000 \$7,150,000
JEFFERSON	2006	05 _ 710.06 Parent No.:	-	LC	UISVILLE BRIDGES; SECTION ONE - KENNEDY INTERCHANGE VIRONMENTAL & HISTORIC MITIGATION AND ENHANCEMENTS.	FUNDING PHASE YEAR	AMOUNT
	2006	05 _ 710.06			epoints: From: To: pose and Need: RELIABILITY / ENVIRO MITIGATION(P)	NH C 2012 Total	\$4,500,000 \$4,500,000
JEFFERSON	2008	05 _ 710.07			UISVILLE BRIDGES; SECTION ONE - KENNEDY INTERCHANGE VIRONMENTAL & HISTORIC MITIGATION AND ENHANCEMENTS.	FUNDING PHASE YEAR	AMOUNT
	2008	Parent No.: 05 _ 710.07			epoints: From: To: pose and Need: RELIABILITY / ENVIRO MITIGATION(P)	NH C 2013 Total	\$1,050,000 \$1,050,000
JEFFERSON	2008	05 _ 710.08	-		UISVILLE BRIDGES; SECTION ONE - KENNEDY INTERCHANGE VIRONMENTAL & HISTORIC MITIGATION AND ENHANCEMENTS.	FUNDING PHASE YEAR	AMOUNT
	2008	Parent No.: 05 _ 710.08		Mil	epoints: From: To: pose and Need: RELIABILITY / ENVIRO MITIGATION(P)	NH C 2014 Total	\$1,100,000 \$1,100,000
JEFFERSON	2006	05 _ 711.20	-		UISVILLE BRIDGES; SECTION ONE - KENNEDY INTERCHANGE DESIGN. (08CCR)	FUNDING PHASE YEAR	AMOUNT
	2006	Parent No.: 05 _ 711.20			epoints: From: To: pose and Need: RELIABILITY / I-CHANGE RECONST(O)	GAR D 2008 Total	\$18,026,000 \$18,026,000
JEFFERSON	2006	05 _ 711.21	-		UISVILLE BRIDGES; SECTION ONE - KENNEDY INTERCHANGE DESIGN. (08CCR)	FUNDING PHASE YEAR	AMOUNT
	2006	Parent No.: 05 _ 711.21			epoints: From: To: pose and Need: RELIABILITY / I-CHANGE RECONST(O)	GAR D 2008 Total	\$12,017,000 \$12,017,000
JEFFERSON	2006	05 _ 711.30	-		UISVILLE BRIDGES; SECTION ONE - KENNEDY INTERCHANGE DESIGN. (08CCR) epoints: From: To:	FUNDING PHASE YEAR	AMOUNT
	2006	Parent No.: 05 _ 711.30			pose and Need: RELIABILITY / I-CHANGE RECONST(O)	GAR D 2009 Total	\$13,920,000 \$13,920,000
JEFFERSON	2006	05 _ 711.31	-		UISVILLE BRIDGES; SECTION ONE - KENNEDY INTERCHANGE DESIGN. (08CCR)	FUNDING PHASE YEAR	AMOUNT
	2006	Parent No.: 05 _ 711.31			epoints: From: To: pose and Need: RELIABILITY / I-CHANGE RECONST(O)	GAR D 2009 Total	\$9,280,000 \$9,280,000
JEFFERSON	2008	05 _ 711.40	-		UISVILLE BRIDGES; SECTION ONE - KENNEDY INTERCHANGE DESIGN. (08CCR)	FUNDING PHASE YEAR	AMOUNT
	2008	Parent No.: 05 _ 711.40			epoints: From: To: pose and Need: RELIABILITY / I-CHANGE RECONST(O)	GAR D 2010 Total	\$13,920,000 \$13,920,000

COUNTY	ITEM	NO. & PARENT NO.	ROUTE	LENGTH	DESCRIPTION	I	UND-SCHEDU	LING INFORMATI	ON
JEFFERSON	2008	05 _ 711.41	-		JISVILLE BRIDGES; SECTION ONE - KENNEDY INTERCHANGE DESIGN. ((YEAR	AMOUNT
	2008	Parent No.: 05 _ 711.41			points: From: To: ose and Need: RELIABILITY / I-CHANGE RECONST(O)	GAR	D Total	2010	\$9,280,000 \$9,280,000
JEFFERSON	2006	05 _ 712.10	-		JISVILLE BRIDGES; SECTION ONE - KENNEDY INTERCHANGE RIGHT OF CCR)	FWAY. FUNDING	G PHASE	YEAR	AMOUNT
	2006	Parent No.: 05 _ 712.10		Mile	points: From: To: ose and Need: RELIABILITY / I-CHANGE RECONST(O)	GAR	R Total	2010 I	\$13,400,000 \$13,400,000
JEFFERSON	2006	05 _ 712.30	-		JISVILLE BRIDGES; SECTION ONE - KENNEDY INTERCHANGE RIGHT OF	F WAY. FUNDING	G PHASE	YEAR	AMOUNT
	2006	Parent No.: 05 _ 712.30			points: From: To: ose and Need: RELIABILITY / I-CHANGE RECONST(O)	IF	R Total	2011	\$20,400,000 \$20,400,000
JEFFERSON	2006	05 _ 712.40			JISVILLE BRIDGES; SECTION ONE - KENNEDY INTERCHANGE RIGHT OF	FWAY. FUNDING		YEAR	AMOUNT
	2006	Parent No.: 05 _ 712.40			points: From: To: ose and Need: RELIABILITY / I-CHANGE RECONST(O)	JM4	R Total	2012 I	\$15,500,000 \$15,500,000
JEFFERSON	2008	05 _ 712.50	-		JISVILLE BRIDGES; SECTION ONE - KENNEDY INTERCHANGE RIGHT OF			YEAR	AMOUNT
	2008	Parent No.: 05 _ 712.50			points: From: To: ose and Need: RELIABILITY / I-CHANGE RECONST(O)	JM4	R Total	2013	\$11,770,000 \$11,770,000
JEFFERSON	2006	05 _ 713.00	-		JISVILLE BRIDGES; SECTION ONE - KENNEDY INTERCHANGE UTILITIES	S. FUNDING	G PHASE	YEAR	AMOUNT
	2006	Parent No.: 05 _ 713.00			points: From: To: ose and Need: RELIABILITY / I-CHANGE RECONST(O)	IF	U Total	2011	\$8,900,000 \$8,900,000
JEFFERSON	2006	05 _ 713.10	-		JISVILLE BRIDGES; SECTION ONE - KENNEDY INTERCHANGE UTILITIES	5. Funding	G PHASE	YEAR	AMOUNT
	2006	Parent No.: 05 _ 713.10			points: From: To: ose and Need: RELIABILITY / I-CHANGE RECONST(O)	JM4	U Total	2012	\$9,250,000 \$9,250,000
JEFFERSON	2008	05 _ 713.20	-		JISVILLE BRIDGES; SECTION ONE - KENNEDY INTERCHANGE UTILITIES	S. FUNDING	G PHASE	YEAR	AMOUNT
	2008	Parent No.: 05 _ 713.20			points: From: To: ose and Need: RELIABILITY / I-CHANGE RECONST(O)	IF	U Total	2013	\$19,300,000 \$19,300,000
JEFFERSON	2008	05 _ 713.30	-		JISVILLE BRIDGES; SECTION ONE - KENNEDY INTERCHANGE UTILITIES			YEAR	AMOUNT
	2008	Parent No.: 05 _ 713.30			points: From: To: ose and Need: RELIABILITY / I-CHANGE RECONST(O)	JM4	U Total	2014 I	\$10,000,000 \$10,000,000
JEFFERSON	2006	05 _ 715.20	-		JISVILLE BRIDGES; SECTION ONE - KENNEDY INTERCHANGE STRUCTION. (08CCR)	FUNDING	G PHASE	YEAR	AMOUNT
	2006	Parent No.: 05 _ 715.20		Mile	points: From: To: ose and Need: RELIABILITY / I-CHANGE RECONST(O)	GAR	C Total	2009	\$24,270,000 \$24,270,000

COUNTY	ITEM	NO. & PARENT NO.	ROUTE	LENGTH DESCRIPTION	FUND-SCHEDULING INFORMATION
JEFFERSON	2006	05 _ 715.21 Parent No.:	-	LOUISVILLE BRIDGES; SECTION ONE - KENNEDY INTERCHANGE CONSTRUCTION. (08CCR)	FUNDINGPHASEYEARAMOUNTGARC2009\$16,180,000
	2006	05 . 715.21		Milepoints: From: To: Purpose and Need: RELIABILITY / I-CHANGE RECONST(O)	GAR C 2009 \$16,180,000 Total \$16,180,000
JEFFERSON	2006	05 _ 715.30	-	LOUISVILLE BRIDGES; SECTION ONE - KENNEDY INTERCHANGE CONSTRUCTION, (08CCR)	FUNDING PHASE YEAR AMOUNT
	2006	Parent No.: 05 _ 715.30		Milepoints: From: To: Purpose and Need: RELIABILITY / I-CHANGE RECONST(O)	GAR C 2010 \$5,800,000 Total \$5,800,000
JEFFERSON	2006	05 <u>715.31</u>	-	LOUISVILLE BRIDGES; SECTION ONE - KENNEDY INTERCHANGE CONSTRUCTION. (08CCR)	FUNDING PHASE YEAR AMOUNT
	2006	Parent No.: 05 _ 715.31		Milepoints: From: To: Purpose and Need: RELIABILITY / I-CHANGE RECONST(O)	GAR C 2010 \$3,870,000 Total \$3,870,000
JEFFERSON	2008	05 <u>715.40</u>	-	LOUISVILLE BRIDGES; SECTION ONE - KENNEDY INTERCHANGE CONSTRUCTION.	FUNDING PHASE YEAR AMOUNT
	2008	Parent No.: 05 _ 715.40		Milepoints: From: To: Purpose and Need: RELIABILITY / I-CHANGE RECONST(O)	IF C 2013 \$67,900,000 Total \$67,900,000
JEFFERSON	2008	05 _ 715.41	-	LOUISVILLE BRIDGES; SECTION ONE - KENNEDY INTERCHANGE CONSTRUCTION.	FUNDING PHASE YEAR AMOUNT
	2008	Parent No.: 05 _ 715.41		Milepoints: From: To: Purpose and Need: RELIABILITY / I-CHANGE RECONST(O)	JM4 C 2013 \$45,300,000 Total \$45,300,000
JEFFERSON	2008	05 _ 715.50	-	LOUISVILLE BRIDGES; SECTION ONE - KENNEDY INTERCHANGE CONSTRUCTION.	FUNDING PHASE YEAR AMOUNT
	2008	Parent No.: 05 _ 715.50		Milepoints: From: To: Purpose and Need: RELIABILITY / I-CHANGE RECONST(O)	IF C 2014 \$83,300,000 Total \$83,300,000
JEFFERSON	2008	05 _ 715.51	-	LOUISVILLE BRIDGES; SECTION ONE - KENNEDY INTERCHANGE CONSTRUCTION.	FUNDING PHASE YEAR AMOUNT
	2008	Parent No.: 05 _ 715.51		Milepoints: From: To: Purpose and Need: RELIABILITY / I-CHANGE RECONST(O)	IF C 2014 \$55,500,000 Total \$55,500,000
JEFFERSON	2008	05 _ 720.00	-	LOUISVILLE BRIDGES; SECTION TWO - DOWNTOWN BRIDGE ENVIRONMENTAL & HISTORIC MITIGATION AND ENHANCEMENTS.(08CCR)	FUNDING PHASE YEAR AMOUNT
	2008	Parent No.: 05 _ 720.00		Milepoints: From: To: Purpose and Need: RELIABILITY / ENVIRO MITIGATION(P)	GAR C 2008 \$230,000 Total \$230,000
JEFFERSON	2008	05 _ 720.01	-	LOUISVILLE BRIDGES; SECTION TWO - DOWNTOWN BRIDGE ENVIRONMENTAL & HISTORIC MITIGATION AND ENHANCEMENTS. (08CCR)	FUNDING PHASE YEAR AMOUNT
	2008	Parent No.: 05 _ 720.01		Milepoints: From: To: Purpose and Need: RELIABILITY / ENVIRO MITIGATION(P)	GAR C 2009 \$240,000 Total \$240,000
JEFFERSON	2006	05 _ 721.20	-	LOUISVILLE BRIDGES; SECTION TWO - DOWNTOWN BRIDGE DESIGN (KY SHARE). (08CCR)	FUNDING PHASE YEAR AMOUNT
	2006	Parent No.: 05 _ 721.20		SHARE). (USUCR) Milepoints: From: To: Purpose and Need: RELIABILITY / NEW ROUTE(O)	GAR D 2008 \$3,870,000 Total \$3,870,000

COUNTY	ITEM	I NO. & PARENT NO.	ROUTE	LENGTH	DESCRIPTION		FUND-SCHEDU	JLING INFORMATION	
JEFFERSON	2006	05 _ 721.30	-		UISVILLE BRIDGES; SECTION TWO - DOWNTOWN BRIDGE DESIGN (F	XY FUNDI	NG PHASE	YEAR	AMOUNT
		Parent No.:			ARE). (08CCR) epoints: From: To:	GAR	D	2009	\$2,530,000
	2006	05 _ 721.30			oose and Need: RELIABILITY / NEW ROUTE(O)		Tota	1	\$2,530,000
JEFFERSON	2006	05 _ 730.20			UISVILLE BRIDGES; SECTION FOUR - EAST END BRIDGE APPROACH	FUNDI	NG PHASE	YEAR	AMOUNT
		Parent No.:			VIRONMENTAL MITIGATION. (08CCR) epoints: From: To:	GAR	С	2008	\$2,600,000
	2006	05 . 730.20			ose and Need: RELIABILITY / AIR QUALITY(P)		Tota	1	\$2,600,000
JEFFERSON	2006	05 _ 730.30	-		UISVILLE BRIDGES; SECTION FOUR - EAST END BRIDGE APPROACH VIRONMENTAL MITIGATION. (08CCR)	FUNDI	NG PHASE	YEAR	AMOUNT
		Parent No.:			points: From: To:	GAR	С	2009	\$624,000
	2006	05 _ 730.30		Purp	oose and Need: RELIABILITY / AIR QUALITY(P)		Tota	l	\$624,000
JEFFERSON	2006	05 _ 730.40	-		UISVILLE BRIDGES; SECTION FOUR - EAST END BRIDGE APPROACH	FUNDE	NG PHASE	YEAR	AMOUNT
		Parent No.:			VIRONMENTAL MITIGATION. (08CCR) points: From: To:	GAR	С	2010	\$1,900,000
	2006	05 . 730.40			oose and Need: RELIABILITY / AIR QUALITY(P)		Tota	1	\$1,900,000
JEFFERSON	2006	05 _ 731.20	-		UISVILLE BRIDGES; SECTION FOUR - EAST END BRIDGE APPROACH	DESIGN. FUNDI	NG PHASE	YEAR	AMOUNT
		Parent No.:		,	CCR) epoints: From: To:	GAR	D	2008	\$5,730,000
	2006	05 . 731.20			some and Need: RELIABILITY / NEW ROUTE(O)		Tota	1	\$5,730,000
JEFFERSON	2006	05 _ 731.30	-		UISVILLE BRIDGES; SECTION FOUR - EAST END BRIDGE APPROACH	DESIGN. FUNDI	NG PHASE	YEAR	AMOUNT
		Parent No.:			CCR) epoints: From: To:	GAR	D	2009	\$5,960,000
	2006	05 . 731.30			points. From. Fo. Post and Need: RELIABILITY / NEW ROUTE(O)		Tota	1	\$5,960,000
JEFFERSON	2008	05 _ 731.40	-		UISVILLE BRIDGES; SECTION FOUR - EAST END BRIDGE APPROACH	DESIGN. FUNDI	NG PHASE	YEAR	AMOUNT
		Parent No.:		(CCR)	GAR	D	2010	\$710,000
	2008	05 _ 731.40			points: From: To: bose and Need: RELIABILITY / NEW ROUTE(O)		Tota		\$710,000
JEFFERSON	2006	05 _ 732.20	-		UISVILLE BRIDGES; SECTION FOUR - EAST END BRIDGE APPROACH	RIGHT OF FUNDE	NG PHASE	YEAR	AMOUNT
		Parent No.:			Y. (08CCR) epoints: From: To:	GAR	R	2009	\$17,900,000
	2006	05 . 732.20			some and Need: RELIABILITY / NEW ROUTE(O)		Tota	1	\$17,900,000
JEFFERSON	2008	05 _ 732.30	-		UISVILLE BRIDGES; SECTION FOUR - EAST END BRIDGE APPROACH	RIGHT OF FUNDE	NG PHASE	YEAR	AMOUNT
		Parent No.:			Y. (08CCR) epoints: From: To:	GAR	R	2010	\$13,700,000
	2008	05 . 732.30			soose and Need: RELIABILITY / NEW ROUTE(O)		Tota	1	\$13,700,000
JEFFERSON	2006	05 _ 733.20	-		UISVILLE BRIDGES; SECTION FOUR - EAST END BRIDGE APPROACH	UTILITIES. FUNDI	NG PHASE	YEAR	AMOUNT
		Parent No.:		,	CCR) epoints: From: To:	GAR	U	2009	\$1,900,000
	2006	05 . 733.20			points: From: 10: pose and Need: RELIABILITY / NEW ROUTE(O)		Tota		\$1.900.000
									φ1,200,000

COUNTY	ITEM	NO. & PARENT NO.	ROUTE	LENGTH	DESCRIPTION	FI	UND-SCHEDU	LING INFORMA	TION
JEFFERSON	2006	05 _ 733.30	-		UISVILLE BRIDGES; SECTION FOUR - EAST END BRIDGE APPROACH UTILITIES.	FUNDING	PHASE	YEAR	AMOUNT
		Parent No.:			CCR) epoints: From: To:	GAR	U	2010	\$1,650,000
	2006	05 . 733.30			pose and Need: RELIABILITY / NEW ROUTE(O)		Total		\$1,650,000
JEFFERSON	2006	05 _ 735.40	-		UISVILLE BRIDGES; SECTION FOUR - EAST END BRIDGE APPROACH	FUNDING	PHASE	YEAR	AMOUNT
		Parent No.:			DNSTRUCTION. epoints: From: To:	IF	С	2011	\$60,500,000
	2006	05 _ 735.40			pose and Need: RELIABILITY / NEW ROUTE(O)		Total		\$60,500,000
JEFFERSON	2006	05 _ 735.80	-		UISVILLE BRIDGES; SECTION FOUR - EAST END BRIDGE APPROACH	FUNDING	PHASE	YEAR	AMOUNT
		Parent No.:			NSTRUCTION. epoints: From: To:	IF	С	2012	\$86,850,000
	2006	05 _ 735.80			pose and Need: RELIABILITY / NEW ROUTE(O)		Total		\$86,850,000
JEFFERSON	2006	05 _ 735.81	-		UISVILLE BRIDGES; SECTION FOUR - EAST END BRIDGE APPROACH	FUNDING	PHASE	YEAR	AMOUNT
		Parent No.:			INSTRUCTION.	IF	С	2012	\$87,800,000
	2006	05 _ 735.81			epoints: From: To: pose and Need: RELIABILITY / NEW ROUTE(O)	_	Total		\$87,800,000
JEFFERSON	2006	05 _ 736.00	-	LC	UISVILLE BRIDGES; SECTION FOUR - EAST END BRIDGE APPROACH	FUNDING	PHASE	YEAR	AMOUNT
	2000	Parent No.:			INSTRUCTION.	JM4	С	2013	\$87,800,000
	2006	05 . 736.00			epoints: From: To: pose and Need: RELIABILITY / NEW ROUTE(O)		Total		\$87,800,000
JEFFERSON	2008	05 _ 736.01	-		UISVILLE BRIDGES; SECTION FOUR - EAST END BRIDGE APPROACH	FUNDING	PHASE	YEAR	AMOUNT
		Parent No.:			NSTRUCTION. epoints: From: To:	IF	С	2013	\$90,000,000
	2008	05 . 736.01			pose and Need: RELIABILITY / NEW ROUTE(O)		Total		\$90,000,000
JEFFERSON	2008	05 _ 736.02	-		UISVILLE BRIDGES; SECTION FOUR - EAST END BRIDGE APPROACH	FUNDING	PHASE	YEAR	AMOUNT
		Parent No.:			DNSTRUCTION. epoints: From: To:	IF	С	2013	\$90,000,000
	2006	05 _ 735.00			pose and Need: RELIABILITY / NEW ROUTE(O)		Total		\$90,000,000
JEFFERSON	2006	05 _ 736.20	-		UISVILLE BRIDGES; SECTION FOUR - EAST END BRIDGE APPROACH	FUNDING	PHASE	YEAR	AMOUNT
		Parent No.:			DNSTRUCTION. epoints: From: To:	IF	С	2014	\$85,513,000
	2006	05 . 736.20			pose and Need: RELIABILITY / NEW ROUTE(O)		Total		\$85,513,000
JEFFERSON	2006	05 _ 736.21	-	LC	UISVILLE BRIDGES; SECTION FOUR - EAST END BRIDGE APPROACH	FUNDING	PHASE	YEAR	AMOUNT
		Parent No.:			INSTRUCTION.	JM4	С	2014	\$85,513,000
	2006	05 _ 735.00			epoints: From: To: pose and Need: RELIABILITY / NEW ROUTE(O)		Total		\$85,513,000
JEFFERSON	2008	05 _ 740.00	-	LC	UISVILLE BRIDGES; SECTION FIVE - EAST END OHIO RIVER BRIDGE	FUNDING	PHASE	YEAR	AMOUNT
		Parent No.:		EN	VIRONMENTAL & HISTORIC MITIGATION AND ENHANCEMENTS. (08CCR)	GAR	С	2008	\$230,000
	2008	05 _ 740.00			epoints: From: To: pose and Need: RELIABILITY / ENVIRO MITIGATION(P)	UAN	Total		
				2.01			Total		\$230,000

COUNTY	ITEM	NO. & PARENT NO.	ROUTE	LENGTH	DESCRIPTION	FI	FUND-SCHEDULING INFORMATION			
JEFFERSON	2008	05 _ 740.01			LOUISVILLE BRIDGES; SECTION FIVE - EAST END OHIO RIVER BRIDGE ENVIRONMENTAL & HISTORIC MITIGATION AND ENHANCEMENTS. (08CCR)	FUNDING	PHASE	YEAR	AMOUNT	
	2008	Parent No.: 05 _ 740.01			Milepoints: From: To: Purpose and Need: RELIABILITY / ENVIRO MITIGATION(P)	GAR	C Tota	2009 I	\$240,000 \$240,000	
JEFFERSON	2006 2006	05 _ 741.20 Parent No.: 05 _ 741.20	-		LOUISVILLE BRIDGES; SECTION FIVE - EAST END OHIO RIVER BRIDGE DESIGN. (08CCR) Milepoints: From: To: Purpose and Need: RELIABILITY / NEW ROUTE(O)	FUNDING	PHASE	YEAR	AMOUNT	
						GAR	D Tota	2008 1	\$5,600,000 \$5,600,000	
JEFFERSON	2006	05 _ 741.30 Parent No.: 05 _ 741.30			LOUISVILLE BRIDGES; SECTION FIVE - EAST END OHIO RIVER BRIDGE DESIGN. (08CCR) Milepoints: From: To: Purpose and Need: RELIABILITY / NEW ROUTE(O)	FUNDING	PHASE	YEAR	AMOUNT	
						GAR	D Tota	2009 1	\$2,400,000 \$2,400,000	
JEFFERSON	2006	05 _ 745.00	arent No.:		LOUISVILLE BRIDGES; SECTION FIVE - EAST END OHIO RIVER BRIDGE CONSTRUCTION.	FUNDING	PHASE	YEAR	AMOUNT	
	2006				Milepoints: From: To: Purpose and Need: RELIABILITY / NEW ROUTE(O)	JM4	C Tota	2011 I	\$40,450,000 \$40,450,000	
JEFFERSON	2006	05 _ 745.20	-		LOUISVILLE BRIDGES; SECTION FIVE - EAST END OHIO RIVER BRIDGE CONSTRUCTION.	FUNDING	PHASE	YEAR	AMOUNT	
	2006	Parent No.: 05 _ 745.20			Milepoints: From: To: Purpose and Need: RELIABILITY / NEW ROUTE(O)	IF	C Tota	2012 I	\$43,600,000 \$43,600,000	
JEFFERSON	2006	05 _ 745.40 - Parent No.: 05 _ 745.40	-		LOUISVILLE BRIDGES; SECTION FIVE - EAST END OHIO RIVER BRIDGE CONSTRUCTION. Milepoints: From: To: Purpose and Need: RELIABILITY / NEW ROUTE(O)	FUNDING	PHASE	YEAR	AMOUNT	
	2006			1		IF	C Tota	2013 I	\$45,332,000 \$45,332,000	
JEFFERSON	2006	05 _ 745.60 Parent No.:	0.:		LOUISVILLE BRIDGES; SECTION FIVE - EAST END OHIO RIVER BRIDGE CONSTRUCTION. Milepoints: From: To: Purpose and Need: RELIABILITY / NEW ROUTE(O)	FUNDING	PHASE	YEAR	AMOUNT	
	2006					JM4	C Tota	2014 1	\$46,120,000 \$46,120,000	
JEFFERSON	2004	05 _ 902.00 Parent No.: 99 _ 354.07	KY-155	.300	.300 CONSTRUCT LEFT TURN LANE ON KY-155 AT TUCKER STATION ROAD 0.9 MILE NORTHWEST 1-265 UNDERPASS IN LOUISVILLE. (TO BE LET WITH 5- 266)(2004BOPC) Milepoints: From:6.67 To: 7 Purpose and Need: SAFETY / SAFETY-HAZARD ELIM(P)	FUNDING	PHASE	YEAR	AMOUNT	
	2004					HES HES HES	R U C	2008 2008 2009	\$50,000 \$50,000 \$940,000	
							Tota		\$1,040,000	
JEFFERSON	2006	05 _ 964.10 Parent No.:	I-65	.100	NORTHBOUND I-65/WARNOCK RAMP MODIFICATIONS. (2006BOPC) Milepoints: From:0 To:.14	FUNDING	PHASE	YEAR	AMOUNT	
	2000	Parent No.: 05 _ 964.00			Purpose and Need: SAFETY / SAFETY-HAZARD ELIM(P)	HES HES	U C	2008 2009	\$180,000 \$460,000	
							Tota	1	\$640,000	

COUNTY	ITEM	NO. & PARENT NO.	ROUTE	LENGTH	DESCRIPTION	FU	FUND-SCHEDULING INFORMATION			
JEFFERSON	2008	05 _ 965.15 Parent No.: 05 _ 965.15	-		DEDICATED FEDERAL AID STP FUNDS EARMARKED FOR LOUISVILLE URBANIZED AREA AND SUBJECT TO MPO CONTROL Milepoints: From: To: Purpose and Need: RELIABILITY / MATCHED FED FUNDS(O)	FUNDING	PHASE	YEAR	AMOUNT	
	2008					SLO	C Tota	2013 I	\$6,800,000 \$6,800,000	
JEFFERSON	2008	Parent No.:	ent No.:		DEDICATED FEDERAL AID STP FUNDS EARMARKED FOR LOUISVILLE URBANIZED AREA AND SUBJECT TO MPO CONTROL Milepoints: From: To: Purpose and Need: RELIABILITY / MATCHED FED FUNDS(O)	FUNDING	PHASE	YEAR	AMOUNT	
	2008					SLO	C Tota	2014 1	\$12,800,000 \$12,800,000	
JEFFERSON	1998	05 _ 972.00 Parent No.: 99 _ 134.00	US-42	1.000	US 42, ADD FIFTH (5TH) LANE FOR LEFT TURNS FROM HARRODS CREEK BRIDGE	FUNDING	PHASE	YEAR	AMOUNT	
					TO RIVER ROAD. Milepoints: From:9.628 To: 10.548	SP	R	2010	\$3,150,000	
	1996				Purpose and Need: SAFETY / SAFETY-HAZARD ELIM(P)	SP	U	2010	\$1,040,000	
						SP	С	2012	\$3,790,000	
							Tota	1	\$7,980,000	
JEFFERSON	1996	05 _ 1012.12 -			LOUISVILLE INCIDENT MANAGEMENT PROGRAM (TRIMARC) CONSTRUCTION. (KYTC SHARE)	FUNDING	PHASE	YEAR	AMOUNT	
	100 5	Parent No.:			Milepoints: From: To:	СМ	С	2008	\$1,410,000	
	1996	1996 05 . 1012.01	. 1012.01		Purpose and Need: RELIABILITY / CONGESTION MITIGTN(O)		Tota	1	\$1,410,000	
JEFFERSON	2004	05 <u>1044.00</u> CR	CR-1002L	.100	REPLACE BRIDGE AND APPROACHES ON CR-9999 OVER BEAR CAMP RUN (C08).	FUNDING	PHASE	YEAR	AMOUNT	
		Parent No.:			(SR=4.0) Milepoints: From:.137 To:.141	BRZ	R	2008	\$270,000	
	2004	05 . 1044.00			Purpose and Need: RELIABILITY / BRIDGE REPLACEMENT(P)	BRZ	U	2008	\$210,000	
						BRZ	С	2009	\$320,000	
							Tota	1	\$800,000	
JEFFERSON	2004	Parent No.:		.100	REPLACE BRIDGE AND APPROACHES ON ECHO TRAIL OVER BRUSH RUN (C48) 200 FT. NORTH OF JCT. KY-1819. (SR=32.2) Milepoints: From:.033 To:.041	FUNDING	PHASE	YEAR	AMOUNT	
	2004					BRZ	R	2008	\$110,000	
	2004	05 _ 1047.00			Purpose and Need: RELIABILITY / BRIDGE REPLACEMENT(P)	BRZ	U	2008	\$70,000	
						BRZ	С	2011	\$550,000	
							Tota	1	\$730,000	
JEFFERSON	2004	05 _ 1048.00	CS-1020C	.100	100 REPLACE BRIDGE AND APPROACHES ON WOOD ROAD OVER MIDDLE FORK OF BEARGRASS CREEK (C163) 0.2 MILE NORTH OF WHIPPS MILL. (SR=22.8)	FUNDING	PHASE	YEAR	AMOUNT	
	2004	Parent No.: 05 _ 1048.00			Milepoints: From:.35 To: .45	BRZ	R	2008	\$50,000	
	2004	0.5 . 1040.00			Purpose and Need: RELIABILITY / BRIDGE REPLACEMENT(P)	BRZ	U	2008	\$60,000	
						BRZ	С	2010	\$460,000	
<u> </u>							Tota	1	\$570,000	
JEFFERSON	2004 2004	05 _ 1049.00 Parent No.: 05 _ 1049.00		.100	REPLACE BRIDGE AND APPROACHES ON OLD LAGRANGE ROAD OVER BRANCH OF GOOSE CREEK (C88) 0.3 MILE EAST OF LYNDON LANE (KY-2050). (SR=4.0) Milepoints: From:.34 To:.344 Purpose and Need: RELIABILITY / BRIDGE REPLACEMENT(P)	FUNDING	PHASE	YEAR	AMOUNT	
						BRZ	R	2008	\$70,000	
						BRZ	U	2008	\$80,000	
						BRZ	c	2000	\$440,000	
							Tota		\$590,000	
							1018	•	\$590,000	

COUNTY	ITEM NO. &	PARENT NO.	ROUTE	LENGTH	I DESCRIPTION	FU	JND-SCHEDU	LING INFORM	IATION
JEFFERSON		_ 1050.00 ent No.: _ 1050.00	US-60A	.100	REHAB BRIDGE ON US-60A EASTERN PARKWAY OVER CSX RR AND FLOYD STREET (B138) NEAR U OF L 0.1 MILE WEST OF I-65 UNDERPASS. (SR=59.6) (TO BE LET WITH 5-397). Milepoints: From:3.643 To: 3.795 Purpose and Need: RELIABILITY / BRIDGE REHAB(P)	FUNDING BRO	PHASE C Total	YEAR 2010	AMOUNT \$2,710,000 \$2,710,000
JEFFERSON	2008 05 Pare 2008 05	_ 1052.00 ent No.: _ 1052.00	US-42	.100	REPLACE BRIDGE AND APPROACHES OVER BEARGRASS CREEK ON EAST MAIN STREET 0.25 MILE EAST OF US 31E (BAXTER AVE.) (B347) (SR=25.3). Milepoints: From:.254 To: .265 Purpose and Need: SAFETY / BRIDGE REPLACEMENT(P)	FUNDING BRO BRO BRO	PHASE D U C Total	YEAR 2011 2013 2014	AMOUNT \$150,000 \$50,000 \$450,000 \$650,000
JEFFERSON	Pare	2000.76 ent No.: 2000.70	I-264		SHAWNEE EXPRESSWAY LANDSCAPING; I-264 AT DIXIE HIGHWAY. (2004BOPC) Milepoints: From:7.4 To: 7.455 Purpose and Need: RELIABILITY / TRANSP ENHANCEMENT(P)	FUNDING IM	PHASE C Total	YEAR 2011	AMOUNT \$1,020,000 \$1,020,000
JEFFERSON	Pare	2000.77 ent No.: 2000.70	1-264	7.800	SHAWNEE EXPRESSWAY LANDSCAPING; I-264 FENCING PROJECT. (2002BOPC) Milepoints: From: 46 To: 8.22 Purpose and Need: RELIABILITY / TRANSP ENHANCEMENT(P)	FUNDING IM	PHASE C Total	YEAR 2012	AMOUNT \$110,000 \$110,000
JEFFERSON	2004 05 Pare 2004 05	_ 2036.00 ent No.: _ 2036.00	I-264	.600	MILL 1" THIN OVERLAY ON I-264 EB & WB FROM MP 22.61 TO I-71 (MP 22.97). (08CCN) Milepoints: From:22.61 To: 22.97 Purpose and Need: RELIABILITY / PAVEMENT REHAB-INT(P)	FUNDING	PHASE C Total	YEAR 2009	AMOUNT \$1,500,000 \$1,500,000
JEFFERSON		2043.00 ent No.: 2043.00	I-65	3.160	REPAIR AND GRIND PAVEMENT ON I-65 FROM MP 128.13 TO MP 131.289. (08CCN) Milepoints: From:128.13 To: 131.289 Purpose and Need: RELIABILITY / PAVEMENT REHAB-INT(P)	FUNDING	PHASE C Total	YEAR 2009	AMOUNT \$18,000,000 \$18,000,000
JEFFERSON	2004 05 Pare 2004 05	2044.00 ent No.: 2044.00	1-265	4.500	REPAIR AND GRIND PAVEMENT ON I-265 FROM MP 18.8 TO MP 23.364. (08CCN) Milepoints: From:18.8 To: 23.364 Purpose and Need: RELIABILITY / PAVEMENT REHAB-INT(P)	FUNDING	PHASE C Total	YEAR 2009	AMOUNT \$4,000,000 \$4,000,000
JEFFERSON		2045.00 ent No.: 2045.00	I-264	4.700	REPAIR AND GRIND PAVEMENT ON I-264 FROM MP 13.710 TO MP 18.410. (08CCN) Milepoints: From:13.71 To: 18.41 Purpose and Need: RELIABILITY / PAVEMENT REHAB-INT(P)	FUNDING FS	PHASE C Total	YEAR 2009	AMOUNT \$10,300,000 \$10,300,000
JEFFERSON	2004 05 Pare 2004 05	2047.00 ent No.: 2047.00	I-264	1.000	REPAIR AND GRIND PAVEMENT ON I-264 FROM MP 12.7 TO MP 13.71 (TO BE LET WITH 5-2045.00). (08CCN) Milepoints: From:12.7 To: 13.71 Purpose and Need: RELIABILITY / PAVEMENT REHAB-INT(P)	FUNDING	PHASE C Total	YEAR 2009	AMOUNT \$2,290,000 \$2,290,000
JEFFERSON	2006 05 Pare 2006 99	2702.00 ent No.: 278.14	KY-1703	.810	PAVEMENT REHAB CONSISTING OF DIAMOND GRIND ON KY 1703 IN BOTH DIRECTIONS FROM MP 1.751 TO MP 2.561. (2006BOPC) (07PMP) Milepoints: From:1.751 To: 2.561 Purpose and Need: RELIABILITY / PAVEMENT REHAB-PRI(P)	FUNDING	PHASE C Total	YEAR 2010	AMOUNT \$430,000 \$430,000

Page:	78
09 JUN 2009)

COUNTY	ITEM NO. & PA	RENT NO. ROU	TE LENGTH	DESCRIPTION	FUND-SCHEDULING INFORMATION	
JEFFERSON	2008 05 . Parent N 2008 05 .		1.900	WIDEN BLUE LICK ROAD FROM BULLITT COUNTY LINE NORTH TO THE SNYDER FREEWAY (LOU T.I.P.) (CCN) Milepoints: From: To: Purpose and Need: RELIABILITY / MAJOR WIDENING(O)	SP R 2010 \$4	MOUNT 4,635,000
JEFFERSON	2002 05 . Parent N 2002 05 .		'G	WIDEN BUECHEL BANK RD. TO 3 LANES FROM GE APPLIANCE PARK TO BUECHEL BYPASS. (02CCN)(08CCR) Milepoints: From:114 To: 1.004 Purpose and Need: RELIABILITY / MINOR WIDENING(O)	SPB R 2009 \$1 SPB U 2009 \$2 SP C 2012 \$2	MOUNT 1,030,000 \$420,000 2,600,000 4,050,000
JEFFERSON	Parent N	8106.00 I-264 (o.: 8106.00		INSTALL SOUND BARRIER ON THE NORTHSIDE OF WATTERSON EXPRESSWAY FROM THE WEST SIDE OF THE NEWBURG INTERCHANGE GOING 1,000 FEET WEST. (02CCN) Milepoints: From:14.5 To: 14.7 Purpose and Need: RELIABILITY / ENVIRO MITIGATION(P)	SP C 2010 S	MOUNT \$290,000 \$290,000
JEFFERSON	Parent N	8203.00 KY-1819 io.: 8203.00	9 2.500	RECONSTRUCT BILLTOWN ROAD. (04CCN)(06CCN)(08CCR) Milepoints: From:5.125 To: 7.669 Purpose and Need: RELIABILITY / RECONSTRUCTION(O)	SPB R 2009 \$2 SPB U 2009 \$2 SP C 2011 \$5	MOUNT 2,000,000 2,000,000 5,000,000
JEFFERSON	2004 05 . Parent N 2004 05 .		3 2.700	IMPROVEMENTS TO MT. WASHINGTON ROAD. (04CCN)(06CCR) Milepoints: From:0 To: 2.688 Purpose and Need: RELIABILITY / SPOT IMPROVEMENTS(O)	SP R 2010 \$4 SP U 2010 \$3	MOUNT 4,100,000 3,020,000 7,120,000
JEFFERSON	Parent N	8400.00 KY-2053 (o.: 8400.00	3	DESIGN AND CONSTRUCT (PHASE 1) OF A NEW NORTH/SOUTH PARK ROAD WEST OF MCNEELY LAKE FROM COOPER CHAPEL ROAD TO MT. WASHINGTON ROAD. (08CCN) Milepoints: From: To: Purpose and Need: RELIABILITY / NEW ROUTE(O)	FUNDINGPHASEYEARANSPD2009\$1SPR2011\$SPU2011\$SPC2013\$4	MOUNT 1,102,500 \$364,600 \$303,900 4,357,300 5,128,300
JEFFERSON	Parent N	8401.00 KY-2053 io.: 8401.00	3	DESIGN AND CONSTRUCT (PHASE 2) CONNECTION FROM SOUTH MCNEELY LAKE ACCESS AREA TO PHASE 1. (08CCN) Milepoints: From: To: Purpose and Need: RELIABILITY / NEW ROUTE(O)	FUNDINGPHASEYEARANSPD2012SSPC2014\$2	MOUNT \$911,600 2,268,800 3,180,400
JEFFERSON	Parent N	8402.00 KY-2053 io.: 8402.00	3	DESIGN AND CONSTRUCT (PHASE 3) A NEW NORTH/SOUTH PARK ROAD ON THE EAST SIDE OF THE LAKE TRAVERSING THE QUAIL CHASE GOLF COURSE TO CONNECT WITH PHASE 2 AND SOUTH MCNEELEY LAKE ACCESS AREA ON CEDAR CREEK ROAD. (08CCN) Milepoints: From: To: Purpose and Need: RELIABILITY / NEW ROUTE(O)	SP D 2014 S	MOUNT \$470,000 \$470,000

COUNTY	ITEM	NO. & PARENT NO.	ROUTE	LENGTI	H DESCRIPTION	FL	IND-SCHEDU	LING INFORMATIO	ON
JEFFERSON	2008	05 _ 8403.00	I-265	.100	INSTALL SOUND BARRIER ON BOTH SIDES OF I-265 AT WATSONVILLE ROAD. (08CCN)	FUNDING	PHASE	YEAR	AMOUNT
	2008	Parent No.: 05 . 8403.00			Milepoints: From:3.55 To: 3.65 Purpose and Need: RELIABILITY / ENVIRO MITIGATION(P)	SPB	C Total	2009	\$2,435,30 \$2,435,30
JEFFERSON	2008	05 _ 8404.00	I-265		INSTALL SOUND BARRIER ON NORTH SIDE OF I-265 AT CORVAIR COURT. (08CCN)	FUNDING	PHASE	YEAR	AMOUNT
	2008	Parent No.: 05 _ 8404.00			Milepoints: From:8.5 To: 8.6 Purpose and Need: RELIABILITY / ENVIRO MITIGATION(P)	SPB	C Total	2009	\$2,221,44 \$2,221,44
JEFFERSON	2008	05 _ 8405.00	I-264	.100	INTERCHANGE AT MANSLICK ROAD (KY-1931) AND I-264. (08CCN)	FUNDING	PHASE	YEAR	AMOUNT
	2008	Parent No.: 05 _ 8405.00			Milepoints: From:8.08 To: 8.18 Purpose and Need: RELIABILITY / NEW INTERCHANGE(O)	SP SP SP	D R U	2010 2012 2014	\$3,100,00 \$4,000,00 \$1,800,00
							Total		\$8,900,00
JEFFERSON	2008	05 _ 8408.00 Parent No.:	KY-1931	2.600	WIDEN GREENWOOD ROAD FROM GREENBELT HWY TO DIXIE HWY (US-31W) (5- LANE IMPROVEMENT) (98CCR)(R-04DEOB)(04CCR) (08CCN)	FUNDING SP	PHASE R	YEAR 2010	AMOUN1 \$3,200,00
	2008	05 <u>8408.00</u>			Milepoints: From:.54 To: 3.139 Purpose and Need: RELIABILITY / MINOR WIDENING(O)	SP SP	U C	2011 2012	\$3,500,00 \$10,000,00
							Total		\$16,700,00
JEFFERSON	2008	05 _ 8410.00 Parent No.:	I-265	.400	DESIGN AND CONSTRUCT A SOUND BARRIER WALL ALONG THE NORTH SIDE OF THE GENE SNYDER FREEWAY BETWEEN MILEPOST 12.3 AND 12.7 TO REDUCE NOISE AT THE WESLEY MANOR RETIREMENT COMMUNITY. (08CCN)	FUNDING SP	PHASE C	YEAR 2009	AMOUN \$856,00
	2008	05 _ 8410.00			Milepoints: From:12.3 To: 12.7 Purpose and Need: RELIABILITY / ENVIRO MITIGATION(P)		Total		\$856,00
JEFFERSON	2008	05 _ 8412.00 Parent No.:	-		CONSTRUCT A RAILROAD SAFETY CROSSING, IMPROVE LIGHTING, ERECT SIGNALS, AND ROADWAY CROSSINGS FROM THE OHIO RIVER BRIDGE CROSS SOUTH OF ALGONQUIN PARKWAY AND THE UNIVERSITY OF LOUISVILLE.	FUNDING SAF	PHASE	YEAR 2009	AMOUN \$200,00
	2008	05 _ 8412.00			(08CCN) Milepoints: From: To:		Total		\$200,00
			I-264	.100	Purpose and Need: SAFETY / SAFETY-RR PROTECTN(P) DESIGN AND CONSTRUCT A SOUND BARRIER BETWEEN BARDSTOWN ROAD AND				
JEFFERSON	2008	05 _ 8413.00 Parent No.: 05 _ 8413.00	1-204	.100	NEWBURG ROAD. (08CCN)	FUNDING	PHASE C	YEAR 2009	AMOUN: \$1,000,00
	2008	05 _ 8413.00			Milepoints: From:14.45 To:14.55 Purpose and Need: RELIABILITY / ENVIRO MITIGATION(P)		Total		\$1,000,00
JEFFERSON	2008	05 _ 8414.00 Parent No.:	CS-1040F	1.700	RELOCATE CRITTENDEN DRIVE/LOUISVILLE REGIONAL AIRPORT AUTHORITY TO ALLOW FOR CONSTRUCTION FOR A TAXIWAY TO ACCOMMODATE GROUP 6 AIRCRAFT FOR THE UPS WORLDPORT EXPANSION. (08CCN)	FUNDING	PHASE	YEAR 2009	AMOUN \$2,000,00
	2008	05 _ 8414.00			Milepoints: From: To: Purpose and Need: RELIABILITY / RELOCATION(O)		Total		\$2,000,00
JEFFERSON	2008	05 _ 8500.00			CONSTRUCT A LEFT TURN LANE AT GREENWOOD ROAD. (08CCN)	FUNDING	PHASE	YEAR	AMOUN
	2008	Parent No.: 05 _ 8500.00			Milepoints: From: To: Purpose and Need: SAFETY / SAFETY-HAZARD ELIM(P)	SPB	C Total	2009	\$300,00 \$300,000

COUNTY	ITEM	NO. & PARENT NO.	ROUTE	LENGTH DESCRIPTION	FUND-SCHEDULING INFORMATION	
JEFFERSON	2008	05 _ 8501.00 Parent No.:	KY-2055	WIDEN, IMPROVE AND REALIGN WEST MANSLICK ROAD AND MT. HOLLY ROAD AT THE INTERSECTIONS OF FAIRDALE AND MITCHELL ROAD AS WELL AS		MOUNT
	2008	05 _ 8501.00		PAVEMENT REHABILITATION (06CCN). Milepoints: From:1 To: 1.369		\$300,000 1,500,000
				Purpose and Need: RELIABILITY / RECONSTRUCTION(O)		2,800,000
					10141 \$4	,600,000
JEFFERSON	2008	05 _ 8502.00	KY-1020	WIDEN KY-1020, NATIONAL TURNPIKE, FROM FAIRDALE ROAD TO SOUTH PARK	FUNDING PHASE YEAR AN	MOUNT
		Parent No.:		ROAD, A DISTANCE OF FROM MP .615 TO MP 2.669. (08CCN) Milepoints: From:.615 To: 2.669	SP D 2010 \$1	1,350,000
	2008	05 _ 8502.00		Purpose and Need: RELIABILITY / MAJOR WIDENING(O)	Total \$1	,350,000
JEFFERSON	2008	05 _ 8503.00	KY-2055	WIDEN KY-2055(MT. HOLLY ROAD) FROM NATIONAL TURNPIKE TO FAIRDALE	FUNDING PHASE YEAR AN	MOUNT
	2000	Parent No.:		ROAD. (08CCN)		1,050,000
	2008	05 . 8503.00		Milepoints: From:1 To: 1.369 Purpose and Need: RELIABILITY / MAJOR WIDENING(O)		
					i otali \$1	,050,000
JEFFERSON	2008	05 _ 8504.00	CS-1078K	CONSTRUCT A NEW ACCESS ROAD BEGINNING WHERE MORRMAN ROAD	FUNDING PHASE YEAR AN	MOUNT
		Parent No.:		CROSSES LOWER RIVER ROAD (KY-1230) AND TRAVELING NORTHWEST INTO FARNSLEY-MOREMAN LANDING PROPERTY. (08CCN)	SP D 2010	\$60,000
	2008	05 . 8504.00		Milepoints: From:0 To: .235	SP C 2010	\$620,000
				Purpose and Need: RELIABILITY / TRANSP ENHANCEMENT(P)	Total	\$680,000
JEFFERSON	2008	05 _ 8505.00	KY-1934	CONSTRUCT A NEW ACCESS ROAD AT THE ENTRANCE TO THE FARNSLEY- KAUFMAN HOUSE FROM CAN RUN ROAD (KY-1934). (08CCN)		MOUNT
	2008	Parent No.: 05 _ 8505.00		Milepoints: From:7.6 To: 7.7	SP D 2010	\$10,000
	2000	05 _ 0505.00		Purpose and Need: RELIABILITY / TRANSP ENHANCEMENT(P)	SP C 2010	\$70,000
					Total	\$80,000
JEFFERSON	2008	05 _ 8506.00	KY-1931	CONSTRUCT A LEFT TURN LANE AT ST. ANDREWS CHRUCH ROAD AND ST.	FUNDING PHASE YEAR AM	MOUNT
		Parent No.:		ANTHONY ROAD. (08CCN) Milepoints: From:4.27 To: 4.37	SPB C 2009	\$150,000
	2008	05 _ 8506.00		Purpose and Need: SAFETY / SAFETY(P)	Total	\$150,000
			10 210			
JEFFERSON	2008	05 <u>8507.00</u>	US-31W	MAKE BEAUTIFICATION AND IMPROVEMENTS ON DIXIE HIGHWAY AT THE WATTERSON EXPRESSWAY EXCHANGE. (08CCN)		MOUNT
	2008	Parent No.: 05 _ 8507.00		Milepoints: From:14.5 To: 14.9		\$102,000
	2000			Purpose and Need: RELIABILITY / TRANSP ENHANCEMENT(P)	Total	\$102,000
JEFFERSON	2008	05 _ 8508.00	I-264	CONSTRUCT A SOUND BARRIER ON THE WATTERSON EXPRESSWAY FROM MP 3	FUNDING PHASE YEAR AN	MOUNT
	2000	Parent No.:		TO MP 5. (08CCN)		3,000,000
	2008	05 _ 8508.00		Milepoints: From:3 To: 5 Purpose and Need: RELIABILITY / ENVIRO MITIGATION(P)		8,000,000
HEFEDGON		05 0512.00	KY-22	DISPENSE TYRE GRIP ANTI-SKID MATERIAL ON KY-22 NEAR TEN BROECK.	FUNDING PHASE YEAR AN	MOUNT
JEFFERSON	2008	05 _ 8513.00 Parent No.:	111-44	(08CCN)		
	2008	05 _ 8513.00		Milepoints: From:2.85 To: 2.95		\$160,000
				Purpose and Need: SAFETY / SAFETY(P)	Total	\$160,000

COUNTY	ITEM 1	NO. & PARENT NO.	ROUTE	LENGTH	DESCRIPTION	FU	IND-SCHEDU	LING INFORM	ATION
JESSAMINE	2000	07 _ 87.10	-	4.300	EAST NICHOLASVILLE BYPASS SECTION I; FROM US-27 NORTH OF NICHOLASVILLE, EXTENDING SOUTHEASTERLY TO KY-39.	FUNDING	PHASE	YEAR	AMOUNT
		Parent No.:			(2000BOP)(04CCR)(06CCR)(08CCR)	STP	D	2010	\$2,080,000
	1998	07 _ 87.02			Milepoints: From: To:	SP	R	2012	\$22,170,000
					Purpose and Need: RELIABILITY / NEW ROUTE(O)	SP	U	2012	\$1,090,000
						SP	С	2014	\$42,660,000
							Tota	1	\$68,000,000
JESSAMINE	2004	07 _ 237.00	-		CONSTRUCT PEDESTRIAN MALL AND STREETSCAPE IMPROVEMENTS ON	FUNDING	PHASE	YEAR	AMOUNT
		Parent No.:			LEXINGTON, COLLEGE, WALNUT AND GILESPIE STS, WILMORE. (2005HPP- KY123)(MOA WITH WILMORE).	HPP	С	2008	\$1,782,000
	2004	07 _ 237.00					Tota	1	\$1,782,000
					Milepoints: From: To: Purpose and Need: SAFETY / BIKE/PED FACIL(O)			-	\$1,782,000
JESSAMINE	2006	07 _ 8305.00		2.660	EAST NICHOLASVILLE BY-PASS PHASE II FROM KY-39 EXTENDING	FUNDING	PHASE	YEAR	AMOUNT
		Parent No.:			SOUTHEASTERLY TO US-27 SOUTH OF NICHOLASVILLE. (06CCN)(08CCR)	STP	Р	2009	\$520,000
	2006	07 . 8305.00			Milepoints: From: To: Purpose and Need: RELIABILITY / NEW ROUTE(O)	STP	D	2010	\$1,250,000
						SP	R	2012	\$8,820,000
						SP	U	2012	\$850,000
						SP	С	2013	\$23,400,000
							Tota	1	\$34,840,000
JESSAMINE	2008	07 _ 8404.00	US-27		CONSTRUCT A NEW 4 LANE CONNECTOR BETWEEN US-27 AND I-75. (08CCN)	FUNDING	PHASE	YEAR	AMOUNT
		Parent No.:			Milepoints: From: To:	STP	Р	2009	\$500,000
	2008	07 _ 8404.00			Purpose and Need: RELIABILITY / NEW ROUTE(O)	STP	D	2010	\$16,000,000
							Tota	1	\$16,500,000
JESSAMINE	2008	07 _ 8502.00	US-27X		RECONSTRUCT MAIN STREET FROM OAK STREET TO CHESTNUT STREET IN	FUNDING	PHASE	YEAR	AMOUNT
		Parent No.:			DOWNTOWN NICHOLASVILLE. THE PROJECT SHALL ALSO INCLUDE NECESSARY	SPB	С	2009	\$1,500,000
	2008	07 _ 8502.00			DRAINAGE, SIDEWALKS, AND UTILTIY RELOCATION. (08CCN) Milepoints: From:2.112 To: 2.322	510	Tota		\$1,500,000
					Purpose and Need: RELIABILITY / RECONSTRUCTION(O)				
JOHNSON	2002	12 _ 133.00	-	.500	NEW CONSTRUCTION OF A BRIDGE OVER LEVISA FORK OF THE BIG SANDY	FUNDING	PHASE	YEAR	AMOUNT
		Parent No.:			RIVER FROM KY-40 TO CONCORD @ KY-1145. (08CCR) Milepoints: From: To:	SPB	R	2009	\$110,000
	2002	12 . 133.00			Purpose and Need: RELIABILITY / NEW ROUTE(O)	SPB	U	2009	\$160,000
						SPB	С	2009	\$3,600,000
							Tota	1	\$3,870,000
			1/1/ 180						
JOHNSON	2002	12 _ 134.00	KY-172		FEDERAL HIGHWAY FUNDS DEDICATED TO RECONSTRUCT STONE COAL ROAD IN JOHNSON COUNTY. (02KYD)("KYD" FUNDS NOT AVAILABLE FOR TOTAL	FUNDING	PHASE	YEAR	AMOUNT
	2002	Parent No.:			CONSTRUCTION COST OF 1.7 MILLION)	KYD	С	2008	\$1,000,000
	2002	12 _ 134.00			Milepoints: From:9.132 To: 9.232 Purpose and Need: RELIABILITY / RECONSTRUCTION(O)		Tota	1	\$1,000,000
JOHNSON	2008	12 _ 134.02	KY-172		FEDERAL HIGHWAY FUNDS DEDICATED TO RECONSTRUCT STONE COAL ROAD	FUNDING	PHASE	YEAR	AMOUNT
		Parent No.:			IN JOHNSON COUNTY. ("KYD" FUNDS NOT AVAILABLE FOR ADDITIONAL	KYD	С	2008	\$670,000
	2002	12 . 134.00			AMOUNT NEEDED TO COVER COST) Milepoints: From:9.132 To: 9.232		Tota		
					Purpose and Need: RELIABILITY / RECONSTRUCTION(O)		1018	•	\$670,000

COUNTY	ITEM	NO. & PARENT NO.	ROUTE	LENGTH	DESCRIPTION	FU	ND-SCHEDU	LING INFORMATION	1
JOHNSON	2004	12 _ 1086.00	KY-3387	.100	REPLACE BRIDGE AND APPROACHES ON KY-3387 OVER FROGONERY BRANCH	FUNDING	PHASE	YEAR	AMOUNT
		Parent No.:			(B66). (SR=5.9) Milepoints: From:.549 To:.555	BRX	R	2008	\$230,000
	2004	12 . 1086.00			Purpose and Need: RELIABILITY / BRIDGE REPLACEMENT(P)	BRX	U	2008	\$170,000
						BRX	С	2010	\$790,000
							Total		\$1,190,000
JOHNSON	1998	12 _ 5008.00	KY-321	1.250	CORRECT ROCKFALL HAZARD @ MP 1.80 TO 3.05. (04CCR)	FUNDING	PHASE	YEAR	AMOUNT
		Parent No.:			Milepoints: From:1.8 To: 3.05	SP	R	2010	\$210,000
	1998	12 _ 5008.00			Purpose and Need: SAFETY / ROCKFALL MITIGTN(P)	SP	U	2010	\$420,000
						SP	С	2012	\$1,690,000
							Total		\$2,320,000
KENTON	2004	06 _ 17.03	I-75		REPLACE BRENT SPENCE BRIDGE, KENTON COUNTY, KENTUCKY. (2005HPP-	FUNDING	PHASE	YEAR	AMOUNT
	2004	Parent No.:			KY143)(SEE 6-17.04 FOR ADDITIONAL 2005HPP FUNDING)	HPP	D	2008	\$1,376,000
	2004	06 . 17.03			Milepoints: From:191.277 To: 191.777	111.1	D Total	2000	
					Purpose and Need: RELIABILITY / BRIDGE REPLACEMENT(P)		Total		\$1,376,000
KENTON	2004	06 _ 17.04	I-75		TRANSPORTATION IMPROVEMENTS TO BRENT SPENCE BRIDGE. (2005HPP-	FUNDING	PHASE	YEAR	AMOUNT
	2004	Parent No.:			KY154)(SEE 6-17.03 FOR ADDITIONAL 2005HPP FUNDING)	НРР	D	2009	\$8,400,000
	2004	06 _ 17.04			Milepoints: From:191.277 To: 191.777	HPP	R	2009	\$16,540,000 \$16,540,000
					Purpose and Need: RELIABILITY / BRIDGE REPLACEMENT(P)	НРР	K U	2011	\$4,300,000
						1111	Total	2011	
							Total		\$29,240,000
KENTON	2002	06 _ 107.00	KY-371	1.000	EXTEND RIGHT TURN LANE ON KY-371 FROM I-75 SOUTHBOUND RAMP TO KY-	FUNDING	PHASE	YEAR	AMOUNT
		Parent No.:			2373. (2002BOPC)	СМ	С	2008	\$990,000
	1998	99 . 219.03			Milepoints: From:2.942 To: 3.244 Purpose and Need: RELIABILITY / CONGESTION MITIGTN(O)	Cin	Total	2000	
							1000		\$990,000
KENTON	2000	06 _ 162.01	KY-536	4.500	RECONSTRUCT KY-536 TO A 4 LANE URBAN SECTION FROM THE BOONE COUNTY	FUNDING	PHASE	YEAR	AMOUNT
		Parent No.:			LINE TO KY-17 (MP 0.0 TO MP 4.5). (00CCR)(04CCN)(06CCR)(2006BOPC)(PHASE I DESIGN SHOWN UNDER 6-162.00)	SP	R	2010	\$15,750,000
	2000	06 _ 162.00			Milepoints: From:0 To: 4.476	SP	U	2010	\$2,600,000
					Purpose and Need: RELIABILITY / RECONSTRUCTION(O)		Total		\$18,350,000
KENTON	2002	06 _ 204.00	KY-842		CONSTRUCT A PARK AND RIDE FACILITY AT THE INTERSECTION OF KY-236 AND	FUNDING	PHASE	YEAR	AMOUNT
		Parent No.:			KY-842. (2002BOPC) Militariate Francia	СМ	С	2008	\$320,000
	2000	99 . 219.05			Milepoints: From:0 To:.061 Purpose and Need: RELIABILITY / CONGESTION MITIGTN(O)	0.12	Total		\$320,000
KENTON	2006	06 _ 220.00	KY-17		PAINT THE ROEBLING BRIDGE OVER THE OHIO RIVER AT COVINGTON.	FUNDING	PHASE	YEAR	AMOUNT
		Parent No.:			Milepoints: From:23.88 To: 24.321	SP	С	2010	\$6,760,000
	2006	06 . 220.00			Purpose and Need: RELIABILITY / BRIDGE PAINTING(P)		Total		\$6,760,000
KENTON	1007	0.6 252.00	KY-1120	.470	RECONSTRUCT 12TH ST. FR I-75 TO SCOTT STREET (OKI T.I.P.)(SUBJECT TO	EUNDING	DILACE	VEAD	AMOUNT
KENTON	1996	06 _ 273.00 Parent No.:	K1-1120	.4/0	FISCAL CONSTRAINT PENDING MPO TIP)(08CCR)	FUNDING	PHASE	YEAR	AMOUNT
	1996	06 _ 273.00			Milepoints: From:0 To: .47	SPB	С	2009	\$7,400,000
					Purpose and Need: RELIABILITY / MINOR WIDENING(O)		Total		\$7,400,000

COUNTY	ITEM N	O. & PARENT NO.	ROUTE	LENGTH	DESCRIPTION	FU	JND-SCHEDU	LING INFORM	ATION
KENTON		06 _ 273.01 Parent No.: 06 _ 273.00	KY-1120	.700	RECONSTRUCT 12TH ST. FR 1-75 TO SCOTT STREET. (OKI T.I.P.)(ADDITIONAL FUNDING FOR C PHASE)(SUBJECT TO FISCAL CONSTRAINT PENDING MPO TIP)(08CCR) Milepoints: From:0 To: .685	FUNDING	PHASE C Total	YEAR 2009	AMOUNT \$5,300,000 \$5,300,000
KENTON		06 _ 344.11 Parent No.:	KY-16	2.460	Purpose and Need: RELIABILITY / PREFINANCD CONVRSN(O) RECONSTRUCT KY-16 (TAYLOR MILL ROAD) FROM I-275 TO SOUTH INTERSECTION WITH OLD TAYLOR MILL ROAD. (SECTION 1) (2002BOP)	FUNDING	PHASE	YEAR 2010	AMOUNT \$23,920,000
		06 _ 344.00			Milepoints: From:10.618 To: 13.786 Purpose and Need: RELIABILITY / RELOCATION(O)	51	C Total	2010	\$23,920,000
KENTON		06 _ 344.21 Parent No.:	KY-16	1.600	RECONSTRUCT KY-16 (TAYLOR MILL ROAD) FROM HANDS PIKE TO THE SOUTH INTERSECTION WITH OLD TAYLOR MILL ROAD. (SECTION 2) (2002BOP)(08CCR) Milepoints: From:9.323 To: 10.618	FUNDING SPB	PHASE	YEAR 2009	AMOUNT \$7,660,000
	1996	06 _ 344.00			Purpose and Need: RELIABILITY / RELOCATION(O)		Total		\$7,660,000
KENTON		06 _ 361.00 Parent No.:	KY-1303		EXTEND THE RIGHT TURN LANE ON NORTHBOUND TURKEYFOOT ROAD (KY- 1303) TO THE I-275 EASTBOUND RAMP. (2006BOPC)	FUNDING	PHASE	YEAR 2008	AMOUNT \$1,560,000
		99 . 219.06			Milepoints: From:5.55 To: 5.609 Purpose and Need: RELIABILITY / CONGESTION MITIGTN(O)	CM	Total	2000	\$1,560,000
KENTON		06 _ 362.00 Parent No.:	KY-1303		WIDEN THE I-275 WESTBOUND ON RAMP FROM TURKEYFOOT ROAD (KY-1303) TO ALLOW A DUAL LEFT TURN LANE FROM NORTHBOUND TURKEYFOOT ROAD.	FUNDING	PHASE	YEAR	AMOUNT
		99 <u>219.06</u>			(2006BOPC). Milepoints: From:5.7 To: 5.797 Purpose and Need: RELIABILITY / CONGESTION MITIGTN(O)	СМ	C Total	2008	\$900,000 \$900,000
KENTON		06 _ 363.00 Parent No.:	US-25		CONSTRUCT A RIGHT TURN LANE ON US-25 (DIXIE HIGHWAY) AT THE DUDLEY PIKE INTERSECTION. (2006BOPC).	FUNDING	PHASE	YEAR 2008	AMOUNT \$1,490,000
	2000	99 . 219.06			Milepoints: From:7.1 To: 7.15 Purpose and Need: RELIABILITY / CONGESTION MITIGTN(O)	Chi	Total	2000	\$1,490,000
KENTON		06 _ 1070.00 Parent No.:	CS-2097	.100	WEST 15TH STREET; REPLACE BRIDGE AND APPROACHES OVER CSX RR IN COVINGTON (C29). (SR=3.9)	FUNDING	PHASE	YEAR	AMOUNT
		06 _ 1070.00			Milepoints: From:.164 To:.198 Purpose and Need: SAFETY / BRIDGE REPLACEMENT(P)	BRZ BRZ BRZ	D R U	2011 2013 2013	\$200,000 \$200,000 \$150,000
							Total		\$550,000
KENTON		06 _ 8305.00 Parent No.:	KY-371		SCOPING STUDY FOR AMSTERDAM ROAD. (06CCN)(08CCR) Milepoints: From:4.536 To: 5.591	FUNDING	PHASE	YEAR 2009	AMOUNT \$110,000
	2006	06 _ 8305.00			Purpose and Need: RELIABILITY / SCOPING STUDY(O)	SP	C Total	2010	\$3,000,000 \$3,110,000
KENTON	2006	06 _ 8307.00	KY-1501		SCOPING STUDY FOR HANDS PIKE. (06CCN)(08CCN)	FUNDING	PHASE	YEAR	AMOUNT
		Parent No.: 06 _ 8307.00			Milepoints: From:0 To: 2.519 Purpose and Need: / SCOPING STUDY(O)	SPB	D Total	2009	\$1,000,000 \$1,000,000

COUNTY	ITEM	NO. & PARENT NO.	ROUTE	LENGTH	DESCRIPTION	FUND-SCHEDULING INFORMATION	
KENTON	2008	06 _ 8400.00	KY-1120	.700	BURY UTILITIES ASSOCIATED WITH MAJOR WIDENING PROJECT ON 12TH ST. FR	FUNDING PHASE YEAR A	AMOUNT
		Parent No.:			I-75 TO SCOTT STREET. (08CCN)	SP U 2009	\$1,500,000
	2008	06 _ 8400.00			Milepoints: From:0 To:.685 Purpose and Need: RELIABILITY / RELOCATION(O)	Total	\$1,500,000
KENTON	2008	06 _ 8401.00 Parent No.:	KY-8	.300	LUDLOW STREETSCAPE REVITALIZATION AND BEAUTIFICATION PROJECT ALONG KY-8 BETWEEN ELM STREET AND CARNEAL STREET. (08CCN)	FUNDING PHASE YEAR	AMOUNT
	2008	06 _ 8401.00			Milepoints: From:4.369 To: 4.686 Purpose and Need: RELIABILITY / TRANSP ENHANCEMENT(P)	Sr C 2009 Total	\$150,000 \$150,000
KENTON	2008	06 _ 8402.00 Parent No.:	CS-2103	.400	GRIND AND RESURFACE MADISON AVENUE FROM 12TH STREET TO 16TH STREET IN COVINGTON. (08CCN)	FUNDING PHASE YEAR	AMOUNT \$175,000
	2008	06 _ 8402.00			Milepoints: From:.338 To:.775 Purpose and Need: RELIABILITY / RESURFACING(P)	Total	\$175,000
KENTON	2008	06 _ 8405.00	KY-3187	.234	IMPROVE KY-3187 BETWEEN FARRELL ROAD AND HIGHLAND PIKE. (08CCN)	FUNDING PHASE YEAR	AMOUNT
	••••	Parent No.:			Milepoints: From:.72 To: .954 Purpose and Need: RELIABILITY / PLANNING-OKI(O)	SPB P 2009	\$200,000
	2008	06 _ 8405.00			Turpose and Aceu. KELIADILITT / TLAMAING-OKI(O)	Total	\$200,000
KENTON	2008	06 _ 8407.00	US-25	.497	IMPROVE SAFETY ALONG DIXIE HIGHWAY IN PARK HILLS BY CONSTRUCTING	FUNDING PHASE YEAR	AMOUNT
		Parent No.:			SIDEWALKS, LANDSCAPING, DRAINAGE AND CONNECT ST. JAMES AVENUE TO ARLINGTON ROAD WITH A SIDEWALK. (08CCN)	SP C 2009	\$300,000
	2008	06 _ 8407.00			Milepoints: From:11.178 To: 11.675 Purpose and Need: SAFETY / SAFETY(P)	Total	\$300,000
KENTON	2008	06 _ 8409.00	KY-8		IMPROVE SAFETY ALONG HIGHWAY AVENUE BETWEEN SWAIN COURT AND EASTERN AVENUE IN COVINGTON BY REPLACING SIDEWALKS. CONSTRUCTING	FUNDING PHASE YEAR	AMOUNT
	2008	Parent No.: 06 _ 8409.00			NEW SIDEWALKS, INSTALLING NEW CURBS, STABILIZING SLIDE AREA, AND FENCE REMOVAL (08CCN)	SP C 2009	\$250,000
					Milepoints: From:5.903 To: 6.232 Purpose and Need: SAFETY / SAFETY(P)	Total	\$250,000
KENTON	2008	06 _ 8410.00	CS-6504		RESURFACE MAIN STREET AND HIGHWATER ROAD IN BROMLEY. (08CCN)	FUNDING PHASE YEAR	AMOUNT
	2008	Parent No.: 06 _ 8410.00			Milepoints: From:0 To: .232 Purpose and Need: RELIABILITY / RESURFACING(P)	SP C 2009	\$500,000
	2008	06 _ 8410.00				Total	\$500,000
KENTON	2008	06 _ 8411.00	CS-7900	.184	RESURFACE KUHRS LANE IN KENTONVILLE. (08CCN)	FUNDING PHASE YEAR	AMOUNT
	2000	Parent No.:			Milepoints: From:0 To:.184 Purpose and Need: RELIABILITY / RESURFACING(P)	SP C 2009	\$100,000
	2008	06 . 8411.00				Total	\$100,000
KENTON	2008	06 _ 8504.00	KY-1120		RECONSTRUCT 12TH STREET FROM 1-75 TO SCOTT STREET. (08CCN)	FUNDING PHASE YEAR	AMOUNT
		Parent No.:			Milepoints: From:0 To:.685 Purpose and Need: RELIABILITY / RECONSTRUCTION(O)	FS C 2009	\$1,000,000
	2008	06 _ 8504.00				Total	\$1,000,000
KNOTT	2000	12 _ 283.40	CS-1012	.500	IMPROVEMENTS TO KY-550 IN HINDMAN; CONSTRUCT NEW BRIDGE OVER	FUNDING PHASE YEAR	AMOUNT
	1000	Parent No.:			TROUBLESOME CREEK AT THE NEW ARTS AND CRAFTS COLLEGE @ KY 160. Milepoints: From:0 To: .061	SP R 2010	\$530,000
	1998	12 _ 283.00			Purpose and Need: SAFETY / SAFETY(P)		\$1,630,000
						Total	\$2,160,000

COUNTY	ITEM	NO. & PARENT NO.	ROUTE	LENGT	A DESCRIPTION	FU	JND-SCHEDI	JLING INFORM	TION
KNOTT	2004	12 _ 900.00	KY-160	.200	CONSTRUCT LEFT-TURN LANE AND SIGHT DISTANCE IMPROVEMENT ON KY-160 AT JCT. KY-3391 NEAR KNOTT CO. CENTRAL HIGH SCHOOL. B/C=2.26	FUNDING	PHASE	YEAR	AMOUNT
		Parent No.:			(2004BOPC)(08CCR)	HES	R	2008	\$520,000
	2004	99 . 354.07			Milepoints: From:9.3 To: 9.409	HES	U	2008	\$140,000
					Purpose and Need: SAFETY / SAFETY-HAZARD ELIM(P)	FS	С	2009	\$1,410,000
							Tota	1	\$2,070,000
KNOTT	2004	12 _ 1080.00	KY-1098	.100	REPLACE BRIDGE AND APPROACHES ON KY-1098 OVER MIDDLE FORK OF	FUNDING	PHASE	YEAR	AMOUNT
		Parent No.:			QUICKSAND (B55). (SR=48.0) Milepoints: From:.048 To: .084	BRX	R	2008	\$160,000
	2004	12 _ 1080.00			Purpose and Need: RELIABILITY / BRIDGE REPLACEMENT(P)	BRX	U	2008	\$110,000
						BRX	С	2010	\$550,000
							Tota	ı	\$820,000
KNOTT	2004	12 _ 1082.00	CR-1137	.100	REPLACE BRIDGE AND APPROACHES ON CR-5137 OVER STEER FORK (C62).	FUNDING	PHASE	YEAR	AMOUNT
KIOII	2004	Parent No.:			(SR=14.7)				
	2004	12 . 1082.00			Milepoints: From:0 To: .039	BRZ	R U	2009 2009	\$230,000
					Purpose and Need: RELIABILITY / BRIDGE REPLACEMENT(P)	BRZ BRZ	U C	2009	\$220,000 \$880,000
						DKZ	C Tota		\$1,330,000
KNOTT	2000	12 _ 4092.00	CR-1002	.100	HEMP PATCH BRANCH ROAD BRIDGE AND APPROACHES OVER CANEY CREEK (C1) (OFF NHS) (FD04) (2000BOP)(08CCR)	FUNDING	PHASE	YEAR	AMOUNT
		Parent No.:			(C1) (OFF NHS) (FD04) (2000BOP)(08CCR) Milepoints: From:.043 To: .059	SPB	С	2009	\$340,000
	1998	99 _ 335.00			Purpose and Need: RELIABILITY / BRIDGE REPLACEMENT(P)		Tota	1	\$340,000
KNOTT	2004	12 9200.00	KY-1231	1.000	NEW CONSTRUCTION OF ONE MILE STRETCH OF KY-1231 BEGINNING AT BRIDGE	FUNDING	PHASE	YEAR	AMOUNT
KNOTT	2004	12 _ 8200.00 Parent No.:	K1-1251	1.000	AFTER LEAVING KY-550. (04CCN)(06CCR)(08CCR)				
	2004	12 . 8200.00			Million studen Francis (1992) The M 092	SPB	R	2009	\$530,000
	2001				Milepoints: From:6.982 To: 7.982 Purpose and Need: RELIABILITY / RESURFACING(P)	SPB	U	2009	\$260,000
						SP	С	2012	\$1,130,000
							Tota	1	\$1,920,000
KNOTT	2006	12 _ 8301.00	KY-1393	2.800	RECONSTRUCT/REALIGN KY-1393 FROM KY-582 TO KY-899. (06CCN)	FUNDING	PHASE	YEAR	AMOUNT
		Parent No.:			Milepoints: From:0 To: 2.757	SP	R	2010	\$3,670,000
	2006	12 . 8301.00			Purpose and Need: RELIABILITY / RECONSTRUCTION(O)	SP	U	2010	\$2,980,000
							Tota	1	\$6,650,000
KNOX	1998	11 _ 112.00	-	1.200	NEW CONNECTOR FROM KY-6 @ WOODBINE TO THE CORBIN BYPASS.	FUNDING	PHASE	YEAR	AMOUNT
WHITLEY	1770	Parent No.:			(06CCR)(08CCR)	FS	C	2009	\$4,790,000
	1998	11 . 112.00			Milepoints: From: To:	F5			
					Milepoints: From: To: Purpose and Need: RELIABILITY / NEW ROUTE(O)		Tota	1	\$4,790,000
KNOX	2006	11 _ 150.00	KY-11	.100	WIDENING OF KY-11 RAILROAD BRIDGE AT US-25E.(08CCR)	FUNDING	PHASE	YEAR	AMOUNT
	2000	Parent No.:			Milepoints: From:10.074 To: 10.107	SPB	R	2009	\$110,000
	2006	11 . 150.00			Purpose and Need: RELIABILITY / BRIDGE REPLACEMENT(P)		к U		
						SPB SPB	U C	2009 2009	\$160,000 \$420,000
						51.0			
							Tota	ul.	\$690,000

COUNTY	ITEM	NO. & PARENT NO.	ROUTE	LENGT	H DESCRIPTION	FU	IND-SCHEDU	JLING INFORMA	TION
KNOX	2008	11 _ 1075.00	KY-6	.100	REPLACE BRIDGE AND APPROACHES ON KY-6 OVER LYNN CAMP CREEK (B42) 0.24 MILE EAST OF KNOX/WHITLEY COUNTY LINE. (SR=23.4)	FUNDING	PHASE	YEAR	AMOUNT
	2008	Parent No.: 11 . 1075.00			Milepoints: From:.238 To: .248	BRX	D	2012	\$25,00
	2008	11 . 10/5.00			Purpose and Need: SAFETY / BRIDGE REPLACEMENT(P)	BRX	R	2014	\$100,00
						BRX	U	2014	\$75,000
							Tota	1	\$200,000
KNOX	2008	11 _ 1076.00	KY-6	.100	REPLACE BRIDGE AND APPROACHES ON KY-6 OVER STEWARTS CREEK (B43) 0.27	FUNDING	PHASE	YEAR	AMOUNT
		Parent No.:			MILE WEST OF KY-3436.(SR=23.4). Milepoints: From:.825 To: .833	BRX	D	2012	\$250,00
	2008	11 _ 1076.00			Purpose and Need: SAFETY / BRIDGE REPLACEMENT(P)	BRX	R	2014	\$100,00
					•	BRX	U	2014	\$75,00
							Tota	1	\$425,000
KNOX	2008	11 _ 1077.00	KY-2418	.100	REPLACE BRIDGE AND APPROACHES ON KY-2418 OVER LITTLE RICHLAND	FUNDING	PHASE	YEAR	AMOUNT
RIGA	2008	Parent No.:			CREEK(B01) 0.6 MILE SE OF US-25E. (SR=25.6)	BRX	D	2012	\$250,00
	2008	11 _ 1077.00			Milepoints: From:.07 To:.078	BRX	R	2012	\$250,000
					Purpose and Need: SAFETY / BRIDGE REPLACEMENT(P)	BRX	K U	2014	\$50,00
						DKA			
							Tota	1	\$350,000
KNOX	2004	11 _ 8200.00	KY-223	.100	REPLACE ROAD FORK BRIDGE AT DEWITT. (SR=55.1)(04CCN) (08CCR)	FUNDING	PHASE	YEAR	AMOUNT
		Parent No.:			Milepoints: From:3.911 To: 3.933	BRX	D	2008	\$130,00
	2004	11 _ 8200.00			Purpose and Need: RELIABILITY / BRIDGE REPLACEMENT(P)	BRX	R	2009	\$190,00
						BRX	U	2009	\$100,00
						BRX	С	2009	\$450,00
							Tota	1	\$870,000
KNOX	2008	11 _ 8512.00	KY-25		CONSTRUCT A NEW ACCESS ROAD FROM KY-25 EAST TO THE WEST KNOX	FUNDING	PHASE	YEAR	AMOUNT
		Parent No.:			ANNEX BUILDING. (08CCN) Milepoints: From: To:	SPB	С	2009	\$125,00
	2008	11 . 8512.00			Purpose and Need: RELIABILITY / NEW ROUTE(O)		Tota	1	\$125,000
			CD 400 -						
KNOX	2008	11 _ 8513.00	CR-1305F		REPLACE THE BRIDGE ON CR-1305. (08CCN)	FUNDING	PHASE	YEAR	AMOUNT
	2008	Parent No.:			Milepoints: From:.303 To: .343 Purpose and Need: RELIABILITY / BRIDGE REPLACEMENT(P)	SPB	С	2009	\$250,00
	2008	11 . 8513.00					Tota	1	\$250,000
LARUE	2008	04 _ 8504.00	US-31E		CONDUCT CURVE REPAIR AND REHAB WORK TO PAVEMENT ON US-31E	FUNDING	PHASE	YEAR	AMOUNT
NELSON	_000	Parent No.:			BETWEEN NEW HAVEN AND HODGENVILLE. (08CCN)	SPB	С	2009	\$2,000,00
	2008	04 _ 8504.00			Milepoints: From:10.2 To: 20.651	51.0			
					Milepoints: From:0 To: 1 Purpose and Need: RELIABILITY / PAVEMENT REHAB-PRI(P)		Tota	I	\$2,000,000
LARUE	2008	04 _ 8505.00	KY-222		SCOPING STUDY FOR REHABILITATION AND IMPROVEMENTS PLANNING FOR KY	FUNDING	PHASE	YEAR	AMOUNT
LANUE	2000	04 _ 8505.00 Parent No.:			222. (08CCN)	SP	P	2010	\$200,00
	2008	04 _ 8505.00			Milepoints: From: To:	sr			
					Purpose and Need: RELIABILITY / SCOPING STUDY(O)		Tota	1	\$200,00

				FY - 2008 THRU FY - 2014				
ITEM	NO. & PARENT NO.	ROUTE	LENGT	H DESCRIPTION	FUN	D-SCHEDU	LING INFORMA	TION
2002	11 _ 139.00		3.000	CONSTRUCTION OF A FRONTAGE ROAD ALONG 1-75 BETWEEN EXITS 38 AND 41 AT LONDON, (03KYDN) (ALL PHASE 1 WORK BY COUNTY PER AGREEMENT)			YEAR	AMOUN
2002				Milepoints: From: To:	KYD	С	2008	\$1,400,0
2002	11 . 139.00			Purpose and Need: RELIABILITY / NEW ROUTE(O)		Total	l	\$1,400,0
2004	11 139.01	-	3.000	I-75 CORRIDOR BORDER BETWEEN EXIT 38 AND EXIT 41. (2006KYD) (ALL PHASE 1	FUNDING	PHASE	YEAR	AMOUN
	Parent No.:			WORK BY COUNTY PER AGREEMENT)	KYD	C	2008	\$861,
2004	11 . 139.01			Mucpoints: From: 10: Purpose and Need: RELIABILITY / NEW ROUTE(O)				\$861,0
		1.75						
2004		1-75		PRELIMINARY ENGINEERING AND ENVIRONMENTAL PHASE FOR				AMOU
2004					KYD			\$983,
				Purpose and Need: RELIABILITY / NEW ROUTE(O)		Total	1	\$983,9
2006	11 _ 147.00	US-25	.500	US-25 CONGESTION RELIEF; WIDEN US-25 TO 5-LANES FROM KY-1006 TO KY-2069,	FUNDING	PHASE	YEAR	AMOU
	Parent No.:				SP	D	2010	\$1,200
2006	11 . 147.00			(06CCR)	SP	R	2012	\$1,790
				•	SP	U	2012	\$390
				Purpose and Need: RELIABILITY / MAJOR WIDENING(O)	SP	С	2014	\$5,950
						Total	l	\$9,330
2006	11 _ 147.10	US-25	.500	CONSTRUCT A BACK ENTRANCE TO SOUTH LAUREL HIGH SCHOOL WITH	FUNDING	PHASE	YEAR	AMOU
	Parent No.:				SP	R	2010	\$840
2006	11 _ 147.00			•				\$130
					SP	С	2012	\$1,560
						Total		\$2,530
2004	11 904.01	KY-363	.200	CONSTRUCT A ROUNDABOUT ON KY-363 AT KY-1006, (06CCR)	FUNDING	PHASE	YEAR	AMOU
2004				Milepoints: From:9.1 To: 9.3				\$370
2000	11 . 904.00			Purpose and Need: SAFETY / SAFETY-HAZARD ELIM(P)				\$370
					HES	c	2010	\$370
						Total	l	\$950
2002	11 1060.00	KY-490	.100	REPLACE BRIDGE OVER ROCKCASTLE RIVER (B04) AT THE ROCKCASTLE-	FUNDING	PHASE	YEAR	AMOU
2002	Parent No.:			LAUREL COUNTY LINE. (SR=11.4)		-		\$80
2002	11 _ 1060.00			-				\$80
				•	BRO	c	2010	\$1,670
								\$1,830
2006	11 8305.00	US-25		INCREASE CAPACITY OF THE ROBINSON CREEK BRIDGE ON US-25 AT MILEPOST	FUNDING	PHASE	YEAR	AMOU
2000				3.28. (06CCN)				\$80
2006	11 . 8305.00			•				\$80
				i urpost anu vetti. RELIADILIT I / DRIDOE REIIAD(F)				\$3,79
					01			\$3,950
						Total	1	\$3,9
	2002 2002 2004 2004 2004 2004 2006 2006	Parent No.: 2002 11 . 139.00 2004 11 . 139.01 Parent No.: 2004 11 . 139.01 2004 11 . 139.01 2004 11 . 139.02 Parent No.: 2004 11 . 139.02 2004 11 . 139.02 Parent No.: 2004 11 . 146.00 2006 11 . 147.00 Parent No.: 2006 11 . 147.00 2006 11 . 147.00 2006 11 . 147.00 2006 11 . 147.00 2006 11 . 904.01 Parent No.: 2000 11 . 904.00 2002 11 . 1060.00 Parent No.: 2002 11 . 1060.00 2002 11 . 1060.00 Parent No.: 2006 11 . 8305.00 Parent No.:	2002 11 . 139.00 Parent No.: 2002 11 . 139.00 2004 11 . 139.01 2004 11 . 139.01 2004 11 . 139.01 2004 11 . 139.01 2004 11 . 139.01 2004 11 . 139.01 I 2006 11 . 147.00 US-25 2006 11 . 147.00 KY-363 Parent No.: 2002 11 . 1060.00 KY-490 Parent No.: <	2002 11 . 139.00 . . 3.000 2002 11 . 139.00 . . 3.000 2004 11 . 139.01 . . 3.000 2004 11 . 139.01 . . 3.000 2004 11 . 139.02 I-75 . . 2004 11 . 139.02 I-75 . . 2004 11 . 146.00 US-25 .500 2006 11 . 147.00 US-25 .500 2004 11 . 904.01 KY-363 .200 2002 11 . 1060.00 KY-490 .100 2002 11 . 1060.00 US-25 .200 2006 11 . 8305.00 US-25	TEM NO. & PARENT NO. RUTE LENGTH DESCRIPTION 2002 II . 19300 <	ITENNO. & FARENT NO. IXUIT LENGTH DESCRIPTION FINA 2002 I.I	ITEM NO. & FARAMENTO. ICUTE LEMIT DESCRIPTION TEMPOSITIES DESCRIPTION TEMPOSITIES DESCRIPTION TEMPOSITIES DESCRIPTION TEMPOSITIES DESCRIPTION DESCRIPTION	ITENDA & PARATATION IXEE IXEE <th< td=""></th<>

COUNTY	ITEM	NO. & PARENT NO.	ROUTE	LENGT	H DESCRIPTION	EI	ND SCHEDI	LING INFORM	TION
COUNTI		NO. & LAKENT NO.	KOUIE	LENGT			ND-SCHEDU		
LAUREL	2008	11 _ 8514.00	KY-80		CONSTRUCTION OF A FRONTAGE ROAD ALONG 1-75 BETWEEN EXITS 38 AND 41 AT LONDON (FUNDS TO SUPPLEMENT PROJECT NUMBER 11-139) (08CCN)	FUNDING	PHASE	YEAR	AMOUN
	2008	Parent No.: 11 _ 8514.00			Milepoints: From: To:	SPB	С	2009	\$12,800,0
					Purpose and Need: NEW ROUTES / NEW ROUTE(O)		Tota	1	\$12,800,00
LAUREL	2008	11 _ 8515.00	KY-25		DESIGN A NEW ROUTE FROM KY-1006 TO KY-25 TO PROVIDE A CONNECTOR	FUNDING	PHASE	YEAR	AMOUN
		Parent No.:			BETWEEN CORBIN AND LONDON. (08CCN) Milepoints: From: To:	STP	D	2010	\$1,000,00
	2008	11 . 8515.00			Purpose and Need: RELIABILITY / DESIGN ENGINEERING(O)		Tota	1	\$1,000,00
LAWRENCE	1996	12 _ 3.00	US-23	.100	CONSTRUCT INTERCHANGE AT US-23/KY-3 INTERSECTION AT LOUISA	FUNDING	PHASE	YEAR	AMOUN
	1770	Parent No.:			Milepoints: From:18.36 To: 18.46	SP	R	2010	\$2,900,00
	1996	12 . 3.00			Purpose and Need: RELIABILITY / NEW INTERCHANGE(O)	SP	U	2010	\$880,00
						SP	С	2012	\$14,600,00
							Tota	1	\$18,380,00
LAWRENCE	1998	12 _ 284.00	KY-32	4.000	LOUISA-SANDY HOOK ROAD; RECONSTRUCT A PRIORITY SECTION OF KY32	FUNDING	PHASE	YEAR	AMOUN
		Parent No.:			BETWEEN THE END OF CORPS OF ENGRS RECONSTRUCTION AT YATESVILLE LAKE AND US23. (04CCR)(06CCR)(08CCR)	STP	С	2010	\$20,250,00
	1998	12 . 284.00			Milepoints: From:23.64 To: 27.64		Tota		\$20,250,00
					Purpose and Need: RELIABILITY / RECONSTRUCTION(O)				\$20,230,00
LAWRENCE	2006	12 _ 2016.00	US-23		PAVEMENT REHABILITATION ON US 23 FROM 0.16 MILES NORTH OF KY 645 (MP	FUNDING	PHASE	YEAR	AMOUN
		Parent No.:			5.072) TO 1.025 MILES NORTH OF KY 581 (MP 7.536). (2006BOPC)(08CCR) Milepoints: From:5.072 To: 7.536	NHG	С	2009	\$5,490,00
	2006	99 _ 278.14			Purpose and Need: RELIABILITY / PAVEMENT REHAB-PRK(P)		Tota	1	\$5,490,00
LAWRENCE	2002	12 _ 8117.00	KY-581	.400	SIGHT DISTANCE IMPROVEMENTS ON KY-581 FROM KY645, EXTENDING SOUTH	FUNDING	PHASE	YEAR	AMOUN
		Parent No.:			2000' TOWARDS PAINTSVILLE. (02CCNFD04) Milepoints: From:4.815 To: 5.194	SP	R	2010	\$110,00
	2002	12 . 8117.00			Purpose and Need: SAFETY / SAFETY(P)	SP	U	2010	\$60,00
						SP	С	2012	\$470,00
							Tota	1	\$640,00
LAWRENCE	2008	12 _ 8405.00	KY-32	1.500	RECONSTRUCT A PRIORITY SECTION OF KY-32 BEGINNING AT MILEPOST 27.64.	FUNDING	PHASE	YEAR	AMOUNT
		Parent No.:			(08CCN) Milepoints: From:27.64 To: 29.162	SP	D	2010	\$3,000,00
	2008	12 _ 8405.00			Purpose and Need: RELIABILITY / RECONSTRUCTION(O)		Tota	1	\$3,000,00
LEE	2006	10 _ 142.00	KY-52	.500	KY 52 PROJECT, CITY OF BEATTYVILLE: WIDEN AND ADD SIDEWALKS. (2006KYD)	FUNDING	PHASE	YEAR	AMOUN
	2000	10 _ 142.00 Parent No.:			Milepoints: From:12.35 To: 12.85	KYD	C	2008	\$700,00
	2004	10 _ 274.01			Purpose and Need: RELIABILITY / MINOR WIDENING(O)	KID	Tota		\$700,00
LEE	2004	10 _ 292.10	KY-11	4.200	I-75 TO MOUNTAIN PARKWAY; RECONSTRUCT KY-11 FROM KY-30 AT LEVI IN OWSLEY COUNTY TO 0.5 MILE SOUTH OF KY-587 IN LEE COUNTY. (06CCR)	FUNDING	PHASE	YEAR	AMOUN
OWSLEY	1007	Parent No.:			Milepoints: From:0 To: 1.082	SP	R	2010	\$3,990,00
	1996	10 _ 292.00			Milepoints: From:14.343 To: 17.444	SP	U	2010	\$1,560,00
					Purpose and Need: RELIABILITY / RECONSTRUCTION(O)		Tota	1	\$5,550,00

FY - 2008 THRU FY - 2014

COUNTY	ITEM NO. & PARE	NT NO. ROUTE	LENGT	FY - 2005 THRU FY - 2014 H DESCRIPTION	FU	JND-SCHEDU	LING INFORMA	TION
LESLIE	1996 11 . 1	2.00 US-421	2.100	CONSTRUCT HYDEN BYPASS FROM LESLIE COUNTY HIGH SCHOOL TO HYDEN SPUR (KY-118),(00CCR) (04CCN)	FUNDING		YEAR	AMOU
	Parent No.: 1996 11 . 1	2.00		Milepoints: From: To:	SP	R	2010	\$3,630
	1550 11 . 1	2.00		Purpose and Need: RELIABILITY / NEW ROUTE(O)	SP	U	2010	\$600
						Total	l	\$4,230,
LESLIE	2004 11 _ 10	67.00 CR-1214	.100	REPLACE BRIDGE AND APPROACHES ON CR-5214 OVER BEECH FORK (C24).	FUNDING	PHASE	YEAR	AMOU
	Parent No.:			(SR=6.0)(PROJECT FUNDING CONTINGENT UPON BRIDGE POSTING COMPLIANCE) Milepoints: From:.024 To:.064	BRZ	D	2008	\$190
	2004 11 _ 10	57.00		Purpose and Need: RELIABILITY / BRIDGE REPLACEMENT(P)	BRZ	R	2009	\$210
					BRZ	U	2009	\$110
					BRZ	С	2011	\$450
						Total	l	\$960
LESLIE	2004 11 _ 10	68.00 CR-1241	.100	REPLACE BRIDGE AND APPROACHES ON CR-5218 OVER BEECH FORK (C25).	FUNDING	PHASE	YEAR	AMOU
	Parent No.:			(SR=3.0)(PROJECT FUNDING CONTINGENT UPON BRIDGE POSTING COMPLIANCE) Milepoints: From:.006 To:.016	BRZ	D	2008	\$190
	2004 11 . 10	58.00		Purpose and Need: RELIABILITY / BRIDGE REPLACEMENT(P)	BRZ	R	2009	\$210
					BRZ	U	2009	\$110
					BRZ	С	2011	\$400
						Total	l	\$910
LESLIE 2008 11 . 1078.00 Parent No.: 2008 11 . 1078.00	78.00 US-421	.100	REPLACE BRIDGE AND APPROACHES ON US-421 OVER STINNET CREEK (B08) 0.028	FUNDING	PHASE	YEAR	AMOU	
		10.00		MILE SOUTH OF KY-406 NEAR STINNETT.(SR=26.0)	BRO	D	2011	\$40
		78.00		Milepoints: From:15.137 To: 15.177 Purpose and Need: SAFETY / BRIDGE REPLACEMENT(P)	BRO	R	2011 2013	\$200
				i u pose anu vecu. SAFETT / DKIDOJE KEI LACEMENT(T)	BRO	U	2013	\$250
					2110	Total		\$750
		10.00 US-421	1.000	LANDSLIDE REPAIR ON US-421 FROM 0.2 MILE SOUTH JCT. KY-406 AT STINNETT,			VE + D	1101
LESLIE	2002 11 . 50	10.00 03-421	1.000	LANDSLIDE REPAIR ON US-421 FROM 0.2 MILE SOUTH JCT. KY-406 AT STINNETT, NORTH 1.0 MILE. (2002BOPC)	FUNDING	PHASE	YEAR	AMOU
	Parent No.: 1998 99 - 50)6 00		Milepoints: From:15 To: 16	SP	D	2010	\$90
	1550 55 . 50			Purpose and Need: RELIABILITY / LANDSLIDE REPAIR(P)	SP	R	2011	\$110
					SP SP	U C	2011 2012	\$40
					Sr	C Total		\$470 \$710
LESLIE	2008 11 . 85	16.00 KY-1482		CONSTRUCT A NEW APPROACH FROM KY-1482 ONTO THE HAL ROGERS PARKWAY AT MP 39. (08CCN)	FUNDING	PHASE	YEAR	AMOU
	Parent No.: 2008 11 _ 85	14.00		Milepoints: From: To:	SPB	С	2009	\$1,748
	2008 11 . 85	10.00		Purpose and Need: RELIABILITY / NEW ROUTE(O)		Total	l	\$1,748
LESLIE	2008 11 . 85	17.00 KY-3424		CONSTRUCT A NEW APPROACH FROM KY-3424 ONTO THE HAL ROGERS	FUNDING	PHASE	YEAR	AMO
	Parent No.:			PARKWAY AT MP 45.7. (08CCN) Milepoints: From: To:	SPB	С	2009	\$67'
	2008 11 . 85	17.00		Milepoints: From: 10: Purpose and Need: RELIABILITY / NEW ROUTE(O)	~	Total		\$677
			FUNDING	PHASE	YEAR	AMO		
LESLIE	2008 11 . 85	18.00 KY-6272		CONSTRUCT A NEW APPROACH FROM KY-6272 ONTO THE HAL ROGERS PARKWAY AT MP 42.7. (08CCN)				
	Parent No.: 2008 11 . 85	18.00		Milepoints: From: To:	SPB	С	2009	\$638
	2000 11 . 02			Purpose and Need: RELIABILITY / NEW ROUTE(O)		Total	l	\$638

COUNTY	ITEM NO. & PARENT NO.	ROUTE	LENGT	H DESCRIPTION	FU	ND-SCHEDU	LING INFORMA	ATION
LESLIE	2008 11 _ 8519.00	KY-699		CONSTRUCT A NEW HIGH WATER BRIDGE ON KY-699. (08CCN)	FUNDING	PHASE	YEAR	AMOUNT
	Parent No.:			Milepoints: From: To: Purpose and Need: RELIABILITY / BRIDGE REPLACEMENT(P)	BRX	D	2009	\$275,000
	2008 11 . 8519.00				BRX	R	2010	\$50,000
					BRX	U	2010	\$50,000
					BRX	С	2010	\$650,000
						Total		\$1,025,000
LETCHER	2000 12 _ 103.00	KY-15X	.200	PROVIDE LEFT TURN LANE ON KY-15 @ WEST END OF WHITESBURG BYPASS. (08CCR)	FUNDING	PHASE	YEAR	AMOUNT
	Parent No.:			Milepoints: From:2.73 To: 3	FS	С	2009	\$3,410,000
	2000 12 _ 103.00			Purpose and Need: SAFETY / SAFETY(P)		Total		\$3,410,000
LETCHER	1998 12 _ 121.00	KY-15	1.000	HAZARD-WHITESBURG; CONSTRUCT NEW INTERSECTION WITH LEFT TURN	FUNDING	PHASE	YEAR	AMOUNT
LEICHER	1998 12 _ 121.00 Parent No.:		1000	LANES AT KY-160 NEAR VAN.				
	1998 12 . 121.00			Milepoints: From:5.725 To: 6.725	SP	С	2010	\$2,080,000
				Purpose and Need: SAFETY / SAFETY(P)		Total		\$2,080,000
LETCHER	2000 12 _ 311.30	US-119	3.480	HARLAN-WHITESBURG; PINE MOUNTAIN; PARTRIDGE TO OVEN FORK;	FUNDING	PHASE	YEAR	AMOUNT
	Parent No.:			BEGINNING 1.3 MILES EAST OF THE HARLAN COUNTY LINE TO 1.71 MILES EAST OF KY-3404 NEAR JOE DAY BRANCH. (R/W FOR SECTIONS 1A & 1B) (F16)	APD	R	2008	\$3,150,000
	1998 12 . 311.10			(2000BOPP) Milepoints: From: To: Purpose and Need: RELIABILITY / RELOCATION(O)		Total		\$3,150,000
		US-119	.600	HADI AN WHITTERRIDG, DINE MOUNTAIN, DADTRIDGE TO OVEN FORK SECTION	PUNDIC		VE A D	
LETCHER	2004 12 _ 311.34 Parent No.:	03-117	.000	HARLAN-WHITESBURG; PINE MOUNTAIN; PARTRIDGE TO OVEN FORK SECTION 1; US-119 RELOCATION FROM 1.3 MILES EAST OF THE HARLAN COUNTY LINE TO	FUNDING	PHASE	YEAR 2010	AMOUNT \$7,500,000
	2000 12 . 311.30			1000 FEET WEST JCT. KY-3404. (F16)(2004BOPC)(CONSTRUCTION SEQUENCE 1)(GRADE, DRAIN AND SURFACING)	ALD	Total		\$7,500,000
				Milepoints: From: To: Purpose and Need: RELIABILITY / RELOCATION(O)				., ,
LETCHER	2004 12 _ 311.35	US-119	1.240	HARLAN-WHITESBURG; PINE MOUNTAIN; PARTRIDGE TO OVEN FORK SECTION	FUNDING	PHASE	YEAR	AMOUNT
	Parent No.:			2; US-119 RELOCATION FROM 1000 FEET WEST JCT. KY-3404 TO 1.0 MILE SOUTHWEST MACCARD RDANCH ROAD, (ELG. (2004DORC)(CRADE 5)	APD	C	2011	\$19,870,000
	2000 12 _ 311.30			SOUTHWEST MAGGARD BRANCH ROAD. (F16) (2004BOPC)(GRADE & DRAIN)(CONST. SEQUENCE 3)	ni b	Total		
				Milepoints: From: To: Purpose and Need: RELIABILITY / RELOCATION(O)		Total		\$19,870,000
LERGIES		US-119	3.010		TRAINING.	DILAGE	XEAD	1 MOINT
LETCHER	2004 12 _ 311.36 Parent No.:	05-119	5.010	HARLAN-WHITESBURG; PINE MOUNTAIN; PARTRIDGE TO OVEN FORK SECTION 3; US-119 RELOCATION FROM 1.0 MILE SOUTHWEST MAGGARD BRANCH ROAD	FUNDING	PHASE	YEAR	AMOUNT
	2000 12 _ 311.30			TO 0.1 MILE WEST OF BROWN BRANCH. (F16) (2004BOPC)(GRADE & DRAIN)(CONST. SEQUENCE 2)	APD	С	2011	\$50,900,000
				Milepoints: From: To:		Total		\$50,900,000
				Purpose and Need: RELIABILITY / RELOCATION(O)				
LETCHER	2004 12 _ 311.39	US-119	4.250	HARLAN-WHITESBURG; PINE MOUNTAIN; PARTRIDGE TO OVEN FORK	FUNDING	PHASE	YEAR	AMOUNT
	Parent No.:			(SURFACING FOR SECTIONS 2 AND 3); US-119 RELOCATION FROM 1000 FEET WEST JCT. KY-3404 TO 0.1 MILE WEST OF BROWN BRANCH. (F16)	APD	С	2014	\$12,000,000
	2000 12 . 311.30			(2004BOPC)(CONSTRUCTION SEQUENCE 5) Milepoints: From: To:		Total		\$12,000,000
				Milepoints: From: To: Purpose and Need: RELIABILITY / RELOCATION(O)				
LETCHER	2000 12 _ 311.70	US-119	2.860	HARLAN-WHITESBURG; PINE MOUNTAIN; PARTRIDGE TO OVEN FORK;	FUNDING	PHASE	YEAR	AMOUNT
	Parent No.:			BEGINNING 1.71 MILES EAST OF KY-3404 NEAR JOE DAY BRANCH TO THE	APD	R	2008	\$3,150,000
	1998 12 . 311.10			COMMUNITY OF OVEN FORK. (R/W FOR SECTIONS 3 & 4) (F16) (2000BOP) Milepoints: From: To:		Total		
				Purpose and Need: RELIABILITY / RELOCATION(O)		10181		\$3,150,000

COUNTY	ITEM	NO. & PARENT NO.	ROUTE	LENGTH	DESCRIPTION	FUND-SCHEDULING I	NFORMATION
LETCHER	2004 2000	12 . 311.77 Parent No.: 12 . 311.30	US-119	1.550	HARLAN-WHITESBURG; PINE MOUNTAIN; PARTRIDGE TO OVEN FORK SECTION 4; US-119 RELOCATION FROM 0.1 MI WEST OF BROWN BRANCH TO 0.15 MI WEST OF KY-806 AT OVEN FORK INCLUDING APPROACH TO EXISTING US-119. (F16) (2004BOPC)(CONST. SEQUENCE 4)(GRADE, DRAIN AND SURF) Milepoints: From: To: Purpose and Need: RELIABILITY / RELOCATION(O)	FUNDING PHASE YEAD APD C 201 Total	
LETCHER	1998 1996	12 _ 314.00 Parent No.: 12 _ 311.04	US-119	4.300	HARLAN-WHITESBURG; PINE MOUNTAIN; OVEN FORK TO WHITESBURG (F16.1) Milepoints: From: To: Purpose and Need: RELIABILITY / RECONSTRUCTION(O)	FUNDING PHASE YEAD APD D 200 Total	
LETCHER	2000 1998	12 _ 314.10 Parent No.: 12 _ 314.00	US-119	.720	HARLAN-WHITESBURG; PINE MOUNTAIN; OVEN FORK TO WHITESBURG SECTION 1 (SOUTHERN PORTAL); BEGINNING 0.65 MILE WEST OF KY-806 TO JUST NORTH OF KY-806 NEAR COMMUNITY OF OVEN FORK. (F16.1)(CONSTRUCTION SEQUENCE 3) Milepoints: From: To: Purpose and Need: RELIABILITY / RECONSTRUCTION(O)	FUNDINGPHASEYEADAPDR201APDU201APDC201TotalTotal	11 \$1,790,000 11 \$730,000
LETCHER	1998 1998	12 . 314.20 Parent No.: 12 . 314.00	US-119	1.830	HARLAN-WHITESBURG; PINE MOUNTAIN; OVEN FORK TO WHITESBURG SECTION 2 (TUNNEL); BEGINNING JUST NORTH OF KY-806 NEAR COMMUNITY OF OVEN FORK TO JUST SOUTH OF KY-2035 ON LITTLE COWAN CREEK. (F16.1)(CONSTRUCTION SEQUENCE 4) Milepoints: From: To: Purpose and Need: RELIABILITY / RECONSTRUCTION(O)	FUNDINGPHASEYEAIAPDR201APDU201APDC201TotalTotal	11 \$1,790,000 11 \$730,000
LETCHER	2004 1998	12 314.26 Parent No.: 12 314.20	US-119	1.970	HARLAN-WHITESBURG; PINE MOUNTAIN TUNNEL OPTION; SECTION 2 - PILOT BORE. Milepoints: From: To: Purpose and Need: RELIABILITY / RECONSTRUCTION(O)	FUNDINGPHASEYEADAPDR201APDU201APDC201TotalTotal	11 \$890,000 11 \$330,000 13 \$18,450,000
LETCHER	1998 1998	12 . 314.30 Parent No.: 12 . 314.00	US-119	1.750	HARLAN-WHITESBURG; PINE MOUNTAIN; OVEN FORK TO WHITESBURG SECTION 3 (NORTHERN PORTAL); BEGINNING JUST SOUTH OF KY-2035 ON LITTLE COWAN CREEK TO THE US119/KY15 INTERSECTION AT WHITESBURG. (F16.1)(CONSTRUCTION SEQUENCE 2) Milepoints: From: To: Purpose and Need: RELIABILITY / RECONSTRUCTION(O)	FUNDING PHASE YEAD APD R 201 APD U 201 APD C 201 Total	11 \$1,320,000 11 \$550,000
LETCHER	2002 2002	12 _ 1072.00 Parent No.: 12 _ 1072.00	CR-1146	.100	REPLACE BRIDGE OVER CRAFTS COLLY CREEK (C15) 0.1MI W KY-2034. (SR=7.6) Milepoints: From:0 To:.033 Purpose and Need: RELIABILITY / BRIDGE REPLACEMENT(P)	FUNDING PHASE YEAD BRZ R 200 BRZ U 200 BRZ C 200 Total	08 \$140,000 08 \$100,000
LETCHER	2004 2004	12 _ 1081.00 Parent No.: 12 _ 1081.00	CR-1376	.100	REPLACE BRIDGE AND APPROACHES ON CR-5376 OVER NORTH FORK KENTUCKY RIVER (C46). (SR=7.8) Milepoints: From:.005 To:.036 Purpose and Need: RELIABILITY / BRIDGE REPLACEMENT(P)	FUNDING PHASE YEAD BRZ R 200 BRZ U 200 BRZ C 201 Total	R AMOUNT 18 \$50,000 18 \$140,000

FY - 2008 THRU FY - 2014

Page:	92
-------	----

COUNTY	ITEM	NO. & PARENT NO.	ROUTE	LENGTI	I DESCRIPTION	FU	JND-SCHEDU	ULING INFORMA	TION
LETCHER	2008 2008	12 . 1091.00 Parent No.: 12 . 1091.00	CR-1245	.100	PACIES BRANCH ROAD; REPLACE BRIDGE AND APPROACHES OVER KINGS CREEK (C27) 0.05 MILE NW OF KY-160. (SR=2.0) Milepoints: From:.051 To:.057 Purpose and Need: SAFETY / BRIDGE REPLACEMENT(P)	FUNDING BRZ BRZ BRZ BRZ	PHASE D R U C Tota	YEAR 2011 2013 2013 2014	AMOUN1 \$200,00 \$100,00 \$125,00 \$550,00 \$975,000
LETCHER	2008 2008	12 . 1094.00 Parent No.: 12 . 1094.00	KY-343	.100	REPLACE BRIDGE AND APPROACHES ON KY-343 OVER WRIGHT FORK (B79) 50 FEET NE OF HAYMOND HILL ROAD. (SR=3.0) Milepoints: From:.638 To:.645 Purpose and Need: SAFETY / BRIDGE REPLACEMENT(P)	FUNDING BRX BRX BRX BRX	PHASE D R U C Tota	YEAR 2010 2012 2012 2012 2014	\$975,00 AMOUNT \$225,00 \$150,00 \$150,00 \$550,00 \$1,075,000
LETCHER	2008 2008	12 . 1096.00 Parent No.: 12 . 1096.00	CR-1391	.100	BIG BLUE BLVD; REPLACE BRIDGE OVER ROCKHOUSE CREEK (C35) 0.05 MILE SE OF KY-7. (SR=5.0) Milepoints: From:.055 To:.067 Purpose and Need: SAFETY / BRIDGE REPLACEMENT(P)	FUNDING BRZ BRZ BRZ BRZ	PHASE D R U C Tota	YEAR 2011 2013 2013 2014	AMOUNT \$225,00 \$100,00 \$100,00 \$900,00 \$1,325,00
LETCHER	2008 2008	12 _ 1097.00 Parent No.: 12 _ 1097.00	KY-343	.100	REPLACE BRIDGE AND APPROACHES ON KY-343 OVER WRIGHT FORK (B15) 30 FEET EAST OF MASTERS DRIVE. (SR=7.0) Milepoints: From:1.621 To: 1.627 Purpose and Need: SAFETY / BRIDGE REPLACEMENT(P)	FUNDING BRX BRX BRX BRX	PHASE D R U C Tota	YEAR 2010 2012 2012 2014	AMOUN1 \$225,00 \$200,00 \$200,00 \$625,00 \$1,250,000
LETCHER	2006 2006	12 . 8300.00 Parent No.: 12 . 8300.00	KY-160	13.600	SCOPING STUDY TO RECONSTRUCT/ALIGN KY-160 FROM KY-463 TO KY-588. (06CCN) Milepoints: From:1.854 To: 15.376 Purpose and Need: RELIABILITY / SCOPING STUDY(O)	FUNDING	PHASE P Tota	YEAR 2010 J	AMOUN1 \$420,00 \$420,00
LEWIS	2004 2004	09 _ 1067.00 Parent No.: 09 _ 1067.00	CR-1061	.100	REPLACE BRIDGE AND APPROACHES ON SKIDMORE LANE (CR-1061) OVER SPY RUN (C53) 0.1 MILE SOUTH JCT. KY-10 (AA HWY). (SR=23.2) Milepoints: From:.858 To:.867 Purpose and Need: RELIABILITY / BRIDGE REPLACEMENT(P)	FUNDING BRZ BRZ	PHASE U C Tota	YEAR 2009 2010	AMOUNT \$30,000 \$170,000 \$200,000
LEWIS	2008 2008	09 _ 8405.00 Parent No.: 09 _ 8405.00	CR-1127		RECONSTRUCT CR-1127 (STRAIGHT FORK ROAD) FROM ITS INTERSECTION WITH KY-59 AND EXTENDING APPROXIMATELY 2100'. (08CCN) Milepoints: From:0 To: .4 Purpose and Need: RELIABILITY / RECONSTRUCTION(O)	FUNDING SPB SPB SPB SPB	PHASE D R U C Tota	YEAR 2009 2009 2009 2009	AMOUNT \$250,000 \$50,000 \$30,000 \$2,000,000 \$2,330,000

\$1,000,000

COUNTY	ITEM 1	NO. & PARENT NO.	ROUTE	LENGT	H DESCRIPTION	F	UND-SCHEDI	ULING INFOR	MATION
LEWIS FLEMING	2008 2008	09 _ 8507.00 Parent No.: 09 _ 8507.00	KY-57		CONSTRUCT A NEW BRIDGE CROSSING THE NORTH FORK OF THE LICKING RIVER AT THE LEWIS-FLEMING COUNTY LINE. (08CCN) Milepoints: From:0 To: .031 Milepoints: From:18.686 To: 18.71 Purpose and Need: RELIABILITY / BRIDGE REPLACEMENT(P)	FUNDING SP SP	PHASE D C Tota	YEAR 2009 2010	AMOUNT \$500,000 \$4,500,000 \$5,000,000
LEWIS	2008 2008	09 _ 8508.00 Parent No.: 09 _ 8508.00	CR-1026		RECONSTRUCT ALONG CR-1026 TO ENSURE THAT THE ROUTE IS OUT OF THE FLOOD PLANE. (08CCN) Milepoints: From: To: Purpose and Need: RELIABILITY / RECONSTRUCTION(O)	FUNDING SPB	PHASE C Tota	YEAR 2009	AMOUNT \$175,000 \$175,000
LINCOLN	2004 2004	08 _ 141.00 Parent No.: 08 _ 141.00	KY-698		WIDEN AND RECONSTRUCT KY 698 AT MASON GAP ROAD, LINCOLN COUNTY. (2005HPP-KY142) Milepoints: From:10.251 To: 10.8 Purpose and Need: RELIABILITY / RECONSTRUCTION(O)	FUNDING HPP HPP HPP	PHASE R U C Tota	YEAR 2008 2008 2009	AMOUNT \$175,000 \$175,000 \$325,600 \$675,600
LINCOLN ROCKCASTLE	1998 1998	08 _ 163.00 Parent No.: 08 _ 163.00	US-150	7.150	RECONSTRUCT US-150/STANFORD-MT. VERNON ROAD FROM CRAB ORCHARD TO BRODHEAD. (06CCN)(FUNDING SWAP WITH 8-163.10 AS SHOWN IN 2006SYP)(08CCR) Milepoints: From:16 To: 18.68 Milepoints: From:0 To: 3.32 Purpose and Need: RELIABILITY / RECONSTRUCTION(O)	FUNDING FS	PHASE C Tota	YEAR 2009 d	AMOUNT \$32,870,000 \$32,870,000
LINCOLN	2004 2004	08 _ 907.00 Parent No.: 99 _ 354.07	KY-78	.450	HORIZONTAL/VERTICAL REALIGNMENT AND SIGHT DISTANCE IMPROVEMENT ON KY-78 1.5 MILES EAST OF TURNERSVILLE. B/C=2.11 (2004BOPC) Milepoints: From:8.2 To: 8.65 Purpose and Need: SAFETY / SAFETY-HAZARD ELIM(P)	FUNDING HES HES HES	PHASE R U C Tota	YEAR 2008 2008 2010	AMOUNT \$140,000 \$110,000 \$870,000 \$1,120,000
LIVINGSTON	1996 1996	01 _ 184.00 Parent No.: 01 _ 184.00	US-60	2.100	PADUCAH-HENDERSON; RECONSTRUCT FROM 0.5 MILES EAST OF DYER HILL MINE ROAD TO LIVINGSTON CENTRAL MIDDLE SCHOOL Milepoints: From:17.163 To: 19.3 Purpose and Need: RELIABILITY / RECONSTRUCTION(O)	FUNDING STP STP	PHASE U C Tota	YEAR 2009 2010	AMOUNT \$2,100,000 \$10,820,000 \$12,920,000
LIVINGSTON	2008 2008	01 . 1059.00 Parent No.: 01 . 1059.00	KY-453	.100	REPLACE BRIDGE AND APPROACHES ON KY-453 OVER ECHO SPRING BRANCH (B29) 0.177 MILE NW OF COON CHAPEL ROAD. (SR=12.5)(08CCR) Milepoints: From:14.162 To: 14.167 Purpose and Need: SAFETY / BRIDGE REPLACEMENT(P)	FUNDING BRX BRX BRX BRX	PHASE D R U C Tota	YEAR 2010 2013 2013 2014 d	AMOUNT \$250,000 \$225,000 \$250,000 \$900,000 \$1,625,000
LIVINGSTON	2008 2008	01 _ 8500.00 Parent No.: 01 _ 8500.00	US-60		MAKE VARIOUS SPOT IMPROVEMENTS ALONG US-60. (08CCN) Milepoints: From: To: Purpose and Need: RELIABILITY / SPOT IMPROVEMENTS(O)	FUNDING SPB	PHASE C Tota	YEAR 2009	AMOUNT \$1,000,000 \$1,000,000

FY - 2008 THRU FY - 2014

COUNTY	ITEM N	IO. & PARENT NO.	ROUTE	LENGTI	FY - 2008 THRU FY - 2014 H DESCRIPTION	FU	JND-SCHEDU	JLING INFORMA	TION
LOGAN		03 _ 148.00		.750	CONSTRUCT CONNECTOR BETWEEN RUSSELLVILLE BYPASS AND KY-100 EAST OF RUSSELLVILLE, (PE & ENV. UNDER 3-311.01)(08CCR)	FUNDING	PHASE	YEAR	AMOUN
	1996	Parent No.: 03 . 148.00			Milepoints: From: To:	SPB	С	2009	\$4,160,0
	1990	03 . 148.00			Purpose and Need: RELIABILITY / NEW ROUTE(O)		Tota	1	\$4,160,00
LOGAN	2000	03 _ 273.01	US-431	4.400	RECONSTRUCT/RELOCATE AND CONTINUE FOUR LANING OF US-431 FROM THE	FUNDING	PHASE	YEAR	AMOUN
		Parent No.:			END OF THE EXISTING FOUR-LANE NORTH OF EPLEYS TO APPROXIMATELY 1.5 MILES NORTH OF KY-106 EAST (NORTH OF LEWISBURG). (06CCR)(2002BOPC)	STP	D	2010	\$1,560,0
	2000	03 . 273.00			Milepoints: From:21.965 To: 26.871	STP	R	2012	\$6,120,0
					Purpose and Need: RELIABILITY / RECONSTRUCTION(O)	STP	U	2012	\$2,540,0
							Tota	1	\$10,220,00
LOGAN	2002	03 _ 311.10	-	4.000	RUSSELLVILLE SOUTHERN BYPASS.	FUNDING	PHASE	YEAR	AMOUN
		Parent No.:			Milepoints: From: To:	SP	R	2013	\$4,640,0
	1998	03 _ 311.01			Purpose and Need: RELIABILITY / NEW ROUTE(O)	SP	U	2013	\$2,930,0
							Tota		\$7,570,00
LOGAN	2004	03 _ 1064.00	KY-3201	.100	REPLACE BRIDGE AND APPROACHES ON KY-3201 OVER MOTTS LICK CREEK (B100), (SR=38.3)	FUNDING	PHASE	YEAR	AMOUN
		Parent No.:			Milepoints: From:.682 To:.692	BRX	R	2008	\$60,0
	2004	03 . 1064.00			Purpose and Need: RELIABILITY / BRIDGE REPLACEMENT(P)	BRX	U	2008	\$40,0
						BRX	С	2009	\$520,0
							Tota	1	\$620,00
LOGAN	2004	03 _ 1066.00	CR-1280	.100	REPLACE BRIDGE AND APPROACHES ON CR-5280 OVER WHIPPOORWILL CREEK	FUNDING	PHASE	YEAR	AMOUN
		Parent No.:			(C29). (SR=22.9) Milepoints: From:1.285 To: 1.309	BRZ	R	2008	\$110,0
	2004	03 . 1066.00			Purpose and Need: RELIABILITY / BRIDGE REPLACEMENT(P)	BRZ	U	2008	\$70,0
						BRZ	С	2009	\$710,0
							Tota	1	\$890,0
LOGAN	2004	03 _ 1068.00	KY-79	.670	RECONSTRUCT KY-79 AT MOTTS LICK CREEK (DAVENPORT HILL) NORTHEAST	FUNDING	PHASE	YEAR	AMOUN
		Parent No.:			OF RUSSELLVILLE INCLUDING BRIDGE REPLACEMENT (B09), (2004BOPC) Milepoints: From:6.3 To: 6.97	SP	R	2010	\$830,0
	2000	99 - 86.09			Purpose and Need: RELIABILITY / BRIDGE REPLACEMENT(P)	SP	U	2010	\$440,0
						SP	С	2011	\$4,030,0
							Tota	1	\$5,300,0
LOGAN	2006	03 _ 8309.00	US-431	4.400	RECONSTRUCT/RELOCATE AND CONTINUE FOUR-LANING OF US-431 FROM	FUNDING	PHASE	YEAR	AMOUN
MUHLENBERG		Parent No.:			APPROXIMATELY 1.5 MILES NORTH OF KY-106 EAST (NORTH OF LEWISBURG) TO WK-9001/WENDELL FORD WESTERN KENTUCKY PARKWAY, (06CCN)	SP	D	2010	\$2,600,0
	2006	03 . 8309.00			Milepoints: From:26.871 To: 32.15		Tota	1	\$2,600,0
					Milepoints: From:0 To: 17.25 Purpose and Need: RELIABILITY / RECONSTRUCTION(O)				
LYON	2000	01 _ 7.00	I-24	.100	ADD RESTROOM FACILITY TO 1-24 EASTBOUND & WESTBOUND WEIGH STATIONS	FUNDING	PHASE	YEAR	AMOUN
LION		Parent No.:			IN LYON COUNTY (DESIGN FUNDS AUTHORIZED UNDER ITEM NO. 99-44.00)	IM	C	2009	\$560,0
	2000	01 . 7.00			Milepoints: From:35.8 To: 35.9 Purpose and Need: RELIABILITY / WEIGH STA REHAB(P)	1141	C Tota		
1					· upow una result della		1012	1	\$560,00

COUNTY	ITEM	NO. & PARENT NO.	ROUTE	LENGTH	DESCRIPTION	FU	UND-SCHEDU	LING INFORM	ATION
LYON	1996	01 _ 307.01	US-62	2.900	FROM END OF 4-LANE AT EDDYVILLE E TO WESTERN KENTUCKY PARKWAY. (U- 04DEOB)	FUNDING	PHASE	YEAR	AMOUNI
	1996	Parent No.: 01 _ 307.01			Milepoints: From:9.352 To: 12.213 Purpose and Need: RELIABILITY / MAJOR WIDENING(O)	SP	C Tota	2010 I	\$13,090,00 \$13,090,00
LYON CALDWELL	2004	01 _ 2013.00 Parent No.:	I-24	10.500	REPAIR AND GRIND PAVEMENT ON I-24 EB & WB FROM 0.5 MILE E KY-293 (MP 45.133) IN LYON COUNTY TO KY-139 (MP 65.300) IN CALDWELL COUNTY. (08CCN)	FUNDING	PHASE	YEAR 2009	AMOUN \$15,000,00
	2004	01 _ 2013.00			Milepoints: From:45.133 To: 54.842 Milepoints: From:54.842 To: 55.629 Purpose and Need: RELIABILITY / PAVEMENT REHAB-INT(P)	FS	C Tota		\$15,000,00
LYON	2006	01 _ 8302.00	US-62	.100	CONSTRUCT TURN LANES AT US-62/KY-93. (06CCN)(08CCR)	FUNDING	PHASE	YEAR	AMOUNT
	2006	Parent No.: 01 _ 8302.00			Milepoints: From:8.875 To: 8.975 Purpose and Need: RELIABILITY / MINOR WIDENING(O)	SPB SPB	R U	2009 2009	\$160,00 \$320,00
						SPB	C Tota	2009 I	\$490,000 \$970,000
MADISON	2004	07 _ 192.20	-	3.600	CONSTRUCT 4-LANE BEREA BYPASS SECTION 2; FROM 150' EAST OF US-25, SE TO KY-21. (2004BOPC)(08CCR)	FUNDING	PHASE	YEAR	AMOUNT
	2000	Parent No.: 07 _ 192.00			Milepoints: From: To: Purpose and Need: RELIABILITY / NEW ROUTE(O)	SP	C Tota	2010 I	\$17,530,000 \$17,530,000
MADISON	2004	07 _ 236.00	KY-595		COMPREHENSIVE TRAFFIC STUDY FOR INTERSECTION OF MAIN STREET AND BEREA COLLEGE CAMPUS, BEREA. (2005HPP-KY112)(MOA WITH BEREA).	FUNDING	PHASE	YEAR	AMOUNT
	2004	Parent No.: 07 _ 236.00			Milepoints: From:2.565 To: 2.665 Purpose and Need: RELIABILITY / SCOPING STUDY(O)	НРР	C Tota	2008 1	\$413,00 \$413,00
MADISON	2004	07 _ 239.00	KY-21		IMPROVE PROSPECT STREET PEDESTRIAN ACCESS, BEREA. (2005HPP- KY128)(MOA WITH BEREA).	FUNDING	PHASE	YEAR	AMOUNI
	2004	Parent No.: 07 _ 239.00			Milepoints: From:9.115 To: 9.189 Purpose and Need: SAFETY / BIKE/PED FACIL(O)	НРР	C Tota	2008 I	\$2,190,000 \$2,190,000
MADISON	2004	07 _ 251.01	US-25	3.500	WIDEN US-25 FROM US-421 NORTH TO KY-876. STATE TO PROVIDE DESIGN AND PLANS, AND FUNDS FOR THIS PROJECT ARE REQUESTED TO BE PAID TO THE	FUNDING	PHASE	YEAR	AMOUNI
	2004	Parent No.: 07 _ 251.01			MADISON COUNTY FISCAL COURT, WHICH SHALL COORDINATE THE PROJECT. (2005HPP-KY110)(06CCR)	HPP	C Tota	2008 I	\$688,00 \$688,000
					Milepoints: From:11.903 To: 15.442 Purpose and Need: RELIABILITY / MAJOR WIDENING(O)				
MADISON	2006	07 _ 251.10 Parent No.:	US-25	.700	PRIORITY SECTION III: WIDEN US 25 TO 4-LANES FROM US 421 TO 1500' SOUTH OF DUNCANNON LANE. (2006BOPC)	FUNDING	PHASE	YEAR 2010	AMOUN1
	2004	07 _ 251.50			Milepoints: From:11.903 To: 12.744 Purpose and Need: RELIABILITY / MAJOR WIDENING(O)	SP SP SP	R U C	2010 2010 2012	\$2,890,00 \$2,290,00 \$8,330,00
						51	Tota		\$13,510,000

COUNTY	ITEM	NO. & PARENT NO.	ROUTE	LENGTH	DESCRIPTION	FI	UND-SCHEDU	LING INFORM	MATION
MADISON	2006	07 _ 251.40	US-25	2.140	PRIORITY SECTION II: WIDEN US-25 FROM 1500' SOUTH OF DUNCANNON ROAD	FUNDING	PHASE	YEAR	AMOUNT
		Parent No.:			TO PUNKIN RUN. (2006BOPC)(08CCR) Milepoints: From:12.744 To: 14.883	NHG	R	2010	\$4,310,000
	2004	07 . 251.50			Purpose and Need: RELIABILITY / MAJOR WIDENING(O)	NHG	U	2010	\$3,020,000
						SP	С	2010	\$6,760,000
							Total	I	\$14,090,000
			US-25	.560	DRIADITY SECTION I. WIDEN US & FRAM DIR DRIN DIN TO 179 97	FINDIG		VEAD	
MADISON	2006	07 _ 251.70	05-25	.500	PRIORITY SECTION I: WIDEN US-25 FROM PUMPKIN RUN TO KY-876. (2006BOPC)("KYD" FUNDS FOR R, U AND C PHASES TO BE PROVIDED JAN 09 BY	FUNDING		YEAR	AMOUNT
	2004	Parent No.: 07 _ 251.50			DEPARTMENT OF DEFENSE AS PER AGREEMENT)(08CCR)	KYD	С	2009	\$10,820,000
	2004	07 _ 20100			Milepoints: From:14.883 To: 15.442 Purpose and Need: RELIABILITY / MAJOR WIDENING(O)		Total	l	\$10,820,000
MADISON	2002	07 _ 994.00	US-25	.439	US25 @ KY1156, CONSTRUCT LEFT TURN LANES (B/C=2.1) (D-DISTRICT, C-	FUNDING	PHASE	YEAR	AMOUNT
	2002	Parent No.:			CONTRACTOR) (2002BOP)(08CCR)	FS	C	2009	\$910,000
	1998	99 . 353.00			Milepoints: From:20.94 To: 20.964	15			
					Purpose and Need: SAFETY / SAFETY-HAZARD ELIM(P)		Total	1	\$910,000
MADISON	2002	07 _ 8103.00	KY-1983	2.000	WIDEN MENELAUS ROAD TO FIVE LANES FROM KY-595 TO MAYDE ROAD.	FUNDING	PHASE	YEAR	AMOUNT
		Parent No.:			(02CCN) ALL WORK DONE BY THE CITY OF BEREA.(08CCR) Milepoints: From:0 To: 1.847	KYD	R	2008	\$160,000
	2002	07 _ 8103.00			Purpose and Need: RELIABILITY / MAJOR WIDENING(O)	KYD	U	2008	\$520,000
						SPB	С	2009	\$2,380,000
							Total	I	\$3,060,000
MADISON	2006	07 _ 8304.50	KY-876	1.150	RECONSTRUCT/IMPROVE KY-876 BARNES MILL ROAD - HILL SECTION. FUNDS FOR THIS PROJECT ARE REQUESTED TO BE PAID TO THE MADISON COUNTY	FUNDING	PHASE	YEAR	AMOUNT
	••••	Parent No.:			FISCAL COURT, WHICH SHALL COORDINATE THE PROJECT. (AGREEMENT WITH	SP	С	2010	\$4,360,000
	2006	07 _ 8304.00			COUNTY)(06CCN)(2006BOPC) Milepoints: From:2.69 To: 3.84		Total	1	\$4,360,000
					Purpose and Need: RELIABILITY / RECONSTRUCTION(O)				
MADISON	2008	07 _ 8304.51	KY-876		RECONSTRUCT/IMPROVE KY-876 BARNES MILL ROAD-HILL SECTION. FUNDS	FUNDING	PHASE	YEAR	AMOUNT
		Parent No.:			FOR THIS PROJECT ARE REQUESTED TO BE PAID TO THE MADISON COUNTY FISCAL COURT WHICH SHALL COORDINATE THE PROJECT. (AGREEMENT WITH	SPB	С	2009	\$400.000
	2006	07 _ 8304.00			COUNTY)(SUPPLEMENTAL FUNDING FOR 07-8304.5)(08CCN)	012	Total		,
					Milepoints: From:2.69 To: 3.84 Purpose and Need: RELIABILITY / RECONSTRUCTION(O)		Total	1	\$400,000
			WW (05	100		[
MADISON	2008	07 _ 8400.00	KY-627	.100	RELOCATE COLONEL ROAD AND SIMPSON ROAD AND IMPLEMENT OPERATIONAL IMPROVEMENTS ALONG KY-627 TO IMPROVE TRAFFIC FLOW IN	FUNDING		YEAR	AMOUNT
	2000	Parent No.: 07 8400.00			THE VICINITY OF THE KY-627/I-75 INTERCHANGE.(08CCN)	SPB	D	2009	\$250,000
	2008	07 _ 8400.00			Milepoints: From: 193 To: 293	SP	R	2009	\$2,000,000
					Purpose and Need: RELIABILITY / RELOCATION(O)	SP	U	2010	\$6,993,800
						SP	С	2011	\$17,286,900
							Total	1	\$26,530,700
MADISON	2008	07 _ 8403.00	KY-627	.100	RECONSTRUCT AND WIDEN THE KY-627 BRIDGE OVER I-75 TO FIVE LANES TO	FUNDING	PHASE	YEAR	AMOUNT
		Parent No.:			IMPROVE TRAFFIC CONGESTION AND IMPROVE SAFETY. (B40) (08CCN) Milepoints: From:.073 To: .193	SPB	D	2009	\$1,034,150
	2008	07 . 8403.00			Purpose and Need: RELIABILITY / MAJOR WIDENING(O)	SP	R	2009	\$571,830
					-	SP	U	2010	\$380,000
						SP	С	2010	\$12,653,200
							Total	1	\$14,639,180
								-	\$1 4,039,100

FY - 2008

THRU FY - 2014

COUNTY	ITEM	NO. & PARENT NO.	ROUTE	LENGT	H DESCRIPTION	FI	UND-SCHEDU	ULING INFORM	ATION
MADISON	2008	07 _ 8500.00	-		CONSTRUCT A LEFT TURN LANE AND ERECT TRAFFIC SIGNALS AT THE THIRD STREET AND BOONE'S TRAIL INTERSECTION. (PAID TO THE MADISON COUNTY	FUNDING		YEAR	AMOUNT
	2008	Parent No.: 07 _ 8500.00			FISCAL COURT) (08CCN) Milepoints: From: To: Purpose and Need: SAFETY / SAFETY(P)	SPB	C Tota	2009 al	\$1,700,000 \$1,700,000
MADISON	2008	07 _ 8503.00	KY-21		IMPROVE PROSPECT STREET PEDESTRIAN ACCESS BEREA. (2005HPP-KY128) (MOA WITH BEREA) (SUPPLEMENTAL FUNDING FOR 07-239) (08CCN)	FUNDING	PHASE	YEAR	AMOUNT
	2000	Parent No.:			Milepoints: From:9.115 To: 9.189	STP	С	2009	\$370,000
	2008	07 _ 8503.00			Purpose and Need: SAFETY / BIKE/PED FACIL(O)		Tota	ો	\$370,000
MADISON	2008	07 _ 8504.00	CS-2060		IMPROVE BRATCHER LANE FROM KY-594 TO BRYON AVENUE. (08CCN)	FUNDING	PHASE	YEAR	AMOUNT
		Parent No.:			Milepoints: From:.388 To:.864	SPB	R	2009	\$150,000
	2008	07 _ 8504.00			Purpose and Need: SAFETY / SAFETY-HAZARD ELIM(P)	SPB	U	2009	\$100,000
						SP	С	2010	\$815,000
							Tota	ો	\$1,065,000
MADISON	2008	07 _ 8505.00	US-25		IMPROVE ROADWAY, SIDEWALKS, AND BIKE PATHS ON US-25 BETWEEN ELLIPSE	FUNDING	PHASE	YEAR	AMOUNT
		Parent No.:			STREET TO GLADES ROAD AND THEN CONTINUES ON TO THE BEREA BYPASS. (08CCN)	SPB	D	2009	\$350,000
	2008	07 _ 8505.00			Milepoints: From:4.644 To: 5.856	SPB	R	2009	\$100,000
					Purpose and Need: SAFETY / SAFETY(P)	SPB	U	2009	\$500,000
						SP	С	2011	\$4,600,000
							Tota	վ	\$5,550,000
MADISON	2008	07 _ 8508.00	US-421		LENGTHEN TURN LANES AT US-421 AND KINGSTON ELEMENTARY SCHOOL.	FUNDING	PHASE	YEAR	AMOUNT
		Parent No.:			(PAID TO THE MADISON COUNTY FISCAL COURT WHICH SHALL COORDINATE THE PROJECT), (08CCN)	SPB	С	2009	\$400,000
	2008	07 _ 8505.00			Milepoints: From:9.563 To: 9.614 Purpose and Need: SAFETY / SAFETY(P)		Tota	ıl	\$400,000
MAGOFFIN	2006	10 _ 140.00	KY-9009	1.100	MOUNTAIN PARKWAY WIDENING AND SAFETY IMPROVEMENTS FROM MP 74.5,	FUNDING	PHASE	YEAR	AMOUNT
		Parent No.:			LICKING RIVER BRIDGE, TO MP 75.6, KY-3048/US-460. (08CCR) Milepoints: From:74.5 To: 75.6	SPB	R	2009	\$560,000
	2006	10 _ 140.00			Purpose and Need: SAFETY / SAFETY(P)	SPB	U	2009	\$330,000
						SP	С	2012	\$15,750,000
							Tota	ป	\$16,640,000
MAGOFFIN	2002	10 _ 1078.00	CR-1774	.100	REPLACE BRIDGE OVER LICKING RIVER (C06) 0.1MI NE OF JCT. KY-7. (SR=2.0)	FUNDING	PHASE	YEAR	AMOUNT
		Parent No.:			Milepoints: From:.01 To:.05	BRX	С	2008	\$420,000
	2002	10 _ 1078.00			Purpose and Need: RELIABILITY / BRIDGE REPLACEMENT(P)		Tota	ıl	\$420,000
MAGOFFIN	2006	10 _ 8308.00	KY-30	1.270	RECONSTRUCT KY-30 AT THE BREATHITT/MAGOFFIN COUNTY LINE BEGINNING	FUNDING	PHASE	YEAR	AMOUNT
BREATHITT	2000	Parent No.:			AT MILEPOST 37 IN BREATHITT COUNTY TO MILEPOST 0.75 IN MAGOFFIN	SP	R	2010	\$270,000
	2006	10 . 8308.00			COUNTY. (06CCN) Milepoints: From:0 To: .75	SP	K U	2010	\$160,000
					Milepoints: From:37 To: 37.522	SP	c	2010	\$8,120,000
					Purpose and Need: RELIABILITY / RECONSTRUCTION(O)		Tota		\$8,550,000
							1.50		\$0,550,000

COUNTY	ITEM NO. & PAR	RENT NO. ROUTE	LENGTH	DESCRIPTION	FUND-SCHEDULING INFORMATION	
MARION	Parent No	138.00 - .: 125.10	1.300	CONSTRUCT NEW CONNECTOR FROM US-68/NORTHERN BYPASS TO INDUSTRIAL DRIVE IN LEBANON. (04CCR)(08CCR) Milepoints: From: To: Purpose and Need: RELIABILITY / NEW ROUTE(O)	FS C 2009 \$4	MOUNT 4,680,000 4,680,000
MARION	Parent No	192.20 US-68).: 192.00	2.240	LEBANON-DANVILLE (SECTION 2); RECONSTRUCTION OF US-68 FROM 4600' WEST OF HOURIGAN LANE TO 1200' WEST OF BEECH FORK CHURCH ROAD. (2002BOPC)(CONSTRUCTION SEQUENCE 3) Milepoints: From:18.163 To: 20.404 Purpose and Need: RELIABILITY / RECONSTRUCTION(O)	SP C 2010 \$10	MOUNT 0,660,000 0,660,000
MARION BOYLE	Parent No	192.30 US-68 D: 192.00	2.800	LEBANON-DANVILLE (SECTION 3); RECONSTRUCTION OF US-68 FROM KY-243 TO 1.5 MI EAST OF THE BOYLE COUNTY LINE. (2002BOPC)(CONSTRUCTION SEQUENCE 2)(08CCR) Milepoints: From:0 To: 1.5 Purpose and Need: RELIABILITY / RECONSTRUCTION(O)	SPB C 2009 \$9	MOUNT 9,620,000 9,620,000
MARION	Parent No	8304.00 KY-49 5.: 8304.00	2.500	RECONSTRUCT KY-49 FROM LEBANON TO THE CANEY CREEK BRIDGE. (06CCN) Milepoints: From:13 To: 15.5 Purpose and Need: RELIABILITY / RECONSTRUCTION(O)	SP R 2010 \$1 SP U 2010 \$2 SP C 2012 \$8	MOUNT 1,660,000 \$820,000 8,440,000 0,920,000
MARSHALL	2000 01 . Parent No 2000 01 .	».:	1.200	IMPROVEMENTS TO US-68 TO PROVIDE LEFT TURN LANES FOR MARSHALL CO. HIGH SCHOOL AND CHRISTIAN FELLOWSHIP HIGH SCHOOL.(08CCR) Milepoints: From:10.635 To: 10.701 Purpose and Need: SAFETY / SAFETY(P)	SPB R 2009 \$1 SPB U 2009 \$1 SPB C 2009 \$3	MOUNT 1,000,000 1,000,000 3,000,000 5,000,000
MARSHALL	2006 01 . Parent No 2006 99 .			WETLAND/STREAM RESTORATION ON THE COTTON RILEY SITE IN MARSHALL COUNTY FOR THE DEVELOPMENT OF CREDITS FOR THE JACKSON PURCHASE SERVICE AREA. (2006BOPC) Milepoints: From: To: Purpose and Need: RELIABILITY / ENVIRO MITIGATION(P)	SP C 2010	MOUNT \$300,000 \$300,000
MARSHALL TRIGG	Parent No	180.70 US-68 5.: 180.70	1.200	CADIZ-AURORA; BRIDGE OVER KY. LAKE (ESTIMATED CONSTRUCTION PHASE COST IS \$170 MILLION) Milepoints: From:27.801 To: 28.146 Milepoints: From:0 To: .378 Purpose and Need: RELIABILITY / BRIDGE REPLACEMENT(P)	BRO D 2009 \$8 BRO U 2011 55 JM5 C 2012 \$90	MOUNT 8,000,000 \$500,000 0,000,000 8,500,000
MARSHALL TRIGG	1996 01 - Parent No 1996 01 -	».:	1.200	CADIZ-AURORA; BRIDGE OVER KY. LAKE (ADDITIONAL FUNDING FOR D AND C PHASE) Milepoints: From:27.801 To: 28.146 Milepoints: From:0 To: .378 Purpose and Need: RELIABILITY / PREFINANCD CONVRSN(O)	BRO D 2010 \$6 JM5 C 2013 \$80	MOUNT 6,600,000 0,000,000 6,600,000

Page: 98

COUNTY	ITEM	NO. & PARENT NO.	ROUTE	LENGT	H DESCRIPTION	FUND	-SCHEDUI	LING INFORMA	ATION
MARSHALL	2000	01 _ 8002.00	KY-348	1.750	WIDEN KY-348 TO 4 LANES BETWEEN PURCHASE PARKWAY AND US-641. (00CCN)(06CCR)(INCLUDES DESIGN FOR 1-8101.00)(RU-04DEOB)		PHASE	YEAR	AMOUN
	2000	Parent No.: 01 _ 8002.00			Milepoints: From:7.463 To: 8.325 Purpose and Need: RELIABILITY / MAJOR WIDENING(O)	SP	C Total	2010	\$10,820,0 \$10,820,0
MARSHALL	2002	01 _ 8101.00	JC-9003	.100	JULIAN M. CARROLL PKWY: RECONSTRUCT INTERCHANGE AT KY-348 IN BENTON. (02CCN)(06CCR)(DESIGN INCLUDED UNDER 1-8002.00)(08CCR)	FUNDING F	PHASE	YEAR	AMOUN
	2002	Parent No.: 01 _ 8101.00			Milepoints: From:42.5 To: 42.6 Purpose and Need: ECONOMIC DEVELOPMENT / I-CHANGE RECONST(O)	SPB SPB	R U	2009 2009	\$2,210,0 \$1,630,0
						SP C Tot	C Total	2012	\$24,750,0 \$28,590,0
MARTIN	1998	12 _ 154.04	KY-40	1.600	INEZ TO WARFIELD (SECTION 1-3); FR EXISTING KY-40, EXTENDING EAST 1.5 MILES ALONG LITTLE BLACKLOG FORK INCLUDING MAINLINE BRIDGE OVER		PHASE	YEAR	AMOUN
	1998	Parent No.: 12 _ 154.02			EXISTING KY-40 AND EAST SIDE I-CHNG RAMPS. [STA. 3+293.000 TO STA. 5+800.000 (METRIC)] Milepoints: From: To: Purpose and Need: RELIABILITY / RELOCATION(O)	STP	C Total	2012	\$47,270,0 \$47,270,0
MARTIN	1998	12 _ 154.10	KY-40	4.500	INEZ TO WARFIELD (PRIORITY SECTION II): FROM LITTLE BLACK LOG TO KY- 292. [STA. 190+00 TO STA. 427+00 (ENGLISH)] (2002BOP)	FUNDING F	PHASE	YEAR	AMOUN
	1996	Parent No.: 12 _ 154.00			Milepoints: From: To: Purpose and Need: RELIABILITY / RELOCATION(O)	STP	U Total	2010	\$4,160,0 \$4,160,0
MARTIN	2002		12 . 134.11	2.000	2.000 INEZ TO WARFIELD (SECTION 2-1): FROM LITTLE BLACK LOG TO BOOTH FORK [STA. 190+00 TO STA. 298+00 (ENGLISH)] (2002BOP)	FUNDING F	PHASE	YEAR	AMOU
	1998	Parent No.: 12 _ 154.10			Milepoints: From: To: Purpose and Need: RELIABILITY / RELOCATION(O)	SP	C Total	2010	\$45,000,0 \$45,000,0
MARTIN	2004	12 _ 1083.00	CR-1351	.100	REPLACE BRIDGE AND APPROACHES ON CR-5351 OVER ROCKCASTLE CREEK (CS2), (SR=23.5)	FUNDING F	PHASE	YEAR	AMOU
	2004	Parent No.: 12 . 1083.00			(C32). (SK=25.5) Milepoints: From:.004 To:.03 Purpose and Need: RELIABILITY / BRIDGE REPLACEMENT(P)	BRZ BRZ	R U	2008 2008	\$160, \$160,
						BRZ	C Total	2010	\$900,1 \$1,220,0
MARTIN	2004	12 <u>1087.00</u>	KY-3411	.100	REPLACE BRIDGE AND APPROACHES ON KY-3411 OVER ROCKCASTLE CREEK (B27). (SR=3.1)		PHASE	YEAR	AMOUN
	2004	Parent No.: 12 _ 1087.00			Milepoints: From:.168 To:.187 Purpose and Need: RELIABILITY / BRIDGE REPLACEMENT(P)	BRX BRX BRX	R U C	2008 2008 2010	\$340,(\$220,(\$1,020,(
							Total		\$1,580,0
MARTIN	2008	12 _ 1092.00 Parent No.:	PR-1015	.100	REPLACE BRIDGE AND APPROACHES ON PR-1015 OVER ROCKCASTLE CREEK (C26) 275 FEET WEST JCT. KY-3 JUST SOUTH OF CROOKED RUN ROAD. (SR=2.0)	FUNDING F BRZ	PHASE	YEAR 2012	AMOU! \$90,
	2008	12 _ 1092.00			Milepoints: From:0 To: .028 Purpose and Need: SAFETY / BRIDGE REPLACEMENT(P)		Total		\$90,0
MARTIN	2000	12 _ 4093.00 Parent No.:	CR-1215	.100	SETSER BRANCH ROAD BRIDGE AND APPROACHES OVER MIDDLE FORK OF ROCKCASTLE CREEK (C43) (OFF NHS) (FD04) (2000BOP)		PHASE	YEAR 2010	AMOUN
	1998	99 . 335.00			Milepoints: From:.047 To:.054 Purpose and Need: RELIABILITY / BRIDGE REPLACEMENT(P)	SP	C Total	2010	\$320,0 \$320,0

					FI - 2008 HIRU FI - 2014				
COUNTY	ITEM N	NO. & PARENT NO.	ROUTE	LENGT	H DESCRIPTION	F(JND-SCHED	ULING INFORMA	ATION
MARTIN	2008	12 _ 8400.00	KY-40		INEZ TO WARFIELD (SECTION 1-2; PROPOSED INTERCHANGE OVER EXISTING KY-40 INCLUDING RAMPS AND BRIDGE (ADDITIONAL FUNDING FOR C PHASE).	FUNDING	PHASE	YEAR	AMOU
	2000	Parent No.:			(08CCN)	SPB	С	2009	\$10,000
	2008	12 . 8400.00			Milepoints: From: To: Purpose and Need: RELIABILITY / RELOCATION(O)		Tota	ı	\$10,000
MASON	1998	09 _ 124.01	US-68	3.800	PARIS-MAYSVILLE; RELOCATE US-68 FROM 1 MILE S OF WASHINGTON TO THE AA HIGHWAY OPPOSITE NEW MAYSVILLE BRIDGE APPROACH. (02CCR)(06CCR)	FUNDING	PHASE	YEAR	AMOU
	1998	Parent No.: 09 _ 124.00			Milepoints: From: To:	NH	С	2011	\$7,000
	1998	09 _ 124.00			Purpose and Need: RELIABILITY / RELOCATION(O)		Tota	d	\$7,000
MASON	2000	09 _ 124.02	US-68	3.800	PARIS-MAYSVILLE; RELOCATE US-68 FROM 1 MILE S OF WASHINGTON TO THE	FUNDING	PHASE	YEAR	AMOU
		Parent No.:			AA HIGHWAY OPPOSITE NEW MAYSVILLE BRIDGE APPROACH (ADDITIONAL FUNDING FOR C PHASE). (06CCR)	NH	С	2012	\$15,000
	1998	09 . 124.01			Milepoints: From: To:		Tota	d	\$15,000
					Purpose and Need: RELIABILITY / PREFINANCD CONVRSN(O)				
MASON	2002	09 _ 124.03	US-68	3.800	PARIS-MAYSVILLE; RELOCATE US-68 FROM 1 MILE S OF WASHINGTON TO THE	FUNDING	PHASE	YEAR	AMOU
		Parent No.:			AA HIGHWAY OPPOSITE NEW MAYSVILLE BRIDGE APPROACH. (ADDITIONAL FUNDING FOR C PHASE) (06CCR)	NH	С	2013	\$10,000
	1998	09 _ 124.01			Milepoints: From: To:		Tota	վ	\$10,000
					Purpose and Need: RELIABILITY / PREFINANCD CONVRSN(O)				<i>\$</i> 1 0,000
MASON	2002	09 _ 124.04	US-68	3.800	PARIS-MAYSVILLE; RELOCATE US-68 FROM 1 MILE S OF WASHINGTON TO THE	FUNDING	PHASE	YEAR	AMOU
		Parent No.:			AA HIGHWAY OPPOSITE NEW MAYSVILLE BRIDGE APPROACH. (ADDITIONAL FUNDING FOR C PHASE) (06CCR)	NH	С	2014	\$5,000
	1998	09 _ 124.01			Milepoints: From: To:		Tota	վ	\$5,000
					Purpose and Need: RELIABILITY / PREFINANCD CONVRSN(O)				+-,
MASON	2004	09 _ 147.20	US-68	2.700	NEW FULLY CONTROLLED ACCESS ROUTE FROM US 68 NEAR WASHINGTON	FUNDING	PHASE	YEAR	AMOU
		Parent No.:			EAST TO KY 11 INCLUDING A NEW I-CHNG AT KY 11. (PRIORITY SECTION)(2004BOPC)(06CCR)	SP	D	2010	\$780
	1998	09 _ 147.11			Milepoints: From: To:	SP	R	2012	\$1,580
					Purpose and Need: RELIABILITY / NEW ROUTE(O)	SP	U	2012	\$1,820
						SP	С	2014	\$32,450
							Tota	ıl	\$36,630
MASON	2004	09 _ 147.60	US-68	2.900	NEW FULLY CONTROLLED ACCESS ROUTE FROM KY 11 NORTHEAST TO KY 9 (AA	FUNDING	PHASE	YEAR	AMOU
		Parent No.:			HWY) INCLUDING NEW I-CHNG AT KY 9. (2004BOPC)(06CCR) Milepoints: From: To:	SP	D	2010	\$780
	1998	09 _ 147.11			Purpose and Need: RELIABILITY / NEW ROUTE(O)	SP	R	2012	\$1,580
						SP	U	2012	\$1,820
						SP	С	2014	\$33,750
							Tota	վ	\$37,930
MASON	2000	09 _ 169.00	KY-9	3.500	WIDEN THE AA HWY TO 4-LANES FROM THE NEW MAYSVILLE BRIDGE	FUNDING	PHASE	YEAR	AMOU
		Parent No.:			APPROACH INTERSECTION WEST TO KY-10 (FERNLEAF-GERMANTOWN RD). (00CCR) (04CCN)(06CCR)(08CCR)	NHG	R	2009	\$1,580
	2000	09 . 169.00			Milepoints: From:10.256 To: 13.987	NHG	U	2009	\$1,040
					Purpose and Need: RELIABILITY / MAJOR WIDENING(O)	SP	С	2012	\$9,360
							Tota	d	\$11,980

COUNTY	ITEM	NO. & PARENT NO.	ROUTE	LENGTH	DESCRIPTION	FU	JND-SCHEDU	ILING INFORM	IATION
MASON	2006	09 _ 8303.00 Parent No.:	KY-1448	1.600	RECONSTRUCT/IMPROVE KY-1448/MAPLELEAF ROAD FROM KY-9 TO US-68. (06CCN)(08CCR)	FUNDING	PHASE D	YEAR 2009	AMOUNT \$570,000
	2006	09 . 8303.00			Milepoints: From:5.423 To: 7.003	SPB	R	2009	\$1,100,000
					Purpose and Need: RELIABILITY / RECONSTRUCTION(O)	SPB	K U	2009	\$700,000
						SPB	c c	2009	\$700,000
						51	Tota		\$6,070,000
MASON	2008	09 _ 8505.00	KY-3161		CONSTRUCT A NEW ACCESS ROAD VIA KY-3161 (CARMUESE LINE). (08CCN)	FUNDING	PHASE	YEAR	AMOUNT
		Parent No.:			Milepoints: From:0 To: .579	SPB	D	2009	\$500,000
	2008	09 _ 8505.00			Purpose and Need: RELIABILITY / DESIGN ENGINEERING(O)	51 0	D Tota		\$500,000
				1 000					
MCCRACKEN	2000	01 _ 2.00	I-24	1.000	I-24 BRIDGE OVER THE OHIO RIVER @ PADUCAH (B100); JOINT PROJECT WITH ILLINOIS TO MITIGATE SCOUR	FUNDING	PHASE	YEAR	AMOUNT
	2000	Parent No.:			Milepoints: From:0 To: 1.067	IM	С	2008	\$260,000
	2000	01 _ 2.00			Purpose and Need: SAFETY / BRIDGE INSPECTION(P)		Tota	1	\$260,000
MCCRACKEN	2000	01 _ 4.00	I-24	1.000	I-24 BRIDGE OVER THE OHIO RIVER @ PADUCAH (B100); JOINT PROJECT WITH	FUNDING	PHASE	YEAR	AMOUNT
	2000	Parent No.:			ILLINOIS TO PAINT THIS BRIDGE.	IM	С	2008	\$1,040,000
	2000	01 _ 4.00			Milepoints: From:0 To: 1.067 Purpose and Need: RELIABILITY / BRIDGE PAINTING(P)	1.11	Tota		\$1,040,000
MCCRACKEN	1998	01 _ 115.10	US-60	1.600	PADUCAH-WICKLIFFE; 4-LANE US-60 FROM BETHEL CHURCH ROAD TO KY-1154 (MARTIN MARIETTA) (04CCR) (TO BE LET WITH 11-115.00).	FUNDING	PHASE	YEAR	AMOUNT
		Parent No.:			Milepoints: From:.4 To: 1.968	SP	R	2010	\$2,100,000
	1998	01 . 115.10			Purpose and Need: RELIABILITY / MAJOR WIDENING(O)	SP	U	2010	\$2,600,000
						SP	С	2012	\$10,130,000
							Tota	1	\$14,830,000
MCCRACKEN	2008	01 _ 122.01	-		PADUCAH WATERFRONT DEVELOPMENT PROJECT. (2006KYD)	FUNDING	PHASE	YEAR	AMOUNT
		Parent No.:			Milepoints: From: To:	KYD	С	2008	\$1,800,000
	2004	01 . 122.00			Purpose and Need: RELIABILITY / TRANSP ENHANCEMENT(P)		Tota	1	\$1,800,000
MCCRACKEN	2007	01 122.00	KY-998		OLIVET CHURCH ROAD (KY-998) FROM FIVE-LANE SECTION TO US-60.	FUNDING	PHASE	YEAR	AMOUNT
	2006	01 _ 123.00 Parent No.:			(06CCR)(08CCR)	SPB	C	2009	
	2006	01 . 123.00			Milepoints: From: To: Purpose and Need: ECONOMIC DEVELOPMENT / RECONSTRUCTION(O)	SPB	C Tota		\$4,680,000 \$4,680,000
MCCRACKEN	2006	01 _ 125.00	US-60	1.307	US-60 FROM MT. OLIVET CHURCH ROAD TO 0.1 MILE EAST OF I-24.	FUNDING	PHASE	YEAR	AMOUNT
		Parent No.:			Milepoints: From:9.58 To: 10.887	SP	Р	2010	\$260,000
	2006	01 . 125.00			Purpose and Need: RELIABILITY / SCOPING STUDY DP (O)		Tota	1	\$260,000
MCCRACKEN	2006	01 _ 130.00	KY-3074		SAFETY PROJECT AT THE BLEICH ROAD/US 45 INTERSECTION TO IMPROVE	FUNDING	PHASE	YEAR	AMOUNT
	2000	01 _ 130.00 Parent No.:	007.		TURNING RADIUS AND PROVIDE RIGHT TURN LANE ON BLEICH ROAD.	SPB	C	2009	
	2006	99 _ 376.00			(2006BOPC)(08CCN) Milepoints: From:0 To: .1	SPB			\$150,000
		_ `			Purpose and Need: SAFETY / SAFETY(P)		Tota	1	\$150,000

Page:	102
-------	-----

COUNTY	ITEM	NO. & PARENT NO.	ROUTE	LENGTH	DESCRIPTION	FU	ND-SCHED	ULING INFORMA	ATION
MCCRACKEN	2002	01 _ 310.10		1.500	PADUCAH OUTER LOOP (PRIORITY SECTION 1); FROM KY-1322 (LOVELACEVILLE ROAD) TO US-62 (BLANDVILLE ROAD). (GRADE & DRAIN AND INC. SURFACE)	FUNDING	PHASE	YEAR	AMOUN
	100 5	Parent No.:			(2002BOPC)	SP	R	2010	\$2,210,0
	1996	01 . 310.01			Milepoints: From: To:	SP	U	2010	\$2,170,0
					Purpose and Need: RELIABILITY / NEW ROUTE(O)		Tota	ıl	\$4,380,00
MCCRACKEN	2002	01 _ 310.30	-	2.000	PADUCAH OUTER LOOP (PRIORITY SECTION 2); FROM US-45 (PADUCAH-	FUNDING	PHASE	YEAR	AMOUN
		Parent No.:			MAYFIELD ROAD) TO KY-1322 (LOVELACEVILLE ROAD). (GRADE & DRAIN AND INC. SURFACE) (2002BOPC)	SP	R	2010	\$4,410,00
	1996	01 _ 310.01			Milepoints: From: To:	SP	U	2010	\$2,170,0
					Purpose and Need: RELIABILITY / NEW ROUTE(O)		Tota	վ	\$6,580,00
MCCRACKEN	2002	01 _ 310.50	-	2.500	PADUCAH OUTER LOOP (PRIORITY SECTION 3); FROM US-62 (BLANDVILLE ROAD)	FUNDING	PHASE	YEAR	AMOUN'
Meekiekii	2002	Parent No.:			TO US-60 (PADUCAH-WICKLIFFE ROAD). (GRADE & DRAIN AND INC. SURFACE)	SP	R	2010	\$4,410,00
	1996	01 . 310.01			(2002BOPC) Milepoints: From: To:	SP	K U	2010	
					Purpose and Need: RELIABILITY / NEW ROUTE(O)	Sr	U Tota		\$3,790,00 \$8,200,00
MCCRACKEN	2000	01 066 00	US-45X	.218	CONSTRUCT LEFT-TURN LANES AT EACH APPROACH ON US45X AT 16TH STREET	FUNDING	PHASE	YEAR	AMOUN
MUCKACKEN	2000	01 _ 966.00	05-457	.210	(2000BOP)				
	1996	Parent No.: 99 _ 206.20			Milepoints: From:.84 To: 1.058	HES	С	2008	\$730,0
	1))0	<i>))</i> <u>200.20</u>			Purpose and Need: SAFETY / SAFETY-HAZARD ELIM(P)		Tota	ıl	\$730,00
MCCRACKEN	2002	01 _ 1014.00	KY-1014	.100	REPLACE BRIDGE OVER BLIZZARD BOTTOM DITCH (B12) 0.65MI S OF JCT. KY-999.	FUNDING	PHASE	YEAR	AMOUN
		Parent No.:			(SR=8.8) Milepoints: From:1.324 To: 1.336	BRX	U	2008	\$130,0
	2002	01 . 1014.00			Purpose and Need: RELIABILITY / BRIDGE REPLACEMENT(P)	BRX	С	2009	\$470,00
							Tota	վ	\$600,00
MCCRACKEN	2002	01 _ 1019.00	KY-1321	.100	REPLACE BRIDGE OVER BRUSHY CREEK (B143) 0.25MI S OF KY-358. (SR=38.0)	FUNDING	PHASE	YEAR	AMOUN
		Parent No.:			Milepoints: From: 3.63 To: 3.634	BRX	С	2008	\$420,00
	2002	01 . 1019.00			Purpose and Need: RELIABILITY / BRIDGE REPLACEMENT(P)		Tota		\$420,00
MCCDACKEN	2000	01 1075.00	US-62	.100	REPLACE BRIDGE AND APPROACHES ON US-62 OVER SUGG CREEK (B24) 0.2 MILE	FUNDING	PHASE	YEAR	AMOUN
MCCRACKEN	2008	01 _ 1055.00	05-02	.100	NORTH OF WOBLE ROAD. (SR=29.5)				
	2008	Parent No.: 01 _ 1055.00			Milepoints: From:.884 To:.892	BRO	D	2010	\$300,0
	2000	. 1033.00			Purpose and Need: SAFETY / BRIDGE REPLACEMENT(P)	BRO	R	2012	\$250,00
						BRO	U	2012	\$350,0
						BRO	С	2014	\$1,200,00
							Tota	վ	\$2,100,00
MCCRACKEN	2002	01 _ 1115.08	US-60	.600	PADUCAH-SMITHLAND BR & APPRS OVER TENNESSEE RIVER AT LIVINGSTON CO. LINE PHASE II; CONSTRUCT MAIN SPAN ABUTMENTS, APPROACHES AND	FUNDING	PHASE	YEAR	AMOUN
LIVINGSTON		Parent No.:			CO. LINE PHASE II; CONSTRUCT MAIN SPAN ABUTMENTS, APPROACHES AND SUPERSTRUCTURE. (2004BOPC)	BRO	С	2010	\$10,000,0
	1996	01 . 1115.00			SUPERSTRUCTURE. (2004BOPC) Milepoints: From:19.673 To: 19.886		Tota	ป	\$10,000,00
					Milepoints: From:0 To:.4				<i>410,000,00</i>
					Purpose and Need: RELIABILITY / BRIDGE REPLACEMENT(P)				

	Page:	

103

COUNTY	ITEM	NO. & PARENT NO.	ROUTE	LENGTI	FY - 2008 THRU FY - 2014 H DESCRIPTION	FI	ND-SCHEDI	JLING INFORMA	TION
MCCRACKEN	2006	01 _ 1115.09	US-60	.600	PADUCAH-SMITHLAND BR & APPRS OVER TENNESSEE RIVER AT LIVINGSTON	FUNDING	PHASE	YEAR	AMOUN
LIVINGSTON		Parent No.:			CO. LINE PHASE II; CONSTRUCT MAIN SPAN ABUTMENTS, APPROACHES AND SUPERSTRUCTURE. (ADDITIONAL FUNDING FOR C PHASE)	BRO	С	2011	\$15,000,00
	2002	01 . 1115.08			Milepoints: From:19.673 To: 19.886		Tota	վ	\$15,000,00
					Milepoints: From:0 To:.4				
					Purpose and Need: RELIABILITY / PREFINANCD CONVRSN(P)				
MCCRACKEN	2000	01 _ 1115.10	US-60	1.000	RELOCATION AND MINOR WIDENING OF US-60 FROM CLARKS RIVER TO US-62	FUNDING	PHASE	YEAR	AMOUN
		Parent No.:			JCT. Milepoints: From:18.65 To: 19.673	STP	D	2008	\$320,00
	1996	01 _ 1115.00			Purpose and Need: RELIABILITY / RELOCATION(O)	STP	R	2010	\$4,640,00
						STP	U	2010	\$3,510,00
						STP	С	2012	\$15,190,00
							Tota	d	\$23,660,00
MCCRACKEN	2000	01 . 1115.11	US-60	1.000	RELOCATION AND MINOR WIDENING OF US-60 FROM CLARKS RIVER TO US-62	FUNDING	PHASE	YEAR	AMOUN
	2000	Parent No.:			JCT.	BRO	С	2012	\$15,000,00
	2000	01 . 1115.10			Milepoints: From:18.65 To: 19.673 Purpose and Need: SAFETY / RELOCATION(O)	BRO	Tota		
							102	u	\$15,000,00
MCCRACKEN	2006	01 _ 1115.12	US-60	.600	PADUCAH-SMITHLAND BR & APPRS OVER TENNESSEE RIVER AT LIVINGSTON	FUNDING	PHASE	YEAR	AMOUN
LIVINGSTON		Parent No.:			CO. LINE PHASE II; CONSTRUCT MAIN SPAN ABUTMENTS, APPROACHES AND SUPERSTRUCTURE. (ADDITIONAL FUNDING FOR C PHASE)	BRO	С	2013	\$15,000,0
	2002	01 . 1115.08			Milepoints: From:19.673 To: 19.886		Tota	1	\$15,000,00
					Milepoints: From:0 To:.4			-	\$13,000,00
					Purpose and Need: RELIABILITY / PREFINANCD CONVRSN(P)				
MCCRACKEN	2008	01 . 1115.13	US-60	.600	PADUCAH-SMITHLAND BR & APPRS OVER TENNESSEE RIVER AT LIVINGSTON	FUNDING	PHASE	YEAR	AMOUN
LIVINGSTON		Parent No.:			CO. LINE PHASE II; CONSTRUCT MAIN SPAN ABUTMENTS, APPROACHES AND SUPERSTRUCTURE. (ADDITIONAL FUNDING FOR C PHASE)	BRO	С	2014	\$7,400,00
	2008	01 . 1115.13			Milepoints: From:19.673 To: 19.886		Tota	վ	\$7,400,00
					Milepoints: From:0 To:.4				
					Purpose and Need: RELIABILITY / PREFINANCD CONVRSN(P)				
MCCRACKEN	2000	01 _ 1115.20	US-62	1.500	RELOCATION OF US-62 FROM US-60 DEPARTURE TO KY-1887 (PARK ROAD).	FUNDING	PHASE	YEAR	AMOUN
		Parent No.:			Milepoints: From:12.881 To: 14.358	STP	D	2008	\$520,00
	1996	01 _ 1115.00			Purpose and Need: RELIABILITY / RELOCATION(O)	STP	R	2010	\$6,950,00
						STP	U	2012	\$3,510,00
							Tota	d	\$10,980,00
MCCRACKEN	2006	01 2702.00	US-60	2.200	PAVEMENT REHAB CONSISTING OF DIAMOND GRINDING ON US 60 EB AND WB	FUNDING	PHASE	YEAR	AMOUN
MUURAUREN	2000	01 _ 2703.00 Parent No.:		2.200	FROM MP 11.092 TO MP 13.34. (2006BOPC) (07PMP)(08CCR)	SPB	C	2009	\$1,170,00
	2006	99 . 278.14			Milepoints: From:11.092 To: 13.34 Purpose and Need: RELIABILITY / PAVEMENT REHAB-PRI(P)	51.0	C Tota		
							100	u	\$1,170,00
MCCRACKEN	2000	01 _ 8003.00	I-24	.100	I-24; CONSTRUCT NEW INTERCHANGE AT KY-994 (OLD MAYFIELD ROAD) SE OF	FUNDING	PHASE	YEAR	AMOUN
		Parent No.:			PADUCAH. (00CCN) Milepoints: From:8.56 To: 8.66	SP	R	2010	\$6,620,0
	2000	01 . 8003.00			Purpose and Need: RELIABILITY / NEW INTERCHANGE(O)	SP	U	2010	\$3,940,00
						SP	С	2012	\$30,420,00
							Tota	վ	\$40,980,00

COUNTY	ITEM	NO. & PARENT NO.	ROUTE	LENGTH	DESCRIPTION	FU	ND-SCHEDU	LING INFORM	ATION
MCCRACKEN	2008	01 _ 8503.00	US-62		RECONSTRUCT FRIENDSHIP ROAD INTERSECTION WITH US-62. (08CCN) Milepoints: From:10.7 To: 10.8	FUNDING	PHASE	YEAR	AMOUNT
	2008	Parent No.: 01 _ 8503.00			Milepoints: From:10.7 To: 10.8 Purpose and Need: RELIABILITY / RECONSTRUCTION(O)	SPB	C Total	2009	\$1,170,000 \$1,170,000
MCCREARY	2000	08 _ 261.11	KY-92	4.360	US-27 TO 1-75 (SECTION 1); RELOCATE FROM US-27 E TO KY-592.	FUNDING	PHASE	YEAR	AMOUNT
	1996	Parent No.: 08 _ 261.01			(02KYD)(04CCR)(08CCR) Milepoints: From:16.612 To: 21.512	FS	С	2009	\$14,670,000
	1770	00 . 201.01			Purpose and Need: RELIABILITY / RELOCATION(O)		Total		\$14,670,000
MCLEAN	2008	02 _ 8400.00	US-431	.100	SPOT IMPROVEMENTS AT THE INTERSECTION OF US-431 AND KY-250. (08CCN)	FUNDING	PHASE	YEAR	AMOUNT
	2008	Parent No.:			Milepoints: From:9.8 To: 9.9 Purpose and Need: SAFETY / SPOT IMPROVEMENTS(O)	SPB	D	2009	\$100,000
	2008	02 _ 8400.00				SPB	R	2009	\$200,000
						SPB SP	U C	2009 2010	\$180,000 \$500,000
						51	Total		\$980,000
			US-431	5.500	RECONSTRUCT AND WIDEN FROM MUHLENBERG OIL TO LIVERMORE. (08CCN)	FUNDING	PHASE	YEAR	AMOUNT
MCLEAN	2008	02 _ 8401.00 Parent No.:	03-451	5.500	Milepoints: From:0 To: 5.5	SPB	D	2009	AMOUNT \$250,000
	2008	02 _ 8401.00			Purpose and Need: RELIABILITY / RECONSTRUCTION(O)	SPB SP	D R	2009	\$250,000
						SP	U	2010	\$1,250,000
						SP	С	2011	\$4,000,000
							Total		\$7,000,000
MEADE	2000	04 _ 101.00	KY-79	.400	BRANDENBURG, KY - MAUCKPORT, IN. BRIDGE OVER THE OHIO RIVER (TB1);	FUNDING	PHASE	YEAR	AMOUNT
		Parent No.:			JOINT PROJECT WITH INDIANA TO PAINT THIS BRIDGE. Milepoints: From:9.912 To: 10.286	SP	С	2010	\$3,380,000
	2000	04 _ 101.00			Purpose and Need: RELIABILITY / BRIDGE PAINTING(P)		Total		\$3,380,000
MEADE	2002	04 _ 134.00	-	1.000	RECONSTRUCTION OF BUTTERMILK FALLS ROAD TO PROVIDE ACCESS TO THE	FUNDING	PHASE	YEAR	AMOUNT
	2002	Parent No.:			MEADE COUNTY RIVERPORT. (03KYDN)(GRADE & DRAIN ONLY) Milepoints: From: To:	KYD	U	2008	\$100,000
	2002	04 . 134.00			Purpose and Need: RELIABILITY / NEW ROUTE(O)	KYD	С	2010	\$575,000
							Total		\$675,000
MEADE	2008	04 _ 134.01	-	1.000	RECONSTRUCTION OF BUTTERMILK FALLS ROAD TO PROVIDE ACCESS TO THE	FUNDING	PHASE	YEAR	AMOUNT
		Parent No.:			MEADE COUNTY RIVERPORT. (ADDITIONAL AMOUNT NEEDED TO SUPPLEMENT "KYD" FUNDS TO COVER COST)	SP	С	2010	\$1,500,000
	2002	04 . 134.00			Milepoints: From: To: Purpose and Need: ECONOMIC DEVELOPMENT / NEW ROUTE(O)		Total		\$1,500,000
MEADE	2000	04 207 22	KY-313	3.500	KY 313 EXTENSION FROM ROLLING HILLS DRIVE TO NORTHERN FLAHERTY	FUNDING	PHASE	YEAR	AMOUNT
WILADE	2000	04 _ 297.23 Parent No.:		5,500	CONNECTOR WITH A TEMPORARY KY 144 CONNECTION. (SECTION 2)	SP	R	2010	\$7,280,000
	2000	04 _ 297.20			(2006BOPC)(BRAC) Milepoints: From: To:	SP	K U	2010	\$630,000
					Purpose and Need: RELIABILITY / NEW ROUTE(O)	SP	c	2010	\$9,950,000
							Total		\$17,860,000

Marke page c juit juit <thj< th=""><th>COUNTY</th><th>ITEM</th><th>NO. & PARENT NO.</th><th>ROUTE</th><th>LENGTH</th><th>DESCRIPTION</th><th>FU</th><th>JND-SCHEDU</th><th>LING INFORM</th><th>ATION</th></thj<>	COUNTY	ITEM	NO. & PARENT NO.	ROUTE	LENGTH	DESCRIPTION	FU	JND-SCHEDU	LING INFORM	ATION
Part of Ref REAL CONNECTION WITH A TRANSPORT US of CONNECTION WITH A TRANSPORT US of CONNECTION WITH A TRANSPORT US of CONNECTION OF MALE AND A DATA OF A	MEADE	2000	04 _ 297.27	KY-313	2.400		FUNDING	PHASE	YEAR	AMOUNT
$ \begin{array}{c ccccccccccccccccccccccccccccccccccc$							SP	R	2010	\$5,190,000
MEANE Dots Data Data <t< td=""><td></td><td>2000</td><td>04 . 297.20</td><td></td><td></td><td></td><td></td><td></td><td></td><td>\$840,000</td></t<>		2000	04 . 297.20							\$840,000
MEADE 2006 64						Purpose and Need: RELIABILITY / NEW ROUTE(O)	SP	С	2012	\$7,910,000
Family Name KY48 BUCK GROVE CONSCIDE, GROVE DAY, SECTOR 10, (PORMERLY % SYP PTEN NO. 4. 3000 File R B								Tota	1	\$13,940,000
Family Name KY48 BUCK GROVE CONSCIDE, GROVE DAY, SECTOR 10, (PORMERLY % SYP PTEN NO. 4. 3000 File R B				VV 212	4 400		FUNDING		X7D 4 D	
$ \begin{array}{c c c c c c c c c c c c c c c c c c c $	MEADE	2000		K1-313	4.400	KY448 BUCK GROVE CONNECTOR. (SECTION II) (FORMERLY 98 SYP ITEM NO. 4-				
NENTER 2000 64 277.65 Percet No. Percet No. Percet No. 90 KV-312 (s) 2000 (s) FILE (s) FILE (s) KV-312 (s) C (s) C (s) <thc (s)</thc 		2000								
MEADE 2000 64 297,65 KV-313 2.000 KV 433 EXTENSION FROM THE NORTHERN KV 448 RUCK GROVE CONNECTOR TO Purpose and Need: RELIABILITY / NEW ROUTE(0) Purest No. SP R 3012 S54,040,000 2009 64 . 277,60 KV 433, RECTION (I) (OMIRIZ) % SYP TEN NO. 453,00) SP R 3012 S54,040,000 2009 64 . 277,60 KV 433, RECTION (I) (OMIRIZ) % SYP TEN NO. 453,00) SP U 2012 S54,040,000 MEADE 1996 64 . 7000,00 KV 433, RECTION (I) (OMIRIZ) % SYP TEN NO. 453,000 FUNDING PHASE YEAR AMOUNT 1997 64 . 7000,00 KV 433, RECTION (I) (OMIRIZ) % SYP TEN NO. 453,000 FUNDING PHASE YEAR AMOUNT 1998 64 . 7000,00 KV 433, RECTION (I) (I) (I) (I) (II (II (II (II (II (II							SPB			
Mark Paren No. 2000 Paren No. 2000 No.						•		Tota	1	\$10,400,000
March Ac. 200 March Ac. 4 March Ac. 201 SP 4 R 2012 S542 (S420) SP 4 R 2012 2012 (S420) S542 (S420) SP 4 R 2012 2012 (S420) S542 (S420) SP 4 SP 4 SP 4 SP 4 S202 (S420) S542 (S420) SP 4 SP 4 S202 (S420) S542 (S420) SP 4 SP 4 SP 4 S202 (S420) S542 (S420) SP 4 S202 (S420) S542 (S420) S542 (S	MEADE	2000	04 _ 297.65	KY-313	2.300		FUNDING	PHASE	YEAR	AMOUNT
$ \begin{array}{c c c c c c c c c c c c c c c c c c c $			Parent No.:				SP	R	2012	\$6,950,000
MEADE 1998 04 700.00 KV-933 2.100 REDUTE KY03 BROM THE INTERSECTION OF KV448 AND BERKYMAN ROAD MINING Parent No: 1998 FUNDING PHASE YEAR AMOUNT AMOUNT SRIB 1998 04 . 7000.00 N° 2.100 READE To SRIB C 2009 85.45000 1998 04 . 7000.00 N° To SRIB C 2009 85.45000 MENIFEE 1996 10 . 117.01 US-460 3.500 FERNENHING-WEST LIBERTY, RECONST.F.R.KY-338.S OF FRENCHBURG TO 0.811 S.KY-132.2 TM MAREBA (08CCR) SRIG R 2009 3200.00 SRIG R 2009 3200.00 SRIG R 2009 3200.00 SRIG R 2009 3208.00 SRIG R 2009 3208.00 Total SRIG S		2000	04 . 297.60			•	SP	U	2012	\$1,410,000
Parent No: 1996OPTIME INTERSECTION OF BUTTERMILK FALLS ROAD. (96CCN)00CCR)08CCR1997647090.09State Milepoints: From: To: Purpose and Neet: RELIABILITY / RELOCATION(O)SPBC2009S.160,000MENIFEE199610.117,01US-4603.500FRENCTBURG-WEST LIBERTY; RELOCATION(O)FRENCTBURG TO Nilepoints: From: 12.572 Purpose and Neet: RELIABILITY / RELOCATION(O)FUNDINGHIASEYEARAMOUNT STGR2009S.100,000S.100,000S.100,000S.100,000S.100,000S.100,000S.100,000S.100,000S.100,000S.100,000S.100,000S.100,000S.100,000S.100,000S.100,000S.100,000S.100,000S.12,720TotalS.100,000								Tota	1	\$8,360,000
Parent No: 1996OPTIME INTERSECTION OF BUTTERMILK FALLS ROAD. (96CCN)00CCR)08CCR1997647090.09State Milepoints: From: To: Purpose and Neet: RELIABILITY / RELOCATION(O)SPBC2009S.160,000MENIFEE199610.117,01US-4603.500FRENCTBURG-WEST LIBERTY; RELOCATION(O)FRENCTBURG TO Nilepoints: From: 12.572 Purpose and Neet: RELIABILITY / RELOCATION(O)FUNDINGHIASEYEARAMOUNT STGR2009S.100,000S.100,000S.100,000S.100,000S.100,000S.100,000S.100,000S.100,000S.100,000S.100,000S.100,000S.100,000S.100,000S.100,000S.100,000S.100,000S.100,000S.12,720TotalS.100,000	MEADE	1008	0.4 7000.00	KY-933	2.100	REPOLITE KV933 FROM THE INTERSECTION OF KV448 AND RERRYMAN ROAD	FUNDING	PHASE	VFAR	AMOUNT
198 04 7000.00 Millippints: From: To: Purpose and Need: RELIABILITY / RELOCATION(O) Total Total State database MENIFEE 1996 10 . 117.01 US-460 3.500 FRENCHBURG VEST LIBERTY; RECONST. FR KV-338 S OF FRENCHBURG TO 0.6001 BX : 123.52 FUNDING FLASE YEAR AMOUNT Total State database MENIFEE 1996 10 . 117.01 US-460 3.500 FRENCHBURG VEST LIBERTY; RECONSTRUCTION(O) FUNDING FLASE YEAR AMOUNT Total State database MENIFEE 2004 10 . 107.90 US-460 .100 REFLACE REDGE AND APPROACHES ON US-460 OVER SLATE CREEK (BL3). FUNDING FILASE YEAR AMOUNT Total St5.550.000 MENIFEE 2004 10 . 107.90 US-460 .100 REFLACE REDGE AND APPROACHES ON US-460 OVER SLATE CREEK (BL3). FUNDING FILASE YEAR AMOUNT 2004 10 . 107.90 US-460 .100 REFLACE REDGE AND APPROACHES ON US-460 OVER SLATE CREEK (BL3). FUNDING FILASE YEAR AMOUNT MEDEDITIS: From:::::::::	MEADE	1998				NORTHEAST TO THE INTERSECTION OF BUTTERMILK FALLS ROAD.				
Purpose and Need: RELIABILITY / RELOCATION(0) Fund Fund Note Fund Note MENIFEE 1996 10 117.01 US-460 3.500 PRENCHEURG-WEST LIBERTY, SECONST. FR. KY-3338 S OF FRENCHBURG TO Parent Not: FUNDING PHASE YEAR AMOUNT 1996 10 117.01 US-460 3.500 PRENCHEURG-WEST LIBERTY, SECONST. FR. KY-3338 S OF FRENCHBURG TO Milepoints: Franci D24 Tot 13752 STG R 2009 \$2,000,000 SP C 2011 S13,850,000 Total S15,850,000 MENIFEE 2004 10 .1079,00 US-460 .100 REPLACE BRIDGE AND APPROACHES ON US-460 OVER SLATE CREEK (B13). (SR-9.3) FUNDING PHASE YEAR AMOUNT MENIFEE 2004 10 .1079,00 US-460 .100 REPLACE BRIDGE AND APPROACHES ON US-460 OVER SLATE CREEK (B13). (SR-9.3) FUNDING PHASE YEAR AMOUNT MENIFEE 2004 10 .1079,00 KY-1274 1.500 KY 1274; IMPROVE EXISTING ALIGNMENT AND MITIGATE ROCKFALL FROM MP 6.5 TO ME 50 (MCCN)(MCCCR) FUNDING PHASE YEAR		1998					51 0			
$\begin{array}{cccccccccccccccccccccccccccccccccccc$						•			1	\$8,160,000
$ \begin{array}{c c c c c c c c c c c c c c c c c c c $	MENIFEE	1996	10 _ 117.01	US-460	3.500		FUNDING	PHASE	YEAR	AMOUNT
$\begin{array}{cccccccccccccccccccccccccccccccccccc$			Parent No.:				STG	R	2009	\$2,000,000
MENIFEE 2004 10 1079.00 US-460 (SR=9.3) Milepoints: From: 3.296 To: 3.305 (SR=9.3) Funding Funding FHASE YEAR AMOUNT 2004 10 1079.00 US-460 No: 3.305 Purpose and Need: RELLABILITY / BRIDGE REPLACEMENT(P) BRO C 2008 \$550,000 Total S550,000 MENIFEE 2000 10 . 8000.00 KY-1274 1.500 KY 1274; IMPROVE EXISTING ALIGNMENT AND MITIGATE ROCKFALL FROM MP 6.5 TO MP 8.0 (00C/R) Milepoints: From:6.5 Funding FLAR AMOUNT SPB C 2009 S4680,000 MENIFEE 2000 10 . 8001.00 KY-36 Purpose and Need: SAFFTY / ROCKFALL MITIGTN(P) SPB C 2009 S4680,000 MENIFEE 2000 10 . 8001.00 KY-36 Purpose and Need: SAFFTY / ROCKFALL MITIGTN(P) Total S4680,000 MENIFEE 2000 10 . 8001.00 KY-36 Purpose and Need: SAFFTY / ROCKFALL MITIGTN(P) SP R 2010 S4,680,000 MILE FLAST OF SUITER BRANCH ROAD, (00CCN)(06CCR) MILE FLAST OF SUITER BRANCH ROAD, (00CCN)(06CCR) MILE FLAST OF SUITER BRANCH ROAD, (00CCN)(06CCR) MILE FLAST OF SUITER BRANCH ROAD, (1996	10 _ 117.01			•	SP	С	2011	\$13,850,000
$\begin{array}{cccccccccccccccccccccccccccccccccccc$								Tota	1	\$15,850,000
$\begin{array}{cccccccccccccccccccccccccccccccccccc$	MENIFFE	2004	10 1070.00	US-460	.100	REPLACE BRIDGE AND APPROACHES ON US-460 OVER SLATE CREEK (B13).	FUNDING	PHASE	VFAR	AMOUNT
$\frac{10}{10} + \frac{1073.00}{10} + 1073.00$		2004				(SR=9.3)				
MENIFEE 2000 10 8000.00 KY-1274 1.500 KY 1274; IMPROVE EXISTING ALIGNMENT AND MITIGATE ROCKFALL FROM MP FUNDING PHASE YEAR AMOUNT 9000 10 8000.00 KY-1274 1.500 KY 1274; IMPROVE EXISTING ALIGNMENT AND MITIGATE ROCKFALL FROM MP FUNDING PHASE YEAR AMOUNT 9000 10 8000.00 KY-36 2.000 RECONSTRUCT KY36 FROM .277 MILE WEST OF STONEQUARRY ROAD TO .039 FUNDING PHASE YEAR AMOUNT 9000 10 8001.00 KY-36 2.000 RECONSTRUCT KY36 FROM .277 MILE WEST OF STONEQUARRY ROAD TO .039 FUNDING PHASE YEAR AMOUNT 9000 10 8001.00 KY-36 2.000 RECONSTRUCT KY36 FROM .277 MILE WEST OF STONEQUARRY ROAD TO .039 FUNDING PHASE YEAR AMOUNT 9000 10 8001.00 KY-36 2.000 RECONSTRUCT WEST OF SUTTER BRANCH ROAD. (00CCN)(06CCR) SP C 2010 \$1,050,000 WERCER 2004 07 .245.00 US-127B .100 RECONSTRUCT US. 127 AT BELLOWS ROAD, MERCER COUNTY. (2005HPP-KY113) FUNDING PHASE YEAR		2004				•	DRO			
$\begin{array}{cccccccccccccccccccccccccccccccccccc$								1018	1	\$550,000
Parent No.: Milepoints: From:6.5 To: 8 SPB C 2009 \$4,680,000 2000 10 . 8000.00 Purpose and Need: SAFETY / ROCKFALL MITIGTN(P) Total \$4,680,000 MENIFEE 2000 10 . 8001.00 KY-36 2.000 RECONSTRUCT KY36 FROM .277 MILE WEST OF STONEQUARRY ROAD TO .039 FUNDING PHASE YEAR AMOUNT Parent No.: Parent No.: Milepoints: From:2 To: 4 To: 4 SP R 2010 \$1,050,000 2000 10 . 8001.00 KY-36 Long RECONSTRUCT KY36 FROM .277 MILE WEST OF STONEQUARRY ROAD TO .039 FUNDING PHASE YEAR AMOUNT MILE EAST OF SUTTER BRANCH ROAD. (00CCN)(06CCR) MILE EAST OF SUTTER BRANCH ROAD. (00CCN)(06CCR) SP C 2010 \$1,050,000 Purpose and Need: RELIABILITY / RECONSTRUCTION(O) Total SP C 2010 \$4,330,000 Total Votal S5,380,000 Total \$5,380,000 SP C 2010 \$4,330,000 MERCER 2004 07 245,00 US-127B .100 RECONSTRUCT US. 127 AT BELLOWS ROAD, MERCER COUNTY. (2005HPP-KY113) FUNDING PHASE YEAR AMOUNT Parent No.: Milepoints: From::935 To: 1.0	MENIFEE	2000	10 _ 8000.00	KY-1274	1.500		FUNDING	PHASE	YEAR	AMOUNT
MENIFEE 2000 10 8001.00 KY-36 2.000 RECONSTRUCT KY36 FROM .277 MILE WEST OF STONEQUARRY ROAD TO .039 FUNDING PHASE YEAR AMOUNT MILE EAST OF SUITER BRANCH ROAD. (00CCN) Milepoints: From:2 To: 4 SP R 2010 \$\$1,050,000 2000 10 8001.00 Wilepoints: From:2 To: 4 Purpose and Need: RELIABILITY / RECONSTRUCTION(O) SP C 2010 \$\$4,330,000 Total MERCER 2004 07 .245,00 US-127B .100 RECONSTRUCT U.S. 127 AT BELLOWS ROAD, MERCER COUNTY. (2005HPP-KY113) FUNDING PHASE YEAR AMOUNT Parent No.: Milepoints: From:.935 To: 1.035 Milepoints: From:.935 To: 1.035 HPP C 2008 \$\$353,000							SPB	С	2009	\$4,680,000
MILE LAST OF SUITER BRANCH ROAD. (00CCN)(06CCR) Interview In		2000	10 _ 8000.00			Purpose and Need: SAFETY / ROCKFALL MITIGTN(P)		Tota	1	\$4,680,000
MILE LAST OF SUITER BRANCH ROAD. (00CCN)(06CCR) Interview In	MENIEFF	2000	10 0001 00	KY-36	2.000	RECONSTRUCT KV36 FROM 277 MILE WEST OF STONEOUADDV DOAD TO 424	EUNIDING	DHACE	VFAP	AMOUNT
2000 10 8001.00 Milepoints: From:2 To:4 51 R 2010 \$1,65,0,000 Purpose and Need: RELIABILITY / RECONSTRUCTION(O) SP C 2010 \$4,330,000 MERCER 2004 07 .245,00 US-127B .100 RECONSTRUCT U.S. 127 AT BELLOWS ROAD, MERCER COUNTY. (2005HPP-KY113) FUNDING PHASE YEAR AMOUNT Parent No.: Milepoints: From:.935 To: 1.035 Milepoints: From:.935 To: 1.035 HPP C 2008 \$353,000	MENTRE	2000				MILE EAST OF SUITER BRANCH ROAD. (00CCN)(06CCR)				
MERCER 2004 07 245.00 US-127B .100 RECONSTRUCT U.S. 127 AT BELLOWS ROAD, MERCER COUNTY. (2005HPP-KY113) FUNDING PHASE YEAR AMOUNT 2004 07 . 245.00 Milepoints: From:.935 To: 1.035 To: 1.035 HPP C 2008 \$3533,000		2000				•				
Parent No.: 2004 07 , 245.00 HPP C 2008 \$353,000						i urpuse anu meeu: KELIADILIII / KECUNSIKUCHUN(U)	51			
Parent No.: 2004 07 , 245.00 HPP C 2008 \$353,000										
2004 07 , 245.00 Milepoints: From: 935 To: 1.035 And Control of Co	MERCER	2004		US-127B	.100	RECONSTRUCT U.S. 127 AT BELLOWS ROAD, MERCER COUNTY. (2005HPP-KY113)	FUNDING	PHASE	YEAR	AMOUNT
2004 07 245.00 Purpose and Need: RELIABILITY / RECONSTRUCTION(O) Total \$353,000		2004				Milepoints: From:.935 To: 1.035	HPP	С	2008	\$353,000
		2004	07 _ 245.00			Purpose and Need: RELIABILITY / RECONSTRUCTION(O)		Tota	1	\$353,000

COUNTY	ITEM	NO. & PARENT NO.	ROUTE	LENGTH	DESCRIPTION	FU	ND-SCHEDU	LING INFORMA	TION
MERCER	2004	07 _ 246.00	US-127B		RECONSTRUCT U.S. 127 AT U.S. 127 SOUTH, MERCER COUNTY. (2005HPP-KY131)	FUNDING	PHASE	YEAR	AMOUNT
		Parent No.:			Milepoints: From:0 To: .1	HPP	С	2008	\$353,000
	2004	07 _ 246.00			Purpose and Need: RELIABILITY / RECONSTRUCTION(O)		Tota	1	\$353,000
MERCER	2004	07 _ 248.00	US-127		RECONSTRUCT U.S. 127 AT THE U.S. 127 AND U.S. 127 NORTH BYPASS, MERCER	FUNDING	PHASE	YEAR	AMOUNT
		Parent No.:			COUNTY. (2005HPP-KY138)	HPP	С	2008	\$353,000
	2004	07 _ 248.00			Milepoints: From:6.01 To: 6.11 Purpose and Need: RELIABILITY / RECONSTRUCTION(O)		Tota	1	\$353,000
MERCER	2002	07 _ 1108.00	KY-1987	.100	REPLACE BRIDGE OVER TRIBUTARY OF LYONS CREEK (B19) 0.8MI NE JCT. KY- 1160. (SR=40.4)	FUNDING	PHASE	YEAR	AMOUNT
		Parent No.:			Milepoints: From: 935 To: .939	BRX	С	2008	\$380,000
	2002	07 _ 1108.00			Purpose and Need: RELIABILITY / BRIDGE REPLACEMENT(P)		Tota	1	\$380,000
MERCER	2008	07 _ 1116.00	KY-152	.100	REPLACE BRIDGE AND APPROACHES ON KY-152 OVER HERRINGTON LAKE AT	FUNDING	PHASE	YEAR	AMOUNT
GARRARD		Parent No.:			THE MERCER/GARRARD COUNTY LINE (B05). (SR=3.0) Milepoints: From:18.818 To: 18.894	BRO	D	2012	\$1,000,000
	2008	07 _ 1116.00			Milepoints: From:0 To:.076 Purpose and Need: SAFETY / BRIDGE REPLACEMENT(P)		Total	I	\$1,000,000
MERCER	2008	07 _ 1117.00	CR-1225	.100	DEEP CREEK ROAD; REPLACE BRIDGE AND APPROACHES OVER CHAPLIN RIVER	FUNDING	PHASE	YEAR	AMOUNT
	2000	Parent No.:			0.38 MILE SOUTH OF KY-152 (C13). (SR=0.0)	BRZ	D	2011	\$150,000
	2008	07 _ 1117.00			Milepoints: From:2.217 To: 2.261 Purpose and Need: SAFETY / BRIDGE REPLACEMENT(P)	BRZ	R	2012	\$100,000
						BRZ	U	2013	\$75,000
						BRZ	С	2014	\$750,000
							Tota	1	\$1,075,000
MERCER	2008	07 _ 1118.00	CR-1310	.100	CENTRAL PIKE; REPLACE BRIDGE AND APPROACHES OVER THOMPSON CREEK 0.4 MILE EAST OF KY-390 (C28). (SR=14.6)	FUNDING	PHASE	YEAR	AMOUNT
	2000	Parent No.:			Milepoints: From: 407 To: .426	BRX	D	2010	\$90,000
	2008	07 _ 1118.00			Purpose and Need: SAFETY / BRIDGE REPLACEMENT(P)	BRX	R	2012	\$100,000
						BRX BRX	U C	2012 2013	\$100,000 \$430,000
						ВКА	C Total		
							Tota	1	\$720,000
METCALFE	2006	03 _ 112.10	KY-90		SPOT IMPROVEMENTS ALONG KY-90 BETWEEN THE BARREN COUNTY LINE AND	FUNDING	PHASE	YEAR	AMOUNT
		Parent No.:			THE CUMBERLAND COUNTY LINE. (06CCR)(2006BOPC)(08CCR) Milepoints: From:0 To: 11.719	STP	С	2010	\$5,000,000
	2000	08 _ 136.00			Purpose and Need: RELIABILITY / SPOT IMPROVEMENTS(O)		Tota	1	\$5,000,000
METCALFE	2004	03 _ 900.00	US-68	.700	CONSTRUCT TWO-WAY LEFT TURN LANE AND INSTALL RAISED PAVEMENT	FUNDING	PHASE	YEAR	AMOUNT
		Parent No.:			MARKERS ON US-68 FROM MAJESTIC DRIVE TO KY-861 IN EDMONTON. (2004BOPC)	SP	R	2010	\$560,000
	2004	99 _ 354.07			Milepoints: From:7 To: 7.7	SP	U	2010	\$870,000
					Purpose and Need: SAFETY / SAFETY(P)	SP	С	2011	\$2,030,000
							Total	I	\$3,460,000

Page: 106 09 JUN 2009

COUNTY	ITEM NO. & PAI	RENT NO. ROUTE	LENGTH	DESCRIPTION	FU	UND-SCHEDU	LING INFORMA	TION
METCALFE	Parent N	8505.00 US-68 o.: 8505.00		DESIGN AN INTERCHANGE FROM US-68 SOUTH ONTO THE CUMBERLAND PARKWAY. (08CCN) Milepoints: From: To: Purpose and Need: RELIABILITY / DESIGN ENGINEERING(O)	FUNDING SPB	PHASE D Tota	YEAR 2009	AMOUNT \$1,500,00 \$1,500,000
METCALFE	Parent N	8506.00 KY-90 o.: 8500.00		DESIGN A NEW INTERCHANGE FROM KY-90/KY-163 TO THE EDMONTON WEST BYPASS HEADING NORTH TO US-68. (08CCN) Milepoints: From: To: Purpose and Need: RELIABILITY / DESIGN ENGINEERING(O)	FUNDING SPB	PHASE D Tota	YEAR 2009	AMOUNT \$1,500,00 \$1,500,00
MONROE	Parent N	128.01 KY-214 o.: 128.01	.100	OPERATION OF TURKEY NECK BEND FERRY. Milepoints: From:1.737 To: 1.837 Purpose and Need: RELIABILITY / FERRY OPERATION(P)	FUNDING	PHASE C Tota	YEAR 2010 1	AMOUN1 \$390,00 \$390,00
MONROE	2002 03 . Parent N 1996 03 .		4.810	TOMPKINSVILLE - KY-90 (PRIORITY SECTION 1): FROM 0.34MI SOUTH OF BUSHONG ROAD, EXTENDING NORTHERLY TO 0.68MI SOUTH OF CYCLONE ROAD (GRADE, DRAIN & INC. SURFACE). (02CCR)(2002BOP)(SEE 3-276.11 FOR 2005HPP COMPONENT)(08CCR) Milepoints: From:12.75 To: 17.45 Purpose and Need: RELIABILITY / RELOCATION(O)	FUNDING	PHASE C Tota	YEAR 2009 1	AMOUN1 \$9,590,00 \$9,590,000
MONROE	Parent N	276.11 KY-163 0.: 276.11	4.810	TOMPKINSVILLE - KY-90 (PRIORITY SECTION 1): FROM 0.34MI SOUTH OF BUSHONG ROAD, EXTENDING NORTHERLY TO 0.68MI SOUTH OF CYCLONE ROAD (GRADE, DRAIN & INC. SURFACE). (2005HPP-KY159)(SEE 3-276.10 FOR "FS" COMPONENT) Milepoints: From:12.75 To: 17.45 Purpose and Need: RELIABILITY / RELOCATION(O)	FUNDING	PHASE C Tota	YEAR 2009	AMOUN \$3,440,00 \$3,440,00
MONROE	Parent N	276.17 KY-163 o.: 276.10	4.810	TOMPKINSVILLE - KY-90 (SECTION 1 SURFACE): FROM 0.34MI SOUTH OF BUSHONG ROAD, EXTENDING NORTHERLY TO 0.68MI SOUTH OF CYCLONE ROAD (FINAL SURFACING). (02CCR)(2002BOP) Milepoints: From:12.75 To: 17.45 Purpose and Need: RELIABILITY / RELOCATION(O)	FUNDING	PHASE C Tota	YEAR 2010 1	AMOUN \$4,660,00 \$4,660,00
MONROE METCALFE	Parent N	276.50 KY-163 o.: 276.01	3.610	TOMPKINSVILLE - KY-90 (SECTION 2): FROM 0.68MI SOUTH OF CYCLONE ROAD IN MONROE COUNTY, EXTENDING NORTHERLY TO KY-90 IN METCALFE COUNTY (GRADE, DRAIN AND INC. SURFACE). (02CCR) (2002BOP) Milepoints: From:17.45 To: 18.188 Milepoints: From:0 To: 3.223 Purpose and Need: RELIABILITY / RELOCATION(O)	FUNDING	PHASE C Tota	YEAR 2010 1	AMOUN1 \$9,410,00 \$9,410,00
MONROE METCALFE	2004 03 . Parent N 2002 03 .		3.610	TOMPKINSVILLE - KY-90 (SECTION 2 SURFACE): FROM 0.68MI SOUTH OF CYCLONE ROAD IN MONROE COUNTY, EXTENDING NORTHERLY TO KY-90 IN METCALFE COUNTY (FINAL SURFACING). (02CCR)(06CCR) (2002BOP) Milepoints: From:17.45 To: 18.188 Milepoints: From:0 To: 3.223 Purpose and Need: RELIABILITY / RELOCATION(O)	FUNDING	PHASE C Tota	YEAR 2011 1	AMOUNT \$4,660,000 \$4,660,000
MONROE	Parent N	1067.00 CR-1252 o.: 1067.00	.100	REPLACE BRIDGE AND APPROACHES ON CR-5252 OVER SPRING CREEK (C12). (SR=49.5) Milepoints: From:.014 To:.02 Purpose and Need: RELIABILITY / BRIDGE REPLACEMENT(P)	FUNDING BRZ	PHASE C Tota	YEAR 2009	AMOUNT \$220,000 \$220,000

COUNTY	ITEM	NO. & PARENT NO.	ROUTE	LENGTI	H DESCRIPTION	FU	IND-SCHEDU	JLING INFORM	ATION
MONROE	2002	03 _ 7020.01			CONSTRUCT NEW ROUTE FOR THE EAST TOMPKINSVILLE BYPASS . (98CCN)(02CCR) (2002BOPC)(DESIGN "STP" FUNDING SHALL BE SUPPLEMENTAL	FUNDING	PHASE	YEAR	AMOUNT
		Parent No.:			TO THE AUTHORIZED AMOUNT ALREADY EXPENDED ON THIS PROJECT).(08CCR)	STP	D	2009	\$250,000
	1998	03 _ 7020.00			Milepoints: From: To:	STP	R	2010	\$4,410,000
					Purpose and Need: RELIABILITY / NEW ROUTE(O)	SP	U	2010	\$3,250,000
						SP	С	2011	\$13,500,000
							Tota	d	\$21,410,000
MONTGOMERY	2004	07 _ 240.00	KY-1991	1.800	WIDEN KY 1991 FROM MAYSVILLE ROAD TO MIDLAND TRAIL INDUSTRIAL PARK,	FUNDING	PHASE	YEAR	AMOUNT
		Parent No.:			MONTGOMERY COUNTY (2005HPP-KY129)	HPP	R	2008	\$300,000
	2004	07 _ 240.00			Milepoints: From:0 To: 1.768	HPP	U	2008	\$300.000
					Purpose and Need: RELIABILITY / MAJOR WIDENING(O)	HPP	С	2009	\$110,000
							Tota		\$710,000
									,
MONTGOMERY	2004	07 _ 244.00	KY-11	.800	WIDEN KY 11 FROM U.S. 460 TO THE MOUNT STERLING BYPASS, MONTGOMERY COUNTY. (2005HPP-KY136)(AGREEMENT WITH COUNTY IN PLACE).	FUNDING	PHASE	YEAR	AMOUNT
		Parent No.:			COUNTY. (2005HPP-KY156)(AGREEMENT WITH COUNTY IN PLACE).	HPP	С	2008	\$1,480,000
	2004	07 _ 244.00			Milepoints: From:9.246 To: 10.007 Purpose and Need: RELIABILITY / MAJOR WIDENING(O)		Tota	d	\$1,480,000
MONTGOMERY	1998	07 _ 317.00	KY-11	5.000	I-64 - FLEMINGSBURG; RECONSTRUCT US 460 & KY-11 FROM NORTH OF	FUNDING	PHASE	YEAR	AMOUNT
		Parent No.:			INTERSTATE 64 (AT 7-124.00) TO 1.0 MILE SOUTH OF THE BATH COUNTY LINE. (98CCR) (SEE 7-317.10 AND 7-317.20 FOR BREAK OUT SECTIONS)(2006BOPP)	SP	С	2010	\$31,590,000
	1998	07 _ 317.00			Milepoints: From: To: Purpose and Need: RELIABILITY / MAJOR WIDENING(O)		Tota	ıl	\$31,590,000
MONTGOMERY	2008	07 _ 8501.00	KY-1991		WIDEN KY-1991 FROM MAYSVILLE ROAD TO MIDLAND TRAIL INDUSTRIAL PARK.	FUNDING	PHASE	YEAR	AMOUNT
		Parent No.:			(2005HPP-KY129) TO BE DONE IN CONJUNCTION WITH 7-240.00. (08CCN) Milepoints: From:0 To: 1.768	SPB	С	2009	\$1,600,000
	2008	07 . 8501.00			Purpose and Need: RELIABILITY / MINOR WIDENING(O)		Tota	d	\$1,600,000
MORGAN	2000	10 _ 126.60	KY-9009	3.200	WIDEN THE MOUNTAIN PARKWAY TO 4 LANES FROM 0.45MI W OF KY-134 @	FUNDING	PHASE	YEAR	AMOUNT
		Parent No.:			INSKO TO 0.3MI E OF THE KY-134-JOHNSON CREEK BRIDGE - SECTION 6	SP	D	2010	\$650,000
	1998	10 _ 126.01			Milepoints: From:59.248 To: 62.4 Purpose and Need: RELIABILITY / MAJOR WIDENING(O)	SP	R	2010	\$3,480,000
						SP	U	2012	\$900,000
							Tota	d	\$5,030,000
MORGAN	2006	10 _ 141.11	CR-1247		MORGAN COUNTY BRIDGES IMPROVEMENT PROJECT IN MORGAN COUNTY, KY.	FUNDING	PHASE	YEAR	AMOUNT
	2000	Parent No.:	-		(2006KYD-KY173)(AS PER AGREEMENT, MORGAN COUNTY WILL PERFORM THE	KYD	C	2008	\$69,430
	2004	10 _ 141.00			IMPROVEMENTS) Milepoints: From:1.233 To: 1.241	KID	C Tota		
					Purpose and Need: DEFINED BY CONGRESS / BRIDGE REPLACEMENT(P)		1012		\$69,430
MORGAN	2002	10 _ 1074.00	KY-711	.100	REPLACE BRIDGE OVER DEVILS FORK (B50) 2.9MI NW OF JCT. KY-7. (SR=47.9)	FUNDING	PHASE	YEAR	AMOUNT
		Parent No.:			Milepoints: From:5.811 To: 5.823	BRX	R	2008	\$210,000
	2002	10 _ 1074.00			Purpose and Need: RELIABILITY / BRIDGE REPLACEMENT(P)	BRX	U	2008	\$60,000
						BRX	С	2009	\$680,000
							Tota	վ	\$950.000

FY -2008 THRU FY - 2014

COUNTY	ITEM	NO. & PARENT NO.	ROUTE	LENGTI	H DESCRIPTION	FU	JND-SCHEDU	JLING INFORM	TION
MORGAN	2000	10 _ 8003.00	KY-172	2.600	IMPROVE ALIGNMENT ON KY 172 FROM MP 10.4 TO MP 13. (00CCN)(08CCR)	FUNDING	PHASE	YEAR	AMOUN
	2000	Parent No.: 10 _ 8003.00			Milepoints: From:10.4 To: 13 Purpose and Need: RELIABILITY / SPOT IMPROVEMENTS(O)	SP	C Tota	2011 I	\$7,680,00 \$7,680,00
MORGAN	2002	10 _ 8100.00	KY-172	3.000	IMPROVE ALIGNMENT ON KY-172 FROM MP 5 TO MP 8. (02CCN)(06CCR)(08CCR)	FUNDING	PHASE	YEAR	AMOUN
		Parent No.:			Milepoints: From:5 To:8	SPB	D	2009	\$630,00
	2002	10 _ 8100.00			Purpose and Need: RELIABILITY / SPOT IMPROVEMENTS(O)	SP	R	2012	\$1,580,00
						SP	U	2012	\$520,00
						SP	С	2014	\$13,000,00
							Tota	1	\$15,730,00
MORGAN	2006	10 _ 8300.00	KY-172	3.000	RECONSTRUCT KY-172 FROM MILEPOST 2 TO MILEPOST 5. (06CCN)(08CCR)	FUNDING	PHASE	YEAR	AMOUN
		Parent No.:			Milepoints: From:2 To: 5	SPB	R	2009	\$1,890,00
	2006	10 _ 8300.00			Purpose and Need: RELIABILITY / RECONSTRUCTION(O)	SPB	U	2009	\$820,00
						SP	С	2012	\$9,230,00
							Tota	1	\$11,940,00
MORGAN	2006	10 _ 8301.00	KY-172	2.400	RECONSTRUCT KY-172 FROM MILEPOST 8.0 TO MILEPOST 10.4. (06CCN)(08CCR)	FUNDING	PHASE	YEAR	AMOUN
	2000	Parent No.:			Milepoints: From:8 To: 10.4	SPB	D	2009	\$520,00
	2006	10 . 8301.00			Purpose and Need: RELIABILITY / RECONSTRUCTION(O)	SP	R	2012	\$1,470,00
						SP	U	2012	\$650,00
						SP	С	2013	\$7,320,00
							Tota	1	\$9,960,00
MORGAN	2006	10 _ 8302.00	US-460	.500	RECONSTRUCT AND STRAIGHTEN CURVE IN US-460 FROM MILEPOST 1.6 TO	FUNDING	PHASE	YEAR	AMOUN
		Parent No.:			MILEPOST 2.1. (06CCN)	SP	D	2010	\$30,00
	2006	10 . 8302.00			Milepoints: From:1.6 To: 2.1 Purpose and Need: RELIABILITY / RECONSTRUCTION(O)	SP	R	2011	\$60,00
						SP	U	2011	\$60,00
						SP	С	2012	\$1,040,00
							Tota	1	\$1,190,00
MORGAN	2008	10 _ 8402.00	KY-7	2.950	RECONSTRUCT KY-7 FROM MILE POST 2.9 TO 5.85 (JUNCTION 519 TO SOUTH SIDE	FUNDING	PHASE	YEAR	AMOUNT
		Parent No.:			OF WRIGLEY HILL). (08CCN)	SP	D	2009	\$900,00
	2008	10 _ 8402.00			Milepoints: From:2.9 To: 5.85	SP	R	2010	\$1,800,00
					Purpose and Need: RELIABILITY / RECONSTRUCTION(O)	SP	U	2011	\$500,00
						SP	С	2012	\$8,000,00
							Tota	1	\$11,200,00
MUHLENBERG	2002	02 . 138.10	US-62	.100	RECONSTRUCT THE US-62/KY-181 INTERSECTION BY ADDING TURN LANES TO	FUNDING	PHASE	YEAR	AMOUNT
	2002	Parent No.:			IMPROVE EFFICIENCY AND SAFETY. (2004BOPC)(08CCN)	SPB	C	2009	\$680,00
	2000	02 . 138.00			Milepoints: From:10.348 To: 10.448 Purpose and Need: RELIABILITY / SPOT IMPROVEMENTS(O)	012	Tota		
							1008		\$680,00

Page: 109 09 JUN 2009

COUNTY	ITEM	I NO. & PARENT NO.	ROUTE	LENGTH	DESCRIPTION	FU	JND-SCHEDU	LING INFORM	ATION	
MUHLENBERG	2002	02 _ 138.20	US-62	.100	RECONSTRUCT THE US-62/KY-181 INTERSECTION BY ADDING TURN LANES TO IMPROVE EFFICIENCY AND SAFETY. (2004BOPC)	FUNDING	PHASE	YEAR	AMOUNT	
	2000	Parent No.:			Milepoints: From:9.756 To: 9.856	SPB	С	2009	\$1,070,000	
	2000	02 . 138.00			Purpose and Need: RELIABILITY / SPOT IMPROVEMENTS(O)		Tota	1	\$1,070,000	
MUHLENBERG	2004	004 02 _ 160.00	US-431	.300		FUNDING	PHASE	YEAR	AMOUNT	
		Parent No.:			DRAKESBORO. (04CCR) Milepoints: From:15.524 To: 15.824	SP	D	2010	\$630,000	
	2004	02 . 160.00			Purpose and Need: SAFETY / SAFETY(P)	SP	R	2012	\$450,000	
						SP	U	2012	\$330,000	
						SP	С	2013	\$2,710,000	
							Tota	1	\$4,120,000	
MUHLENBERG	2002	02 _ 976.00 US-431	US-431	.300	US431 @ SOUTH CARROLLTON MP 22.4 TO 22.7, HORIZONTAL & VERTICAL	FUNDING	PHASE	YEAR	AMOUNT	
		Parent No.:			REALIGNMENT, SHOULDER WIDENING, & INSTALL GUARDRAIL (B/C=1.9) (D- DISTRICT, C-CONTRACTOR) (2002BOP) Milepoints: From:22.4 To: 22.7	HES	R	2008	\$500,000	
	1998	99 . 353.00				HES	U	2008	\$100,000	
					Purpose and Need: SAFETY / SAFETY-HAZARD ELIM(P)	HES	c	2009	\$790,000	
							Tota	1	\$1,390,000	
MUHLENBERG	2002	02 _ 5010.00	KY-70	1.000	LANDSLIDE REPAIR ON KY-70 FROM THE HOPKINS COUNTY LINE, EAST 1.0 MILE. (2002BOPC)(08CCR)	FUNDING	PHASE	YEAR	AMOUNT	
		Parent No.:		Milepoints: From:0 To: 1	STP	С	2010	\$1,040,000		
	1998	99 _ 5006.00			Purpose and Need: RELIABILITY / LANDSLIDE REPAIR(P)		Tota	1	\$1,040,000	
MUHLENBERG	2006	02 _ 8301.00	US-62		CONSTRUCT A TURNING LANE AT MADISONVILLE COMMUNTIY COLLEGE,	FUNDING	PHASE	YEAR	AMOUNT	
MUILENDERG	2000	Parent No.:			MUHLENBERG CAMPUS. (06CCN)	SP	C	2010	\$520,000	
	2006	02 _ 8301.00			Milepoints: From:17.55 To: 17.7	SP				
					Purpose and Need: RELIABILITY / MINOR WIDENING(O)		Tota	1	\$520,000	
MUHLENBERG	2006	02 _ 8302.00		WK-9001	WK-9001	2.00	FUNDING	PHASE	YEAR	AMOUNT
		Parent No.:			RAMP. (06CCN)(08CCR) Milepoints: From:47.7 To: 48.4	SPB	С	2009	\$550,000	
	2006	02 _ 8302.00			Purpose and Need: RELIABILITY / I-CHANGE LIGHTING(P)		Tota	1	\$550,000	
MUHLENBERG	2000		US-62		WIDEN US-62 FROM WAL-MART TO US-431. (08CCN)	FUNDING	PHASE	YEAR	AMOUNT	
MUTLENBERG	2008	02 _ 8506.00	05-52		Milepoints: From:15.979 To: 16.471					
	2008	Parent No.: 02 _ 8506.00			Purpose and Need: RELIABILITY / MAJOR WIDENING(O)	SPB	D	2009	\$1,450,000	
						SP	R	2010	\$4,000,000	
						SP SP	U C	2011 2012	\$3,000,000 \$9,500,000	
						Sr	C Tota		\$9,500,000 \$17,950,000	
NELSON	2002	04 _ 133.00	KY-245	1.000	WIDENING OF KY-245 FROM KY-332 NORTH OF BARDSTOWN TO THE FLAGET HOSPITAL SITE. (2002BOPC)(08CCR)	FUNDING	PHASE	YEAR	AMOUNT	

 N
 2002
 04
 133.00
 KY-245
 1.000
 WIDENING OF KY-245 FROM KY-332 NORTH OF BARDSTOWN TO THE FLAGET
 FUNDING
 PHASE
 YEAR
 AMOUNT

 Parent No::
 Parent No::
 Milepoints: From:6.529
 To: 7.607
 FS
 C
 2009
 \$5,100,000

 1998
 99
 .
 86.08
 Purpose and Need: RELIABILITY / MAJOR WIDENING(O)
 Total
 \$5,100,000

COUNTY	ITEM NO.	& PARENT NO.	ROUTE	LENGTI	H DESCRIPTION	FU	JND-SCHED	ULING INFORM	ATION
NELSON	2004 04		US-31E	3.700	BARDSTOWN-LOUISVILLE; WIDENING AND ACCESS MANAGEMENT IMPROVEMENTS ON US-31E BETWEEN NAZARETH DRIVE AND KY-509. (2004BOPC)	FUNDING	PHASE	YEAR	AMOUNT
		rent No.:			Milepoints: From:16.835 To: 20.536	SP	R	2010	\$4,750,000
	2004 04	- 287.30			Purpose and Need: RELIABILITY / RELOCATION(O)	SP	U	2010	\$2,440,000
						SP	С	2012	\$25,510,000
							Tota	al	\$32,700,000
NELSON	2004 04	_ 287.30	US-31E	3.070	BARDSTOWN-LOUISVILLE (PRIORITY SECTION); US-31E RELOCATION FROM KY-	FUNDING	PHASE	YEAR	AMOUNT
	Pa	rent No.:			509 TO WHITESIDES DRIVE. (PHASE II DESIGN ONLY) (2004BOPC)(08CCR) Milepoints: From:20.536 To: 23.607	FS	С	2009	\$13,520,000
	2000 04	_ 287.05			Purpose and Need: RELIABILITY / RELOCATION(O)		Tota	al	\$13,520,000
NELSON	2004 04	_ 287.50	US-31E	6.100	BARDSTOWN-LOUISVILLE: RELOCATION OF US-31E FROM JUST SOUTH OF	FUNDING	PHASE	YEAR	AMOUNT
SPENCER		rent No.:			WHITESIDES DRIVE IN NELSON COUNTY TO THE SALT RIVER BRIDGE IN	SP	R	2010	\$8,930,000
	2000 04				SPENCER COUNTY. (2004BOPC) Milepoints: From:23.607 To: 27.31	SP	K U	2010	\$420,000
					Milepoints: From:0 To: 2703	SP	C	2010	\$420,000
					Purpose and Need: RELIABILITY / RELOCATION(O)	51			
					• • • • • • • • • • • • • • • • • • • •		Tota	al	\$45,910,000
NELSON	2006 04	_ 2038.00	BG-9002	10.700	STRUCTURAL OVERLAY ON THE MARTHA LAYNE COLLINS BLUEGRASS PARKWAY EB & WB FROM BEGIN PCC PAVEMENT (MP 24.24) TO MP 34.94.	FUNDING	PHASE	YEAR	AMOUNT
		rent No.:			Milepoints: From:24.24 To: 34.94	NH	С	2011	\$15,600,000
	2006 04	2038.00			Purpose and Need: RELIABILITY / PAVEMENT REHAB-PRK(P)		Tota	al	\$15,600,000
NELSON	2004 04	_ 8200.00	KY-247	1.400	REALIGN KY-247 NEAR THE ABBEY OF GETHSEMANI.(AN ADDITIONAL SPECIAL	FUNDING	PHASE	YEAR	AMOUNT
	Pa	rent No.:			APPROPRIATION IN FEDERAL FUNDS REQUIRED FOR THIS PROJECT TO BE COMPLETED) (04CCN)(05KYD) ("KYD" FUNDS NOT AVAILABLE FOR TOTAL	KYD	R	2008	\$40,000
	2004 04	_ 8200.00			CONSTRUCTION COST OF 2.4 MILLION)	KYD	U	2008	\$40,000
					Milepoints: From:7.8 To: 9.2	KYD	С	2008	\$93,000
					Purpose and Need: RELIABILITY / RELOCATION(O)		Tota	al	\$173,000
NELSON	2006 04	8305.00	US-62	.100	CONSTRUCT A ROUNDABOUT AT US-62 AND KY-245. (06CCN)	FUNDING	PHASE	YEAR	AMOUNT
		rent No.:			Milepoints: From:15.869 To: 15.969	SP	R	2010	\$130,000
	2006 04				Purpose and Need: RELIABILITY / RECONSTRUCTION(O)	SP	U	2010	\$130,000
						SP	c	2010	\$1,880,000
							Tota		\$2,140,000
NELSON	2006 04	8208 10	US-150	1.300	WIDEN US-150 FROM KY-49 NEAR KY-245/WAL-MART WIDENING. (06CCN)	FUNDING	PHASE	YEAR	AMOUNT
INELSON	2006 04 Pa	8308.10	00-100	1.500	Milepoints: From: 44 To: 1.697				
	2006 04				Purpose and Need: RELIABILITY / MAJOR WIDENING(O)	SP	D	2010	\$520,000
						SP	R	2012	\$3,420,000
						SP	U	2012	\$550,000
						SP	С	2013	\$11,250,000
							Tota	al	\$15,740,000

COUNTY	ITEM	NO. & PARENT NO.	ROUTE	LENGT	FY - 2008 THRU FY - 2014 H DESCRIPTION	FU	ND-SCHED	ULING INFORMA	TION
NELSON	2006	04 _ 8309.10	US-150	.600	WIDEN US-150 FROM NEAR KY-245 THROUGH THE BLUEGRASS PARKWAY INTERCHANGE TO JUST PAST LESLIE BALLARD ROAD. (06CCN)(2006BOPC)	FUNDING	PHASE	YEAR	AMOUN
		Parent No.:			Milepoints: From:1.697 To: 2.285	SP	D	2010	\$1,040,0
	2006	04 _ 8309.00			Purpose and Need: RELIABILITY / MAJOR WIDENING(O)	SP	R	2012	\$3,150,0
						SP	U	2012	\$1,090,0
						SP	С	2014	\$16,880,0
							Tota	al	\$22,160,00
NICHOLAS	2000	07 _ 310.30	US-68	3.800	PARIS-MAYSVILLE ROAD; RECONSTRUCT FR MILLERSBURG TO KY-32 AT	FUNDING	PHASE	YEAR	AMOUN
		Parent No.:			CARLISLE (SECTION 3), (08CCR)	NHG	R	2009	\$2,630,0
	1996	07 _ 310.01			Milepoints: From:.4 To: 4.827	NHG	U	2009	\$7,580,0
					Purpose and Need: RELIABILITY / MAJOR WIDENING(O)	SP	С	2012	\$18,660,0
							Tota	al	\$28,870,0
NICHOLAS	2004	09 _ 1064.00 KY-1285	.100	REPLACE BRIDGE AND APPROACHES ON KY-1285 OVER NORTH FORK SOMERSET	FUNDING	PHASE	YEAR	AMOUN	
	2004	Parent No.:			CREEK (B04) 2.6 MILES NORTH JCT. KY-57. (SR=33.9)	BRX	C	2009	\$250,0
	2004	09 . 1064.00			Milepoints: From:2.609 To: 2.649 Purpose and Need: RELIABILITY / BRIDGE REPLACEMENT(P)	DKA	Tota		\$250,0
NICHOLAS	2008	09 _ 8503.00	KY-1285		REPLACE BRIDGE AND APPROACHES ON KY-1285 OVER NORTH FORK SOMERSET	FUNDING	PHASE	YEAR	AMOU
		Parent No.:			CREEK (B04) 2.6 MILES NORTH JCT. KY-57. (SR=33.9) (08CCN) Milepoints: From:2.609 To: 2.649	BRX	D	2009	\$90,0
	2008	09 . 8503.00			Purpose and Need: RELIABILITY / BRIDGE REPLACEMENT(P)	BRX	R	2010	\$100,0
						BRX	U	2010	\$100,0
							Total		
оню	2004	02 _ 987.00	US-231		WIDEN US-231 TO 3 LANES AT THE WESTERN KENTUCKY PARKWAY	FUNDING	PHASE	YEAR	AMOUN
		Parent No.:			INTERCHANGE AND NORTHWARD. Milepoints: From:6.75 To: 7.124	HES	R	2008	\$80,0
	2004	02 _ 987.00			Purpose and Need: SAFETY / SAFETY-HAZARD ELIM(P)	HES	U	2008	\$210,0
						HES	С	2010	\$1,300,0
							Tota	al	\$1,590,0
оню	2002 02	02 _ 1061.00 CR-100	CR-1067	.100	0 REPLACE BRIDGE OVER ROUGH RIVER (C21) 3,0MI N JCT. KY-69. (SR=11.6)	FUNDING	PHASE	YEAR	AMOUN
00	2002	02 _ 1001.00 Parent No.:			Milepoints: From:3.011 To: 3.037	BRZ	R	2008	\$60,0
	2002	02 . 1061.00			Purpose and Need: RELIABILITY / BRIDGE REPLACEMENT(P)	BRZ	R C	2008	\$00,0 \$1,410,0
						DRL	C Tota		\$1,410,0
оню	2008	02 _ 8508.00	WK-9001		IMPROVE LIGHTING AT THE EXCHANGE FROM THE WESTERN KENTUCKY PARKWAY ONTO THE WILLIAM H. NATCHER PARKWAY, (08CCN)	FUNDING	PHASE	YEAR	AMOUN
		Parent No.:			Milepoints: From:76.3 To: 77.2	NHG	С	2010	\$500,0
	2008	02 _ 8508.00			Purpose and Need: SAFETY / LIGHTING(P)		Tota	al	\$500,0
OLDHAM	2000	05 _ 234.00 KY-393	1.243 K	XY 393 RECONSTRUCT FROM NORTHERN RAMP OF I-71 TO NORTH OF KY 146	FUNDING	PHASE	YEAR	AMOUN	
	2000	Parent No.:			(STATIONS 10+100 TO 12+100)(DESIGN UNDER 5-230.00)	SP	C	2010	\$9,310,0
	1996	05 _ 230.00			Milepoints: From:4.672 To: 5.868 Purpose and Need: RELIABILITY / MAJOR WIDENING(O)	51			
					i u pose anu recu, RELIADILII I / MASOR WIDEMING(O)		Tota	41	\$9,310,

COUNTY	ITEM	NO. & PARENT NO.	ROUTE	LENGT	H DESCRIPTION	FU	JND-SCHEDU	JLING INFORMA	TION
OLDHAM	2004	05 _ 304.10	KY-22	2.100	0 RECONSTRUCT KY-22 TO 3-LANES FROM KY-329 TO KY-329B AND TO 5-LANES FROM KY-329B TO ABBOTT LANE. (2004BOPC)(08CCR)	FUNDING	PHASE	YEAR	AMOUN
		Parent No.:			Milepoints: From:3.25 To: 5.32	SPB	R	2009	\$2,100,00
	1996	05 . 304.01			Purpose and Need: RELIABILITY / MAJOR WIDENING(O)	SPB	U	2009	\$2,080,00
						SP	С	2011	\$9,740,00
							Tota	1	\$13,920,00
OLDHAM	2004	05 _ 304.20	- 304.20 KY-22	2.200 RECONSTRUCT KY-22 TO 5-LANES FROM ABBOTT LANE TO PROPOSED KY-393 INTERSECTION AND CONTINUING WITH 3-LANES TO EXISTING KY-393. (2004BOPC)	FUNDING	PHASE	YEAR	AMOUN	
		Parent No.:				SP	D	2010	\$840,0
	1996	05 _ 304.01			Milepoints: From:5.32 To: 7.5	SP	R	2012	\$3,310,0
					Purpose and Need: RELIABILITY / MAJOR WIDENING(O)	SP	U	2012	\$2,170,0
						SP	С	2014	\$9,000,0
							Tota	1	\$15,320,00
OLDHAM	1996	05 _ 367.00	267.00 -	5.000	CONSTRUCT NEW ROUTE FR OLD HENRY INTERCHANGE AT I-265 TO	FUNDING	PHASE	YEAR	AMOUN
JEFFERSON	1770	Parent No.:			CRESTWOOD BYPASS. (98CCR)(2004BOPP)	SP	R	2011	\$8,000,0
	1996	05 _ 367.00			Milepoints: From: To:	SP	K U	2011 2012	\$3,300,0
					Milepoints: From: To: Purpose and Need: RELIABILITY / NEW ROUTE(O)	51	Tota		\$11,300,0
OLDHAM	2002	05 _ 410.00	410.00 -		INTER-URBAN GREENWAY: CONSTRUCT A NON-MOTORIZED CORRIDOR FROM	FUNDING	PHASE	YEAR	AMOUN
		Parent No.:			LAGRANGE TO JEFFERSON COUNTY LINE. (LOU T.I.P.)(LOCAL MATCH)(ALL WORK BY OLDHAM COUNTY)(2002BOPC) (SUBJECT TO FISCAL CONSTRAINT	SLO	U	2008	\$50,0
	2000	05 _ 400.02			PENDING MPO TIP).	SLO	С	2010	\$1,270,0
					Milepoints: From: To: Purpose and Need: SAFETY / BIKE/PED FACIL(O)		Tota	1	\$1,320,00
OLDHAM			01 -	INTER-URBAN GREENWAY: CONSTRUCT A NON-MOTORIZED CORRIDOR FROM	FUNDING	PHASE	YEAR	AMOUN	
OLDHAM	2004	05 _ 410.01	-		LAGRANGE TO JEFFERSON COUNTY LINE. (ADDITIONAL FUNDING FOR C PHASE)				
	2002	Parent No.: 05 _ 410.00			(SUBJECT TO FISCAL CONSTRAINT PENDING MPO TIP).	SLO	С	2011	\$440,0
	2002	. 410.00			Milepoints: From: To: Purpose and Need: SAFETY / PREFINANCD CONVRSN(O)		Tota	1	\$440,0
OLDHAM	2004	05 _ 434.00	CR-1002	.750 CONSTRUCT AN UNINTERRUPTED RAIL UNDERPASS WEST OF LAGRANGE.	FUNDING	PHASE	YEAR	AMOUN	
	2001	Parent No.:			(LOCAL MATCH)(ALL WORK BY OLDHAM COUNTY) (SUBJECT TO FISCAL	SLO	R	2008	\$120,0
	2004	05 _ 434.00			CONSTRAINT PENDING MPO TIP).	SLO	K U	2008	\$120,0
					Milepoints: From:0 To: .747	SLO	c	2008	\$3,000,0
					Purpose and Need: SAFETY / SAFETY(P)	520	Tota		\$3,220,0
			110 4 0	000		[
OLDHAM	2004	05 441.01	US-42	.900	RECONSTRUCT US-42 FROM THE JEFFERSON/OLDHAM COUNTY LINE TO RIDGEMOOR DRIVE. (2004BOPC) (SUBJECT TO FISCAL CONSTRAINT PENDING	FUNDING	PHASE	YEAR	AMOUN
	2004	Parent No.: 05 _ 441.00			MPO TIP).	SLO	D	2008	\$170,0
	2004	05 . 441.00			Milepoints: From:0 To: .942 Purpose and Need: RELIABILITY / RECONSTRUCTION(O)	SLO	R	2009	\$2,100,0
					Tupps und Acu, RELIABILITT / RECONSTRUCTION(0)	SLO	U Tota	2010 I	\$710,0 \$2,980,0
									<i>~_,, 00,0</i>
OLDHAM	2004	05 444.00 KY-53	KY-53	KY-53	ACCESS MANAGEMENT AND INTERSECTION/SIGNAL IMPROVEMENTS TO PROVIDE CONGESTION RELIEF ON KY-53 FROM DOWNTOWN LAGRANGE TO I-71.	FUNDING	PHASE	YEAR	AMOUN
		Parent No.:			(2004BOPC)	СМ	С	2008	\$1,120,0
	2000	99 _ 219.05			Milepoints: From: To:		Tota	ı	\$1,120,00
					Purpose and Need: RELIABILITY / CONGESTION MITIGTN(O)				

COUNTY	ITEM	NO. & PARENT NO.	ROUTE	LENGTH	DESCRIPTION	FU	JND-SCHED	ULING INFORM	ATION
OLDHAM	1998	05 _ 5005.00	KY-1793	.350	CORRECT ROCKFALL HAZARD @ MP 1.8 TO MP 2.15	FUNDING	PHASE	YEAR	AMOUNT
		Parent No.:			Milepoints: From:1.8 To: 2.15	SP	R	2010	\$790,000
	1998	05 _ 5005.00			Purpose and Need: SAFETY / ROCKFALL MITIGTN(P)		Tota	ıl	\$790,000
OLDHAM	2002	05 _ 5013.00	KY-524	1.000	LANDSLIDE REPAIR ON WESTPORT ROAD (KY-524) FROM JCT. US-42 WEST,	FUNDING	PHASE	YEAR	AMOUNT
		Parent No.:			NORTH 1.0 MILE. (2002BOPC) Milepoints: From:0 To: 1	SP	R	2010	\$110,000
	1998	99 . 5006.00			Purpose and Need: RELIABILITY / LANDSLIDE REPAIR(P)	SP	U	2010	\$80,000
						SP	С	2011	\$1,000,000
							Tota	ıl	\$1,190,000
OLDHAM	2006	05 _ 8201.01	-		CONSTRUCT NEW I-71 OVERPASS WITH APPROACHES FROM COMMERCE	FUNDING	PHASE	YEAR	AMOUNT
		Parent No.:			PARKWAY TO PEAK ROAD. (06CCR)	SP	R	2010	\$1,050,000
	2004	05 . 8201.00			Milepoints: From: To:	SP	U	2010	\$1,040,000
					Purpose and Need: RELIABILITY / NEW INTERCHANGE(O)	SP	С	2012	\$11,440,000
							Tota	վ	\$13,530,000
OLDHAM	2008	05 _ 8510.00	I-71		SPOT IMPROVEMENTS AND PAVEMENT REHAB ON I-71. (08CCN)	FUNDING	PHASE	YEAR	AMOUNT
		Parent No.:			Milepoints: From: To:	IMG	С	2010	\$6,000,000
	2008	05 . 8510.00			Purpose and Need: RELIABILITY / PAVEMENT REHAB-INT(P)		Tota		\$6,000,000
OWEN	2007	0.0 100.00	KY-22	4.700	RECONSTRUCT KY-22 AT KY-227 AT END OF NEW CONSTRUCTION TO KY-845.	FUNDING	PHASE	YEAR	AMOUNT
OWEN	2006	06 _ 198.00 Parent No.:	K1-22	4.700	(06CCR)(08CCN)				
	2006	06 _ 198.00			Milepoints: From:10.795 To: 15.407	SP SP	D R	2009 2010	\$500,000 \$2,030,000
					Purpose and Need: RELIABILITY / RECONSTRUCTION(O)	SP SP	K U	2010	\$2,030,000
						SP	c	2010	\$24,340,000
						51	Tota		\$28,000,000
OWEN	2008	06 _ 1066.00	KY-355	.100	REPLACE BRIDGE AND APPROACHES ON KY-355 OVER LITTLE TWIN CREEK 380	FUNDING	PHASE	YEAR	AMOUNT
		Parent No.:			FEET SOUTHEAST OF KY-355/KY-325 INTERSECTION (B09). (SR=30.3) Milepoints: From:13.511 To: 13.547	BRX	D	2010	\$150,000
	2008	06 . 1066.00			Purpose and Need: SAFETY / BRIDGE REPLACEMENT(P)	BRX	R	2012	\$80,000
						BRX	U	2012	\$50,000
						BRX	С	2013	\$935,000
							Tota	ป	\$1,215,000
OWSLEY	1996	10 _ 279.51	KY-30	6.200	KY30 (PRIORITY SECTION); FROM JCT. KY-847 AT TRAVELLERS REST TO KY-11	FUNDING	PHASE	YEAR	AMOUNT
		Parent No.:			AT LEVI. (08CCN) Milepoints: From: To:	STP	D	2009	\$500,000
	1996	10 _ 279.50			Purpose and Need: RELIABILITY / RELOCATION(O)	SPB	R	2009	\$3,310,000
						SPB	U	2009	\$550,000
						SP	С	2011	\$29,250,000
							Tota	վ	\$33,610,000

FY - 2008 THRU FY - 2014

COUNTY	ITEM	NO. & PARENT NO.	ROUTE	LENGT	H DESCRIPTION	FU	ND-SCHEDU	ILING INFORMA	TION
OWSLEY	2008 2008	10 _ 1084.00 Parent No.: 10 _ 1084.00	KY-30	.100	REPLACE BRIDGE AND APPROACHES ON KY-30 OVER LITTLE STURGEON CREEK (B13) 40 FEET EAST OF LITTLE STURGEON CREEK ROAD. (SR=8.7) Milepoints: From:5.074 To: 5.086 Purpose and Need: SAFETY / BRIDGE REPLACEMENT(P)	FUNDING BRO BRO	PHASE D R	YEAR 2010 2012	AMOUNT \$85,000 \$50,000
						BRO	U	2012	\$50,000
						BRO	С	2013	\$296,000
							Tota	1	\$481,000
PENDLETON	2006	06 _ 217.00	US-27		BRIDGE PAINTING ON US-27. (B18, B21, AND B02).(2006BOPC)	FUNDING	PHASE	YEAR	AMOUNT
		Parent No.:			Milepoints: From: To:	SP	С	2010	\$2,080,000
	2006	99 _ 68.01			Purpose and Need: RELIABILITY / BRIDGE PAINTING(P)		Tota	1	\$2,080,000
PENDLETON	2000	06 _ 1048.00	KY-22	.100	REPLACE BRIDGE & APPROACHES AT SOUTH FORK LICKING RIVER 1.0MI E US-27	FUNDING	PHASE	YEAR	AMOUNT
	2000	Parent No.:			(B07). (SR=13.4) Milanoista: Enome11.402 Tev. 11.461	BRO	R	2008	\$530,000
	2000	06 . 1048.00			Milepoints: From:11.402 To: 11.461 Purpose and Need: RELIABILITY / BRIDGE REPLACEMENT(P)	BRO	U	2010	\$320,000
						BRO	С	2011	\$8,320,000
							Tota	1	\$9,170,000
PENDLETON	2004	06 _ 1065.00	CR-1318	.100	REPLACE BRIDGE AND APPROACHES ON CARTERS CHAPEL ROAD (CR-5318)	FUNDING	PHASE	YEAR	AMOUNT
		Parent No.:			OVER TRIBUTARY TO GRASSY CREEK (C54) 0.25 MILE SOUTH OF KENTON COUNTY LINE. (SR=36.5)	BRZ	U	2008	\$60,000
	2004	06 _ 1065.00			Milepoints: From:1.432 To: 1.436 Purpose and Need: RELIABILITY / BRIDGE REPLACEMENT(P)	BRZ	С	2009	\$330,000
					Tu pose and Neu, KELIADILITT / DRIDGE KET LACEMENT(T)		Tota	1	\$390,000
PENDLETON	2008	06 _ 8508.00	US-22		SCOPING STUDY US-22 FROM WILLIAMSTOWN TO FALMOUTH INCLUDING SPUR TO KY-330, (08CCN)	FUNDING	PHASE	YEAR	AMOUNT
	2000	Parent No.:			Milepoints: From: To:	SP	D	2010	\$500,000
	2008	06 _ 8508.00			Purpose and Need: RELIABILITY / DESIGN ENGINEERING(O)		Tota	1	\$500,000
PENDLETON	2008	06 _ 8509.00	KY-9		SCOPING STUDY FROM BUTLER TO KY-9/AA HIGHWAY. (08CCN)	FUNDING	PHASE	YEAR	AMOUNT
		Parent No.:			Milepoints: From: To:	SP	D	2010	\$200,000
	2008	06 _ 8509.00			Purpose and Need: RELIABILITY / DESIGN ENGINEERING(O)		Tota	1	\$200,000
PERRY	1998	10 _ 122.00	HR-9006	.400	SAFETY IMPROVEMENTS AT KY-451 (EXIT 56) ON THE HAL ROGERS (DANIEL	FUNDING	PHASE	YEAR	AMOUNT
	1000	Parent No.:			BOONE) PARKWAY. Milepoints: From:56.2 To: 56.8	SP	C	2012	\$3,250,000
	1998	10 . 122.00			Purpose and Need: RELIABILITY / RECONSTRUCTION(O)		Tota		\$3,250,000
PERRY	2000	10 _ 1071.00	KY-2448	.100	REPLACE BRIDGE & APPROACHES AT NORTH FORK KENTUCKY RIVER @	FUNDING	PHASE	YEAR	AMOUNT
	2000	Parent No.:			WOODLAND PARK, 0.5 MILE SOUTH OF JUNCTION KY-451 (B78). (SR=2.0)	BRX	C	2009	\$2,710,000
	2000	10 _ 1071.00			Milepoints: From:.031 To:.099 Purpose and Need: RELIABILITY / BRIDGE REPLACEMENT(P)		Tota		\$2,710,000
							1014	-	\$2,710,000

FY - 2008 THRU FY - 2014

Particle Number form. Diff. Te. 0.1 Parages and Noci. B21.AMLTY / BRIDGE REP1.ACTABINITY Parages and Noci.AMLTY / BRIDGE REP1.ACTABINITY / BRIDGE REP1.ACTABINITY Parages and N	COUNTY	ITEM	NO. & PARENT NO.	ROUTE	LENGT	H DESCRIPTION	FU	ND-SCHEDU	LING INFORM	IATION
262 10 107700 Purpher and Nucl. ELIABLITY / BRIDGE REPLACEMENT(P) 200 10 2000 10000 10000 10000 10000 10000 10000 10000 10000 10000 100000 100000 1000000 10000000 1000000000000000000000000000000000000	PERRY	2002		CR-1474	.100		FUNDING	PHASE	YEAR	AMOUNT
Image Processing Image Processing <thimage processing<="" th=""> <thimage processing<="" t<="" td=""><td></td><td></td><td></td><td></td><td></td><td>•</td><td>BRZ</td><td>R</td><td>2008</td><td>\$210,00</td></thimage></thimage>						•	BRZ	R	2008	\$210,00
$ \begin{array}{cccccccccccccccccccccccccccccccccccc$		2002	10 _ 1077.00			rupose anu Aceu. KELIADILITT / DKIDOSE KEI LACEMIENT(I)	BRZ	U	2008	\$190,00
PERRY 2068 10 1082.00 NV580 .100 RPPACTE RUINCE AND APPROACHES ON NV38 AT THE CON NALIROAD AND NEWTOCK PUER BUSY, NEASO Purpose and Need: RELIABILITY / RUINCE REPLACEMENTIP Image and the set of th							BRZ	С	2010	\$630,00
Refer to the press Name FERRIC REPUE (R29), SR4.65) BRO 0 3010 2008 10 1983.00 10 1983.00 10 2010 1999 10 1986.00 10 2010 2010 1999 10 5985.00 KV-7 200 CORRECT ROCKFALL HAZARD @ MP 83 TO 85.08CC0 FILANE FILANE 712-42 1998 10 5985.00 KV-7 200 CORRECT ROCKFALL MAZARD @ MP 83 TO 85.08CC0 SPI C 2000 1998 10 5985.00 KV-7 200 CONSTRUCT ACCELERATION LANS ON KY-15 AT VARIORS POINTS TO IMPROVE FILANE VL-AR 2000 2008 10 591.00 KV-15 CONSTRUCT ACCELERATION LANS ON KY-15 AT VARIORS POINTS TO IMPROVE FILANE VL-AR 2000 2008 10 591.00 KV-15 CONSTRUCT ACCELERATION LANS ON KY-15 AT VARIORS POINTS TO IMPROVE FILANE VL-AR 2000 2008 10 591.00 KV-15 CONSTRUCT ACCELERATION LANS ON KY-15 AT VARIORS POINTS TO IMPROVE FILANE VL-AR 2000 2009 10 591.00 KN-15 CONSTR								Tota	1	\$1,030,000
$ \begin{array}{cccccccccccccccccccccccccccccccccccc$	PERRY	2008	10 _ 1082.00	KY-80	.100		FUNDING	PHASE	YEAR	AMOUNT
$ \begin{array}{cccccccccccccccccccccccccccccccccccc$							BRO	D	2010	\$325,00
$ \begin{array}{cccccccccccccccccccccccccccccccccccc$		2008	10 _ 1082.00			•	BRO	R	2012	\$570,00
$\begin{array}{c c c c c c c c c c c c c c c c c c c $							BRO	U	2012	\$500,00
$PERP = 10 - 5005.00 \qquad NV.7 \qquad .200 \qquad CORRECT ROCKFALL HAZARD @ MP 83 TO 8.5 (08CCR) Parent No: 1998 10 - 5005.00 \qquad NV.7 \qquad .200 \qquad CORRECT ROCKFALL MITIGTN(P) \qquad PLANE VEAR / L SPH C 2009 - Total = PERP 2008 10 - $501.00 KV-15 PERP 2008 10 - $501.00 KV-15 Parent No: 2008 10 - $502.00 - PERP 2008 10 - $502.00 - Parent No: 2009 12 - 66.01 - Parent No: 2004 12 - 66.02 - Parent No: 2004 12 - 66.02 - Parent No: 2004 12 - 66.01 - Parent No: 2004 12 - 66.02 - Parent No: 2004 12 - 66.01 - Parent No: 2004 12 - 66.02 - 2005 - 2005 - 2005 - 2005 - 2005 - 2007 - 2008 - 2008 - 2008 - 2008 - 2008 - 2008 - 2008 - 2008 - 2008 - 2008 - 2008 - 2008 - 2008 - 2007 - 2008 - 2008 - 2008 - 2008 - 2008 - 2008 - 2008 - 2008 - 200$							BRO	С	2014	\$3,200,00
Pirent Na:: Purpose and Need: SAFETY / ROCKFALL MITIGTN(P) SPB C 2009 PERRY 2008 10 . \$505.00 Numpose and Need: SAFETY / ROCKFALL MITIGTN(P) SPB C 2009 PERRY 2008 10 . \$501.00 KV-15 CONSTRUCT ACCELERATION LANES ON KY-15 AT VARIOUS POINTS TO IMPROVE TRAFFIC FLOW: (GGCN) FLNDING PHASE YEAR ////////////////////////////////////								Tota	1	\$4,595,000
198 10 5095.00 Purpose and Need: SAFETY / ROCKFALL MITIGTN(P) Total PERRY 2005 10 . 8501.00 KY-15 TRAFFIC FLOW. (MCCN) Milepoints: From: To: TRAFFIC FLOW. (MCCN) 	PERRY	1998	10 _ 5005.00	KY-7	.200	CORRECT ROCKFALL HAZARD @ MP 8.3 TO 8.5.(08CCR)	FUNDING	PHASE	YEAR	AMOUNT
198 10 5005.00 Purpose and Need: SAFETY / ROCKFALL MITIGTN(P) Total Total PERRY 2005 10 . 8501.00 KV-15 CONSTRUCT ACCELERATION LANES ON KV-15 AT VARIOUS POINTS TO IMPROVE TRAFFIC FLOW, (MSCCN) Dispose and Need: SETUP (P) FUNDING PHASE VEAR / PERRY 2008 10 . 8501.00 · CONSTRUCT ALOW WATER BRIDGE AT DUNRAVEN. (MSCCN) Purpose and Need: SETUP (P) FUNDING PHASE VEAR / PERRY 2008 10 . 8502.00 · CONSTRUCT ALOW WATER BRIDGE AT DUNRAVEN. (MSCCN) FUNDING PHASE VEAR / Parent No: Parent No: Milepoints: From: To: Purpose and Need: RELIABILITY / BRIDGE REPLACEMENT(P) SPB D 2009 SPB U 2009 SPB U 2009 SPB U 2009 SPB C 2009 SPB U 2009 SPB U 2009 SPB U			Parent No.:				SPB	С	2009	\$2,590,00
Initial and parent No: TRAFFIC FLOW. (88CCN) TRAFFIC FLOW. (88CCN) SPB C 2009 PERRY 2008 10 . 850.00 - CONSTRUCT A LOW WATER BRIDGE AT DUNRAVEN. (88CCN) FUNDING PHASE YEAR ///// PERRY 2008 10 . 850.200 - CONSTRUCT A LOW WATER BRIDGE AT DUNRAVEN. (88CCN) FUNDING PHASE YEAR ///// Parent No: 2008 10 . 8502.00 - CONSTRUCT A LOW WATER BRIDGE AT DUNRAVEN. (88CCN) FUNDING PHASE YEAR ///// Parent No: 2008 10 . 8502.00 - CONSTRUCT A LOW WATER BRIDGE AT DUNRAVEN. (88CCN) FUNDING PHASE YEAR ////// Placet No: Durpose and Need: RELIABLITY / BRIDGE REPLACEMENT(P) SPB D 2009 SPB U 2009 VER 2004 12 . 66.01 1-66 PIKE COUNTY, KENTUCKY. (05KYD-KY088) FUNDING PHASE YEAR ///// PHKE 2004 12 . 66.01 1-66 PIKE COUNTY, (2006KYD) Total Total Total PHKE 2004 12 . 66.02<		1998	10 . 5005.00			Purpose and Need: SAFETY / ROCKFALL MITIGTN(P)				\$2,590,000
TRAFFIC FLOW, 08CCN) TRAFFIC FLOW, 08CCN) SPB C 2009 2008 10 . 8502.00 - CONSTRUCT A LOW WATER BRIDGE AT DUNRAVEN, 08CCN) FUNDING PHASE YEAR ///// PERRY 2008 10 . 8502.00 - CONSTRUCT A LOW WATER BRIDGE AT DUNRAVEN, 08CCN) FUNDING PHASE YEAR ///// Parent No: Purpose and Need: RELIABILITY / BRIDGE REPLACEMENT(P) SPB D 2009 SPB U 2009 SPB 0 . 8502.00 - CONSTRUCT A LOW WATER BRIDGE REPLACEMENT(P) SPB D 2009 SPB 0 . 8502.00 - Milepoints: From: To: To: SPB D 2009 SPB 0 . 8502.00 - Idepoints: From: To: To: SPB D 2009 PitKE 2004 12 . 66.01 - Idepoints: From: To: To: To: To: To: PHKE 2004 12 . 66.02 Idepoints: From: To: To: To: To: To: To: To: To: To: <				WW 15		CONSTRUCT A COEFERATION FAMES ON 57, 17 AT VARIAUS DON'TS TO DEROVE	TUNDING		XEA D	
$\begin{array}{c c c c c c c c c c c c c c c c c c c $	PERRY	2008		K1-15						AMOUNT
PERRY 2008 10 . \$502.00 · CONSTRUCT A LOW WATER BRIDGE AT DUNRAVEN. (08CCN) Parent No.: 2008 10 . \$502.00 · CONSTRUCT A LOW WATER BRIDGE AT DUNRAVEN. (08CCN) Purpose and Need: RELIABILITY / BRIDGE REPLACEMENT(P) Purpose and Need: RELIABILITY / BRIDGE REPLACEMENT(P) SPB U 2009 SPB U 2008 SPB U 2008		2008				•	SPB			\$700,00
$\begin{array}{c c c c c c c c c c c c c c c c c c c $		2000	10 - 0001100			Purpose and Need: SAFETY / SAFETY(P)		Tota	1	\$700,000
2008 10 \$S12.00 9urpose and Need: RELIABILITY / BRIDGE REPLACEMENT(P) SFB D 2009 SFB R 2009 SFB U 2009 SFB C 2009 SFB C 2009 SFB C 2009 SFB C 2009 SFB C 2009 SFB C 2009 FB F	PERRY	2008	10 _ 8502.00	-		CONSTRUCT A LOW WATER BRIDGE AT DUNRAVEN. (08CCN)	FUNDING	PHASE	YEAR	AMOUNT
SPB R 2009 SPB U 2009 SPB U 2009 SPB C 2009 Total 5 PIKE 2004 12 66.01 1-66 Pixen No.: Purpose and Need: RELIABILITY / NEW ROUTE(O) FUNDING PHASE YEAR PIKE 2004 12 66.02 1-66 1-66 PIKE COUNTY, (2006KYD) FUNDING PHASE YEAR PIKE 2004 12 . 66.02 1-66 1-66 PIKE COUNTY, (2006KYD) FUNDING PHASE YEAR ////////////////////////////////////							SPB	D	2009	\$200,00
FIRE = 2004 = 12 + 66.01 = 1-66 + 1-66 + 1-66 + 1-66 + 1-66 + RELIABILITY / NEW ROUTE(O) + 12 + 66.01 = 1-66 + 1-66 + RELIABILITY / NEW ROUTE(O) + 12 + 66.02 = 1-66 + 1-66 + 1-66 + RELIABILITY / NEW ROUTE(O) + 12 + 66.02 = 1-66 + 1-66 + 1-66 + 1-66 + RELIABILITY / NEW ROUTE(O) + 12 + 66.02 = 1-66 + 1		2008	10 _ 8502.00			Purpose and Need: RELIABILITY / BRIDGE REPLACEMENT(P)	SPB	R	2009	\$50,00
PIKE 2004 12 66.01 I-66 I-66 PIKE COUNTY, KENTUCKY, (05KYD-KY088) Milepoints: From: To: 2004 Image: FUNDING PIASE PIASE PIASE PIASE PIASE PIASE PIASE PIASE PUrpose and Need: RELIABILITY / NEW ROUTE(O) Image: FUNDING PIASE PI							SPB	U	2009	\$50,00
PIKE 2004 12 . 66.01 $1-66$ PIKE COUNTY, KENTUCKY. (05KYD-KY088) Parent No.: 2004 12 . 66.01 $1-66$ PIKE COUNTY, KENTUCKY. (05KYD-KY088) Milepoints: From: To: Purpose and Need: RELIABILITY / NEW ROUTE(O) Pike 2004 12 . 66.02 $1-66$ $1-66$ PIKE COUNTY. (2006KYD) Parent No.: 2004 12 . 66.02 $1-66$ PIKE COUNTY. (2006KYD) Parent No.: 2004 12 . 66.02 $1-66$ PIKE COUNTY. (2006KYD) Purpose and Need: RELIABILITY / NEW ROUTE(O) Pike 2002 12 . 66.10 $1-66$ 4.000 $1-66$ TRANSAMERICA CORRIDOR; FROM US-23 NEAR PIKEVILLE, NE TO KIMPER. (4KYD-KY068) Milepoints: From: To: 2000 12 . 66.00 $1-66$ $1-66$ RANSAMERICA CORRIDOR; FROM US-23 NEAR PIKEVILLE, NE TO KIMPER. (4KYD-KY068) Milepoints: From: To: 2000 12 . 66.00 $1-66$ $1-66$ RANSAMERICA CORRIDOR; FROM US-23 NEAR PIKEVILLE, NE TO KIMPER. (4KYD-KY068) Milepoints: From: To: 2000 12 . 66.00 $1-66$ $1-66$ $1-66$ RANSAMERICA CORRIDOR; FROM US-23 NEAR PIKEVILLE, NE TO KIMPER. (4KYD-KY068) Milepoints: From: To: 2000 12 . 66.00 $1-66$ $1-66$ $1-66$ RANSAMERICA CORRIDOR; FROM US-23 NEAR PIKEVILLE, NE TO KIMPER. (4KYD-KY068) Milepoints: From: To: 2000 12 . 66.00 $1-66$ $1-66$ $1-66$ $1-66$ RANSAMERICA CORRIDOR; FROM US-23 NEAR PIKEVILLE, NE TO KIMPER. (750 HIPPOINTS) $750 HIPPOINTS$ $1-66 HIPPOINTS$ $1-66$							SPB	С	2009	\$1,250,000
Parent No.: Milepoints: From: To: 2004 12 66.01 Milepoints: From: To: PIKE 2004 12 66.02 I-66 Pike COUNTY. (2006KYD) FUNDING PHASE YEAR YEAR PIKE 2004 12 66.02 I-66 Pike COUNTY. (2006KYD) FUNDING PHASE YEAR YEAR PIKE 2004 12 66.02 I-66 PIKE COUNTY. (2006KYD) To: KYD C 2008 PIKE 2004 12 66.02 I-66 PIKE COUNTY. (2006KYD) To: Total Standard St								Tota	1	\$1,550,000
Induition Purpose and Need: RELIABILITY / NEW ROUTE(O) KID C 2006 2004 12 66.01 Purpose and Need: RELIABILITY / NEW ROUTE(O) Total PIKE 2004 12 66.02 I-66 I-66 PIKE COUNTY. (2006KYD) Image: Comparison of the	PIKE	2004	12 _ 66.01	I-66		I-66 PIKE COUNTY, KENTUCKY. (05KYD-KY088)	FUNDING	PHASE	YEAR	AMOUNT
File			Parent No.:			•	KYD	С	2008	\$984,00
Parent No.: Milepoints: From: To: Purpose and Need: RELIABILITY / NEW ROUTE(O) KYD C 2008 PIKE 2002 12 66.10 I-66 4.000 I-66 TRANSAMERICA CORRIDOR; FROM US-23 NEAR PIKEVILLE, NE TO KIMPER. FUNDING PHASE YEAR YEAR PIKE 2000 12 66.00 Milepoints: From: To: To: KYD D 2008		2004	12 . 66.01			Purpose and Need: RELIABILITY / NEW ROUTE(O)		Tota	I	\$984,000
Parent No.: Milepoints: From: To: Purpose and Need: RELIABILITY / NEW ROUTE(O) KYD C 2008 PIKE 2002 12 66.10 I-66 4.000 I-66 TRANSAMERICA CORRIDOR; FROM US-23 NEAR PIKEVILLE, NE TO KIMPER. FUNDING PHASE YEAR YEAR PIKE 2000 12 66.00 Milepoints: From: To: To: KYD D 2008	DHZE			1.66			FUNDING	DUACE	VEAD	
Purpose and Need: RELIABILITY / NEW ROUTE(O) Total PIKE 2002 12 . 66.10 I-66 4.000 I-66 TRANSAMERICA CORRIDOR; FROM US-23 NEAR PIKEVILLE, NE TO KIMPER. PIKE 2002 12 . 66.00 Idda and an	FIKE	2004	-	1-00						AMOUNT
Parent No.: (04KYD-KY068) 2000 12 66.00		2004				•	KYD			\$1,000,00 \$1,000,000
Parent No.: (04KYD-KY068) 2000 12 66.00										
Parent No.: Milepoints: From: To: KYD D 2008	PIKE	2002	12 _ 66.10	I-66	4.000		FUNDING	PHASE	YEAR	AMOUNT
							KYD	D	2008	\$2,000,00
		2000	12 _ 66.00			Purpose and Need: RELIABILITY / NEW ROUTE(O)		Tota	I	\$2,000,00

COUNTY	ITEM NO. & PAREN	T NO. ROUTE	LENGTH	DESCRIPTION	FUND-SCHEDULING INFORMATION
PIKE	1998 12 _ 263 Parent No.: 1998 12 _ 263		.400	PIKEVILLE TO VA. STATE LINE; US 460/US23 INTERCHANGE (D, R & U INCLUDED IN SECTION 1-ITEM NO. 263.10) Milepoints: From: To: Purpose and Need: ECONOMIC DEVELOPMENT / I-CHANGE RECONST(O)	FUNDING PHASE YEAR AMOUN APD C 2008 \$10,610,0 Total \$10,610,0
РІКЕ	2000 12 . 263 Parent No.: 2000 12 . 263		4.500	PIKEVILLE TO VA. STATE LINE; US460/KY80 FROM GREASY CREEK TO KY-195. (SURFACING FOR SECTIONS 3, 4A, 4B & 5) (2000BOP) Milepoints: From: To: Purpose and Need: RELIABILITY / SURFACE(O)	FUNDINGPHASEYEARAMOUNAPDC2008\$15,150,0Total\$15,150,0
PIKE	2000 12 . 263 Parent No.: 1996 12 . 263		.800	PIKEVILLE TO VA. STATE LINE; US460/KY80 FROM 0.6 MILE WEST OF KY-195 TO KY-195 (SECTION 5). GRADE, DRAIN & INC. SRF. Milepoints: From: To: Purpose and Need: RELIABILITY / RELOCATION(O)	FUNDINGPHASEYEARAMOUNAPDC2008\$45,760,0Total\$45,760,0
РІКЕ	2000 12 . 263 Parent No.: 2000 12 . 263		1.700	PIKEVILLE TO VA. STATE LINE; US460/KY80 FROM KY-195 TO EAST OF POND CREEK - SECTION 6A (D, R & U INCLUDED IN SECTION 6-ITEM NO. 263.60) GRADE, DRAIN & INC. SRF. Milepoints: From: To: Purpose and Need: RELIABILITY / RELOCATION(O)	FUNDINGPHASEYEARAMOUNAPDC2010\$42,410,0Total\$42,410,0\$42,410,0
РІКЕ	2004 12 . 263 Parent No.: 2000 12 . 263		.100	CONSTRUCT A BRIDGE AND APPROACHES ON POND CREEK ROAD OVER RUSSELL FORK AND CSX RAILROAD @ US-460/KY-80 NEAR DRAFFIN. (2004BOPC) Milepoints: From:.125 To: .225 Purpose and Need: RELIABILITY / BRIDGE REPLACEMENT(P)	FUNDING PHASE YEAR AMOUN APD R 2008 \$830,0 APD U 2008 \$520,0 APD C 2009 \$7,040,0 Total \$8,390,0 \$8,390,0
PIKE	2006 12 . 263 Parent No.: 2000 12 . 263		1.700	PIKEVILLE TO VA. STATE LINE; US460/KY80 FROM EAST OF POND CREEK TO DUNLEARY HOLLOW - SECTION 6B (D, R & U INCLUDED IN SECTION 6-ITEM NO. 263.60) GRADE & DRAIN ONLY Milepoints: From: To: Purpose and Need: RELIABILITY / RELOCATION(O)	FUNDING PHASE YEAR AMOUN APD C 2012 \$58,500,0 Total \$58,500,0
РІКЕ	2006 12 . 263 Parent No.: 2000 12 . 263		.400	PIKEVILLE TO VA. STATE LINE; US460/KY80 FROM DUNLEARY HOLLOW TO KY- 80 AT BEAVER CREEK (SECTION 6C) BRIDGE ONLY. Milepoints: From: To: Purpose and Need: RELIABILITY / RELOCATION(O)	FUNDINGPHASEYEARAMOUNAPDC2013\$36,500,0Total\$36,500,0
PIKE	2000 12 . 263 Parent No.: 2000 12 . 263		.600	PIKEVILLE TO VA. STATE LINE; US460/KY80 FROM KY-80 AT BEAVER CREEK TO EAST OF BEAVER BOTTOM (SECTION 7A) GRADE, DRAIN & INC. SRF. (2000BOP) Milepoints: From: To: Purpose and Need: RELIABILITY / RELOCATION(O)	FUNDINGPHASEYEARAMOUNAPDC2009\$39,520,0Total\$39,520,0
PIKE	2000 12 . 263 Parent No.: 1998 12 . 263		2.700	PIKEVILLE TO VA. STATE LINE; US460/KY80 FROM BEAVER CREEK NEAR FLAT FORK TO VIRGINIA STATE LINE (SECTION 8). Milepoints: From: To: Purpose and Need: RELIABILITY / RELOCATION(O)	FUNDINGPHASEYEARAMOUNAPDC2009\$40,000,0Total\$40,000,0
РІКЕ	2000 12 . 263 Parent No.: 2000 12 . 263		2.700	PIKEVILLE TO VA. STATE LINE; US460/KY80 FROM BEAVER CREEK NEAR FLAT FORK TO VIRGINIA STATE LINE (SECTION 8). (ADDITIONAL FUNDING FOR C PHASE) Milepoints: From: To: Purpose and Need: RELIABILITY / PREFINANCD CONVRSN(O)	FUNDINGPHASEYEARAMOUNAPDC2010\$22,400,0Total\$22,400,0

COUNTY	ITEM NO). & PARENT NO.	ROUTE	LENGTH	DESCRIPTION	FU	ND-SCHEDU	JLING INFORMA	TION
PIKE	2000 1	2 _ 263.89	US-460	4.500	PIKEVILLE TO VA. STATE LINE; US460/KY80 FROM KY-80 AT BEAVER CREEK TO VIRGINIA STATE LINE (SURFACING FOR SECTIONS 7A, 7B, 8 & 9V) (2000BOP)	FUNDING	PHASE	YEAR	AMOUNT
		arent No.: 2 _ 263.80			Milepoints: From: To:	APD	С	2011	\$12,870,000
	2000 1	2 205.00			Purpose and Need: RELIABILITY / SURFACE(O)		Tota	1	\$12,870,000
PIKE	1998 1	2 _ 263.90	US-460	.500	PIKEVILLE TO VA. STATE LINE; US460/KY80 IN VIRGINIA FROM VIRGINIA STATE	FUNDING	PHASE	YEAR	AMOUNT
		arent No.:			LINE TO BREAKS INTERSTATE PARK (SECTION 9V). (KYTC SHARE) (GRADE & DRAIN ONLY)	APD	R	2008	\$1,580,000
	1998 1	2 _ 263.24			Milepoints: From: To:	APD	U	2008	\$520,000
					Purpose and Need: RELIABILITY / RELOCATION(O)	APD	С	2010	\$9,000,000
							Tota	1	\$11,100,000
PIKE	2000 1	2 _ 276.00	-		CONSTRUCT BRIDGE AT POTTER FLATS NEAR ELKHORN CITY	FUNDING	PHASE	YEAR	AMOUNT
		arent No.:			Milepoints: From: To:	SP	R	2010	\$120,000
	2000 1	2 . 276.00			Purpose and Need: RELIABILITY / NEW ROUTE(O)	SP	U	2010	\$60,000
							Tota	1	\$180,000
PIKE	1998 1	2 _ 281.00	KY-194	.700	CURVE REVISION AND PASSING LANES ON KY-194 NEAR DESKINS BRANCH	FUNDING	PHASE	YEAR	AMOUNT
		arent No.:			(08CCR) Milansinta Example 2 Tay 22	SPB	R	2009	\$830,000
	1998 1	2 . 281.00			Milepoints: From:21.3 To: 22 Purpose and Need: SAFETY / SAFETY(P)	SPB	U	2009	\$330,000
					•	SP	С	2012	\$4,950,000
							Tota	1	\$6,110,000
PIKE	2002 1	2 _ 298.20	KY-199	.200	KY-199 SPOT IMPROVEMENT (PRIORITY 1); RECONSTRUCT CULVERT @ ATKINS	FUNDING	PHASE	YEAR	AMOUNT
	Р	arent No.:			BRANCH AND IMPROVE SITE DISTANCE @ RUNYON SCHOOL. (2002BOPC) Milepoints: From:7.1 To: 7.3	SP	С	2010	\$630,000
	1996 1	2 . 298.00			Purpose and Need: RELIABILITY / RECONSTRUCTION(O)		Tota	1	\$630,000
PIKE	2002 1	2 200 20	KY-199	1.400	KY-199 SPOT IMPROVEMENT (PRIORITY 3); IMPROVE INTERSECTION WITH KY-	FUNDING	PHASE	YEAR	AMOUNT
TIKE		2 _ 298.30 arent No.:		1100	1056 AND RELOCATE PORTIONS OF KY-199 ALONG OLD NORFOLK SOUTHERN	SPB	R	2009	\$1,450,000
		2 . 298.00			RAILROAD BED @ MCANDREWS. (2002BOPC) (08CCR) Milepoints: From:7.9 To: 9.3	SPB	K U	2009	\$1,450,000
					Purpose and Need: RELIABILITY / RECONSTRUCTION(O)	SP	c	2003	\$6,440,000
							Tota		\$8,600,000
PIKE	2002 1	2 _ 298.40	KY-199	1.000	KY-199 SPOT IMPROVEMENT (PRIORITY 2); RELOCATE PORTIONS OF KY-199	FUNDING	PHASE	YEAR	AMOUNT
TIME		2 _ 298.40 arent No.:		21000	ALONG OLD NORFOLK SOUTHERN RAILROAD BED @ STONE. (2002BOPC)(08CCR)	SP	С	2010	\$3,380,000
		2 <u>298.00</u>			Milepoints: From:9.5 To: 10.5 Purpose and Need: RELIABILITY / RECONSTRUCTION(O)	5r	C Tota		\$3,380,000
PIKE	2002 1	2 _ 1070.00	KY-80	.100	REPLACE BRIDGE OVER CSX RR & RUSSELL FORK (B137) 0.4MI S OF JCT. KY-197. (SR=33.8)	FUNDING	PHASE	YEAR	AMOUNT
		arent No.:			(SK=33.5) Milepoints: From:3.598 To: 3.739	BRO	С	2009	\$6,710,000
	2002 1	2 . 1070.00			Purpose and Need: RELIABILITY / BRIDGE REPLACEMENT(P)		Tota	1	\$6,710,000

Page: 118

COUNTY	ITEM N	IO. & PARENT NO.	ROUTE	LENGTH	DESCRIPTION	F	UND-SCHEDU	LING INFORM	ATION
PIKE	2004	12 _ 1076.00	KY-199	.100	REPLACE BRIDGE AND APPROACHES ON KY-199 OVER POND CREEK (B33). (SR=46.8)	FUNDING	PHASE	YEAR	AMOUNT
		Parent No.:			Milepoints: From:8.633 To: 8.643	BRO	R	2008	\$530,000
	2004	12 . 1076.00			Purpose and Need: RELIABILITY / BRIDGE REPLACEMENT(P)	BRO	U	2008	\$260,000
						BRO	С	2009	\$960,000
							Tota	1	\$1,750,000
PIKE	2004	12 1090.00	KY-199	.100	REPLACE BRIDGE AND APPROACHES ON KY-199 OVER POND CREEK (B34).	FUNDING	PHASE	YEAR	AMOUNT
FIKE	2004	12 _ 1089.00 Parent No.:	RI -1 <i>))</i>	.100	(SR=20.5)				
	2004	12 _ 1089.00			Milepoints: From:8.199 To: 8.207	BRO	R	2008	\$110,000
	2004	12 _ 1009.00			Purpose and Need: RELIABILITY / BRIDGE REPLACEMENT(P)	BRO	U	2008	\$130,000
						BRO	С	2009	\$570,000
							Tota	1	\$810,000
PIKE	2004	12 _ 1090.00	CR-1291	.100	REPLACE BRIDGE AND APPROACHES ON LONG BRANCH ROAD OVER ISLAND	FUNDING	PHASE	YEAR	AMOUNT
		Parent No.:			CREEK (C64) 0.1 MILE SOUTH JCT. KY-3416 NEAR PIGEON. (SR=3.0) Milepoints: From:.042 To: .05	BRZ	R	2008	\$80,000
	2004	12 . 1090.00			Milepoints: From:.042 To:.05 Purpose and Need: RELIABILITY / BRIDGE REPLACEMENT(P)	BRZ	U	2008	\$160,000
						BRZ	c	2010	\$650,000
						DAL			
							Tota	1	\$890,000
PIKE	2008	12 _ 1098.00	CR-1584	.100	RATTLESNAKE BRANCH ROAD; REPLACE BRIDGE AND APPROACHES OVER	FUNDING	PHASE	YEAR	AMOUNT
		Parent No.:			JOHNS CREEK (C152) 0.05 MILE NE OF KY-632. (SR=7.4) Milepoints: From:.056 To:.064	BRZ	D	2011	\$225,000
	2008	12 _ 1098.00			Purpose and Need: SAFETY / BRIDGE REPLACEMENT(P)	BRZ	R	2013	\$100,000
					•	BRZ	U	2013	\$200,000
						BRZ	С	2014	\$625,000
							Tota	1	\$1,150,000
PIKE	1998	12 _ 4089.00	CR-1103	.100	BLUE HEAD BRANCH ROAD, BRIDGE AND APPROACHES OVER ELKHORN CREEK (C45) (OFF NHS) (FD04) (2000BOP)	FUNDING	PHASE	YEAR	AMOUNT
		Parent No.:			Milepoints: From:.01 To:.019	SP	С	2010	\$210,000
	2006	99 . 335.01			Purpose and Need: RELIABILITY / BRIDGE REPLACEMENT(P)		Tota	1	\$210,000
			KY-1056						
PIKE	2006	12 _ 4305.00	KY-1050		GUARDRAIL REPLACEMENT ON KY 1056 FROM HATFIELD BRANCH CULVERT EXTENDING EAST TO 0.11 MILE WEST OF RIVER ROAD. (2006BOPC)	FUNDING		YEAR	AMOUNT
	2006	Parent No.:			Milepoints: From:7.609 To: 11.3	SP	С	2010	\$370,000
	2006	99 . 375.01			Purpose and Need: SAFETY / GUARDRAIL REPLCMNT(P)		Tota	1	\$370,000
РІКЕ	2002	12 _ 5011.00	US-460	2.000	CORRECT EMBANKMENT FAILURE ON US-460 FROM 1.4 MILES WEST OF KY-195	FUNDING	PHASE	YEAR	AMOUNT
	2002	Parent No.:			(MP 8.00) TO BLAIR ADKINS ROAD (MP 10.00). (2002BOP)				
	1998	99 _ 5006.00			Milepoints: From:8 To: 10	SP	С	2010	\$2,400,000
					Purpose and Need: RELIABILITY / LANDSLIDE REPAIR(P)		Tota	1	\$2,400,000
PIKE	2002	12 _ 8101.00	KY-3419	.100	REPLACEMENT OF BRIDGE ON KY-3419 OVER SMITH FORK AT THE	FUNDING	PHASE	YEAR	AMOUNT
		Parent No.:			INTERSECTION OF KY-632. (02CCN)(06CCN) (08CCR)	SPB	D	2009	\$320,000
	2002	12 . 8101.00			Milepoints: From:4.67 To: 4.71 Purpose and Need: RELIABILITY / BRIDGE REPLACEMENT(P)	SPB	R	2009	\$170,000
					I II POST ANU ATCU, KELIADILII I / DKIDGE KEFLAUENILVI(F)	SPB	K U	2009	\$170,000
						SPB	C C	2009	\$170,000
						51 B			
							Tota	1	\$1,450,000

COUNTY	ITEM N	NO. & PARENT NO.	ROUTE	LENGTI	H DESCRIPTION	FU	JND-SCHEDI	JLING INFORMA	TION
PIKE	2008	12 _ 8500.00	KY-3218		IMPROVE AIRPORT ACCESS ROAD FROM KY-2061. (08CCN)	FUNDING		YEAR	AMOU
	2008	Parent No.: 12 _ 8500.00			Milepoints: From:0 To:.713 Purpose and Need: RELIABILITY / SURFACE(O)	SPB	C Tota	2009 I	\$4,000 \$4,000,
PIKE	2008	12 _ 8501.00	CS-1192		THOMPSON ROAD WIDENING PROJECT FROM US-23 TO NEAR THE US-119 CONNECTOR. (WORK TO BE PERFORMED BY THE CITY OF PIKEVILLE AS PER	FUNDING	PHASE	YEAR	AMOU
		Parent No.:			AGREEMENT) (SUPPLEMENTAL FUNDING FOR PROJECT 12-143). (08CCN)	SPB	С	2009	\$556
	2008	12 . 8501.00			Milepoints: From:0 To: .793 Purpose and Need: RELIABILITY / RECONSTRUCTION(O)		Tota	1	\$556
POWELL	2004	10 _ 138.00	KY-9000		CONSTRUCT WESTBOUND ACCESS TO MOUNTAIN PARKWAY FROM EXIT 18 (KY	FUNDING	PHASE	YEAR	AMOU
		Parent No.:			1057), POWELL COUNTY. (2005HPP-KY121)	HPP	R	2008	\$150
	2004	10 . 138.00			Milepoints: From: 18.4 To: 18.5	HPP	U	2008	\$250
					Purpose and Need: RELIABILITY / NEW INTERCHANGE(O)	HPP	С	2009	\$1,072
							Tota	1	\$1,472
OWELL	2008	10 _ 1085.00	KY-11	.100	REPLACE BRIDGE AND APPROACHES ON KY-11 OVER MIDDLE FORK OF RED RIVER (B39) SE OF BERT T COMBS MOUNTAIN PARKWAY UNDERPASS. (SR=15.7)	FUNDING	PHASE	YEAR	AMO
		Parent No.:			Milepoints: From:4.108 To: 4.12	BRO	D	2010	\$9
	2008	10 _ 1085.00			Purpose and Need: SAFETY / BRIDGE REPLACEMENT(P)	BRO	R	2012	\$5
						BRO	U	2012	\$8
						BRO	С	2013	\$26
							Tota	1	\$483
POWELL	2008	10 _ 8500.00	KY-9000		CONSTRUCT WESTBOUND ACCESS TO MOUNTAIN PARKWAY FROM EXIT 18 (KY-	FUNDING	PHASE	YEAR	AMOU
		Parent No.:			1057). (2005HPP-KY121) (08CCN) Milepoints: From:18.4 To: 18.5	NHG	R	2009	\$1
	2008	10 . 8500.00			Purpose and Need: RELIABILITY / NEW INTERCHANGE(O)	NHG	U	2009	\$20
						NHG	С	2009	\$1,62
							Tota	1	\$1,659
PULASKI	2004	08 _ 59.01	I-66	25.000	CONSTRUCT NORTHERN BYPASS OF SOMERSET, KY AND 1-66 FROM THE	FUNDING	PHASE	YEAR	AMO
AUREL		Parent No.:			CUMBERLAND PARKWAY WEST OF SOMERSET, KENTUCKY TO I-75 SOUTH OF LONDON, KENTUCKY. (2005HPP-KY133)	HPP	С	2008	\$50
	2004	08 _ 59.01			Milepoints: From: To:		Tota	1	\$500
					Milepoints: From: To:				
					Purpose and Need: DEFINED BY CONGRESS / NEW ROUTE(O)				
ULASKI	2004	08 _ 59.11	I-66	25.000	I-66 SOMERSET TO LONDON. (2006KYD)	FUNDING	PHASE	YEAR	AMO
AUREL		Parent No.:			Milepoints: From: To:	KYD	С	2008	\$2,00
	2004	08 . 59.11			Milepoints: From: To: Purpose and Need: RELIABILITY / PE & ENVIRONMENTAL(O)		Tota	1	\$2,000
PULASKI	2004	08 _ 59.21	I-66	10.000	I-66 NORTHERN BYPASS AROUND SOMERSET. (2006KYD)	FUNDING	PHASE	YEAR	AMO
	200.	Parent No.:			Milepoints: From: To:	KYD	C	2008	\$2,000
	2004	08 . 59.21			Purpose and Need: RELIABILITY / NEW ROUTE(O)	KID .			\$2,000
							Tota	1	

COUNTY	ITEM NO. & PARENT NO.	ROUTE	LENGT	H DESCRIPTION	FU	JND-SCHEDU	ULING INFORMA	TION
PULASKI	2006 08 . 100.00 Parent No.: 2006 99 . 376.00	KY-39	.100	SAFETY IMPROVEMENT ON KY 39 APPROX. 3.0 MILES NORTH NCL OF SOMERSET INCLUDING PAVEMENT AND SHOULDER WIDENING, RUMBLE STRIPS AND DITCH RECONSTRUCTION. (2006BOPC) Milepoints: From:3.45 To: 3.55 Purpose and Need: SAFETY / SAFETY(P)	FUNDING SP	PHASE C Tota	YEAR 2010 al	AMOUNT \$80,000 \$80,000
PULASKI	2006 08 . 121.00 Parent No.: 2006 08 . 121.00	KY-196	.500	HORIZONTAL AND VERTICAL REALIGNMENT OF KY-196 AT WHITE OAK CREEK FROM 1.0 MILE E OF WARNER ROAD TO 0.3 MILE W OF SIEVERS ROAD. Milepoints: From:7.7 To: 8.2 Purpose and Need: SAFETY / SAFETY(P)	FUNDING SP SP SP	PHASE R U C Tota	YEAR 2010 2010 2011	AMOUNT \$60,000 \$180,000 \$820,000 \$1,060,000
PULASKI	2004 08 . 123.03 Parent No.: 2004 08 . 123.03	-		SOMERSET DOWNTOWN REVITALIZATION PROJECT, KENTUCKY. (05KYD-KY100) Milepoints: From: To: Purpose and Need: RELIABILITY / TRANSP ENHANCEMENT(P)	FUNDING KYD	PHASE C Tota	YEAR 2008 1l	AMOUNT \$984,000 \$984,000
PULASKI	2004 08 . 123.04 Parent No.: 2004 08 . 123.04	-		SOMERSET DOWNTOWN REVITALIZATION PROJECT, KENTUCKY. (2006KYD) Milepoints: From: To: Purpose and Need: RELIABILITY / TRANSP ENHANCEMENT(P)	FUNDING KYD	PHASE C Tota	YEAR 2008 al	AMOUNT \$792,000 \$792,000
PULASKI	2006 08 . 147.00 Parent No.: 2006 99 . 376.01	US-27	.900	MEDIAN SAFETY IMPROVEMENTS WITH LEFT-TURN LANES ON US-27 FROM 0.05 MILE NORTH OF LOST LODGE ROAD TO BOAT DOCK ROAD. (2006BOPC) Milepoints: From:10.43 To: 11.374 Purpose and Need: SAFETY / SAFETY-HAZARD ELIM(P)	FUNDING SP	PHASE C Tota	YEAR 2010	AMOUNI \$470,00 \$470,000
PULASKI	2004 08 . 1042.00 Parent No.: 2004 08 . 1042.00	KY-1677	.100	REPLACE BRIDGE AND APPROACHES ON KY-1677 OVER SINKING VALLEY CREEK (B23). (SR=11.5) Milepoints: From:5.007 To: 5.017 Purpose and Need: RELIABILITY / BRIDGE REPLACEMENT(P)	FUNDING BRX BRX BRX	PHASE R U C Tota	YEAR 2008 2008 2010	AMOUNT \$270,00 \$160,00 \$680,00 \$1,110,000
PULASKI	2006 08 2007.00 Parent No.: 2006 99 278.14	KY-80	6.540	SOMERSET-LONDON ROAD (KY 80) WESTBOUND LANES ONLY, FROM KY 80 BYPASS(MP 21.579) TO KY 461(MP 28.119). (2006BOPC) Milepoints: From:21.579 To: 28.119 Purpose and Need: RELIABILITY / PAVEMENT REHAB-PRI(P)	FUNDING SP	PHASE C Tota	YEAR 2010 al	AMOUNT \$1,050,000 \$1,050,000
PULASKI	1998 08 . 5003.00 Parent No.: 1998 08 . 5003.00	US-27	.400	CORRECT ROCKFALL HAZARD @ MP 4.7 TO 5.05 (BOTH SIDES OF ROADWAY) Milepoints: From:4.7 To: 5.05 Purpose and Need: SAFETY / ROCKFALL MITIGTN(P)	FUNDING SP	PHASE C Tota	YEAR 2010 al	AMOUNT \$2,810,000 \$2,810,000
PULASKI	1998 08 . 5004.00 Parent No.: 1998 08 . 5004.00	LN-9008	.200	CORRECT ROCKFALL HAZARD @ MP 84.6 TO 84.8 (BOTH SIDES OF ROADWAY) Milepoints: From:84.6 To: 84.8 Purpose and Need: SAFETY / ROCKFALL MITIGTN(P)	FUNDING SP	PHASE C Tota	YEAR 2010 Il	AMOUNT \$3,790,000 \$3,790,000

COUNTY	ITEM	NO. & PARENT NO.	ROUTE	LENGTI	I DESCRIPTION	FI	JND-SCHEDU	JLING INFORM	ATION
ROBERTSON	2008 2008	06 _ 8505.00 Parent No.: 06 _ 8505.00	KY-616		KY-616 FROM 0.6 MILES NORTH OF US-62 AT MP 7.1 TO MP 7.3 RECONSTRUCT CURVE, HORIZONTAL AND VERTICAL REALIGNMENT, AND IMPROVE SIGHT DISTANCE. (SUPPLEMENTAL FUNDING TO ALREADY AUTHORIZED PROJECT). (08CCN) Milepoints: From:7.1 To: 7.3	FUNDING SPB	PHASE C Tota	YEAR 2009 1	AMOUNT \$475,000 \$475,000
ROBERTSON	2008 2008	06 _ 8506.00 Parent No.: 06 _ 8506.00	KY-616		Purpose and Need: SAFETY / SAFETY-HAZARD ELIM(P) SCOPING STUDY FOR SPOT IMPROVEMENTS ON ENTIRE LENGTHS OF KY-616 AND KY-617 IN ROBERTSON COUNTY. (08CCN) Milepoints: From: To: Purpose and Need: RELIABILITY / DESIGN ENGINEERING(O)	FUNDING	PHASE D Tota	YEAR 2009 I	AMOUNT \$200,000 \$200,000
ROBERTSON	2008 2008	06 _ 8507.00 Parent No.: 06 _ 8507.00	US-62		SCOPING STUDY FOR SPOT IMPROVEMENTS ON US-62 EAST TO MASON COUNTY LINE AND US-62 WEST TO THE HARRISON COUNTY LINE. (08CCN) Milepoints: From: To: Purpose and Need: RELIABILITY / DESIGN ENGINEERING(O)	FUNDING	PHASE D Tota	YEAR 2010 I	AMOUNT \$300,000 \$300,000
ROCKCASTLE	2004 2004	08 _ 6.02 Parent No.: 08 _ 6.02	I-75	4.500	I-75 IN ROCKCASTLE COUNTY, KENTUCKY (MILEPOINT 64.5 TO MILEPOINT 69.0), 4.5 MILES. (04KYD-KY070) Milepoints: From:64.5 To: 69 Purpose and Need: RELIABILITY / MAJOR WIDENING(O)	FUNDING KYD	PHASE C Tota	YEAR 2008 I	AMOUNT \$1,500,000 \$1,500,000
ROCKCASTLE	2004 2004	08 _ 6.03 Parent No.: 08 _ 6.03	I-75	13.250	I-75 IN ROCKCASTLE COUNTY, KENTUCKY. (05KYD) Milepoints: From:55.745 To: 69 Purpose and Need: RELIABILITY / MAJOR WIDENING(O)	FUNDING KYD	PHASE C Tota	YEAR 2008	AMOUNT \$855,000 \$855,000
ROCKCASTLE	1998 1998	08 _ 163.10 Parent No.: 08 _ 163.10	US-150	6.000	STANFORD TO MT. VERNON ROAD; RECONSTRUCT US150 FROM BRODHEAD TO KY461 @ MT. VERNON (PE & ENVIR. UNDER 8-244.50)(FUNDING SWAP WITH 8- 163.00 AS SHOWN IN 2006SYP) (08CCR) Milepoints: From: To: Purpose and Need: RELIABILITY / RECONSTRUCTION(O)	FUNDING	PHASE C Tota	YEAR 2009 I	AMOUNT \$25,740,000 \$25,740,000
ROCKCASTLE	2004 2004	08 _ 1043.00 Parent No.: 08 _ 1043.00	KY-1786	.100	REPLACE BRIDGE AND APPROACHES ON KY-1786 OVER ROUNDSTONE CREEK (B49). (SR=12.4) Milepoints: From:.142 To: .148 Purpose and Need: RELIABILITY / BRIDGE REPLACEMENT(P)	FUNDING BRX BRX BRX	PHASE R U C Tota	YEAR 2009 2009 2010	AMOUNT \$230,000 \$170,000 \$510,000 \$910,000
ROCKCASTLE	2006 2006	08 _ 2800.00 Parent No.: 99 _ 374.01	I-75	10.000	INSTALL MEDIAN CABLE GUARDRAIL ON I-75 FROM END OF BARRIER WALL NORTH OF SAND HILL ROAD UNDERPASS (MP 55.368) TO LEGAL TURN AROUND (U-TURN AT MP 64.500). (2006BOPC) (08CCN) Milepoints: From:55.368 T0: 64.5 Purpose and Need: SAFETY / SAFETY(P)	FUNDING	PHASE C Tota	YEAR 2010 I	AMOUNT \$1,300,000 \$1,300,000
ROCKCASTLE	2002 1998	08 5009.00 Parent No.: 99 5006.00	KY-1329	6.000	LANDSLIDE REPAIR ON KY-1329 FROM LUNER ROAD AT THE LAUREL COUNTY LINE, NORTHEAST TO JCT. US-25. (2002BOPC) Milepoints: From:0 To: 5.599 Purpose and Need: RELIABILITY / LANDSLIDE REPAIR(P)	FUNDING SP SP SP	PHASE R U C Tota	YEAR 2010 2010 2011	AMOUNT \$60,000 \$60,000 \$870,000 \$990,000

FY - 2008 THRU FY - 2014

					FY - 2008 THRU FY - 2014				
COUNTY	ITEM	NO. & PARENT NO.	ROUTE	LENGT	H DESCRIPTION	FU	JND-SCHEDU	JLING INFORM	ATION
ROCKCASTLE	2008	08 _ 8501.00	I-75		ERECT SAFETY CABLE MEDIAN GUARDRAILS AT VARIOUS POINTS FROM SOUTHERN ROCKCASTLE COUNTY TO THE TENNESSEE STATE LINE. (08CCN)	FUNDING	PHASE	YEAR	AMOUN
		Parent No.:			Milepoints: From: To:	IMG	С	2010	\$1,587,00
	2008	08 _ 8501.00			Purpose and Need: SAFETY / SAFETY(P)		Tota	1	\$1,587,00
ROCKCASTLE	2008	08 _ 8503.00	US-150		PROVIDE FUNDS TO THE ROCKCASTLE COUNTY FISCAL COURT FOR THE	FUNDING	PHASE	YEAR	AMOUN
		Parent No.:			CONSTRUCTION OF A NEW ACCESS ROAD, LIGHTING, AND DRAINAGE FOR THE INDUSTRIAL PARK ON US-150. (08CCN)	SPB	С	2009	\$1,300,00
	2008	08 . 8503.00			Milepoints: From: To:		Tota	1	\$1,300,00
					Purpose and Need: RELIABILITY / NEW ROUTE(O)				\$1,500,00
ROCKCASTLE	2008	08 _ 8507.00	US-25		CONSTRUCT A TURN LANE, PURCHASE RIGHT-OF-WAY, AND INSTALL A TURN SIGNAL AT THE INTERSECTION OF US-25 (RICHMOND STREET) WITH SCHOOL	FUNDING	PHASE	YEAR	AMOUN
		Parent No.:			STREET AND NEWCOMB STREET. (PAID TO THE CITY OF MT. VERNON). (08CCN)	SPB	С	2009	\$200,00
		-			Milepoints: From:14.25 To: 14.35 Purpose and Need: SAFETY / SAFETY(P)		Tota	1	\$200,00
ROWAN	2006	09 _ 192.00	KY-32		KY-32 FROM KY-504 NEAR ELLIOTTVILLE TO KY-7 NEAR NEWFOUNDLAND.	FUNDING	PHASE	YEAR	AMOUNT
ELLIOTT	2000	Parent No.:			(06CCR) (08CCR)	STP	D	2010	\$3,800,00
	2006	09 _ 192.00			Milepoints: From:16.619 To: 21.636 Milepoints: From:0 To: 8.656	STP	R	2010	\$4,800,00
					Milepoints: From:0 To: 8.656 Purpose and Need: RELIABILITY / RECONSTRUCTION(O)	SP	U	2011	\$3,250.00
						SP	c	2014	\$22,000,00
							Tota	1	\$33,850,00
ROWAN	2006	09 . 197.00	CS-1088	.250	IMPROVE ACCESS TO THE ST. CLAIRE MEDICAL CENTER IN MOREHEAD BY RELOCATING THE EXISTING SECOND ST./KY-32 INTERSECTION TO ALIGN WITH	FUNDING	PHASE	YEAR	AMOUNT
		Parent No.:			WEST SUN ST. AND CONTINUING EAST 0.25 MILE TOWARD REAR LYONS AVE.	SP	R	2010	\$1,050,00
	2006	99 . 339.04			(2006BOPC) Milepoints: From:0 To: .25	SP	U	2010	\$630,00
					Purpose and Need: SAFETY / SAFETY(P)	SP	С	2010	\$1,300,00
							Tota	1	\$2,980,00
ROWAN	2000	09 _ 301.10	-	3.200	NEW ROUTE FROM US-60/KY-32 EAST OF MOREHEAD TO I-64 INCLUDING A NEW INTERCHANGE. (98CCN)(08CCR)	FUNDING	PHASE	YEAR	AMOUNT
		Parent No.:			Milepoints: From: To:	SP	R	2010	\$2,940,00
	1996	09 _ 301.00			Purpose and Need: RELIABILITY / NEW ROUTE(O)	SP	U	2010	\$1,280,00
							Tota	1	\$4,220,000
ROWAN	2004	09 . 1061.00	US-60	.100	REPLACE BRIDGE AND APPROACHES ON US-60 OVER HAYS BRANCH (B06).	FUNDING	PHASE	YEAR	AMOUNT
		Parent No.:			(SR=13.3) Milepoints: From:14.918 To: 14.925	BRO	R	2008	\$690,00
	2004	09 . 1061.00			Purpose and Need: RELIABILITY / BRIDGE REPLACEMENT(P)	BRO	U	2008	\$150,00
						BRO	С	2009	\$440,00
							Tota	1	\$1,280,000
ROWAN	2002	09 _ 5012.00	KY-211	1.200	LANDSLIDE REPAIR ON KY-211 FROM THE NORTH BANK OF LICKING RIVER,	FUNDING	PHASE	YEAR	AMOUNT
		Parent No.:			NORTHWEST TO THE FLEMING COUNTY LINE. (2002BOPC)	SP	D	2010	\$80,00
	1998	99 _ 5006.00			Milepoints: From:0 To: 1.217 Purpose and Need: RELIABILITY / LANDSLIDE REPAIR(P)	SP	R	2010	\$60,00
						SP	U	2011	\$30,00
						SP	С	2012	\$2,250,00
							Tota	ı	\$2,420,00
									φ_,0,00

FY - 2008 THRU FY - 2014

COUNTY	ITEM	NO. & PARENT NO.	ROUTE	LENGTH	I DESCRIPTION	FI	IND-SCHED!	JLING INFORM	MATION
	I I ENI	NO. & FARENT NO.	ROUIE	LENGII	DESCRIPTION	FC	ND-SCIIED(
ROWAN	1998	09 _ 7030.00	KY-519	2.000	WIDEN KY-519 FROM THE INTERSECTION OF KY-801 AND EXTENDING 2.0 MILES NORTH. (98CCN) (08CCR)	FUNDING		YEAR	AMOUNT
	1998	Parent No.: 09 _ 7030.00			Milepoints: From:2.464 To: 4.464	SPB	R	2009	\$770,000
	1330	09 . 7030.00			Purpose and Need: RELIABILITY / MINOR WIDENING(O)	SPB	U	2009	\$110,000
						SP	С	2011	\$7,580,000
							Tota	d	\$8,460,000
ROWAN	2008	09 _ 8401.00	US-60	1.100	RECONSTRUCT US 60 FROM WEST OF GLENWOOD HOLLOW ROAD TO EAST OF KY 3296. THE PROJECT SHALL INCLUDE 12' LANES, WIDE PAVED SHOULDERS,	FUNDING	PHASE	YEAR	AMOUNT
		Parent No.:			UNOBSTRUCTED CLEAR ZONES, FLATTER VERTICAL GRADES, AND GENTLY	SP	D	2010	\$500,000
	2008	09 _ 8401.00			HORIZONTAL CURVES. (08CCN)	SP	R	2011	\$750,000
					Milepoints: From:16 To: 17.112 Purpose and Need: SAFETY / SAFETY(P)	SP	U	2011	\$700,000
						SP	С	2012	\$5,500,000
							Tota	d	\$7,450,000
ROWAN	2008	09 _ 8406.00	KY-377	15.300	RECONSTRUCT KY-377 FROM KY-32 TO THE LEWIS COUNTY LINE TO IMPROVE	FUNDING	PHASE	YEAR	AMOUNT
		Parent No.:			SAFETY, CAPACITY, EFFICIENCY, AND HIGHWAY SYSTEMS CONNECTIVITY IN DEEDA DATION OF A NEW INTERCHANCE ON L (A AT MD 2.1. (DECOD)	SPB	Р	2009	\$243,330
	2008	09 _ 8406.00			PREPARATION OF A NEW INTERCHANGE ON I-64 AT MP 3.1. (08CCN) Milepoints: From:0 To: 15.339	SPB	D	2009	\$1,216,650
					Purpose and Need: RELIABILITY / RECONSTRUCTION(O)	SP	R	2010	\$4,428,600
						SP	U	2011	\$2,631,800
							Tota		\$8,520,380
ROWAN	2008	09 _ 8502.00	KY-801		AIRPORT ROAD ACCESS FROM KY-801. (08CCN)	FUNDING	PHASE	YEAR	AMOUNT
		Parent No.:			Milepoints: From: To:	SPB	D	2009	\$150,000
	2008	09 _ 8502.00			Purpose and Need: RELIABILITY / SURFACE(O)	SPB	С	2009	\$1,850,000
							Tota	d	\$2,000,000
			US-127	3.300		FUNDING	DUACE	VE + D	
RUSSELL	2000	08 _ 108.00	08-127	3.300	US127 FROM KY-55 NEAR FREEDOM TO THE JAMESTOWN BYPASS. (PHASE II DESIGN ONLY. PHASE I DESIGN SHOWN UNDER 8-115.00) (00CCR) (08CCR)	FUNDING	PHASE	YEAR	AMOUNT
	2000	Parent No.: 08 _ 108.00			Milepoints: From:8.129 To: 11.573	SPB	R	2009	\$2,630,000
	2000	08 _ 108.00			Purpose and Need: RELIABILITY / RECONSTRUCTION(O)	SPB	U	2009	\$1,560,000
						SP	С	2011	\$19,130,000
							Tota	ıl	\$23,320,000
RUSSELL	2004	08 _ 1044.00	KY-76	.100	REPLACE BRIDGE AND APPROACHES ON KY-76 OVER COOPER CREEK (B11).	FUNDING	PHASE	YEAR	AMOUNT
		Parent No.:			(06CCR)(SR=40.3) Milanainta: Energy 7.013 Tay 7.021	BRO	R	2008	\$60,000
	2004	08 _ 1044.00			Milepoints: From:7.013 To: 7.021 Purpose and Need: RELIABILITY / BRIDGE REPLACEMENT(P)	BRO	U	2008	\$60,000
						BRO	c	2009	\$220,000
							Tota	d	\$340,000
RUSSELL	2008	08 _ 8504.00	US-127		CONSTRUCT A NEW INTERCHANGE FROM US-127 ON THE CUMBERLAND	FUNDING	PHASE	YEAR	AMOUNT
		Parent No.:			PARKWAY. (08CCN) Milepoints: From:17.7 To: 18.1	SPB	D	2009	\$250,000
	2008	08 _ 8504.00			Purpose and Need: RELIABILITY / NEW ROUTE(O)	SPB	R	2009	\$300,000
						SPB	U	2009	\$300,000
						SPB	С	2009	\$1,750,000
							Tota	վ	\$2,600,000

COUNTY	ITEM	NO. & PARENT NO.	ROUTE	LENGTH	DESCRIPTION	FUND	SCHEDU	LING INFORM	ATION
SCOTT	2004	07 _ 102.10	-	2.800	GEORGETOWN NORTHWEST BYPASS (PRIORITY SECTION); FROM US-460, EAST TO KY-32. (2004BOPC)(SEE 7-102.01 FOR "HPP" COMPONENT) (08CCR)	FUNDING P	HASE	YEAR	AMOUNT
	1007	Parent No.:			Milepoints: From: To:	SPB	R	2009	\$2,370,000
	1996	07 _ 102.01			Purpose and Need: RELIABILITY / BYPASS(O)		U	2009	\$1,980,000
						STP	С	2011	\$13,500,000
							Total		\$17,850,000
SCOTT	2004	07 _ 102.50	-	4.700	GEORGETOWN NORTHWEST BYPASS; FROM KY-32, EAST TO I-75.	FUNDING P	HASE	YEAR	AMOUNT
		Parent No.:			(04CCR)(2004BOPC)(SEE 7-102.01 FOR "HPP" COMPONENT) Milepoints: From: To:	STP	R	2011	\$4,140,000
	1996	07 _ 102.01			Purpose and Need: RELIABILITY / BYPASS(O)	STP	U	2011	\$3,360,000
						STP	С	2013	\$21,150,000
							Total		\$28,650,000
SCOTT	2006	07 _ 122.50	US-25	2.700	LEXINGTON-GEORGETOWN; RECONSTRUCT AND WIDEN US-25 FROM 1400'	FUNDING P	HASE	YEAR	AMOUNT
FAYETTE		Parent No.:			SOUTH OF IRONWORKS ROAD TO ETTER LANE IN GEORGETOWN. Milepoints: From:0 To: 1.904	SP	с	2012	\$13,090,000
	1996	07 . 122.00			Milepoints: From:21.415 To: 22.286		Total		\$13,090,000
					Purpose and Need: RELIABILITY / MAJOR WIDENING(O)				\$13,090,000
SCOTT	1996	07 _ 212.00	US-460	1.600	RECONSTRUCT US-460 FROM KY-227 AT GREAT CROSSING TO US-62 WCL OF	FUNDING P	HASE	YEAR	AMOUNT
		Parent No.:			GEORGETOWN. (04CCR) Milepoints: From:7.055 To: 8.583	SP	R	2010	\$4,080,000
	1996	07 . 212.00			Purpose and Need: RELIABILITY / RECONSTRUCTION(O)	SP	U	2010	\$1,090,000
						SP	С	2012	\$8,450,000
							Total		\$13,620,000
SCOTT	2004	07 _ 344.00	US-460	.500	RECONSTRUCT US-460 WEST OF GEORGETOWN TO ELIMINATE 'S' CURVE 0.2	FUNDING P	HASE	YEAR	AMOUNT
		Parent No.:			MILE WEST OF CANE RUN ROAD. (08CCR)	STP	R	2008	\$470,000
	2004	07 . 344.00			Milepoints: From:6 To: 6.5 Purpose and Need: SAFETY / SAFETY(P)		U	2008	\$520,000
						FS	С	2009	\$3,570,000
							Total		\$4,560,000
SCOTT	2006	07 _ 8306.00	KY-620	1.370	WIDEN/IMPROVE SHOULDERS ON KY-620. (06CCN) (08CCR)	FUNDING P	HASE	YEAR	AMOUNT
50011	2000	Parent No.:			Milepoints: From:11.26 To: 12.63		C	2009	\$1,560,000
	2006	07 . 8306.00			Purpose and Need: RELIABILITY / MAJOR WIDENING(O)	51 D	Total		\$1,560,000
SHELBY	2006	05 _ 65.31	I-64	4.300	WIDEN I-64 TO 6-LANES FROM JUST WEST OF THE EASTBOUND REST AREA TO 0.458 MILE EAST OF THE KY-55 INTERCHANGE AT WCL OF SHELBYVILLE.	FUNDING P	PHASE	YEAR	AMOUNT
	200.4	Parent No.:			(2006BOPC)	STP	С	2014	\$17,310,000
	2004	05 _ 65.20			Milepoints: From:28 To: 32.3 Purpose and Need: RELIABILITY / MAJOR WIDENING(O)		Total		\$17,310,000
SHELBY	2000	05 _ 348.01	KY-1848	1.000	5-LANE KY-1848 FROM THE I-64 INTERCHANGE TO US-60 AT SIMPSONVILLE.	FUNDING P	HASE	YEAR	AMOUNT
		Parent No.:			(02KYD)(NCPD)(2004BOPC) (08CCR)	STP	R	2010	\$2,840,000
	2000	05 . 348.00			Milepoints: From:5.054 To: 6.025 Purpose and Need: RELIABILITY / MAJOR WIDENING(O)		U	2010	\$1,560,000
					1	~ = =	Total		\$4,400,000
							Total		\$4,400,0

FY - 2008

				FY - 2008 THRU FY - 2014				
COUNTY	ITEM NO. & PAREN	r no. Route	LENGT	H DESCRIPTION	FU	JND-SCHED	ULING INFORM	ATION
SHELBY	2002 05 997 Parent No.: 1998 99 353		.600	KY395 @ 1-64, HORIZONTAL/VERTICAL REALIGNMENT & CONSTRUCT LEFT TURN LANE ON KY395 AT FLYING J, SHOULDER WIDENING (B/C=3.2) (D-CONSLT, C- CONTRACTOR) (2002BOP) Milepoints: From:8.352 To: 9 Purpose and Need: SAFETY / SAFETY-HAZARD ELIM(P)	FUNDING HES	PHASE C Tota	YEAR 2009 al	AMOUN \$920,00 \$920,00
SHELBY	2002 05 . 104 Parent No.: 2002 05 . 104		.100	REPLACE BRIDGE OVER CLEAR CREEK (C47) 0.1MI N OF WASHINGTON STREET/US-60W. (SR=17.7) Milepoints: From:.395 To:.413 Purpose and Need: RELIABILITY / BRIDGE REPLACEMENT(P)	FUNDING BRX	PHASE C Tota	YEAR 2008 al	AMOUN \$940,00 \$940,00
SHELBY	2008 05 . 105 Parent No.: 2008 05 . 105.		.100	REPLACE BRIDGE AND APPROACHES OVER JUNKINS RUN 0.765 MILE EAST OF WEBB ROAD (B27) (SR=21.9). Milepoints: From:6.23 To: 6.234 Purpose and Need: SAFETY / BRIDGE REPLACEMENT(P)	FUNDING BRX	PHASE D Tota	YEAR 2013 al	AMOUN \$150,00 \$150,00
SHELBY	2008 05 . 851 Parent No.: 08 . 851			SCOPING STUDY TO WIDEN KY-53 TO FOUR LANES FROM I-64 TO US-60. (08CCN) Milepoints: From:6.064 To: 8.006 Purpose and Need: RELIABILITY / DESIGN ENGINEERING(O)	FUNDING	PHASE D Tota	YEAR 2010 al	AMOUN \$1,000,00 \$1,000,00
SIMPSON	2004 03 . 8. Parent No.: 1996 03 . 8.		1.981	US-31W SECTION 1: FROM TENNESSEE STATE LINE TO SOUTH OF I-65 INTERCHANGE. (04CCR) (08CCR) Milepoints: From:0 To: 1.981 Purpose and Need: RELIABILITY / MAJOR WIDENING(O)	FUNDING STP STP SP	PHASE R U C Tota	YEAR 2010 2010 2012 al	AMOUN \$1,550,0 \$1,860,0 \$8,190,0 \$11,600,00
SIMPSON	2004 03 . 8. Parent No.: 1996 03 . 8.		2.600	US-31W SECTION 3: FROM NORTH OF I-65 INTERCHANGE TO KY-1008 AT FRANKLIN. (04CCR) (08CCR) Milepoints: From:2.732 To: 5.273 Purpose and Need: RELIABILITY / MAJOR WIDENING(O)	FUNDING	PHASE C Tota	YEAR 2011 al	AMOUN \$10,470,0 \$10,470,0
SIMPSON	2000 03 . 15 Parent No.: 2000 03 . 15.		.100	ADD RESTROOM FACILITY TO I-65 WEIGH STATION IN SIMPSON COUNTY (DESIGN AUTHORIZED UNDER ITEM NO. 99-44.00) Milepoints: From:0 To: .7 Purpose and Need: RELIABILITY / WEIGH STA REHAB(P)	FUNDING	PHASE C Tota	YEAR 2009 al	AMOUN \$500,0 \$500,00
SIMPSON	2000 03 _ 106 Parent No.: 2000 03 _ 106		2.800	FRANKLIN NORTHWEST BYPASS; EXTEND KY-1008 FROM US-31W TO KY-100 WEST. (2002BOPP) Milepoints: From: To: Purpose and Need: RELIABILITY / PHASE I DESIGN(O)	FUNDING	PHASE D Tota	YEAR 2010 al	AMOUN \$400,0 \$400,00
SIMPSON	2006 03 . 124 Parent No.: 2006 03 . 124		1.340	WIDEN KY-100 FROM I-65 TO RV PARK. Milepoints: From:12.191 To: 13.534 Purpose and Need: RELIABILITY / MAJOR WIDENING(O)	FUNDING SP SP SP	PHASE R U C	YEAR 2010 2010 2012	AMOUN \$3,150,00 \$2,600,00 \$11,250,00

COUNTY	ITEM	NO. & PARENT NO.	ROUTE	LENGTH	DESCRIPTION	FU	ND-SCHEDU	LING INFORMAT	ION
SIMPSON	2006	03 _ 8306.00	KY-100	3.400	RECONSTRUCTION AND WIDENING KY-100 FROM I-65 TO KY-622. (06CCN)	FUNDING	PHASE	YEAR	AMOUNT
		Parent No.:			Milepoints: From:13.534 To: 16.34	STP	R	2010	\$2,100,000
	2006	03 . 8306.00			Purpose and Need: RELIABILITY / RECONSTRUCTION(O)	STP	U	2010	\$1,560,000
						STP	С	2012	\$6,420,000
							Total	l	\$10,080,000
SIMPSON	2006	03 _ 8307.00	KY-100	2.300	MAJOR WIDENING TO FOUR LANES FROM KY-1008 IN FRANKLIN TO I-65. (06CCN)	FUNDING	PHASE	YEAR	AMOUNT
		Parent No.:			Milepoints: From:10.715 To: 12.191 Purpose and Need: RELIABILITY / MAJOR WIDENING(O)	SP	D	2010	\$90,000
	2006	03 _ 8307.00			rurpuse and need: KELIADILITT / MAJOK WIDENING(0)		Total	l	\$90,000
SPENCER	2006	05 _ 395.00	KY-44		KY-44 WIDENING FROM OAK TREE WAY TO KY-1633. (08CCR)	FUNDING	PHASE	YEAR	AMOUNT
		Parent No.:			Milepoints: From:7.45 To: 8.45	SPB	С	2009	\$7,320,000
	2006	05 . 395.00			Purpose and Need: RELIABILITY / RECONSTRUCTION(O)		Total	l	\$7,320,000
SPENCER	2000	05 _ 1033.00	KY-55	.200	REPLACE SALT RIVER BRIDGE IN TAYLORSVILLE (B04). (SR=41.2) (08CCR)	FUNDING	PHASE	YEAR	AMOUNT
		Parent No.:			Milepoints: From:6.228 To: 6.311	BRO	D	2009	\$900,000
	2000	05 . 1033.00			Purpose and Need: RELIABILITY / BRIDGE REPLACEMENT(P)	BRO	R	2009	\$1,000,000
						BRO	U	2010	\$500,000
						BRO	С	2010	\$4,100,000
							Total	l	\$6,500,000
SPENCER	2006	05 _ 1033.01	KY-55	.200	REPLACE SALT RIVER BRIDGE IN TAYLORSVILLE (B04). (ADDITIONAL FUNDING	FUNDING	PHASE	YEAR	AMOUNT
		Parent No.:			FOR C PHASE) (08CCN) Milepoints: From:6.234 To: 6.434	BRO	С	2011	\$9,740,000
	2000	05 _ 1033.00			Purpose and Need: RELIABILITY / PREFINANCD CONVRSN(P)		Total	I	\$9,740,000
TAYLOR	2006	04 _ 142.10	KY-555		PRIORITY SECTION OF THE HEARTLAND PARKWAY (CAMPBELLSVILLE BYPASS).	FUNDING	PHASE	YEAR	AMOUNT
		Parent No.:			(2005HPP-KY127)(2006BOPC)(FUNDS NOT CURRENTLY AVAILABLE FOR R, U & C)	HPP	D	2012	\$4,132,000
	2004	04 _ 142.00			Milepoints: From: To: Purpose and Need: RELIABILITY / MAJOR WIDENING(O)		Total	I	\$4,132,000
TAYLOR	2004	04 _ 901.00	KY-289	.200	SAFETY IMPROVEMENTS ON KY-289 AT KY-3350 IN CAMPBELLSVILLE; SIGHT	FUNDING	PHASE	YEAR	AMOUNT
		Parent No.:			DISTANCE IMPROVEMENT, ADD LEFT TURN LANE AND SIGNALIZE. (2004BOPC) Milepoints: From:1.8 To: 2	HES	С	2008	\$990,000
	2004	99 _ 354.07			Purpose and Need: SAFETY / SAFETY-HAZARD ELIM(P)		Total	l	\$990,000
TAYLOR	2002	04 _ 1058.00	CR-1236	.100	REPLACE BRIDGE OVER GREEN RIVER (C15) 0.75MI SW OF N-JCT. KY-55. (SR=25.2)	FUNDING	PHASE	YEAR	AMOUNT
		Parent No.:			Milepoints: From:2.317 To: 2.349	BRZ	R	2008	\$60,000
	2002	04 _ 1058.00			Purpose and Need: RELIABILITY / BRIDGE REPLACEMENT(P)	BRZ	С	2010	\$1,090,000
							Total	l	\$1,150,000
TODD	2006	03 _ 155.00	KY-181		CONSTRUCT A LEFT-TURN LANE ON KY 181 AT ENTRANCE TO NORTH TODD	FUNDING	PHASE	YEAR	AMOUNT
		Parent No.:			ELEMENTARY SCHOOL, NORTH OF KY 507 INTERSECTION. (08CCN) Milepoints: From:18.4 To: 18.5	SPB	С	2009	\$250,000

FY - 2008 THRU FY - 2014

Page:	128
-------	-----

COUNTY	ITEM	NO. & PARENT NO.	ROUTE	LENGTH	DESCRIPTION	FU	JND-SCHEDI	JLING INFORMA	TION
TODD	2008	03 _ 8401.00	KY-181	.150	IMPROVE CONGESTION, SAFETY, AND PROVIDE BETTER ACCESS TO US-68/80.	FUNDING	PHASE	YEAR	AMOUNT
		Parent No.:			(08CCN) Milepoints: From:11.95 To: 12.1	SP	D	2009	\$400,000
	2008	03 . 8401.00			Purpose and Need: RELIABILITY / CONGESTION MITIGTN(O)	SP	R	2009	\$500,000
						SP	U	2009	\$800,000
						SP	С	2010	\$2,000,000
							Tota	1	\$3,700,000
TODD	2008	03 _ 8501.00	KY-181		CONSTRUCT A LEFT TURN LANE FROM KY-181 INTO SOUTH TODD ELEMENTARY	FUNDING	PHASE	YEAR	AMOUNT
		Parent No.:			SCHOOL. (08CCN) Milepoints: From:8.5 To: 8.6	SPB	С	2009	\$250,000
	2008	03 _ 8501.00			Purpose and Need: SAFETY / SAFETY(P)		Tota	1	\$250,000
TRICC	1007	01 100 10	US-68	1.358	CADIZ-AURORA: FR 200 METERS W OF KY-1489 TO 200 METERS W OF PETE LIGHT	FUNDING	PHASE	YEAR	AMOUNT
TRIGG	1996	01 _ 180.10	05-00	1.550	SPRING RD.				
	1996	Parent No.: 01 _ 180.10			Milepoints: From:11.382 To: 12.74	STP	R	2011	\$1,660,000
	1000	01 1 100110			Purpose and Need: RELIABILITY / MAJOR WIDENING(O)	STP	U	2012	\$3,790,000
						STP	С	2013	\$18,140,000
							Tota		\$23,590,000
TRIGG	1996	01 _ 180.11	US-68	3.110	CADIZ-AURORA; FR 200 METERS W OF PETE LIGHT SPRING RD.TO CADIZ BYPASS (GRADE, DRAIN & SURFACE)	FUNDING	PHASE	YEAR	AMOUNT
		Parent No.:			Milepoints: From:12.74 To: 16.35	STP	R	2011	\$1,930,000
	1996	01 . 180.11			Purpose and Need: RELIABILITY / MAJOR WIDENING(O)	STP	U	2012	\$3,790,000
						STP	С	2013	\$17,550,000
							Tota	1	\$23,270,000
TRIGG	1996	01 _ 180.51	US-68	3.100	CADIZ-AURORA; FR E END OF LAKE BARKLEY BRIDGE TO 200 METERS W OF KY-	FUNDING	PHASE	YEAR	AMOUNT
		Parent No.:			1489 (08CCR) Milepoints: From:8.284 To: 11.382	NHG	R	2010	\$5,520,000
	1996	01 . 180.51			Purpose and Need: RELIABILITY / MAJOR WIDENING(O)	NHG	U	2010	\$3,380,000
					•	STP	С	2011	\$11,700,000
							Tota	1	\$20,600,000
TRIGG	2006	01 _ 180.55	US-68	10.000	US-68/KY-80; LAND BETWEEN THE LAKES, CONVERT DESIGN/BUILD COSTS TO	FUNDING	PHASE	YEAR	AMOUNT
	2000	Parent No.:			FEDERAL FUNDS. (08CCN)	FS	C	2009	\$30,000,000
	1996	01 . 180.53			Milepoints: From: 243 To: 8.284 Purpose and Need: RELIABILITY / MAJOR WIDENING(O)	15	Tota		\$30,000,000
									\$50,000,000
TRIGG	1996	01 _ 180.60	US-68	.600	CADIZ-AURORA; BRIDGE OVER LAKE BARKLEY (TOTAL CONSTRUCTION COST IS \$120 MILLION)(2006BOPP)	FUNDING	PHASE	YEAR	AMOUNT
	1007	Parent No.:			Milepoints: From:8.284 To: 8.872	BRO	D	2008	\$5,500,000
	1996	01 _ 180.60			Purpose and Need: RELIABILITY / BRIDGE REPLACEMENT(P)	BRO	U	2010	\$500,000
						JM5	С	2011	\$90,000,000
							Tota	1	\$96,000,000
TRIGG	1996	01 _ 180.61	US-68	.600	CADIZ-AURORA; BRIDGE OVER LAKE BARKLEY (ADDITIONAL FUNDING FOR D	FUNDING	PHASE	YEAR	AMOUNT
		Parent No.:			AND C PHASE) Milepoints: From:8.284 To: 8.872	BRO	D	2009	\$6,000,000
					Milepoints. F10III:0.204 10: 0.072				+ - , ,000
	1996	01 . 180.60			Purpose and Need: RELIABILITY / PREFINANCD CONVRSN(P)	JM5	С	2012	\$30,000,000

COUNTY	ITEM	NO. & PARENT NO.	ROUTE	LENGTH	I DESCRIPTION	FU	ND-SCHEDU	LING INFORM	AATION
TRIMBLE	2000	05 _ 135.80	US-421	.600	NEW MILTON-MADISON BRIDGE AND APPROACHES.	FUNDING	PHASE	YEAR	AMOUNT
	1005	Parent No.:			Milepoints: From:18.776 To: 19.198 Purpose and Need: RELIABILITY / BRIDGE REPLACEMENT(P)	BRO	D	2008	\$4,680,000
	1996	05 . 135.70			r ur pose and Need. RELIABILITT / DRIDGE REI LACEMENT(T)	BRO	R	2011	\$6,950,000
						BRO	U	2012	\$3,380,000
						BRO	С	2013	\$15,000,000
							Tota	1	\$30,010,000
TRIMBLE	2004	05 _ 135.81	US-421	.600	NEW MILTON-MADISON BRIDGE AND APPROACHES. (ADDITIONAL FUNDING FOR	FUNDING	PHASE	YEAR	AMOUNT
		Parent No.:			C PHASE) Milepoints: From:18.776 To: 19.198	BRO	С	2014	\$15,000,000
	2000	05 135.80			Purpose and Need: RELIABILITY / PREFINANCD CONVRSN(P)		Tota	1	\$15,000,000
TRIMBLE	2000	05 0510.00	KY-625		PROVIDE SPOT IMPROVEMENTS ON THE A LOW WATER CROSSING ON KY-625.	FUNDING	PHASE	YEAR	AMOUNT
TRIMBLE	2008	05 _ 8512.00 Parent No.:	111-025		(08CCN)				
		08 . 8512.00			Milepoints: From: To:	SP	С	2010	\$500,000
					Purpose and Need: SAFETY / SAFETY-HAZARD ELIM(P)		Tota	1	\$500,000
UNION	1998	02 _ 79.20	US-60	4.300	PADUCAH-HENDERSON; RECONSTRUCT US60 FROM WAVERLY BYPASS TO	FUNDING	PHASE	YEAR	AMOUNT
HENDERSON		Parent No.:			CORYDON BYPASS. (08CCR) Milepoints: From:23.231 To: 26.069	SPB	D	2009	\$2,080,000
	1996	02 . 79.00			Milepoints: From:0 To: 1.428	SP	R	2012	\$4,970,000
					Purpose and Need: RELIABILITY / RECONSTRUCTION(O)	SP	U	2012	\$2,280,000
					•		Tota	1	\$9,330,000
UNION	1996	02 _ 122.01	US-60	3.700	PADUCAH-HENDERSON; MORGANFIELD BYPASS TO WAVERLY (08CCR)	FUNDING	PHASE	YEAR	AMOUNT
		Parent No.:			Milepoints: From:17.8 To: 21.5	SPB	R	2009	\$3,860,000
	1996	02 _ 122.01			Purpose and Need: RELIABILITY / MAJOR WIDENING(O)	SPB	U	2009	\$2,710,000
						SP	c	2005	\$26,770,000
						51	Tota		\$33,340,000
			US-60	2 200					
UNION	1996	02 _ 123.01	03-00	2.300	PADUCAH-HENDERSON; WAVERLY BYPASS Milepoints: From: To:	FUNDING	PHASE	YEAR	AMOUNT
	1996	Parent No.: 02 _ 123.01			Purpose and Need: RELIABILITY / BYPASS(O)	SP	R	2010	\$1,580,000
	1990	02 . 125.01				SP	U	2010	\$1,250,000
						SP	С	2012	\$16,880,000
							Tota	1	\$19,710,000
UNION	2000	02 _ 139.00	US-60	.300	CONSTRUCT NEW US-60 BYPASS OF SULLIVAN. (04CCN)	FUNDING	PHASE	YEAR	AMOUNT
		Parent No.:			Milepoints: From:1.398 To: 1.6	SP	D	2011	\$1,000,000
	2000	02 _ 139.00			Purpose and Need: RELIABILITY / NEW ROUTE(O)		Tota	1	\$1,000,000
UNION	2007	02 210.10	KY-56	4.300	KY-56 FROM JUST WEST OF KY-360 TO THE MORGANFIELD BYPASS; WIDENING,	FUNDING	PHASE	YEAR	AMOUNT
UNION	2006	02 _ 310.10 Parent No.:	111-50	4.500	ADDING SHOULDERS AND ELIMINATING HORIZONTAL & VERTICAL				
	2000	02 . 310.01			DEFICIENCIES. Milepoints: From:7.182 To: 11.5	SP	С	2010	\$9,740,000
					Purpose and Need: RELIABILITY / MINOR WIDENING(O)		Tota	1	\$9,740,000

COUNTY	ITEM	NO. & PARENT NO.	ROUTE	LENGT	H DESCRIPTION	FUND-SC	HEDUI	ING INFORM	ATION
WARREN	2002	03 _ 16.00	I-65		CONSTRUCT NEW INTERCHANGE ON 1-65 TO ACCOMODATE MAJOR DEVELOPMENT POSSIBILITIES NORTH OF BOWLING GREEN. (06CCR)(SEE 3-16.02	FUNDING PHA	SE	YEAR	AMOUNT
	2002	Parent No.: 03 . 16.00			FOR "HPP" COMPONENT) Milepoints: From: To: Purpose and Need: RELIABILITY / NEW INTERCHANGE(O)	SP C	Total	2011	\$30,500,000 \$30,500,000
WARREN	2004	03 _ 16.02	I-65		CONSTRUCTION OF INTERCHANGE CONNECTING US31W TO I-65 AT MILE MARKER 32 IN WARREN COUNTY. (2005HPP-KY137)(SEE 3-16.00 FOR "SP"	FUNDING PHA	SE	YEAR	AMOUNT
	2004	Parent No.: 03 _ 16.02			COMPONENT) Milepoints: From: To:	HPP D	Total	2008	\$1,376,000 \$1,376,000
					Purpose and Need: RELIABILITY / NEW INTERCHANGE(O)				
WARREN	2004	03 _ 16.03	1-65		CONSTRUCTION OF NEW 1-65 INTERCHANGE IN WARREN COUNTY. (2005HPP- KY150)(SEE 3-16.00 FOR "SP" COMPONENT)	FUNDING PHA	SE	YEAR	AMOUNT
	2004	Parent No.: 03 _ 16.03			Milepoints: From: To:	HPP R HPP U		2008 2008	\$3,310,000 \$2,170,000
					Purpose and Need: RELIABILITY / NEW INTERCHANGE(O)	НРР С	Total	2010	\$14,300,000
							Totai		\$19,780,000
WARREN	2004	03 _ 16.04 Parent No.:	I-65		CONSTRUCTION OF NEW I-65 INTERCHANGE IN WARREN COUNTY, KENTUCKY. (2005HPP-KY164)	FUNDING PHA	SE	YEAR	AMOUNT
	2004	03 . 16.04			Milepoints: From: To: Purpose and Need: RELIABILITY / NEW INTERCHANGE(O)	нрр С	Total	2011	\$10,320,000 \$10,320,000
WARREN	2004	03 _ 16.11	-		KENTUCKY TRIMODAL TRANSPARK. (04KYD)	FUNDING PHA	SE	YEAR	AMOUNT
	2004	Parent No.: 03 _ 16.11			Milepoints: From: To: Purpose and Need: RELIABILITY / NEW ROUTE(O)	KYD C		2008	\$5,250,000
							Total		\$5,250,000
WARREN	2004	03 _ 16.12	US-68	1.100	4 LANE U.S. 68, U.S. 31W TO TRANSPARK ENTRANCE ON U.S. 68, KENTUCKY. (05KYD)	FUNDING PHA	SE	YEAR	AMOUNT
	2004	Parent No.: 03 _ 16.12			Milepoints: From:15.248 To:16.7 Purpose and Need: RELIABILITY / NEW ROUTE(O)	KYD C	Total	2008	\$1,968,000 \$1,968,000
WARREN	2002	03 _ 17.00	I-65	.600	RECONSTRUCT I-65/US-231 (SCOTTSVILLE ROAD) INTERCHANGE AT BOWLING	FUNDING PHA	SE	YEAR	AMOUNT
	2002	Parent No.: 03 _ 17.00			GREEN. (02CCR)(06CCR)(PHASE I DESIGN INCLUDED WITH 3-9.00) (08CCR) Milepoints: From:22.088 To: 22.624 Purpose and Need: ECONOMIC DEVELOPMENT / I-CHANGE RECONST(O)	NHG R NHG U		2009 2009	\$530,000 \$520,000
					Purpose and Need: ECONOMIC DEVELOPMENT / I-CHANGE RECONST(0)	NHG U NH C		2009	\$14,000,000
							Total		\$15,050,000
WARREN	2008	03 . 17.01	I-65	.600	RECONSTRUCT I-65/US-231 (SCOTTSVILLE ROAD) INTERCHANGE AT BOWLING GREEN. (ADDITIONAL FUNDING FOR C PHASE)	FUNDING PHA	SE	YEAR	AMOUNT
	2002	Parent No.: 03 . 17.00			Milepoints: From:22.088 To: 22.624 Purpose and Need: ECONOMIC DEVELOPMENT / PREFINANCD CONVRSN(O)	NH C	Total	2013	\$10,750,000 \$10,750,000
WARREN	1996	03 _ 53.00	-	1.900	EXTENSION OF WILLIAM H. NATCHER PARKWAY TO US-231 AT DYE FORD RD.	FUNDING PHA	SE	YEAR	AMOUNT
	1996	Parent No.: 03 _ 53.00			Milepoints: From: To: Purpose and Need: RELIABILITY / NEW ROUTE(O)	STP C	Total	2009	\$10,000,000 \$10,000,000
							Total		\$10,000,000

COUNTY	ITEM NO. & PARENT	NO. ROUTE	LENGTI	H DESCRIPTION	FL	ND-SCHEDU	LING INFORM	AATION
WARREN	1998 03 _ 53.01	•	1.900	EXTENSION OF WILLIAM H. NATCHER PARKWAY TO US-231 AT DYE FORD RD. (ADDITIONAL FUNDING FOR C PHASE) (08CCR)	FUNDING	PHASE	YEAR	AMOUNT
	Parent No.: 1996 03 . 53.00			Milepoints: From: To:	NH	С	2010	\$15,000,000
	1770 03 . 33.00			Purpose and Need: RELIABILITY / PREFINANCD CONVRSN(O)		Tota	1	\$15,000,000
WARREN	2002 03 53.02	-	1.900	EXTENSION OF WILLIAM H. NATCHER PARKWAY TO US-231 AT DYE FORD RD.	FUNDING	PHASE	YEAR	AMOUNT
	Parent No.:			(ADDITIONAL FUNDING FOR C PHASE) Milepoints: From: To:	STP	С	2011	\$15,000,000
	1996 03 . 53.00	1		Purpose and Need: RELIABILITY / PREFINANCD CONVRSN(O)		Tota	I	\$15,000,000
WARREN	2007 02 1021	0 KY-884	1.200	WIDEN THREE SPRINGS ROAD TO 5-LANE CURB AND GUTTER FROM FLEALAND	FUNDING	PHASE	YEAR	AMOUNT
WARKEN	2006 03 _ 102.10 Parent No.:	J K1-004	1.200	TO SCOTTSVILLE ROAD. (08CCR)				
	2006 03 _ 102.10)		Milepoints: From:8.622 To: 9.631	SPB SPB	R U	2009 2009	\$1,050,000
				Purpose and Need: RELIABILITY / MAJOR WIDENING(O)	SPB	U C	2009	\$1,040,000 \$6,190,000
					51	Tota		\$8,280,000
								+0,200,000
WARREN	2000 03 _ 109.0	0 KY-101	2.700	RECONSTRUCT KY-101 FROM SMITHS GROVE NORTH TO US-31W.	FUNDING	PHASE	YEAR	AMOUNT
	Parent No.:			(00CCR)(04CCR)(06CCR)(FUNDING SWAP WITH 11-20.00) Milepoints: From:8.979 To: 11.641	SP	R	2010	\$2,840,000
	2000 03 . 109.00)		Purpose and Need: RELIABILITY / RECONSTRUCTION(O)	SP	U	2010	\$1,300,000
					SP	С	2012	\$9,900,000
						Tota	1	\$14,040,000
WARREN	2000 03 _ 110.0	0 KY-185	5.600	RECONSTRUCT KY-185 FROM NORTH OF THE JUNCTION WITH KY-263 NEAR	FUNDING	PHASE	YEAR	AMOUNT
	Parent No.:			RICHARDSVILLE (MP 6.29) TO THE BUTLER COUNTY LINE (MP 11.913). (02CCR)(04CCR)(06CCR)	SP	R	2011	\$6,080,000
	2000 03 _ 110.00	0		Milepoints: From:6.29 To: 11.913	SP	U	2011	\$2,340,000
				Purpose and Need: RELIABILITY / RECONSTRUCTION(O)	SP	С	2013	\$27,840,000
						Tota	1	\$36,260,000
WARREN	2006 03 131.0	US-31W	.070	CONSTRUCT INTERSECTION IMPROVEMENTS AT US-31W BYPASS AND CHESTNUT	FUNDING	PHASE	YEAR	AMOUNT
	Parent No.:			STREET/UNIVERSITY BLVD/LOVING WAY.(06CCR) (08CCR) Milepoints: From:11.805 To: 11.878	SPB	R	2009	\$470,000
	2006 03 . 131.0	D		Purpose and Need: SAFETY / SAFETY(P)	SPB	U	2009	\$760,000
				•	SP	С	2011	\$1,130,000
						Tota	I	\$2,360,000
WARREN	1998 03 _ 316.0	0 KY-2158	1.400	WIDEN CUMBERLAND TRACE FROM US 231 TO 1.4 MILE NORTH OF US 231	FUNDING	PHASE	YEAR	AMOUNT
	Parent No.:			"DESIGN BEING DONE UNDER 3-252.00" (08CCR)	SPB	C	2009	\$4,330,000
	1998 03 _ 316.00)		Milepoints: From:0 To: 1.4 Purpose and Need: RELIABILITY / MAJOR WIDENING(O)	~	Tota		\$4,330,000
WARREN	1998 03 _ 317.0	0 US-31W	2.100	BOWLING GREEN-FRANKLIN ROAD; WIDEN US31W WEST OF THE NATCHER PARKWAY TO DILLARD ROAD.	FUNDING	PHASE	YEAR	AMOUNT
	Parent No.: 1998 03 . 317.00	.		Milepoints: From:6.684 To: 8.788	STP	R	2009	\$1,950,000
	1998 03 . 317.00	J		Purpose and Need: RELIABILITY / MAJOR WIDENING(O)	STP	U	2009	\$2,340,000
					STP	С	2010	\$9,800,000
						Tota	1	\$14,090,000

Page:	132
-------	-----


COUNTY	ITEM	NO. & PARENT NO.	ROUTE	LENGTH	I DESCRIPTION	FU	ND-SCHEDU	LING INFORM	ATION
WARREN	2008	03 _ 1070.00	CR-1301	.100	WEST BOGLE ROAD; REPLACE BRIDGE AND APPROACHES OVER RJC RAILROAD 0.20 MILE SOUTHEAST OF US-68 (C7). (SR=16.5)	FUNDING	PHASE	YEAR	AMOUN
	2008	Parent No.: 03 . 1070.00			Milepoints: From:.222 To:.232	BRZ	D	2011	\$160,00
	2008	03 . 1070.00			Purpose and Need: SAFETY / BRIDGE REPLACEMENT(P)	BRZ	R	2013	\$50,00
						BRZ	U	2013	\$300,00
						BRZ	С	2014	\$450,00
							Total		\$960,000
WASHINGTON	2000	04 _ 307.01	US-150	3.000	BARDSTOWN-SPRINGFIELD; CONSTRUCT SPRINGFIELD NORTHWEST BYPASS. (02CCR)(06CCR)(08CCR)	FUNDING	PHASE	YEAR	AMOUNT
	4000	Parent No.:			Milepoints: From: To:	FS	С	2009	\$17,160,00
	1998	04 _ 307.00			Purpose and Need: RELIABILITY / NEW ROUTE(O)		Total	l	\$17,160,000
WAYNE	2004	08 _ 109.10	KY-90	14.000	COMPLETE DESIGN ON KY 90 TO ADD PASSING LANES BETWEEN MONTICELLO	FUNDING	PHASE	YEAR	AMOUNT
WAINE	2004	08 _ 109.10 Parent No.:		14.000	AND THE PULASKI CO. LINE. (04CCN) (08CCR)				
	2000	08 . 109.00			Milepoints: From:11.034 To: 25.235	SPB	D	2009	\$760,000
					Purpose and Need: SAFETY / SAFETY(P)		Total	1	\$760,000
WAYNE	2000	08 _ 110.00	CS-1125	.860	WIDEN WASHMAN LANE FROM COLUMBIA AVENUE TO THE BYPASS IN	FUNDING	PHASE	YEAR	AMOUNT
		Parent No.:			MONTICELLO. (08CCR) Milepoints: From:0 To: .863	SPB	D	2009	\$110,000
	2000	08 . 110.00			Purpose and Need: RELIABILITY / MINOR WIDENING(O)	SPB	R	2009	\$210,00
					•	SPB	U	2009	\$80,00
							Total	I	\$400,000
WAYNE	2007	00 0303.00	KY-92		SCOPING STUDY FOR DESIGN LOCATION OF A BRIDGE ON KY-92 AT LAKE	FUNDING	PHASE	YEAR	AMOUNT
WAINE	2006	08 _ 8303.00 Parent No.:	R1-92		CUMBERLAND. (06CCN)				
	2006	08 _ 8303.00			Milepoints: From: To:	SP	Р	2010	\$520,00
		_			Purpose and Need: RELIABILITY / SCOPING STUDY(O)		Total		\$520,000
WEBSTER	2000	02 _ 143.00	US-41A	4.000	RECONSTRUCT US 41A BETWEEN PROVIDENCE AND DIXON (04CCN)(08CCR)	FUNDING	PHASE	YEAR	AMOUNT
		Parent No.:			Milepoints: From:8.363 To: 12.363	SPB	D	2009	\$1,760,000
	2000	02 . 143.00			Purpose and Need: RELIABILITY / NEW ROUTE(O)	SP	R	2010	\$5,370,000
						SP	U	2010	\$4,430,000
							Total	l	\$11,560,000
WHITLEY	2006	11 _ 19.00	I-75	.500	MODERNIZE I-75 NB REST AREA.	FUNDING	PHASE	YEAR	AMOUNT
	2000	Parent No.:			Milepoints: From: 253 To: .563	IM	C	2014	\$9,590,000
	2006	11 . 19.00			Purpose and Need: RELIABILITY / REST AREA REHAB(P)	1191	C Total		\$9,590,000
									φ,,,,,,,,,,,,,,,,,,,,,,,,,,,,,,,,,,,,,
WHITLEY	2006	11 _ 279.26	KY-92		US-27 TO I-75 (SECTION 4A SURFACING); FROM CORNBREAD BRANCH NEAR OLD JELLICO ROAD EAST TO BRIER CREEK BRIDGE. (2006BOPC)(08CCR)	FUNDING	PHASE	YEAR	AMOUNT
	2004	Parent No.:			Milepoints: From:4.4 To: 8.387	FS	С	2009	\$6,020,00
	2004	11 _ 279.23			Purpose and Need: RELIABILITY / RELOCATION(O)		Total	l	\$6,020,000
WHITLEY	1996	11 1048.00	KY-779	.100	WILLIAMSBURG-MEADOW CREEK, BR & APPRS AT CUMBERLAND RIVER .75 MI	FUNDING	PHASE	YEAR	AMOUNT
WHILLEY	1990	11 _ 1048.00 Parent No.:		.130	W OF KY-11 (B77). (SR=35.2)				
	1996	11 . 1048.00			Milepoints: From:11.824 To: 11.876	BRX	С	2008	\$1,040,00
					Purpose and Need: RELIABILITY / BRIDGE REPLACEMENT(P)		Total	l	\$1,040,00

COUNTY	ITEM	NO. & PARENT NO.	ROUTE	LENGTH	DESCRIPTION	FUND-SCF	IEDULIN	IG INFORMATIO	N
WHITLEY	2006	11 _ 2030.00 Parent No.:	I-75	9.000	PAVEMENT REHABILITATION ON NORTHBOUND AND SOUTHBOUND I-75 FROM 0.242 MILE SOUTH KY 296 UNDERPASS, NORTHERLY TO 1.03 MILES NORTH KY 511	FUNDING PHAS		ZEAR	AMOUNT
	2002	99 _ 337.04			UNDERPASS. (2006BOPC)(08CCN) Milepoints: From:11 To: 20 Purpose and Need: RELIABILITY / PAVEMENT REHAB-INT(P)		Total	2010	\$13,500,000 \$13,500,000
WHITLEY	2006	11 _ 8306.00	KY-2386	.400	RECONSTRUCT KY-2386 SOUTH OF BAILEY'S CURVE TO THE INTERSECTION OF SOUTH 2ND STREET BY STRAIGHTENING AND RAISING ABOVE THE FLOOD	FUNDING PHAS	E Y	ÆAR	AMOUNT
	2006	Parent No.: 11 _ 8306.00			PLAIN. (06CCN)	SP R		2010	\$1,050,000
	2000	11 _ 8500.00			Milepoints: From:.05 To: .459 Purpose and Need: RELIABILITY / RECONSTRUCTION(O)	SP U		2010	\$520,000
					rupose and Need, REERABILITT / RECONSTRUCTION(O)	SP C		2012	\$3,640,000
							Total		\$5,210,000
WHITLEY	2008	11 _ 8520.00			CONSTRUCT A NEW ACCESS ROAD INTO THE CORBIN REGIONAL CENTER. (08CCN)	FUNDING PHAS	E Y	ÆAR	AMOUNT
		Parent No.:			Milepoints: From: To:	SPB C		2009	\$300,000
	2008	11 . 8520.00			Purpose and Need: RELIABILITY / NEW ROUTE(O)		Total		\$300,000
WOLFE	2008	10 _ 1086.00	KY-191	.100	REPLACE BRIDGE AND APPROACHES ON KY-191 OVER RED RIVER AT HAZEL	FUNDING PHAS	E Y	(EAR	AMOUNT
		Parent No.:			GREEN (B02). (SR=21.2) (08CCR)	BRX D		2010	\$100,000
	2008	10 _ 1086.00			Milepoints: From:10.04 To: 10.076 Purpose and Need: SAFETY / BRIDGE REPLACEMENT(P)	BRX R		2012	\$75,000
						BRX U		2012	\$75,000
						BRX C		2013	\$722,000
							Total		\$972,000
WOLFE	2002	10 _ 8101.00	KY-205	6.390	RECONSTRUCT KY-205 FROM THE WOLFE/BREATHITT CO. LINE TO THE	FUNDING PHAS	E Y	ÆAR	AMOUNT
		Parent No.:			MOUNTAIN PARKWAY (PHASE 1). (02CCN)(06CCR)(08CCR) Milepoints: From:0 To: 6.394	SPB R		2009	\$2,630,000
	2002	10 . 8101.00			Purpose and Need: RELIABILITY / RECONSTRUCTION(O)	SPB U		2009	\$1,560,000
						SP C		2011	\$16,000,000
							Total		\$20,190,000
WOLFE	2002	10 _ 8102.00	KY-191	4.000	HILL AND CURVE CORRECTION ON KY-191 BETWEEN HAZEL GREEN AND KY-205.	FUNDING PHAS	E Y	EAR	AMOUNT
		Parent No.:			(02CCN)(08CCR) Milepoints: From:10.256 To: 14.298	SPB D		2009	\$260,000
	2002	10 _ 8102.00			Purpose and Need: SAFETY / SAFETY(P)	SP R		2011	\$3,973,000
						SP U		2011	\$1,513,000
							Total		\$5,746,000
WOLFE	2008	10 _ 8503.00	KY-9009		MOUNTAIN PARKWAY WIDENING AND SAFETY IMPROVEMENTS FROM MP 43.1	FUNDING PHAS	E Y	EAR	AMOUNT
		Parent No.:			TO MP 46.2 (KY-191 OVERPASS). (FUNDING TO SUPPLEMENT PROJECT 10-139.00 WHICH WAS LET ON OCTOBER 19, 2007.) (08CCN)	SPB C		2009	\$20,000,000
	2008	10 _ 8503.00			Milepoints: From:43.1 To: 46.2 Purpose and Need: SAFETY / SAFETY(P)		Total		\$20,000,000
WOODFORD	2004	07 _ 2021.00	US-60	9.400	PAVEMENT REHAB ON US-60 FROM THE FRANKLIN COUNTY LINE TO US-60X (MP	FUNDING PHAS	SE Y	ÆAR	AMOUNT
		Parent No.:			9.385) IN VERSAILLES. (2006BOPC)(08CCR) Milepoints: From:0 To: 9.385	NHG C		2009	\$2,290,000
	2006	99 _ 278.14			Purpose and Need: RELIABILITY / PAVEMENT REHAB-PRI(P)		Total		\$2,290,000
									φ2,270,000

Page: 134

09 JUN 2009

COUNTY	ITEM NO. & PARENT NO.	ROUTE	LENGTH DESCRIPTION	FUND-SCHEDULING INFORMATION
WOODFORD	2008 07 _ 8402.00 Parent No.: 2008 07 _ 8402.00	CS-1021	CROSSFIELD DRIVE EXTENSION COMPLETION. (08CCN) Milepoints: From: To: Purpose and Need: RELIABILITY / NEW ROUTE(O)	FUNDING PHASE YEAR AMOUNT SPB R 2009 \$3,000,000 SPB U 2009 \$800,000 SPB C 2009 \$2,000,000 Total \$5,800,000



COUNTY	ITEM	I NO. & PARENT NO.	ROUTE	LENGTH DESCRIPTION	FUND-SCHEDULING INFORMATION
ZVARIOUS	1998	06 _ 19.00	-	CLEAN AND PAINT ALL STEEL BRIDGES AND STEEL BEARINGS ON I-275.	FUNDING PHASE YEAR AMOUNT
		Parent No.:		(2006B0PC) Milepoints: From: To:	IM C 2010 \$7,800,00
	1998	99 _ 42.00		Purpose and Need: RELIABILITY / BRIDGE PAINTING(P)	Total \$7,800,00
ZVARIOUS	2000	99 _ 53.00	I-75	CLEAN AND PAINT ALL STEEL BRIDGES AND STEEL BEARINGS ON I-75 FROM I-64	FUNDING PHASE YEAR AMOUNT
		Parent No.:		IN FAYETTE COUNTY TO I-275 IN BOONE COUNTY. Milepoints: From: To:	IM C 2010 \$3,500,00
	2000	99 _ 53.00		Purpose and Need: RELIABILITY / BRIDGE PAINTING(P)	Total \$3,500,00
ZVARIOUS	2000	99 _ 65.05	-	BRIDGE REPAIRS ON VARIOUS BRIDGES ON THE INTERSTATE HIGHWAY SYSTEM. (2006BOPP)	FUNDING PHASE YEAR AMOUNT
		Parent No.:		Milepoints: From: To:	IM C 2008 \$3,500,00
	2000	99 _ 65.05		Purpose and Need: RELIABILITY / BRIDGE REHAB(P)	Total \$3,500,00
ZVARIOUS	2004	99 _ 65.06	-	BRIDGE REPAIRS ON VARIOUS BRIDGES ON THE INTERSTATE HIGHWAY	FUNDING PHASE YEAR AMOUNT
		Parent No.:		SYSTEM. Milepoints: From: To:	IM C 2009 \$3,500,00
	2004	99 . 65.06		Purpose and Need: RELIABILITY / BRIDGE REHAB(P)	Total \$3,500,00
ZVARIOUS	2004	99 _ 65.07	-	BRIDGE REPAIRS ON VARIOUS BRIDGES ON THE INTERSTATE HIGHWAY	FUNDING PHASE YEAR AMOUNT
		Parent No.:		SYSTEM. Milepoints: From: To:	IM C 2010 \$3,500,00
	2004	99 - 65.07		Purpose and Need: RELIABILITY / BRIDGE REHAB(P)	Total \$3,500,00
ZVARIOUS	2004	99 _ 65.08	-	BRIDGE REPAIRS ON VARIOUS BRIDGES ON THE INTERSTATE HIGHWAY	FUNDING PHASE YEAR AMOUN
		Parent No.:		SYSTEM. Milepoints: From: To:	IM C 2011 \$3,500,00
	2004	99 . 65.08		Purpose and Need: RELIABILITY / BRIDGE REHAB(P)	Total \$3,500,00
ZVARIOUS	2004	99 _ 65.09	-	BRIDGE REPAIRS ON VARIOUS BRIDGES ON THE INTERSTATE HIGHWAY	FUNDING PHASE YEAR AMOUN
		Parent No.:		SYSTEM.	IM C 2012 \$3,500,00
	2004	99 _ 65.09		Milepoints: From: To: Purpose and Need: RELIABILITY / BRIDGE REHAB(P)	Total \$3,500,00
ZVARIOUS	2008	99 _ 65.10	-	BRIDGE REPAIRS ON VARIOUS BRIDGES ON THE INTERSTATE HIGHWAY	FUNDING PHASE YEAR AMOUNT
		Parent No.:		SYSTEM. (2006BOPP) Milepoints: From: To:	IM C 2013 \$3,500,00
	2008	99 . 65.10		Purpose and Need: RELIABILITY / BRIDGE REHAB(P)	Total \$3,500,00
ZVARIOUS	2008	99 _ 65.11	-	BRIDGE REPAIRS ON VARIOUS BRIDGES ON THE INTERSTATE HIGHWAY	FUNDING PHASE YEAR AMOUNT
		Parent No.:		SYSTEM. (2006BOPP) Milepoints: From: To:	IM C 2014 \$3,500,00
	2008	99 . 65.11		Milepoints: From: 10: Purpose and Need: RELIABILITY / BRIDGE REHAB(P)	Total \$3,500,00
ZVARIOUS	2004	99 _ 66.05	-	'ITS' ACTIVITIES ON VARIOUS NHS ROUTES IN KENTUCKY.	FUNDING PHASE YEAR AMOUNT
		Parent No.:		Milepoints: From: To:	NH C 2010 \$1,245,00
	2004	99 . 66.05		Purpose and Need: RELIABILITY / ITS(P)	
					Total \$1,245,00

COUNTY	ITEM NO	O. & PARENT NO.	ROUTE	LENGTH	DESCRIPTION		 FU	UND-SCHEDU	LING INFORM	ATION
ZVARIOUS		99 _ 66.06	-		ACTIVITIES ON VARIOUS NHS oints: From: To:	S ROUTES IN KENTUCKY.	FUNDING	PHASE	YEAR	AMOUNT
		Parent No.: 99 _ 66.06			se and Need: RELIABILITY / IT	'S(P)	NH	C Total	2011	\$605,000 \$605,000
ZVARIOUS	2008	99 _ 66.07	-		ACTIVITIES ON VARIOUS NHS	S ROUTES IN KENTUCKY.	FUNDING	PHASE	YEAR	AMOUNT
		Parent No.: 99 _ 66.07			oints: From: To: se and Need: RELIABILITY / IT	"S(P)	NH	C Total	2012	\$2,850,000 \$2,850,000
ZVARIOUS	2008	99 _ 66.08	-	'ITS	ACTIVITIES ON VARIOUS NHS	S ROUTES IN KENTUCKY.	FUNDING	PHASE	YEAR	AMOUNT
		Parent No.: 99 _ 66.08			oints: From: To: se and Need: RELIABILITY / IT	'S(P)	NH	C Total	2013	\$6,000,000 \$6,000,000
ZVARIOUS		99 _ 66.09	-		ACTIVITIES ON VARIOUS NHS oints: From: To:	S ROUTES IN KENTUCKY.	FUNDING	PHASE	YEAR	AMOUNT
		Parent No.: 99 _ 66.09			ounts: From: 10: se and Need: RELIABILITY / IT	TS(P)	NH	C Total	2014	\$7,000,000 \$7,000,000
ZVARIOUS		99 _ 152.09	-			ANKING, WETLAND BANKING AND C T OPPORTUNITIES ASSOCIATED WI	FUNDING	PHASE	YEAR	AMOUNT
		Parent No.: 99 _ 152.09		Mile	HWAY PROJECT DEVELOPME oints: From: To: se and Need: RELIABILITY / EN		SP	C Total	2010	\$6,000,000 \$6,000,000
ZVARIOUS		99 _ 195.10	-		TEWIDE TRANSPORTATION E	NHANCEMENT (98CCR)	FUNDING	PHASE	YEAR	AMOUNT
		Parent No.: 99 _ 195.10			se and Need: RELIABILITY / TF	RANSP ENHANCEMENT(P)	TE	C Total	2008	\$8,000,000 \$8,000,000
ZVARIOUS		99 _ 195.11	-		TEWIDE TRANSPORTATION E	NHANCEMENT (98CCR)	FUNDING	PHASE	YEAR	AMOUNT
		Parent No.: 99 _ 195.11			oints: From: To: se and Need: RELIABILITY / TH	RANSP ENHANCEMENT(P)	TE	C Total	2009	\$13,000,000 \$13,000,000
ZVARIOUS	2004	99 _ 195.12	-		TEWIDE TRANSPORTATION E	NHANCEMENT (98CCR)	FUNDING	PHASE	YEAR	AMOUNT
		Parent No.: 99 _ 195.12			oints: From: To: se and Need: RELIABILITY / TH	RANSP ENHANCEMENT(P)	TE	C Total	2010	\$13,700,000 \$13,700,000
ZVARIOUS		99 _ 195.13	-		TEWIDE TRANSPORTATION E	NHANCEMENT (98CCR)	FUNDING	PHASE	YEAR	AMOUNT
		Parent No.: 99 _ 195.13			oints: From: To: se and Need: RELIABILITY / TH	RANSP ENHANCEMENT(P)	TE	C Total	2011	\$13,700,000 \$13,700,000
ZVARIOUS		99 _ 195.14	-		TEWIDE TRANSPORTATION E	NHANCEMENT (98CCR)	FUNDING	PHASE	YEAR	AMOUNT
		Parent No.: 99 <u>-</u> 195.14			oints: From: To: se and Need: RELIABILITY / TF	RANSP ENHANCEMENT(P)	TE	C Total	2012	\$13,700,000 \$13,700,000

COUNTY	ITEM	NO. & PARENT NO.	ROUTE	LENGTH	DESCRI	PTION				F	UND-SCHEDU	LING INFORM	ATION
ZVARIOUS	2008	99 _ 195.15	-			ANSPORTATION E	NHANCEMENT (98	BCCR)		FUNDING		YEAR	AMOUNT
	2008	Parent No.: 99 _ 195.15			epoints: From: pose and Need:	To: RELIABILITY / T	RANSP ENHANCE	MENT(P)		TE	C Total	2013	\$13,700,000 \$13,700,000
ZVARIOUS	2008	99 _ 195.16	-			ANSPORTATION E	NHANCEMENT (98	BCCR)		FUNDING	PHASE	YEAR	AMOUNT
	2008	Parent No.: 99 _ 195.16			epoints: From: pose and Need:	To: RELIABILITY / T	RANSP ENHANCE	MENT(P)		TE	C Total	2014	\$13,700,000 \$13,700,000
ZVARIOUS	2000	99 _ 212.10	I-75			5; OPERATIONS S	UPPORT.			FUNDING	PHASE	YEAR	AMOUNT
	2000	Parent No.: 99 _ 212.10			epoints: From: pose and Need:	To: SAFETY / IVHS(O)			SP	C Total	2010	\$200,000 \$200,000
ZVARIOUS	2002	99 _ 219.07	-				WIDE CMAQ FUN	DED PROJECTS (2006BOP	P)	FUNDING	PHASE	YEAR	AMOUNT
	2002	Parent No.: 99 _ 219.07			epoints: From: pose and Need:	To: RELIABILITY / C	ONGESTION MITH	GTN(O)		СМ	C Total	2009	\$6,000,000 \$6,000,000
ZVARIOUS	2002	99 _ 219.08	-			ENT AREAS STATE	WIDE CMAQ FUN	DED PROJECTS		FUNDING	PHASE	YEAR	AMOUNT
	2002	Parent No.: 99 _ 219.08			epoints: From: pose and Need:	To: RELIABILITY / C	ONGESTION MITI	GTN(O)		СМ	C Total	2010	\$12,900,000 \$12,900,000
ZVARIOUS	2004	99 _ 219.09	-	NOI	N-ATTAINME	ENT AREAS STATE	WIDE CMAQ FUN	DED PROJECTS		FUNDING	PHASE	YEAR	AMOUNT
	2004	Parent No.: 99 _ 219.09			epoints: From: pose and Need:	To: RELIABILITY / C	ONGESTION MITH	GTN(O)		СМ	C Total	2011	\$12,900,000 \$12,900,000
ZVARIOUS	2004	99 _ 219.10	-	NO	N-ATTAINME	ENT AREAS STATE	WIDE CMAQ FUN	DED PROJECTS		FUNDING	PHASE	YEAR	AMOUNT
	2004	Parent No.: 99 _ 219.10			epoints: From: pose and Need:	To: RELIABILITY / C	ONGESTION MITH	GTN(O)		СМ	C Total	2012	\$12,900,000 \$12,900,000
ZVARIOUS	2008	99 _ 219.11	-			ENT AREAS STATE	WIDE CMAQ FUN	DED PROJECTS		FUNDING	PHASE	YEAR	AMOUNT
	2008	Parent No.: 99 _ 219.11			epoints: From: pose and Need:	To: RELIABILITY / C	ONGESTION MITH	GTN(O)		СМ	C Total	2013	\$12,900,000 \$12,900,000
ZVARIOUS	2008	99 _ 219.12	-			ENT AREAS STATE	WIDE CMAQ FUN	DED PROJECTS		FUNDING	PHASE	YEAR	AMOUNT
	2008	Parent No.: 99 _ 219.12			epoints: From: pose and Need:	To: RELIABILITY / C	ONGESTION MITI	GTN(O)		СМ	C Total	2014	\$12,900,000 \$12,900,000
ZVARIOUS	2008	99 _ 224.06	-			IAB ON PRIMARY	SYSTEM ROUTES	IN KENTUCKY.		FUNDING	PHASE	YEAR	AMOUNT
	2008	Parent No.: 99 _ 224.06			epoints: From: pose and Need:	To: RELIABILITY / P.	AVEMENT REHAB	-PRI(P)		STP	C Total	2013	\$35,000,000 \$35,000,000

COUNTY	ITEM	NO. & PARENT NO.	ROUTE	LENGTH DESCRIPTION	FUND-SCHEDULING INFORMATION	
ZVARIOUS	2008	99 _ 224.07	-	PAVEMENT REHAB ON PRIMARY SYSTEM ROUTES IN KENTUCKY.		AMOUNT
	2008	Parent No.: 99 _ 224.07		Milepoints: From: To: Purpose and Need: RELIABILITY / PAVEMENT REHAB-PRI(P)		\$45,000,000 \$45,000,000
ZVARIOUS	2006	99 _ 235.74	-	ENVIRONMENTAL SITE INVESTIGATIONS AND CLEANUPS ALONG HIGHWAYS RIGHT OF WAY. (2006BOPP)		AMOUNT
	2006	Parent No.: 99 _ 235.74		Milepoints: From: To: Purpose and Need: RELIABILITY / ENVIRO MITIGATION(P)	SP C 2010 Total	\$150,000 \$150,000
ZVARIOUS	2004	99 _ 243.06	-	STATEWIDE PAVEMENT STRIPING PROGRAM.	FUNDING PHASE YEAR	AMOUNT
	2004	Parent No.: 99 _ 243.06		Milepoints: From: To: Purpose and Need: SAFETY / PAVEMENT MARKERS(P)		\$1,000,000 \$1,000,000
ZVARIOUS	2004	99 <u>253.03</u>	-	STATEWIDE ROADWAY SIGN AND SIGN SUPPORT REHABILITATION. (2006BOPP) Milepoints: From: To:		AMOUNT
	2004	Parent No.: 99 _ 253.03		Purpose and Need: RELIABILITY / SIGN SUPPORTS(P)	SP C 2010 Total	\$620,000 \$620,000
ZVARIOUS	2006	99 _ 278.14	-	STATEWIDE PARKWAYS AND PRIMARY REHABILITATION. (2006BOPP) THIS IS THE SAME AS GRAYSON COUNTY 4-8503.00.		AMOUNT
	2006	Parent No.: 99 _ 278.14		Milepoints: From: To: Purpose and Need: RELIABILITY / PAVEMENT REHAB-PRK(P)	SP C 2010 Total	\$500,000 \$500,000
ZVARIOUS	2004	99 _ 302.06	-	SIGNAL SYSTEM UPGRADES.	FUNDING PHASE YEAR	AMOUNT
	2004	Parent No.: 99 _ 302.06		Milepoints: From: To: Purpose and Need: RELIABILITY / SIGNAL SYS IMPROVE(P)	STP C 2008 Total	\$400,000 \$400,000
ZVARIOUS	1998	99 _ 325.00	-	IN DEPTH INSPECTION OF OHIO RIVER BRIDGES Milepoints: From: To:		AMOUNT
	1998	Parent No.: 99 _ 325.00		Purpose and Need: SAFETY / BRIDGE INSPECTION(P)	BRO C 2008 Total	\$264,000 \$264,000
ZVARIOUS	2002	99 _ 327.04	-	STATEWIDE BRIDGE INSPECTION		AMOUNT
	2002	Parent No.: 99 _ 327.04		Milepoints: From: To: Purpose and Need: SAFETY / BRIDGE INSPECTION(P)	BRO C 2008 Total	\$2,300,000 \$2,300,000
ZVARIOUS	2004	99 _ 327.05	-	STATEWIDE BRIDGE INSPECTION		AMOUNT
	2004	Parent No.: 99 _ 327.05		Milepoints: From: To: Purpose and Need: SAFETY / BRIDGE INSPECTION(P)		\$2,300,000 \$2,300,000
ZVARIOUS	2004	99 _ 327.06	-	STATEWIDE BRIDGE INSPECTION	FUNDING PHASE YEAR	AMOUNT
	2004	Parent No.: 99 _ 327.06		Milepoints: From: To: Purpose and Need: SAFETY / BRIDGE INSPECTION(P)	BRO C 2010 Total	\$2,300,000 \$2,300,000

COUNTY	ITEM	NO. & PARENT NO.	ROUTE	LENGTH DESCRIPTION	FUND-SCHEDULING INFORMATION	
ZVARIOUS	2006	99 _ 327.07	-	STATEWIDE BRIDGE INSPECTION	FUNDING PHASE YEAR AMO	IOUNT
	2006	Parent No.: 99 _ 327.07		Milepoints: From: To: Purpose and Need: SAFETY / BRIDGE INSPECTION(P)		300,000 300,000
ZVARIOUS	2006	99 _ 327.08	-	STATEWIDE BRIDGE INSPECTION	FUNDING PHASE YEAR AMO	IOUNT
	2006	Parent No.: 99 _ 327.07		Milepoints: From: To: Purpose and Need: SAFETY / BRIDGE INSPECTION(P)		300,000 300,000
ZVARIOUS	2008	99 _ 327.09 Parent No.:	-	STATEWIDE BRIDGE INSPECTION Milepoints: From: To:		IOUNT 500,000
	2008	99 <u>327.09</u>		Purpose and Need: SAFETY / BRIDGE INSPECTION(P)		,500,000 500,000
ZVARIOUS	2008	99 _ 327.10 Parent No.:	-	STATEWIDE BRIDGE INSPECTION Milepoints: From: To:		IOUNT
	2008	99 _ 327.10		Purpose and Need: SAFETY / BRIDGE INSPECTION(P)		,500,000 500,000
ZVARIOUS	2002	99 _ 333.04	-	STATEWIDE FOREST HIGHWAY FUNDS Milepoints: From: To:		IOUNT
	2002	Parent No.: 99 . 333.04		Milepoints: From: 10: Purpose and Need: RELIABILITY / FOREST HIGHWAY(P)		500,000 500,000
ZVARIOUS	2004	99 _ 333.05	-	STATEWIDE FOREST HIGHWAY FUNDS	FUNDING PHASE YEAR AMO	IOUNT
	2004	Parent No.: 99 _ 333.05		Milepoints: From: To: Purpose and Need: RELIABILITY / FOREST HIGHWAY(P)		500,000 500,000
ZVARIOUS	2004	99 _ 333.06	-	STATEWIDE FOREST HIGHWAY FUNDS Milepoints: From: To:		IOUNT
	2004	Parent No.: 99 _ 333.06		Purpose and Need: RELIABILITY / FOREST HIGHWAY(P)		500,000 500,000
ZVARIOUS	2006	99 _ 333.07	-	STATEWIDE FOREST HIGHWAY FUNDS Milepoints: From: To:		IOUNT
	2006	Parent No.: 99 _ 333.07		Purpose and Need: RELIABILITY / FOREST HIGHWAY(P)		500,000 500,000
ZVARIOUS	2006	99 _ 333.08	-	STATEWIDE FOREST HIGHWAY FUNDS		IOUNT
	2006	Parent No.: 99 _ 333.08		Milepoints: From: To: Purpose and Need: RELIABILITY / FOREST HIGHWAY(P)		500,000 500,000
ZVARIOUS	2008	99 _ 333.09	-	STATEWIDE FOREST HIGHWAY FUNDS	FUNDING PHASE YEAR AMO	IOUNT
	2008	Parent No.: 99 . 333.09		Milepoints: From: To: Purpose and Need: RELIABILITY / FOREST HIGHWAY(P)		500,000 500,000

COUNTY	ITEM	NO. & PARENT NO.	ROUTE	LENGTH	DESCRIPTION	FUND	-SCHEDUL	ING INFORMATION	
ZVARIOUS	2008	99 _ 333.10	-		ATEWIDE FOREST HIGHWAY FUNDS		PHASE	YEAR	AMOUNT
	2008	Parent No.: 99 _ 333.10			epoints: From: To: pose and Need: RELIABILITY / FOREST HIGHWAY(P)	FH	C Total	2014	\$500,000 \$500,000
ZVARIOUS	2006	99 _ 335.01	-		ATEWIDE COUNTY BRIDGE REPLACEMENT PROGRAM (BRIDGES < 150' IN NGTH), (2006BOPP)	FUNDING F	PHASE	YEAR	AMOUNT
	2006	Parent No.: 99 _ 335.01		Mil	epoints: From: To: pose and Need: RELIABILITY / BRIDGE REPLACEMENT(P)	SP	C Total	2010	\$1,600,000 \$1,600,000
ZVARIOUS	2002	99 _ 337.03	-		ATEWIDE I-STATE ROUTES. (2004BOPP)	FUNDING F	PHASE	YEAR	AMOUNT
	2002	Parent No.: 99 _ 337.03			epoints: From: To: pose and Need: RELIABILITY / PAVEMENT REHAB-INT(P)	IM	C Total	2008	\$30,000,000 \$30,000,000
ZVARIOUS	2002	99 _ 337.04	-		ATEWIDE I-STATE ROUTES	FUNDING F	PHASE	YEAR	AMOUNT
	2002	Parent No.: 99 . 337.04			epoints: From: To: pose and Need: RELIABILITY / PAVEMENT REHAB-INT(P)	IM	C Total	2009	\$40,000,000 \$40,000,000
ZVARIOUS	2004	99 _ 337.05	-		ATEWIDE I-STATE ROUTES	FUNDING F	PHASE	YEAR	AMOUNT
	2004	Parent No.: 99 _ 337.05			epoints: From: To: pose and Need: RELIABILITY / PAVEMENT REHAB-INT(P)	IM	C Total	2010	\$30,000,000 \$30,000,000
ZVARIOUS	2004	99 _ 337.06	-		ATEWIDE I-STATE ROUTES	FUNDING F	PHASE	YEAR	AMOUNT
	2004	Parent No.: 99 . 337.06			epoints: From: To: pose and Need: RELIABILITY / PAVEMENT REHAB-INT(P)	IM	C Total	2011	\$40,000,000 \$40,000,000
ZVARIOUS	2006	99 _ 337.07	-		ATEWIDE I-STATE ROUTES	FUNDING	PHASE	YEAR	AMOUNT
	2006	Parent No.: 99 _ 337.07			epoints: From: To: pose and Need: RELIABILITY / PAVEMENT REHAB-INT(P)	IM	C Total	2012	\$40,000,000 \$40,000,000
ZVARIOUS	2008	99 _ 337.08	-		ATEWIDE I-STATE ROUTES	FUNDING F	PHASE	YEAR	AMOUNT
	2008	Parent No.: 99 _ 337.08			epoints: From: To: pose and Need: RELIABILITY / PAVEMENT REHAB-INT(P)	IM	C Total	2013	\$40,000,000 \$40,000,000
ZVARIOUS	2008	99 _ 337.09	-		ATEWIDE I-STATE ROUTES	FUNDING F	PHASE	YEAR	AMOUNT
	2008	Parent No.: 99 _ 337.09			epoints: From: To: pose and Need: RELIABILITY / PAVEMENT REHAB-INT(P)	IM	C Total	2014	\$20,000,000 \$20,000,000
ZVARIOUS	2006	99 _ 339.04	-		ATEWIDE HIGHWAY PROJECT PLANNING ACTIVITIES (PRE-DESIGN STUDIE)	S) FUNDING F	PHASE	YEAR	AMOUNT
	2006	Parent No.: 99 _ 339.04			epoints: From: To: pose and Need: RELIABILITY / STRATGIC CORR STDY(O)	SP	C Total	2010	\$500,000 \$500,000

COUNTY	ITEM N	O. & PARENT NO.	ROUTE	LENGTH	DESCRIPTION	FUND-SCHEDULING INFORMATION	
ZVARIOUS		99 _ 341.04			BAN TRANSPORTATION STUDIES FOR AREAS WITH 5,000 TO 50,000 PULATION. (2006BOPP)	FUNDING PHASE YEAR	AMOUNT
		Parent No.: 99 . 341.04		Mil	points: From: To: bose and Need: RELIABILITY / SMALL URB STDY UPD(O)	SP C 2010 Total	\$275,000 \$275,000
ZVARIOUS		99 _ 346.04			ATEWIDE OFF-SYSTEM BRIDGE INSPECTION	FUNDING PHASE YEAR	AMOUNT
		Parent No.: 99 . 346.04			:points: From: To: oose and Need: SAFETY / BRIDGE INSPECTION(P)	BRZ C 2008 Total	\$800,000 \$800,000
ZVARIOUS		99 _ 346.05	-		ATEWIDE OFF-SYSTEM BRIDGE INSPECTION points: From: To:	FUNDING PHASE YEAR	AMOUNT
		Parent No.: 99 _ 346.05			points: From: To: oose and Need: SAFETY / BRIDGE INSPECTION(P)	BRZ C 2009 Total	\$800,000 \$800,000
ZVARIOUS		99 _ 346.06	-		ATEWIDE OFF-SYSTEM BRIDGE INSPECTION	FUNDING PHASE YEAR	AMOUNT
		Parent No.: 99 _ 346.06			points: From: To: pose and Need: SAFETY / BRIDGE INSPECTION(P)	BRZ C 2010 Total	\$800,000 \$800,000
ZVARIOUS	2006	99 _ 346.07	-		ATEWIDE OFF-SYSTEM BRIDGE INSPECTION	FUNDING PHASE YEAR	AMOUNT
		Parent No.: 99 _ 346.07			epoints: From: To: bose and Need: SAFETY / BRIDGE INSPECTION(P)	BRZ C 2011 Total	\$800,000 \$800,000
ZVARIOUS	2006	99 _ 346.08	-	ST	ATEWIDE OFF-SYSTEM BRIDGE INSPECTION	FUNDING PHASE YEAR	AMOUNT
		Parent No.: 99 _ 346.08			epoints: From: To: bose and Need: SAFETY / BRIDGE INSPECTION(P)	BRZ C 2012 Total	\$800,000 \$800,000
ZVARIOUS	2008	99 _ 346.09	-		ATEWIDE OFF-SYSTEM BRIDGE INSPECTION	FUNDING PHASE YEAR	AMOUNT
		Parent No.: 99 _ 346.09			points: From: To: pose and Need: SAFETY / BRIDGE INSPECTION(P)	BRZ C 2013 Total	\$900,000 \$900,000
ZVARIOUS		99 _ 346.10	-		ATEWIDE OFF-SYSTEM BRIDGE INSPECTION	FUNDING PHASE YEAR	AMOUNT
		Parent No.: 99 . 346.10			points: From: To: pose and Need: SAFETY / BRIDGE INSPECTION(P)	BRZ C 2014 Total	\$900,000 \$900,000
ZVARIOUS		99 _ 352.04	-		IL PROTECTION ON VARIOUS ROUTES	FUNDING PHASE YEAR	AMOUNT
		Parent No.: 99 _ 352.04			epoints: From: To: nose and Need: SAFETY / SAFETY-RR PROTECTN(P)	RRP C 2008 Total	\$1,000,000 \$1,000,000
ZVARIOUS	2004	99 _ 352.06	-		IL PROTECTION ON VARIOUS ROUTES	FUNDING PHASE YEAR	AMOUNT
		Parent No.: 99 _ 352.06			epoints: From: To: bose and Need: SAFETY / SAFETY-RR PROTECTN(P)	RRP C 2010 Total	\$1,000,000 \$1,000,000

COUNTY	ITEM	NO. & PARENT NO.	ROUTE	LENGTH	DESCRIPTION	FUND-S	CHEDUI	LING INFORMATION	
ZVARIOUS	2006	99 _ 352.07			IL PROTECTION ON VARIOUS ROUTES epoints: From: To:		ASE	YEAR	AMOUNT
	2006	Parent No.: 99 _ 352.07			points: From: 10: pose and Need: SAFETY / SAFETY-RR PROTECTN(P)	RRP C	Total	2011	\$1,000,000 \$1,000,000
ZVARIOUS	2006	99 _ 352.08			IL PROTECTION ON VARIOUS ROUTES	FUNDING PH	ASE	YEAR	AMOUNT
	2006	Parent No.: 99 _ 352.08			points: From: To: pose and Need: SAFETY / SAFETY-RR PROTECTN(P)	RRP C	C Total	2012	\$1,800,000 \$1,800,000
ZVARIOUS	2008	99 _ 352.09	-		IL PROTECTION ON VARIOUS ROUTES		ASE	YEAR	AMOUNT
	2008	Parent No.: 99 _ 352.09			points: From: To: pose and Need: SAFETY / SAFETY-RR PROTECTN(P)	RRP C	C Total	2013	\$1,800,000 \$1,800,000
ZVARIOUS	2008	99 _ 352.10	-		IL PROTECTION ON VARIOUS ROUTES		ASE	YEAR	AMOUNT
	2008	Parent No.: 99 _ 352.10			points: From: To: pose and Need: SAFETY / SAFETY-RR PROTECTN(P)	RRP C	C Total	2014	\$1,800,000 \$1,800,000
ZVARIOUS	2002	99 _ 356.03	-		IL SEPARATION ON VARIOUS ROUTES (PREFINANCE CONVERSION)	FUNDING PH	ASE	YEAR	AMOUNT
	2002	Parent No.: 99 _ 356.03			epoints: From: To: pose and Need: SAFETY / SAFETY-RR SEPARATN(P)	RRS C	C Total	2008	\$1,000,000 \$1,000,000
ZVARIOUS	2006	99 _ 356.05	-		IL SEPARATION ON VARIOUS ROUTES (PREFINANCE CONVERSION)	FUNDING PH	ASE	YEAR	AMOUNT
	2006	Parent No.: 99 _ 356.05			epoints: From: To: pose and Need: SAFETY / SAFETY-RR SEPARATN(P)	RRS C	C Total	2010	\$2,000,000 \$2,000,000
ZVARIOUS	2006	99 _ 356.06	-		IL SEPARATION ON VARIOUS ROUTES (PREFINANCE CONVERSION)	FUNDING PH	ASE	YEAR	AMOUNT
	2006	Parent No.: 99 _ 356.06			points: From: To: pose and Need: SAFETY / SAFETY-RR SEPARATN(P)	RRS C	C Total	2011	\$2,000,000 \$2,000,000
ZVARIOUS	2006	99 _ 357.09	-		SCOPE PROJECTS SCHEDULED FOR DESIGN IN THE "OUT YEARS" OF THE SIX AR PLAN		ASE	YEAR	AMOUNT
	2006	Parent No.: 99 _ 357.09		Mile	points: From: To: soose and Need: RELIABILITY / SCOPING STUDY(O)	SP E) Total	2010	\$200,000 \$200,000
ZVARIOUS	2008	99 _ 369.04	-		VEMENT REHABILITATION FOR VARIOUS NHS ROUTES IN KENTUCKY.	FUNDING PH	ASE	YEAR	AMOUNT
	2008	Parent No.: 99 _ 369.04			epoints: From: To: pose and Need: RELIABILITY / PAVEMENT REHAB-PRI(P)	NH C	Total	2013	\$40,000,000 \$40,000,000
ZVARIOUS	2008	99 _ 369.05	-		VEMENT REHABILITATION FOR VARIOUS NHS ROUTES IN KENTUCKY.	FUNDING PH	ASE	YEAR	AMOUNT
	2008	Parent No.: 99 _ 369.05			epoints: From: To: bose and Need: RELIABILITY / PAVEMENT REHAB-PRI(P)	NH C	Total	2014	\$10,000,000 \$10,000,000

COUNTY	ITEM	NO. & PARENT NO.	ROUTE	LENGTH	DESCRIPTION	FUND-SCHEDULING INFORMATION	
ZVARIOUS	2008	99 _ 374.02	-		DIAN CABLE GUARDRAIL PROGRAM.	FUNDING PHASE YEAR	AMOUNT
		Parent No.:		-	points: From: To: pose and Need: SAFETY / SAFETY(P)	STP C 2009	\$5,000,000
	2008	99 . 374.02		Purp	use and need: SAFETY / SAFETY(P)	Total	\$5,000,000
ZVARIOUS	2008	99 _ 374.03	-	MEI	DIAN CABLE GUARDRAIL PROGRAM.	FUNDING PHASE YEAR	AMOUNT
		Parent No.:		-	points: From: To:	SP C 2010	\$5,000,000
	2008	99 . 374.03		Purp	ose and Need: SAFETY / SAFETY(P)	Total	\$5,000,000
ZVARIOUS	2008	99 _ 374.04	-	MEI	DIAN CABLE GUARDRAIL PROGRAM.	FUNDING PHASE YEAR	AMOUNT
		Parent No.:		-	points: From: To:	SP C 2011	\$5,000,000
	2008	99 _ 374.04		Purp	use and Need: SAFETY / SAFETY(P)	Total	\$5,000,000
ZVARIOUS	2008	99 _ 374.05	-	MEI	DIAN CABLE GUARDRAIL PROGRAM.	FUNDING PHASE YEAR	AMOUNT
		Parent No.:		Mile	points: From: To:	SP C 2012	\$5,000,000
	2008	99 . 374.05		Purp	ose and Need: SAFETY / SAFETY(P)	Total	\$5,000,000
ZVARIOUS	2008	99 _ 374.06		MEI	DIAN CABLE GUARDRAIL PROGRAM.	FUNDING PHASE YEAR	AMOUNT
211111005	2000	Parent No.:			points: From: To:	SP C 2013	\$5,000,000
	2008	99 . 374.06		Purp	ose and Need: SAFETY / SAFETY(P)	Total	\$5,000,000
ZVARIOUS	2008	99 _ 374.07	-	MEI	DIAN CABLE GUARDRAIL PROGRAM.	FUNDING PHASE YEAR	AMOUNT
211111005	2000	Parent No.:			points: From: To:	SP C 2014	\$5,000,000
	2008	99 _ 374.07		Purp	ose and Need: SAFETY / SAFETY(P)	Total	\$5,000,000
ZVARIOUS	2006	99 _ 376.01	-	LOV	V-COST SPOT SAFETY IMPROVEMENTS. (2006BOPP)	FUNDING PHASE YEAR	AMOUNT
Lindots	2000	Parent No.:			points: From: To:	SP C 2010	\$2,000,000
	2006	99 _ 376.01		Purp	ose and Need: SAFETY / SAFETY(P)	Total	\$2,000,000
ZVARIOUS	2008	99 _ 383.00	-	REP	LACE TYPE 7/TEXAS TWIST GUARDRAIL ON INTERSTATES AND PARKWAYS	FUNDING PHASE YEAR	AMOUNT
	2000	Parent No.:		Mile	points: From: To:	NH C 2009	\$2,000,000
	2008	99 . 383.00		Purp	ose and Need: SAFETY / GUARDRAIL REPLCMNT(P)	Total	\$2,000,000
ZVARIOUS	2008	99 _ 383.01	-	REP	LACE TYPE 7/TEXAS TWIST GUARDRAIL ON INTERSTATES AND PARKWAYS	FUNDING PHASE YEAR	AMOUNT
	2000	Parent No.:		Mile	points: From: To:	NH C 2010	\$2,000,000
	2008	99 . 383.01		Purp	ose and Need: SAFETY / GUARDRAIL REPLCMNT(P)	Total	\$2,000,000
	2008	99 _ 383.02	-	REP	LACE TYPE 7/TEXAS TWIST GUARDRAIL ON INTERSTATES AND PARKWAYS	FUNDING PHASE YEAR	AMOUNT
ZVARIOUS							
ZVARIOUS		Parent No.:		-	points: From: To: pose and Need: SAFETY / GUARDRAIL REPLCMNT(P)	NH C 2011	\$2,000,000

10

FY -2008 THRU FY - 2014

COUNTY	ITEM	I NO. & PARENT NO.	ROUTE	LENGTH DESCRIPTION	FUND-SCHEDULING INFORMATION	
ZVARIOUS	2008	99 _ 383.03	-	REPLACE TYPE 7/TEXAS TWIST GUARDRAIL ON INTERSTATES AND PARKWAYS.		AMOUNT
	2008	Parent No.: 99 _ 383.03		Milepoints: From: To: Purpose and Need: SAFETY / GUARDRAIL REPLCMNT(P)		\$2,000,000 \$2,000,000
ZVARIOUS	2008	99 _ 383.04	-	REPLACE TYPE 7/TEXAS TWIST GUARDRAIL ON INTERSTATES AND PARKWAYS.	FUNDING PHASE YEAR	AMOUNT
	2008	Parent No.: 99 _ 383.04		Milepoints: From: To: Purpose and Need: SAFETY / GUARDRAIL REPLCMNT(P)		\$2,000,000 \$2,000,000
ZVARIOUS	2008	99 _ 383.05	-	REPLACE TYPE 7/TEXAS TWIST GUARDRAIL ON INTERSTATES AND PARKWAYS.	FUNDING PHASE YEAR	AMOUNT
	2008	Parent No.: 99 _ 383.05		Milepoints: From: To: Purpose and Need: SAFETY / GUARDRAIL REPLCMNT(P)		\$2,000,000 \$2,000,000
ZVARIOUS	2008	99 _ 384.00	-	IMPLEMENTATION OF THE SMALL MUNICIPAL SEPARATE STORM SEWER	FUNDING PHASE YEAR	AMOUNT
	2008	Parent No.: 99 _ 384.00		SYSTEMS (MS4) WATER QUALITY PROGRAM. Milepoints: From: To: Purpose and Need: RELIABILITY / ENVIRO MITIGATION(P)		\$5,600,000 \$5,600,000
ZVARIOUS	2006	99 _ 500.01	JC-9003	JULIAN CARROLL PARKWAY CORRIDOR ROADSIDE SAFETY AND PRESERVATION	FUNDING PHASE YEAR A	AMOUNT
	2006	Parent No.: 99 _ 500.01		ACTIVITIES. Milepoints: From: To: Purpose and Need: SAFETY / SAFETY(P)	SP C 2010 Total	\$400,000 \$400,000
ZVARIOUS	2006	99 _ 501.01	WK-9001	WENDELL FORD WESTERN KENTUCKY PARKWAY CORRIDOR ROADSIDE SAFETY AND PRESERVATION ACTIVITIES.	FUNDING PHASE YEAR A	AMOUNT
	2006	Parent No.: 99 _ 501.01		Milepoints: From: To: Purpose and Need: SAFETY / SAFETY(P)	SP C 2010 Total	\$683,700 \$683,700
ZVARIOUS	2006	99 <u>502.01</u>	EB-9004	EDWARD BREATHITT PARKWAY CORRIDOR ROADSIDE SAFETY AND PRESERVATION ACTIVITIES.		AMOUNT
	2006	Parent No.: 99 <u>502.01</u>		Milepoints: From: To: Purpose and Need: SAFETY / SAFETY(P)	SP C 2010 Total	\$329,000 \$329,000
ZVARIOUS	2006	99 _ 503.01	WN-9007	WILLIAM NATCHER PARKWAY CORRIDOR ROADSIDE SAFETY AND PRESERVATION ACTIVITIES.		AMOUNT
	2006	Parent No.: 99 _ 503.01		Milepoints: From: To: Purpose and Need: SAFETY / SAFETY(P)	SP C 2010 Total	\$540,000 \$540,000
ZVARIOUS	2006	99 _ 504.01	AU-9005	AUDUBON PARKWAY CORRIDOR ROADSIDE SAFETY AND PRESERVATION ACTIVITIES.	FUNDING PHASE YEAR	AMOUNT
	2006	Parent No.: 99 _ 504.01		Milepoints: From: To: Purpose and Need: SAFETY / SAFETY(P)	SP C 2010 Total	\$185,000 \$185,000
ZVARIOUS	2006	99 _ 505.01	LN-9008	LOUIE NUNN PARKWAY CORRIDOR ROADSIDE SAFETY AND PRESERVATION	FUNDING PHASE YEAR A	AMOUNT
	2006	Parent No.: 99 _ 505.01		ACTIVITIES. Milepoints: From: To: Purpose and Need: SAFETY / SAFETY(P)	SP C 2010 Total	\$680,000 \$680,000

COUNTY	ITEM	NO. & PARENT NO.	ROUTE	LENGTH DESCRIPTION	FUND-SCHEDULING INFORMATION	
ZVARIOUS	2006	99 _ 506.01	BG-9002	MARTHA LAYNE COLLINS BLUEGRASS PARKWAY CORRIDOR ROADSIDE SAFETY AND PRESERVATION ACTIVITIES.		DUNT
	2006	Parent No.: 99 _ 506.01		Milepoints: From: To: Purpose and Need: SAFETY / SAFETY(P)		50,000 50,000
ZVARIOUS	2006	99 _ 507.01	KY-9009	BERT COMBS MOUNTAIN PARKWAY CORRIDOR ROADSIDE SAFETY AND PRESERVATION ACTIVITIES.		DUNT
	2006	Parent No.: 99 _ 507.01		Milepoints: From: To: Purpose and Need: SAFETY / SAFETY(P)		80,000 80,000
ZVARIOUS	2006	99 _ 508.01 Parent No.:	HR-9006	HAL ROGERS PARKWAY CORRIDOR ROADSIDE SAFETY AND PRESERVATION ACTIVITIES.		DUNT
	2006	99 <u>508.01</u>		Milepoints: From: To: Purpose and Need: SAFETY / SAFETY(P)		60,000 60,000
ZVARIOUS	2006	99 _ 900.02	-	DRIVER EDUCATION DRIVE SMART. Milepoints: From: To:		JUNT
	2006	Parent No.: 99 _ 900.02		Mulepoints: From: 10: Purpose and Need: SAFETY / SAFETY-HAZARD ELIM(P)		00,000 00,000
ZVARIOUS	2008	99 _ 900.03	-	DRIVER EDUCATION DRIVE SMART/AREA DEVELOPMENT DISTRICTS (ADD'S)		DUNT
	2008	Parent No.: 99 _ 900.03		Milepoints: From: To: Purpose and Need: SAFETY / SAFETY-HAZARD ELIM(P)		00,000 00,000
ZVARIOUS	2008	99 _ 900.04		DRIVER EDUCATION DRIVE SMART.	FUNDING PHASE YEAR AMO	DUNT
	2008	Parent No.: 99 _ 900.04		Milepoints: From: To: Purpose and Need: SAFETY / SAFETY-HAZARD ELIM(P)		00,000 00,000
ZVARIOUS	2006	99 _ 901.01		WORK ZONE SAFETY (REQ)	FUNDING PHASE YEAR AMO	DUNT
	2006	Parent No.: 99 _ 901.01		Milepoints: From: To: Purpose and Need: SAFETY / SAFETY-HAZARD ELIM(P)		.00,000 00,000
ZVARIOUS	2008	99 _ 901.02	-	WORK ZONE SAFETY (REQ)		DUNT
	2008	Parent No.: 99 _ 901.02		Milepoints: From: To: Purpose and Need: SAFETY / SAFETY-HAZARD ELIM(P)		.00,000 00,000
ZVARIOUS	2006	99 _ 901.04	-	WORK ZONE SAFETY (REQ)		DUNT
	2006	Parent No.: 99 _ 901.04		Milepoints: From: To: Purpose and Need: SAFETY / SAFETY-HAZARD ELIM(P)		.00,000 00,000
ZVARIOUS	2006	99 _ 902.02		LANE DEPARTURE RESURFACING	FUNDING PHASE YEAR AMO	DUNT
	2006	Parent No.: 99 _ 902.02		Milepoints: From: To: Purpose and Need: SAFETY / SAFETY-HAZARD ELIM(P)		00,000 00,000

COUNTY	ITEM NO. & PARENT NO.	ROUTE LENGTH DESCRIPTION	FUND-SCHEDULING INFORMATION
ZVARIOUS	2008 99 _ 902.03	LANE DEPARTURE RESURFACING	FUNDING PHASE YEAR AMOUNT
	Parent No.: 2008 99 _ 902.03	Milepoints: From: To: Purpose and Need: SAFETY / SAFETY-HAZARD ELIM(P)	HES C 2009 \$4,000,000 Total \$4,000,000
ZVARIOUS	2006 99 _ 903.02	- ROADWAY SECTION IMPROVEMENTS	FUNDING PHASE YEAR AMOUNT
	Parent No.: 2006 99 . 903.02	Milepoints: From: To: Purpose and Need: SAFETY / SAFETY-HAZARD ELIM(P)	HES C 2008 \$2,000,000 Total \$2,000,000
ZVARIOUS	2008 99 903.03	- ROADWAY SECTION IMPROVEMENTS Milepoints: From: To:	FUNDING PHASE YEAR AMOUNT
	Parent No.: 2008 99 _ 903.03	Purpose and Need: SAFETY / SAFETY-HAZARD ELIM(P)	HES C 2009 \$2,000,000 Total \$2,000,000
ZVARIOUS	2006 99 _ 904.02	- SAFETY CORRIDORS	FUNDING PHASE YEAR AMOUNT
	Parent No.: 2006 99 . 904.02	Milepoints: From: To: Purpose and Need: SAFETY / SAFETY-HAZARD ELIM(P)	HES C 2008 \$2,400,000 Total \$2,400,000
ZVARIOUS	2008 99 _ 904.03	- SAFETY CORRIDORS	FUNDING PHASE YEAR AMOUNT
	Parent No.: 2008 99 - 904.03	Milepoints: From: To: Purpose and Need: SAFETY / SAFETY-HAZARD ELIM(P)	HES C 2009 \$2,400,000 Total \$2,400,000
ZVARIOUS	2006 99 _ 905.02	- LOW COST IMPROVEMENTS	FUNDING PHASE YEAR AMOUNT
	Parent No.: 2006 99 . 905.02	Milepoints: From: To: Purpose and Need: SAFETY / SAFETY-HAZARD ELIM(P)	HES C 2008 \$2,400,000 Total \$2,400,000
ZVARIOUS	2008 99 _ 905.03	- LOW COST IMPROVEMENTS	FUNDING PHASE YEAR AMOUNT
	Parent No.: 2008 99 _ 905.03	Milepoints: From: To: Purpose and Need: SAFETY / SAFETY-HAZARD ELIM(P)	HES C 2009 \$2,400,000 Total \$2,400,000
ZVARIOUS	2008 99 . 906.01	- MEDIAN GUARDRAIL/CABLE	FUNDING PHASE YEAR AMOUNT
	Parent No.: 2008 99 . 906.01	Milepoints: From: To: Purpose and Need: SAFETY / SAFETY-HAZARD ELIM(P)	HES C 2008 \$1,500,000 Total \$1,500,000
ZVARIOUS	2006 99 _ 907.02	- CIRCUIT RIDER	FUNDING PHASE YEAR AMOUNT
	Parent No.: 2006 99 . 907.02	Milepoints: From: To: Purpose and Need: SAFETY / SAFETY-HAZARD ELIM(P)	HES C 2008 \$200,000 Total \$200,000
ZVARIOUS	2008 99 _ 907.03	- CIRCUIT RIDER	FUNDING PHASE YEAR AMOUNT
	Parent No.: 2008 99 . 907.03	Milepoints: From: To: Purpose and Need: SAFETY / SAFETY-HAZARD ELIM(P)	HES C 2009 \$200,000 Total \$200,000

COUNTY	ITEM	NO. & PARENT NO.	ROUTE	LENGTH	DESCRIPTION	:	FUND-SCHEDU	LING INFORMATION	
ZVARIOUS	2006	99 _ 908.01 Parent No.:	-		E ROUTES TO SCHOOLS (REQ) points: From: To:	FUNDING		YEAR	AMOUNT
	2006	99 - 908.01		-	points: From: 10: ose and Need: SAFETY / SAFETY-HAZARD ELIM(P)	HES	C Total	2008	\$1,000,000 \$1,000,000
ZVARIOUS	2008	Parent No.:	-		SAFE ROUTES TO SCHOOLS (REQ) Milepoints: From: To: Purpose and Need: SAFETY / SAFETY-HAZARD ELIM(P)	FUNDING	PHASE	YEAR	AMOUNT
	2008					HES	C Total	2009	\$1,000,000 \$1,000,000
ZVARIOUS	2006	99 _ 909.01 - Parent No.: 99 _ 909.01		OLDER DRIVER EMPHASIS AREA (REQ) Milepoints: From: To:	FUNDING		YEAR	AMOUNT	
	2006				ose and Need: SAFETY / SAFETY-HAZARD ELIM(P)	HES	C Total	2008	\$250,000 \$250,000
ZVARIOUS	2008	99 _ 909.02	-	OLDER DRIVER EMPHASIS AREA (REQ) Milepoints: From: To: Purpose and Need: SAFETY / SAFETY-HAZARD ELIM(P)	FUNDING		YEAR	AMOUNT	
	2008	Parent No.: 99 _ 909.02			HES	C Total	2009	\$250,000 \$250,000	
ZVARIOUS	2008	99 _ 910.01	99 _ 910.01 -		HIGH RISK RURAL ROADS PROGRAM	FUNDING	PHASE	YEAR	AMOUNT
	2008	Parent No.: 99 _ 910.01		Milepoints: From: To: Purpose and Need: SAFETY / SAFETY-HAZARD ELIM(P)	HES	C Total	2008	\$1,500,000 \$1,500,000	
ZVARIOUS	2006	Parent No.:	-	STA	STATEWIDE SAFETY PROGRAM. Milepoints: From: To: Purpose and Need: SAFETY / SAFETY-HAZARD ELIM(P)	FUNDING	PHASE	YEAR	AMOUNT
	2006					HES	C Total	2011	\$20,400,000 \$20,400,000
ZVARIOUS	2006	99 _ 911.01	-		STATEWIDE SAFETY PROGRAM.	FUNDING	PHASE	YEAR	AMOUNT
	2006	Parent No.: 99 _ 911.01		Milepoints: From: To: Purpose and Need: SAFETY / SAFETY-HAZARD ELIM(P)	HES	C Total	2012	\$20,400,000 \$20,400,000	
ZVARIOUS	2008	99 <u>911.02</u>	1.02 -		STATEWIDE SAFETY PROGRAM. Milepoints: From: To: Purpose and Need: SAFETY / SAFETY-HAZARD ELIM(P)	FUNDING		YEAR	AMOUNT
	2008	Parent No.: 99 _ 911.02				HES	C Total	2013	\$22,100,000 \$22,100,000
ZVARIOUS	2008	99 <u>911.03</u>		STATEWIDE SAFETY PROGRAM.	FUNDING		YEAR	AMOUNT	
	2008	Parent No.: 99 _ 911.03			Milepoints: From: To: Purpose and Need: SAFETY / SAFETY-HAZARD ELIM(P)	HES	C Total	2014	\$22,100,000 \$22,100,000
ZVARIOUS	2008	99 _ 1019.00 -	-	SUPPLEMENT FEDERAL-AID BRIDGE REPLACEMENT PROGRAM.	RAM. FUNDING	F PHASE	YEAR	AMOUNT	
	2008	Parent No.: 99 _ 1019.00			points: From: To: ose and Need: SAFETY / BRIDGE REPLACEMENT(P)	SP	C Total	2010	\$20,000,000 \$20,000,000

COUNTY	ITEM NO. & PARENT NO.	ROUTE LENGTH DESCRIPTION	FUND-SCHEDULING INFORMATION
ZVARIOUS	2008 99 1019.01	- SUPPLEMENT FEDERAL-AID BRIDGE REPLACEMENT PROGRAM. Milepoints: From: To:	FUNDING PHASE YEAR AMOUNT
	Parent No.: 2008 99 . 1019.01	Purpose and Need: SAFETY / BRIDGE REPLACEMENT(P)	SP C 2011 \$20,000,000 Total \$20,000,000
ZVARIOUS	2008 99 _ 1019.02	- SUPPLEMENT FEDERAL-AID BRIDGE REPLACEMENT PROGRAM.	FUNDING PHASE YEAR AMOUNT
	Parent No.: 2008 99 _ 1019.02	Milepoints: From: To: Purpose and Need: SAFETY / BRIDGE REPLACEMENT(P)	SP C 2012 \$20,000,000 Total \$20,000,000
ZVARIOUS	2008 99 1019.03	- SUPPLEMENT FEDERAL-AID BRIDGE REPLACEMENT PROGRAM. Milepoints: From: To:	FUNDING PHASE YEAR AMOUNT
	Parent No.: 2008 99 _ 1019.03	Purpose and Need: SAFETY / BRIDGE REPLACEMENT(P)	SP C 2013 \$20,000,000 Total \$20,000,000
ZVARIOUS	2008 99 1019.04	- SUPPLEMENT FEDERAL-AID BRIDGE REPLACEMENT PROGRAM. Milepoints: From: To:	FUNDING PHASE YEAR AMOUNT
	Parent No.: 2008 99 _ 1019.04	Milepoints: From: To: Purpose and Need: SAFETY / BRIDGE REPLACEMENT(P)	SP C 2014 \$20,000,000 Total \$20,000,000
ZVARIOUS	2004 99 1063.04	- STATEWIDE UNDERWATER BRIDGE INSPECTION	FUNDING PHASE YEAR AMOUNT
	Parent No.: 2004 99 . 1063.04	Milepoints: From: To: Purpose and Need: SAFETY / BRIDGE INSPECTION(P)	BRX C 2008 \$300,000 Total \$300,000
ZVARIOUS	2004 99 _ 1063.05	- STATEWIDE UNDERWATER BRIDGE INSPECTION	FUNDING PHASE YEAR AMOUNT
	Parent No.: 2004 99 . 1063.05	Milepoints: From: To: Purpose and Need: SAFETY / BRIDGE INSPECTION(P)	BRX C 2009 \$300,000 Total \$300,000
ZVARIOUS	2004 99 _ 1063.06	- STATEWIDE UNDERWATER BRIDGE INSPECTION	FUNDING PHASE YEAR AMOUNT
	Parent No.: 2004 99 _ 1063.06	Milepoints: From: To: Purpose and Need: SAFETY / BRIDGE INSPECTION(P)	BRX C 2010 \$300,000 Total \$300,000
ZVARIOUS	2006 99 1063.07	- STATEWIDE UNDERWATER BRIDGE INSPECTION	FUNDING PHASE YEAR AMOUNT
	Parent No.: 2006 99 . 1063.07	Milepoints: From: To: Purpose and Need: SAFETY / BRIDGE INSPECTION(P)	BRX C 2011 \$300,000 Total \$300,000
ZVARIOUS	2006 99 1063.08	- STATEWIDE UNDERWATER BRIDGE INSPECTION	FUNDING PHASE YEAR AMOUNT
	Parent No.: 2006 99 . 1063.08	Milepoints: From: To: Purpose and Need: SAFETY / BRIDGE INSPECTION(P)	BRX C 2012 \$300,000 Total \$300,000
ZVARIOUS	2008 99 _ 1063.09	- STATEWIDE UNDERWATER BRIDGE INSPECTION	FUNDING PHASE YEAR AMOUNT
	Parent No.: 2008 99 . 1063.09	Milepoints: From: To: Purpose and Need: SAFETY / BRIDGE INSPECTION(P)	BRX C 2013 \$350,000 Total \$350,000

COUNTY	ITEM NO. & PARENT NO.	ROUTE LENGTH DESCRIPTION	FUND-SCHEDULING INFORMATION
ZVARIOUS	2008 99 1063.10	- STATEWIDE UNDERWATER BRIDGE INSPECTION Milepoints: From: To:	FUNDING PHASE YEAR AMOUNT
	Parent No.: 2008 99 . 1063.10	Purpose and Need: SAFETY / BRIDGE INSPECTION(P)	BRX C 2014 \$350,000 Total \$350,000
ZVARIOUS	1998 99 _ 1065.00	- "SPECIALIZED CONTRACTS". (2006BOPP)	FUNDING PHASE YEAR AMOUNT
	Parent No.: 1998 99 . 1065.00	Milepoints: From: To: Purpose and Need: RELIABILITY / DESIGN ENGINEERING(O)	SP C 2010 \$941,900 Total \$941,900
ZVARIOUS	2000 99 <u>1071.00</u>	- ESTABLISH STATEWIDE PROGRAM TO FUND BRIDGE SCOUR COUNTER- MEASURES FOR STATE-MAINTAINED BRIDGES	FUNDING PHASE YEAR AMOUNT
	Parent No.: 2000 99 <u>1071.00</u>	Milepoints: From: To: Purpose and Need: SAFETY / BRIDGE INSPECTION(P)	BRO C 2008 \$2,000,000 Total \$2,000,000
ZVARIOUS	2008 99 _ 1073.04	- STATEWIDE "BRO" FUNDS.	FUNDING PHASE YEAR AMOUNT
	Parent No.: 2008 99 . 1073.04	Milepoints: From: To: Purpose and Need: RELIABILITY / BRIDGE REPLACEMENT(P)	BRO C 2011 \$9,500,000 Total \$9,500,000
ZVARIOUS	2008 99 _ 1073.05	- STATEWIDE "BRO" FUNDS.	FUNDING PHASE YEAR AMOUNT
	Parent No.: 2008 99 . 1073.05	Milepoints: From: To: Purpose and Need: RELIABILITY / BRIDGE REPLACEMENT(P)	BRO C 2012 \$1,500,000 Total \$1,500,000
ZVARIOUS	2008 99 _ 1074.05	- STATEWIDE OFF SYSTEM BRIDGE REPLACEMENT PROJECTS.	FUNDING PHASE YEAR AMOUNT
	Parent No.: 2008 99 . 1074.05	Milepoints: From: To: Purpose and Need: RELIABILITY / BRIDGE REPLACEMENT(P)	BRZ C 2012 \$7,800,000 Total \$7,800,000
ZVARIOUS	2008 99 _ 1074.06	- STATEWIDE OFF SYSTEM BRIDGE REPLACEMENT PROJECTS.	FUNDING PHASE YEAR AMOUNT
	Parent No.: 2008 99 <u>1074.06</u>	Milepoints: From: To: Purpose and Need: RELIABILITY / BRIDGE REPLACEMENT(P)	BRZ C 2013 \$8,600,000 Total \$8,600,000
ZVARIOUS	2008 99 _ 1074.07	- STATEWIDE OFF SYSTEM BRIDGE REPLACEMENT PROJECTS.	FUNDING PHASE YEAR AMOUNT
	Parent No.: 2008 99 _ 1074.07	Milepoints: From: To: Purpose and Need: RELIABILITY / BRIDGE REPLACEMENT(P)	BRZ C 2014 \$6,000,000 Total \$6,000,000
ZVARIOUS	2008 99 _ 1075.04	- STATEWIDE "BRX" FUNDS.	FUNDING PHASE YEAR AMOUNT
	Parent No.: 2008 99 _ 1075.04	Milepoints: From: To: Purpose and Need: RELIABILITY / BRIDGE REPLACEMENT(P)	BRX C 2011 \$3,000,000 Total \$3,000,000
ZVARIOUS	2008 99 _ 1075.05	- STATEWIDE "BRX" FUNDS.	FUNDING PHASE YEAR AMOUNT
	Parent No.: 2008 99 . 1075.05	Milepoints: From: To: Purpose and Need: RELIABILITY / BRIDGE REPLACEMENT(P)	BRX C 2012 \$2,000,000 Total \$2,000,000

COUNTY	ITEM	I NO. & PARENT NO.	ROUTE	LENGTH	DESCRIPTION		FU	JND-SCHEDU	LING INFORMAT	TION
ZVARIOUS	2008	99 _ 1075.06	-	STA	TEWIDE "BRX" FUNDS.		FUNDING	PHASE	YEAR	AMOUNT
		Parent No.:			points: From: To:		BRX	С	2013	\$3,700,000
	2008	99 . 1075.06		Purp	ose and Need: RELIABILITY / BRIDGE REPL	ACEMENT(P)		Total		\$3,700,000
ZVARIOUS	2008	99 _ 1075.07	-	STA	TEWIDE "BRX" FUNDS.		FUNDING	PHASE	YEAR	AMOUNT
		Parent No.:			points: From: To:		BRX	С	2014	\$3,000,000
	2008	99 . 1075.07		Purp	ose and Need: RELIABILITY / BRIDGE REPL	ACEMENT(P)		Total		\$3,000,000
ZVARIOUS	2006	99 _ 1080.00	-		(STATEWIDE PROJECT) REFERENCE MAR	KERS IN HIGHWAY DISTRICTS	FUNDING	PHASE	YEAR	AMOUNT
		Parent No.:			5,6,7,8, AND 11. (2006BOPC). points: From: To:		SP	D	2010	\$300,000
	2004	99 _ 66.03			ose and Need: RELIABILITY / ITS(P)			Total		\$300,000
ZVARIOUS	2008	99 _ 2700.00	-	PAV	VEMENT PREVENTATIVE MAINTENANCE P	ROGRAM.	FUNDING	PHASE	YEAR	AMOUNT
		Parent No.:			points: From: To:		SP	С	2010	\$5,000,000
	2008	99 . 2700.00		Purp	ose and Need: SAFETY / PAVEMENT REHAB	PRI(P)		Total		\$5,000,000
ZVARIOUS	2008	99 _ 2700.01	-	PAV	VEMENT PREVENTATIVE MAINTENANCE P	ROGRAM.	FUNDING	PHASE	YEAR	AMOUNT
		Parent No.:			points: From: To:		SP	С	2011	\$5,000,000
	2008	99 . 2700.01		Purp	ose and Need: SAFETY / PAVEMENT REHAB	-PRI(P)		Total		\$5,000,000
ZVARIOUS	2008	99 _ 2700.02	-	PAV	VEMENT PREVENTATIVE MAINTENANCE P	ROGRAM.	FUNDING	PHASE	YEAR	AMOUNT
		Parent No.:		Mile	points: From: To:		SP	С	2012	\$5,000,000
	2008	99 . 2700.02		Purp	ose and Need: SAFETY / PAVEMENT REHAB	-PRI(P)		Total		\$5,000,000
ZVARIOUS	2008	99 _ 2700.03	-	PAV	VEMENT PREVENTATIVE MAINTENANCE P	ROGRAM.	FUNDING	PHASE	YEAR	AMOUNT
		Parent No.:		Mile	points: From: To:		SP	С	2013	\$5,000,000
	2008	99 _ 2700.03		Purp	ose and Need: SAFETY / PAVEMENT REHAB	-PRI(P)		Total		\$5,000,000
ZVARIOUS	2008	99 _ 2700.04	-	PAV	/EMENT PREVENTATIVE MAINTENANCE P	ROGRAM.	FUNDING	PHASE	YEAR	AMOUNT
		Parent No.:			points: From: To:		SP	С	2014	\$5,000,000
	2008	99 _ 2700.04		Purp	ose and Need: SAFETY / PAVEMENT REHAB	PRI(P)		Total		\$5,000,000
ZVARIOUS	2008	99 _ 2800.00	-	BOI	LSTER FD05 RESURFACING PROGRAM.		FUNDING	PHASE	YEAR	AMOUNT
		Parent No.:			points: From: To:		SP	С	2010	\$30,000,000
	2008	99 _ 2800.00		Purp	ose and Need: SAFETY / RESURFACING(P)			Total		\$30,000,000
ZVARIOUS	2008	99 _ 2800.01	-	BOI	LSTER FD05 RESURFACING PROGRAM.		FUNDING	PHASE	YEAR	AMOUNT
		Parent No.:			points: From: To:		SP	С	2011	\$30,000,000
	2008	99 . 2800.01		Purp	ose and Need: SAFETY / RESURFACING(P)			Total		\$30,000,000
								Total		<i>\$30,000,000</i>

COUNTY	ITEM NO. & PAR	ENT NO. ROUTE	LENGTH DESCRIPTION	FUND-SCHEDULING INFORMATION
ZVARIOUS	2008 99 _		BOLSTER FD05 RESURFACING PROGRAM.	FUNDING PHASE YEAR AMOUNT
	Parent No 2008 99 - 2	.: 2800.02	Milepoints: From: To: Purpose and Need: SAFETY / RESURFACING(P)	SP C 2012 \$30,000,000
	2000 77 -			Total \$30,000,000
ZVARIOUS	2008 99 .	2800.03 -	BOLSTER FD05 RESURFACING PROGRAM.	FUNDING PHASE YEAR AMOUNT
	Parent No		Milepoints: From: To: Purpose and Need: SAFETY / RESURFACING(P)	SP C 2013 \$30,000,000
	2008 99 . 1	2800.03		Total \$30,000,000
ZVARIOUS	2008 99 .	2800.04 -	BOLSTER FD05 RESURFACING PROGRAM.	FUNDING PHASE YEAR AMOUNT
	Parent No		Milepoints: From: To: Purpose and Need: SAFETY / RESURFACING(P)	SP C 2014 \$30,000,000
	2008 99 _ 2	2800.04	rurpose and Need: SAFETT / KESUKFACING(F)	Total \$30,000,000
ZVARIOUS	2008 99	8500.00 -	SCHOOL TURN LANE PROJECTS. (08CCN)	FUNDING PHASE YEAR AMOUNT
	Parent No		Milepoints: From: To:	SP C 2010 \$5,000,000
	2008 99 _ 3	3500.00	Purpose and Need: SAFETY / SAFETY(P)	Total \$5,000,000
ZVARIOUS	2006 99 -	9065.02 I-65	GARVEE BOND DEBT SERVICE FOR I-65. (JM01-FD53 "IM" COMPONENT)	FUNDING PHASE YEAR AMOUNT
	Parent No		Milepoints: From: To:	IM C 2008 \$9,600,000
	2006 99 -	9065.02	Purpose and Need: RELIABILITY / MAJOR WIDENING(O)	Total \$9,600,000
ZVARIOUS	2006 99 _	9065.03 I-65	GARVEE BOND DEBT SERVICE FOR I-65. (JM01-FD53 "NH" COMPONENT)	FUNDING PHASE YEAR AMOUNT
	Parent No		Milepoints: From: To:	NH C 2008 \$14,500,000
	2006 99 -	0065.03	Purpose and Need: RELIABILITY / MAJOR WIDENING(O)	Total \$14,500,000
ZVARIOUS	2006 99 -	9065.04 I-65	GARVEE BOND DEBT SERVICE FOR I-65. (JM01-FD53 "IM" COMPONENT)	FUNDING PHASE YEAR AMOUNT
	Parent No		Milepoints: From: To:	IM C 2009 \$9,600,000
	2006 99 _ 9	0065.04	Purpose and Need: RELIABILITY / MAJOR WIDENING(O)	Total \$9,600,000
ZVARIOUS	2006 99	9065.05 I-65	GARVEE BOND DEBT SERVICE FOR I-65. (JM01-FD53 "NH" COMPONENT)	FUNDING PHASE YEAR AMOUNT
	Parent No		Milepoints: From: To:	NH C 2009 \$14,500,000
	2006 99 .	9065.05	Purpose and Need: RELIABILITY / MAJOR WIDENING(O)	Total \$14,500,000
ZVARIOUS	2006 99	9065.06 I-65	GARVEE BOND DEBT SERVICE FOR I-65. (JM01-FD53 "IM" COMPONENT)	FUNDING PHASE YEAR AMOUNT
	Parent No		Milepoints: From: To:	IM C 2010 \$9,600,000
	2006 99 .	9065.06	Purpose and Need: RELIABILITY / MAJOR WIDENING(O)	Total \$9,600,000
		9065.07 I-65	GARVEE BOND DEBT SERVICE FOR I-65. (JM01-FD53 "NH" COMPONENT)	FUNDING PHASE YEAR AMOUNT
ZVARIOUS	2006 99 _			
ZVARIOUS	2006 99 _ Parent No		Milepoints: From: To: Purpose and Need: RELIABILITY / MAJOR WIDENING(O)	NH C 2010 \$14,500,000

COUNTY	ITEM NO. & PARENT NO.	ROUTE	LENGTH	DESCRIPTION	FUND-SCHEDULING INFORMATION	
ZVARIOUS	2006 99 _ 9065.08 Parent No.: 2006 99 _ 9065.08	I-65	Milepoin	EE BOND DEBT SERVICE FOR I-65. (JM01-FD53 ''IM'' COMPONENT) ats: From: To: and Need: RELIABILITY / MAJOR WIDENING(O)	FUNDINGPHASEYEARIMC2011	AMOUNT \$9,600,000
					Total	\$9,600,000
ZVARIOUS	2006 99 9065.09	I-65		EE BOND DEBT SERVICE FOR I-65. (JM01-FD53 "NH" COMPONENT) ats: From: To:	FUNDING PHASE YEAR	AMOUNT
	Parent No.: 2006 99 _ 9065.09			and Need: RELIABILITY / MAJOR WIDENING(O)	NH C 2011 Total	\$14,500,000 \$14,500,000
ZVARIOUS	2006 99 9065.10	I-65		EE BOND DEBT SERVICE FOR I-65. (JM01-FD53 "IM" COMPONENT) ats: From: To:	FUNDING PHASE YEAR	AMOUNT
	Parent No.: 2006 99 _ 9065.10			tts: From: To: and Need: RELIABILITY / MAJOR WIDENING(O)	IM C 2012	\$9,600,000
					Total	\$9,600,000
ZVARIOUS	2006 99 _ 9065.11	I-65	GARVE	E BOND DEBT SERVICE FOR I-65. (JM01-FD53 "NH" COMPONENT)	FUNDING PHASE YEAR	AMOUNT
	Parent No.:		-	nts: From: To: and Need: RELIABILITY / MAJOR WIDENING(O)	NH C 2012	\$14,500,000
	2006 99 . 9065.11		rurpose a	anu Neu; KELIADILII I / MAJOK WIDENING(O)	Total	\$14,500,000
ZVARIOUS	2008 99 9065.12	I-65	GARVE	E BOND DEBT SERVICE FOR 1-65. (JM01-FD53 "IM" COMPONENT)	FUNDING PHASE YEAR	AMOUNT
	Parent No.:		•	nts: From: To: and Need: RELIABILITY / MAJOR WIDENING(O)	IM C 2013	\$9,600,000
	2008 99 9065.12		rurpose a	and Need: RELIABILITY / MAJOK WIDENING(U)	Total	\$9,600,000
ZVARIOUS	2008 99 9065.13	I-65	GARVE	EE BOND DEBT SERVICE FOR I-65. (JM01-FD53 "NH" COMPONENT)	FUNDING PHASE YEAR	AMOUNT
	Parent No.:		•	nts: From: To: and Need: RELIABILITY / MAJOR WIDENING(O)	NH C 2013	\$14,500,000
	2008 99 9065.13		Purpose a	and Need: KELIABILITY / MAJOK WIDENING(O)	Total	\$14,500,000
ZVARIOUS	2008 99 _ 9065.14	I-65	GARVE	E BOND DEBT SERVICE FOR I-65. (JM01-FD53 "IM" COMPONENT)	FUNDING PHASE YEAR	AMOUNT
	Parent No.:		•	tts: From: To:	IM C 2014	\$9,600,000
	2008 99 _ 9065.14		Purpose a	and Need: RELIABILITY / MAJOR WIDENING(O)	Total	\$9,600,000
ZVARIOUS	2008 99 _ 9065.15	I-65	GARVE	E BOND DEBT SERVICE FOR 1-65. (JM01-FD53 "NH" COMPONENT)	FUNDING PHASE YEAR	AMOUNT
	Parent No.:			nts: From: To: and Need: RELIABILITY / MAJOR WIDENING(O)	NH C 2014	\$14,500,000
	2008 99 9065.15		Purpose a	and need: KELIABILITY / MAJOK WIDENING(O)	Total	\$14,500,000
ZVARIOUS	2008 99 _ 9068.00	US-68		Y 80 LAKE BARKLEY AND KENTUCKY LAKE GARVEE BOND DEBT	FUNDING PHASE YEAR	AMOUNT
	Parent No.:			CE (BRO). ats: From: To:	BRO C 2011	\$10,000,000
	2008 99 . 9068.00			and Need: SAFETY / BRIDGE REPLACEMENT(P)	Total	\$10,000,000
ZVARIOUS	2008 99 _ 9068.01	US-60		Y 80 LAKE BARKLEY AND KENTUCKY LAKE GARVEE BOND DEBT	FUNDING PHASE YEAR	AMOUNT
	Parent No.:			CE (BRO). tts: From: To:	BRO C 2012	\$15,000,000
	2008 99 . 9068.01		Purpose a	and Need: SAFETY / BRIDGE REPLACEMENT(P)	Total	\$15,000,000

COUNTY	ITEM NO. & PARENT NO.	ROUTE I	LENGTH DESCRIPTION	FUND-SCHEDULING INFORMATION
ZVARIOUS	2008 99 . 9068.02 Parent No.: 2008 99 . 9068.02	US-68	.001 US 68/KY 80 LAKE BARKLEY AND KENTUCKY LAKE GARVEE BOND DEBT SERVICE (BR0). Milepoints: From: To: Purpose and Need: SAFETY / BRIDGE REPLACEMENT(P)	FUNDING PHASE YEAR AMOUNT BRO C 2013 \$25,000,000 Total \$25,000,000
ZVARIOUS	2008 99 _ 9068.03 Parent No.: 2008 99 _ 9068.03	US-68	.001 US 68/KY 80 LAKE BARKLEY AND KENTUCKY LAKE GARVEE BOND DEBT SERVICE (BRO). Milepoints: From: To: Purpose and Need: SAFETY / BRIDGE REPLACEMENT(P)	FUNDING PHASE YEAR AMOUNT BRO C 2014 \$33,000,000 Total \$33,000,000
ZVARIOUS	2006 99 9075.02 Parent No.: 2006 99 9075.02	1-75	GARVEE BOND DEBT SERVICE FOR I-75. (JM02-FD53 "IM" COMPONENT) Milepoints: From: To: Purpose and Need: RELIABILITY / MAJOR WIDENING(O)	FUNDING PHASE YEAR AMOUNT IM C 2008 \$8,200,000 Total \$8,200,000
ZVARIOUS	2006 99 _ 9075.03 Parent No.: 2006 99 _ 9075.03	1-75	GARVEE BOND DEBT SERVICE FOR I-75. (JM02-FD53 "NH" COMPONENT) Milepoints: From: To: Purpose and Need: RELIABILITY / MAJOR WIDENING(O)	FUNDING PHASE YEAR AMOUNT NH C 2008 \$12,300,000 Total \$12,300,000
ZVARIOUS	2006 99 _ 9075.04 Parent No.: 2006 99 _ 9075.04	1-75	GARVEE BOND DEBT SERVICE FOR I-75. (JM02-FD53 "IM" COMPONENT) Milepoints: From: To: Purpose and Need: RELIABILITY / MAJOR WIDENING(O)	FUNDING PHASE YEAR AMOUNT IM C 2009 \$8,200,000 Total \$8,200,000
ZVARIOUS	2006 99 _ 9075.05 Parent No.: 2006 99 _ 9075.05	1-75	GARVEE BOND DEBT SERVICE FOR 1-75. (JM02-FD53 "NH" COMPONENT) Milepoints: From: To: Purpose and Need: RELIABILITY / MAJOR WIDENING(O)	FUNDING PHASE YEAR AMOUNT NH C 2009 \$12,300,000 Total \$12,300,000
ZVARIOUS	2006 99 _ 9075.06 Parent No.: 2006 99 _ 9075.06	I-75	GARVEE BOND DEBT SERVICE FOR I-75. (JM02-FD53 "IM" COMPONENT) Milepoints: From: To: Purpose and Need: RELIABILITY / MAJOR WIDENING(O)	FUNDING PHASE YEAR AMOUNT IM C 2010 \$8,200,000 Total \$8,200,000
ZVARIOUS	2006 99 _ 9075.07 Parent No.: 2006 99 _ 9075.07	I-75	GARVEE BOND DEBT SERVICE FOR I-75. (JM02-FD53 "NH" COMPONENT) Milepoints: From: To: Purpose and Need: RELIABILITY / MAJOR WIDENING(O)	FUNDING PHASE YEAR AMOUNT NH C 2010 \$12,300,000 Total \$12,300,000
ZVARIOUS	2006 99 9075.08 Parent No.: 2006 99 9075.08	I-75	GARVEE BOND DEBT SERVICE FOR 1-75. (JM02-FD53 "IM" COMPONENT) Milepoints: From: To: Purpose and Need: RELIABILITY / MAJOR WIDENING(O)	FUNDING PHASE YEAR AMOUNT IM C 2011 \$8,200,000 Total \$8,200,000
ZVARIOUS	2006 99 _ 9075.09 Parent No.: 2006 99 _ 9075.09	I-75	GARVEE BOND DEBT SERVICE FOR I-75. (JM02-FD53 "NH" COMPONENT) Milepoints: From: To: Purpose and Need: RELIABILITY / MAJOR WIDENING(O)	FUNDING PHASE YEAR AMOUNT NH C 2011 \$12,300,000 Total \$12,300,000

THRU FY - 2014 FY -2008

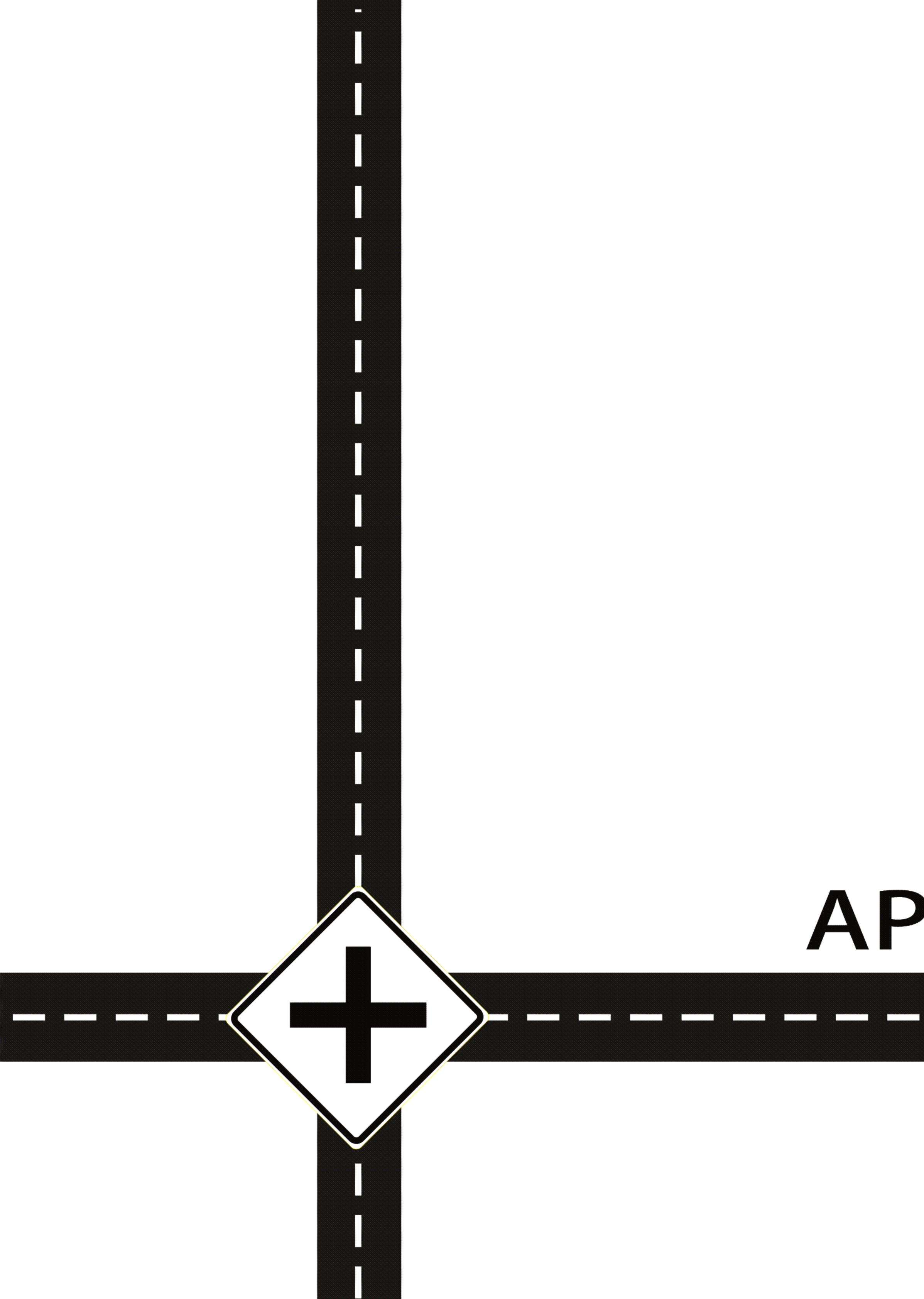
FU	ND-SCI	HEDUL	ING .	INFO	RMA	TIO	N

COUNTY	ITEM NO. & PARENT NO.	ROUTE LENGTH	DESCRIPTION	FUND-SCHEDULING INFORMATION	
ZVARIOUS	2006 99 9075.10		GARVEE BOND DEBT SERVICE FOR I-75. (JM02-FD53 "IM" COMPONENT)		AMOUNT
	Parent No.: 2006 99 . 9075.10		lilepoints: From: To: rrpose and Need: RELIABILITY / MAJOR WIDENING(O)		\$8,200,000 \$8,200,000
ZVARIOUS	2006 99 _ 9075.11	I-75 G	ARVEE BOND DEBT SERVICE FOR I-75. (JM02-FD53 "NH" COMPONENT)	FUNDING PHASE YEAR	AMOUNT
	Parent No.: 2006 99 _ 9075.11		lilepoints: From: To: rrpose and Need: RELIABILITY / MAJOR WIDENING(O)		\$12,300,000 \$12,300,000
ZVARIOUS	2008 99 _ 9075.12		ARVEE BOND DEBT SERVICE FOR I-75. (JM02-FD53 "IM" COMPONENT)	FUNDING PHASE YEAR	AMOUNT
	Parent No.: 2008 99 _ 9075.12		lilepoints: From: To: rrpose and Need: RELIABILITY / MAJOR WIDENING(O)		\$8,200,000 \$8,200,000
ZVARIOUS	2008 99 _ 9075.13		ARVEE BOND DEBT SERVICE FOR I-75. (JM02-FD53 "NH" COMPONENT)	FUNDING PHASE YEAR	AMOUNT
	Parent No.: 2008 99 _ 9075.13		lilepoints: From: To: rrpose and Need: RELIABILITY / MAJOR WIDENING(O)		\$12,300,000 \$12,300,000
ZVARIOUS	2008 99 _ 9075.14		ARVEE BOND DEBT SERVICE FOR I-75. (JM02-FD53 "IM" COMPONENT)		AMOUNT
	Parent No.:Milepoints: From:To:200899 - 9075.14Purpose and Need: RELIABILITY / MAJOR WIDENING(O)		•		\$8,200,000 \$8,200,000
ZVARIOUS	2008 99 9075.15		ARVEE BOND DEBT SERVICE FOR I-75. (JM02-FD53 "NH" COMPONENT)	FUNDING PHASE YEAR	AMOUNT
	Parent No.: 2008 99 _ 9075.15		lilepoints: From: To: rrpose and Need: RELIABILITY / MAJOR WIDENING(O)		\$12,300,000 \$12,300,000
ZVARIOUS	2008 99 <u>9659.00</u>		ARVEE BOND DEBT SERVICE FOR LOUISVILLE BRIDGES PROJECT. (JM04-FD53 IM" COMPONENT)		AMOUNT
	Parent No.: 2008 99 <u>9</u> 659.00		lilepoints: From: To: rrpose and Need: RELIABILITY / MAJOR WIDENING(O)		\$16,000,000 \$16,000,000
ZVARIOUS	2008 99 9659.01		ARVEE BOND DEBT SERVICE FOR LOUISVILLE BRIDGES PROJECT. (JM04-FD53 NH" COMPONENT)		AMOUNT
	Parent No.: 2008 99 _ 9659.01		lilepoints: From: To: rrpose and Need: RELIABILITY / NEW ROUTE(O)		\$24,000,000 \$24,000,000
ZVARIOUS	2008 99 _ 9659.02		ARVEE BOND DEBT SERVICE FOR LOUISVILLE BRIDGES PROJECT. (JM04-FD53 IM'' COMPONENT)		AMOUNT
	Parent No.: 2008 99 _ 9659.02		lilepoints: From: To: urpose and Need: RELIABILITY / NEW ROUTE(O)		\$16,000,000 \$16,000,000
ZVARIOUS	2008 99 9659.03		ARVEE BOND DEBT SERVICE FOR LOUISVILLE BRIDGES PROJECT. (JM04-FD53 NH" COMPONENT)		AMOUNT
	Parent No.: 2008 99 - 9659.03	Μ	lilepoints: From: To: rpose and Need: RELIABILITY / NEW ROUTE(O)		\$24,000,000 \$24,000,000


FY - 2008

THRU FY - 2014

COUNTY	ITEM NO. & PARENT NO.	RENT NO. ROUTE LENGTH DESCRIPTION FUND-SCHEDULING INFORMATION						
ZVARIOUS	2008 99 <u>9659.04</u> Parent No.: 2008 99 9659.02	- GARVEE BOND DEBT SERVICE FOR LOUISVILLE BRIDGES PROJECT. (JM04-FD53 "IM" COMPONENT) Milepoints: From: To: Purpose and Need: RELIABILITY / NEW ROUTE(O)	FUNDING PHASE YEAR IM C 2013 Total	AMOUNT \$16,000,000 \$16,000,000				
ZVARIOUS	2008 99 _ 9659.05 Parent No.: 2008 99 _ 9659.05	- GARVEE BOND DEBT SERVICE FOR LOUISVILLE BRIDGES PROJECT. (JM04-FD53 "NH" COMPONENT) Milepoints: From: To: Purpose and Need: RELIABILITY / NEW ROUTE(O)	FUNDING PHASE YEAR NH C 2013 Total	AMOUNT \$24,000,000 \$24,000,000				
ZVARIOUS	2008 99 _ 9659.06 Parent No.: 2008 99 _ 9659.02	- GARVEE BOND DEBT SERVICE FOR LOUISVILLE BRIDGES PROJECT. (JM04-FD53 "IM" COMPONENT) Milepoints: From: To: Purpose and Need: RELIABILITY / NEW ROUTE(O)	FUNDING PHASE YEAR IM C 2014 Total	AMOUNT \$16,000,000 \$16,000,000				
ZVARIOUS	2008 99 _ 9659.07 Parent No.: 2008 99 _ 9659.07	- GARVEE BOND DEBT SERVICE FOR LOUISVILLE BRIDGES PROJECT. (JM04-FD53 "NH" COMPONENT) Milepoints: From: To: Purpose and Need: RELIABILITY / NEW ROUTE(O)	FUNDING PHASE YEAR NH C 2014 Total	AMOUNT \$24,000,000 \$24,000,000				



APPENDICES



APPENDIX A "GARVEE" Status

During the 2005 and 2006 legislative sessions, the KYTC was provided enabling legislation and approval to pursue a specific group of interstate widening projects through \$440 million of innovative financing known as "Grant Anticipation Revenue Vehicles (GARVEEs)." This financing technique is permitted by federal law and involves the commitment of future federal-aid appropriations as leveraging for current year highway improvements. The primary benefit of such an arrangement is that major highway improvements can be purchased at today's prices and paid for with interest over a multi-year timeframe. The application of the GARVEE principle is very similar to home mortgage financing but is used to purchase major highway investments when "pay-as-you-go" is not the desirable course.

As permitted by the 2005 and 2006 General Assembly, the KYTC has let to construction the following major interstate widening projects:

- Interstate 65: Widen to six lanes from the Tennessee State line to Bowling Green (total cost \$240 million)
- Interstate 75: Widen to six lanes from the end of the current six-lane section in northern Scott County to the current six-lane section south of KY 22 in Grant County (total cost \$200 million)

(GARVEE projects are shown on the following page.)

Each of these interstate widening projects constitutes a necessary investment in Kentucky's future. The need to accommodate both people movement and freight movement in each of these highway corridors is critical to Kentucky's economy in the years ahead. Each of these routes (see the map) currently carries a disproportionately high percentage of truck traffic, and forecasts call for the number of trucks in the traffic stream to continue to increase as the North Highway American Free Trade Agreement (NAFTA) continues to yield higher and higher volumes of freight from Latin America to Canada. Total Cost\$200 million The KYTC has worked with the FHWA to develop a "direct GARVEE" 75 package, financed over a 12-year period, as the methodology for building the interstate widening projects listed above. Without GARVEEs, these projects would have continued to be piecemealed over time, and likely not completed until the Year 2015 to 2020. The innovative idea of GARVEEs, along with determined state leadership, is vielding the kind of realistic solution necessary to reverse the "always behind" mentality of the past and help restore hope to Kentucky's transportation Total Cost\$240 million program.

LISTING OF AWARDED GARVEE BOND PROGRAM PROJECTS (AS OF FEBRUARY 9, 2008)

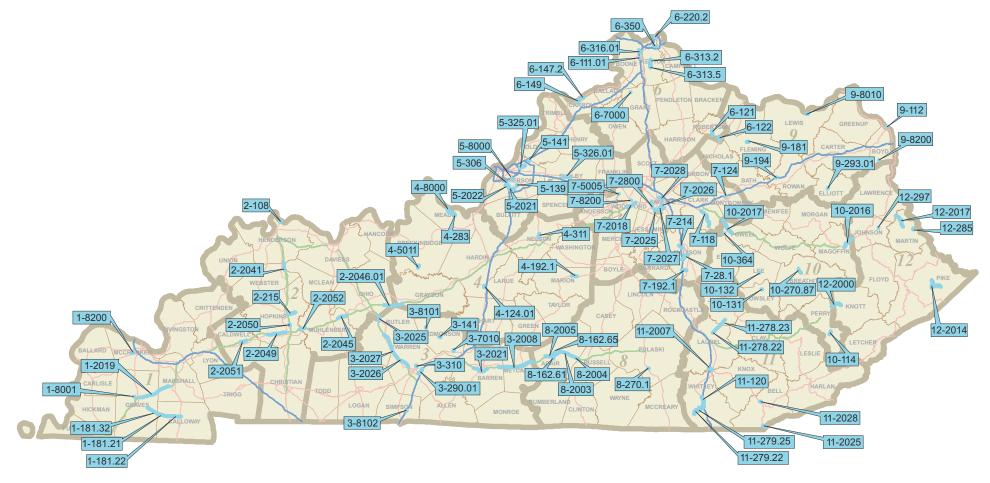
LETTING DATE	DIST ITEMNO	COUNTY	PREFIX ROUTENO	TYPE OF WORK	PROJECT DESCRIPTION	PHASE	FUND	AMOUNT
					TENN. STATE LINE- ELIZABETHTOWN; WIDEN I-65 TO 6-LANES FROM SIMS RD TO 1.53MI SOUTH OF THE BARREN RIVER BRIDGES INCLUDING INTERCHANGE AT WILLIAM H. NATCHER PARKWAY. (IM			
06-SEP-05	3 9.01	WARREN	1 65	MAJOR WIDENING(O)	SHARE)(GARVEE) WIDEN I-65 TO 6 LANES FROM 0.23 MI SOUTH OF THE TENNESSEE STATE LINE TO 0.9 MI SOUTH OF THE KY-100 INTERCHANGE. (GARVEE-JM01	C	JM1	34,574,548
11-MAY-06	3 10.15	SIMPSON	I 65	MAJOR WIDENING(O)	COMPONENT) WIDEN I-65 TO 6 LANES FROM	С	JM1	61,807,395
26-FEB-07	3 10.35	SIMPSON			0.9 MI SOUTH OF KY-100 INTERCHANGE TO 1.07 MI SOUTH OF SALEM ROAD.	С	JM1	00.070.050
		SIMPSON /	1 65	MAJOR WIDENING(O)	(GARVEE-JM01 COMPONENT) WIDEN I-65 TO 6 LANES FROM 1.07 MI SOUTH OF SALEM ROAD TO 0.14 MI NORTH OF KY-240. (GARVEE-JM01			63,372,953
25-JUL-07	3 10.41	WARREN	I 65	MAJOR WIDENING(O)	COMPONENT)(2006BOPP)	С	JM1	44,075,769
19-NOV-07	3 10.51	WARREN	I 65	MAJOR WIDENING(O)	WIDEN I-65 TO 6 LANES FROM 0.14 MI NORTH OF KY-240 TO 0.14 MI NORTH OF SIMS ROAD. (GARVEE-JM01 COMPONENT)	С	JM1	30,899,070
					LEXINGTON-COVINGTON; FROM SOUTH OF KY-36 (MP 153.30) TO 0.8MI SOUTH OF KY-22 (MP 157.70). (CONSTRUCTION SECTION-1C) (NH SHARE) (INCLUDES MAINLINE PAVING OF I-75 THROUGH BARNES PIKE			
30-JUN-05	6 72.06	GRANT	l 75	MAJOR WIDENING(O)	I-CHNG)(JM02)	С	JM2	24,740,000

LISTING OF AWARDED GARVEE BOND PROGRAM PROJECTS (AS OF FEBRUARY 9, 2008)

LETTING DATE	DIST	ITEMNO	COUNTY	PREFIX ROUTE	NO TYPE OF WORK	PROJECT DESCRIPTION	PHASE	FUND	AMOUNT
03-NOV-06	6	72.14	GRANT	1 75	MAJOR WIDENING(O)	LEXINGTON-COVINGTON; FROM HEEKIN PIKE UNDERPASS, N TO 0.8MI S OF KY-36 (CONSTRUCTION SECTION-2A) (GARVEE-JM02 COMPONENT)		JM2	14,238,802
22-NOV-06	6	72.2	SCOTT	I 75	MAJOR WIDENING(O)	LEXINGTON-COVINGTON; FROM SOUTH OF POKEBERRY RD TO GRANT CO LINE. (SECTION-3) (GARVEE-JM02 COMPONENT)	С	JM2	56,991,286
05-OCT-07	6	72.16	GRANT	1 75	MAJOR WIDENING(O)	LEXINGTON-COVINGTON; FROM THE KEEFER ROAD UNDERPASS, N TO THE HEEKIN PIKE UNDERPASS. (CONSTRUCTION SECTION-2B) (GARVEE-JM02 COMPONENT)	С	JM2	64,613,537
05-OCT-07	6	72.18	GRANT	1 75	MAJOR WIDENING(O)	LEXINGTON-COVINGTON; FROM GRANT CO LINE TO THE KEEFER ROAD UNDERPASS. (CONSTRUCTION SECTION-2C) (GARVEE-JM02 COMPONENT)	С	JM2	37,126,842

APPENDIX B 2005 AND 2006 BOND PROGRAM PROJECT STATUS

uring the 2005 and 2006 legislative sessions, the KYTC was authorized to sell State Road Bonds in the amount of \$650 million to supplement state revenues dedicated to the state projects (SP) element of the Highway Plan. This was deemed necessary because the projects' costs contained in the Highway Plan exceeded revenue expectations by \$1.5 billion due to a failed effort to increase the state gas tax in the Year 2000. At this time, the KYTC has let to construction \$650 million toward "SP" construction projects as shown in the map below.



LETTING DATE	DIST ITEMNO	COUNTY	PREFIX ROUTENO	TYPE OF WORK	PROJECT DESCRIPTION	PHASE	FUND	AMOUNT
10-MAY-05	8 162.61	ADAIR	KY 61	RECONSTRUCTION(O)	RECONSTRUCT KY-61 FROM 2139 FEET SOUTH OF THE LOUIE B. NUNN PARKWAY (CUMBERLAND PKWY) TO 3870 FEET NORTH OF THE LOUIE B. NUNN PARKWAY (SECTION 2A) - CONSTRUCTION SEQUENCE 1. (2004BOPC) (JL01)	С	JL1	7,149,030
30-JUN-05	8 162.65	ADAIR	KY 61	RECONSTRUCTION(O)	RECONSTRUCT KY-61 FROM 3870 FEET NORTH OF THE LOUIE B. NUNN PARKWAY (CUMBERLAND PKWY) TO COLUMBIA BYPASS (SECTION 2B) - CONSTRUCTION SEQUENCE 2. (2004BOPC) (JL01)	C	JL1	7,785,300
19-DEC-06	8 2003	ADAIR	LN 9008	PAVEMENT REHAB-PRK(P)	THIN OVERLAY ON LOUIE NUNN PARKWAY EB & WB FROM PETTY'S FORK BRIDGE (MP 48.083) TO POWELL ROAD U- PASS (MP 53.892).	С	JL2	4,150,085
19-DEC-06	8 2004	ADAIR	LN 9008	PAVEMENT REHAB-PRK(P)	THIN OVERLAY ON LOUIE NUNN PARKWAY EB & WB FROM POWELL ROAD U-PASS (MP 53.892) IN ADAIR COUNTY TO 0.321 MILE E US-127 (MP 62.74) IN RUSSELL COUNTY.	С	JL2	6,191,956
03-NOV-06	8 2005	ADAIR	LN 9008	PAVEMENT REHAB-PRK(P)	ASPHALT PAVEMENT REHAB ON LOUIE NUNN PARKWAY EB & WB FROM 0.418 MILE EAST OF KY-2982 UNDERPASS (MP 43.02) TO WEST END OF PETTY'S FORK BRIDGE (MP 48.083).	С	JL2	3,934,332

LETTING DATE	DIST	ITEMNO	COUNTY	PREFIX ROUTENO	TYPE OF WORK	PROJECT DESCRIPTION	PHASE	FUND	AMOUNT
23-MAY-05	3	2008	BARREN	LN 9008	PAVEMENT REHAB-PRK(P)	LOUIE B. NUNN PARKWAY (CUMBERLAND PARKWAY) FROM MP 20.357 IN BARREN COUNTY, EASTERLY TO MP 36.159 IN METCALFE COUNTY. (JL01)	С	JL1	5,202,019
19-DEC-06	3	2021	BARREN	LN 9008	PAVEMENT REHAB-PRK(P)	MILL 1/2" PAVE SHOULDER THIN OVERLAY ON LOUIE NUNN PARKWAY FROM 0.33 MILE EAST KY 1297 OVERPASS (MP 9.066) TO 0.084 MILE EAST LOUIE NUNN PKWY BRIDGE (MP 16.117).	С	JL2	3,703,594
05-JUN-07	11	2025	BELL	US 25	PAVEMENT REHAB-PRK(P)	CUMBERLAND GAP TUNNEL (US 25E) SOUTHBOUND ONLY FROM BEGINNING OF TUNNEL EXTENDING NORTH TO END OF TUNNEL. GRADE AND DRAIN WITH PCC PAVEMENT. (2006BOPC) THE TDOT WILL SHARE IN THE COST OF THE PROJECT.		JL2	864,708
03-JUL-07	11	2028	BELL	US 25	PAVEMENT REHAB-PRI(P)	JPC RESURFACING ON US25E FROM 0.10 MILE SOUTH TO 0.135 MILE NORTH OF KY 66/PINE STREET IN PINEVILLE. (2006BOPC)	С	JL2	830,028
09-JUL-07	6	111.01	BOONE	KY 536	RECONSTRUCTION(O)	ROADWAY IMPROVEMENTS ALONG KY 536 BETWEEN HIGHLAND AVE. AND BILTMORE BLVD. (06CCR).	С	JL2	1,674,498
30-JUN-05	6	316.01	BOONE	KY 1017	MAJOR WIDENING(O)	WIDEN TURFŴAY RD FR US-25 TO KY-717 NEAR TURFWAY PARK. (00CCR) (JL01)	С	JL1	11,783,687

LETTING DATE	DIST	ITEMNO	COUNTY	PREFIX ROUTENO	TYPE OF WORK	PROJECT DESCRIPTION	PHASE	FUND	AMOUNT
30-NOV-06	9	112	BOYD	US 23	BRIDGE PAINTING(P)	CLEAN AND PAINT THE 12TH STREET (MARTIN LUTHER KING BLVD) BRIDGE IN ASHLAND, WHICH CARRIES US-23S OVER THE OHIO RIVER (ANTICIPATED PARTICIPATION BY OHIO \$ 300,000) (B40)(04CCR)	С	JL1	7,491,000
03-APR-07	9	8200	BOYD	KY 3	SAFETY(P)	IMPROVE SIGHT DISTANCE APPROX55 MILES N OF THE LAWRENCE CO. LINE ON KY3 IN BOYD COUNTY. (04CCN)	C	JL2	419,517
05-SEP-06	10	270.87	BREATHITT	KY 15	SURFACE(O)	JACKSON-CAMPTON (SURFACING): FR 0.31 MILES S OF STILL HOUSE HOLLOW TO 0.43 MILES S OF FROZEN CREEK. (TO BE LET WITH 10- 270.97)	С	JL1	5,235,381
05-SEP-06	4	5011	BRECKINRIDGE	KY 79	LANDSLIDE REPAIR(P)	LANDSLIDE REPAIR ON KY-79 FROM SOUTH OF THE ROUGH RIVER BRIDGE (MP 6.0) TO OLD KY-79 ROAD (MP 7.0). (2002BOPC)	C	JL1	263,374
19-DEC-06	3	2025	BUTLER	WN 9007	PAVEMENT REHAB-PRK(P)	REPAIR AND GRIND PAVEMENT ON WILLIAM NATCHER PARKWAY NB & SB FROM GREEN RIVER BRIDGE (MP 32.64) TO OHIO COUNTY LINE (MP 35.063).	С	JL2	1,222,253
03-APR-07	2	2051	CALDWELL	WK 9001	PAVEMENT REHAB-PRK(P)	THIN OVERLAY ON WK PARKWAY FROM 0.278 MILE EAST OF WILEY CREEK CULVERT (MP 14.85) TO 0.354 MILE WEST OF LONGBREAK- FLYNN FORK ROAD (MP 18.26). (2006BOPC)	С	JL2	3,142,768

LETTING DATE	DIST	ITEMNO	COUNTY	PREFIX ROUTENO	TYPE OF WORK	PROJECT DESCRIPTION	PHASE	FUND	AMOUNT
24-APR-06	1	181.21	CALLOWAY	KY 80	NEW ROUTE(O)	MURRAY-MAYFIELD RD; FROM 0.12 MILE WEST OF KY 1836, EAST TO 0.12 MILE EAST OF KY 299. (SECTION III GRADE & DRAIN)	C	JL1	8,749,625
20-APR-06	1	181.22	CALLOWAY	KY 80	NEW ROUTE(O)	MURRAY-MAYFIELD RD; FROM 0.12 MILE EAST OF KY 299 EAST TO US 641 AT THE PROPOSED I- SECT WITH MURRAY-AURORA RD. (SECTION IV GRADE & DRAIN)		JL1	7,953,732
24-APR-06	1	181.32	CALLOWAY	KY 80	NEW ROUTE(O)	MURRÁY-MAYFIELD RD; FROM 0.12 MILE N OF KY 1124, EAST TO 0.12 MILE W OF KY 1836. (SECTION II SURFACING)(JL01)	C	JL1	11,500,151
06-SEP-05	6	147.2	CARROLL	US 42	SPOT IMPROVEMENTS(O)	CARROLLTON TO MARKLAND DAM; SPOT IMPROVEMENT FOR RECONSTRUCTION OF US-42 FROM BURLEY ESTATES TO APPROX. 800 FEET EAST OF FOUR MILE ROAD, INCLUDING REPLACEMENT OF THE FOURMILE CREEK BRIDGE (B01).	С	JL1	6,070,102
05-JUN-07	6	149	CARROLL	US 42	RECONSTRUCTION(O)	RECONSTRUCT US-42 FROM 1800' EAST OF KY-36 TO BURLEY ESTATES.	С	JL2	5,415,309
05-JUN-07	7	118	CLARK	KY 89	SPOT IMPROVEMENTS(O)	SPOT IMPROVEMENTS ON KY- 89 FROM WINCHESTER SOUTH TOWARD THE PROPOSED CLARK/ESTILL POWER PLANT LOCATION.	С	JL2	1,251,470
05-SEP-06	3	141	EDMONSON	KY 70	RECONSTRUCTION(O)	RECONSTRUCT KY 70/KY 259 FROM SOUTH OF THE KY 70 JUNCTION TO BROWNSVILLE.	С	JL1	4,949,890

LETTING DATE	DIST	ITEMNO	COUNTY	PREFIX ROUTENO	TYPE OF WORK	PROJECT DESCRIPTION	PHASE	FUND	AMOUNT
30-APR-07	3	7010	EDMONSON	KY 259	RECONSTRUCTION(O)	RECONSTRUCT KY 259 THROUGH THE KNOBS AREA, BEGINNING 0.4 MILE NORTH OF US-31W. (98CCN)	С	JL2	1,198,521
08-AUG-05	3	8101	EDMONSON	KY 187	SAFETY(P)	LOWER GRADE ON KY-70 AT KY- 187 INTERSECTION TO IMPROVE SIGHT DISTANCE. (02CCN)(JL01)	C	JL1	282,664
05-JUN-07	9	293.01	ELLIOTT	KY 7	RELOCATION(O)	SANDY HOOK - I-64; FROM .8 S OF KY-557 TO SANDY HOOK	С	JL2	10,889,103
30-APR-07	10	364	ESTILL	KY 82	RECONSTRUCTION(O)	KY-82 CURVE REVISION AT SALEM CHURCH (MP 4.5)	С	JL2	3,746,102
30-APR-07	7	2025	FAYETTE	US 27	PAVEMENT REHAB-PRI(P)	NICHOLASVILLE ROAD (US 27) FROM 0.038 MILE SOUTH OF TORONTO ROAD TO CANARY ROAD. (2006BOPC)	С	JL2	924,394
04-JUN-07	7	2026	FAYETTE	US 25	PAVEMENT REHAB-PRI(P)	PAVEMENT RESURFACING CONSISTING OF AN ASPHALT OVERLAY ON US-25 FROM MP 10.759 TO MP 13.421. (2006BOPC)	С	JL2	1,212,481
30-APR-07	7	2027	FAYETTE	KY 1974	PAVEMENT REHAB-PRI(P)	PAVEMENT REHAB CONSISTING OF ASPHALT RESURFACING ON KY 1974 (TATES CREEK ROAD) FROM MP 9.459 (COOPER DRIVE INTERSECTION) TO MP 11.522 (KY 4 RAMPS). (2006BOPC)		JL2	705,329
05-JUN-07	7	2028	FAYETTE	KY 4	PAVEMENT REHAB-PRI(P)	PAVEMENT REHAB ON NEW CIRCLE ROAD: ASPHALT RESURFACING WITH MEDIAN AND SHOULDER RECONSTRUCTION FROM KY- 922 TO INDUSTRY ROAD. (2006BOPC)	С	JL2	4,107,722

LETTING DATE	DIST	ITEMNO	COUNTY	PREFIX ROUTENO	TYPE OF WORK	PROJECT DESCRIPTION	PHASE	FUND	AMOUNT
27-APR-07	7	2800	FAYETTE	KY 4	SAFETY(P)	INSTALLATION OF MEDIAN CABLE BARRIER SYSTEM ON NEW CIRCLE ROAD FROM 400 FEET SOUTH OF RICHMOND ROAD TO 70 FEET WEST OF TOWN BRANCH CULVERT. (2006BOPC)	С	JL2	2,661,261
05-JUN-07	9	181	FLEMING	KY 32	SAFETY(P)	IMPROVE KY-32 FROM THE FLEMINGSBURG BYPASS TO 500 FEET PAST THE FLEMING COUNTY HIGH SCHOOL.	C	JL2	3,964,865
07-MAR-07	6	7000	GRANT	CR 1315	BRIDGE REPLACEMENT(P)	BRIDGE AND APPROACHES OVER TEN MILE CREEK AND AT GRADE CROSSING OF CSX RAILROAD (C26). (98CCN) (SR=43.0)	C	JL1	1,891,900
19-DEC-06	1	2019	GRAVES	JC 9003	PAVEMENT REHAB-PRK(P)	THIN OVERLAY ON NB & SB JULIAN CARROLL (PURCHASE) PARKWAY FROM MAYFIELD CREEK BRIDGE (MP 25.38) IN GRAVES COUNTY TO JACKSON SCOOL ROAD BRIDGE (MP 40.10) IN MARSHALL COUNTY.	С	JL2	10,178,980
30-APR-07	1	8001	GRAVES	KY 1830	RECONSTRUCTION(O)	RECONSTRUCT KY-1830 FROM KY-121 TO US-45. (00CCN)(U- 04DEOB)	С	JL2	7,453,580
27-JAN-06		124.01	HARDIN	KY 84	RECONSTRUCTION(O)	CONSTRUCTION OF CURB AND GUTTER ON KY-84 IN SONORA TO CORRECT FLOODING PROBLEMS FROM THE RAILROAD CROSSING TO I-65. (2002BOPC)(JL01)	С	JL1	744,790
19-DEC-06	2	108	HENDERSON	US 41	BRIDGE PAINTING(P)	US-41 BRIDGES OVER THE OHIO RIVER @ HENDERSON (B7); JOINT PROJECT WITH INDIANA TO WASH AND PAINT NORTHBOUND STRUCTURE. (TO BE LET WITH 2-109.00)	C	JL2	7,562,247

LETTING DATE	DIST ITEMNO	COUNTY	PREFIX ROUTENO	TYPE OF WORK	PROJECT DESCRIPTION	PHASE	FUND	AMOUNT
12-AUG-05	2 215	HOPKINS	KY 70	MAJOR WIDENING(O)	MADISONVILLE-CENTRAL CITY; MAJOR WIDENING FR E.T. BREATHITT PARKWAY (PENNYRILE PARKWAY) TO KY- 85 (EAST OF THE E.B. PARKWAY)(JL01)	С	JL1	21,091,318
03-APR-07	2 2049	HOPKINS	WK 9001	PAVEMENT REHAB-PRK(P)	STRUCTURAL OVERLAY ON WENDELL FORD WESTERN KY PARKWAY EB & WB FROM END AC PAVEMENT (MP 27.52) TO US 41A (MP 36.962). (DESIGN FUNDED UNDER 2-2036.00 7731901D)	C	JL2	20,075,000
04-DEC-06	2 2050	HOPKINS	EB 9004	PAVEMENT REHAB-PRK(P)	THIN OVERLAY ON EB PARKWAY FROM 1.28 MILES NORTH OF THE WK PARKWAY (MP 35.55) TO KY-813 AT MORTONS GAP (MP 37.07). (2006BOPC)	С	JL1	463,799
30-NOV-06	2 2052	HOPKINS	WK 9001	PAVEMENT REHAB-PRK(P)	THIN OVERLAY ON WK PARKWAY FROM POND RIVER RELIEF BRIDGE (MP 42.81) IN HOPKINS COUNTY TO 1.0 MILE EAST OF HENRY OATS UNDERPASS (MP 45.95) IN MUHLENBERG COUNTY. (2006BOPC)	C	JL1	1,403,026
30-JUN-05	5 139	JEFFERSON	KY 864	SAFETY(P)	REALIGN FÉGENBUSH LANE (KY 864) FROM POPLAR LEVEL ROAD EXTENDING SOUTH 0.05 MILE AND CONSTRUCT NEW BRIDGE AT FERN CREEK.(00CCR) (\$396,523 OF FY02 'TCSP' FUNDS AUTHORIZED FOR R PHASE)(02KYD)(04CCR)(JL01)	C	JL1	1,079,481
30-JUN-05	5 141	JEFFERSON	KY 22	SAFETY(P)	ADD LEFT TURN LANE ON KY-22 AT MURPHY LANE AND CORRECT SIGHT DISTANCE PROBLEM.(00CCR) (JL01)	С	JL1	1,782,565

LETTING DATE	DIST	ITEMNO	COUNTY	PREFIX ROUTENO	TYPE OF WORK	PROJECT DESCRIPTION	PHASE	FUND	AMOUNT
30-NOV-06	5	306	JEFFERSON		NEW ROUTE(O)	CONSTRUCT BRIDGE AND APPROACHES OVER I-65 FROM GRADE LANE TO EAST OF I-65. (2004BOPC)	C	JL2	4,855,070
28-JUN-06	5	325.01	JEFFERSON	KY 1447	MAJOR WIDENING(O)	WESTPORT ROAD FROM HERR LANE TO HURSTBOURNE PARKWAY.	С	JL1	11,545,579
03-MAR-06	5	2021	JEFFERSON	KY 1065	PAVEMENT REHAB-PRI(P)	KY-1065 FROM MP 5.25, 0.213 MILE WEST OF BRIARCLIFF ROAD, EAST TO MP 7.749, 0.094 MILE EAST OF KY-2052.	С	JL1	3,155,350
03-MAR-06	5	2022	JEFFERSON	KY 1631	PAVEMENT REHAB-PRI(P)	KY-1631 FROM MP 3.630, .170 MILE SOUTH OF HOLIDAY TOWERS BOULEVARD, WEST TO MP 4.774, GRADE LANE.	С	JL1	624,250
18-APR-06	5	8000	JEFFERSON	CR 1019	MINOR WIDENING(O)	WIDEN BASHFORD MANOR LANE TO 3 LANES FROM NEWBURG ROAD TO MAYO DRIVE AND REPLACE 2-LANE BRIDGE. (00CCN)(INCLUDES 5- 8000.01 "KYD" FUNDED PROJECT)	С	JL1	1,500,324
27-OCT-05	12	297	JOHNSON		DESIGN ENGINEERING(O)	LOCATE NEW BRIDGE OVER LEVISA FORK AT RIVER, KY. (JL01)	С	JL1	6,204,224
29-SEP-06	6	220.2	KENTON	KY 17	BRIDGE REHAB(P)	STRUCTURAL REPAIRS TO THE ROEBLING BRIDGE OVER THE OHIO RIVER AT COVINGTON. (2006BOPC)	С	JL2	3,472,813
30-JUN-05	6	313.2	KENTON	KY 17	MAJOR WIDENING(O)	COVINGTON-INDEPENDENCE; MADISON ROAD FROM APPLE DRIVE TO PELLY ROAD. (2004BOPC) (JL01)	C	JL1	16,763,448
12-AUG-05	6	313.5	KENTON	KY 17	MAJOR WIDENING(O)	COVINGTON-INDEPENDENCE; MADISON ROAD FROM KY-16 TO APPLE DRIVE. (2004BOPC)(JL01)		JL1	8,634,819

LETTING DATE	DIST ITEMNO	COUNTY	PREFIX ROUTENO	TYPE OF WORK	PROJECT DESCRIPTION	PHASE	FUND	AMOUNT
04-MAY-06	6 350	KENTON		NEW ROUTE(O)	CONSTRUCT NEW CONNECTOR FROM KY-17 AT HIGHLAND PIKE DIRECTLY TO FIDELITY INVESTMENTS COMPLEX. (04CCR)	C	JL1	14,492,617
28-JUN-06	12 2000	KNOTT	KY 80	PAVEMENT REHAB-PRI(P)	REPAIR AND STRUCTURAL OVERLAY OF KY-80 FROM MP 0.0, PERRY CO. LINE TO MP 5.129, END PCC PAVEMENT.(04CCR)	С	JL1	2,030,045
03-OCT-05	11 278.22	LAUREL	KY 30	RELOCATION(O)	I-75 TO MOUNTAIN PARKWAY; RELOCATE KY-30 FROM VIVA EAST APPROX. 1.3 MILES TO NEAR FREEMAN BRANCH ROAD. (2004BOPC)(JL01)	С	JL1	4,037,596
12-SEP-06	11 278.23	LAUREL	KY 30	RELOCATION(O)	I-75 TO MOUNTAIN PARKWAY; RELOCATE KY-30 FROM NEAR FREEMAN BRANCH ROAD EAST TO 0.1MI E OF THE ROCKCASTLE RIVER. (2004BOPC)	С	JL2	14,704,910
12-SEP-06	11 2007	LAUREL	US 25	PAVEMENT REHAB-PRI(P)	REPAIR AND DIAMOND GRIND US-25E FROM MP 0.344, US-25 & US-25W TO MP 2.024, WEST RAMP TO I-75.	С	JL1	4,431,680
30-JUN-05	10 132	LEE	KY 52	ROCKFALL MITIGTN(P)	CORRECT ROCKFALL PROBLEM AT SHARP ROCK ON KY-52 EAST OF BEATTYVILLE. (JL01)	С	JL1	4,069,614
09-FEB-06	9 8010	LEWIS		NEW ROUTE(O)	CONSTRUCT NEW ROAD FROM BLACK OAK INDUSTRIAL PARK TO AA HIGHWAY (APPROX 1 MILE). (00CCN)(JL01)	С	JL1	11,320,127
19-DEC-06	7 28.1	MADISON	CR 1206	RECONSTRUCTION(O)	WIDEN AND IMPROVE DUNCANNON ROAD FROM THE NEW I-75 INTERCHANGE TO US- 25. (TO BE LET WITH 7-28.00)	С	JL2	14,867,378

LETTING DATE	DIST	ITEMNO	COUNTY	PREFIX ROUTENO	TYPE OF WORK	PROJECT DESCRIPTION	PHASE	FUND	AMOUNT
19-DEC-06	7	192.1	MADISON		NEW ROUTE(O)	CONSTRUCT 4-LANE BEREA BYPASS SECTION 1; FROM 0.21 MILES WEST OF I-75 @ PEGGY FLATS ROAD, EASTWARD TO APPROX. 150' EAST OF US-25, INCLUDING RECONSTRUCTION OF US-25 AT THE PROPOSED BYPASS. (2004BOPC)	С	JL2	19,091,244
20-APR-06	7	214	MADISON	KY 169	RECONSTRUCTION(O)	RECONSTRUCT TATES CREEK PIKE FROM GOGGINS LANE TO US-421 IN RICHMOND	С	JL1	10,686,018
21-SEP-06	10	2016	MAGOFFIN	US 460	PAVEMENT REHAB-PRI(P)	PAVEMENT REHABILITATION ON US-460 FROM KY-114 TO THE JOHNSON COUNTY LINE.	С	JL2	3,989,157
19-DEC-06	4	192.1	MARION	US 68	RECONSTRUCTION(O)	LEBANON-DANVILLE (SECTION 1): RECONSTRUCTION OF US-68 FROM KY-1404 TO MAYS CHAPEL ROAD. (2002BOPC)(CONSTRUCTION SEQUENCE 1)	С	JL2	7,849,588
27-OCT-05	12	285	MARTIN	KY 40	RECONSTRUCTION(O)	KY40; RECONSTRUCTION AT BUCK CREEK HILL (00CCR)	С	JL1	1,996,858
03-JUL-07	12	2017	MARTIN	KY 645	PAVEMENT REHAB-PRI(P)	PAVEMENT REHABILITATION FROM LAWRENCE COUNTY LINE (MP 0.00) TO KY 3412/KY 3 (MP 6.105). (2006BOPC)	С	JL2	6,717,849
21-JUL-06	1	8200	MCCRACKEN		NEW ROUTE(O)	COMPLETION OF PECAN DRIVE. (04CCN) (AS PER REVISED AGREEMENT, THE CABINET WILL REIMBURSE THE CITY OF PADUCAH UP TO \$4,800,000 FOR ACTIVITIES RELATED TO THIS PROJECT). (JL01)	C	JL1	4,300,000
27-OCT-05	4	283	MEADE	KY 448	MAJOR WIDENING(O)	BRANDENBURG STATION FR KY-1638 EXTENDING NW TO BRANDENBURG BYPASS.	С	JL1	5,279,001

LETTING DATE	DIST ITEMNO	COUNTY	PREFIX ROUTENO	TYPE OF WORK	PROJECT DESCRIPTION	PHASE	FUND	AMOUNT
05-MAR-07	4 8000	MEADE	KY 79	MAJOR WIDENING(O)	WIDEN TO FIVE LANES FROM KY-448 TO MATTHEW WELSH BRIDGE (00CCN)(U-04DEOB)	С	JL2	17,652,251
27-OCT-05	7 124	MONTGOMERY	US 460	MAJOR WIDENING(O)	WIDEN TO 5 LANES FROM KY- 686 TO NORTH OF I-64 I-CHNG IN MT. STERLING (CONNECTING TO 7-317.00 IMPROVEMENTS)(INCLUDES RAMPS) (98CCR)(00CCR)	C	JL1	8,924,945
03-APR-07	2 2045	MUHLENBERG	WK 9001	PAVEMENT REHAB-PRK(P)	STRUCTURAL OVERLAY ON WENDELL FORD WESTERN KENTUCKY PARKWAY EB & WB FROM 1.9 MILES E US-431 (MP 59.92) TO GREEN RIVER BRIDGE (MP 65.375).	C	JL2	12,448,637
08-AUG-05	4 311	NELSON	US 31	RECONSTRUCTION(O)	BARDSTOWN-LOUISVILLE ROAD; RECONSTRUCT US31E FROM KY-245 TO NORTH OF MURRAYS RUN ROAD. (98CCR)(JL01)	С	JL1	6,786,004
05-JUN-06	2 2046.01	OHIO	WK 9001	PAVEMENT REHAB-PRK(P)	PAVEMENT REHAB ON WENDELL FORD WESTERN KENTUCKY PARKWAY EB & WB FROM MP 83.35 IN OHIO COUNTY TO MP 91.20 IN GRAYSON COUNTY. (2004BOPC)	С	JL1	6,141,743
30-APR-07	10 131	OWSLEY	KY 28	SAFETY(P)	CONSTRUCT A LEFT TURN LANE ON KY-28 BY THE OWSLEY COUNTY HIGH SCHOOL AND ELEMENTARY SCHOOL.	С	JL2	2,418,245
19-DEC-06	10 114	PERRY	KY 7	MAJOR WIDENING(O)	RECONSTRUCT FROM JEFF TO VIPER	С	JL2	38,329,844
01-AUG-06	12 2014	PIKE	KY 194	PAVEMENT REHAB-PRI(P)	ASPHALT RESURFACING OF KY- 194 FROM JCT. KY-632 AT KIMPER, SOUTHEAST TO THE OLD RAILROAD CROSSING NEAR JCT. KY-1499 AT NIGH. (2006BOPC)	С	JL1	1,679,129

LETTING DATE	DIST	ITEMNO	COUNTY	PREFIX ROUTENO	TYPE OF WORK	PROJECT DESCRIPTION	PHASE	FUND	AMOUNT
05-SEP-06	10	2017	POWELL	KY 9000	PAVEMENT REHAB-PRK(P)	THIN OVERLAY ON BERT T. COMBS MOUNTAIN PARKWAY EB & WB FROM THE CLARK COUNTY LINE (MP 11.913) EASTWARD 7.2 MILES (MP 19.15).	С	JL2	3,455,299
06-OCT-06	8	270.1	PULASKI	US 27	NEW INTERCHANGE(O)	CONSTRUCT INTERCHANGE AT KY1247/US27/KY90 INTERSECTION SOUTH OF SOMERSET TO INCLUDE ADDITIONAL 2500' NE ALONG KY1247 LEG TO BEND OF LAKES ROAD. (PRIORITY SECTION)	С	JL2	27,745,673
06-OCT-06	6	121	ROBERTSON	KY 165	SPOT IMPROVEMENTS(O)	SPOT IMPROVEMENTS FROM KY-617 @ PIQUA TO KY-1476. (98CCR)(00CCR)(06CCR)(TO BE LET WITH 6-122.00)	С	JL2	5,957,174
06-OCT-06	6	122	ROBERTSON	KY 165	SPOT IMPROVEMENTS(O)	SPOT IMPROVEMENTS FROM US-68 @ BLUE LICKS TO KY- 1029. (98CCR)(00CCR)(06CCR)(TO BE LET WITH 6-121.00).	С	JL2	4,212,963
01-AUG-06	9	194	ROWAN	I 64	I-CHANGE LIGHTING(P)	INSTALL HIGH MAST LIGHTING AT THE I-64/KY 801 INTERCHANGE IN ROWAN COUNTY. (2004BOPC)	С	JL1	658,219
20-APR-06	5	326.01	SHELBY		NEW ROUTE(O)	NORTHERN BYPASS OF SHELBYVILLE FROM US-60W TO KY-55 N (JL01)	С	JL1	28,928,200
12-AUG-05	3	8102	SIMPSON	KY 100	SAFETY(P)	TURNING LANE ON KY-100 IN FRONT OF THE E. INDUSTRIAL PARK NEAR THE INTERSECTION OF KY-100 AND I-65. (02CCN)(JL01)	С	JL1	175,496
30-APR-07	3	290.01	WARREN	KY 880	MAJOR WIDENING(O)	LOVERS LANÉ, MAJOR WIDENING FROM US-231 TO KY- 234	С	JL2	15,475,184

LETTING DATE	DIST ITEM	NO COUNTY	PREFIX ROUTENO	TYPE OF WORK	PROJECT DESCRIPTION	PHASE	FUND	AMOUNT
03-OCT-05	3 310	WARREN		NEW ROUTE(O)	EXTEND BOWLING GREEN BYPASS (KY 880) FR KY-185 TO 7TH AND COLLEGE ST INTERSECTION. (JL01)	C	JL1	5,894,115
26-FEB-07	3 2026	WARREN	WN 9007	PAVEMENT REHAB-PRK(P)	INTERMEDIATE OVERLAY ON WILLIAM NATCHER PARKWAY NB & SB FROM 0.3 MILE S OF US 231 (MP 7.10) TO 0.4 MILE S BUTLER COUNTY LINE (MP 17.8).	C	JL2	9,255,598
03-APR-07	3 2027	WARREN	WN 9007	PAVEMENT REHAB-PRK(P)	INTERMEDIATE OVERLAY ON WILLIAM NATCHER PARKWAY FROM 0.4 MILE S BUTLER COUNTY LINE (MP 17.80) TO US- 231 (MP 26.42).	C	JL2	8,560,444
19-DEC-06	2 2041	WEBSTER	EB 9004	PAVEMENT REHAB-PRK(P)	MILL 1/2" THIN OVERLAY ON E.T. BREATHITT PARKWAY FROM MP 61.85 IN WEBSTER COUNTY TO MP 65.393 IN HENDERSON COUNTY.		JL2	1,680,296
14-NOV-05	11 120	WHITLEY	US 25	RECONSTRUCTION(O)	WILLIAMSBURG TO GOLD BUG INTERCHANGE @ I-75; CONSTRUCT 3-LANE SECTIONS WHERE NECESSARY TO RELIEVE CONGESTION (98CCR) AND INCLUDING 11-5001.00 & 11- 5002.00 WHICH ARE BEING COMBINED INTO THIS PROJECT. (TO BE LET WITH 11- 141.00)	C	JL1	8,279,980
12-AUG-05	11 279.2	2 WHITLEY	KY 92	RELOCATION(O)	US-27 TO I-75 (SECTION 4A); FROM CORNBREAD BRANCH NEAR OLD JELLICO ROAD EAST TO KY-296 (PRIORITY SECTION 2) (GRADE & DRAIN ONLY). (PE, ENV & DE UNDER 8- 261)(2004BOPC)(2006BOPP)(JL0 1)	С	JL1	12,246,287

LETTING DATE	DIST ITEMNO	COUNTY	PREFIX ROUTENO	TYPE OF WORK	PROJECT DESCRIPTION	PHASE	FUND	AMOUNT
30-JUN-05	11 279.25	WHITLEY	KY 92	RELOCATION(O)	US-27 TO I-75 (SECTION 4B); FROM KY-296 E TO I-75 (PRIORITY SECTION). (2004BOPC)(PROJECT SCOPE INCLUDES 11-124.00)(GRADE, DRAIN & SURF.) (JL01)	С	JL1	3,941,669
03-NOV-06	7 2018	WOODFORD	BG 9002	PAVEMENT REHAB-PRK(P)	INTERMEDIATE OVERLAY ON WESTBOUND BLUEGRASS PARKWAY FROM NORTHEAST END OF KY RIVER BRIDGE (MP 62.050) TO US-60 (MP 71.134). (INCLUDES SCOPE AND LIMITS OF ITEM NUMBER 7-2023.00 FROM 99-278.13)	C	JL2	3,568,367
06-JUL-07	7 5005	WOODFORD	KY 1964	ROCKFALL MITIGTN(P)	CORRECT ROCKFALL HAZARD @ MP 16.2 TO MP 16.68. (2000BOP)(04CCR)	С	JL2	1,203,643
06-JUL-07	7 8200	WOODFORD		NEW ROUTE(O)	MARKHAM DRIVE EXTENSION- ACCESS TO KCTCS IN VERSAILLES. (04CCN)(PHASE I DESIGN FUNDED UNDER 7- 109.00)	C	JL2	156,721

APPENDIX C KENTUCKY'S "MEGA-PROJECTS"

As the 2008 edition of the Highway Plan was developed, strong consideration was given to the funding needs associated with four "Mega-Projects" located in Kentucky. The term "Mega-Project" is a reference to the fact that each project will cost near, or in excess of, \$1 billion. As the following map shows, these projects are (1) the Louisville Bridges project, (2) the Interstate 71/75 Brent Spence Bridge congestion relief project in northern Kentucky, (3) the Proposed Interstate 66 project in southeastern Kentucky, and (4) the Proposed Interstate 69 project in far western Kentucky. Each of these projects would be an expensive, but welcome, addition to Kentucky's highway system.

Each of the four "Mega-Projects" is underway, with varying levels of progress achieved. This appendix provides a description, an approximate total cost, and a brief report on the progress to-date for each project.

The Louisville Bridges

The Louisville Bridges project is located in the Louisville metropolitan area and involves a two-part approach to resolving traffic congestion problems in the region. The existing highway network features a myriad of interstate highway facilities (Interstates 64, 65, and 71) that all meet in a tangled maze of ramps known locally as "Spaghetti Junction" in downtown Louisville. Immediately associated with Spaghetti Junction is the Interstate 65 Kennedy Bridge, which links downtown Louisville with Jeffersonville, Indiana. Since there are no true outer beltways linking the Kentucky and Indiana portions of the Greater Louisville Area, virtually all north-south and east-west traffic is forced through Spaghetti Junction. This creates traffic delays of major proportions during peak morning and afternoon rush hours.

While Spaghetti Junction and the Kennedy Bridge certainly need to be modernized, transportation professionals understand that a major culprit in downtown Louisville's traffic congestion is the absence of a "relief valve." To truly accommodate future traffic in the Louisville area, it is essential to connect together the dangling ends of Interstate 265 east of Louisville. This can be accomplished by building a new bridge over the Ohio River in the vicinity of Prospect, Kentucky, and Utica, Indiana. This new "East End Bridge" would provide an alternative route to Spaghetti Junction and would work in concert with the "Downtown Bridge" to move traffic efficiently through the region.

Much work has been done over the past few years to complete an Environmental Impact Statement for the Louisville Bridges project and design work is now fully underway. In addition, the Louisville Bridge Initial Financial Plan has been prepared and approved by FHWA. The costs for this project over the multi-year project life are expected to approach \$4.1 billion. Recognizing the dependence of each bridge on the other, a careful balance has been crafted to pursue both new bridges in a harmonious manner. Of principal concern to the FHWA is the manner in which each state will deliver funds to the continuing project development effort. Indiana has accommodated their share of the Louisville Bridges in their Ten-Year Highway Plan. This edition of Kentucky's Highway Plan contains \$597 million of traditional federal-aid highway funding and \$845 million of innovative finance funding through the Year 2014. This represents Kentucky's strong commitment toward the Louisville Bridges Project.

The Interstate 71/75 Brent Spence Bridge

The Interstate 71/75 Brent Spence Bridge is the focal point for some of the heaviest traffic volumes in Kentucky as these two major north-south interstates cross the Ohio River between Covington, Kentucky and Cincinnati, Ohio. This bridge not only serves traffic between two major urban centers, but it also connects the downtown areas with one of the world's busiest airports, the Greater Cincinnati/Northern Kentucky Airport located in Boone County, Kentucky. In recent years, the existing double-deck bridge has been "re-striped" to carry additional lanes of traffic and, although the bridge is still structurally strong as indicated by its sufficiency rating of 64.0 out of a possible 100 points, it is functionally outdated.

Recognizing the old bridge's inability to meet today's traffic demands, and knowing that the situation will only worsen in the years ahead, metropolitan transportation planners are working with the KYTC and the Ohio Department of Transportation (ODOT) to craft a reasonable solution. Design studies are currently underway to narrow the options for a new Ohio River bridge, from which further project development work can determine the most desirable means of solving the traffic problem at this location. There are environmental issues, downtown redevelopment concerns, and physical alignment constraints that work together to make this a very challenging project. Accordingly, one of the most challenging considerations will be the project cost, which is estimated at over \$2 billion. Kentucky's share of the project cost is estimated to be over \$1 billion, with approximately \$30 million currently available through federal congressional earmark funding for design, right-of-way, and utility phases.

Proposed Interstate 66

The Proposed Interstate 66 (TransAmerica) Corridor in southeastern Kentucky extends from Interstate 65 near Bowling Green along the Cumberland Parkway to west of Somerset, from which it departs and extends north and east around Somerset, then along KY 80 and south to Interstate 75 south of London. From Interstate 75, the Corridor extends eastward along the Hal Rogers Parkway to Hazard before heading east to US 23 south of Pikeville. From US 23 south of Pikeville, the Proposed Interstate 66 would extend across the rugged mountainous terrain of Pike County to the existing US 52 (Proposed Interstate 74 Corridor) near Matewan, West Virginia. Along this course, the Proposed Interstate 66 would pass through some of the most severely economically distressed counties in Appalachia.

At the present time, there are three independent segments of the Proposed Interstate 66 that are involved in some degree of highway project development. The first of these segments is the north bypass of Somerset, which will serve to provide a high-speed connection from the Cumberland Parkway to KY 80 east of Somerset. Preliminary engineering and environmental studies have been completed, with design and right-of-way activity scheduled to proceed in the very near future. The Cumberland Parkway to US 27 segment of this project is under construction, and the Somerset southwest bypass is also under construction. These two projects together will offer a US 27 west bypass of Somerset. The section of the north bypass from US 27 to KY 80 east of Somerset is currently in the right-of-way and utility phase of the project.

The second active Proposed Interstate 66 project in southeastern Kentucky is the connector between KY 80 east of Somerset and Interstate 75 south of London. Preliminary engineering, environmental work, and the financial plan are underway for this section, with approvals expected by Year 2010. There are many environmental issues associated with this project including involvement with the Daniel Boone National Forest, a wild and scenic stretch of the Rockcastle River, and numerous cliffline, cave, and cultural/historic concerns. There has been, and will continue to be, considerable public involvement and coordination with resource agencies to minimize the environmental effects of this project. The total estimated cost of the Somerset to London section of the Proposed Interstate 66 is over \$500 million.

The third section of the Proposed Interstate 66 that is being developed is the portion of the route between US 23 south of Pikeville and US 52 (Proposed Interstate 74) in West Virginia. An Environmental Impact Statement for this segment of Interstate 66 has been completed, and the preliminary right-of-way plans have been completed for a 6-mile section in Pike County. While environmental issues have proven to be minimal in the Pike County area, the rugged terrain makes this one of the most expensive sections of the Proposed Interstate 66 to build. It is expected that it will cost more than \$1 billion to complete this connection between US 23 and US 52.

Proposed Interstate 69

The Proposed Interstate 69 is being pursued in some manner by every state it traverses, from south Texas to the Michigan border with Canada. The impetus for Interstate 69 is Latin American trade and the overland transportation need to link Latin America with Canada and the northeastern United States. The states involved in this project are Texas, Louisiana, Arkansas, Mississippi, Tennessee, Kentucky, Indiana, and Michigan. An Environmental Impact Statement has been prepared for the entire route, with the "purpose and need" of the project focused squarely on freight movement.

In Kentucky, Interstate 69 will follow the existing Purchase Parkway from the Tennessee State line to Interstate 24, then Interstate 24 to the Western Kentucky Parkway, then the Western Kentucky Parkway to the Pennyrile Parkway, then the Pennyrile Parkway north to Henderson. At Henderson, a new route (including a new Ohio River bridge) will be required to connect to Interstate 64 in southern Indiana. Both Tennessee and Indiana are actively engaged in pursuing their own segments of Interstate 69, and each state has cooperated in studies to assess connections at the state lines.

