

February 17, 2004

Maxwell C. Bailey
Secretary of Transportation

Ernie Fletcher Governor

TO: Recipients of the Kentucky Transportation Cabinet's Recommended FY 2005-2010 Six-Year Highway Plan

In conformance with KRS 176, the information provided herein is presented by Governor Fletcher as a supplement to the Executive Branch Biennial Budget. The Recommended FY 2005-2010 Six-Year Highway Plan presents anticipated annual funding and existing cash drawdowns against estimated project costs. Actual revenue assumptions and future revenue projections are included in this document. The \$1.5 billion in funding for highway improvements contained in the biennial (2005-2006) element is in addition to the \$680 million the Kentucky Transportation Cabinet expects to spend over the biennium for routine maintenance of the existing state road system. Under Governor Fletcher's leadership, this Six-Year Highway Plan update begins the process by which Kentucky's highway program will adhere to its budget and regain the public's trust and confidence.

A safe and reliable transportation system is vital to Kentucky's future economic growth, national competitiveness, and overall quality of life. A recent study reveals that 32 percent of Kentucky's interstate highway pavements and 45 percent of parkway pavements are in poor condition and in need of repair. Driving on roads in need of these repairs costs Kentucky motorists hundreds of millions of dollars annually in extra vehicle repairs and operating costs. Accordingly, a primary focus of the 2004 Six-Year Highway Plan update is pavement repair on major routes across Kentucky.

It is also critical to all Kentuckians that the roadways that serve as the lifeline for our communities are safe. This edition of the Six-Year Highway Plan focuses on replacing deficient bridges where weight limitations or narrow bridge widths cause concern for those who use these structures. In addition to building safer bridges, this Six-Year Highway Plan will address numerous spot locations where car crashes are a recurring problem. As the Hazard Elimination Programs are implemented, the potential for fatal crashes should be correspondingly reduced across the state.

While this Six-Year Highway Plan will concentrate on pavement repairs and safety improvements, it will also strive to reduce the traffic congestion problems that occur in many of Kentucky's urban and metropolitan areas. Traffic stagnation severely restricts the ability of our highway system to move people and freight efficiently. The major widening and roadway reconstruction projects included in this plan are essential to our future economic vitality. Funding limitations do not permit us to pursue all of the needs Kentucky has in this regard, but the Transportation Cabinet will maximize the investment that can be made to ensure that as many traffic bottlenecks as possible can be addressed.

Recipients of the Kentucky Transportation Cabinet's Recommended FY 2005-2010 Six-Year Highway Plan Page 2 February 17, 2004

The state-funded "SP" projects in the Six-Year Highway Plan do not match expected state fund revenues for FY 2005-2010. The "SP" projects in this edition of the Plan carry all previously enacted projects forward as the "SP priorities of record" to manage future revenues against. With regard to federally-funded projects, this edition of the Six-Year Highway Plan is fiscally balanced under the assumption that Congress will fund S.1072, the more conservative of the reauthorization bills currently being considered.

Kentucky must undertake new initiatives, where feasible, to enhance our transportation system. To this end, Appendices A and B address two major issues that the Transportation Cabinet is involved with at this time. Appendix A contains a discussion on "GARVEE" bonds and the potential for using future federal revenues to leverage the widening of portions of I-64, I-65, and I-75 in Kentucky. Application of this concept is dependent upon legislative action to enable the Cabinet to pursue this course, and adjustments to the Six-Year Highway Plan would be required to incorporate the opportunity for GARVEEs if such action is allowed in the upcoming biennium. Appendix B provides a discussion about "Mega-Projects" that are on the long-range horizon for our state, and outlines the current status of the Louisville Bridges Project, the I-71/75 Brent Spence Bridge in northern Kentucky, I-66 through southern and western Kentucky, and I-69 through far western Kentucky.

Certainly, reductions in state fund appropriations or significant shortfalls in federal transportation program funding will result in a corresponding reduction in the Cabinet's ability to deliver all Biennial Highway Plan projects on schedule. Governor Fletcher is working to ensure that our approach to the FY 2005-2010 Six-Year Highway Plan is fiscally responsible and that a good-faith effort has been made to evaluate and prioritize the commitments made in past Plans. We are confident that the efforts of the Fletcher Administration will yield a solid highway program, undergirded by sound funding projections and systematic, fact-based transportation decision-making. We are truly excited about the future of transportation in Kentucky.

Sincerely,

Maxwell C. Bailey

Secretary

MCB:JMY:MWH:SC

Project Location Maps

"Providing Kentuckians with a safe and reliable highway system."

The Recommended FY 2005-2010 Six-Year Highway Plan contains over 1,000 major projects across the Commonwealth. In addition to the revenue assumptions and individual project listings by county, the following pages include a set of maps that illustrate the locations of many of the major highway improvements in both rural and metropolitan areas. The maps further illustrate the highway system involved by segregating projects into two primary categories, "system preservation" and "system upgrades and additions." The maps are not sufficiently detailed to precisely locate every project, but do indicate the extensiveness and relative statewide distribution of planned project activity.

MAP LISTING:

I. Exhibit Maps

EXHIBIT 1: SYSTEM PRESERVATION PROJECTS"Pavement Rehabilitation"

EXHIBIT 2: SYSTEM PRESERVATION PROJECTS "Kentucky's Major Urbanized Areas"

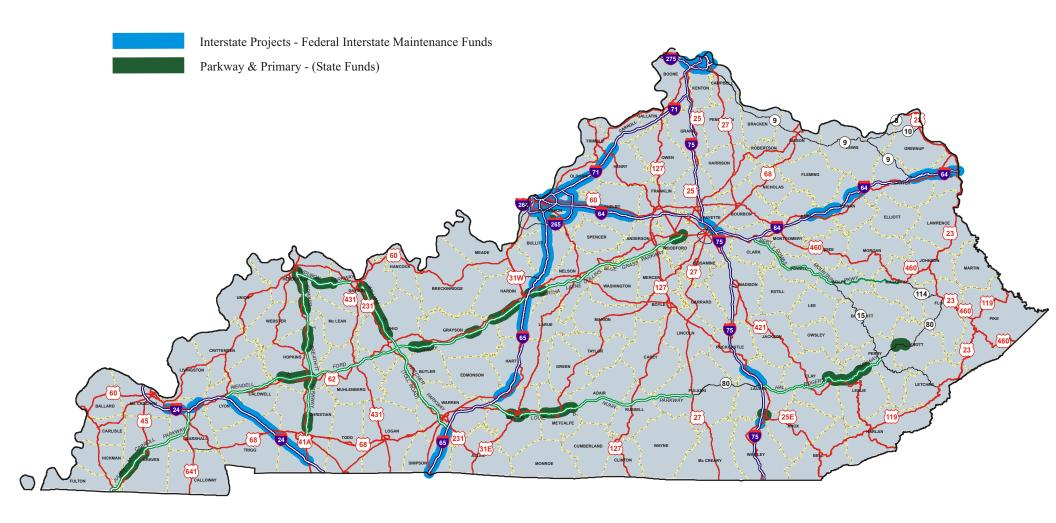
EXHIBIT 3: SYSTEM UPGRADES AND ADDITIONS

EXHIBIT 4: SYSTEM UPGRADES AND ADDITIONS "Kentucky's Major Urbanized Areas"

II. Highway District Project Location Maps

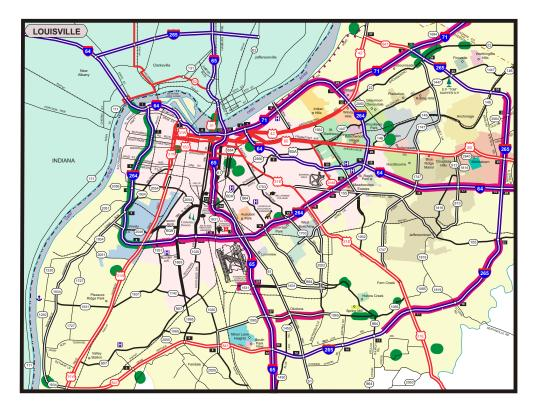
Kentucky Six-Year Highway Plan FY 2005 - 2010 "Providing Kentuckians with a <u>safe</u> and <u>reliable</u> highway system" SYSTEM PRESERVATION PROJECTS

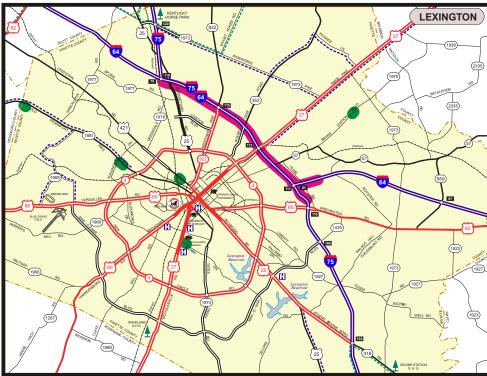
"Pavement Rehabilitation"

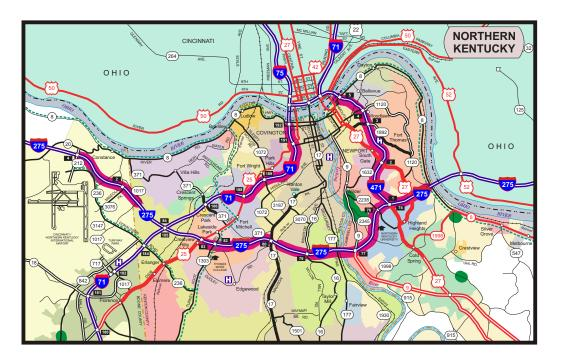


This map is a representation of the project locations as identified in the Six-Year Highway Plan. Please consult listing for actual project descriptions.









"Providing Kentuckians with a <u>safe</u> and <u>reliable</u> highway system"

SYSTEM PRESERVATION PROJECTS

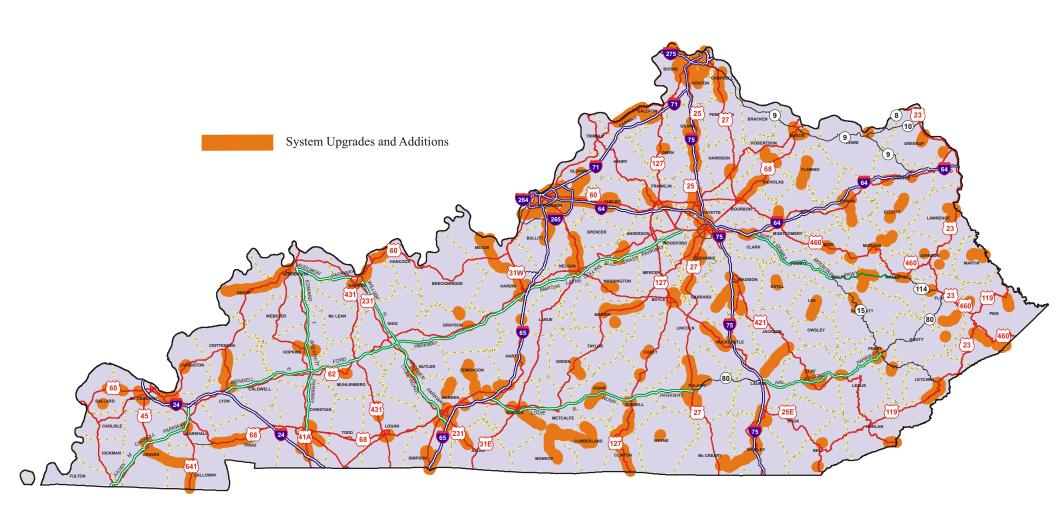
KENTUCKY'S MAJOR URBANIZED AREAS



*These maps are a representation of the project locations identified in the Six-Year Highway Plan. Please consult the project listing for actual project descriptions.

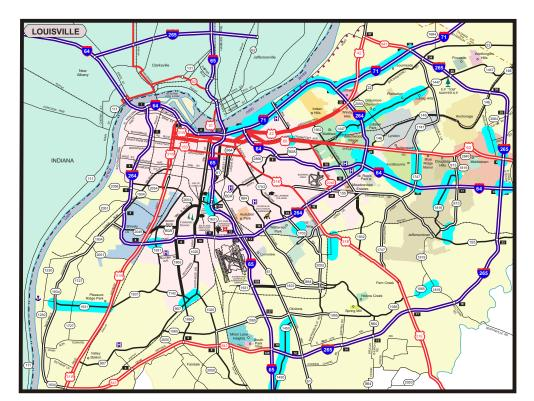
EXHIBIT 2

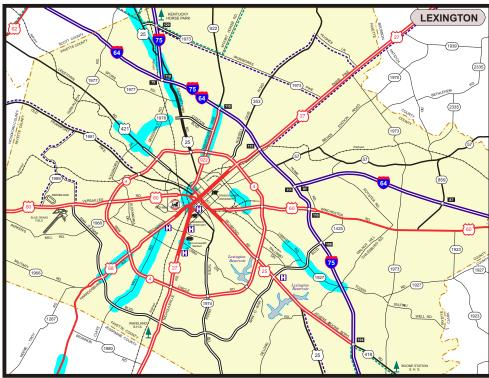
Kentucky Six-Year Highway Plan FY 2005 - 2010 "Providing Kentuckians with a <u>safe</u> and <u>reliable</u> highway system" SYSTEM UPGRADES AND ADDITIONS

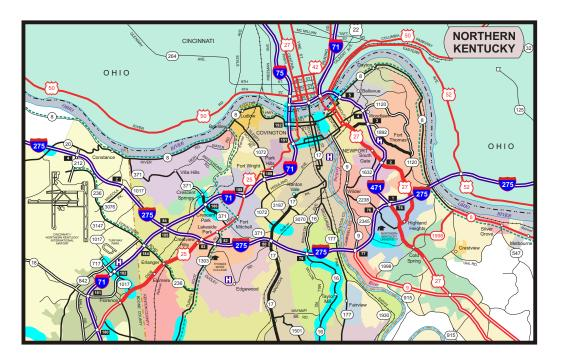


This map is a representation of the project locations as identified in the Six-Year Highway Plan. Please consult listing for actual project descriptions.









"Providing Kentuckians with a safe and reliable highway system"

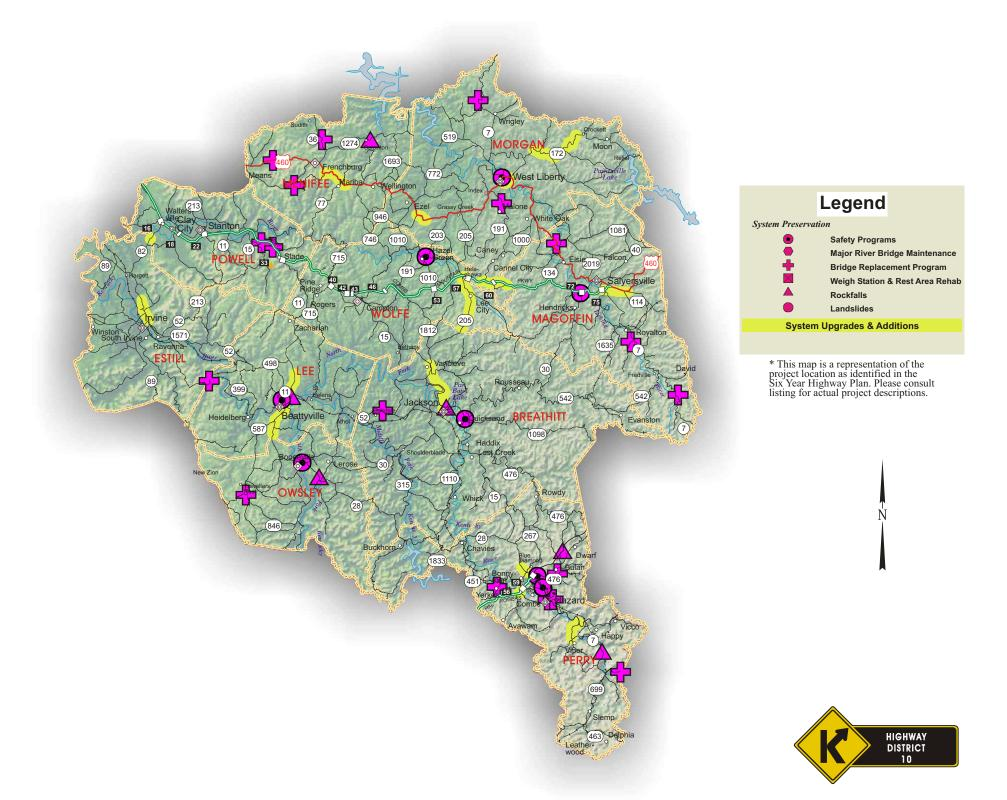
SYSTEM UPGRADES AND ADDITIONS

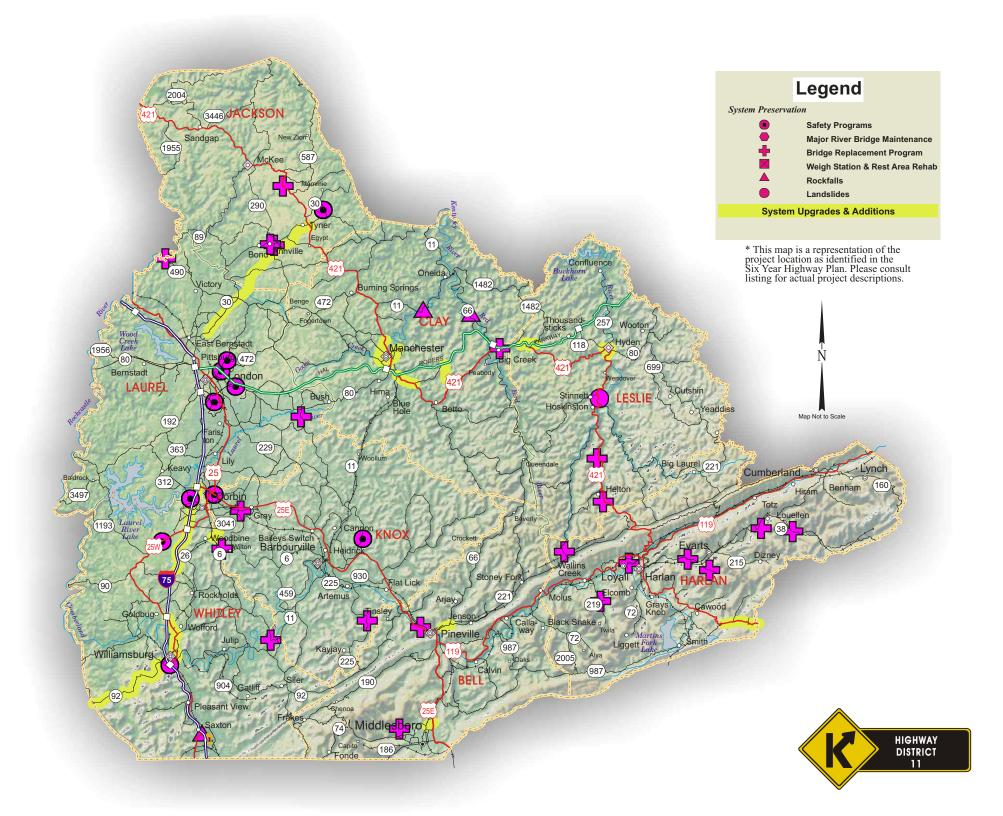
KENTUCKY'S MAJOR URBANIZED AREAS

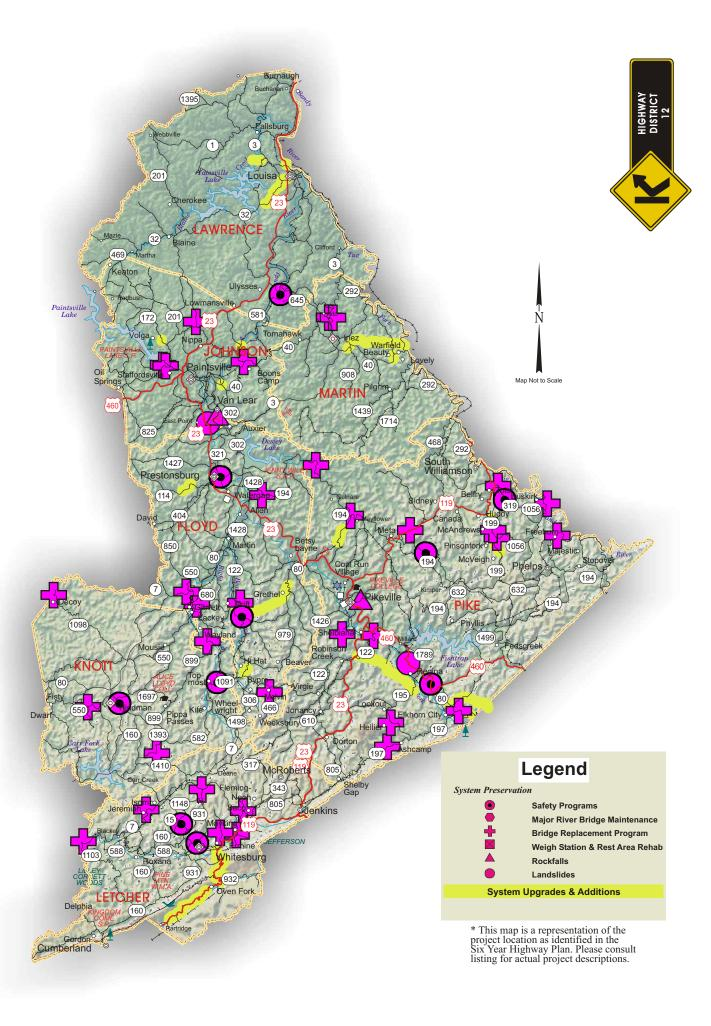


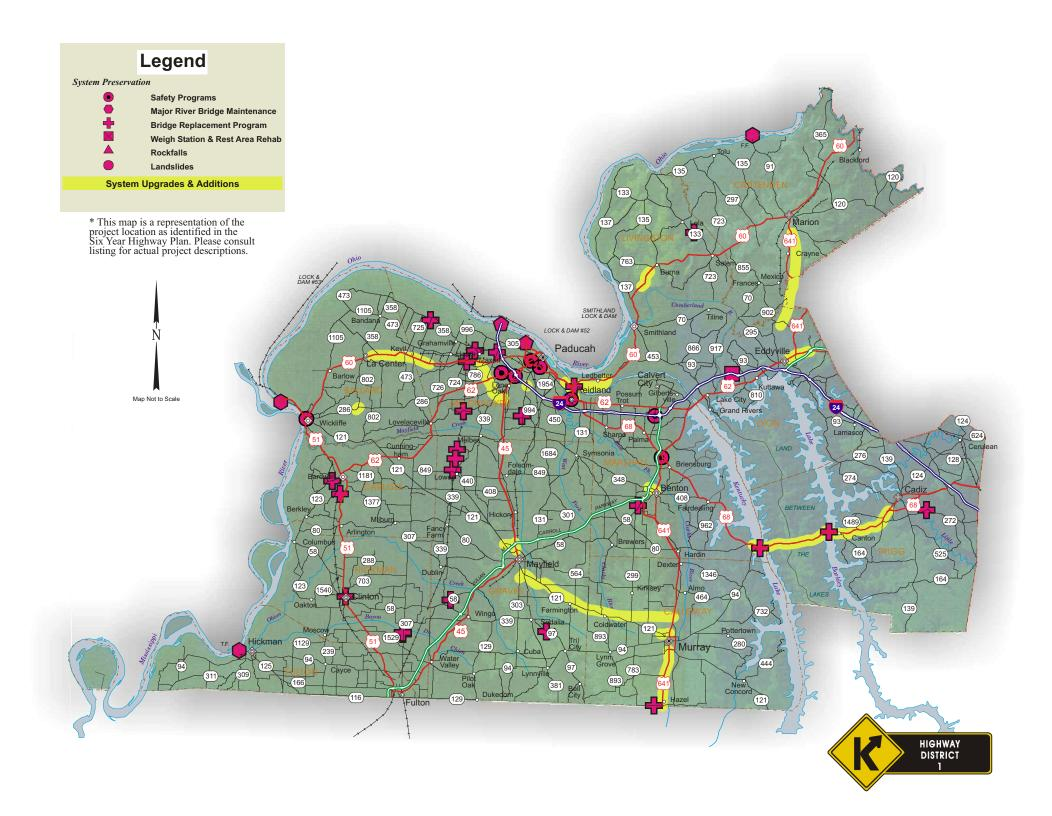
*These maps are a representation of the project locations identified in the Six-Year Highway Plan. Please consult the project listing for actual project descriptions.

EXHIBIT 4









Legend

System Preservation

Safety Programs

Major River Bridge Maintenance

Bridge Replacement Program

Weigh Station & Rest Area Rehab

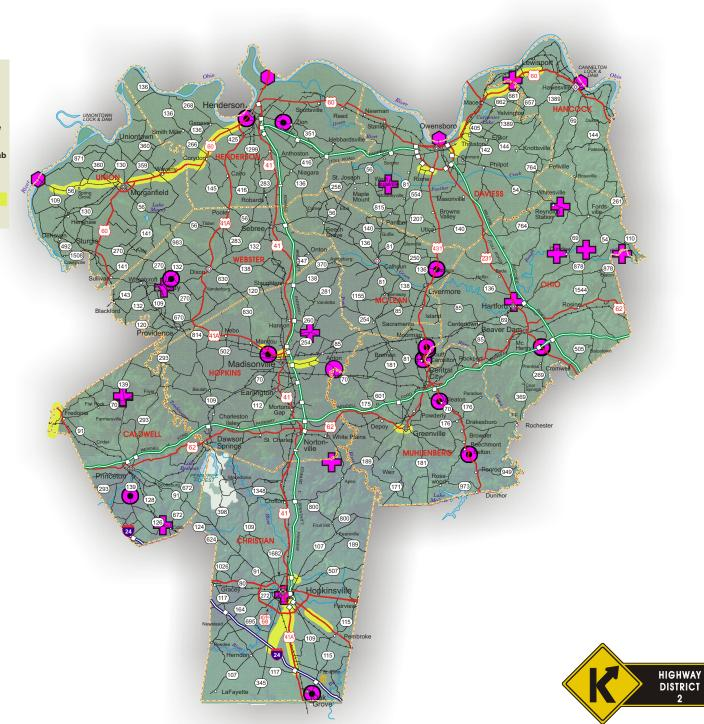
Rockfalls

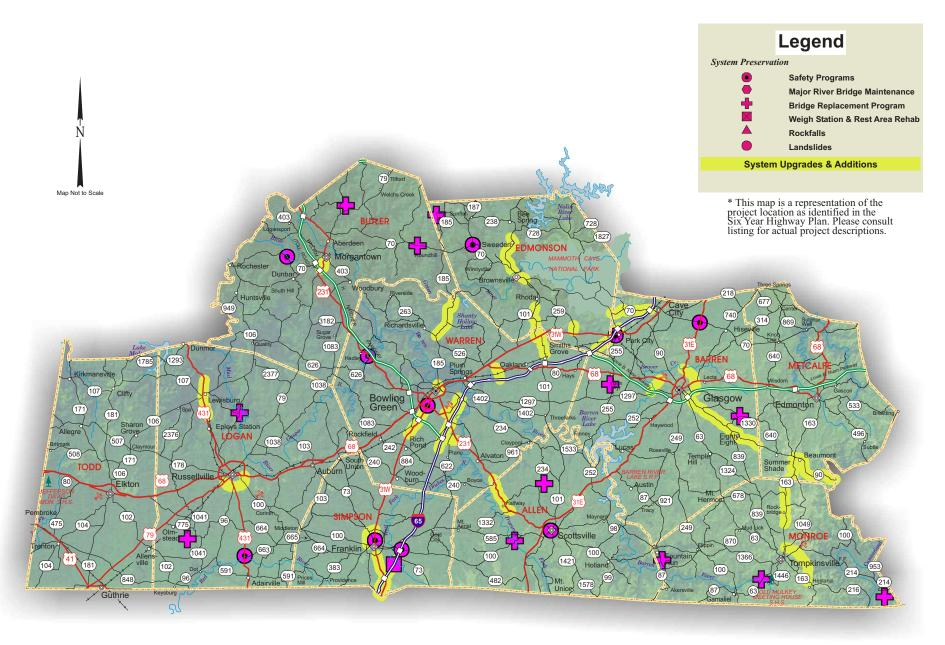
Landslides

System Upgrades & Additions

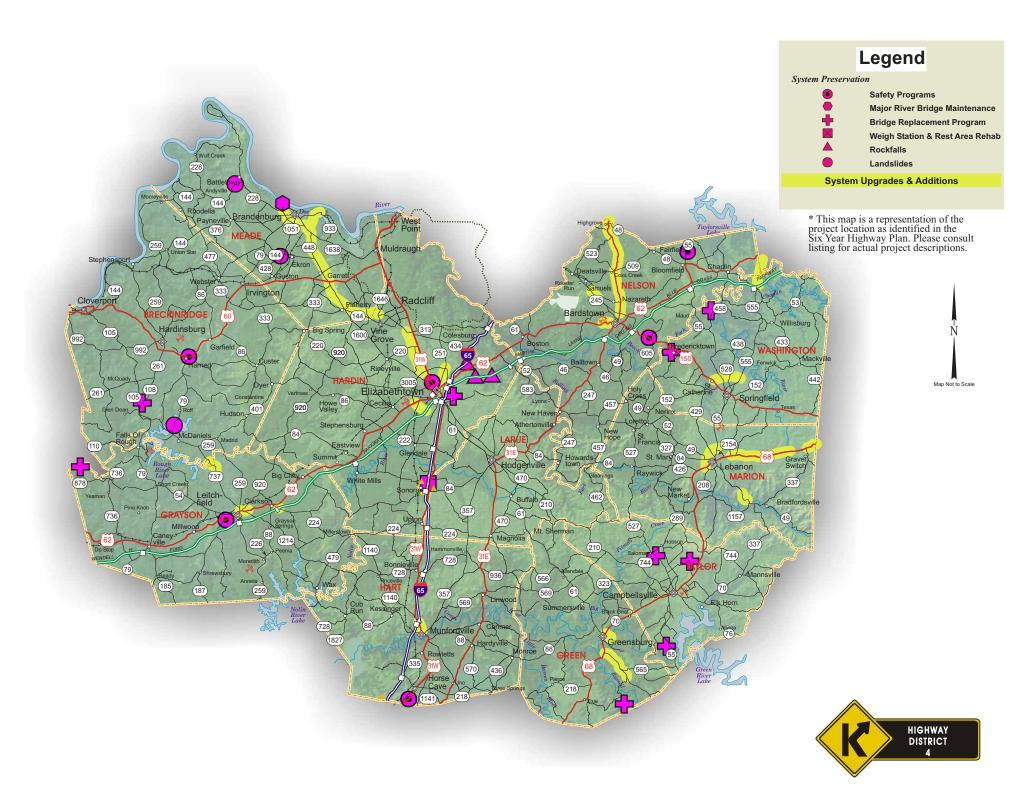
* This map is a representation of the project location as identified in the Six Year Highway Plan. Please consult listing for actual project descriptions.

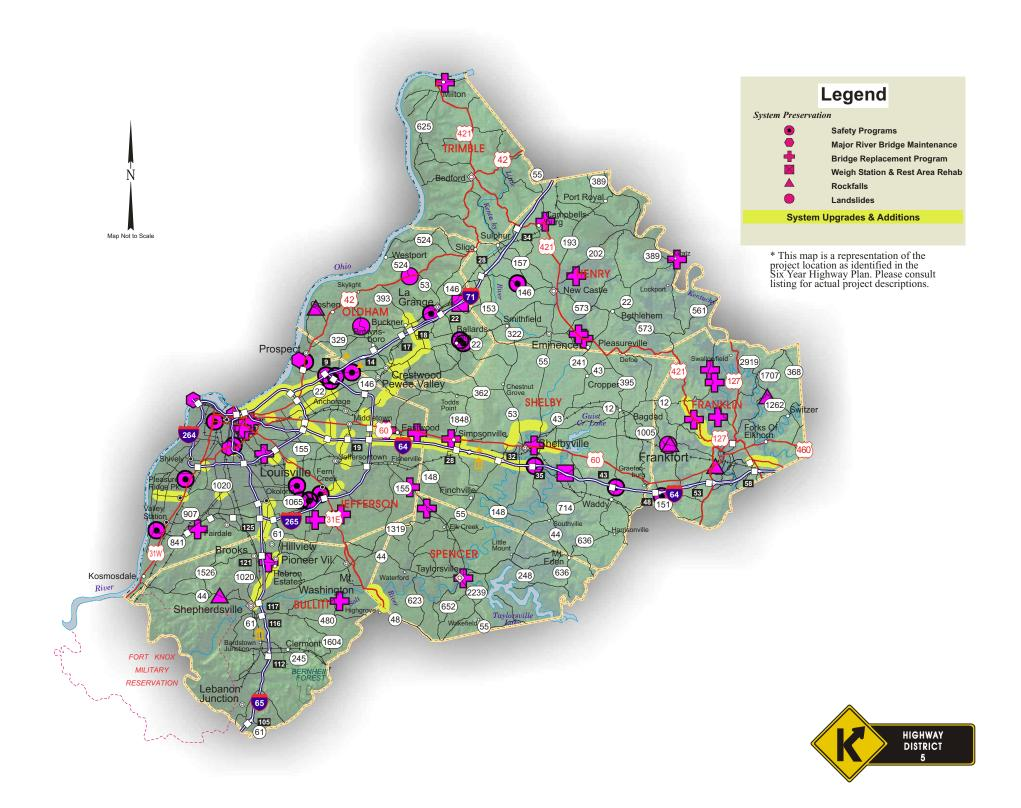


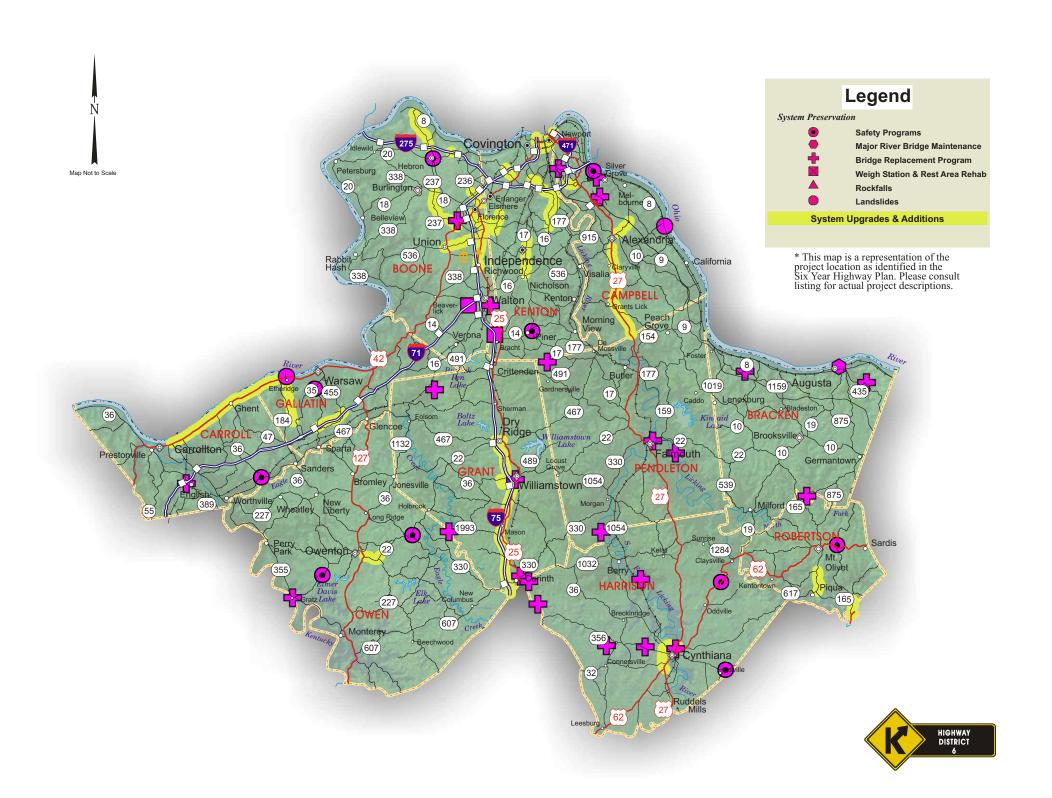


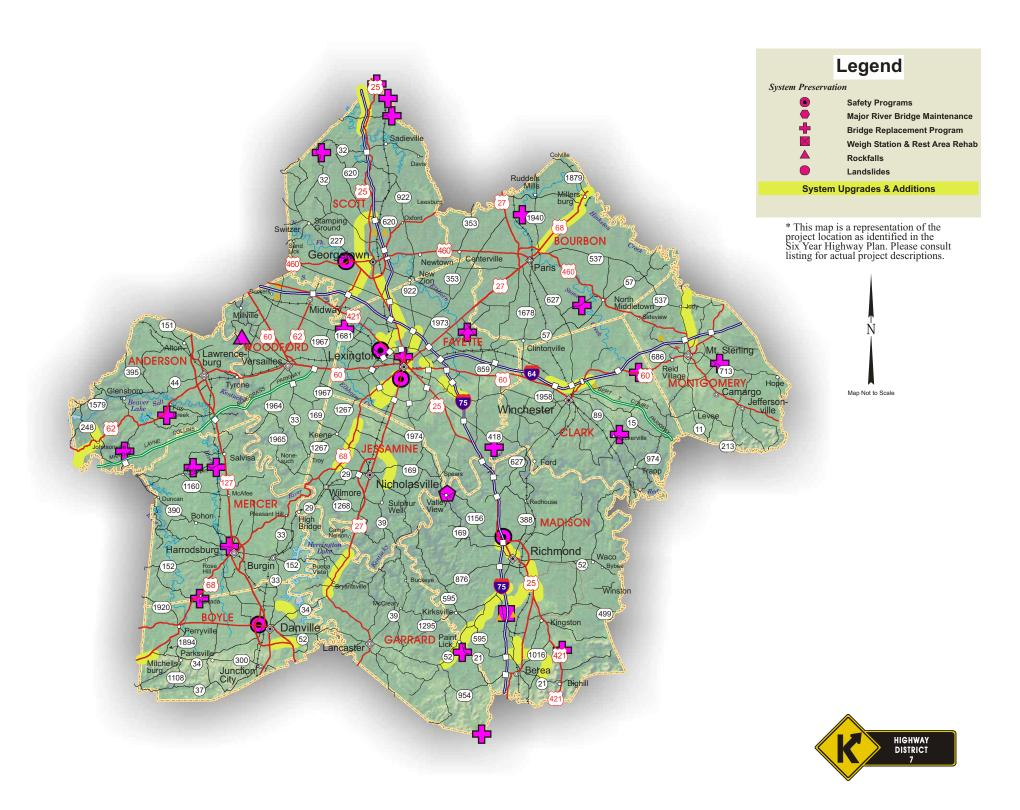


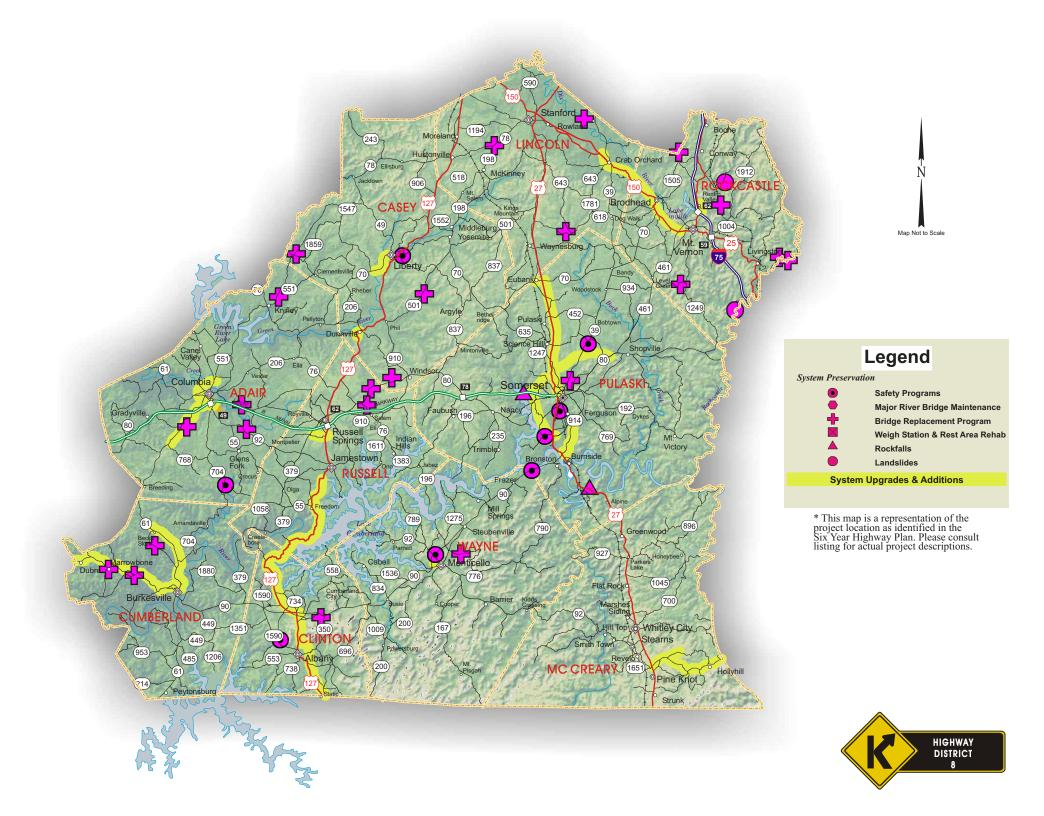


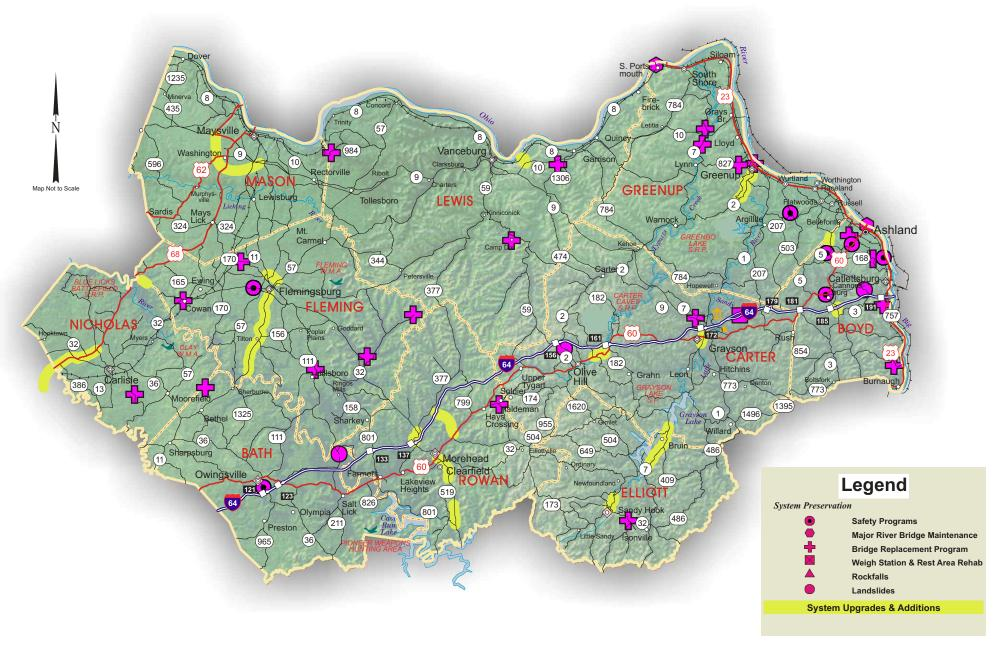












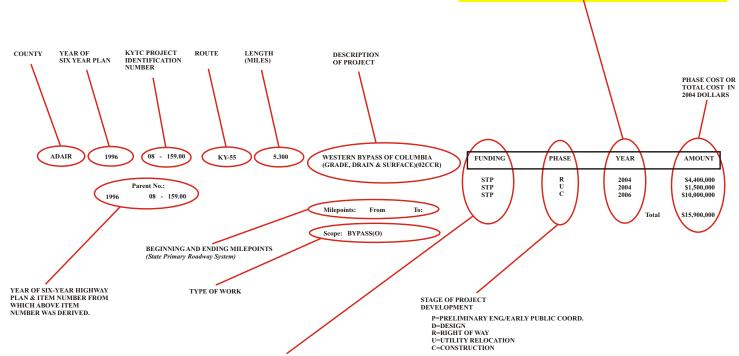
^{*} This map is a representation of the project location as identified in the Six-Year Highway Plan. Please consult listing for actual project descriptions.



KEY TO INTERPRETING THE INFORMATION PRESENTED FOR RECOMMENDED FY 2005 - FY 2010 SIX-YEAR HIGHWAY PLAN PROJECTS

EXAMPLE:

FISCAL YEAR IN WHICH PHASE ACTIVITY SHOULD COMMENCE. FOR EXAMPLE, FY-2005 BEGINS JULY 1, 2004, AND ENDS JUNE 30, 2005, FOR <u>STATE</u> PROJECTS. FOR <u>FEDERAL-AID</u> PROJECTS, FY 2005 BEGINS OCTOBER 1, 2004, AND ENDS SEPTEMBER 30, 2005.



TYPE OF FUNDS TO BE UTILIZED FOR THE PROJECT, ABBREVIATED AS FOLLOWS:

APD	 FED. APPALACHIAN DEVELOPMENT	NH	 FED. NAT. HIGHWAY SYSTEM
BP	 STATE BOND PROGRAM	RRP	 FED. SAFETY - RAILROAD PROTECTION
BRO	 FED. BR. REPLACEMENT ON FEDERAL SYSTEM	RRS	 FED. SAFETY - RAILROAD SEPARATION
BRX	 FED BR. REPLACEMENT ON OR OFF SYSTEM	SC	 STATE CONTINGENCY
BRZ	 FED. BR. REPLACEMENT OFF FED. SYSTEM	SHN	 FED. SURF. TRANSP.; HENDERSON
CM	 FED. CONGESTION MITIGATION	SLO	 FED. SURF. TRANSP.; LOUISVILLE
FH	 FED. FOREST HIGHWAY	SLX	 FED. SURF. TRANSP.; LEXINGTON
HES	 FED. SAFETY - HAZARD ELIMINATION	SNK	 FED. SURF. TRANSP.; N. KY.
HPP	 HIGH PRIORITY PROJECTS	SP	 STATE PROJECT
IM	 FEDERAL INTERSTATE MAINT.	STP	 FED. SURF. TRANSP.; ANY AREA
KYD	 KY FEDERAL DEMONSTRATION	TE	FED. TRANSP. ENHANCEMENT

COUNTY	ITEM N	O. & PARENT NO.	ROUTE	LENGTH	DESCRIPTION	FUND-SCHE	DULING INFO	ORMATION	
ADAIR	2000	08 _ 118.00 Parent No.: 08 _ 118.00	KY-704	.600	RECONSTRUCT KY-704 10 MILES SOUTH OF COLUMBIA TO ELIMINATE TWO DANGEROUS CURVES AND INSTALL GUARDRAIL. Milepoints: From: 2.504 To: 3.104 Scode: SAFETY(P)	SP SP SP SP	PHASE R U C Total	YEAR 2005 2005 2006	AMOUNT \$200,000 \$100,000 \$2,000,000 \$2,300,000
ADAIR	2000 1998	08 _ 162.10 Parent No.: 08 _ 162.00	KY-61	6.350	RECONSTRUCT KY-61 FROM SPARKSVILLE TO 1000 FEET SOUTH OF THE LOUIE B. NUNN PARKWAY (CUMBERLAND PKWY) (SECTION 1) (98CCR) Milepoints: From: 6.1 To: 10.571 Scode: RECONSTRUCTION(O)	FUNDING SP	PHASE C Total	YEAR 2005	\$19,000,000 \$19,000,000
ADAIR	2000 1998	08 _ 162.60 Parent No.: 08 _ 162.00	KY-61	2.100	RECONSTRUCT KY-61 FROM 1000 FEET SOUTH OF THE LOUIE B. NUNN PARKWAY (CUMBERLAND PKWY) TO COLUMBIA BYPASS (SECTION 2) (INCLUDES NEW INTERCHANGE AT THE LOUIE B. NUNN PKWY) (98°CCR) Milepoints: From: 10.571 To: 12.6 Scope: RECONSTRUCTION(O)	FUNDING SP	PHASE C Total	YEAR 2005	AMOUNT \$13,700,000 \$13,700,000
ALLEN	2002 2002	03 _ 8100.00 Parent No.: 03 _ 8100.00	KY-100		REPLACE BRIDGE AND APPROACHES OVER TRAMMEL CREEK ON KY-100 (B14). (02CCN) Milepoints: From: 9.131 To: 9.231 Scode: BRIDGE REPLACEMENT(P)	FUNDING SP SP SP SP	PHASE D R U C	YEAR 2005 2005 2005 2006	AMOUNT \$400,000 \$100,000 \$250,000 \$2,000,000 \$2,750,000
BALLARD MCCRACKEN	1998 1998	01 _ 115.00 Parent No.: 01 _ 115.00	US-60	3.700	PADUCAH-WICKLIFFE RD; 4-LANE US-60 FROM 1 MILE EAST OF DENIS JONES ROAD TO BETHEL CHURCH ROAD (INCLUDES KEVIL BYPASS). Milepoints: From: To: Milepoints: From:0 To: .4 Scope: MAJOR WIDENING(O)	FUNDING SP	PHASE R Total	YEAR 2006	AMOUNT \$9,500,000 \$9,500,000
BALLARD	2000 2000	01 _ 118.00 Parent No.: 01 _ 118.00	US-60	1.800	WIDEN US-60 TO 4-LANES FROM PROPOSED SOUTHERN BYPASS OF LA CENTER TO 1.0 MILE EAST OF DENIS JONES ROAD. (02CCR) Milepoints: From: 11.815 To: 13.615 Scone: MAJOR WIDENING(O)	FUNDING SP	PHASE D Total	YEAR 2005	AMOUNT \$800,000 \$800,000
BALLARD	2000 2000	01 _ 7000.00 Parent No.: 01 _ 7000.00	KY-286		STRAIGHTEN TWO CURVES ON KY 286 FIVE MILES EAST OF WICKLIFFE (98CCN)(00CCR) Milepoints: From: 5.747 To: 6.2 Scope: RECONSTRUCTION(O)	FUNDING SP SP	PHASE U C Total	YEAR 2005 2005	AMOUNT \$650,000 \$3,800,000 \$4,450,000
BALLARD	2002 2002	01 _ 8112.00 Parent No.: 01 _ 8112.00	US-51		PCC INTERSECTION INLAY ON US- 51 AT US-60. (03CCNFD04) Milepoints: From: 3.578 To: 3.713 Scope: SAFETY(P)	FUNDING SP	PHASE C Total	YEAR 2005	AMOUNT \$65,000 \$65,000
BARREN	2000	03 _ 108.10 Parent No.: 03 _ 108.00	KY-90	2.650	PRIORITY SECTION 1: RECONSTRUCT KY-90 EAST OF GLASGOW FROM THE LOUIE B. NUNN PARKWAY TO APPROX. 0.57 MILE EAST OF KY-2198 (LICK BRANCH ROAD). (2002BOPC) Milepoints: From:11.131 To: 13.978 Scope: SPOT IMPROVEMENTS(O)	FUNDING SP SP	PHASE R U Total	YEAR 2005 2005	AMOUNT \$2,400,000 \$2,500,000 \$4,900,000
BARREN	2000 2000	03 <u>.</u> 108.30 Parent No.: 03 <u>.</u> 108.00	KY-90	4.410	PRIORITY SECTION 2: RECONSTRUCT KY-90 EAST OF GLASGOW FROM APPROX. 0.57 MILE EAST OF KY-2198 (LICK BRANCH ROAD) TO APPROX. 0.38 MILE EAST OF KY-839. (2002BOPC) Milepoints: From: 13.978 To: 18.413 Scope: SPOT IMPROVEMENTS(O)	FUNDING SP SP	PHASE R U Total	YEAR 2005 2005	AMOUNT \$1,900,000 \$2,500,000 \$4,400,000

COUNTY	II ENI N	O. & PARENT NO.	ROUTE	LENGTH	DESCRIPTION	FUND-SCHE	DULING INF	ORMATION	
BARREN	2000	03 _ 108.50	KY-90	3.590	PRIORITY SECTION 3: RECONSTRUCT KY-90 EAST OF	FUNDING	PHASE	YEAR	AMOUNT
	2000	Parent No.: 03 _ 108.00			GLASGOW FROM APPROX. 0.38	SP	R	2005	\$1,200,000
	2000	1 10000			MILE EAST OF KY-839 TO THE	SP	U	2005	\$1,500,000
					METCALFE COUNTY LINE. (2002BOPC)		Total		\$2,700,000
					Milepoints: From:18.413 To: 22.022 Scone: SPOT IMPROVEMENTS(O)				
BARREN	2004	03 _ 192.15	-	1.200	GLASGOW OUTER LOOP FR US-68	FUNDING	PHASE	YEAR	AMOUNT
	-00.	Parent No.:			TO THE LOUIE B. NUNN PARKWAY	SP	U	2005	\$400,000
	1996	03 . 192.01			EAST OF GLASGOW. Milepoints: From: To:	SP	C	2006	\$15,900,000
					Scone: NEW ROUTE(O)		Total	l	\$16,300,000
BARREN	1998	03 _ 7000.00	-	2.000	CONSTRUCT OUTER LOOP	FUNDING	PHASE	YEAR	AMOUNT
		Parent No.:			AROUND GLASGOW FROM US 68, WEST OF GLASGOW TO THE LOUIE	SP	R	2005	\$1,200,000
	1998	03 _ 7000.00			B. NUNN PARKWAY	SP	U	2005	\$800,000
					(CUMBERLAND PARKWAY), WEST OF GLASGOW, INCLUDING AN	SP	C	2006	\$17,000,000
					INTERCHANGE AT THE LOUIE B.		Total		\$19,000,000
					NUNN PKWY. (98CCN)(RU-04DEOB)				
					Milepoints: From: To: Scope: NEW ROUTE(O)				
BELL	2000	11 . 110.00	KY-441	.800	CONSTRUCT NEW ROUTE FROM	FUNDING	PHASE	YEAR	AMOUNT
		Parent No.:			KY441 TO US25E IN MIDDLESBORO. Milepoints: From: To:	SP	D	2005	\$600,000
	2000	11 _ 110.00			Scope: NEW ROUTE(O)		Total		\$600,000
					.,				<u> </u>
BOONE	1996	06 _ 316.01	KY-1017	1.400	WIDEN TURFWAY RD FR US-25 TO KY-717 NEAR TURFWAY PARK.	FUNDING	PHASE	YEAR	AMOUNT
	1996	Parent No.: 06 _ 316.01			(00CCR)	SP	C	2005	\$11,300,000
	1990	00 _ 310.01			Milepoints: From:0 To: 1.437 Scope: MAJOR WIDENING(O)		Total		\$11,300,000
BOONE	2004	06 _ 8001.10	KY-237	1.460	RECONSTRUCT AND WIDEN KY-237	FUNDING	PHASE	YEAR	AMOUNT
		Parent No.:			FROM US-42 AT GUN POWDER TO	SP	R	2005	\$5,400,000
	2000	06 . 8001.00			LILAC DRIVE (SOUTH SECTION). (00CCN)	SP	U	2005	\$750,000
					Milepoints: From:0 To: 1.46 Scope: RECONSTRUCTION(O)		Total		\$6,150,000
BOONE	2004	06 9001 20	KY-237	3.200	RECONSTRUCT AND WIDEN KY-237	FUNDING	PHASE	YEAR	AMOUNT
BOONE	2004	06 _ 8001.20 Parent No.:		0.200	FROM LILAC DRIVE TO KY-18	SP	R	2005	\$12,600,000
	2000	06 . 8001.00			(NORTH SECTION). (00CCN)	SP	U	2005	\$1,750,000
					Milepoints: From: 1.46 To: 4.681 Scope: RECONSTRUCTION(O)	51	Total		\$14,350,000
									Ψ14,520,000
BOURBON	2000	07 _ 310.20	US-68	4.400	PARIS-MAYSVILLE ROAD; CONSTRUCT MILLERSBURG	FUNDING	PHASE	YEAR	AMOUNT
NICHOLAS	1996	Parent No.: 07 _ 310.01			BYPASS	SP	C	2006	\$19,130,000
	1,,,0	07 2 310.01			(SECTION 2)		Total		\$22,886,300
					Milepoints: From: To: Milepoints: From: To:				
					Scope: MAJOR WIDENING(O)				
BOYD	1998	09 _ 141.00	KY-5	.700	RECONSTRUCT KY-5 BETWEEN	FUNDING	PHASE	YEAR	AMOUNT
		Parent No.:			MILEPOINTS 8.0 AND 8.7 TO RAISE ABOVE FLOODSTAGE.	SP	R	2006	\$500,000
	1998	09 . 141.00			Milepoints: From:8 To: 8.7	SP	U	2006	\$100,000
					Scope: RECONSTRUCTION(O)		Total	l 	\$600,000
BOYD	2002	09 _ 5011.00	KY-538	2.700	LANDSLIDE REPAIR ON KY-538	FUNDING	PHASE	YEAR	AMOUNT
		Parent No.:			FROM 0.8 MILE SOUTHEAST JCT.	SP	D	2005	\$50,000
	1000	99 . 5006.00			KY-3294, EAST TO JCT. US-23. (2002BOPC)	SP	R	2005	\$100,000
	1998				Milepoints: From: 4.019 To: 6.683	SP	U	2005	\$50,000
	1998								
	1998				Scone: LANDSLIDE REPAIR(P)	SP	C	2006	\$200,000
	1998				Scode: LANDSLIDE REPAIR(P)	SP	C Total		
воур	2002	09 _ 8112.00	US-60		PCC INTERSECTION INLAY ON US-	SP FUNDING			\$400,000
воур		09 _ 8112.00 Parent No.: 09 _ 8112.00	US-60				Total	l	\$200,000 \$400,000 AMOUNT \$100,000

COUNTY	ITEM N	O. & PARENT NO.	ROUTE	LENGTH	DESCRIPTION	FUND-SCHE	DULING INFO	ORMATION	
BOYLE	1996	07 _ 210.00 Parent No.:	KY-2168	1.800	EXTEND NEW CONNECTOR FROM KY33 TO KY34 NE OF DANVILLE	FUNDING SP	PHASE R	YEAR 2005	AMOUNT \$3,600,000
	1996	07 _ 210.00			Milepoints: From: To: Scone: NEW ROUTE(O)	SP	U	2005	\$500,000
					Scope. NEW ROCTE(O)	SP	C	2006	\$5,000,000
							Total		\$9,100,000
BOYLE	1996	07 _ 211.00	US-150B	2.300	WIDEN US-150B TO 4-LANES FROM	FUNDING	PHASE	YEAR	AMOUNT
		Parent No.:			US-127 TO US-150 SOUTH OF DANVILLE. (00CCR)	SP	С	2005	\$5,956,386
	1996	07 _ 211.00			Milepoints: From:0 To: 2.272 Scope: MAJOR WIDENING(O)		Total		\$5,956,386
			TIG 150	100					
BOYLE	2002	07 _ 8112.00	US-150	.100	PCC INTERSECTION INLAY ON US- 150 AT US-127B. (03CCNFD04)	FUNDING	PHASE	YEAR	AMOUNT
	2002	Parent No.: 07 _ 8112.00			Milepoints: From: 12.537 To: 12.637 Scope: SAFETY(P)	SP	C Total	2005	\$275,000 \$275,000
					Score: SAFEII(I)				φ2723000
BRACKEN	2000	06 _ 355.07	KY-8		OPERATION OF AUGUSTA FERRY. Milepoints: From: 13.1 To: 13.2	FUNDING	PHASE	YEAR	AMOUNT
	2000	Parent No.: 06 _ 355.07			Milepoints: From: 13.1 To: 13.2 Scope: FERRY OPERATION(P)	SP	C	2005	\$125,000
							Total		\$125,000
BRACKEN	2000	06 _ 355.08	KY-8		OPERATION OF AUGUSTA FERRY.	FUNDING	PHASE	YEAR	AMOUNT
	3000	Parent No.: 06 . 355.08			Milepoints: From:13.1 To: 13.2 Scope: FERRY OPERATION(P)	SP	C	2006	\$125,000
	2000	06 _ 355.08			Stope: 12Att1 012Att1101((1)		Total		\$125,000
BREATHITT	2002	10 . 5011.00	KY-3231	1.000	ROCKFALL MITIGATION ON	FUNDING	PHASE	YEAR	AMOUNT
	•	Parent No.:			LAKESIDE DRIVE (KY-3231) IN	SP	D	2005	\$300,000
	1998	99 . 5006.00			JACKSON FROM JCT. KY-15, NORTH TO PINE HILL DRIVE.	SP	R	2006	\$300,00
					(2002BOPC)	SP	U	2006	\$200,00
					Milepoints: From: 0 To: 1	SP	C	2007	\$3,000,00
					Scone: ROCKFALL MITIGTN(P)		Total		\$3,800,000
BRECKINRIDGE	2002	04 _ 5011.00	KY-79	1.000	LANDSLIDE REPAIR ON KY-79	FUNDING	PHASE	YEAR	AMOUNT
	1998	Parent No.: 99 _ 5004.00			FROM SOUTH OF THE ROUGH RIVER BRIDGE (MP 6.0) TO OLD	SP	R	2005	\$44,500
	1996	99 _ 5004.00			KY-79 ROAD (MP 7.0). (2002BOPC)	SP	U	2005	\$30,000
					Milepoints: From: 6 To: 7 Scone: LANDSLIDE REPAIR(P)	SP	C Total	2005	\$200,000 \$274,500
									Ψ27-1,200
BULLITT	1998	05 _ 5004.00	KY-44	.090	CORRECT ROCKFALL HAZARD @ MP 8.5 TO MP 8.59	FUNDING	PHASE	YEAR	AMOUNT
	1998	Parent No.: 05 _ 5004.00			Milepoints: From: 8.5 To: 8.59	SP	D	2006	\$65,000
	1990	03 . 3004.00			Scope: ROCKFALL MITIGTN(P)	SP	R Total	2006	\$175,000 \$240,000
									φ240,000
BUTLER	2002	03 _ 5004.00	KY-1117	1.000	LANDSLIDE REPAIR ON KY-1117 FROM 0.72 MILE SOUTHEAST OF	FUNDING	PHASE	YEAR	AMOUNT
	1998	Parent No.: 99 _ 5006.00			MINING CITY, SOUTHEASTERLY 1.0	SP SP	D R	2005 2005	\$100,000 \$50,000
					MILE. (2002BOPC) Milepoints: From:8 To: 9	SP SP	K U	2005	\$50,000 \$50,000
					Scope: LANDSLIDE REPAIR(P)	SP	C	2006	\$1,000,000
							Total		\$1,200,000
CALDWELL	2000	02 _ 141.00	KY-139	.600	RECONSTRUCT SUBSTANDARD	FUNDING	PHASE	YEAR	AMOUNT
		Parent No.:			CURVES @ ROCK SPRINGS HILL	SP	D	2006	\$400,000
	2000	02 _ 141.00			Milepoints: From: 7.573 To: 8.173 Scope: SAFETY(P)		Total		\$400,000
CALLOWAY	1000	01 101 21	KY-80	4.700	MURRAY-MAYFIELD RD; FROM	FUNDING	PHASE	YEAR	AMOUNT
CALLUWAI	1998	01 . 181.21 Parent No.:			0.12 MILE WEST OF KY 1836, EAST	SP	C	2006	\$7,500,00
	1996	01 . 181.20			TO 0.12 MILE EAST OF KY 299. (SECTION III GRADE & DRAIN)	D1	Total	2000	
					Milepoints: From: To:		Total		\$7,500,000
					Scope: NEW ROUTE(O)				
CALLOWAY	1998	01 _ 181.22	KY-80	4.700	MURRAY-MAYFIELD RD; FROM 0.12 MILE EAST OF KY 299 EAST TO	FUNDING	PHASE	YEAR	AMOUNT
	1996	Parent No.: 01 _ 181.20			US 641 AT THE PROPOSED I-SECT	SP	C	2005	\$10,400,000
	1770	VI _ 101.20			WITH MURRAY-AURORA RD. (SECTION IV GRADE & DRAIN) Milepoints: From: To:		Total		\$10,400,000

COUNTY	ITEM N	O. & PARENT NO.	ROUTE	LENGTH	DESCRIPTION 2010	FUND-SCHE	DULING INFO	ORMATION	
CALLOWAY GRAVES	1998 1998	01 . 181.23 Parent No.: 01 . 181.21	KY-80	8.450	FROM US-641 TO MAYFIELD (SURFACING FOR SECTIONS III AND IV) Milepoints: From: To: Milepoints: From: To: Scone: SURFACE(O)	FUNDING SP	PHASE C Total	YEAR 2007	AMOUNT \$17,000,000 \$17,000,000
CALLOWAY GRAVES	2000 1996	01 . 181.32 Parent No.: 01 . 181.20	KY-80	6.300	MURRAY-MAYFIELD RD; FROM 0.12 N OF KY 1124 EAST TO 0.12 W OF KY 1836. (SECTION II SURFACING) Milepoints: From: To: Milepoints: From: To: Scope: NEW ROUTE(O)	FUNDING SP	PHASE C Total	YEAR 2006	AMOUNT \$10,500,000 \$10,500,000
CALLOWAY	2000 2000	01 _ 271.01 Parent No.: 01 _ 271.01	KY-121	.750	5-LANE KY-121 FROM US-641 TO COLDWATER ROAD IN MURRAY Milepoints: From: 14.075 To: 15.133 Scope: RECONSTRUCTION(O)	FUNDING SP SP SP	PHASE R U C Total	YEAR 2005 2005 2005	AMOUNT \$500,000 \$1,750,000 \$3,500,000 \$5,750,000
CALLOWAY	2000 1996	01 _ 314.10 Parent No.: 01 _ 314.00	US-641	1.000	MAJOR WIDENING FROM TENN. STATE LINE TO MURRAY PRIORITY SECTION 1; FROM CLARKS RIVER BRIDGE, NORTH 1.0 MILE TO EXISTING 4-LANE. Milepoints: From: 5.666 To: 6.666 Scope: MAJOR WIDENING(O)	FUNDING SP SP SP	PHASE R U C Total	YEAR 2005 2005 2006	\$2,500,000 \$2,000,000 \$5,500,000 \$10,000,000
CALLOWAY	2000 1996	01 _ 314.20 Parent No.: 01 _ 314.00	US-641	5.700	MAJOR WIDENING FROM TENN. STATE LINE TO MURRAY PRIORITY SECTION 2; FROM TENN. STATE LINE TO CLARKS RIVER BRIDGE. Milepoints: From: 0 To: 5.666 Scope: MAJOR WIDENING(O)	FUNDING SP	PHASE D Total	YEAR 2005	AMOUNT \$650,000 \$650,000
CAMPBELL	2000 2000	06 _ 156.00 Parent No.: 06 _ 156.00	KY-547		RECONSTRUCT KY-547 FROM THE AA HWY TO KY-10 INCLUDING SIDEWALKS AT THE WESTERN END OF THE PROJECT. Milepoints: From:0 To: 1.83 Scode: RECONSTRUCTION(O)	FUNDING SP	PHASE D Total	YEAR 2005	AMOUNT \$1,200,000 \$1,200,000
CAMPBELL	1998 1998	06 _ 5003.00 Parent No.: 06 _ 5003.00	KY-8	2.000	EMBANKMENT FAILURES & RIGHT OF WAY @ MP 18 TO 20. Milepoints: From: 18 To: 20 Scode: LANDSLIDE REPAIR(P)	FUNDING SP	PHASE C Total	YEAR 2005	AMOUNT \$3,000,000 \$3,000,000
CAMPBELL	2002 2002	06 _ 8101.00 Parent No.: 06 _ 8101.00	KY-9		KY-9 RECONSTRUCTION ALONG A NEW ROUTE FROM MP 21.643 TO KY-8 NEAR THE 4TH STREET BRIDGE. (02CCN) Milepoints: From: To: Scode: NEW ROUTE(O)	FUNDING SP SP SP	PHASE D R U Total	YEAR 2005 2006 2006	AMOUNT \$2,844,000 \$2,150,000 \$700,000 \$5,694,000
CAMPBELL	2002 2002	06 _ 8103.00 Parent No.: 06 _ 8103.00	KY-2345	.650	RECONSTRUCT KY-2345 (JOHN'S HILL ROAD) FROM MP 0.615 TO MP 1.263 INCLUDING REROUTING UNIVERSITY DRIVE FROM NUNN DRIVE TO KY-2345. (02CCN) Milepoints: From:.615 To: 1.263 Scope: RECONSTRUCTION(O)	FUNDING SP SP	PHASE R U Total	YEAR 2006 2006	AMOUNT \$2,150,000 \$700,000 \$2,850,000
CAMPBELL	2002 2002	06 _ 8104.00 Parent No.: 06 _ 8104.00	I-471	.100	CONSTRUCT NEW I-471 SB OFF RAMP AT KY-8. (02CCN) Milepoints: From: 4.722 To: 4.822 Scone: NEW ROUTE(O)	FUNDING SP	PHASE D Total	YEAR 2006	AMOUNT \$1,900,000 \$1,900,000
CAMPBELL	2002 2002	06 _ 8106.00 Parent No.: 06 _ 8106.00	KY-2345	1.000	CURVE AND DRAINAGE IMPROVEMENTS ON KY-2345 (JOHN'S HILL ROAD) FROM MP 2 TO MP 3. (02CCN) Milepoints: From:2 To: 3 Scope: DRAINAGE IMPROVE(P)	FUNDING SP	PHASE C Total	YEAR 2005	AMOUNT \$300,000 \$300,000

COUNTY	ITEM N	IO. & PARENT NO.	ROUTE	LENGTH	DESCRIPTION	FUND-SCHE	DULING INFO	ORMATION	
CARROLL	2000 1998	06 _ 147.20 Parent No.: 06 _ 147.00	US-42	1.100	CARROLLTON TO MARKLAND DAM; SPOT IMPROVEMENT FOR RECONSTRUCTION OF US-42 FROM BURLEY ESTATES TO APPROX. 800 FEET EAST OF FOUR MILE ROAD, INCLUDING REPLACEMENT OF THE FOURMILE CREEK BRIDGE (B01). Milepoints: From: 9.106 To: 10.205 Scode: SPOT IMPROVEMENTS(O)	FUNDING SP	PHASE C Total	YEAR 2005	AMOUNT \$4,100,000 \$4,100,000
CARTER	1998 1998	09 _ 144.00 Parent No.: 09 _ 144.00	КҮ-7	.980	KY1/7 (CAROL MALONE BLVD.) WIDENING FROM LITTLE SANDY RIVER BRIDGE TO ACADEMIC DRIVE. Milepoints: From: 10.242 To: 10.865 Scode: MAJOR WIDENING(O)	FUNDING SP SP	PHASE R U Total	YEAR 2005 2005	AMOUNT \$1,500,000 \$1,000,000 \$2,500,000
CARTER	2002 1998	09 _ 5010.00 Parent No.: 99 _ 5006.00	KY-2	1.000	LANDSLIDE REPAIR ON KY-2 FROM 2.0 MILES NORTHWEST JCT. US-60 AT OLIVE HILL TO JCT. KY- 59. (2002BOPC) Milepoints: From:2 To: 3 Scode: LANDSLIDE REPAIR(P)	FUNDING SP SP SP SP	PHASE D R U C	YEAR 2005 2005 2005 2006	AMOUNT \$50,000 \$200,000 \$5,000 \$200,000
CASEY	1998 1998	08 _ 142.00 Parent No.: 08 _ 142.00	KY-70	2.400	CAMPBELLSVILLE-LIBERTY ROAD; RECONSTRUCT KY-70 FROM BRUSH CREEK TO WCL OF LIBERTY. Milepoints: From: 12.998 To: 15.379 Scode: RECONSTRUCTION(O)	FUNDING SP SP	PHASE U C	YEAR 2007 2008	AMOUNT \$250,000 \$8,250,000 \$8,500,000
CASEY	2004	08 _ 273.00 Parent No.: 08 _ 273.00	KY-1649	1.000	CORRECT HORIZONTAL CURVATURE AND IMPROVE VERTICAL GRADE ON KY-1649 FROM KY-70, SOUTHEAST 1.0 MILE. Milepoints: From:0 To: 1 Scode: SAFETY(P)	FUNDING SP	PHASE D Total	YEAR 2008	AMOUNT \$450,000 \$450,000
CHRISTIAN	2000 2000	02 _ 136.00 Parent No.: 02 _ 136.00	KY-1682	4.000	EXTEND KY-1682 FROM THE E.T. BREATHITT PARKWAY TO US68/KY80 EAST OF HOPKINSVILLE (HOPKINSVILLE NORTHEAST BYPASS). Milepoints: From: 4.979 To: 5.894 Scode: NEW ROUTE(O)	FUNDING SP	PHASE D Total	YEAR 2006	AMOUNT \$1,000,000 \$1,000,000
CHRISTIAN	2004 1996	02 . 311.10 Parent No.: 02 . 311.01	US-41A	7.800	MODERNIZE US-41A FROM I-24 TO LOVERS LANE BY ADDING SHOULDERS AND TURN LANES. Milepoints: From:4.427 To: 12.157 Scode: RECONSTRUCTION(O)	FUNDING SP	PHASE C Total	YEAR 2006	AMOUNT \$9,100,000 \$18,190,000
CHRISTIAN	2004 1996	02 _ 311.20 Parent No.: 02 _ 311.01	US-41A	1.000	WIDEN US-41A TO 6-LANES WITH CURB AND GUTTER FROM LOVERS LANE TO SIVLEY ROAD. Milepoints: From: 12.157 To: 13.19 Scode: MINOR WIDENING(O)	FUNDING SP	PHASE C Total	YEAR 2006	AMOUNT \$5,000,000 \$11,345,000
CHRISTIAN	1998 1998	02 _ 7000.00 Parent No.: 02 _ 7000.00	US-41	3.700	FOUR LANE HIGHWAY 41 FROM INDUSTRIAL PARK DRIVE TO EXISTING 4 LANE. (98CCN)(U- 04DEOB) Milepoints: From: 4.173 To: 7.918 Scode: MAJOR WIDENING(O)	FUNDING SP SP	PHASE U C Total	YEAR 2005 2005	AMOUNT \$4,600,000 \$12,000,000 \$16,600,000
CHRISTIAN	1998 1998	02 _ 7010.00 Parent No.: 02 _ 7010.00	KY-380		EXTEND COUNTRY CLUB LANE TO INDUSTRIAL PARK DRIVE. (98CCN)(U-04DEOB) Milepoints: From: To: Scode: NEW ROUTE(O)	FUNDING SP SP SP	PHASE R U C	YEAR 2005 2005 2005	AMOUNT \$700,000 \$400,000 \$3,200,000

FY - 2004 THRU FY - 2010

LENGTH DESCRIPTION COUNTY ROUTE FUND-SCHEDULING INFORMATION ITEM NO. & PARENT NO. US-421 3.600 WEST BYPASS OF MANCHESTER CLAY FUNDING PHASE YEAR AMOUNT 1996 11 _ 273.01 (GRADE, DRAIN & INCIDENTAL Parent No.: SP R 2005 \$5,600,000 SURFACING), (RU-04DEOB) . 273.01 11 SP U 2005 \$2,700,000 Milepoints: From: SP C 2006 \$10,000,000 Scope: BYPASS(O) Total \$18,300,000 CLAY KY-11 .300 CORRECT ROCKFALL HAZARD @ FUNDING PHASE YEAR AMOUNT 5000.00 1998 11 MP 13.9 TO 14.2 Parent No.: R 2005 \$150,000 SP Milepoints: From: 13.9 To: 14.2 5000.00 11 SP U 2005 \$20,000 Scope: ROCKFALL MITIGTN(P) SP C 2005 \$2,000,000 Total \$2,170,000 .600 KY-66 CORRECT ROCKFALL HAZARD @ CLAY 5005.00 FUNDING PHASE YEAR AMOUNT 1998 11 MP 23.5 TO 24.1 Parent No.: 2005 R \$100,000 Milepoints: From: 23.5 To: 24.1 . 5005.00 1998 11 U 2005 SP \$20,000 Scope: ROCKFALL MITIGTN(P) SP \mathbf{c} 2007 \$3,250,000 Total \$3,370,000 KY-2432 RECONSTRUCT KY-2432 FROM FUNDING PHASE YEAR AMOUNT CLAY 2000 11 8001.00 SECOND STREET IN EAST Parent No.: SP D 2006 \$350,000 MANCHESTER NORTH TO THE 8001.00 2000 11 SP R 2008 \$2,000,000 LEFT FORK OF COAL HOLLOW П ROAD (MP 1.58) (00CCN) SP 2009 \$500,000 Milepoints: From:.351 Total \$2,850,000 Scope: RECONSTRUCTION(O) US-421 WIDEN US-421/KY-80 TO THREE FUNDING CLAY . 8003.00 PHASE YEAR AMOUNT 2000 11 LANES FROM THE DANIEL BOONE Parent No.: SP D 2005 \$1,000,000 PARKWAY SOUTH TO KY-149 . 8003.00 2000 11 SP R 2007 \$6,000,000 (LOCKARTS CREEK ROAD). (00CCN) SP U 2008 \$1,500,000 Milepoints: From: 13.692 To: 15.751 Total \$8,500,000 Scope: MINOR WIDENING(O) CLINTON US-127 18.000 RELOCATE US-127 FROM KY-90 FUNDING _ 115.10 PHASE YEAR AMOUNT 2000 08 NORTH ACROSS LAKE RUSSELL Parent No.: SP R 2008 \$15,000,000 CUMBERLAND TO KY-55 NEAR 08 . 115.10 SP U 2008 FREEDOM (PHASE 2). (00CCN) \$8,000,000 C 2009 \$20,000,000 SP Milepoints: From: 11.017 To: 20.967 Milepoints: From: 0 To: 8.129 Total \$46,500,000 Scope: RELOCATION(O) US-127 3.530 RECONSTRUCT US127 FROM THE FUNDING CLINTON PHASE YEAR AMOUNT 1998 08 165.01 ALBANY BYPASS NORTH TO KY90 Parent No.: SP R 2005 \$3,500,000 (98CCR)(02CCR) (98KYD) (SEE 8-1998 08 165.00 \$2,500,000 SP U 2005 260.01 FOR PE & ENV) \mathbf{c} 2005 \$17,250,000 SP Milepoints: From: 6.9 To: 10.43 Scope: RECONSTRUCTION(O) Total \$23,250,000 US-641 5.200 RELOCATION OF US-641 FROM CRITTENDEN FUNDING PHASE YEAR AMOUNT 2000 01 187.20 MARION TO INTERSTATE CALDWELL Parent No.: SP R 2005 \$3,300,000 24/WENDELL H. FORD PARKWAY 1998 01 . 187.00 2005 \$3,520,000 SP U (PRIORITY SECTION 1): MARION SP C 2007 TO KY-70 NEAR MEXICO. [PER \$29,400,000 LOCAL REQUESTS THIS PROJECT Total \$36,220,000 REPLACES 1-187.10 AND 1-267.01] Milepoints: From: To: Milepoints: From: To: Scope: RELOCATION(O) CRITTENDEN US-641 5.000 RELOCATION OF US-641 FROM FUNDING PHASE YEAR AMOUNT 2002 01 . 187.30 MARION TO INTERSTATE CALDWELL Parent No.: \$1,500,000 D 2005 24/WENDELL H. FORD PARKWAY LYON 2000 01 . 187.20 (PRIORITY SECTION 2): FROM KY-Total \$1,500,000 70 NEAR MEXICO TO A SECTION BREAK WEST OF FREDONIA. Milepoints: From: To: Milepoints: From: To: Milepoints: From: To: Scope: RELOCATION(O)

COUNTY	ITEM N	O. & PARENT NO.	ROUTE	LENGTH	DESCRIPTION	FUND-SCHEE	OULING INFO	ORMATION	
CRITTENDEN	2000	01 _ 326.03 Parent No.:	KY-91	.100	OPERATION OF CAVE-IN-ROCK FERRY AT OHIO RIVER.	FUNDING SP	PHASE C	YEAR 2005	AMOUNT
	2000	01 _ 326.03			Milepoints: From:11.162 To: 11.262 Scone: FERRY OPERATION(P)	Sr	Total	2005	\$262,000 \$262,000
CRITTENDEN	2000	01 _ 326.04	KY-91	.100	OPERATION OF CAVE-IN-ROCK FERRY AT OHIO RIVER.	FUNDING	PHASE	YEAR	AMOUNT
	2000	Parent No.: 01 _ 326.04			Milepoints: From:11.162 To: 11.262 Scone: FERRY OPERATION(P)	SP	C Total	2006	\$262,000 \$262,000
CUMBERLAND	1996	08 _ 158.04	KY-61	8.136	BURKESVILLE-COLUMBIA RD; BURKESVILLE TO JONES CHAPEL	FUNDING	PHASE	YEAR	AMOUNT
	1996	Parent No.: 08 _ 158.04			(98CCR)	SP	R	2005	\$4,000,000
	2330	. 1000			Milepoints: From: 14.3 To: 22.436	SP SP	U C	2005 2006	\$3,000,000 \$20,250,000
					Scope: RELOCATION(O)	31	Total	2000	\$27,250,000
DAVIESS	1996	02 _ 221.00	KY-2121	1.800	WIDEN SOUTHTOWN BLVD. FROM	FUNDING	PHASE	YEAR	AMOUNT
		Parent No.:			CARTER ROAD (KY-2698) TO US-431	SP	R	2005	\$780,000
	1996	02 _ 221.00			IN OWENSBORO Milepoints: From:0 To: 1.78	SP	U	2005	\$2,500,000
					Scope: MAJOR WIDENING(O)	SP	C	2006	\$6,100,000
							Total		\$9,380,000
EDMONSON	1998	03 _ 140.00	KY-101	1.700	BROWNSVILLE-BOWLING GREEN;	FUNDING	PHASE	YEAR	AMOUNT
WARREN	1009	Parent No.:			SPOT IMPROVEMENT THROUGH THE KNOBS SOUTH OF	SP	C	2005	\$5,000,000
	1998	03 _ 140.00			CHALYBEATE. Milepoints: From: 0 To: .485 Milepoints: From: 11.641 To: 12.85 Scope: SPOT IMPROVEMENTS(O)		Total		\$5,000,000
EDMONSON	1000	03 141.00	KY-70	.833	RECONSTRUCT KY70/KY259 FROM	FUNDING	PHASE	YEAR	AMOUNT
EDMONSON	1998	03 _ 141.00 Parent No.:	111-70	.000	SOUTH OF THE KY70 JUNCTION TO	SP	C	2005	\$3,000,000
	1998	03 _ 141.00			BROWNSVILLE. Milepoints: From:11.801 To: 12.388 Scope: RECONSTRUCTION(O)	51	Total	2003	\$3,000,000
EDMONSON	1000	02 7010.00	KY-259	.680	RECONSTRUCT KY 259 THROUGH	FUNDING	PHASE	YEAR	AMOUNT
EDMONSON	1998	03 _ 7010.00 Parent No.:	111-207	.000	THE KNOBS AREA, BEGINNING 0.4	SP	R	2005	\$400,000
	1998	03 - 7010.00			MILE NORTH OF US-31W. (98CCN)	SP	U U	2005	\$500,000
					Milepoints: From: 2.483 To: 3.158 Scone: RECONSTRUCTION(O)	SP	C	2005	\$1,500,000
							Total		\$2,400,000
EDMONSON	1998	03 _ 7030.00	KY-259	4.700	RECONSTRUCT KY70/KY259 FROM	FUNDING	PHASE	YEAR	AMOUNT
		Parent No.:			THE NORTH END OF THE EXISTING GREEN RIVER BRIDGE AT	SP	R	2006	\$3,500,000
	1998	03 _ 7030.00			BROWNSVILLE, NORTH TO THE	SP	U	2006	\$2,000,000
					KYROCK ELEMENTARY SCHOOL.	SP	C	2008	\$14,000,000
					(98CCN) Milepoints: From:12.096 To: 16.1 Scope: SPOT IMPROVEMENTS(O)		Total		\$19,500,000
EDMONSON	2002	03 _ 8101.00	KY-187	.150	LOWER GRADE ON KY-70 AT KY-	FUNDING	PHASE	YEAR	AMOUNT
		Parent No.:			187 INTERSECTION TO IMPROVE	SP	C	2005	\$369,253
	2002	03 . 8101.00			SIGHT DISTANCE. (02CCN) Milepoints: From:0 To: .1 Scope: SAFETY(P)		Total		\$369,253
ELLIOTT	1996	00 202.01	KY-7	1.444	SANDY HOOK - I-64; FROM .8 S OF	FUNDING	PHASE	YEAR	AMOUNT
ELLOTT	1990	09 _ 293.01 Parent No.:		2	KY-557 TO SANDY HOOK	SP	U	2005	\$2,150,000
	1996	09 . 293.01			Milepoints: From: 7.173 To: 8.617	SP	C	2005	\$4,800,000 \$4,800,000
					Scope: RELOCATION(O)		Total		\$6,950,000
ESTILL	1996	10 _ 363.00	KY-89	2.600	RECONST. KY-89 FROM 260' S OF	FUNDING	PHASE	YEAR	AMOUNT
		Parent No.:			RICE STREET IN IRVINE TO 2000' N	SP	R	2005	\$2,000,000
	1996	10 . 363.00			OF THE ESTILL CO. HIGH SCHOOL. (RU-04DEOB)	SP	U	2005	\$1,300,000
					Milepoints: From:11.951 To: 14.578 Scope: RECONSTRUCTION(O)		Total		\$3,300,000

COUNTY	ITEM N	O. & PARENT NO.	ROUTE	LENGTH	DESCRIPTION	FUND-SCHEDULIN	G INFORMATION	
ESTILL	2000	10 . 363.10	KY-89	.900	RECONST. KY-89 FROM 260' SOUTH OF RICE ST. IN IRVINE TO THE	FUNDING PHA		AMOUNT
	1996	Parent No.: 10 . 363.00			IRVINE BY-PASS.	SP C		\$3,000,000
	1550	10 2 303.00			Milepoints: From:11.951 To: 12.881 Scope: RECONSTRUCTION(O)		Total	\$3,000,000
ESTILL	2000	10 _ 363.20	KY-89	1.700	RECONST. KY-89 FROM THE	FUNDING PHA	SE YEAR	AMOUNT
		Parent No.:			IRVINE BY-PASS TO 2000' NORTH OF THE ESTILL CO. HIGH SCHOOL	SP C	2005	\$4,000,000
	1996	10 . 363.00			(PRIORITY SECTION).		Total	\$4,000,000
					Milepoints: From:12.881 To: 14.578 Scone: RECONSTRUCTION(O)			
ESTILL	1996	10 _ 364.00	KY-82	.100	KY-82 CURVE REVISION AT SALEM	FUNDING PHA	SE YEAR	AMOUNT
		Parent No.:			CHURCH (MP 4.5)	SP C	2005	\$2,640,000
	1996	10 . 364.00			Milepoints: From: 4.5 To: 4.6 Scope: RECONSTRUCTION(O)		Total	\$2,640,000
FAYETTE	1998	07 _ 144.00	US-68	1.400	WIDEN HARRODSBURG ROAD	FUNDING PHA	SE YEAR	AMOUNT
		Parent No.:			FROM NEW CIRCLE ROAD TO MAN	SP D	2005	\$400,000
	1998	07 _ 144.00			O WAR BOULEVARD. Milepoints: From: 1.7 To: 3.11		Total	\$400,000
					Scope: PE & ENVIRONMENTAL(O)			,
FAYETTE	2000	07 _ 357.03	KY-169		OPERATION OF VALLEY VIEW FERRY AT KY RIVER.	FUNDING PHA		AMOUNT
MADISON	2000	Parent No.: 07 _ 357.03			Milepoints: From:0 To:.1	SP C	2005	\$125,000
	2000	07 _ 007100			Milepoints: From: 12.411 To: 12.511 Scope: FERRY OPERATION(P)		Total	\$125,000

FAYETTE MADISON	2000	07 _ 357.04	KY-169		OPERATION OF VALLEY VIEW FERRY AT KY RIVER.	FUNDING PHA		AMOUNT
MADISON	2000	Parent No.: 07 _ 357.04			Milepoints: From:0 To:.1	SP C		\$125,000
					Milepoints: From: 12.411 To: 12.511 Scope: FERRY OPERATION(P)		Total	\$125,000
FLEMING	2000	09 _ 177.00	-		EXTEND MT. TABOR ROAD TO OLD	FUNDING PHA	SE YEAR	AMOUNT
		Parent No.:			US-68 TO CREATE AN IMPOUNDMENT OF ELK CREEK.	SP D	2005	\$800,000
	2000	09 . 177.00			THESE FUNDS TO BE MATCHED	SP C	2005	\$4,000,000
					50/50 BY FEDERAL DOLLARS TO COMPLETELY FUND THE		Total	\$4,800,000
					CONSTRUCTION OF THE DAM.			
					(00CCR)(D-04DEOB) Milepoints: From: To:			
					Milepoints: From: To: Scope: NEW ROUTE(O)			
FLEMING	2000	09 _ 179.00	-	1.500	EXTEND THE FLEMINGBURG	FUNDING PHA	SE YEAR	AMOUNT
	2000	Parent No.: 09 _ 179.00			BYPASS TO THE TOLLESBORO-MT. CARMEL ROAD (KY-57). (00CCR)	SP R		\$1,000,000
	2000	09 . 179.00			Milepoints: From: To:	SP U	2005	\$200,000
					Scope: NEW ROUTE(O)	SP C	2006 Total	\$5,000,000
							Total	\$6,200,000
FLEMING	2000	09 . 181.00	KY-32	.800	IMPROVE KY-32 FROM THE FLEMINGSBURG BYPASS TO 500	FUNDING PHA	SE YEAR	AMOUNT
	2000	Parent No.: 09 _ 181.00			FEET PAST THE FLEMING COUNTY	SP R	2005	\$640,000
	2000	. 101.00			HIGH SCHOOL. Milepoints: From: 9.852 To: 10.615	SP U SP C	2005 2005	\$150,000 \$2,500,000
					Milepoints: From: 9.852 To: 10.615 Scope: SAFETY(P)	Si C	Total	\$3,290,000
								φυ,μ70,000
FLOYD	1998	12 _ 282.00	KY-122	.800	KY-80 - HI HAT ROAD; RELOCATE KY-122 AT MEADE HILL.	FUNDING PHA		AMOUNT
	1998	Parent No.: 12 _ 282.00			Milepoints: From: 27 To: 27.8	SP C		\$6,300,000
	1770				Scone: RELOCATION(O)		Total	\$6,300,000
FLOYD	1998	12 _ 301.10	KY-680	3.800	MINNIE-HAROLD CONNECTOR;	FUNDING PHA	SE YEAR	AMOUNT
		Parent No.:			FROM KY122 AT MINNIE TO LITTLE MUD CREEK ROAD (SECTION 1)	SP R	2005	\$9,000,000
	1996	12 _ 301.00			(98CCR)(00CCR)(R-04DEOB)	SP U		\$2,000,000
					Milepoints: From: To: Scone: NEW ROUTE(O)	SP C	2006	\$23,500,000
					Deube. REW ROUTE(U)		Total	\$34,500,000

COUNTY	ITEM N	O. & PARENT NO.	ROUTE	LENGTH	DESCRIPTION	FUND-SCHEDULING INFORMATION	
FLOYD	1998 1996	12 _ 301.20 Parent No.: 12 _ 301.00	KY-680	2.800	MINNIE-HAROLD CONNECTOR; FROM LITTLE MUD CREEK ROAD TO MOUTH OF TACKETT CREEK (ALT. 3B, SECTION 2) Milepoints: From: To: Scope: NEW ROUTE(O)	FUNDING PHASE YEAR SP R 2005 SP U 2006 SP C 2007 Total	\$2,500,000 \$500,000 \$23,900,000 \$26,900,000
FLOYD	2002 2002	12 _ 8100.00 Parent No.: 12 _ 8100.00	KY-122	.100	CURVE REVISION TO INCLUDE IMPROVED SIGHT DISTANCE AND A LEFT TURN LANE ON KY-122 AT THE KY-680 INTERSECTION IN MCDOWELL. (02CCN) Milepoints: From: 18,751 To: 18,851 Scope: SAFETY(P)	FUNDING PHASE YEAR SP R 2005 SP U 2005 SP C 2006 Total	AMOUNT \$450,000 \$250,000 \$1,850,000 \$2,550,000
FRANKLIN	1998 1998	05 ₋ 5007.00 Parent No.: 05 ₋ 5007.00	KY-1900	.200	CORRECT ROCKFALL HAZARD @ MP 5.7 TO 5.9. Milepoints: From: 5.7 To: 5.9 Scope: ROCKFALL MITIGTN(P)	FUNDING PHASE YEAR SP R 2005 SP C 2005 Total	\$5,000 \$650,000 \$655,000
FRANKLIN	2002 1998	05 _ 5009.00 Parent No.: 99 _ 5004.00	KY-1005	.500	LANDSLIDE REPAIR ON KY-1005 FROM MP 2 TO MP 2.5. (TO BE COMPLETED BY STATE FORCES) (2002BOPC) Milepoints: From:2 To: 2.5 Scone: LANDSLIDE REPAIR(P)	FUNDING PHASE YEAR SP C 2005 Total	AMOUNT \$83,000 \$83,000
FRANKLIN	2002 1998	05 <u>.</u> 5011.00 Parent No.: 99 <u>.</u> 5006.00	KY-1005	.300	ROCKFALL MITIGATION ON KY- 1005 AT N. FORK NORTH BENSON CREEK. (2002BOPC) Milepoints: From: 2.2 To: 2.5 Scope: ROCKFALL MITIGTN(P)	FUNDING PHASE YEAR SP D 2005 SP R 2006 SP U 2006 SP C 2007 Total	\$70,000 \$60,000 \$5,000 \$3,000,000 \$3,135,000
FRANKLIN	2002 1998	05 _ 5012.00 Parent No.: 99 _ 5006.00	US-60	1.500	ROCKFALL MITIGATION ON US-60 IN FRANKFORT FROM 0.17 MILE EAST OF US-127 TO NEAR EWING STREET. (2002BOPC) Milepoints: From:6.446 To: 8.019 Scode: ROCKFALL MITIGTN(P)	FUNDING PHASE YEAR SP D 2005 SP R 2005 SP U 2005 SP C 2006 Total	AMOUNT \$100,000 \$150,000 \$50,000 \$2,500,000 \$2,800,000
FRANKLIN	2002 2002	05 _ 8109.00 Parent No.: 05 _ 8109.00	US-421	4.400	SCOPING STUDY TO WIDEN US-421 FROM TOP OF BALD KNOB HILL TO ST. JOHNS ROAD. (02CCN) Milepoints: From:6.7 To: 11.132 Scope: SCOPING STUDY(O)	FUNDING PHASE YEAR SP P 2005 Total	AMOUNT \$250,000 \$250,000
FULTON	2000 2000	01 _ 320.03 Parent No.: 01 _ 320.03	KY-1354	.100	OPERATION OF HICKMAN FERRY AT MISSISSIPPI RIVER. Milepoints: From:0 To:.1 Scode: FERRY OPERATION(P)	FUNDING PHASE YEAR SP C 2005 Total	AMOUNT \$125,000 \$125,000
FULTON	2000 2000	01 _ 320.04 Parent No.: 01 _ 320.04	KY-1354	.100	OPERATION OF HICKMAN FERRY AT MISSISSIPPI RIVER. Milepoints: From:0 To:.1 Scode: FERRY OPERATION(P)	FUNDING PHASE YEAR SP C 2006 Total	\$125,000 \$125,000
GALLATIN	1996 1996	06 _ 202.00 Parent No.: 06 _ 202.00	US-42	3.500	RECONSTRUCT US-42 ALONG THE OHIO RIVER TO CORRECT LANDSLIDE PROBLEMS BETWEEN MARKLAND DAM AND CRAIGS CREEK. (PROJECT ON HOLD PENDING COMPLETION OF 1-71/US-42 CONNECTOR) (U-04DEOB) Milepoints: From: 3.325 To: 4.636 Scone: LANDSLIDE REPAIR(P)	FUNDING PHASE YEAR SP R 2006 SP U 2007 SP C 2008 Total	\$2,000,000 \$180,000 \$12,700,000 \$14,880,000
GRANT	2004 2004	06 _ 110.00 Parent No.: 06 _ 110.00	KY-36		IMPROVE ACCESS TO THE PROPOSED VETERAN'S CEMETERY ON KY-36. Milepoints: From: To: Scode: RECONSTRUCTION(O)	FUNDING PHASE YEAR SP C 2005 Total	AMOUNT \$750,000 \$750,000

Page: 10 13 FEB 2004

COUNTY	ITEM N	O. & PARENT NO.	ROUTE	LENGTH	DESCRIPTION	FUND-SCHE	DULING INFO	ORMATION	
GRANT	2000 2000	06 . 165.00 Parent No.: 06 . 165.00	KY-22	1.100	RELOCATION OF KY22 FROM US25 TO 1-75 VIA BARNES ROAD CORRIDOR (CONTINUATION OF ITEM 6-339.00). Milepoints: From:11.076 To: 11.761 Scope: RELOCATION(O)	FUNDING SP	PHASE D Total	YEAR 2006	AMOUNT \$750,000 \$750,000
GRANT	1998 1998	06 _ 7000.00 Parent No.: 06 _ 7000.00	CR-1315		BRIDGE AND APPROACHES OVER TEN MILE CREEK AND AT GRADE CROSSING OF CSX RAILROAD (C26). (98CCN) (SR=43.0) Milepoints: From: To: Scode: BRIDGE REPLACEMENT(P)	FUNDING SP SP	PHASE U C Total	YEAR 2005 2006	AMOUNT \$245,000 \$1,500,000 \$1,745,000
GRAVES	1998 1996	01 - 181.30 Parent No.: 01 - 181.20	KY-80	3.600	MURRAY-MAYFIELD RD; FROM THE INTERSECTION OF THE KY 121 TRUCK ROUTE EAST OF MAYFIELD, EAST TO 0.12 N OF KY 1124. (SECTION I GRADE, DRAIN & SURFACE) Milepoints: From: Scope: NEW ROUTE(O)	FUNDING SP	PHASE C Total	YEAR 2005	AMOUNT \$15,000,000 \$15,000,000
GRAVES	2000 1998	01 _ 181.40 Parent No.: 01 _ 181.30	KY-121	1.000	MURRAY-MAYFIELD RD; FROM THE INTERSECTION OF THE KY 121 TRUCK ROUTE EAST OF MAYFIELD, SOUTHWEST TO KY 303 (EXTENSION OF 1-181.30)(00CCR) Milepoints: From: To: Scode: NEW ROUTE(O)	FUNDING SP	PHASE C Total	YEAR 2005	AMOUNT \$11,900,000 \$11,900,000
GRAVES	2000 2000	01 _ 8000.00 Parent No.: 01 _ 8000.00	US-45		WIDEN US-45 TO 4 LANES FROM OAK GROVE CREEK TO JULIAN M. CARROLL PARKWAY (PURCHASE PARKWAY). (00CCN) Milepoints: From: 18.371 To: 19.045 Scope: MAJOR WIDENING(O)	FUNDING SP	PHASE C Total	YEAR 2005	AMOUNT \$3,500,000 \$3,500,000
GRAVES	2000 2000	01 _ 8001.00 Parent No.: 01 _ 8001.00	KY-1830	1.600	RECONSTRUCT KY-1830 FROM KY- 121 TO US-45. (00CCN)(U-04DEOB) Milepoints: From: 0 To: 1.592 Scode: RECONSTRUCTION(O)	FUNDING SP SP	PHASE U C	YEAR 2005 2005	AMOUNT \$2,000,000 \$5,200,000 \$7,200,000
GRAYSON BRECKINRIDGE	1998 1998	04 _ 122.00 Parent No.: 04 _ 122.00	KY-737	2.000	LEITCHFIELD-HARNED ROAD; RECONSTRUCT KY 737 AT ROUGH RIVER. Milepoints: From: 5.092 To: 6.092 Milepoints: From: 0 To: 1 Scope: RECONSTRUCTION(O)	FUNDING SP SP SP	PHASE R U C	YEAR 2005 2005 2005	AMOUNT \$475,000 \$300,000 \$6,500,000 \$7,275,000
GRAYSON	1996 1996	04 <u>.</u> 193.00 Parent No.: 04 <u>.</u> 193.00	US-62	1.100	LEITCHFIELD-ELIZABETHTOWN; RECONSTRUCT FR KY-259 TO WALMART (3-LANE MINOR WIDENING AND RECONSTRUCTION) Milepoints: From: 21.296 To: 22.396 Scope: RECONSTRUCTION(O)	FUNDING SP	PHASE C Total	YEAR 2005	AMOUNT \$4,400,000 \$4,400,000
GREEN	2000 1996	04 _ 120.01 Parent No.: 04 _ 120.00	KY-61	1.800	CONSTRUCT A 2-LANE RURAL COLLECTOR FROM CARLISLE AVENUE/LONG MEADOW DRIVE TO US-68/KY-61 INTERSECTION. Milepoints: From: To: Scone: NEW ROUTE(O)	FUNDING SP	PHASE C Total	YEAR 2005	AMOUNT \$2,100,000 \$2,100,000
GREENUP	1998 1998	09 _ 132.00 Parent No.: 09 _ 132.00	KY-2	4.000	RECONSTRUCT KY-2 FROM MP 13.2 TO US-23 (MP 17.2) Milepoints: From: 13.2 To: 17.188 Scone: PE & ENVIRONMENTAL(O)	FUNDING SP	PHASE D Total	YEAR 2005	AMOUNT \$500,000 \$500,000
GREENUP	2002 2002	09 _ 8102.00 Parent No.: 09 _ 8102.00	KY-503		CURVE IMPROVEMENT AT KY-503 NEAR THE WURTLAND CHURCH OF GOD. (02CCN) Milepoints: From:5.8 To: 6 Scone: SAFETY(P)	FUNDING SP SP	PHASE U C	YEAR 2005 2005	AMOUNT \$75,000 \$325,000 \$400,000

Page: 11 13 FEB 2004

COUNTY	ITEM N	O. & PARENT NO.	ROUTE	LENGTH	DESCRIPTION	FUND-SCHE	DULING INF	ORMATION	
HARDIN	2002	04 _ 124.01	KY-84	.470	CONSTRUCTION OF CURB AND	FUNDING	PHASE	YEAR	AMOUNT
		Parent No.:			GUTTER ON KY-84 IN SONORA TO	SP	D	2005	\$35,000
	2000	04 . 124.00			CORRECT FLOODING PROBLEMS FROM THE RAILROAD CROSSING	SP	R	2005	\$100,000
					TO I-65. (2002BOPC)	SP	U	2005	\$150,000
					Milepoints: From: 25.266 To: 25.734	SP	C	2005	\$800,000
					Scope: RECONSTRUCTION(O)		Total		\$1,085,000
IARDIN	1996	04 _ 190.00 Parent No.:	US-31W	.700	WIDEN FR KY-251 TO KY-1357 IN E- TOWN. (R-04DEOB)	FUNDING	PHASE	YEAR	AMOUNT
	1996	04 <u>190.00</u>			Milepoints: From:16.943 To: 17.677	SP	R Total	2005	\$2,400,000
					Scope: MAJOR WIDENING(O)		1 otai		\$2,400,000
IARDIN	2000	04 _ 297.20	KY-313	6.000	KY-313 EXTENSION; VINE GROVE	FUNDING	PHASE	YEAR	AMOUNT
IEADE		Parent No.:			TO US60 (SECTION I) (98CCR)(00CCR)(02CCR)	SP	С	2010	\$19,200,000
	1998	04 _ 297.10			Milepoints: From: To:		Total		\$28,500,000
					Milepoints: From: To:				
					Scope: NEW ROUTE(O)				
HARDIN	1998	04 _ 5003.00	BG-9002	.300	CORRECT ROCKFALL HAZARD @ MP 3.2 TO 3.5	FUNDING	PHASE	YEAR	AMOUNT
	1998	Parent No.: 04 _ 5003.00			Milepoints: From: 3.2 To: 3.5	SP	D	2006	\$65,000
	1770	04 _ 3003.00			Scode: ROCKFALL MITIGTN(P)		Total		\$65,000
IARDIN	1998	04 _ 5004.00	BG-9002	.100	CORRECT ROCKFALL HAZARD @	FUNDING	PHASE	YEAR	AMOUNT
	1770	Parent No.:			MP 5.2 TO 5.3 ON EASTBOUND	SP	C	2005	\$1,500,000
	1998	99 _ 5006.00			BLUEGRASS PARKWAY. (2002BOPC)	51	Total		\$1,500,000
					Milepoints: From: 5.2 To: 5.3				\$1,500,000
					Scone: ROCKFALL MITIGTN(P)				
HARDIN	1998	04 _ 5005.00	I-65	.400	CORRECT ROCKFALL HAZARD @	FUNDING	PHASE	YEAR	AMOUNT
након		Parent No.:			MP 96.8 TO 97.2 SB	SP	D	2006	\$100,000
	1998	04 _ 5005.00			Milepoints: From: 96.8 To: 97.2 Scope: ROCKFALL MITIGTN(P)		Total		\$100,000

HARDIN	1998	04 . 7010.00	KY-3005		EXTEND RING ROAD (KY 3005) FROM US 62, SOUTHWEST OF	FUNDING	PHASE	YEAR	AMOUNT
	1998	Parent No.: 04 _ 7010.00			ELIZABETHTOWN, TO THE	SP	R	2005	\$2,100,000
	1770	04 - 7010.00			WESTERN KENTUCKY PARKWAY,	SP	U	2005	\$1,400,000
					INCLUDING A DIAMOND INTERCHANGE. (98CCN)	SP	C	2005	\$18,000,000
					Milepoints: From: To:		Total		\$21,500,000
					Scope: NEW ROUTE(O)				
IARDIN	1998	04 _ 7030.00	KY-251		EXTEND MILES STREET FROM	FUNDING	PHASE	YEAR	AMOUNT
	405-	Parent No.:			PEAR ORCHARD TO RING ROAD. (98CCN)	SP	R	2005	\$2,600,000
	1998	04 - 7030.00			Milepoints: From: 1.185 To: 2.722	SP	U	2006	\$2,250,000
					Score: RECONSTRUCTION(O)		Total		\$4,850,000
IARLAN	1996	11 _ 269.00	US-421	3.800	HARLAN-VA. STATE LINE;	FUNDING	PHASE	YEAR	AMOUNT
	1770	Parent No.:			RECONSTRUCT US-421 FROM	SP	C	2006	\$10,000,000
	1996	11 . 269.00			BARN BRANCH TO VIRGINIA	51			
					STATE LINE Milepoints: From:0 To: 3.832		Total		\$10,000,000
					Scope: MAJOR WIDENING(O)				
IARRISON	1996	06 _ 119.02	US-27	3.500	PARIS-COVINGTON; WEST US27	FUNDING	PHASE	YEAR	AMOUNT
	1770	Parent No.:	- '	30	CYNTHIANA BYPASS	SP	U	2005	\$1,000,000
	1996	06 . 119.02			(98CCR)(00CCR)(U-04DEOB)	SP	c	2005	\$25,000,000
					Milepoints: From: To: Scone: BYPASS(O)	~ <u>-</u>	Total		\$26,000,000
IART	1996	04 _ 194.00	US-31W	1.200	WIDEN US-31W TO THREE LANES, INCLUDING CURB & GUTTER AND	FUNDING	PHASE	YEAR	AMOUNT
	1996	Parent No.: 04 _ 194.00			SIDEWALKS, FROM NEW ROAD TO	SP	R	2005	\$150,000
	1990	υ ν . 194.00			LOUISVILLE BEDDING CO. IN	SP	U	2005	\$650,000
					MUNFORDVILLE NORTH TO I-65.	SP	C	2005	\$1,800,000
					(R-04DEOB) Milepoints: From: 10.949 To: 12.149		Total		\$2,600,000
					Scope: MINOR WIDENING(O)				

COUNTY	ITEM N	O. & PARENT NO.	ROUTE	LENGTH	DESCRIPTION	FUND-SCHEDULING INFORMATION	
HOPKINS	1996 1996	02 _ 215.00 Parent No.: 02 _ 215.00	KY-70	3.400	MADISONVILLE-CENTRAL CITY; MAJOR WIDENING FR E.T. BREATHITT PARKWAY (PENNYRILE PARKWAY) TO KY-85 (EAST OF THE E.B. PARKWAY) Milepoints: From: 19.868 To: 23.247 Scope: MAJOR WIDENING(O)	FUNDING PHASE YEAR SP C 2005 Total	AMOUNT \$13,000,000 \$13,000,000
JACKSON LAUREL	2000 1996	11 . 278.24 Parent No.: 11 . 278.20	KY-30	6.800	I-75 TO MOUNTAIN PARKWAY; RELOCATE KY-30 FROM 0.IMI E OF THE ROCKCASTLE RIVER E TO 0.3MI W OF THE WELCHBURG ROAD. (03KYD)(R-04DEOB) Milepoints: From: To: Milepoints: From: To: Scode: RELOCATION(O)	FUNDING PHASE YEAR SP R 2005 Total	AMOUNT \$2,100,000 \$2,650,000
JACKSON	2000 1996	11 _ 278.27 Parent No.: 11 _ 278.20	KY-30	2.900	I-75 TO MOUNTAIN PARKWAY; RELOCATE KY-30 FROM 0.3MI W OF WELCHBURG ROAD E TO US- 421 NEAR TYNER. (03KYD)(U- 04DEOB) Milepoints: From: To: Scode: RELOCATION(O)	FUNDING PHASE YEAR SP U 2005 SP C 2006 Total	AMOUNT \$900,000 \$15,600,000 \$17,075,000
JEFFERSON	2004 2004	05 . 118.13 Parent No.: 05 . 118.13	-		LOUISVILLE BRIDGES PROJECT; EAST END BRIDGE COMPONENT. Milepoints: From: To: Scope: NEW ROUTE(O)	FUNDING PHASE YEAR SP R 2006 Total	AMOUNT \$4,500,000 \$15,800,000
JEFFERSON	2000 1998	05 _ 118.20 Parent No.: 05 _ 118.00	-		LOUISVILLE BRIDGES PROJECT; KENNEDY INTERCHANGE COMPONENT. Milepoints: From: To: Scope: NEW ROUTE(O)	FUNDING PHASE YEAR SP D 2007 Total	AMOUNT \$14,200,000 \$23,700,000
JEFFERSON	2000 2000	05 _ 119.00 Parent No.: 05 _ 119.00	-		CONSTRUCT NEW BUNSEN PARKWAY BETWEEN EXISTING BUNSEN PARKWAY AND BOWLING BLVD. Milepoints: From: To: Scode: NEW ROUTE(O)	FUNDING PHASE YEAR SP C 2006 Total	AMOUNT \$15,000,000 \$15,000,000
JEFFERSON	2000 2000	05 _ 122.00 Parent No.: 05 _ 122.00	KY-1065	.200	MAJOR REVISION OF THE INTERSECTION LOCATED AT THE OUTER LOOP, FEGENBUSH LANE, AND BEULAH CHURCH ROAD. Milepoints: From: 9.944 To: 10.009 Scope: SAFETY(P)	FUNDING PHASE YEAR SP R 2005 SP U 2005 SP C 2007 Total	AMOUNT \$4,600,000 \$2,200,000 \$3,300,000 \$10,100,000
JEFFERSON	2000 2000	05 _ 139.00 Parent No.: 05 _ 139.00	KY-864	.300	REALIGN FEGENBUSH LANE (KY- 864) FROM POPLAR LEVEL ROAD EXTENDING SOUTH 0.05 MILE AND CONSTRUCT NEW BRIDGE AT FERN CREEK.(00CCR) (\$396,523 OF FY02 'TCSP' FUNDS AUTHORIZED FOR R PHASE)(02KYD) Milepoints: From: 6.369 To: 6.669 Scone: SAFETY(P)	FUNDING PHASE YEAR SP C 2005 Total	AMOUNT \$1,820,000 \$1,820,000
JEFFERSON	2000 2000	05 _ 141.00 Parent No.: 05 _ 141.00	KY-22	.200	ADD LEFT TURN LANE ON KY-22 AT MURPHY LANE AND CORRECT SIGHT DISTANCE PROBLEM.(00CCR) Milepoints: From: 5.946 To: 6.146 Scode: SAFETY(P)	FUNDING PHASE YEAR SP U 2005 SP C 2005 Total	\$225,000 \$960,000 \$1,185,000
JEFFERSON	2000 1996	05 _ 247.10 Parent No.: 05 _ 247.00	KY-1450	1.600	WIDEN BLUE LICK ROAD FROM SNYDER FREEWAY NORTH TO KY- 61 (LOU T.I.P.) (SECTION 2) (RU- 04DEOB) Milepoints: From: 1.873 To: 3.542 Scope: MAJOR WIDENING(O)	FUNDING PHASE YEAR SP R 2005 SP U 2005 SP C 2007 Total	AMOUNT \$9,100,000 \$6,100,000 \$12,000,000 \$27,200,000

COUNTY	ITEM N	O. & PARENT NO.	ROUTE	LENGTH	DESCRIPTION	FUND-SCHE	DULING INF	ORMATION	
JEFFERSON	2000	05 _ 247.20	KY-1450	1.900	WIDEN BLUE LICK ROAD FROM	FUNDING	PHASE	YEAR	AMOUNT
		Parent No.:			BULLITT COUNTY LINE NORTH TO THE SNYDER FREEWAY (LOU T.I.P.)	SP	R	2005	\$8,000,000
	1996	05 _ 247.00			Milepoints: From:0 To: 1.873	SP	U	2006	\$7,000,000
					Scone: MAJOR WIDENING(O)		Total		\$15,000,000
JEFFERSON	2002	05 _ 320.10	KY-22	.670	IMPLEMENT TRAFFIC FLOW	FUNDING	PHASE	YEAR	AMOUNT
		Parent No.:			IMPROVEMENT FROM JUST WEST OF GENE SNYDER FREEWAY TO	SP	C	2005	\$2,495,000
	2000	05 _ 320.00			OF GENE SNYDER FREEWAY TO JUST WEST OF BROWNSBORO GLEN ROAD. (LOCAL PARTICIPATION) (2002BOPC) Milepoints: From: 3.74 To: 4.41		Total		\$2,495,000
					Scone: SAFETY(P)				
JEFFERSON	2002	05 _ 320.20 Parent No.:	KY-22	.520	IMPLEMENT TRAFFIC FLOW IMPROVEMENT FROM	FUNDING	PHASE	YEAR	AMOUNT
	2000	05 . 320.00			CHAMBERLAIN LANE TO KY-1694.	SP SP	R U	2005 2005	\$2,871,000
					(LOCAL PARTICIPATION) (2002BOPC)	SP	c	2005	\$275,000 \$4,800,000
					Milepoints: From: 4.41 To: 4.93	31			
					Scone: SAFETY(P)		Total		\$7,946,000
JEFFERSON	2000	05 _ 323.01	KY-1931	2.600	WIDEN GREENWOOD ROAD FROM	FUNDING	PHASE	YEAR	AMOUNT
		Parent No.:			GREENBELT HWY TO DIXIE HWY (US-31W) (5-LANE IMPROVEMENT)	SP	R	2005	\$9,500,000
	2000	05 _ 323.01			(98CCR)(R-04DEOB)	SP	U	2005	\$3,500,000
					Milepoints: From: .54 To: 3.139	SP	C	2007	\$10,000,000
					Scope: MAJOR WIDENING(O)		Total		\$23,000,000
JEFFERSON	2000	05 . 325.01	KY-1447	2.500	WESTPORT ROAD FROM HERR	FUNDING	PHASE	YEAR	AMOUNT
	2000	Parent No.:			LANE TO HURSTBOURNE	SP	С	2005	\$7,000,000
	2000	05 . 325.01			PARKWAY.	51	Total		
					Milepoints: From: 2.63 To: 5.22 Scope: MAJOR WIDENING(O)		Total		\$7,000,000
JEFFERSON	2000	05 _ 344.01	KY-1747	1.600	WIDEN SOUTHBOUND	FUNDING	PHASE	YEAR	AMOUNT
		Parent No.:			HURSTBOURNE LANE TO 3 LANES FROM I-64 TO US-60. (03KYD)	SP	R	2007	\$1,000,000
	2000	05 _ 344.00			Milepoints: From: 4.443 To: 6.014	SP	U	2007	\$1,500,000
					Scone: RECONSTRUCTION(O)		Total		\$2,500,000
JEFFERSON	2000	05 _ 373.00	KY-1819	1.900	RECONSTRUCT AND WIDEN	FUNDING	PHASE	YEAR	AMOUNT
		Parent No.:			WATTERSON TRAIL FROM	SP	R	2006	\$3,000,000
	2000	05 _ 373.00			PLANTSIDE DRIVE TO BLANKENBAKER ROAD. (98CCR)	SP	U	2006	\$3,000,000
					Milepoints: From: 10.95 To: 12.811		Total		\$6,000,000
					Scope: RECONSTRUCTION(O)				φυ,υυυ,υυυ
JEFFERSON	1998	05 _ 972.00	US-42	1.000	US 42, ADD FIFTH (5TH) LANE FOR	FUNDING	PHASE	YEAR	AMOUNT
		Parent No.:			LEFT TURNS, FROM FOX HARBOR LANE TO RIVER ROAD.	SP	R	2005	\$3,000,000
	1996	99 . 134.00			Milepoints: From: 9.628 To: 10.548	SP	U	2005	\$1,000,000
					Scope: SAFETY-HAZARD ELIM(P)	SP	C	2007	\$2,500,000
							Total		\$6,500,000
JEFFERSON	2000	05 _ 2021.00	KY-1065	2.400	KY-1065 FROM MP 5.25,	FUNDING	PHASE	YEAR	AMOUNT
	2000	Parent No.:			BRIARCLIFF ROAD TO MP 7.655, KY-2052.	SP	C	2005	\$2,000,000
	2000	05 . 2021.00			Milepoints: From: 5.25 To: 7.655 Scope: PAVEMENT REHAB-PRI(P)		Total		\$2,000,000

JEFFERSON	2000	05 _ 2022.00 Parent No.:	KY-1631	1.400	KY-1631 FROM MP 3.371, .09MI E OF ULRICH ROAD TO MP 4.774, GRADE	FUNDING SP	PHASE	YEAR 2005	\$650,000
	2000	05 _ 2022.00			LANE.	31			
					Milepoints: From: 3.371 To: 4.774 Scope: PAVEMENT REHAB-PRI(P)		Total		\$650,000
JEFFERSON	2000 2000	05 _ 8000.00		.450	WIDEN BASHFORD MANOR LANE TO 3 LANES FROM NEWBURG ROAD TO MAYO DRIVE AND REPLACE 2-LANE BRIDGE (00CCN) Milepoints: From: To:	FUNDING	PHASE	YEAR	AMOUNT
J. I.		05 _ 8000.00 Parent No.: 05 _ 8000.00	-			SP	C	2005	\$875,000
						51	Total		\$875,000 \$875,000

Page: 14 13 FEB 2004

COUNTY	ITEM N	O. & PARENT NO.	ROUTE	LENGTH	DESCRIPTION	FUND-SCHEI	DULING INFO	ORMATION	
JEFFERSON	2002	05 _ 8105.00 Parent No.:	-		WIDEN BUECHEL BANK RD. TO 3 LANES FROM GE APPLIANCE	FUNDING SP	PHASE R	YEAR 2005	AMOUNT \$975,000
	2002	05 . 8105.00			PARK TO BUECHEL BY-PASS.	SP	U	2005	\$400,000
					(02CCN) Milepoints: From: To:	SP	c	2005	\$2,500,000
					Milepoints: From: To: Scope: MINOR WIDENING(O)	51	Total		\$3,875,000
			I-264		INCTALL COUND BARRIED ON THE	ENDEDIC	DILLOR	YEAR	AMOUNT
JEFFERSON	2002	05 _ 8106.00 Parent No.:	1-204		INSTALL SOUND BARRIER ON THE NORTHSIDE OF WATTERSON	FUNDING	PHASE	YEAR	AMOUNT
	2002	05 . 8106.00			EXPRESSWAY FROM THE WEST	SP	C	2005	\$370,000
		• • • • • • • • • • • • • • • • • • • •			SIDE OF THE NEWBURG INTERCHANGE GOING 1,000 FEET WEST. (02CCN)		Total		\$370,000
					Milepoints: From:14.5 To: 14.7 Scope: ENVIRO MITIGATION(P)				
JEFFERSON	2002	05 _ 8107.00	I-264		INSTALL SOUND BARRIER ON THE	FUNDING	PHASE	YEAR	AMOUNT
		Parent No.:			SOUTHSIDE OF WATTERSON EXPRESSWAY BETWEEN	SP	C	2005	\$400,000
	2002	05 . 8107.00			TAYLORSVILLE RD. AND		Total		\$400,000
					BRECKENRIDGE LANE. (02CCN)				,
					Milepoints: From:17.085 To: 17.943 Scope: ENVIRO MITIGATION(P)				
JESSAMINE	1996	07 _ 318.01	US-68	6.000	HARRODSBURG-LEXINGTON RD;	FUNDING	PHASE	YEAR	AMOUNT
	2,70	Parent No.:			RECONST FR KY-29 N OF WILMORE	SP	R	2005	\$2,500,000
	1996	07 _ 318.00			TO 4800' S OF BRANNON RD. (PHASE-II DESIGN)	SP	U	2005	\$1,000,000
					(PHASE-II DESIGN) Milepoints: From: 4.504 To: 10.201	SP	C	2006	\$18,182,000
					Scone: RECONSTRUCTION(O)		Total		\$21,682,000
JOHNSON	1996	12 _ 297.00	-		LOCATE NEW BRIDGE OVER	FUNDING	PHASE	YEAR	AMOUNT
		Parent No.:			LEVISA FORK AT RIVER, KY.	SP	С	2005	\$4,100,000
	1996	12 . 297.00			Milepoints: From: To: Scope: DESIGN ENGINEERING(O)	52	Total		\$4,100,000
			****	400					
JOHNSON	1998	12 _ 5002.00	KY-1100	.100	EMBANKMENT FAILURE @ MP .2 TO .3	FUNDING	PHASE	YEAR	AMOUNT
	1998	Parent No.: 12 _ 5002.00			Milepoints: From:.2 To:.3	SP	R	2005	\$300,000
	1990	12 . 3002.00			Scope: LANDSLIDE REPAIR(P)	SP	U	2005	\$150,000
						SP	C Total	2006	\$500,000 \$950,000
JOHNSON	1998	12 _ 5008.00	KY-321	1.250	CORRECT ROCKFALL HAZARD @ MP 1.80 TO 3.05.	FUNDING	PHASE	YEAR	AMOUNT
	1000	Parent No.:			Milepoints: From:1.8 To: 3.05	SP	D	2006	\$300,000
	1998	12 _ 5008.00			Scone: ROCKFALL MITIGTN(P)		Total		\$300,000
KENTON	1996	06 _ 313.10	KY-17	3.500	COVINGTON-INDEPENDENCE;	FUNDING	PHASE	YEAR	AMOUNT
		Parent No.:			MADISON ROAD FR PELLEY ROAD TO KY-16.	SP	С	2005	\$18,000,000
	1996	06 _ 313.10			Milepoints: From: 9.521 To: 13.032		Total		\$18,000,000
					Scope: MAJOR WIDENING(O)				
KENTON	2002	06 . 344.11	KY-16	2.460	RECONSTRUCT KY-16 (TAYLOR MILL ROAD) FROM I-275 TO SOUTH	FUNDING	PHASE	YEAR	AMOUNT
	1007	Parent No.:			INTERSECTION WITH OLD TAYLOR	SP	R	2005	\$15,000,000
	1996	06 . 344.00			MILL ROAD. (SECTION 1) (2002BOP)	SP	U	2005	\$3,500,000
					Milepoints: From: 10.618 To: 13.786 Scope: RELOCATION(O)	SP	C	2007	\$20,000,000
					Scope. RELOCATION(O)		Total		\$38,500,000
KENTON	2002	06 _ 344.21	KY-16	1.600	RECONSTRUCT KY-16 (TAYLOR MILL ROAD) FROM HANDS PIKE	FUNDING	PHASE	YEAR	AMOUNT
	1996	Parent No.: 06 _ 344.00			TO THE SOUTH INTERSECTION	SP	R	2005	\$13,000,000
	1/70	00 _ J+1.00			WITH OLD TAYLOR MILL ROAD.	SP	U	2005	\$3,500,000
					(SECTION 2) (2002BOP) Milepoints: From: 9.323 To: 10.618	SP	C	2007	\$10,000,000
					Scope: RELOCATION(O)		Total		\$26,500,000
KENTON	1996	06 _ 350.00	-	.500	CONSTRUCT NEW CONNECTOR	FUNDING	PHASE	YEAR	AMOUNT
		Parent No.:			FROM KY-17 AT HIGHLAND PIKE DIRECTLY TO FIDELITY	SP	R	2005	\$500,000
	1996	06 . 350.00			INVESTMENTS COMPLEX.	SP	U	2005	\$500,000
					Milepoints: From: To: Scope: NEW ROUTE(O)		Total		\$1,000,000

COUNTY	ITEM N	O. & PARENT NO.	ROUTE	LENGTH	DESCRIPTION 2010	FUND-SCHE	DULING INFO	ORMATION	
KENTON	2004 1996	06 _ 350.01 Parent No.: 06 _ 350.00	-	.500	CONSTRUCT NEW CONNECTOR FROM KY-17 AT HIGHLAND PIKE DIRECTLY TO FIDELITY INVESTMENTS COMPLEX. (PHASE I CONSTRUCTION EXTENDING EAST FROM KY-17) Milepoints: From: To: Scode: NEW ROUTE(O)	FUNDING SP	PHASE C Total	YEAR 2006	AMOUNT \$4,500,000 \$4,500,000
KENTON	2004 1996	06 _ 350.02 Parent No.: 06 _ 350.00	-	.500	CONSTRUCT NEW CONNECTOR FROM KY-17 AT HIGHLAND PIKE DIRECTLY TO FIDELITY INVESTMENTS COMPLEX. (PHASE II CONSTRUCTION TO FIDELITY INVESTMENTS) Milepoints: From: To: Scope: NEW ROUTE(O)	FUNDING SP	PHASE C Total	YEAR 2007	AMOUNT \$10,000,000 \$10,000,000
KNOTT	2000 1998	12 - 283.40 Parent No.: 12 - 283.00	-	.500	IMPROVEMENTS TO KY-550 IN HINDMAN; CONSTRUCT NEW BRIDGE OVER TROUBLESOME CREEK AT THE NEW ARTS AND CRAFTS COLLEGE @ KY 160. Milepoints: From: Scope: SAFETY(P)	FUNDING SP	PHASE C Total	YEAR 2005	AMOUNT \$900,000 \$900,000
KNOTT	1998 1996	12 _ 2000.00 Parent No.: 99 _ 40.00	KY-80	5.100	REPAIR AND STRUCTURAL OVERLAY OF KY-80 FROM MP 0.0, PERRY CO. LINE TO MP 5.129, END PCC PAVEMENT. Milepoints: From:0 To: 5.129 Scode: PAVEMENT REHAB-PRI(P)	FUNDING SP SP	PHASE D C Total	YEAR 2006 2006	AMOUNT \$25,000 \$1,300,000 \$1,325,000
KNOTT	1998 1998	12 _ 7010.00 Parent No.: 12 _ 7010.00	КҮ-7	.200	IMPROVEMENTS TO CURVES, CONSTRUCTION OF TURN LANES AND BRIDGE REPLACEMENT ON KY7 AT DRY CREEK. (98CCN) (ITEM NUMBER 12-7020.00 COMBINED INTO THIS PROJECT) Milepoints: From: 9.678 To: 9.878 Scope: SAFETY(P)	FUNDING SP	PHASE C Total	YEAR 2005	\$2,054,787 \$2,054,787
KNOX WHITLEY	1998 1998	11 _ 112.00 Parent No.: 11 _ 112.00	-	1.200	NEW CONNECTOR FROM KY-6 @ WOODBINE TO THE CORBIN BYPASS Milepoints: From: To: Milepoints: From: To: Scone: NEW ROUTE(O)	FUNDING SP SP	PHASE R U Total	YEAR 2005 2005	AMOUNT \$500,000 \$250,000 \$750,000
LAUREL	2000 1996	11 _ 278.21 Parent No.: 11 _ 278.20	KY-30	5.300	I-75 TO MOUNTAIN PARKWAY; RELOCATE KY-30 FROM VIVA EXTENDING E TO 0.IMI E OF THE ROCKCASTLE RIVER. (03KYD) Milepoints: From: To: Scope: RELOCATION(O)	FUNDING SP	PHASE C Total	YEAR 2006	AMOUNT \$13,300,000 \$14,730,000
LAUREL	1998 1998	11 _ 2007.00 Parent No.: 11 _ 2007.00	US-25E	1.700	REPAIR AND DIAMOND GRIND US- 25E FROM MP 0.344, US-25 & US-25W TO MP 2.024, WEST RAMP TO 1-75 Milepoints: From:.34 To: 2.024 Scope: PAVEMENT REHAB-PRI(P)	FUNDING SP	PHASE C Total	YEAR 2005	AMOUNT \$2,600,000 \$2,600,000
LAWRENCE	2000	12 <u>112.00</u> Parent No.: 12 <u>112.00</u>	-	.200	CONSTRUCT NEW BRIDGE OVER BLAINE CREEK NEAR HARGIS BRANCH TO CONNECT NORTH CHAFFIN RD (CR 1054-AKA LEFT FORK MORGAN'S CREEK RD) TO KY-1185 (YATESVILLE LAKE RD).(R/W AND UTIL TO BE PROVIDED BY COUNTY) Milepoints: From: To: Scope: NEW ROUTE(O)	FUNDING SP	PHASE C Total	YEAR 2005	\$500,000 \$500,000
LAWRENCE	2002 2002	12 _ 8117.00 Parent No.: 12 _ 8117.00	KY-581	.400	SIGHT DISTANCE IMPROVEMENTS ON KY-581 FROM KY645, EXTENDING SOUTH 2000' TOWARDS PAINTSVILLE. (02CCNFD04) Milepoints: From: 4.815 To: 5.194 Scode: SAFETY(P)	FUNDING SP SP SP	PHASE R U C	YEAR 2005 2005 2005	AMOUNT \$50,000 \$25,000 \$350,000 \$425,000

COUNTY	ITEM N	O. & PARENT NO.	ROUTE	LENGTH	DESCRIPTION	FUND-SCHEDULING INFORMATIO	N
LEE	2000 2000	10 _ 132.00 Parent No.: 10 _ 132.00	KY-52	.100	CORRECT ROCKFALL PROBLEM AT SHARP ROCK ON KY-52 EAST OF BEATTYVILLE. Milepoints: From:14 To: 14.1 Scode: ROCKFALL MITIGTN(P)	FUNDING PHASE YEAR SP C 2005 Total	AMOUNT \$2,900,000 \$2,900,000
LEE	2000	10 _ 133.00 Parent No.: 10 _ 133.00	-	.900	CONSTRUCT NEW ROUTE FROM KY-1144 TO KY-11 ACROSS CRYSTAL LAKE DAM (PROJECT IS CONTINGENT UPON THE COMPLETION OF THE DAM). (00CCR) Milepoints: From: To: Scode: NEW ROUTE(O)	FUNDING PHASE YEAR SP D 2006 Total	\$200,000 \$200,000
LEE	2004 1996	10 _ 292.10 Parent No.: 10 _ 292.00	KY-11	4.000	I-75 TO MOUNTAIN PARKWAY; RECONSTRUCT KY-11 FROM KY-30 AT LEVI TO 0.5 MILE SOUTH OF KY- 587. Milepoints: From:0 To: 4 Scone: RECONSTRUCTION(O)	FUNDING PHASE YEAR SP D 2005 SP R 2005 SP U 2006 Total	AMOUNT \$700,000 \$3,800,000 \$1,500,000 \$6,000,000
LEE	2004 1996	10 _ 292.40 Parent No.: 10 _ 292.00	KY-11	3.800	I-75 TO MOUNTAIN PARKWAY; RECONSTRUCT KY-11 FROM 0.5 MILE SOUTH OF KY-587 TO 0.65 MILE NORTH OF KY-52 IN BEATTYVILLE AND CONSTRUCT BRIDGE OVER KENTUCKY RIVER. Milepoints: From:4 To: 7.8 Scode: RECONSTRUCTION(O)	FUNDING PHASE YEAR SP D 2005 Total	AMOUNT \$850,000 \$850,000
LESLIE	2002 1998	11 _ 5010.00 Parent No.: 99 _ 5006.00	US-421	1.000	LANDSLIDE REPAIR ON US-421 FROM 0.2 MILE SOUTH JCT. KY-406 AT STINNETT, NORTH 1.0 MILE. (2002BOPC) Milepoints: From:15 To: 16 Scope: LANDSLIDE REPAIR(P)	FUNDING PHASE YEAR SP D 2005 SP R 2006 SP U 2006 SP C 2006 Total	AMOUNT \$75,000 \$90,000 \$30,000 \$400,000 \$595,000
LETCHER	1998 1998	12 _ 121.00 Parent No.: 12 _ 121.00	KY-15	1.000	HAZARD-WHITESBURG; CONSTRUCT NEW INTERSECTION WITH LEFT TURN LANES AT KY-160 NEAR VAN. Milepoints: From: 5.725 To: 6.725 Scode: SAFETY(P)	FUNDING PHASE YEAR SP R 2005 SP U 2005 Total	AMOUNT \$130,000 \$70,000 \$200,000
LEWIS	2000 2000	09 ₋ 8010.00 Parent No.: 09 ₋ 8010.00	-	1.000	CONSTRUCT NEW ROAD FROM BLACK OAK INDUSTRIAL PARK TO AA HIGHWAY (APPROX 1 MILE), (00CCN) Milepoints: From: To: Scope: NEW ROUTE(O)	FUNDING PHASE YEAR SP C 2005 Total	AMOUNT \$13,500,000 \$13,500,000
LINCOLN ROCKCASTLE	1998 1998	08 _ 163.00 Parent No.: 08 _ 163.00	US-150	7.150	STANFORD-MT. VERNON RD; RECONSTRUCT US150 FROM CRAB ORCHARD TO BRODHEAD (PE & ENV UNDER 8-244.50) Milepoints: From: To: Milepoints: From: To: Scode: RECONSTRUCTION(O)	FUNDING PHASE YEAR SP U 2005 SP C 2006 Total	AMOUNT \$2,200,000 \$23,500,000 \$25,700,000
LIVINGSTON	1998 1998	01 - 330.00 Parent No.: 01 - 330.00	US-60	3.300	PADUCAH-HENDERSON; RELOCATION OF US-60 FROM APPROX. 0.8 MILE EAST OF TENN. RIVER BRIDGE TO 0.5 MILE EAST OF RUDD-SPEES ROAD (00CCR) Milepoints: From: Scode: RELOCATION(O)	FUNDING PHASE YEAR SP R 2005 SP U 2005 Total	AMOUNT \$3,560,000 \$3,250,000 \$6,810,000
LYON	1996 1996	01 _ 307.01 Parent No.: 01 _ 307.01	US-62	2.900	FROM END OF 4-LANE AT EDDYVILLE E TO WESTERN KENTUCKY PARKWAY. (U- 04DEOB) Milepoints: From: 9.352 To: 12.213 Scode: MAJOR WIDENING(O)	FUNDING PHASE YEAR SP U 2005 SP C 2006 Total	AMOUNT \$4,000,000 \$12,100,000 \$16,100,000

COUNTY	ITEM N	IO. & PARENT NO.	ROUTE	LENGTH	DESCRIPTION 2010	FUND-SCHE	DUI ING INE	OPMATION	
COUNTY	HENIN	O. & FARENT NO.	KOUIE	LENGIH	DESCRIPTION	FUND-SCHE	DULING INF	ORMATION	
MADISON	1998	07 _ 28.10	CR-1206	4.000	WIDEN AND IMPROVE	FUNDING	PHASE	YEAR	AMOUNT
		Parent No.:			DUNCANNON ROAD FROM THE NEW I-75 INTERCHANGE TO US-25.	SP	R	2005	\$3,900,000
	1998	07 . 28.10			Milepoints: From: To:	SP	U	2005	\$2,400,000
					Scope: RECONSTRUCTION(O)	SP	C	2005	\$7,800,000
							Tota	1	\$14,100,000
MADISON	2000	07 _ 192.00	-	5.280	CONSTRUCT 4-LANE BEREA	FUNDING	PHASE	YEAR	AMOUNT
		Parent No.:			BYPASS FROM KY 21 TO KY-595	SP	U	2005	\$1,000,000
	2000	07 _ 192.00			NEAR I-75 EXIT #77. (CITY RESPONSIBLE FOR DESIGN)	SP	C	2006	\$27,060,000
					Milepoints: From: To:		Tota	l	\$28,060,000
					Scope: NEW ROUTE(O)				
MADISON	4000		KY-169	2.200	RECONSTRUCT TATES CREEK PIKE	FUNDING	PHASE	YEAR	AMOUNT
MADISON	1998	07 _ 214.00 Parent No.:	111-107	2.200	FROM GOGGINS LANE TO US-421		C		
	1998	07 . 214.00			IN RICHMOND	SP		2005	\$6,500,000
					Milepoints: From:0 To: 2.24 Scope: RECONSTRUCTION(O)		Tota	l	\$6,500,000
					Scope: RECONSTRUCTION(O)				
MARION	2002	04 _ 192.10	US-68	3.760	LEBANON-DANVILLE (SECTION 1):	FUNDING	PHASE	YEAR	AMOUNT
		Parent No.:			RECONSTRUCTION OF US-68 FROM	SP	R	2005	\$1,030,950
	1996	04 _ 192.00			KY-1404 TO MAYS CHAPEL ROAD. (2002BOPC)	SP	U	2005	\$1,000,000
					Milepoints: From: 13.159 To: 16.922	SP	C	2006	\$4,930,000
					Scone: RECONSTRUCTION(O)		Tota	ı	\$6,960,950
MARION	2002	04 _ 192.20	US-68	2.240	LEBANON-DANVILLE (SECTION 2);	FUNDING	PHASE	YEAR	AMOUNT
		Parent No.:			RECONSTRUCTION OF US-68 FROM	SP	R	2005	\$2,200,050
	1996	04 . 192.00			4600' WEST OF HOURIGAN LANE TO 1200' WEST OF BEECH FORK	SP	U	2005	\$1,350,000
					CHURCH ROAD. (2002BOPC)	SP	C	2006	\$6,400,000
					Milepoints: From: 18.163 To: 20.404		Tota	l	\$9,950,050
					Scope: RECONSTRUCTION(O)				
MARION	2002	04 _ 192.30	US-68	2.800	LEBANON-DANVILLE (SECTION 3);	FUNDING	PHASE	YEAR	AMOUNT
BOYLE		Parent No.:			RECONSTRUCTION OF US-68 FROM	SP	R	2005	\$1,090,000
	1996	04 _ 192.00			KY-243 TO 1.5 MI EAST OF THE BOYLE COUNTY LINE. (2002BOPC)	SP	U	2005	\$1,000,000
					Milepoints: From: 22.522 To: 23.819	SP	C	2006	\$5,800,000
					Milepoints: From: 0 To: 1.5		Tota	1	\$7,890,000
					Scope: RECONSTRUCTION(O)				**, *** *, ***
MARSHALL	2000	01 117.00	US-68	1.200	IMPROVEMENTS TO US-68 TO	FUNDING	PHASE	YEAR	AMOUNT
MARSHALL	2000	01 _ 117.00 Parent No.:	C5 00	1.200	PROVIDE LEFT TURN LANES FOR				
	2000	01 . 117.00			MARSHALL CO. HIGH SCHOOL	SP SP	D R	2005 2006	\$700,000 \$1,400,000
					AND CHRISTIAN FELLOWSHIP HIGH SCHOOL.	31			
					Milepoints: From: 10.1 To: 11.3		Tota	ı	\$2,100,000
					Scope: SAFETY(P)				
MARSHALL	2000	01 _ 8002.00	KY-348	1.750	WIDEN KY-348 TO 4 LANES BETWEEN PURCHASE PARKWAY	FUNDING	PHASE	YEAR	AMOUNT
	2000	Parent No.: 01 _ 8002.00			AND US-641. (00CCN)(INCLUDES	SP	R	2005	\$1,620,000
	2000	01 . 0002.00			DESIGN FOR 1-8101.00)(RU-04DEOB)	SP	U	2005	\$1,100,000
					Milepoints: From: 7.463 To: 8.325 Scope: MAJOR WIDENING(O)	SP	C	2005	\$3,700,000
					Scobe: MAJOR WIDENING(O)		Tota	1	\$6,420,000
			JC-9003		HILLAND CARROLL BYING	EN INTERNAL CO	DIVACE	NE / P	135050
MARSHALL	2002	01 _ 8101.00	JC-9003		JULIAN M. CARROLL PKWY: RECONSTRUCT INTERCHANGE AT	FUNDING	PHASE	YEAR	AMOUNT
	2002	Parent No.: 01 _ 8101.00			KY-348 IN BENTON. (02CCN)	SP	R	2005	\$1,000,000
					Milepoints: From: 42.5 To: 42.6		Tota	I	\$1,000,000
					Scone: I-CHANGE RECONST(O)				
MARTIN	1998	12 _ 285.00	KY-40	.400	KY40; RECONSTRUCTION AT BUCK	FUNDING	PHASE	YEAR	AMOUNT
		Parent No.:			CREEK HILL (00CCR)	SP	С	2005	\$1,930,500
	1998	12 _ 285.00			Milepoints: From:17.6 To: 18	~-	Tota		\$1,930,500
					Scope: RECONSTRUCTION(O)		1014		\$1,930,300
MCCRACKEN	1998	01 _ 115.10	US-60	1.600	PADUCAH-WICKLIFFE; 4-LANE US-	FUNDING	PHASE	YEAR	AMOUNT
MUCKACKEN	1998	01 _ 115.10 Parent No.:	25 00	2.000	60 FROM BETHEL CHURCH ROAD				
	1998	01 . 115.10			TO KY-1154 (MARTIN MARIETTA)	SP SP	R U	2005	\$4,800,000 \$2,500,000
					Milepoints: From:.4 To: 1.968	SP SP	C C	2005 2005	\$2,500,000 \$8,000,000
					Scone: MAJOR WIDENING(O)	31			
							Tota	l	\$15,300,000

Page: 18 13 FEB 2004

				FY -	2004 THRU FY - 2010				
COUNTY	ITEM N	O. & PARENT NO.	ROUTE	LENGTH	DESCRIPTION	FUND-SCHE	DULING INF	ORMATION	
MCCRACKEN	2002	01 _ 310.10	-	1.500	PADUCAH OUTER LOOP (PRIORITY	FUNDING	PHASE	YEAR	AMOUNT
	2002	Parent No.:			SECTION 1); FROM KY-1322	SP	R	2005	\$1,500,00
	1996	01 . 310.01			(LOVELACEVILLE ROAD) TO US-62				
					(BLANDVILLE ROAD). (GRADE &	SP	U	2005	\$1,600,00
					DRAIN AND INC. SURFACE)		Total		\$3,100,000
					(2002BOPC)				
					Milepoints: From: To: Scone: NEW ROUTE(O)				
raan i arini				2.000	DADUCAH OUTED LOOD (DDIODITY	EVAIDANG	DILLER	XEAD.	AMOUNT
MCCRACKEN	2002	01 _ 310.30	-	2.000	PADUCAH OUTER LOOP (PRIORITY SECTION 2); FROM US-45	FUNDING	PHASE	YEAR	AMOUN
		Parent No.:			(PADUCAH-MAYFIELD ROAD) TO	SP	R	2005	\$3,500,00
	1996	01 . 310.01			KY-1322 (LOVELACEVILLE ROAD).	SP	U	2005	\$1,300,00
					(GRADE & DRAIN AND INC.		Total		\$4,800,00
					SURFACE) (2002BOPC)				. , ,
					Milepoints: From: To: Scope: NEW ROUTE(O)				
ICCRACKEN	2002	01 . 310.50	•	2.500	PADUCAH OUTER LOOP (PRIORITY SECTION 3); FROM US-62	FUNDING	PHASE	YEAR	AMOUN
	4	Parent No.:			(BLANDVILLE ROAD) TO US-60	SP	R	2005	\$3,500,0
	1996	01 . 310.01			(PADUCAH-WICKLIFFE ROAD).	SP	U	2005	\$3,100,0
					(GRADE & DRAIN AND INC.		Total		\$6,600,00
					SURFACE) (2002BOPC)				+ 3,000,00
					Milepoints: From: To: Scope: NEW ROUTE(O)				
			124						
MCCRACKEN	2000	01 _ 8003.00	I-24		I-24; CONSTRUCT NEW INTERCHANGE AT KY-994 (OLD	FUNDING	PHASE	YEAR	AMOUN
	3000	Parent No.:			MAYFIELD ROAD) SE OF	SP	R	2005	\$4,000,0
	2000	01 . 8003.00			PADUCAH. (00CCN)	SP	U	2005	\$2,000,0
					Milepoints: From: 8.56 To: 8.66	SP	C	2005	\$15,000,00
					Scone: NEW INTERCHANGE(O)		Total		\$21,000,00
MCCRACKEN	2002	01 _ 8111.00	US-45		PCC INTERSECTION INLAY ON US-	FUNDING	PHASE	YEAR	AMOUN
	Parent No.:			45 AT I-24. (03CCNFD04) Milepoints: From:7.945 To: 8.093	SP	C	2005	\$850,00	
	2002	01 _ 8111.00			Scope: SAFETY(P)		Total		\$850,00
MCCDEADY	2000	00 245 00	KY-1044	1.200	PROVIDE TURN LANES AT KY-92	EUNDING	DILACE	VEAD	AMOUNT
MCCREARY	2000	08 _ 245.00	K1-1044	1.200	AND IMPLEMENT REPAIRS ALONG	FUNDING	PHASE	YEAR	AMOUN'
	2000	Parent No.:			KY-1044 BETWEEN KY-92 AND THE	SP	R	2005	\$175,50
	2000	08 . 245.00			NEW FEDERAL PRISON SITE.	SP	С	2005	\$3,900,00
					Milepoints: From:0 To: 1.25 Scope: SPOT IMPROVEMENTS(O)		Total		\$4,075,50
					Stope. St OT IMI ROVEMENTS(O)				
ICCREARY	2000	08 _ 261.11	KY-92	4.360	US-27 TO I-75 (SECTION 1); RELOCATE FROM US-27 E TO KY-	FUNDING	PHASE	YEAR	AMOUN
	1005	Parent No.:			592. (02KYD)	SP	R	2007	\$6,250,0
	1996	08 . 261.01			Milepoints: From: 16.6 To: 21.512	SP	U	2007	\$675,0
					Scone: RELOCATION(O)		Total		\$6,925,00
MCCREARY	1996	08 261.20	KY-92	4.100	US-27 TO I-75 (SECTION 2);	FUNDING	PHASE	YEAR	AMOUN
ACCREANT	1770	08 _ 261.20 Parent No.:	/-		RELOCATE KY-92 FROM KY-592 TO				
	1996	08 _ 261.01			THE WHITLEY COUNTY LINE.	SP	R	2007	\$1,750,0
	2,7,0	. 20101			(00CCN) (02KYD)	SP	U	2008	\$245,0
					Milepoints: From: 21.512 To: 25.737 Scope: RELOCATION(O)		Total		\$1,995,00
			VV 440	1 200	DD ANDENDLIDG COLUMN ED ****	THE PERSON	DILL CE	YEAR.	
MEADE	1996	04 _ 283.00	KY-448	1.200	BRANDENBURG STATION FR KY- 1638 EXTENDING NW TO	FUNDING	PHASE	YEAR	AMOUN
	1001	Parent No.:			BRANDENBURG BYPASS.	SP	C	2005	\$4,500,00
	1996	04 _ 283.00			Milepoints: From: 3.161 To: 4.392		Total		\$4,500,00
					Scone: MAJOR WIDENING(O)				
MEADE	2000	04 _ 297.60	KY-313	7.000	KY-313 EXTENSION; US60 TO BRANDENBURG (SECTION II)	FUNDING	PHASE	YEAR	AMOUN
	1006	Parent No.:			(FORMERLY 98 SYP ITEM NO. 4-	SP	D	2005	\$1,750,0
	1998	04 _ 297.10			53.00)	SP	R	2007	\$9,500,00
					Milepoints: From: To: Scope: NEW ROUTE(O)	SP	U	2008	\$2,100,00

Page: 19 13 FEB 2004

COUNTY	ITEM N	O. & PARENT NO.	ROUTE	LENGTH	DESCRIPTION	FUND-SCHE	DULING INI	FORMATION	
MEADE	2002	04 _ 5012.00	KY-1844	1.000	LANDSLIDE REPAIR ON KY-1844 FROM JCT, KY-228 AT COLD	FUNDING	PHASE	YEAR	AMOUNT \$100,000
	1998	Parent No.: 99 ₋ 5006.00			SPRINGS, SOUTHWEST 1.0 MILE. (2002BOPC) (TO BE COMPLETED BY STATE FORCES USING PRICE CONTRACTS) Milepoints: From:3 To: 4 Scode: LANDSLIDE REPAIR(P)	SP	SP C 2005 Total		
MEADE	1998	04 _ 7000.00	KY-933	2.100	REROUTE KY933 FROM THE INTERSECTION OF KY448 AND 1051	FUNDING	PHASE	YEAR	AMOUNT
	1998	Parent No.: 04 _ 7000.00			NORTHEAST TO THE	SP	R	2005	\$1,644,500
	1//0	1 7000.00			INTERSECTION OF BUTTERMILK FALLS ROAD. (98CCN)(00CCR)	SP	U	2005	\$350,000
					Milepoints: From: To: Scope: RELOCATION(O)		Tota	ı	\$1,994,500
MEADE	2000	04 _ 8000.00	KY-79		WIDEN TO FIVE LANES FROM KY-	FUNDING	PHASE	YEAR	AMOUNT
		Parent No.:			448 TO MATTHEW WELSH BRIDGE (00CCN)(U-04DEOB)	SP	U	2005	\$2,000,000
	2000	04 _ 8000.00			Milepoints: From: 8.237 To: 9.912	SP	C	2005	\$11,000,000
					Scope: MAJOR WIDENING(O)		Tota	l	\$13,000,000
MENIFEE	1996	10 _ 117.01	US-460	3.500	FRENCHBURG-WEST LIBERTY; RECONST. FR KY-3338 S OF	FUNDING	PHASE	YEAR	AMOUNT
	1996	Parent No.: 10 _ 117.01			FRENCHBURG TO 0.8MI S KY-1242	SP	C	2005	\$12,800,000
					AT MARIBA Milepoints: From: 10.234 To: 13.752 Scone: RECONSTRUCTION(O)		Tota	ı	\$12,800,000
MENIFEE	2000	10 _ 8000.00	KY-1274	1.500	KY 1274; IMPROVE EXISTING	FUNDING	PHASE	YEAR	AMOUNT
		Parent No.:			ALIGNMENT AND MITIGATE ROCKFALL FROM MP 6.5 TO MP 8.0	SP	R	2005	\$475,000
	2000	10 . 8000.00			(00CCN)	SP	U	2005	\$250,000
					Milepoints: From: 6.5 To: 8 Scope: ROCKFALL MITIGTN(P)	SP	С	2005	\$4,500,000
					Scope. ROCKFALL MITIGIN(I)		Tota		\$5,225,000
MENIFEE	2000	10 _ 8001.00	KY-36		KY36; IMPROVE EXISTING	FUNDING	PHASE	YEAR	AMOUNT
	2000	Parent No.: 10 _ 8001.00			ALIGNMENT AND BRIDGE REPLACEMENT FROM MP 3 TO MP	SP	D	2005	\$700,000
	2000	10 . 8001.00			5 (00CCN)	SP	R	2005	\$1,000,000
					Milepoints: From:3 To: 5 Scone: BRIDGE REPLACEMENT(P)	SP SP	U C	2005 2007	\$750,000 \$4,000,000
							Tota	ı	\$6,450,000
METCALFE	2000	08 . 136.00	KY-90	25.000	SPOT IMPROVEMENTS ALONG KY-	FUNDING	PHASE	YEAR	AMOUNT
CUMBERLAND	2000	Parent No.:			90 BETWEEN BEAUMONT AND BURKESVILLE. (REPLACES 2002	SP	P	2005	\$250,000
	2000	03 _ 112.00			SYP ITEM NO. 3-112.00) (2002BOP)	SP	D	2005	\$3,250,000
					Milepoints: From: 4.721 To: 11.719 Milepoints: From: 0 To: 14.113	SP SP	R U	2007 2007	\$7,000,000 \$2,800,000
					Scope: SPOT IMPROVEMENTS(O)		Tota		\$13,300,000
MONROE	2002	03 _ 7020.01	-		CONSTRUCT NEW ROUTE FOR THE	FUNDING	PHASE	YEAR	AMOUNT
	1998	Parent No.: 03 _ 7020.00			EAST TOMPKINSVILLE BYPASS. (98CCN)(02CCR) (2002BOPC)	SP	R	2007	\$4,000,000
	1770	03 _ /020.00			Milepoints: From: To:	SP	U	2007	\$1,500,000
					Scope: NEW ROUTE(O)		Tota	<u> </u>	\$5,500,000
MONTGOMERY	1998	07 _ 124.00	US-460	.300	WIDEN TO 5 LANES FROM KY-686 TO NORTH OF I-64 I-CHNG IN MT.	FUNDING	PHASE	YEAR	AMOUNT
	1998	Parent No.: 07 _ 124.00			STERLING (CONNECTING TO 7-	SP	С	2005	\$10,000,000
					317.00 IMPROVEMENTS)(INCLUDES RAMPS) (98CCR)(00CCR) Milepoints: From:7.934 To: 8.281 Scode: MAJOR WIDENING(O)		Tota	ıl	\$10,000,000
MONTGOMERY	1998	07 _ 317.00	KY-11	5.000	I-64 - FLEMINGSBURG;	FUNDING	PHASE	YEAR	AMOUNT
		Parent No.:			RECONSTRUCT US 460 & KY-11 FROM NORTH OF INTERSTATE 64	SP	R	2005	\$4,018,500
	1998	07 _ 317.00			(AT 7-124.00) TO 1.0 MILE SOUTH OF	SP	U	2005	\$1,500,000
					THE BATH COUNTY LINE. (98CCR) Milepoints: From: 10.007 To: 14.363	SP	C	2006	\$17,000,000
					Scope: MAJOR WIDENING(O)		Tota	ıl	\$22,518,500

FY - 2004

THRU FY - 2010

LENGTH FUND-SCHEDULING INFORMATION ROUTE DESCRIPTION COUNTY ITEM NO. & PARENT NO. KY-9009 WIDEN THE MOUNTAIN PARKWAY MORGAN . 126.60 3.200 FUNDING PHASE YEAR AMOUNT 10 TO 4 LANES FROM 0.45MI W OF KY-Parent No.: R 2010 \$3,000,000 134 @ INSKO TO 0.3MLE OF THE KY. 10 . 126.01 SP U 2010 \$800,000 134-JOHNSON CREEK BRIDGE -SECTION 6 Total \$4,400,000 Milepoints: From: 59.248 To: 62.4 Scope: MAJOR WIDENING(O) MORGAN US-460 1.500 RECONSTRUCT TO ELIMINATE FUNDING PHASE YEAR AMOUNT 1996 10 _ 130.00 SUBSTANDARD CURVES AND Parent No.: R 2005 \$733,000 GRADES FR KY-946 TO 1.5 M E OF 1996 . 130.00 10 SP U 2005 \$370,000 KY-946 C 2006 \$4,210,000 Milepoints: From: 5.023 To: 6.523 SP Scope: RECONSTRUCTION(O) Total \$5,313,000 KY-172 8003.00 2.600 IMPROVE ALIGNMENT ON KY 172 MORGAN 2000 10 FUNDING PHASE YEAR AMOUNT FROM MP 10.4 TO MP 13. (00CCN) Parent No.: SP R 2005 \$1,500,000 Milepoints: From: 10.4 To: 13 . 8003.00 2000 10 SP U 2005 \$650,000 Scope: SPOT IMPROVEMENTS(O) SP \mathbf{C} 2006 \$7,100,000 Total \$9,250,000 CONSTRUCT NEW ROUTE FROM US 8004.00 FUNDING PHASE YEAR AMOUNT MORGAN 2000 10 460 @ KY 2498 TO US 460 @ KY 172. Parent No.: R \$2,500,000 2005 (00CCN) 2000 10 8004.00 SP \mathbf{U} 2005 \$500,000 Milepoints: From: To: Scope: NEW ROUTE(O) SP C 2007 \$12,500,000 Total \$15,500,000 KY-191 .100 REPLACE BRIDGE AND MORGAN FUNDING PHASE YEAR AMOUNT 2000 10 . 8005.00 APPROACHES ON KY 191 OVER Parent No.: C 2005 \$700,000 SP CANEY CREEK (B23) 1.7 MILES SE . 8005.00 2000 10 OF US-460 (00CCN) Total \$700,000 Milepoints: From: 12.757 To: 12.857 Scope: BRIDGE REPLACEMENT(P) MORGAN KY-172 3.000 IMPROVE ALIGNMENT ON KY-172 FUNDING PHASE YEAR AMOUNT 2002 10 8100.00 FROM MP 5 TO MP 8. (02CCN) SP D 2005 \$600,000 Milepoints: From:5 To: 8 2002 . 8100.00 10 Total Scope: SPOT IMPROVEMENTS(O) \$600,000 US-62 1.600 RECONSTRUCT US-62 FROM KY-189 MUHLENBERG FUNDING PHASE YEAR AMOUNT 2000 02 138.00 TO KY-181 @ GREENVILLE. Parent No.: SP R 2005 \$800,000 Milepoints: From: 8.78 To: 10,398 . 138.00 2000 02 SP U 2005 \$500,000 Scope: RECONSTRUCTION(O) Total \$1,300,000 KY-70 1.000 LANDSLIDE REPAIR ON KY-70 MUHLENBERG FUNDING PHASE YEAR AMOUNT 2002 02 . 5010.00 FROM THE HOPKINS COUNTY Parent No.: D SP 2005 \$100,000 LINE, EAST 1.0 MILE. (2002BOPC) 1998 . 5006.00 SP R 2005 \$5,000 Milepoints: From:0 Scope: LANDSLIDE REPAIR(P) SP U 2005 \$50,000 SP C 2005 \$500,000 Total \$655,000 US-31E 14.600 BARDSTOWN-LOUISVILLE; FUNDING NELSON 2000 04 287.05 PHASE YEAR AMOUNT RELOCATION FROM N OF SPENCER Parent No.: SP D 2005 \$3,600,000 MURRAYS RUN ROAD TO SALT 2000 287.01 04 R 2006 \$16,200,000 SP RIVER. (98CCR) (2000BOP) SP П 2007 \$4,500,000 Milepoints: From: 16.9 To: 27.31 Milepoints: From: 0 To: 2.372 SP C 2008 \$20,000,000 Scope: RELOCATION(O) Total \$44,300,000 US-31E 1.500 BARDSTOWN-LOUISVILLE ROAD: FUNDING PHASE YEAR AMOUNT NELSON 1998 . 311.00 RECONSTRUCT US31E FROM KY-Parent No.: \$6,300,000 C 245 TO NORTH OF MURRAYS RUN 1998 . 311.00 04 ROAD. (98CCR) Total \$6,300,000 Milepoints: From: 15.4 Scope: RECONSTRUCTION(O) US-231 PCC INTERSECTION INLAY ON USоню FUNDING PHASE YEAR AMOUNT 2002 02 . 8111.00 231 AT WILLIAM H. FORD Parent No.: C 2005 \$300,000 WESTERN KENTUCKY PARKWAY. 2002 02 8111.00 (03CCNFD04) Total \$300,000 Milepoints: From: 6.65 To: 6.75 Scope:

Page: 21 13 FEB 2004

				FY -	2004 THRU FY - 2010				
COUNTY	ITEM N	O. & PARENT NO.	ROUTE	LENGTH	DESCRIPTION	FUND-SCHE	DULING INF	ORMATION	
OLDHAM	1996	05 _ 304.01	KY-22	4.000	KY 22 FR PRYOR AVE. IN	FUNDING	PHASE	YEAR	AMOUNT
		Parent No.:			CRESTWOOD EASTERLY TO KY-393	SP	R	2005	\$4,200,000
	1996	05 . 304.01			(RU-04DEOB) Milepoints: From: 3.505 To: 7.474	SP	U	2005	\$2,500,000
					Scope: MAJOR WIDENING(O)	SP	C	2006	\$16,000,000
							Total		\$22,700,000
OLDHAM	1998	05 _ 5005.00 Parent No.:	KY-1793	.350	CORRECT ROCKFALL HAZARD @ MP 1.8 TO MP 2.15	FUNDING	PHASE	YEAR	AMOUNT
	1998	05 _ 5005.00			Milepoints: From: 1.8 To: 2.15	SP	R	2006	\$750,000
					Scope: ROCKFALL MITIGTN(P)		Total		\$750,000
OLDHAM	2002	05 _ 5010.00	KY-1694	.500	LANDSLIDE REPAIR ON KY-1694	FUNDING	PHASE	YEAR	AMOUNT
		Parent No.:			FROM MP 4.5 TO MP 5.0. (TO BE	SP	С	2005	\$63,600
	1998	99 _ 5004.00			COMPLETED BY STATE FORCES) (2002BOPC)		Total		\$63,600
					Milepoints: From: 4.5 To: 5 Scone: LANDSLIDE REPAIR(P)				7-2,000
OLDHAM	2002	05 _ 5013.00	KY-524	1.000	LANDSLIDE REPAIR ON WESTPORT	FUNDING	PHASE	YEAR	AMOUNT
		Parent No.:			ROAD (KY-524) FROM JCT. US-42	SP	D	2005	\$75,000
	1998	99 _ 5006.00			WEST, NORTH 1.0 MILE. (2002BOPC) Milepoints: From: 0 To: 1	SP	R	2005	\$100,000
					Scope: LANDSLIDE REPAIR(P)	SP	U	2005	\$75,000
						SP	C	2006	\$850,000
							Total		\$1,100,000
OWEN	1996	06 _ 356.00	KY-22	1.800	WIDEN KY22 BETWEEN OWENTON	FUNDING	PHASE	YEAR	AMOUNT
		Parent No.:			AND PROPOSED NEW OWEN	SP	С	2005	\$5,560,000
	1996	06 _ 356.00			COUNTY HIGH SCHOOL. (98CCR) Milepoints: From: 9.351 To: 11.184		Total		\$5,560,000
					Scope: MAJOR WIDENING(O)				
OWSLEY	2000	10 . 131.00	KY-28	.200	CONSTRUCT A LEFT TURN LANE	FUNDING	PHASE	YEAR	AMOUNT
		Parent No.:			ON KY-28 BY THE OWSLEY COUNTY HIGH SCHOOL AND	SP	С	2005	\$750,000
					ELEMENTARY SCHOOL. (THE 2002 SYP SCHEDULED CONSTRUCTION PHASE OF FY 2004 HAS BEEN DELAYED DUE TO MAJOR OVERRUNS IN R/W AND UTILITY RELOCATION COSTS.) Milepoints: From:0 To:.2 Scope: SAFETY(P)		Total		\$750,000
OWSLEY	1998	10 _ 5004.00	KY-28	.530	CORRECT ROCKFALL HAZARD @	FUNDING	PHASE	YEAR	AMOUNT
OWSEET	1770	Parent No.:			MP 2.6 TO 3.13 & EMBANKMENT	SP	D	2006	\$180,000
	1998	10 . 5004.00			FAILURE @ MP 2.7 TO 2.75 Milepoints: From: 2.6 To: 3.13		Total		\$180,000
					Scope: ROCKFALL MITIGTN(P)				φ100,000
PERRY	1998	10 _ 122.00	HR-9006	.400	RECONSTRUCT INTERCHANGE @	FUNDING	PHASE	YEAR	AMOUNT
LKKI	1336	Parent No.:			KY-451 (EXIT 56) ON THE HAL	SP	D	2005	\$500,000
	1998	10 . 122.00			ROGERS (DANIEL BOONE) PARKWAY.	51	Total		\$500,000
					Milepoints: From: 56.2 To: 56.6		201112		\$300,000
					Scope: RECONSTRUCTION(O)				
PERRY	1996	10 _ 269.00	KY-15	2.400	HAZARD-MOUNTAIN PARKWAY;	FUNDING	PHASE	YEAR	AMOUNT
		Parent No.:			RECONSTRUCT FR 0.7 MI N OF KY- 550 TO 0.8 MI N OF KY-267 (CONST	SP	R	2005	\$4,800,000
		-			PHASE IN ITEM NO. 10-269.02)(RU-	SP	U	2005	\$1,500,000
					04DEOB) Milepoints: From:14.486 To: 16.847 Scope: MAJOR WIDENING(O)		Total		\$6,300,000
PERRY	1998	10 5005 00	KY-7	.200	CORRECT ROCKFALL HAZARD @	FUNDING	PHASE	YEAR	AMOUNT
LIKKI	1998	10 _ 5005.00 Parent No.:			MP 8.3 TO 8.5.	SP	C	2005	\$2,300,000
	1998	10 _ 5005.00			Milepoints: From: 8.3 To: 8.5 Scope: ROCKFALL MITIGTN(P)	51	Total		\$2,300,000
									. ,,500
PERRY	1998	10 _ 5006.00	KY-80	.400	CORRECT ROCKFALL HAZARD @	FUNDING	PHASE	YEAR	AMOUNT
PERRY		10 _ 5006.00 Parent No.: 10 _ 5006.00	KY-80	.400	CORRECT ROCKFALL HAZARD @ MP 12.2 TO 12.6 EB Milepoints: From:12.2 To: 12.6	FUNDING SP	PHASE D	YEAR 2006	AMOUNT \$210,000

2010

FY - 2004 THRU FY -

LENGTH COUNTY ROUTE DESCRIPTION FUND-SCHEDULING INFORMATION ITEM NO. & PARENT NO. CONSTRUCT BRIDGE AT POTTER PIKE FUNDING PHASE YEAR AMOUNT 2000 12 _ 276.00 FLATS NEAR ELKHORN CITY Parent No.: SP R 2005 \$100,000 Milepoints: From: . 276.00 12 U SP 2006 \$50,000 Scope: NEW ROUTE(O) Total \$150,000 KY-194 .700 CURVE REVISION AND PASSING PIKE FUNDING PHASE YEAR AMOUNT 281.00 1998 12 LANES ON KY-194 NEAR DESKINS Parent No.: SP R 2005 \$750,000 BRANCH 1998 12 _ 281.00 U 2005 SP \$300,000 Milepoints: From: 20.8 To: 21.5 Scope: SAFETY(P) Total \$1,050,000 KY-199 .600 KY-199 SPOT IMPROVEMENT FUNDING PHASE YEAR AMOUNT PIKE 2002 12 298.10 (PRIORITY 4): RECONSTRUCT Parent No.: 2005 \$268,000 R ENTRANCE TO GRANT'S BRANCH 1006 12 . 298.00 SP \mathbf{U} 2005 \$75,000 PARK AND IMPROVE ALIGNMENT ALONG KY-199. (2002BOPC) SP C 2006 \$1,400,000 Milepoints: From: 6.25 To: 6.8 Total \$1,743,000 Scope: RECONSTRUCTION(O) PIKE KY-199 .200 KY-199 SPOT IMPROVEMENT FUNDING PHASE YEAR AMOUNT 12 298.20 (PRIORITY 1); RECONSTRUCT Parent No.: R 2005 \$189,500 SP CULVERT @ ATKINS BRANCH AND 12 _ 298.00 SP U 2005 \$75,000 IMPROVE SITE DISTANCE @ 2005 RUNYON SCHOOL. (2002BOPC) SP C \$600,000 Milepoints: From: 7.1 To: 7.3 Total \$864,500 Scope: RECONSTRUCTION(O) KY-199 1.400 KY-199 SPOT IMPROVEMENT PIKE FUNDING PHASE YEAR AMOUNT 2002 12 _ 298,30 (PRIORITY 3); IMPROVE Parent No.: SP R 2005 \$1,307,200 INTERSECTION WITH KY-1056 AND 1996 12 . 298.00 SP U 2005 \$650,000 RELOCATE PORTIONS OF KY-199 ALONG OLD NORFOLK SOUTHERN SP \mathbf{c} 2006 \$4,900,000 RAILROAD BED @ MCANDREWS. Total \$6,857,200 (2002BOPC) Milepoints: From: 7.9 To: 9.3 Scope: RECONSTRUCTION(O) KY-199 KY-199 SPOT IMPROVEMENT PIKE 298.40 1.000 FUNDING PHASE YEAR AMOUNT 2002 12 (PRIORITY 2): RELOCATE Parent No.: SP R 2005 \$808,600 PORTIONS OF KY-199 ALONG OLD 298.00 12 SP U 2005 \$700,000 NORFOLK SOUTHERN RAILROAD \$2,600,000 BED @ STONE. (2002BOPC) SP C 2006 Milepoints: From: 9.5 To: 10.5 Total \$4,108,600 Scope: RECONSTRUCTION(O) PIKE KY-2061 1.500 COMPLETE THE FUNDING PHASE YEAR AMOUNT 12 304.02 2000 RECONSTRUCTION OF THE KY 2061 Parent No.: C 2005 \$10,000,000 MOUNTAIN CROSSING FROM THE 12 _ 304.02 2000 PIKE COUNTY AIRPORT ACCESS Total \$10,000,000 ROAD TO 0.3 MILE EAST OF THE CANEY FORK BRIDGE. Milepoints: From: 3.488 To: 5.368 Scope: RECONSTRUCTION(O) US-460 CORRECT EMBANKMENT 2.000 FUNDING PHASE AMOUNT PIKE 2002 12 5011.00 YEAR FAILURE ON US-460 FROM 1.4 Parent No.: U 2005 \$85,000 MILES WEST OF KY-195 (MP 8.00) 1998 . 5006.00 99 SP C 2005 \$2,231,653 TO BLAIR ADKINS STREET (MP 10.00). (2002BOP) Total \$2,316,653 Milepoints: From:8 To: 10 Scope: LANDSLIDE REPAIR(P) PIKE 2002 5015.00 KY-1426 1.000 ROCKFALL MITIGATION ON KY-FUNDING PHASE YEAR AMOUNT 12 1426 IN PIKEVILLE FROM 0,2 MILE Parent No.: D 2005 \$200,000 SP SOUTH JCT. KY-1460 EAST, 1998 . 5006.00 99 SP R 2008 \$500,000 NORTHEASTERLY TO BILL KING ROAD. (2002BOPC) SP \mathbf{U} 2008 \$300,000 Milepoints: From:6 To: 7 SP C 2009 \$3,500,000 Scope: ROCKFALL MITIGTN(P) Total \$4,500,000 PULASKI 201.00 KY-70 .100 YOSEMITE-EUBANK RD: FUNDING PHASE YEAR AMOUNT 2000 08 RECONSTRUCT KY70 AT THE Parent No.: SP \mathbf{C} 2005 \$2,100,000 CNO&TP RR AT EUBANK TO 1996 . 86.03 REPLACE THE RR U-PASS WITH A Total \$2,100,000 BRIDGE OVER THE RR. Milepoints: From: 2.375 To: 2.475 Scope: RECONSTRUCTION(O)

COUNTY	ITEM N	O. & PARENT NO.	ROUTE	LENGTH	DESCRIPTION	FUND-SCHE	DULING INF	ORMATION	
PULASKI	1996	08 _ 270.00	KY-1247	3.400	RECONSTRUCT FROM BEND OF	FUNDING	PHASE	YEAR	AMOUNT
		Parent No.:			LAKES ROAD TO SOMERSET SE BYPASS. (CONSIDER LETTING	SP	U	2005	\$1,630,00
	1996	08 _ 270.00			WITH 8-270.10)	SP	C	2006	\$19,626,00
					Milepoints: From:0 To: 3.442 Scope: RECONSTRUCTION(O)		Total		\$21,256,000
PULASKI	2000	08 _ 270.10	US-27	.500	CONSTRUCT INTERCHANGE AT	FUNDING	PHASE	YEAR	AMOUNT
		Parent No.:			KY1247/US27/KY90 INTERSECTION	SP	U	2005	\$1,650,00
	1996	08 _ 270.00			SOUTH OF SOMERSET TO INCLUDE ADDITIONAL 2500' NE ALONG	SP	C	2006	\$18,100,00
					KY1247 LEG TO BEND OF LAKES ROAD. (PRIORITY SECTION) (CONSIDER LETTING WITH 8- 270.00) Milepoints: From: 9.484 To: 9.984 Scope: NEW INTERCHANGE(O)		Total		\$19,750,00
PULASKI	1998	08 _ 5003.00	US-27	.400	CORRECT ROCKFALL HAZARD @	FUNDING	PHASE	YEAR	AMOUNT
	1770	Parent No.:			MP 4.7 TO 5.05 (BOTH SIDES OF	SP	R	2005	\$450,00
	1998	08 . 5003.00			ROADWAY) Milepoints: From: 4.7 To: 5.05	SP	U	2005	\$225,00
					Scope: ROCKFALL MITIGTN(P)	SP	C	2005	\$1,800,00
					.,		Total		\$2,475,00
PULASKI	1998	08 _ 5004.00	LN-9008	.200	CORRECT ROCKFALL HAZARD @	FUNDING	PHASE	YEAR	AMOUN'
		Parent No.:			MP 84.6 TO 84.8 (BOTH SIDES OF	SP	С	2005	\$3,500,00
	1998	08 _ 5004.00			ROADWAY) Milepoints: From:84.6 To: 84.8 Scope: ROCKFALL MITIGTN(P)		Total		\$3,500,00
ROBERTSON	1998	06 _ 121.00	KY-165	2.100	SPOT IMPROVEMENTS FROM KY-	FUNDING	PHASE	YEAR	AMOUN
		Parent No.:			617 @ PIQUA TO KY-1476.	SP	С	2005	\$5,000,0
	1998	06 . 121.00			(98CCR)(00CCR) Milepoints: From: 5.171 To: 7.319 Scope: SPOT IMPROVEMENTS(O)		Total		\$5,000,00
ROBERTSON	1998	06 _ 122.00	KY-165	1.700	SPOT IMPROVEMENTS FROM US-68	FUNDING	PHASE	YEAR	AMOUN
		Parent No.:			@ BLUE LICKS TO KY-1029.	SP	С	2005	\$4,000,0
	1998	06 _ 122.00			(98CCR)(00CCR) Milepoints: From:0 To: 1.683 Scone: SPOT IMPROVEMENTS(O)		Total		\$4,000,00
DOCK CACTA F	4000		US-150	6.000		FUNDING	DHACE	VEAD	AMOUNT
ROCKCASTLE	1998	08 _ 163.10 Parent No.:	05-150	0.000	STANFORD TO MT. VERNON ROAD; RECONSTRUCT US150 FROM		PHASE	YEAR	AMOUN'
	1998	08 . 163.10			BRODHEAD TO KY461 @ MT.	SP	R U	2005	\$6,500,00
					VERNON (PE & ENVIR. UNDER 8- 244.50)	SP	U Total	2005	\$1,800,00
					Milepoints: From: To: Scope: RECONSTRUCTION(O)		Totai		\$8,300,00
ROCKCASTLE	2002	08 5008 00	KY-1786	1.000	LANDSLIDE REPAIR ON KY-1786	FUNDING	PHASE	YEAR	AMOUN'
CONCASILE	2002	08 _ 5008.00 Parent No.:		2.000	FROM 3.0 MILES EAST JCT. KY-1617	SP	C	2005	\$100,00
	1998	99 _ 5006.00			AT ROUNDSTONE, NORTHEAST 1.0 MILE. (2002BOPC) (TO BE COMPLETED BY STATE FORCES USING PRICE CONTRACTS) Milepoints: From: 3 To: 4 Scope: LANDSLIDE REPAIR(P)	31	Total		\$100,00
ROCKCASTLE	2002	08 _ 5009.00	KY-1329	6.000	LANDSLIDE REPAIR ON KY-1329	FUNDING	PHASE	YEAR	AMOUN'
	1998	Parent No.: 99 _ 5006.00			FROM LUNER ROAD AT THE LAUREL COUNTY LINE,	SP	D	2005	\$75,00
	1398	99 _ 5006.00			NORTHEAST TO JCT. US-25.	SP	R	2005	\$50,00
					(2002BOPC) Milepoints: From:0 To: 5.599	SP	U C	2005	\$50,00
					Scope: LANDSLIDE REPAIR(P)	SP	C Total	2005	\$800,00 \$975,00
POWAN	1000	00 142.00	KY-32	1.600	MOREHEAD-FLEMINGSBURG; 5-	FUNDING	PHASE	YEAR	AMOUN'
ROWAN	1998	09 _ 142.00 Parent No.:	111-32	1.000	LANE KY-32 FROM I-64 NORTH TO		C	2005	
	1998	09 _ 142.00			APPROX. 0.3MI NORTH OF KY-377. (98CCR) Milepoints: From: 4.293 To: 5.718	SP	Total		\$9,100,00 \$9,100,00

Page: 24 13 FEB 2004

COUNTY	ITEM N	O. & PARENT NO.	ROUTE	LENGTH	DESCRIPTION	FUND-SCHEI	DULING INFO	RMATION	
ROWAN	2000 1996	09 _ 301.10 Parent No.: 09 _ 301.00	-	3.200	NEW ROUTE FROM US-60/KY-32 EAST OF MOREHEAD TO 1-64 INCLUDING A NEW INTERCHANGE. (98CCN) Milepoints: From: To:	FUNDING SP SP SP	PHASE R U C	YEAR 2005 2005 2006	\$2,800,000 \$1,225,000 \$18,000,000
ROWAN	2002 1998	09 _ 5012.00 Parent No.: 99 _ 5006.00	KY-211	1.000	Scope: NEW ROUTE(O) LANDSLIDE REPAIR ON KY-211 FROM THE NORTH BANK OF LICKING RIVER, NORTHWEST TO THE FLEMING COUNTY LINE. (2002BOPC) Milepoints: From:0 To: 1,217 Scope: LANDSLIDE REPAIR(P)	FUNDING SP SP SP SP	PHASE D R U C	YEAR 2005 2007 2007 2008	\$22,025,000 AMOUNT \$75,000 \$50,000 \$25,000 \$2,000,000
ROWAN	1998 1998	09 _ 7030.00 Parent No.: 09 _ 7030.00	KY-519	2.000	WIDEN KY-519 FROM THE INTERSECTION OF KY-801 AND EXTENDING 2.0 MILES NORTH. (98CCN) Milepoints: From: 2.464 To: 4.464 Scope: MINOR WIDENING(O)	FUNDING SP SP SP	PHASE R U C	YEAR 2005 2005 2006	\$2,150,000 AMOUNT \$700,000 \$100,000 \$7,000,000 \$7,800,000
RUSSELL	2000 2000	08 _ 108.00 Parent No.: 08 _ 108.00	US-127	3.300	US127 FROM KY-55 NEAR FREEDOM TO THE JAMESTOWN BYPASS. (PHASE II DESIGN ONLY. PHASE I DESIGN SHOWN UNDER 8- 115.00) (00CCR) Milepoints: From:8.129 To: 11.4 Scode: RECONSTRUCTION(O)	FUNDING SP SP	PHASE R U Total	YEAR 2005 2005	AMOUNT \$2,500,000 \$1,500,000 \$4,000,000
RUSSELL	2000 2000	08 _ 116.00 Parent No.: 08 _ 116.00	KY-3280	2.000	RECONSTRUCT KY-3280 FROM US- 127 AT RUSSELL COUNTY HIGH SCHOOL TO KY-379. Milepoints: From: 3.572 To: 5.628 Scode: RECONSTRUCTION(O)	FUNDING SP SP	PHASE U C Total	YEAR 2005 2005	AMOUNT \$635,000 \$3,100,000 \$3,735,000
SHELBY	2000 2000	05 _ 158.00 Parent No.: 05 _ 158.00	US-60	1.500	IMPROVE EXISTING 4-LANE AND EXTEND 4-LANE ROAD FROM KY-53 IN SHELBYVILLE EAST TO SHELBY COUNTY HIGH SCHOOL. Milepoints: From:11.398 To: 12.988 Scone: MAJOR WIDENING(O)	FUNDING SP	PHASE D Total	YEAR 2005	AMOUNT \$800,000 \$800,000
SHELBY	1996 1996	05 _ 326.01 Parent No.: 05 _ 326.01	-	4.500	NORTHERN BYPASS OF SHELBYVILLE FROM US-60W TO KY-55 N Milepoints: From: To: Scode: NEW ROUTE(O)	FUNDING SP	PHASE C Total	YEAR 2005	AMOUNT \$29,000,000 \$29,000,000
SIMPSON	2004 1996	03 _ 8.10 Parent No.: 03 _ 8.00	US-31W	2.200	US-31W SECTION 1: FROM 1260 FEET SOUTH OF TENNESSEE STATE LINE TO SOUTH OF I-65 INTERCHANGE. Milepoints: From:0 To: 1.981 Scone: MAJOR WIDENING(O)	FUNDING SP	PHASE C Total	YEAR 2007	AMOUNT \$7,000,000 \$9,826,000
SIMPSON	2002 2002	03 _ 8102.00 Parent No.: 03 _ 8102.00	KY-100		TURNING LANE ON KY-100 IN FRONT OF THE E. INDUSTRIAL PARK NEAR THE INTERSECTION OF KY-100 AND I-65. (02CCN) Milepoints: From:13 To: 13.3 Scode: SAFETY(P)	FUNDING SP SP	PHASE R C Total	YEAR 2005 2005	\$53,000 \$275,000 \$328,000
TRIGG	1996 1996	01 _ 180.52 Parent No.: 01 _ 180.52	US-68	5.180	CADIZ-AURORA; FR 100 METERS W OF THE TRACE TO W END OF BARKLEY BRIDGE Milepoints: From: 3.046 To: 8.284 Scode: MAJOR WIDENING(O)	FUNDING SP	PHASE C Total	YEAR 2008	AMOUNT \$25,600,000 \$27,250,000
TRIGG MARSHALL	1996 1996	01 . 180.53 Parent No.: 01 . 180.53	US-68	2.650	CADIZ-AURORA; FR AURORA TO 100 METERS W OF TRACE (EXCLUDES BRIDGE OVER KY LAKE, SEE ITEM NO. 1-180.70) Milepoints: From: 0 To: 3.046 Milepoints: From: 26.621 To: 28.085 Scode: MAJOR WIDENING(O)	FUNDING SP	PHASE C Total	YEAR 2005	AMOUNT \$13,700,000 \$13,700,000

THRU FY. FY -2004 2010

LENGTH DESCRIPTION COUNTY ITEM NO. & PARENT NO. ROUTE FUND-SCHEDULING INFORMATION US-60 4.300 PADLICAH-HENDERSON: UNION 02 _ 79.20 FUNDING PHASE YEAR AMOUNT RECONSTRUCT US60 FROM HENDERSON Parent No.: D 2005 \$2,000,000 SP WAVERLY BYPASS TO CORYDON . 79.00 02 R 2006 \$4,000,000 SP BYPASS. Milepoints: From: 23.231 To: 26.069 SP \mathbf{U} 2006 \$2,000,000 Milepoints: From: 0 To: 1.428 Total \$8,000,000 Scope: RECONSTRUCTION(O) KY-56 9.700 KY-56 FROM KY-109 AT THE FUNDING UNION . 310.01 PHASE YEAR AMOUNT 2000 02 ROCKS, EAST TO KY-130 WCL OF Parent No.: D 2005 \$1,500,000 MORGANFIELD, INCLUDING A 1996 02 . 310.00 BYPASS AROUND SPRING GROVE. Total \$1,500,000 Milepoints: From: 2.723 To: 12.415 Scope: MINOR WIDENING(O) KY-880 WARREN 2.800 LOVERS LANE, MAJOR WIDENING FUNDING PHASE AMOUNT 1996 03 290.01 YEAR FROM US-231 TO KY-234 Parent No.: \mathbf{C} 2005 \$10,000,000 SP Milepoints: From: 3.646 To: 6.426 1996 03 290.01 Total Scope: MAJOR WIDENING(O) \$10,000,000 .400 EXTEND BOWLING GREEN BYPASS WARREN FUNDING PHASE YEAR AMOUNT 1996 03 310.00 (KY 880) FR KY-185 TO 7TH AND Parent No.: \mathbf{C} 2005 \$5,500,000 COLLEGE ST INTERSECTION. . 310.00 1996 03 Total Milepoints: From: \$5,500,000 Scope: NEW ROUTE(O) KY-2158 3.400 WIDEN CUMBERLAND TRACE FUNDING WARREN PHASE YEAR AMOUNT 1998 03 _ 316.00 FROM US-231 TO CEMETERY ROAD Parent No.: SP \mathbf{C} 2006 \$8,500,000 (KY 234) "DESIGN BEING DONE 1998 03 . 316.00 Total UNDER 3-252,00" \$8,500,000 Milepoints: From:0 To: 3.441 Scope: MAJOR WIDENING(O) INSTALL PCC INLAY AT 9 FUNDING PHASE YEAR AMOUNT WARREN 2002 03 8110.00 INTERSECTIONS IN BOWLING Parent No.: 2005 \$200,000 C GREEN. (AS PER AGREEMENT, 2002 03 . 8110.00 KYTC WILL REIMBURSE THE CITY Total \$200,000 UP TO \$200,000 FOR THIS WORK) (03CCNFD04) Milepoints: From: Scope: SAFETY(P) RECONSTRUCT KY-90 TO ADD WAYNE 2000 08 . 109.00 KY-90 18,300 FUNDING PHASE YEAR AMOUNT PASSING LANES AT SELECTED PULASKI Parent No.: SP \mathbf{C} 2005 \$4,075,500 LOCATIONS BETWEEN . 109.00 MONTICELLO AND BURNSIDE. Total \$4,075,500 Milepoints: From: 11.034 To: 25.235 Milepoints: From: 0 To: 4.16 Scope: SAFETY(P) WIDEN WASHMAN LANE FROM WAYNE 2000 _ 110.00 FUNDING PHASE YEAR AMOUNT COLUMBIA AVENUE TO THE Parent No.: SP D 2005 \$100,000 BYPASS IN MONTICELLO. . 110.00 SP R 2006 \$300,000 Milepoints: From: SP U 2006 \$110,000 Scope: MINOR WIDENING(O) Total \$510,000 WHITLEY US-25W 5.200 WILLIAMSBURG TO GOLD BUG FUNDING PHASE YEAR AMOUNT 1998 11 _ 120.00 INTERCHANGE @ I-75; Parent No.: \$6,700,000 C 2005 SP CONSTRUCT 3-LANE SECTIONS 1998 11 . 120.00 WHERE NECESSARY TO RELIEVE Total \$6,700,000 CONGESTION (98CCR) AND INCLUDING 11-5001.00 & 11-5002.00 WHICH ARE BEING COMBINED INTO THIS PROJECT. Milepoints: From:11 Scope: RECONSTRUCTION(O) US-27 TO I-75 (SECTION 3): FROM WHITLEY KY-92 4.070 FUNDING PHASE YEAR AMOUNT 2000 11 279.10 THE MCCREARY COUNTY LINE E Parent No.: R 2005 \$1,900,000 SP TO CORNBREAD BRANCH, (PE. 261.01 SP U 2005 \$775,000 ENV & DE UNDER 8-261) SP \mathbf{C} 2006 \$17,750,000 Milepoints: From:0 Scope: RELOCATION(O) Total \$20,425,000


Page: 26 13 FEB 2004

COUNTY	ITEM N	O. & PARENT NO.	ROUTE	LENGTH	DESCRIPTION	FUND-SCHE	DULING IN	FORMATION	
WHITLEY	2000 1996	11 . 279.20 Parent No.: 08 . 261.10	KY-92	6.600	US-27 TO 1-75 (SECTION 4); FROM CORNBREAD BRANCH NEAR OLD JELLICO ROAD E TO 1-75 (PRIORITY SECTION). (PE, ENV & DE UNDER 8-261) Milepoints: From:4.4 To:11 Scope: RELOCATION(O)	FUNDING SP	PHASE C Tota	YEAR 2005	AMOUNT \$28,600,000 \$28,600,000
WHITLEY	1998 1998	11 _ 5007.00 Parent No.: 11 _ 5007.00	US-25W	.100	CORRECT ROCKFALL HAZARD @ MP 2.7 TO 2.8 Milepoints: From: 2.7 To: 2.8 Scode: ROCKFALL MITIGTN(P)	FUNDING SP	PHASE D Tota	YEAR 2006	\$50,000 \$50,000
WOLFE	2002 2002	10 _ 8102.00 Parent No.: 10 _ 8102.00	KY-191	4.000	HILL AND CURVE CORRECTION ON KY-191 BETWEEN HAZEL GREEN AND KY-205. (02CCN) Milepoints: From:10.256 To: 14.298 Scode: SAFETY(P)	FUNDING SP	PHASE D Tota	YEAR 2005	\$250,000 \$250,000
WOODFORD	1998 1998	07 _ 5005.00 Parent No.: 07 _ 5005.00	KY-1964	.480	CORRECT ROCKFALL HAZARD @ MP 16.2 TO MP 16.68. (2000BOP) Milepoints: From:16.2 To: 16.68 Scope: ROCKFALL MITIGTN(P)	FUNDING SP	PHASE C Tota	YEAR 2005	\$1,500,000 \$1,500,000

KEY TO INTERPRETING THE INFORMATION PRESENTED FOR RECOMMENDED FY 2005 - FY 2010 SIX-YEAR HIGHWAY PLAN PROJECTS

EXAMPLE:

FISCAL YEAR IN WHICH PHASE ACTIVITY SHOULD COMMENCE. FOR EXAMPLE, FY-2005 BEGINS JULY 1, 2004, AND ENDS JUNE 30, 2005, FOR <u>STATE</u> PROJECTS. FOR <u>FEDERAL-AID</u> PROJECTS, FY 2005 BEGINS OCTOBER 1, 2004, AND ENDS SEPTEMBER 30, 2005.



TYPE OF FUNDS TO BE UTILIZED FOR THE PROJECT, ABBREVIATED AS FOLLOWS:

APD	 FED. APPALACHIAN DEVELOPMENT	NH	 FED. NAT. HIGHWAY SYSTEM
BP	 STATE BOND PROGRAM	RRP	 FED. SAFETY - RAILROAD PROTECTION
BRO	 FED. BR. REPLACEMENT ON FEDERAL SYSTEM	RRS	 FED. SAFETY - RAILROAD SEPARATION
BRX	 FED BR. REPLACEMENT ON OR OFF SYSTEM	SC	 STATE CONTINGENCY
BRZ	 FED. BR. REPLACEMENT OFF FED. SYSTEM	SHN	 FED. SURF. TRANSP.; HENDERSON
CM	 FED. CONGESTION MITIGATION	SLO	 FED. SURF. TRANSP.; LOUISVILLE
FH	 FED. FOREST HIGHWAY	SLX	 FED. SURF. TRANSP.; LEXINGTON
HES	 FED. SAFETY - HAZARD ELIMINATION	SNK	 FED. SURF. TRANSP.; N. KY.
HPP	 HIGH PRIORITY PROJECTS	SP	 STATE PROJECT
IM	 FEDERAL INTERSTATE MAINT.	STP	 FED. SURF. TRANSP.; ANY AREA
KYD	 KY FEDERAL DEMONSTRATION	TE	FED. TRANSP. ENHANCEMENT

Page:

13 FEB 2004

2004 THRU FY - 2010 FY -

				GT TO 1 TO				
ZVARIOUS	2002 1998	11 _ 5008.00 Parent No.: 99 _ 5004.00	-	CLEAN ROCKFALL BENCHES ON VARIOUS ROUTES IN VARIOUS COUNTIES IN D-11. (WORK TO BE COMPLETED USING PRICE CONTRACTS) (2002BOPC)	FUNDING SP	PHASE C Total	YEAR 2005	\$100,000 \$100,000
				Milepoints: From: To: Scope: LANDSLIDE REPAIR(P)				
ZVARIOUS	2000	00 153.05	_	FUNDS SET ASIDE FOR STREAM	FUNDING	PHASE	YEAR	AMOUNT
LVARIOUS	2000	99 _ 152.05 Parent No.:		BANKING, WETLAND BANKING	SP	C	2005	\$500,00
	2000	99 . 152.05		AND OTHER ENVIRONMENTAL ENHANCEMENT OPPORTUNITIES ASSOCIATED WITH HIGHWAY PROJECT DEVELOPMENT.	<i>5</i> 2	Total	2000	\$500,000
				Milepoints: From: To: Scope: ENVIRO MITIGATION(P)				
ZVARIOUS	2000	99 _ 152.06		FUNDS SET ASIDE FOR STREAM	FUNDING	PHASE	YEAR	AMOUNT
		Parent No.:		BANKING, WETLAND BANKING	SP	С	2006	\$500,000
	2000	99 _ 152.06		AND OTHER ENVIRONMENTAL ENHANCEMENT OPPORTUNITIES ASSOCIATED WITH HIGHWAY PROJECT DEVELOPMENT.		Total		\$500,000
				Milepoints: From: To: Scope: ENVIRO MITIGATION(P)				
ZVARIOUS	1998	99 _ 235.70	-	ENVIRONMENTAL SITE	FUNDING	PHASE	YEAR	AMOUNT
ZVIMOCS	1556	Parent No.:		INVESTIGATIONS AND CLEANUPS	SP	C	2005	\$200,00
	1998	99 _ 235.70		ALONG HIGHWAYS RIGHT OF WAY.	52	Total	2000	\$200,000
				Milepoints: From: To: Scope: ENVIRO MITIGATION(P)				
ZVARIOUS	2000	99 _ 235.71	-	ENVIRONMENTAL SITE	FUNDING	PHASE	YEAR	AMOUNT
21.111000	2000	Parent No.:		INVESTIGATIONS AND CLEANUPS	SP	С	2005	\$200,00
	2000	99 _ 235.71		ALONG HIGHWAYS RIGHT OF WAY.		Total		\$200,000
				Milepoints: From: To: Scope: ENVIRO MITIGATION(P)				
ZVARIOUS	2000	99 _ 235.72 Parent No.:	-	ENVIRONMENTAL SITE INVESTIGATIONS AND CLEANUPS	FUNDING	PHASE	YEAR	AMOUNT
	2000	99 <u>235.72</u>		ALONG HIGHWAYS RIGHT OF WAY.	SP	C Total	2006	\$200,000 \$200,000
				Milepoints: From: To:				Ψ200,000
				Scope: ENVIRO MITIGATION(P)				
ZVARIOUS	2004	99 _ 253.03	-	STATEWIDE ROADWAY SIGN AND	FUNDING	PHASE	YEAR	AMOUNT
		Parent No.:		SIGN SUPPORT REHABILITATION.	SP	С	2005	\$1,000,00
	2004	99 _ 253.03		Milepoints: From: To: Scope: SIGN SUPPORTS(P)		Total		\$1,000,000
ZVARIOUS	2000	99 _ 259.02	-	STATEWIDE INTERCHANGE	FUNDING	PHASE	YEAR	AMOUNT
	-000	Parent No.:		LIGHTING ACTIVITY.	SP	C	2005	\$500,00
	2000	99 _ 259.02		Milepoints: From: To:		Total		\$500,000
				Scope: LIGHTING(P)				
ZVARIOUS	2000	99 _ 278.11	-	STATEWIDE PARKWAYS AND	FUNDING	PHASE	YEAR	AMOUNT
	2000	Parent No.:		PRIMARY REHABILITATION.	SP	C	2005	\$5,000,00
	2000	99 _ 278.11		Milepoints: From: To: Scone: PAVEMENT REHAB-PRK(P)		Total		\$5,000,000
ZVADIOUS	4000	00 200 - 2		STATEWIDE PARKWAYS AND	FINDSIC	DUACE	VEAD	ARGUINE
ZVARIOUS	2000	99 _ 278.12 Parent No.:	-	PRIMARY REHABILITATION.	FUNDING SP	PHASE C	YEAR 2006	\$5,000,00
	2000	99 _ 278.12		Milepoints: From: To:	~-	Total		\$5,000,000
				Scope: PAVEMENT REHAB-PRK(P)				

Page: 2 13 FEB 2004

COUNTY	ITEM NO	O. & PARENT NO.	ROUTE	LENGTH	DESCRIPTION	FUND-SCHEI	OULING INFO	RMATION	
ZVARIOUS	1998 1998	99 ₋ 335.00 Parent No.: 99 ₋ 335.00	-		STATEWIDE COUNTY BRIDGE REPLACEMENT PROGRAM (BRIDGES < 150' IN LENGTH). Milepoints: From: To: Scode: BRIDGE REPLACEMENT(P)	FUNDING SP	PHASE C Total	YEAR 2005	AMOUNT \$2,000,000 \$2,000,000
ZVARIOUS	1998 1998	99 _ 339.00 Parent No.: 99 _ 339.00	-		STATEWIDE HIGHWAY PROJECT PLANNING ACTIVITIES (INTERMEDIATE PLANNING) Milepoints: From: To: Scode: STRATGIC CORR STDY(O)	FUNDING SP	PHASE D Total	YEAR 2005	AMOUNT \$500,000 \$500,000
ZVARIOUS	2000 2000	99 . 339.01 Parent No.: 99 . 339.01	-		STATEWIDE HIGHWAY PROJECT PLANNING ACTIVITIES (INTERMEDIATE PLANNING). Milepoints: From: To: Scode: STRATGIC CORR STDY(O)	FUNDING SP	PHASE D Total	YEAR 2005	AMOUNT \$500,000 \$500,000
ZVARIOUS	2000 2000	99 _ 339.02 Parent No.: 99 _ 339.02	-		STATEWIDE HIGHWAY PROJECT PLANNING ACTIVITIES (INTERMEDIATE PLANNING) Milepoints: From: To: Scope: STRATGIC CORR STDY(O)	FUNDING SP	PHASE D Total	YEAR 2006	AMOUNT \$500,000 \$500,000
ZVARIOUS	1998 1998	99 _ 341.00 Parent No.: 99 _ 341.00	-		URBAN TRANSPORTATION STUDIES FOR AREAS WITH 5,000 TO 50,000 POPULATION Milepoints: From: To: Scope: SMALL URB STDY UPD(O)	FUNDING SP	PHASE D Total	YEAR 2005	AMOUNT \$400,000 \$400,000
ZVARIOUS	2000 2000	99 _ 341.01 Parent No.: 99 _ 341.01	-		URBAN TRANSPORTATION STUDIES FOR AREAS WITH 5,000 TO 50,000 POPULATION. Milepoints: From: To: Scope: SMALL URB STDY UPD(O)	FUNDING SP	PHASE D Total	YEAR 2005	AMOUNT \$400,000 \$400,000
ZVARIOUS	2000 2000	99 _ 341.02 Parent No.: 99 _ 341.02	-		URBAN TRANSPORTATION STUDIES FOR AREAS WITH 5,000 TO 50,000 POPULATION Milepoints: From: To: Scope: SMALL URB STDY UPD(O)	FUNDING SP	PHASE D Total	YEAR 2006	AMOUNT \$400,000 \$400,000
ZVARIOUS	1998 1998	99 ₋ 357.05 Parent No.: 99 ₋ 357.00	-		RESCOPE PROJECTS SCHEDULED FOR DESIGN IN THE "OUT YEARS" OF THE SIX YEAR PLAN Milepoints: From: To: Scope: SCOPING STUDY(O)	FUNDING SP	PHASE D Total	YEAR 2005	AMOUNT \$200,000 \$200,000
ZVARIOUS	2000 2000	99 _ 357.06 Parent No.: 99 _ 357.06	-		RESCOPE PROJECTS SCHEDULED FOR DESIGN IN THE "OUT YEARS" OF THE SIX YEAR PLAN Milepoints: From: To: Scope: SCOPING STUDY(O)	FUNDING SP	PHASE D Total	YEAR 2005	AMOUNT \$200,000 \$200,000
ZVARIOUS	2000 2000	99 _ 357.07 Parent No.: 99 _ 357.07	-		RESCOPE PROJECTS SCHEDULED FOR DESIGN IN THE "OUT YEARS" OF THE SIX YEAR PLAN Milepoints: From: To: Scope: SCOPING STUDY(O)	FUNDING SP	PHASE D Total	YEAR 2006	AMOUNT \$200,000 \$200,000
ZVARIOUS	1998 1998	99 _ 1065.00 Parent No.: 99 _ 1065.00	-		"SPECIALIZED CONTRACTS" Milepoints: From: To: Scone: DESIGN ENGINEERING(O)	FUNDING SP	PHASE C Total	YEAR 2005	AMOUNT \$950,000 \$950,000
ZVARIOUS	2000 2000	99 . 1065.01 Parent No.: 99 . 1065.01			"SPECIALIZED CONTRACTS" Milepoints: From: To: Scope: DESIGN ENGINEERING(O)	FUNDING SP	PHASE C Total	YEAR 2005	AMOUNT \$450,000 \$450,000


Page: 3 13 FEB 2004

COUNTY	ITEM NO. & PARENT NO.	ROUTE	LENGTH	DESCRIPTION	FUND-SCHEDULING INFORMATION			
ZVARIOUS	2000 99 _ 1065.02	-		"SPECIALIZED CONTRACTS"	FUNDING	PHASE	YEAR	AMOUNT
	Parent No.:			Milepoints: From: To:	SP	С	2006	\$950,000
	2000 99 _ 1065.02			Scone: DESIGN ENGINEERING(O)		Tota	ıl	\$950,000

KEY TO INTERPRETING THE INFORMATION PRESENTED FOR RECOMMENDED FY 2005 - FY 2010 SIX-YEAR HIGHWAY PLAN PROJECTS

EXAMPLE:

FISCAL YEAR IN WHICH PHASE ACTIVITY SHOULD COMMENCE. FOR EXAMPLE, FY-2005 BEGINS JULY 1, 2004, AND ENDS JUNE 30, 2005, FOR <u>STATE</u> PROJECTS. FOR <u>FEDERAL-AID</u> PROJECTS, FY 2005 BEGINS OCTOBER 1, 2004, AND ENDS SEPTEMBER 30, 2005.



TYPE OF FUNDS TO BE UTILIZED FOR THE PROJECT, ABBREVIATED AS FOLLOWS:

APD	 FED. APPALACHIAN DEVELOPMENT	NH	 FED. NAT. HIGHWAY SYSTEM
BP	 STATE BOND PROGRAM	RRP	 FED. SAFETY - RAILROAD PROTECTION
BRO	 FED. BR. REPLACEMENT ON FEDERAL SYSTEM	RRS	 FED. SAFETY - RAILROAD SEPARATION
BRX	 FED BR. REPLACEMENT ON OR OFF SYSTEM	SC	 STATE CONTINGENCY
BRZ	 FED. BR. REPLACEMENT OFF FED. SYSTEM	SHN	 FED. SURF. TRANSP.; HENDERSON
CM	 FED. CONGESTION MITIGATION	SLO	 FED. SURF. TRANSP.; LOUISVILLE
FH	 FED. FOREST HIGHWAY	SLX	 FED. SURF. TRANSP.; LEXINGTON
HES	 FED. SAFETY - HAZARD ELIMINATION	SNK	 FED. SURF. TRANSP.; N. KY.
HPP	 HIGH PRIORITY PROJECTS	SP	 STATE PROJECT
IM	 FEDERAL INTERSTATE MAINT.	STP	 FED. SURF. TRANSP.; ANY AREA
KYD	 KY FEDERAL DEMONSTRATION	TE	FED. TRANSP. ENHANCEMENT

COUNTY	ITEM N	O. & PARENT NO.	ROUTE	LENGTH	DESCRIPTION	FUND-SCHEI	OULING INFO	DRMATION	
ZVARIOUS	1998 1996	99 _ 24.00 Parent No.: 99 _ 299.00	I-64		POWER WASH AND PAINT ALL STEEL BRIDGES AND STEEL BEARINGS ON 1-64 EAST OF 1-65 IN JEFFERSON COUNTY AND WEST OF 1-75 IN FAYETTE COUNTY. (2002BOPP)	FUNDING IM	PHASE C Total	YEAR 2005	AMOUNT \$2,900,000 \$2,900,000
					Milepoints: From: To: Scope: BRIDGE PAINTING(P)				
ZVARIOUS	1998 1998	99 _ 42.00 Parent No.: 99 _ 42.00	-		POWER WASH AND PAINT ALL STEEL BRIDGES AND STEEL BEARINGS ON I-275 Milepoints: From: To: Scode: BRIDGE PAINTING(P)	FUNDING IM	PHASE C Total	YEAR 2005	AMOUNT \$3,500,000 \$3,500,000
ZVARIOUS	2000 2000	99 _ 53.00 Parent No.: 99 _ 53.00	1-75		POWERWASH AND PAINT ALL STEEL BRIDGES AND STEEL BEARINGS ON 1-75 FROM 1-64 IN FAYETTE CO TO 1-275 IN BOONE CO Milepoints: From: To: Scode: BRIDGE PAINTING(P)	FUNDING IM	PHASE C Total	YEAR 2007	AMOUNT \$3,500,000 \$3,500,000
ZVARIOUS	2000 2000	99 _ 65.03 Parent No.: 99 _ 65.03	-		BRIDGE DECK OVERLAYS ON VARIOUS BRIDGES ON THE INTERSTATE HIGHWAY SYSTEM. Milepoints: From: To: Scope: BRIDGE REHAB(P)	FUNDING IM	PHASE C Total	YEAR 2004	AMOUNT \$3,500,000 \$3,500,000
ZVARIOUS	2000 2000	99 _ 65.04 Parent No.: 99 _ 65.04	-		BRIDGE DECK OVERLAYS ON VARIOUS BRIDGES ON THE INTERSTATE HIGHWAY SYSTEM. Milepoints: From: To: Scope: BRIDGE REHAB(P)	FUNDING IM	PHASE C Total	YEAR 2005	AMOUNT \$3,500,000 \$3,500,000
ZVARIOUS	2000 2000	99 _ 65.05 Parent No.: 99 _ 65.05	-		BRIDGE DECK OVERLAYS ON VARIOUS BRIDGES ON THE INTERSTATE HIGHWAY SYSTEM. Milepoints: From: To:	FUNDING IM	PHASE C Total	YEAR 2006	AMOUNT \$3,500,000 \$3,500,000
ZVARIOUS	2004	99 _ 65.06 Parent No.: 99 _ 65.06	-		Scope: BRIDGE REHAB(P) BRIDGE DECK OVERLAYS ON VARIOUS BRIDGES ON THE INTERSTATE HIGHWAY SYSTEM. Milepoints: From: To:	FUNDING IM	PHASE C Total	YEAR 2007	AMOUNT \$3,500,000 \$3,500,000
ZVARIOUS	2004	99 - 65.07 Parent No.: 99 - 65.07	-		Scope: BRIDGE REHAB(P) BRIDGE DECK OVERLAYS ON VARIOUS BRIDGES ON THE INTERSTATE HIGHWAY SYSTEM.	FUNDING IM	PHASE C Total	YEAR 2008	AMOUNT \$3,500,000 \$3,500,000
ZVARIOUS	2004	99 - 65.08 Parent No.: 99 - 65.08	-		Milepoints: From: To: Scope: BRIDGE REHAB(P) BRIDGE DECK OVERLAYS ON VARIOUS BRIDGES ON THE INTERSTATE HIGHWAY SYSTEM.	FUNDING IM	PHASE C Total	YEAR 2009	AMOUNT \$3,500,000 \$3,500,000
ZVARIOUS	2004 2004	99 ₋ 65.09 Parent No.: 99 ₋ 65.09	-		Milepoints: From: To: Scope: BRIDGE REHAB(P) BRIDGE DECK OVERLAYS ON VARIOUS BRIDGES ON THE INTERSTATE HIGHWAY SYSTEM. Milepoints: From: To:	FUNDING IM	PHASE C Total	YEAR 2010	AMOUNT \$3,500,000 \$3,500,000
ZVARIOUS	2004	99 _ 66.00 Parent No.: 99 _ 66.00	-		Scope: BRIDGE REHAB(P) 'TTS' ACTIVITIES ON VARIOUS NHS ROUTES IN KENTUCKY. Milepoints: From: To: Scope: ITS(P)	FUNDING NH	PHASE C Total	YEAR 2005	AMOUNT \$3,000,000 \$3,000,000

FY - 2004 THRU FY - 20

ROUTE DESCRIPTION FUND-SCHEDULING INFORMATION COUNTY ITEM NO. & PARENT NO. LENGTH 'ITS' ACTIVITIES ON VARIOUS NHS ZVARIOUS FUNDING PHASE AMOUNT 2004 99 66.01 YEAR ROUTES IN KENTUCKY. Parent No.: NH 2006 \$3,000,000 \mathbf{C} 2004 99 66.01 _ Milepoints: From: Total \$3,000,000 Scope: ITS(P) 'ITS' ACTIVITIES ON VARIOUS NHS ZVARIOUS FUNDING PHASE YEAR AMOUNT 2004 99 . 66.02 ROUTES IN KENTUCKY. Parent No.: NH C 2007 \$4,000,000 2004 99 . 66.02 Milepoints: From: To: Total \$4,000,000 Scope: ITS(P) ZVARIOUS 'ITS' ACTIVITIES ON VARIOUS NHS FUNDING PHASE AMOUNT 2004 99 YEAR 66.03 ROUTES IN KENTUCKY. Parent No.: NH \mathbf{c} 2008 \$5,000,000 2004 99 66.03 Milepoints: From: Total \$5,000,000 Scope: ITS(P) 'ITS' ACTIVITIES ON VARIOUS NHS ZVARIOUS 2004 99 . 66.04 FUNDING PHASE YEAR AMOUNT ROUTES IN KENTUCKY. Parent No.: NH C 2009 \$6,000,000 2004 66.04 Milepoints: From: To: Total \$6,000,000 Scope: ITS(P) 'ITS' ACTIVITIES ON VARIOUS NHS FUNDING PHASE YEAR AMOUNT ZVARIOUS 2004 99 66.05 ROUTES IN KENTUCKY. Parent No.: NH C 2010 \$7,000,000 2004 99 66.05 Milepoints: From: Total \$7,000,000 Scope: ITS(P) STATEWIDE TRANSPORTATION ZVARIOUS FUNDING PHASE YEAR AMOUNT 1998 99 . 195.06 ENHANCEMENT (98CCR) Parent No.: TE C 2004 \$6,400,000 1998 99 . 195.06 Milepoints: From: Total \$6,400,000 Scone: TRANSP ENHANCEMENT(P) ZVARIOUS STATEWIDE TRANSPORTATION FUNDING PHASE YEAR AMOUNT 2000 99 . 195.07 ENHANCEMENT (98CCR) Parent No.: \$15,000,000 TE C 2005 . 195.07 2000 99 Milepoints: From: Total \$15,000,000 Scope: TRANSP ENHANCEMENT(P) STATEWIDE TRANSPORTATION FUNDING ZVARIOUS 195.08 PHASE YEAR AMOUNT ENHANCEMENT (98CCR) Parent No.: \mathbf{c} 2006 \$15,900,000 . 195.08 2000 Milepoints: From: Total \$15,900,000 Scope: TRANSP ENHANCEMENT(P) STATEWIDE TRANSPORTATION FUNDING PHASE YEAR AMOUNT ZVARIOUS 2002 99 195.09 ENHANCEMENT (98CCR) Parent No.: TE C 2007 \$15,900,000 . 195.09 2002 99 Milepoints: From: Total \$15,900,000 Scode: TRANSP ENHANCEMENT(P) ZVARIOUS STATEWIDE TRANSPORTATION FUNDING PHASE YEAR AMOUNT 2002 99 _ 195.10 ENHANCEMENT (98CCR) Parent No.: TE C 2008 \$15,900,000 . 195.10 2002 99 Milepoints: From: Total \$15,900,000 Scope: TRANSP ENHANCEMENT(P) ZVARIOUS . 195.11 STATEWIDE TRANSPORTATION FUNDING PHASE YEAR AMOUNT ENHANCEMENT (98CCR) Parent No.: TE C 2009 \$15,900,000 2004 . 195.11 Milepoints: From: Total \$15,900,000 Scope: TRANSP ENHANCEMENT(P) STATEWIDE TRANSPORTATION ZVARIOUS 2004 99 . 195.12 FUNDING PHASE YEAR AMOUNT ENHANCEMENT (98CCR) Parent No.: TE C 2010 \$15,900,000 2004 . 195.12 Milepoints: From: Total \$15,900,000 Scope: TRANSP ENHANCEMENT(P) NON-ATTAINMENT AREAS FUNDING PHASE YEAR AMOUNT ZVARIOUS 1998 99 219.04 STATEWIDE CMAQ FUNDED Parent No.: CM C 2004 \$2,100,000 PROJECTS 1998 99 . 219.04 Total \$2,100,000 Milepoints: From: Scope: CONGESTION MITIGTN(O)

Page: 3 13 FEB 2004

ZVARIOUS	ITEM NO	O. & PARENT NO.	ROUTE	LENGTH	DESCRIPTION	FUND-SCHEDULING INFORMATION	
	2000	99 _ 219.05 Parent No.:	-		NON-ATTAINMENT AREAS STATEWIDE CMAQ FUNDED	FUNDING PHASE YEAR CM C 2005	AMOUNT \$7,550,000
	2000	99 . 219.05			PROJECTS	Total	
					Milepoints: From: To:	1 otai	\$7,550,000
					Scone: CONGESTION MITIGTN(O)		
ZVARIOUS	2000	99 _ 219.06			NON-ATTAINMENT AREAS	FUNDING PHASE YEAR	AMOUNT
	2000	Parent No.:			STATEWIDE CMAQ FUNDED	CM C 2006	\$12,500,000
	2000	99 . 219.06			PROJECTS	Total	
					Milepoints: From: To:	1041	\$12,500,000
					Scope: CONGESTION MITIGTN(O)		
ZVARIOUS	2002	99 _ 219.07	-		NON-ATTAINMENT AREAS	FUNDING PHASE YEAR	AMOUNT
		Parent No.:			STATEWIDE CMAQ FUNDED	CM C 2007	\$17,600,000
	2002	99 . 219.07			PROJECTS	Total	\$17,600,000
					Milepoints: From: To:		\$17,000,000
					Scone: CONGESTION MITIGTN(O)		
ZVARIOUS	2002	99 _ 219.08			NON-ATTAINMENT AREAS	FUNDING PHASE YEAR	AMOUNT
		Parent No.:			STATEWIDE CMAQ FUNDED	CM C 2008	\$17,600,000
	2002	99 . 219.08			PROJECTS	Total	\$17,600,000
					Milepoints: From: To:		φ17,000,000
					Scope: CONGESTION MITIGTN(O)		
ZVARIOUS	2004	99 _ 219.09	-		NON-ATTAINMENT AREAS	FUNDING PHASE YEAR	AMOUNT
		Parent No.:			STATEWIDE CMAQ FUNDED	CM C 2009	\$17,600,000
	2004	99 . 219.09			PROJECTS	Total	\$17,600,000
					Milepoints: From: To:	1000	\$17,000,000
					Scope: CONGESTION MITIGTN(O)		
ZVARIOUS	2004	99 _ 219.10	-		NON-ATTAINMENT AREAS	FUNDING PHASE YEAR	AMOUNT
		Parent No.:			STATEWIDE CMAQ FUNDED	CM C 2010	\$17,600,000
	2004	99 . 219.10			PROJECTS	Total	\$17,600,000
					Milepoints: From: To: Scope: CONGESTION MITIGTN(O)		, ,,
ZVARIOUS	2004	99 _ 224.00	-		STATEWIDE PRIMARY PAVEMENT REHABILITATION.	FUNDING PHASE YEAR	AMOUNT
	2004	Parent No.: 99 _ 224.00				STP C 2005	\$10,000,000
	2004	99 . 224.00			Milepoints: From: To:	Total	\$10,000,000
					Scope: PAVEMENT REHAB-PRI(P)		
ZVARIOUS	2004	99 _ 224.01	-		STATEWIDE PRIMARY PAVEMENT	FUNDING PHASE YEAR	AMOUNT
		Parent No.:			REHABILITATION.	STP C 2006	\$10,000,000
	2004	99 . 224.01			Milepoints: From: To:	Total	\$10,000,000
					Scope: PAVEMENT REHAB-PRI(P)		
ZVARIOUS	2004	99 _ 224.02	-		STATEWIDE PRIMARY PAVEMENT	FUNDING PHASE YEAR	AMOUNT
		Parent No.:			REHABILITATION.	STP C 2007	\$10,000,000
	2004	99 . 224.02			Milepoints: From: To:	Total	\$10,000,000
					Scope: PAVEMENT REHAB-PRI(P)		ψ10,000,000
ZVARIOUS	2004	00 224.02	-		STATEWIDE PRIMARY PAVEMENT	FUNDING PHASE YEAR	AMOUNT
LIAMOUS	2004	99 _ 224.03 Parent No.:			REHABILITATION.		\$10,000,000
	2004	99 . 224.03			Milepoints: From: To:		
					Scope: PAVEMENT REHAB-PRI(P)	Total	\$10,000,000
					CTATEWINE DDIMARK DATES AND A	ELINDING DILAGE VEAD	AMOUNT
ZWA DIOYES		99 _ 224.04	•		STATEWIDE PRIMARY PAVEMENT REHABILITATION.	FUNDING PHASE YEAR	\$10,000,000
ZVARIOUS	2004	Parent No ·				STP C 2009	\$10,000,000
ZVARIOUS	2004	Parent No.: 99 _ 224.04			Milepoints: From: To:	TD - 4-1	A
ZVARIOUS					Milepoints: From: To: Scope: PAVEMENT REHAB-PRI(P)	Total	\$10,000,000
	2004	99 _ 224.04			Scope: PAVEMENT REHAB-PRI(P)		
ZVARIOUS ZVARIOUS		99 _ 224.04	-		•	FUNDING PHASE YEAR	AMOUNT
	2004	99 _ 224.04	-		Scope: PAVEMENT REHAB-PRI(P) STATEWIDE PRIMARY PAVEMENT		

Page: 4

13 FEB 2004

COUNTY	ITEM NO	O. & PARENT NO.	ROUTE	LENGTH	DESCRIPTION	FUND-SCHE	DULING INFO	DKMATION	
ZVARIOUS	2002	99 _ 243.03	-		STATEWIDE PAVEMENT MARKER	FUNDING	PHASE	YEAR	AMOUNT
	2002	Parent No.: 99 _ 243.03			PROGRAM (MARKERS AND STRIPING)	STP	C	2005	\$1,000,00
	2002	243.03			Milepoints: From: To:		Total		\$1,000,000
					Scone: PAVEMENT MARKERS(P)				
VARIOUS	2002	99 _ 243.04	-		STATEWIDE PAVEMENT MARKER	FUNDING	PHASE	YEAR	AMOUNT
		Parent No.:			PROGRAM (MARKERS AND STRIPING)	STP	С	2006	\$1,000,00
	2002	99 . 243.04					Total		\$1,000,000
					Milepoints: From: To: Scope: PAVEMENT MARKERS(P)				
ZVARIOUS	2004	99 _ 243.05	-		STATEWIDE PAVEMENT MARKER PROGRAM (MARKERS AND	FUNDING	PHASE	YEAR	AMOUNT
	2004	Parent No.: 99 _ 243.05			STRIPING)	STP	C	2007	\$1,000,00
					Milepoints: From: To:		Total		\$1,000,000
					Scode: PAVEMENT MARKERS(P)				
ZVARIOUS	2004	99 _ 243.06	-		STATEWIDE PAVEMENT MARKER	FUNDING	PHASE	YEAR	AMOUNT
	2004	Parent No.:			PROGRAM (MARKERS AND	STP	C	2008	\$1,000,00
	2004	99 _ 243.06			STRIPING)		Total		\$1,000,00
					Milepoints: From: To: Scope: PAVEMENT MARKERS(P)				
					Scope, TATEMENT WARRENS(F)				
ZVARIOUS	2004	99 _ 243.07	-		STATEWIDE PAVEMENT MARKER PROGRAM (MARKERS AND	FUNDING	PHASE	YEAR	AMOUN
	2004	Parent No.: 99 _ 243.07			STRIPING)	STP	C	2009	\$1,000,00
	2004	273.07			Milepoints: From: To:		Total		\$1,000,00
					Scope: PAVEMENT MARKERS(P)				
ZVARIOUS	2004	00 242.00	_		STATEWIDE PAVEMENT MARKER	FUNDING	PHASE	YEAR	AMOUNT
ZVARIOUS	2004	99 _ 243.08 Parent No.:			PROGRAM (MARKERS AND	STP	C	2010	\$1,000,00
	2004	99 . 243.08			STRIPING)	511	Total		\$1,000,000
					Milepoints: From: To:				+=,,
					Scope: PAVEMENT MARKERS(P)				
ZVARIOUS	2004	99 _ 243.09	-		STATEWIDE PAVEMENT MARKER	FUNDING	PHASE	YEAR	AMOUNT
	2004	Parent No.: 99 _ 243.09			PROGRAM (MARKERS AND STRIPING)	STP	C	2009	\$1,000,00
	2004	243.07			Milepoints: From: To:		Total		\$1,000,000
					Scope: PAVEMENT MARKERS(P)				
ZVARIOUS	2004	00 242.10	_		STATEWIDE PAVEMENT MARKER	FUNDING	PHASE	YEAR	AMOUNT
ZVAKIOUS	2004	99 _ 243.10 Parent No.:			PROGRAM (MARKERS AND	STP	C	2010	\$1,000,00
	2004	99 . 243.10			STRIPING)		Total		\$1,000,000
					Milepoints: From: To:				, ,,
					Scope: PAVEMENT MARKERS(P)				
ZVARIOUS	2002	99 _ 246.01	-		PAVEMENT MARKERS AND	FUNDING	PHASE	YEAR	AMOUNT
	2002	Parent No.: 99 _ 246.01			STRIPING FOR NATIONAL HIGHWAY SYSTEM ROUTES	NH	C	2006	\$1,000,00
	2002	. 240.01			Milepoints: From: To:		Total		\$1,000,000
					Scope: PAVEMENT MARKERS(P)				
ZVARIOUS	2002	00 246.02	_		PAVEMENT MARKERS AND	FUNDING	PHASE	YEAR	AMOUNT
LVARIOUS	2002	99 _ 246.02 Parent No.:			STRIPING FOR NATIONAL	NH	C	2007	\$1,000,00
	2002	99 . 246.02			HIGHWAY SYSTEM ROUTES		Total	===:	\$1,000,000
					Milepoints: From: To:				,000,000
					Scope: PAVEMENT MARKERS(P)				
ZVARIOUS	2004	99 _ 246.03	-		PAVEMENT MARKERS AND	FUNDING	PHASE	YEAR	AMOUNT
	2004	Parent No.: 99 . 246.03			STRIPING FOR NATIONAL HIGHWAY SYSTEM ROUTES	NH	С	2008	\$1,000,00
	2004	99 _ 246.03			Milepoints: From: To:		Total		\$1,000,000
					Scope: PAVEMENT MARKERS(P)				

Page: 5 13 FEB 2004

COUNTY	ITEM N	O. & PARENT NO.	ROUTE	LENGTH	DESCRIPTION	FUND-SCHEDU	LING INFO	RMATION	
ZVARIOUS	2004 2004	99 _ 246.04 Parent No.: 99 _ 246.04	٠		PAVEMENT MARKERS AND STRIPING FOR NATIONAL HIGHWAY SYSTEM ROUTES Milepoints: From: To: Scode: PAVEMENT MARKERS(P)	FUNDING NH	PHASE C Total	YEAR 2009	AMOUNT \$1,000,000 \$1,000,000
ZVARIOUS	2004 2004	99 - 246.05 Parent No.: 99 - 246.05			PAVEMENT MARKERS AND STRIPING FOR NATIONAL HIGHWAY SYSTEM ROUTES Milepoints: From: To: Scode: PAVEMENT MARKERS(P)	FUNDING NH	PHASE C Total	YEAR 2010	AMOUNT \$1,000,000 \$1,000,000
ZVARIOUS	2002 2002	99 _ 302.03 Parent No.: 99 _ 302.03	-		INSTALL TRAFFIC SIGNAL SYSTEMS TO RELIEVE TRAFFIC CONGESTION Milepoints: From: To: Scode: SIGNAL SYS IMPROVE(P)	FUNDING STP	PHASE C Total	YEAR 2005	AMOUNT \$1,000,000 \$1,000,000
ZVARIOUS	2002 2002	99 _ 302.04 Parent No.: 99 _ 302.04			INSTALL TRAFFIC SIGNAL SYSTEMS TO RELIEVE TRAFFIC CONGESTION Milepoints: From: To:	FUNDING STP	PHASE C Total	YEAR 2006	AMOUNT \$1,000,000 \$1,000,000
ZVARIOUS	2004 2004	99 _ 302.05 Parent No.: 99 _ 302.05			Scope: SIGNAL SYS IMPROVE(P) INSTALL TRAFFIC SIGNAL SYSTEMS TO RELIEVE TRAFFIC CONGESTION. Milepoints: From: To: Scope: SIGNAL SYS IMPROVE(P)	FUNDING STP	PHASE C Total	YEAR 2007	AMOUNT \$1,000,000 \$1,000,000
ZVARIOUS	2004 2004	99 _ 302.06 Parent No.: 99 _ 302.06	-		INSTALL TRAFFIC SIGNAL SYSTEMS TO RELIEVE TRAFFIC CONGESTION. Milepoints: From: To: Scope: SIGNAL SYS IMPROVE(P)	FUNDING STP	PHASE C Total	YEAR 2008	AMOUNT \$1,000,000 \$1,000,000
ZVARIOUS	2004 2004	99 _ 302.07 Parent No.: 99 _ 302.07	-		INSTALL TRAFFIC SIGNAL SYSTEMS IN URBAN AREAS TO RELIEVE TRAFFIC CONGESTION Milepoints: From: To: Scope: SIGNAL SYS IMPROVE(P)	FUNDING STP	PHASE C Total	YEAR 2009	AMOUNT \$1,000,000 \$1,000,000
ZVARIOUS	2004 2004	99 _ 302.08 Parent No.: 99 _ 302.08	-		INSTALL TRAFFIC SIGNAL SYSTEMS IN URBAN AREAS TO RELIEVE TRAFFIC CONGESTION Milepoints: From: To: Scope: SIGNAL SYS IMPROVE(P)	FUNDING STP	PHASE C Total	YEAR 2010	AMOUNT \$1,000,000 \$1,000,000
ZVARIOUS	1998 1998	99 _ 325.00 Parent No.: 99 _ 325.00	-		IN DEPTH INSPECTION OF OHIO RIVER BRIDGES Milepoints: From: To: Scope: BRIDGE INSPECTION(P)	FUNDING BRO	PHASE C Total	YEAR 2004	\$500,000 \$500,000
ZVARIOUS	1998 1998	99 . 327.00 Parent No.: 99 . 327.00	-		STATEWIDE BRIDGE INSPECTION Milepoints: From: To: Scope: BRIDGE INSPECTION(P)	FUNDING BRO	PHASE C Total	YEAR 2004	\$2,050,000 \$2,050,000
ZVARIOUS	2000 2000	99 _ 327.01 Parent No.: 99 _ 327.01			STATEWIDE BRIDGE INSPECTION Milepoints: From: To: Scode: BRIDGE INSPECTION(P)	FUNDING BRO	PHASE C Total	YEAR 2005	\$2,100,000 \$2,100,000
ZVARIOUS	2000 2000	99 _ 327.02 Parent No.: 99 _ 327.02	-		STATEWIDE BRIDGE INSPECTION Milepoints: From: To: Scode: BRIDGE INSPECTION(P)	FUNDING BRO	PHASE C Total	YEAR 2006	AMOUNT \$2,200,000 \$2,200,000

COUNTY	ITEM N	O. & PARENT NO.	ROUTE	LENGTH	DESCRIPTION	FUND-SCHEDULING INFORMATION	
ZVARIOUS	2002	99 _ 327.03	-		STATEWIDE BRIDGE INSPECTION	FUNDING PHASE YEAR	AMOUNT
		Parent No.:			Milepoints: From: To:	BRO C 2007	\$2,200,000
	2002	99 _ 327.03			Scope: BRIDGE INSPECTION(P)	Total	\$2,200,000
ZVARIOUS	2002	99 - 327.04	_		STATEWIDE BRIDGE INSPECTION	FUNDING PHASE YEAR	AMOUNT
ZVARIOUS	2002	99 . 327.04 Parent No.:				BRO C 2008	\$2,300,000
	2002	99 . 327.04			Milepoints: From: To:	Total	
					Scope: BRIDGE INSPECTION(P)	10tai	\$2,300,000
ZVARIOUS	2004	99 _ 327.05	-		STATEWIDE BRIDGE INSPECTION	FUNDING PHASE YEAR	AMOUNT
	2004	Parent No.: 99 _ 327.05			Milepoints: From: To:	BRO C 2009	\$2,300,000
	2004	327.03			Scone: BRIDGE INSPECTION(P)	Total	\$2,300,000
ZVARIOUS	2004	99 _ 327.06	-		STATEWIDE BRIDGE INSPECTION	FUNDING PHASE YEAR	AMOUNT
		Parent No.:			Milepoints: From: To:	BRO C 2010	\$2,300,000
	2004	99 _ 327.06			Scope: BRIDGE INSPECTION(P)	Total	\$2,300,000
					Scoper Bank GET (1)		1-,- ,,
ZVARIOUS	1998	99 _ 333.00	-		STATEWIDE FOREST HIGHWAY FUNDS	FUNDING PHASE YEAR	AMOUNT
	1998	Parent No.: 99 _ 333.00				FH C 2004	\$470,000
	1770	333.00			Milepoints: From: To: Scope: FOREST HIGHWAY(P)	Total	\$470,000
					Score. POREST III GII WAT(I)		
ZVARIOUS	2000	99 _ 333.01	-		STATEWIDE FOREST HIGHWAY	FUNDING PHASE YEAR	AMOUNT
	2000	Parent No.:			FUNDS	FH C 2005	\$1,300,000
	2000	99 . 333.01			Milepoints: From: To:	Total	\$1,300,000
					Scone: FOREST HIGHWAY(P)		
ZVARIOUS	2000	99 _ 333.02	-		STATEWIDE FOREST HIGHWAY	FUNDING PHASE YEAR	AMOUNT
		Parent No.:			FUNDS	FH C 2006	\$1,300,000
	2000	99 . 333.02			Milepoints: From: To:	Total	\$1,300,000
					Scone: FOREST HIGHWAY(P)		
ZVARIOUS	2002	99 _ 333.03	-		STATEWIDE FOREST HIGHWAY	FUNDING PHASE YEAR	AMOUNT
		Parent No.:			FUNDS	FH C 2007	\$1,300,000
	2002	99 _ 333.03			Milepoints: From: To:	Total	\$1,300,000
					Scone: FOREST HIGHWAY(P)		
ZVARIOUS	2002	99 _ 333.04	-		STATEWIDE FOREST HIGHWAY	FUNDING PHASE YEAR	AMOUNT
		Parent No.:			FUNDS	FH C 2008	\$1,300,000
	2002	99 _ 333.04			Milepoints: From: To:	Total	\$1,300,000
					Scope: FOREST HIGHWAY(P)		
ZVARIOUS	2004	99 _ 333.05	-		STATEWIDE FOREST HIGHWAY	FUNDING PHASE YEAR	AMOUNT
		Parent No.:			FUNDS	FH C 2009	\$1,300,000
	2004	99 _ 333.05			Milepoints: From: To:	Total	\$1,300,000
					Scone: FOREST HIGHWAY(P)		
ZVARIOUS	2004	99 _ 333.06	-		STATEWIDE FOREST HIGHWAY	FUNDING PHASE YEAR	AMOUNT
		Parent No.:			FUNDS	FH C 2010	\$1,300,000
	2004	99 . 333.06			Milepoints: From: To:	Total	\$1,300,000
					Scone: FOREST HIGHWAY(P)		
ZVARIOUS	2000	99 . 337.01	-		STATEWIDE I-STATE ROUTES	FUNDING PHASE YEAR	AMOUNT
	_300	Parent No.:			Milepoints: From: To:	IM D 2004	\$2,000,000
	2000	99 . 337.01			Scope: PAVEMENT REHAB-INT(P)	IM C 2005	\$5,000,000
					. ,	Total	\$7,000,000
					CTATEMINE I CTATE DOUBLE	EVANDAGE BYLLER	
ZVARIOUS	2000	99 _ 337.02 Parent No.:	-		STATEWIDE I-STATE ROUTES	FUNDING PHASE YEAR	AMOUNT \$2,000,000
	2000	99 . 337.02			Milepoints: From: To:	IM D 2005 IM C 2006	\$2,000,000 \$5,000,000
					Scope: PAVEMENT REHAB-INT(P)	Total	\$7,000,000
Ш						***	Ψ.,000,000

Page: 7 13 FEB 2004

COUNTY	ITEM N	O. & PARENT NO.	ROUTE	LENGTH	DESCRIPTION	FUND-SCHEDULING INFO	RMATION
ZVA PLOVIC					CTATEMINE I CTATE DOUTES	FUNDING PHASE	NEAD AMOUNT
ZVARIOUS	2002	99 _ 337.03 Parent No.:	•		STATEWIDE I-STATE ROUTES		YEAR AMOUNT
	2002	99 _ 337.03			Milepoints: From: To:	IM D IM C	2006 \$2,000,000 2007 \$7,000,000
					Scope: PAVEMENT REHAB-INT(P)	Total	
						Total	\$9,000,000
ZVARIOUS	2002	99 _ 337.04	_		STATEWIDE I-STATE ROUTES	FUNDING PHASE	YEAR AMOUNT
		Parent No.:			Milepoints: From: To:	IM D	2008 \$2,000,000
	2002	99 . 337.04			Scope: PAVEMENT REHAB-INT(P)	IM C	2008 \$7,000,000
					people III (E. E. E. III III III III III III III II	Total	\$9,000,000
ZVARIOUS	2004	99 _ 337.05	-		STATEWIDE I-STATE ROUTES	FUNDING PHASE	YEAR AMOUNT
	2004	Parent No.: 99 _ 337.05			Milepoints: From: To:	IM D	2009 \$2,000,000
	2004	99 _ 337.03			Scone: PAVEMENT REHAB-INT(P)	IM C	2009 \$75,000,000
						Total	\$77,000,000
ZVARIOUS	2004	00 227.04	_		STATEWIDE I-STATE ROUTES	FUNDING PHASE	YEAR AMOUNT
ZVARIOUS	2004	99 . 337.06 Parent No.:				IM D	2009 \$2,000,000
	2004	99 . 337.06			Milepoints: From: To:	IM C	2010 \$56,000,000
					Scope: PAVEMENT REHAB-INT(P)	Total	\$58,000,000
							ψ20,000,000
ZVARIOUS	1998	99 _ 346.00	-		STATEWIDE OFF-SYSTEM BRIDGE	FUNDING PHASE	YEAR AMOUNT
		Parent No.:			INSPECTION	BRZ C	2004 \$800,000
	1998	99 . 346.00			Milepoints: From: To:	Total	\$800,000
					Scode: BRIDGE INSPECTION(P)		
ZVARIOUS	2000	99 _ 346.01			STATEWIDE OFF-SYSTEM BRIDGE	FUNDING PHASE	YEAR AMOUNT
	2000	Parent No.:			INSPECTION	BRZ C	2005 \$800,000
	2000	99 _ 346.01			Milepoints: From: To:	Total	\$800,000
					Scone: BRIDGE INSPECTION(P)		ψουσ,σου
					CITA TENUDE OFF CVCTEN APPLICE		
ZVARIOUS	2000	99 _ 346.02 Parent No.:	•		STATEWIDE OFF-SYSTEM BRIDGE INSPECTION		YEAR AMOUNT
	2000	99 _ 346.02			Milepoints: From: To:	BRZ C	2006 \$800,000
					Scone: BRIDGE INSPECTION(P)	Total	\$800,000
							,
ZVARIOUS	2002	99 _ 346.03	•		STATEWIDE OFF-SYSTEM BRIDGE INSPECTION	FUNDING PHASE	YEAR AMOUNT
	2002	Parent No.: 99 . 346.03				BRZ C	2007 \$800,000
	2002	370.03			Milepoints: From: To: Scope: BRIDGE INSPECTION(P)	Total	\$800,000
					Scope: BRIDGE INSPECTION(P)		
ZVARIOUS	2002	99 _ 346.04	-		STATEWIDE OFF-SYSTEM BRIDGE	FUNDING PHASE	YEAR AMOUNT
		Parent No.:			INSPECTION	BRZ C	2008 \$800,000
	2002	99 . 346.04			Milepoints: From: To:	Total	\$800,000
					Scone: BRIDGE INSPECTION(P)		
ZVARIOUS	2004	99 _ 346.05	-		STATEWIDE OFF-SYSTEM BRIDGE	FUNDING PHASE	YEAR AMOUNT
	2004	Parent No.:			INSPECTION	BRZ C	2009 \$800,000
	2004	99 . 346.05			Milepoints: From: To:	Total	\$800,000
					Scope: BRIDGE INSPECTION(P)		4000,000
WAY PROFES					CTATEWINE OFF CUCTEM BRIDGE	EUNIDING BUT CE	VEAD AMOUNT
ZVARIOUS	2004	99 _ 346.06 Parent No.:	•		STATEWIDE OFF-SYSTEM BRIDGE INSPECTION		YEAR AMOUNT \$2010 \$200 000
	2004	99 . 346.06			Milepoints: From: To:	BRZ C	2010 \$800,000
					Scope: BRIDGE INSPECTION(P)	1 otal	\$800,000
							1
ZVARIOUS	1998	99 _ 352.00	-		RAIL PROTECTION ON VARIOUS ROUTES		YEAR AMOUNT
	1998	Parent No.: 99 . 352.00				RRP C	2004 \$1,400,000
	1770	. 552.00			Milepoints: From: To: Scope: SAFETY-RR PROTECTN(P)	Total	\$1,400,000
					SCORE: SAFETT-KR FRUTECTN(P)		
ZVARIOUS	2000	99 _ 352.01	-		RAIL PROTECTION ON VARIOUS	FUNDING PHASE	YEAR AMOUNT
		Parent No.:			ROUTES	RRP C	2005 \$1,500,000
	2000	99 . 352.01			Milepoints: From: To:	Total	\$1,500,000
					Scope: SAFETY-RR PROTECTN(P)		

COUNTY	ITEM N	O. & PARENT NO.	ROUTE	LENGTH	DESCRIPTION	FUND-SCHEI	DULING INFO	RMATION	
ZVARIOUS	2000	99 _ 352.02 Parent No.:	-		RAIL PROTECTION ON VARIOUS ROUTES	FUNDING	PHASE C	YEAR	AMOUNT
	2000	99 _ 352.02			Milepoints: From: To: Scone: SAFETY-RR PROTECTN(P)	RRP	Total	2006	\$1,600,000 \$1,600,000
ZVARIOUS	2002	99 _ 352.03 Parent No.:	-		RAIL PROTECTION ON VARIOUS ROUTES	FUNDING RRP	PHASE C	YEAR 2007	AMOUNT \$2,000,000
	2002	99 . 352.03			Milepoints: From: To: Scope: SAFETY-RR PROTECTN(P)		Total		\$2,000,000
ZVARIOUS	2002	99 _ 352.04 Parent No.:	-		RAIL PROTECTION ON VARIOUS ROUTES	FUNDING RRP	PHASE C	YEAR 2008	AMOUNT \$2,000,000
	2002	99 _ 352.04			Milepoints: From: To: Scope: SAFETY-RR PROTECTN(P)	- KKI	Total	2000	\$2,000,000
ZVARIOUS	2004	99 _ 352.05 Parent No.:	-		RAIL PROTECTION ON VARIOUS ROUTES	FUNDING	PHASE	YEAR	AMOUNT
	2004	99 _ 352.05			Milepoints: From: To: Scope: SAFETY-RR PROTECTN(P)	RRP	C Total	2009	\$2,000,000 \$2,000,000
ZVARIOUS	2004	99 _ 352.06	-		RAIL PROTECTION ON VARIOUS ROUTES	FUNDING	PHASE	YEAR	AMOUNT
	2004	Parent No.: 99 _ 352.06			Milepoints: From: To: Scope: SAFETY-RR PROTECTN(P)	RRP	C Total	2010	\$2,000,000 \$2,000,000
ZVADIOUS			_		STATEWIDE HAZARD	EUNIDING	DHACE	VE A D	AMOUNT
ZVARIOUS	2002	99 _ 354.04 Parent No.: 99 _ 354.04			ELIMINATION AND SAFETY PROGRAM.	FUNDING HES	C	YEAR 2008	\$6,000,000
					Milepoints: From: To: Scope: SAFETY-HAZARD ELIM(P)		Total		\$6,000,000
ZVARIOUS	2004	99 _ 354.05	-		STATEWIDE HAZARD	FUNDING	PHASE	YEAR	AMOUNT
	2004	Parent No.: 99 . 354.05			ELIMINATION AND SAFETY PROGRAM.	HES	С	2009	\$13,300,000
	2004	. 554.65			Milepoints: From: To: Scope: SAFETY-HAZARD ELIM(P)		Total		\$13,300,000
ZVARIOUS	2004	00 254.00	_		STATEWIDE HAZARD	FUNDING	PHASE	YEAR	AMOUNT
ZVARIOUS		99 _ 354.06 Parent No.:			ELIMINATION AND SAFETY PROGRAM.	HES	C	2010	\$12,300,000
	2004	99 _ 354.06			Milepoints: From: To: Scope: SAFETY-HAZARD ELIM(P)		Total		\$12,300,000
ZVARIOUS	2004	99 _ 354.07	-		STATEWIDE HES PROGRAM.	FUNDING	PHASE	YEAR	AMOUNT
	2004	Parent No.: 99 . 354.07			Milepoints: From: To: Scope: SAFETY-HAZARD ELIM(P)	HES	C Total	2005	\$1,000,000 \$1,000,000
ZVARIOUS	2004	99 _ 354.08	_		STATEWIDE HES PROGRAM.	FUNDING	PHASE	YEAR	AMOUNT
ZVARIOUS		Parent No.:			Milepoints: From: To:	HES	С	2006	\$1,000,000
	2004	99 _ 354.08			Scone: SAFETY-HAZARD ELIM(P)		Total		\$1,000,000
ZVARIOUS	1998	99 _ 356.00 Parent No.:	-		RAIL SEPARATION ON VARIOUS ROUTES	FUNDING RRS	PHASE C	YEAR 2004	AMOUNT \$1,400,000
	1998	99 _ 356.00			Milepoints: From: To: Scope: SAFETY-RR SEPARATN(P)		Total	2007	\$1,400,000
ZVARIOUS	2000	99 _ 356.02	-		RAIL SEPARATION ON VARIOUS ROUTES	FUNDING	PHASE	YEAR	AMOUNT
	2000	Parent No.: 99 _ 356.02			Milepoints: From: To: Scope: SAFETY-RR SEPARATN(P)	RRS	C Total	2006	\$1,000,000 \$1,000,000
ZVARIOUS	2002	99 _ 356.03	-		RAIL SEPARATION ON VARIOUS	FUNDING	PHASE	YEAR	AMOUNT
	2002	Parent No.: 99 _ 356.03			ROUTES Milepoints: From: To:	RRS	C Total	2007	\$2,600,000 \$2,600,000
					Scope: SAFETY-RR SEPARATN(P)		2000		φ2,000,000

COUNTY	ITEM N	O. & PARENT NO.	ROUTE	LENGTH	DESCRIPTION	FUND-SCHEDULING INFORMATION	
ZVARIOUS	2002	99 _ 356.04	-		RAIL SEPARATION ON VARIOUS	FUNDING PHASE YEAR	AMOUNT
		Parent No.:			ROUTES	RRS C 2010	\$4,500,000
	2002	99 _ 356.04			Milepoints: From: To: Scope: SAFETY-RR SEPARATN(P)	Total	\$4,500,000
ZV. PIOUS	•004		_		STATEWIDE PROGRAM TO	ELINDING DILAGE VEAD	AMOUNT
ZVARIOUS	2004	99 _ 368.00 Parent No.:	•		INSTALL RAILROAD PRE-EMPTED	FUNDING PHASE YEAR	AMOUNT
	2004	99 . 368.00			TRAFFIC SIGNAL SYSTEMS.	RRP C 2004	\$1,000,000
					Milepoints: From: To:	Total	\$1,000,000
					Scone: SAFETY-RR PROTECTN(P)		
					STATEWIDE PROGRAM TO	TVINDING DWAGE VEAD	AMOUNT
ZVARIOUS	2004	99 _ 368.01 Parent No.:	-		INSTALL RAILROAD PRE-EMPTED	FUNDING PHASE YEAR	AMOUNT
	2004	99 . 368.01			TRAFFIC SIGNAL SYSTEMS.	RRP C 2005	\$1,000,000
					Milepoints: From: To:	Total	\$1,000,000
					Scone: SAFETY-RR PROTECTN(P)		
ZVARIOUS	2004	99 _ 369.01	_		PAVEMENT REHABILITATION FOR	FUNDING PHASE YEAR	AMOUNT
ZVARIOUS	2004	99 _ 369.01 Parent No.:			VARIOUS NHS ROUTES IN	NH C 2008	\$24,000,000
	2004	99 . 369.01			KENTUCKY.	Total	
					Milepoints: From: To:	Total	\$24,000,000
					Scone: PAVEMENT REHAB-PRK(P)		
ZVARIOUS	2004	99 _ 369.02	-		PAVEMENT REHABILITATION FOR	FUNDING PHASE YEAR	AMOUNT
ZVARIOUS	2004	Parent No.:			VARIOUS NHS ROUTES IN	NH C 2009	\$25,000,000
	2004	99 . 369.02			KENTUCKY.	Total	\$25,000,000
					Milepoints: From: To:	Iotai	\$25,000,000
					Scone: PAVEMENT REHAB-PRK(P)		
ZVARIOUS	2004	99 _ 369.03			PAVEMENT REHABILITATION FOR	FUNDING PHASE YEAR	AMOUNT
L villages	2004	Parent No.:			VARIOUS NHS ROUTES IN	NH C 2010	\$20,000,000
	2004	99 . 369.03			KENTUCKY.	Total	\$20,000,000
					Milepoints: From: To:	2000	\$20,000,000
					Scone: PAVEMENT REHAB-PRK(P)		
ZVARIOUS	1998	99 _ 1063.00	-		STATEWIDE UNDERWATER	FUNDING PHASE YEAR	AMOUNT
		Parent No.:			BRIDGE INSPECTION	BRX C 2004	\$250,000
	1998	99 . 1063.00			Milepoints: From: To:	Total	\$250,000
					Scone: BRIDGE INSPECTION(P)		
ZVARIOUS	2000	99 . 1063.01			STATEWIDE UNDERWATER	FUNDING PHASE YEAR	AMOUNT
ZVIIIGOS	2000	Parent No.:			BRIDGE INSPECTION	BRX C 2005	\$250,000
	2000	99 . 1063.01			Milepoints: From: To:	Total	\$250,000
					Scope: BRIDGE INSPECTION(P)		\$250,000
ZVA DIOVIS	****	00 1052.02			STATEWIDE UNDERWATER	FUNDING PHASE YEAR	AMOUNT
ZVARIOUS	2000	99 _ 1063.02 Parent No.:	-		BRIDGE INSPECTION	FUNDING PHASE YEAR BRX C 2006	\$250,000
	2000	99 . 1063.02			Milepoints: From: To:	Total	\$250,000
					Scope: BRIDGE INSPECTION(P)	1 પાસા	\$250,000
					CITA DE LA CALLACTE D		.,
ZVARIOUS	2004	99 _ 1063.03	-		STATEWIDE UNDERWATER BRIDGE INSPECTION	FUNDING PHASE YEAR	AMOUNT
	2004	Parent No.: 99 . 1063.03			Milepoints: From: To:	BRX C 2007	\$300,000
					Scope: BRIDGE INSPECTION(P)	Total	\$300,000
ZVARIOUS	2004	99 _ 1063.04	-		STATEWIDE UNDERWATER BRIDGE INSPECTION	FUNDING PHASE YEAR	AMOUNT
	2004	Parent No.: 99 . 1063.04				BRX C 2008	\$300,000
	2004	22 . 1003.04			Milepoints: From: To:	Total	\$300,000
					Scope: BRIDGE INSPECTION(P)		
ZVARIOUS	2004	99 _ 1063.05	-		STATEWIDE UNDERWATER	FUNDING PHASE YEAR	AMOUNT
	***	Parent No.:			BRIDGE INSPECTION	BRX C 2009	\$300,000
	2004	99 _ 1063.05			Milepoints: From: To:	Total	\$300,000
il					Scone: BRIDGE INSPECTION(P)		

Page: 10 13 FEB 2004

COUNTY	ITEM N	O. & PARENT NO.	ROUTE	LENGTH	DESCRIPTION	FUND-SCHEI	OULING INFO	RMATION	
ZVARIOUS	2004	99 _ 1063.06	-		STATEWIDE UNDERWATER BRIDGE INSPECTION	FUNDING	PHASE	YEAR	AMOUNT
	2004	Parent No.: 99 _ 1063.06				BRX	C	2010	\$300,000
					Milepoints: From: To: Scope: BRIDGE INSPECTION(P)		Total		\$300,000
ZVARIOUS	2000	99 _ 1070.03	-		ESTABLISH STATEWIDE PROGRAM	FUNDING	PHASE	YEAR	AMOUNT
2,1110,00	2000	Parent No.:			TO FUND BRIDGE SCOUR	BRO	C	2004	\$1,000,000
	2000	99 . 1070.03			COUNTER-MEASURES FOR STATE- MAINTAINED BRIDGES		Total		\$1,000,000
					Milepoints: From: To:				
					Scone: BRIDGE INSPECTION(P)				
ZVARIOUS	2000	99 _ 1071.00	-		DEVELOP AND ESTABLISH A	FUNDING	PHASE	YEAR	AMOUNT
	2000	Parent No.:			PROGRAM FOR EVALUATING BRIDGES WITH UNKNOWN	BRO	С	2004	\$2,000,000
	2000	99 _ 1071.00			FOUNDATIONS FOR SCOUR		Total		\$2,000,000
					Milepoints: From: To: Scope: BRIDGE INSPECTION(P)				
ZVARIOUS	2004	99 _ 1073.00	-		STATEWIDE "BRO" FUNDS.	FUNDING	PHASE	YEAR	AMOUNT
		Parent No.:			Milepoints: From: To:	BRO	D	2006	\$2,000,000
	2004	99 . 1073.00			Scone: BRIDGE REPLACEMENT(P)	BRO	C	2007	\$30,000,000
							Total		\$32,000,000
ZVARIOUS	2004	99 _ 1073.01	-		STATEWIDE "BRO" FUNDS.	FUNDING	PHASE	YEAR	AMOUNT
	2004	Parent No.:			Milepoints: From: To:	BRO	D	2007	\$3,000,000
	2004	99 _ 1073.01			Scope: BRIDGE REPLACEMENT(P)	BRO	C	2008	\$15,000,000
							Total		\$18,000,000
ZVARIOUS	2004	99 _ 1073.02	-		STATEWIDE "BRO" FUNDS.	FUNDING	PHASE	YEAR	AMOUNT
		Parent No.:			Milepoints: From: To:	BRO	D	2008	\$3,000,000
	2004	99 . 1073.02			Scope: BRIDGE REPLACEMENT(P)	BRO	C	2009	\$14,000,000
							Total		\$17,000,000
ZVARIOUS	2004	99 _ 1073.03	-		STATEWIDE "BRO" FUNDS.	FUNDING	PHASE	YEAR	AMOUNT
	2004	Parent No.: 99 _ 1073.03			Milepoints: From: To:	BRO	C	2010	\$12,000,000
	2004	77 - 10/3.03			Scope: BRIDGE REPLACEMENT(P)		Total		\$12,000,000
ZVARIOUS	2004	99 _ 1074.00	-		STATEWIDE OFF SYSTEM BRIDGE	FUNDING	PHASE	YEAR	AMOUNT
		Parent No.:			REPLACEMENT PROJECTS.	BRZ	D	2006	\$2,000,000
	2004	99 . 1074.00			Milepoints: From: To: Scone: BRIDGE REPLACEMENT(P)		Total		\$2,000,000
					Scope. BRIDGE REI EACEMENT(1)				
ZVARIOUS	2004	99 _ 1074.02	-		STATEWIDE OFF SYSTEM BRIDGE REPLACEMENT PROJECTS.	FUNDING	PHASE	YEAR	AMOUNT
	2004	Parent No.: 99 _ 1074.02			Milepoints: From: To:	BRZ	C	2008	\$12,000,000
					Scope: BRIDGE REPLACEMENT(P)		Total		\$12,000,000
ZVARIOUS	2004	99 _ 1074.03	-		STATEWIDE OFF SYSTEM BRIDGE	FUNDING	PHASE	YEAR	AMOUNT
		Parent No.:			REPLACEMENT PROJECTS.	BRZ	С	2009	\$3,000,000
	2004	99 . 1074.03			Milepoints: From: To:		Total		\$3,000,000
					Scone: BRIDGE REPLACEMENT(P)				
ZVARIOUS	2004	99 _ 1074.04	-		STATEWIDE OFF SYSTEM BRIDGE	FUNDING	PHASE	YEAR	AMOUNT
	2004	Parent No.: 99 _ 1074.04			REPLACEMENT PROJECTS.	BRZ	C	2010	\$17,300,000
	2004				Milepoints: From: To: Scope: BRIDGE REPLACEMENT(P)		Total		\$17,300,000
ZVARIOUS	2004	00 1075 00			STATEWIDE "BRX" FUNDS.	FUNDING	PHASE	YEAR	AMOUNT
21/11/10/03	2004	99 _ 1075.00 Parent No.:			Milepoints: From: To:	BRX	D	2006	\$4,000,000
	2004	99 . 1075.00			Scope: BRIDGE REPLACEMENT(P)	BRX	C	2007	\$7,000,000
							Total		\$11,000,000

2004

THRU FY-

2010

COUNTY	ITEM N	O. & PARENT NO.	ROUTE	LENGTH	DESCRIPTION	FUND-SCHE	DULING INF	ORMATION	
ZVARIOUS	2004 2004	99 _ 1075.01 Parent No.: 99 _ 1075.01	-		STATEWIDE "BRX" FUNDS. Milepoints: From: To: Scone: BRIDGE REPLACEMENT(P)	FUNDING BRX BRX	PHASE D C	YEAR 2008 2008	AMOUNT \$2,000,000 \$15,000,000 \$17,000,000
ZVARIOUS	2004 2004	99 <u>1075.02</u> Parent No.: 99 <u>1075.02</u>	-		STATEWIDE "BRX" FUNDS. Milepoints: From: To: Scope: BRIDGE REPLACEMENT(P)	FUNDING BRX BRX	PHASE D C	YEAR 2009 2009	AMOUNT \$2,000,000 \$15,000,000 \$17,000,000
ZVARIOUS	2004 2004	99 _ 1075.03 Parent No.: 99 _ 1075.03	-		STATEWIDE "BRX" FUNDS. Milepoints: From: To: Scope: BRIDGE REPLACEMENT(P)	FUNDING BRX	PHASE C Tota	YEAR 2010	AMOUNT \$18,000,000

Scope: BRIDGE REPLACEMENT(P)

Page: 11

13 FEB 2004

\$18,000,000

Total