



Paul E. Patton Governor Commonwealth of Kentucky



James C. Codell, III Secretary Kentucky Transportation Cabinet



Commonwealth of Kentucky Transportation Cabinet Frankfort, Kentucky 40622

Paul E. Patton Governor

James C. Codell, III Secretary of Transportation

Clifford C. Linkes, P.E. Deputy Secretary

August 15, 2002

TO: Recipients of the Kentucky Transportation Cabinet's FY 2003-2008 Six-Year Highway Plan

This booklet represents the Fiscal Year 2003-2008 Six-Year Highway Plan document, as presented by Governor Patton to the 2002 General Assembly, and as amended by the General Assembly during the Regular 2002 Session.

The FY 2003-2008 Six-Year Highway Plan presents anticipated annual funding and existing cash drawdowns against estimated project costs. Actual revenue assumptions and projections are included in this document. The \$2.4 billion in highway improvements contained in the biennial (2003-2004) element are in addition to the \$0.5 billion the Kentucky Transportation Cabinet expects to spend over the biennium for routine maintenance of the existing state road system. <u>The expected state revenues do not match the identified state project "SP" costs for FY 2003-2008</u>. The vast majority of these "SP" projects were originally recommended as a package supported by an additional 6 cents per gallon in state motor fuels tax. This revenue enhancement did not win approval by the 2000 General Assembly; however, the 2002 update of the Six-Year Highway Plan is commensurately out of fiscal balance.

Due to the ongoing efforts to draw down State Road Fund cash reserves, and given the unpredictable nature of current state revenue forecasts, it was determined that simply slipping project schedules to match revenue forecasts amounts to an unprecedented "guessing game." Rather than delaying projects across the board in the state projects "SP" account, it was decided to add no new projects to FYs 2007 and 2008, and then work to manage the 2003-2006 element of the Six-Year Highway Plan as actual revenues permit. Project priorities are clearly established by Fiscal Years, and every effort will be made to abide by these priorities as we implement the "SP" program of projects.



KENTUCKY TRANSPORTATION CABINET "PROVIDE A SAFE, EFFICIENT, ENVIRONMENTALLY SOUND, AND FISCALLY RESPONSIBLE TRANSPORTATION SYSTEM WHICH PROMOTES ECONOMIC GROWTH AND ENHIANCES THE QUALITY OF LIFE IN KENTUCKY: "AN EQUAL OPPORTUNITY EMPLOYER M/F/D" Recipients of the Kentucky Transportation Cabinet's FY 2003-2008 Six-Year Highway Plan Page 2 August 15, 2002

As shown in Figure 1, both federal and state Six-Year Highway Plan revenue sources have been considered and projections made based on the most reliable financial information available. The relative proportions of federal and state highway funds made available to the Kentucky Transportation Cabinet for major highway projects are displayed in Figures 2 and 3. These charts show that state funds comprise just over one-third of the total dollars expected to be made available for major highway improvements in Kentucky between 2003 and the Year 2008. Again, it should be stressed that the state revenues may not fully support all of the projects shown for FY 2003-2008.

The FY 2003-2008 Six-Year Highway Plan contains over 1,150 major projects across the Commonwealth. In addition to the revenue assumptions and individual project listings by county, the following pages include a set of maps that illustrate the locations of many of the major highway improvements in both rural and metropolitan areas. The maps further illustrate the highway system involved by segregating projects into two primary categories, "system preservation" and "access and mobility." The maps are not sufficiently detailed to precisely locate every project but do indicate the extensiveness and relative statewide distribution of planned project activity.

To show how the Six-Year Highway Plan fits into the Cabinet's longer-range Statewide Transportation Plan, the "access and mobility" maps also reflect the major long-range plan projects which the Cabinet intends to pursue beyond the Year 2008. The long-range plan is updated periodically and is geared to stay within forecasted funding limitations. We believe that it is important to acknowledge that the longrange plan constitutes the principal source for new projects that are added to the biennial updates of the Six-Year Highway Plan.

Consistent with past trends and current forecasts, the 2002 edition of the Six-Year Highway Plan is being developed with the expectation that future federal and state revenues will grow. Federal fund revenues are difficult to predict due to annual adjustments to multi-year federal transportation legislation enacted by Congress. For the purposes of this plan, federal fund revenue estimates were based on the return to Kentucky under the federal Transportation Equity Act for the 21st Century (TEA-21), enacted in 1998. State Road Fund receipts show only modest growth.

Recipients of the Kentucky Transportation Cabinet's FY 2003-2008 Six-Year Highway Plan Page 3 August 15, 2002

It is very important to acknowledge that Governor Patton has continued to challenge the Kentucky Transportation Cabinet to improve Six-Year Highway Plan project delivery systems to better meet targeted costs and schedules. The Cabinet is placing maximum emphasis on schedule monitoring and cost containment. Many of the project schedules may prove difficult to meet because of the time required to conform to current environmental regulations and time required to adhere to legal procedures often associated with right-of-way acquisitions. We have evaluated each project and established a realistic schedule based on predicated environmental, right-of-way, and other relevant issues. For each project, a schedule proposed by the 2002 General Assembly "GA Year" is shown alongside the Cabinet's most realistically expected schedule "KYTC Year," if that schedule differs from the schedule proposed by the General Assembly. As we work to improve delivery performance, we will be diligent to meet FY 2003-2004 Biennial Highway Plan schedules to the maximum extent possible.

Certainly, reductions in state fund appropriations or significant shortfalls in federal transportation program funding will result in a corresponding reduction in the Cabinet's ability to deliver all Biennial Highway Plan projects on schedule. Governor Patton has worked to ensure that our approach to the 2003-2004 Biennial Highway Plan is fiscally responsible and that a good faith effort has been made to adhere to the commitments made in the 2000 Plan. We remain confident that this plan constitutes a reasonable and prudent course for short-range highway system improvements throughout the Commonwealth.

Sincerely,

-6. baleer

James C. Codell, III Secretary

JCC:JMY:MWH:SC

C TURES

Revenue Estimates and Assumptions

Federal Program Six-Year Plan (Projects vs Funding)

"SP

COM CALIDITIES MAN

IIII ANT

2007 2006

2005

2004

2002

100

2003

Revenue Assumptions for Recommended FY 2003-2004 Biennial Highway Program and Identified Projects for FY 2005-2008

The FY 2003-2008 edition of the Six-Year Highway Plan is predicated upon a number of assumptions about the revenue stream that is expected for future federal and state highway construction programs administered by the Kentucky Transportation Cabinet (KYTC). The following discussion is given as a brief overview of the scope and magnitude of these assumptions. To simplify this discussion, federal revenue assumptions are provided in Section 1, followed by state revenue assumptions in Section 2, with the "combined effect" of both presented in Section 3. A "key" to the funding category acronyms can be found at the beginning of the individual project listing found later in this document.

Section 1: Federal Revenue Assumptions

The primary basis for FY 2003-2008 federal revenue forecasts is the Transportation Equity Act for the 21st Century (TEA-21). TEA-21 was enacted by the United States Congress in 1998 and provides identified levels of funding through 2003. Baseline funding levels from TEA-21 formulas have been calculated for every state by the Federal Highway Administration (FHWA), and formula dollars and special allocations to Kentucky have been determined from FHWA tables. The FHWA has also calculated "equity adjustments" attributable to Kentucky, due to Kentucky's "donor state" status (Kentuckians pay more tax dollars into the federal Highway Trust Fund than they receive back from it). The combination of base formula federal funds and equity adjustments were then supplemented by Cabinet estimates of federal "Revenue Aligned Budget Authority" (RABA) to determine a final level of annual federal-aid highway funding that can be reasonably expected. RABA funds are annual adjustments based upon the degree to which federal Highway Trust Fund collections exceed anticipated amounts. TEA-21 directed that any such excess be returned to the states.

Funding Chart 1 contains the "Estimated Federal Apportionments for 2003-2008." The formula funding categories of Interstate Maintenance (IM), National Highways (NH), Surface Transportation Program (STP), Bridge Replacement (BR), Congestion Mitigation (CM), Appalachian Development (APD), High Priority Projects (HPP), and Minimum Guarantee (MG, the equity adjustment) are shown to the left of the sheet. Base amounts and RABA are then totaled to yield a dollar amount for each funding category each year. According to preliminary estimates from the President's Office of Management (OMB), RABA

is expected to nosedive in 2003. Due to the sagging national economy, Federal Highway Trust Fund receipts are projected to erase the positive contributions of RABA, and could serve to drive RABA in a negative direction for the first time since TEA-21 was enacted. For the purposes of estimating federal-aid highway funds attributable to Kentucky, KYTC elected to assume that RABA would equal "zero" for the years covered by this edition of the Six-Year Highway Plan. In addition to the dire forecasts for RABA in 2003, we also cannot predict how the RABA "firewall" will fare during the 2003 congressional reauthorization of federal highway programs. Given budgetary pressures across the federal budget, it is highly conceivable that the RABA provisions could be lost as the authorizers debate future funding for transportation in America.

Across the bottom of Funding Chart 1 is a breakdown of the base categorical funding levels in the Six-Year Highway Plan, as those categories are affected by federal "sub-allocation" processes. Federal Highway Trust Fund formulas often contain directives to "set aside," or sub-allocate, specific amounts. The STP category has a 10% set-aside for safety programs (hazard elimination (HES), rail-highway protective devices (RRP), and rail-highway grade separations (RRS)), a 10% set-aside for transportation enhancement (TE) projects, and dedicated amounts to Louisville (SLO), Lexington (SLX), and Northern Kentucky (SNK). These takedowns yield a balance of actual STP funds available for the Six-Year Highway Plan that is supplemented by MG moneys to yield the final STP federal dollar amount programmed for each year. The final breakdown shown in this table involves the bridge replacement category. Federal law requires that 65% of the federal bridge money be spent on major routes, 15% be spent on county roads, and the remaining 20% can be used on either highway system.

Once all of these assumptions are brought together, Funding Chart 2 displays the resulting final estimated apportionments and state and local matching amounts. This chart details the expected federal, state, and local contributions to Kentucky's annual highway program for each year through 2008. The total funds (federal plus state and/or local match) are the target amounts that are used to fiscally balance the Six-Year Highway Plan.

Section 2: State Fund Revenue Assumptions

Funding Chart 3 outlines the assumptions supporting the State Road Fund revenues expected to be available for the Six-Year Highway Plan. The base Road Fund revenues projected to be available for highway construction are determined after revenue sharing, routine maintenance, resurfacing, general administration, vehicle regulation, debt service, capital construction, and other needs are met. Remaining amounts are funneled to the Six-Year Highway Plan to match federal funds and engage in state-funded highway project activities. The final Six-Year Highway Plan funding levels from both state and federal sources are shown in Funding Chart 4.

Section 3: Federal and State Assumptions in Concert

Federal and state highway project funding for FY 2003-2008 totals \$4.7 billion. It is important to note that Kentucky has utilized federal pre-financing provisions heavily and continues to roll a consistent level of these carry-forward obligations from year-to-year. At the end of FY 2001, Kentucky had prefinanced some \$285 million in federally funded projects, supporting the associated project billings from State Road Fund cash until the federal share of these costs could be billed to the federal government the following year. By using this funding mechanism, Kentucky has maximized its ability to return federal dollars to the state more quickly, while at the same time accelerating many federal highway projects. Federal pre-financing does not hamper or impede state highway project funding in any way.

Another funding mechanism that is utilized by this edition of the Six-Year Highway Plan is the use of State Road Fund cash to support state projects ahead of normal authorization schedules. State pre-financing involves constantly monitoring State Road Fund cash reserves to activate projects ahead of schedule whenever possible. The FY 2003-2008 Six-Year Highway Plan's "SP" element is over-programmed by approximately \$1.2 billion in expectation of drawing down cash reserves to cover some of the advanced project commitments. This drawdown is a one-time opportunity that will keep future cash reserves at a lower, but adequate, level while maximizing the Kentucky Transportation Cabinet's ability to deliver highway improvements as quickly as possible. KYTC expects that the Road Fund cash pre-financing program alone will not permit all of the Six-Year Highway Plan "SP" projects to be pursued by 2008. If the economy rebounds, however, the relative project priorities established in this Plan will serve to effectively guide Kentucky into the future.

It is also important to note that KYTC will explore all opportunities to use innovative financing options permitted under federal transportation law. In particular, it may become prudent to use GARVEEs (Grant Anticipated Revenue Vehicles) to accelerate federal funding of dedicated programs like the Appalachian Development (APD) Highway Program. GARVEEs use the principle of guaranteed future federal-aid highway revenues as a mechanism to support the sale of revenue bonds for specific projects. While we are not expressly requesting such authority at this time, KYTC is pursuing state legislation that would permit the use of such revenue vehicles in the future.

FUNDING CHART 1

Estimated Federal Apportionments for 2003 - 2008 6YP

(Base amounts include distribution of Minimum Guarantee Equity Funds)

(Federal Dollars)

		2002	_		2003			2004		2005			2006			2007 & 2008		
	BASE (<u>INCL MG</u>)	RABA	TOTAL	BASE (<u>INCL MG</u>)	RABA	TOTAL	BASE (<u>INCL MG</u>)	RABA	TOTAL	BASE (<u>INCL MG</u>)	RABA	TOTAL	BASE (<u>INCL MG</u>)	RABA	TOTAL	BASE (<u>INCL MG</u>)	RABA	TOTAL
ІМ	83.4	14.3	97.7	91.1	0.0	91.1	91.1	0.0	91.1	91.1	0.0	91.1	91.1	0.0	91.1	91.1	0.0	91.1
NH	92.7	16.0	108.7	100.6	0.0	100.6	100.6	0.0	100.6	100.6	0.0	100.6	100.6	0.0	100.6	100.6	0.0	100.6
STP	108.2	18.3	126.5	123.9	0.0	123.9	123.9	0.0	123.9	123.9	0.0	123.9	123.9	0.0	123.9	123.9	0.0	123.9
BR	61.4	10.6	72.0	46.9	0.0	46.9	46.9	0.0	46.9	46.9	0.0	46.9	46.9	0.0	46.9	46.9	0.0	46.9
СМ	10.7	1.9	12.6	12.6	0.0	12.6	12.6	0.0	12.6	12.6	0.0	12.6	12.6	0.0	12.6	12.6	0.0	12.6
APD	84.8		84.8	44.8		44.8	44.8		44.8	44.8		44.8	44.8		44.8	44.8		44.8
HPP + KYD	112.3		112.3	27.5		27.5	0.0		0.0	0.0		0.0	0.0		0.0	0.0		0.0
MG	35.0		35.0	45.1		45.1	45.1		45.1	45.1		45.1	45.1		45.1	45.1		45.1

Actual RABA 2002 = \$4.5 Billion Estimated RABA = \$0.0 Billion <u>STP Breakdown</u>

\$0.0 Billion (03)							
\$0.0 Billion (04)		6YP	6YP	SLO, SLX, SNK	6YP		
\$0.0 Billion (05)		SAF	TE	(METRO)	STP	TOTAL	
\$0.0 Billion (06) \$0.0 Billion (07)	2002	12.6	12.6	19.2	82.1	126.5	-
\$0.0 Billion (07) \$0.0 Billion (08)	2003	12.4	12.4	17.4	81.7	123.9	
	2004	12.4	12.4	17.4	81.7	123.9	
	2005	12.4	12.4	17.4	81.7	123.9	
	2006	12.4	12.4	17.4	81.7	123.9	
	2007	12.4	12.4	17.4	81.7	123.9	
	2008	12.4	12.4	17.4	81.7	123.9	

		-			
_		STP	MG*	TOTAL	
	2002	82.1	35.0	117.1	20
	2003	81.7	45.1	126.8	20
	2004	81.7	45.1	126.8	20
	2005	81.7	45.1	126.8	20
	2006	81.7	45.1	126.8	20
	2007	81.7	45.1	126.8	20
	2008	81.7	45.1	126.8	20

STP for 6YP

	BR	Breakdown
--	----	-----------

	65% BRO	25% BRX	15% BRZ
2002	46.8	18.0	10.8
2003	30.5	11.7	7.0
2004	30.5	11.7	7.0
2005	30.5	11.7	7.0
2006	30.5	11.7	7.0
2007	30.5	11.7	7.0
2008	30.5	11.7	7.0

* Minimum Guarantee funds available for

use in any category and are included in the 6YP "STP" funds.

FUNDING CHART 2

Estimated Federal Apportionments and Required State & Local Match

2003 - 2008 (\$millions)

		200	3	1		2004	4	1		200	5	1		200	06	1		200	07			200	8	
	Federal	State	Local	TOTAL																				
ІМ	91.1	10.1	0.0	101.2	91.1	10.1	0.0	101.2	91.1	10.1	0.0	101.2	91.1	10.1	0.0	101.2	91.1	10.1	0.0	101.2	91.1	10.1	0.0	101.2
NH	100.6	25.1	0.0	125.7	100.6	25.1	0.0	125.7	100.6	25.1	0.0	125.7	100.6	25.1	0.0	125.7	100.6	25.1	0.0	125.7	100.6	25.1	0.0	125.7
STP	126.8	31.7	0.0	158.5	126.8	31.7	0.0	158.5	126.8	31.7	0.0	158.5	126.8	31.7	0.0	158.5	126.8	31.7	0.0	158.5	126.8	31.7	0.0	158.5
BRO	30.5	7.6	0.0	38.1	30.5	7.6	0.0	38.1	30.5	7.6	0.0	38.1	30.5	7.6	0.0	38.1	30.5	7.6	0.0	38.1	30.5	7.6	0.0	38.1
BRX	11.7	3.0	0.0	14.7	11.7	3.0	0.0	14.7	11.7	3.0	0.0	14.7	11.7	3.0	0.0	14.7	11.7	3.0	0.0	14.7	11.7	3.0	0.0	14.7
BRZ	7.0	1.7	0.0	8.7	7.0	1.7	0.0	8.7	7.0	1.7	0.0	8.7	7.0	1.7	0.0	8.7	7.0	1.7	0.0	8.7	7.0	1.7	0.0	8.7
	-																							
СМ	12.6	3.2	0.0	15.8	12.6	3.2	0.0	15.8	12.6	3.2	0.0	15.8	12.6	3.2	0.0	15.8	12.6	3.2	0.0	15.8	12.6	3.2	0.0	15.8
SAF	12.4	3.2	0.0	15.6	12.4	3.2	0.0	15.6	12.4	3.2	0.0	15.6	12.4	3.2	0.0	15.6	12.4	3.2	0.0	15.6	12.4	3.2	0.0	15.6
ТЕ	12.4	0.7	2.5	15.6	12.4	0.7	2.5	15.6	12.4	0.7	2.5	15.6	12.4	0.7	2.5	15.6	12.4	0.7	2.5	15.6	12.4	0.7	2.5	15.6
METRO	17.4	3.0	1.3	21.7	17.4	3.0	1.3	21.7	17.4	3.0	1.3	21.7	17.4	3.0	1.3	21.7	17.4	3.0	1.3	21.7	17.4	3.0	1.3	21.7
APD	44.8	11.2	0.0	56.0	44.8	11.2	0.0	56.0	44.8	11.2	0.0	56.0	44.8	11.2	0.0	56.0	44.8	11.2	0.0	56.0	44.8	11.2	0.0	56.0
HPP	27.5	6.9	0.0	34.4	0.0	0.0	0.0	0.0	0.0	0.0	0.0	0.0	0.0	0.0	0.0	0.0	0.0	0.0	0.0	0.0	0.0	0.0	0.0	0.0
FH	0.3	0.0	0.0	0.3	0.5	0.0	0.0	0.5	0.5	0.0	0.0	0.5	0.5	0.0	0.0	0.5	0.5	0.0	0.0	0.5	0.5	0.0	0.0	0.5
TOTALS	495.1	107.4	3.8	606.3	467.8	100.5	3.8	572.1	467.8	100.5	3.8	572.1	467.8	100.5	3.8	572.1	467.8	100.5	3.8	572.1	467.8	100.5	3.8	572.1

FUNDING CHART 3

State Construction ("SP") Amounts Projected to be Available for the FY 2003 thru 2008 Six-Year Highway Plan

(as estimated by the Kentucky Transportation Cabinet) (\$ m i l l i o n s)

	2003	2004	2005	2006	2007	2008	TOTAL
State Construction							
under current							
revenue structure	152.2	160.2	191.6	196.7	223.3	230.2	1,154.2

FUNDING CHART 4

Federal and State Six-Year Highway Plan Funding Levels From 2003 thru 2008

(as estimated by the Kentucky Transportation Cabinet)

(\$millions)

	2003	2004	2005	2006	2007	2008	TOTAL
Federal	502.2	499.9	499.2	487.3	463.6	463.6	2,915.8
	502.2		Τ / / . Ζ	+07.5	403.0	403.0	2,713.0
State & Local Match	112.9	112.3	112.1	109.2	103.3	103.3	653.1
State Construction	152.2	160.2	191.6	196.7	223.3	230.2	1,154.2
TOTAL	767.3	772.4	802.9	793.2	790.2	797.1	4,723.1

KYTC:SHE's Ofc:MWH:DCC FUNDING CHARTS 3 4 (COMBINED) -- FY 2003 thru 2008.xls February 1, 2002

Approved 2000-2002 Biennial Highway Construction Program and Identified Preconstruction Program Plan for FY 2003 through FY 2006

SYSTEM PRESERATION PROJECTS

"Pavement Rehabilitation"

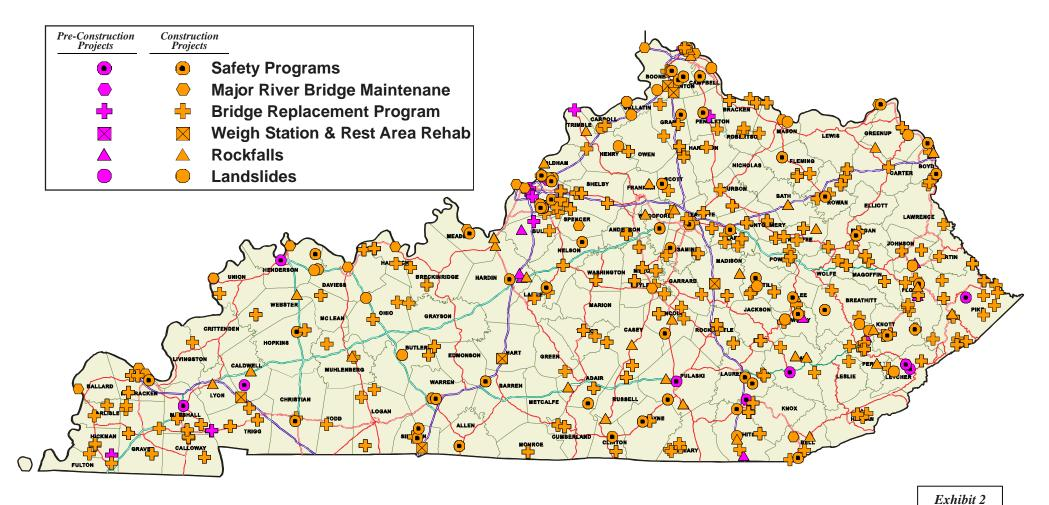


EXHIBIT 1

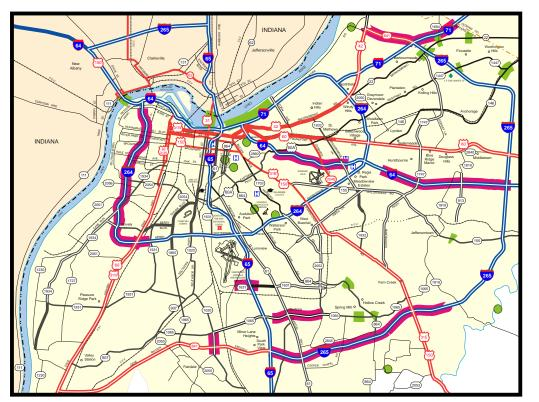
Approved 2000-2002 Biennial Highway Construction Program and Identified Preconstruction Program Plan for FY 2003 through FY 2006

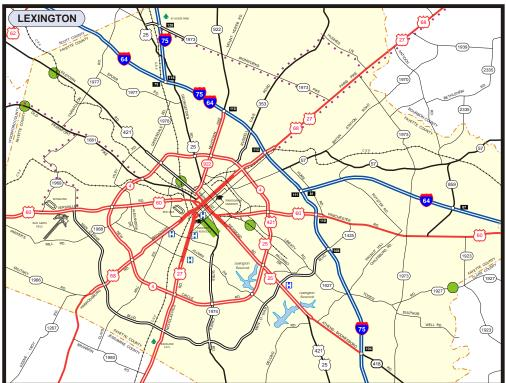
SYSTEM PRESERATION PROJECTS

"Non-Pavement Rehabilitation Projects"

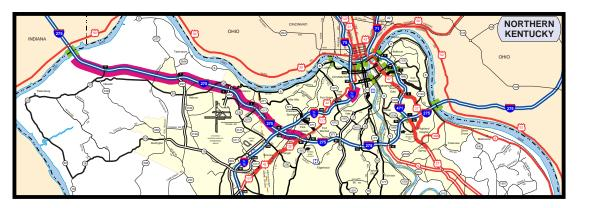


* This map is a representation of the project location as identified in the Six Year Highway Plan. Please consult listing for actual project descriptions.





"SYSTEM PRESERVATION PROJECTS"





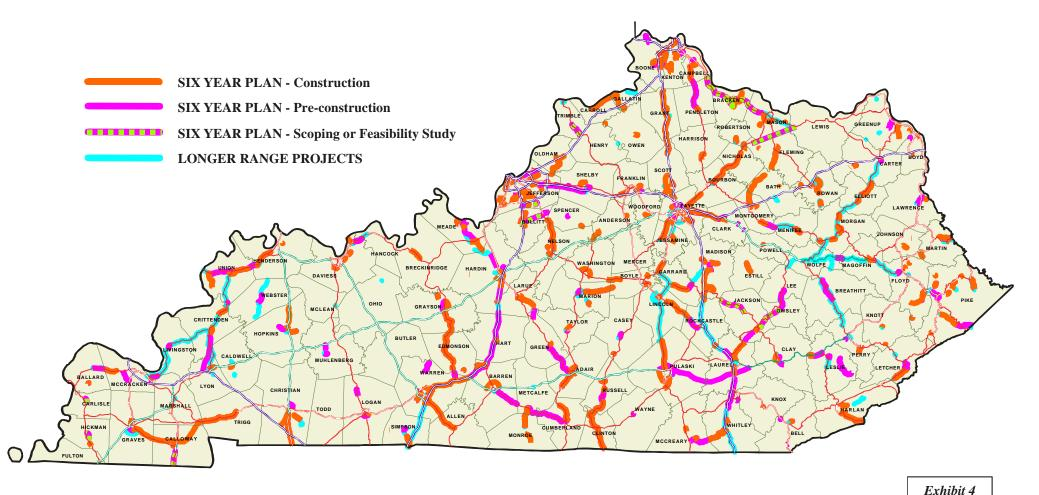
and Identified Preconstruction Program Plan for FY 2003 through FY 2006

* These maps are a representation of the project location identified in the Six Year Plan. Please consult the project listing for actual project descriptions.

EXHIBIT 3

Approved 2000-2002 Biennial Highway Construction Program and Identified Preconstruction Program Plan for FY 2003 through FY 2006 and Their Relationship to Longer Range Projects

ACCESS & MOBILITY PROJECTS



* This map is a representation of the project location as identified in the Six Year Highway Plan. Please consult listing for actual project descriptions.

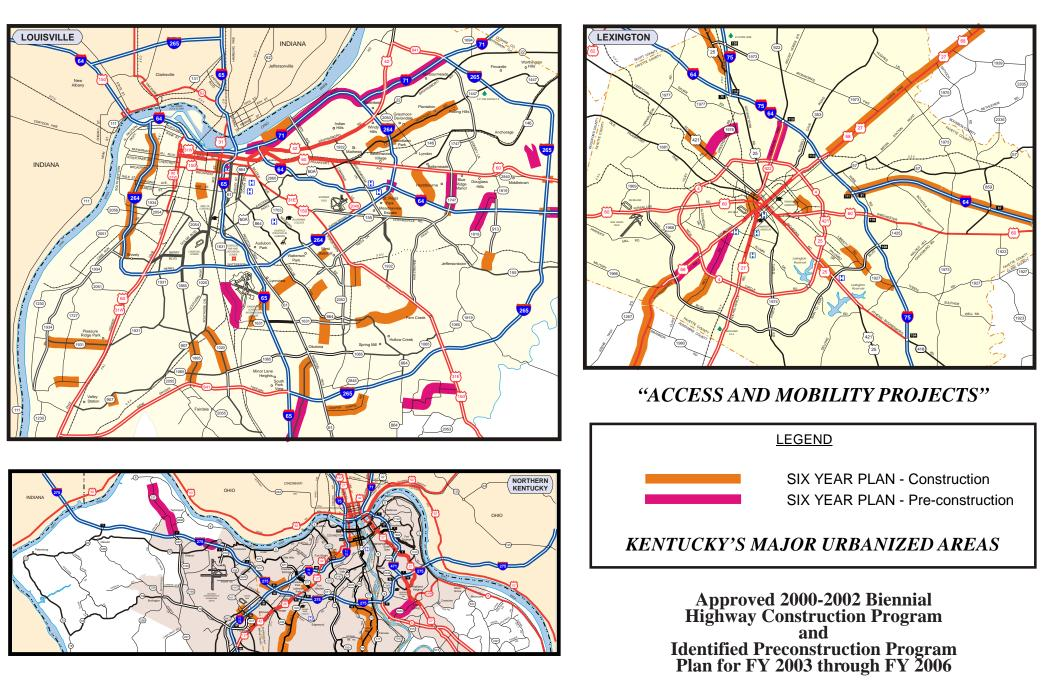
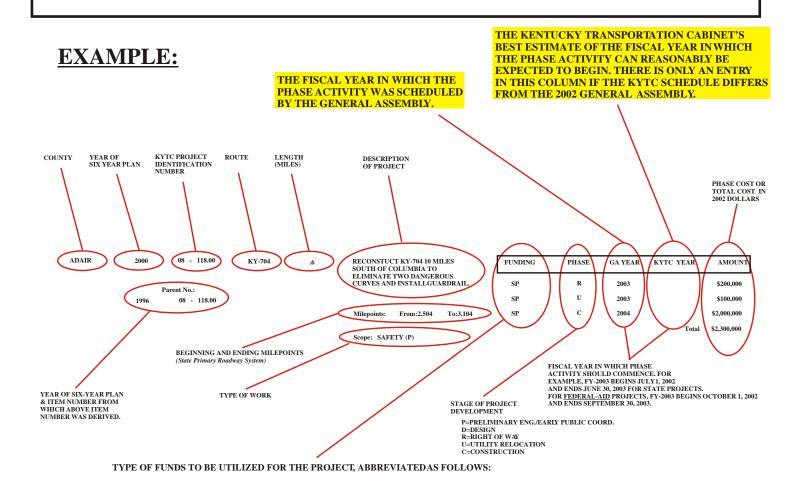


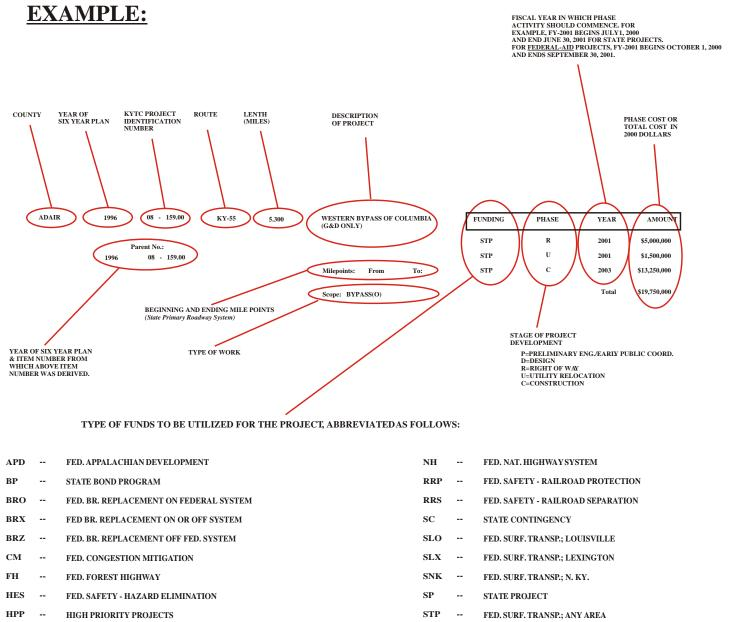
EXHIBIT 5

KEY TO INTERPRETING THE INFORMATION PRESENTED FOR FY 2003-2008 SIX-YEAR HIGHWAY PLAN PROJECTS



APD	 FED. APPALACHIAN DEVELOPMENT	NH	 FED. NAT. HIGHWAY SYSTEM
BP	 STATE BOND PROGRAM	RRP	 FED. SAFETY - RAILROAD PROTECTION
BRO	 FED. BR. REPLACEMENT ON FEDERAL SYSTEM	RRS	 FED. SAFETY - RAILROAD SEPARATION
BRX	 FED BR. REPLACEMENT ON OR OFF SYSTEM	SC	 STATE CONTINGENCY
BRZ	 FED. BR. REPLACEMENT OFF FED. SYSTEM	SLO	 FED. SURF. TRANSP.; LOUISVILLE
СМ	 FED. CONGESTION MITIGATION	SLX	 FED. SURF. TRANSP.; LEXINGTON
FH	 FED. FOREST HIGHWAY	SNK	 FED. SURF. TRANSP.; N. KY.
HES	 FED. SAFETY - HAZARD ELIMINATION	SP	 STATE PROJECT
HPP	 HIGH PRIORITY PROJECTS	STP	 FED. SURF. TRANSP.; ANY AREA
IM	 FEDERAL INTERSTATE MAINT.	TE	 FED. TRANSP. ENHANCEMENT
KYD	 KY FEDERAL DEMONSTRATION		

KEY TO INTERPRETING PROJECT INFORMATION



- IM -- FEDERAL INTERSTATE MAINT.
- KYD -- KY FEDERAL DEMONSTRATION

TE -- FED. TRANSP. ENHANCEMENT

Page: 1 21 AUG 2002

COUNTY	ш	EM NO. & PARENT NO	ROUTE	LENGT	H DESCRIPTION	FUND-SCHEDULING INFORMATION
ADAIR NELSON	2002 2002	04 - 132.00 Parent No.: 04 - 132.00	KY-55		PERFORM CORRIDOR ANALYSIS FOR THE LOCATION OF THE "HEARTLAND PARKWAY" FROM THE CUMBERLAND PKWY TO THE BLUEGRASS PKWY. (02KYD)	FUNDING PHASE GA YEAR KYTC YEAR AMOUNT KYD P 2002 \$625,000 Total \$625,000
					Milepoints: From: To: Milepoints: From: To: Scope: STRATGIC CORR STDY(O)	
ADAIR	2000 2000	08 _ 118.00 Parent No.: 08 _ 118.00	KY-704	.600	RECONSTRUCT KY-704 10 MILES SOUTH OF COLUMBIA TO ELIMINATE TWO DANGEROUS CURVES AND INSTALL GUARDRAIL. Milepoints: From: 2.504 To: 3.104 Scope: SAFETY(P)	FUNDING PHASE GA YEAR KYTC YEAR AMOUNT SP R 2003 \$200,000 SP U 2003 \$100,000 SP C 2004 \$2,000,000 Total \$2,300,000 \$2,300,000
DAIR	1996 1996	08 _ 159.00 Parent No.: 08 _ 159.00	KY-55	5.300	WESTERN BYPASS OF COLUMBIA (GRADE, DRAIN & SURFACE)(02CCR) Milepoints: From: To: Scope: BYPASS(O)	FUNDING PHASE GA YEAR KYTC YEAR AMOUNT STP R 2003 \$4,400,000 STP U 2003 \$1,500,000 STP C 2004 \$5,000,000 Total \$10,900,000
DAIR	2002 1996	08 _ 159.02 Parent No.: 08 _ 159.00	KY-55	5.300	WESTERN BYPASS OF COLUMBIA (ADDITIONAL FUNDING FOR C PHASE) Milepoints: From: To: Scope: PREFINANCD CONVRSN(O)	FUNDING PHASE GA YEAR KYTC YEAR AMOUNT STP C 2006 \$5,000,000 Total \$5,000,000
DAIR	2002 1996	08 _ 159.03 Parent No.: 08 _ 159.00	KY-55	5.300	WESTERN BYPASS OF COLUMBIA (ADDITIONAL FUNDING FOR C PHASE) Milepoints: From: To: Scope: PREFINANCD CONVRSN(O)	FUNDING PHASE GA YEAR KYTC YEAR AMOUNT STP C 2007 \$8,750,000 Total \$8,750,000
DAIR	2000 1998	08 _ 162.10 Parent No.: 08 _ 162.00	KY-61	6.350	RECONSTRUCT KY-61 FROM SPARKSVILLE TO 1000 FEET SOUTH OF THE LOUIE B. NUNN PARKWAY (CUMBERLAND PKWY) (SECTION 1) (98CCR) Milepoints: From: 6.1 To: 10.571 Scope: RECONSTRUCTION(O)	FUNDING PHASE GA YEAR KYTC YEAR AMOUNT STP R 2002 \$3,000,000 SP U 2003 \$1,200,000 SP C 2004 \$16,000,000 Total \$20,200,000 \$20,200,000
DAIR	2000 1998	08 . 162.60 Parent No.: 08 . 162.00	KY-61	2.100	RECONSTRUCT KY-61 FROM 1000 FEET SOUTH OF THE LOUIE B. NUNI PARKWAY (CUMBERLAND PKWY) TO COLUMBIA BYPASS (SECTION 2) (INCLUDES NEW INTERCHANGE AT THE LOUIE B. NUNN PKWY) (98CCR) Milepoints: From: 10.571 To: 12.6 Scope: RECONSTRUCTION(O)	FUNDING PHASE GA YEAR KYTC YEAR AMOUNT STP R 2002 \$2,000,000 SP U 2004 \$500,000 SP C 2005 \$15,000,000 Total \$17,500,000 \$17,500,000
DAIR	2000 2000	08 . 1029.00 Parent No.: 08 . 1029.00	KY-92	.100	REPLACE BRIDGE & APPROACHES AT CEDAR CREEK 1.6MI E KY-55 (B45). Milepoints: From: 1.716 To: 1.816 Scope: BRIDGE REPLACEMENT(P)	FUNDING PHASE GA YEAR KYTC YEAR AMOUNT BRX D 2003 \$125,000 BRX R 2005 \$40,000 BRX U 2005 \$25,000 BRX C 2006 \$520,000 Total \$710,000
DAIR	2002 2002	08 _ 1034.00 Parent No.: 08 _ 1034.00	KY-80	.100	REPLACE BRIDGE OVER RUSSELL CREEK (B12) 1.2MI E OF SE-JCT. KY- 55. (SR=39.1) Milepoints: From: 15.523 To: 15.623 Scope: BRIDGE REPLACEMENT(P)	FUNDING PHASE GA YEAR KYTC YEAR AMOUNT BRO D 2003 \$300,000 BRO R 2005 \$500,000 BRO U 2006 \$450,000 BRO C 2008 \$2,500,000

KENTUCKY TRANSPORTATION CABINET SIX YEAR HIGHWAY PLAN FY- 2002 THRU FY- 2008

COUNTY	IT	EM NO. & PARENT NO	ROUTE	LENGT	H DESCRIPTION	FUND-SCHEDULI	NG INFORMATION	
ADAIR	2002	08 _ 1035.00	KY-551	.100	REPLACE BRIDGE OVER	FUNDING PHASE GA	EAR KYTC YEAR	AMOUNT
	2002	Parent No.:			TRIBUTARY OF CASEY CREEK	L	005	\$170,000
	2002	08 - 1035.00			(B75) 0.64MI S KY-1742. (SR=49.9)		007	\$150,000
					Milepoints: From: 13.51 To: 13.61		007	\$100,000
					Scope: BRIDGE REPLACEMENT(P)		008	\$750,000
							Total	\$1,170,000
ADAIR	1998	08 _ 5005.00	KY-6172	.080	CORRECT ROCKFALL HAZARD @	FUNDING PHASE GAY	EAR KYTC YEAR	AMOUNT
		Parent No .:			MP 0.12 TO 0.2	SP R 20	002	\$10,000
	1998	08 - 5005.00			Milepoints: From: .12 To: .2	SP C 20	005	\$225,000
					Scope: ROCKFALL MITIGTN(P)		Total	\$235,000
			US-231	4 4 4 0				
ALLEN	1998	03 _ 146.41	05-231	4.440	BOWLING GREEN TO SCOTTSVILLE FR ALLEN-WARREN CO. LINE TO			AMOUNT
WARREN	1996	Parent No.: 03 - 146.40			DRY RIDGE ROAD (GRADE &	STP C 20	003	\$7,337,000
	1990	03 - 140.40			DRAIN)		Total	\$7,337,000
					Milepoints: From: 4.673 To: 9.03			
					Milepoints: From: 0 To: .3			
					Scope: RELOCATION(O)			
ALLEN	2000	03 _ 146.42	US-231	4.400	FR ALLEN-WARREN CO. LINE TO	FUNDING PHASE GAY	EAR KYTC YEAR	AMOUNT
WARREN	2000	Parent No.:	-		DRY RIDGE ROAD (SURFACE)	L	004	\$8,500,000
	1996	03 _ 146.40			Milepoints: From: 4.673 To: 9.03			. , ,
					Milepoints: From: 0 To: .3		Total	\$8,500,000
					Scope: SURFACE(O)			
ALLEN	2002	03 _ 1003.00	KY-2180	.100	REPLACE BRIDGE OVER SULPHUR	FUNDING PHASE GAY	EAR KYTC YEAR	AMOUNT
ALLEN	2002	Parent No.:	111 2100	.100	CREEK (B49) 1.6MI S OF JCT. KY-	L		
	2002	03 _ 1003.00			234. (SR=47.2)		005	\$150,000
					Milepoints: From: 1.1 To: 1.2		007	\$100,000
					Scope: BRIDGE REPLACEMENT(P)		007	\$75,000
						BRX C 20	008	\$660,000
							Total	\$985,000
ALLEN	2002	03 _ 1061.00	CR-1123	.100	REPLACE BRIDGE OVER	FUNDING PHASE GAY	EAR KYTC YEAR	AMOUNT
		Parent No.:			PUNCHEON CREEK (C07) 1.3MI SE	BRZ D 20	005	\$250,000
	2002	03 _ 1061.00			OF JCT. CR-5119. (SR=43.1)		007	\$100,000
					Milepoints: From: To:		007	\$75,000
					Scope: BRIDGE REPLACEMENT(P)		008	\$900,000
							Total	\$1,325,000
ALLEN	2002	03 _ 8100.00	KY-100		REPLACE BRIDGE AND	FUNDING PHASE GAY	EAR KYTC YEAR	AMOUNT
		Parent No .:			APPROACHES OVER TRAMMEL	L	003	\$300,000
	2002	03 - 8100.00			CREEK ON KY-100 (B14). (02CCN)		004	\$60,000
					Milepoints: From: 9.131 To: 9.231		005	\$230,000
					Scope: BRIDGE REPLACEMENT(P)		006	\$1,750,000
							Total	\$2,340,000
ANDERSON	1996	07 _ 304.01	US-127	.200	RECONSTRUCT US- 127/BLUEGRASS PKWY I-CHANGE	FUNDING PHASE GAY		AMOUNT
	1000	Parent No.:			Milepoints: From: 1.84 To: 2.04		002	\$1,000,000
	1996	07 - 304.01			Scope: I-CHANGE RECONST(O)	SP C 20	004	\$9,000,000
					Scope. I-OTANGE RECONST(U)		Total	\$10,000,000
ANDERSON	2000	07 1000 00	US-62	.100	REPLACE BRIDGE & APPROACHES	FUNDING PHASE GAY		AMOUNT
MINDERSON	2000	07 _ 1096.00	00-02	.100	AT FORK OF FOX CREEK 1.4MI SW			
	2000	Parent No.: 07 - 1096.00			KY-513 (B14).		002	\$50,000
	2000	- 1030.00			Milepoints: From: 13.066 To: 13.166		002	\$20,000
					Scope: BRIDGE REPLACEMENT(P)	BRO C 20	003	\$300,000

Page: 2 21 AUG 2002

Page: 3 21 AUG 2002

COUNTY	IT	EM NO. & PARENT NO	ROUTE	LENGT	H DESCRIPTION	FUND-SC	HEDULING IN	FORMATION	
ANDERSON	2002 2002	07 _ 1109.00 Parent No.: 07 _ 1109.00	CR-1223	.100	REPLACE BRIDGE OVER BEAVER CREEK (C14) 1.0MI SE JCT. CR-1221. (SR=45.0) Milepoints: From: To: Scope: BRIDGE REPLACEMENT(P)	FUNDING PHAS BRZ D BRZ R BRZ U BRZ C	E GA YEAR 2005 2007 2007 2008	KYTC YEAR	AMOUNT \$150,000 \$125,000 \$100,000 \$500,000 \$875,000
ANDERSON MERCER	1998 1996	07 _ 2008.00 Parent No.: 99 _ 278.00	BG-9002	4.400	BLUEGRASS PARKWAY EASTBOUND FROM MP 51.84, CHEESLICK RD. BRIDGE TO MP 56.29, MERCER CO. LINE. (2000BOP) Milepoints: From: 51.838 To: 52.315 Milepoints: From: 52.315 To: 56.287 Scope: PAVEMENT REHAB-PRK(P)	FUNDING PHAS	E GA YEAR 2002	KYTC YEAR	AMOUNT \$5,500,000 \$5,500,000
ANDERSON	2002 2002	07 _ 8100.00 Parent No.: 07 _ 8100.00	US-62	.900	WIDENING AND IMPROVEMENTS ON US-62 FROM 0.103 MILE WEST OF THE NEW SCHOOL ENTRANCE/WESTWOOD ESTATES TO 0.095 MILE EAST OF US-127B (LAWRENCEBURG BYPASS). (02CCN) Milepoints: From: 17.3 To: 18.228 Scope: SAFETY(P)	FUNDING PHAS	E GA YEAR 2003	KYTC YEAR	AMOUNT \$150,000 \$150,000
BALLARD MCCRACKEN	1998 1998	01 _ 115.00 Parent No.: 01 _ 115.00	US-60	3.700	PADUCAH-WICKLIFFE RD; 4-LANE US-60 FROM 1 MILE EAST OF DENIS JONES ROAD TO BETHEL CHURCH ROAD (INCLUDES KEVIL BYPASS). Milepoints: From: To: Milepoints: From: To: .4 Scope: MAJOR WIDENING(O)	FUNDING PHAS SP D SP R	E GA YEAR 2003 2006	KYTC YEAR Total	AMOUNT \$750,000 \$9,500,000 \$10,250,000
BALLARD	2000 2000	01 _ 118.00 Parent No.: 01 _ 118.00	US-60	1.800	WIDEN US-60 TO 4-LANES FROM PROPOSED SOUTHERN BYPASS OF LA CENTER TO 1.0 MILE EAST OF DENIS JONES ROAD. (02CCR) Milepoints: From: 11.815 To: 13.615 Scope: MAJOR WIDENING(O)	FUNDING PHAS SP D	E GA YEAR 2004	KYTC YEAR	AMOUNT \$800,000 \$800,000
BALLARD	1998 1998	01 _ 185.00 Parent No.: 01 _ 185.00	US-51	1.000	POWER WASH AND PAINT THE BRIDGE CARRYING US-51 OVER THE OHIO RIVER BETWEEN WICKLIFFE, KENTUCKY AND CAIRO, ILLINOIS (B21) Milepoints: From: 7.327 To: 8.297 Scope: BRIDGE PAINTING(P)	FUNDING PHAS	E GA YEAR 2003	KYTC YEAR	AMOUNT \$2,500,000 \$2,500,000
BALLARD	2000 2000	01 _ 7000.00 Parent No.: 01 _ 7000.00	KY-286		STRAIGHTEN TWO CURVES ON KY 286 FIVE MILES EAST OF WICKLIFFE (98CCN)(00CCR) Milepoints: From: 5.747 To: 6.2 Scope: RECONSTRUCTION(O)	FUNDING PHAS SP R SP U SP C	E GA YEAR 2002 2002 2003	KYTC YEAR 2003 2003 2004 Total	AMOUNT \$250,000 \$400,000 \$1,000,000 \$1,650,000
BARREN	2000 2000	03 _ 13.00 Parent No.: 03 _ 13.00	I-65	5.000	TENN. STATE LINE- ELIZABETHTOWN; WIDEN TO 6- LANES FROM 0.6MI N OF THE KY 255 I-CHNG (B48) TO 1.0MI S OF THE HART CO. LINE. Milepoints: From: 48 To: 53 Scope: MAJOR WIDENING(O)	FUNDING PHAS NH R NH U	E GA YEAR 2004 2004	KYTC YEAR	AMOUNT \$500,000 \$500,000 \$1,000,000

Page: 4 21 AUG 2002

COUNTY	ITI	EM NO. & PARENT NO	ROUTE	LENGT	H DESCRIPTION	FUND-SCHEDULING INFORMATION	
BARREN HART	2000 2000	03 _ 14.00 Parent No.: 03 _ 14.00	I-65	5.000	TENN. STATE LINE- ELIZABETHTOWN; WIDEN TO 6- LANES FROM 1.0MI S OF THE HART CO. LINE TO 0.4MI N OF THE KY 218 I-CHNG (NH SHARE)	FUNDING PHASE GA YEAR KYTC YEAR NH R 2007 NH U 2007 Total	AMOUNT \$500,000 \$500,000
					Milepoints: From: 53 To: 53.956 Milepoints: From: 53.956 To: 58 Scope: MAJOR WIDENING(O)	i Utai	\$1,000,000
BARREN	2000 2000	03 _ 108.00 Parent No.: 03 _ 108.00	KY-90	10.900	RECONSTRUCT KY-90 EAST OF GLASGOW FROM THE LOUIE B. NUNN PARKWAY TO THE METCALFE COUNTY LINE; WIDEN, REDUCE CURVES, ADD PASSING LANES WHERE FEASIBLE. (00CCR)	FUNDING PHASE GA YEAR KYTC YEAR SP R 2004 SP U 2004 Total Total	AMOUNT \$4,000,000 \$2,500,000 \$6,500,000
					Milepoints: From: 11.131 To: 22.022 Scope: SPOT IMPROVEMENTS(O)		
BARREN	2000 2000	03 - 111.00 Parent No.: 03 - 111.00	KY-255	.320	REALIGN KY-255 SOUTH AND CONSTRUCT OVERPASS AT CSX RAILROAD TO INTERSECT EXISTING US31W/KY255 INTERSECTION. Milepoints: From: 11.3 To: 11.8	FUNDING PHASE GA YEAR KYTC YEAR RRS R 2002 RRS U 2002 RRS C 2003 Total Total	AMOUNT \$700,000 \$600,000 \$2,000,000 \$3,300,000
					Scope: SAFETY-HAZARD ELIM(P)		
BARREN	2002 2002	03 _ 116.00 Parent No.: 03 _ 116.00	-		FEDERAL "TCSP" FUNDING FOR PARK CITY SIDEWALKS. (02KYD) Milepoints: From: To: Scope: TRANSP ENHANCEMENT(P)	FUNDING PHASE GA YEAR KYTC YEAR KYD C 2002 Total	AMOUNT \$53,200 \$53,200
BARREN EDMONSON	2000 1998	03 _ 185.01 Parent No.: 03 _ 185.00	KY-70	5.500	KY70 FROM I-65 IN CAVE CITY TO THE PARK ENTRANCE AT CHAUMONT (SPECIAL FEDERAL APPROPRIATION OF PUBLIC LANDS FUNDS REQUIRED: FUNDS NOT CURRENTLY AVAILABLE FOR R, U & C).(98KYD)	FUNDING PHASE GA YEAR KYTC YEAR HPP D 2002 KYD R 2003 KYD U 2003 KYD C 2005	AMOUNT \$1,075,000 \$5,000,000 \$2,500,000 \$12,000,000
					Milepoints: From: 0 To: 5.17 Milepoints: From: 17.062 To: 17.3 Scope: RECONSTRUCTION(O)	Total	\$20,575,000
BARREN	1996 1996	03 _ 192.01 Parent No.: 03 _ 192.01	-	3.400	GLASGOW OUTER LOOP FR US-31E TO THE LOUIE B. NUNN PARKWAY (CUMBERLAND PARKWAY) E OF GLASGOW. Milepoints: From: To: Scope: NEW ROUTE(O)	FUNDING PHASE GA YEAR KYTC YEAR SP R 2002 SP U 2004 SP C 2005 Total	AMOUNT \$3,000,000 \$1,500,000 \$10,000,000 \$14,500,000
BARREN	2000 1996	03 _ 192.25 Parent No.: 03 _ 192.20	-	1.280	GLASGOW OUTER LOOP: CONSTRUCTION SECTION 1; FROM US-68W NEAR DONNELLY RD. NE TO KY-90 NORTH OF GLASGOW (2000BOP) Milepoints: From: To:	FUNDING PHASE GA YEAR KYTC YEAR SP C 2003 Total	AMOUNT \$7,000,000 \$7,000,000
BARREN	1996 1996	03 _ 192.27 Parent No.: 03 _ 192.20	-	1.950	Scope: NEW ROUTE(O) GLASGOW OUTER LOOP: CONSTRUCTION SECTION 2; FROM KY-90 NORTH OF GLASGOW NE TO US-31E. (2000BOP) Milepoints: From: To:	FUNDING PHASE GA YEAR KYTC YEAR SP C 2002 Total	AMOUNT \$12,922,779 \$12,922,779
BARREN	2002 2002	03 _ 1059.00 Parent No.: 03 _ 1059.00	US-31EX	.100	REPLACE BRIDGE OVER WATER STREET (B58) 0.2MI N OF MAIN STREET/KY-90. (SR=36.4) Milepoints: From: 1.585 To: 1.685 Scope: BRIDGE REPLACEMENT(P)	FUNDING PHASE GA YEAR KYTC YEAR BRO D 2003 BRO R 2005 BRO U 2005 BRO C 2006	AMOUNT \$200,000 \$300,000 \$200,000 \$475,000

Page: 5 21 AUG 2002

COUNTY	ITI	EM NO. & PARENT NO	ROUTE	LENGT	H DESCRIPTION	FU	ND-SCHE	DULING IN	IFORMATION	
BARREN	2002	03 _ 1060.00	KY-255	.100	REPLACE BRIDGE OVER SINKING	FUNDING	PHASE	GA YEAR	KYTC YEAR	AMOUNT
		Parent No .:			CREEK (B39) 1.4MI S OF JCT. US-68. (SR=42.5)	BRX	D	2005		\$150,000
	2002	03 - 1060.00			Milepoints: From: 4.92 To: 5.02	BRX	R	2007		\$100,000
					Scope: BRIDGE REPLACEMENT(P)	BRX	U	2007		\$75,000
						BRX	С	2008		\$600,000
									Total	\$925,000
BARREN	1998	03 _ 7000.00	-	2.000	CONSTRUCT OUTER LOOP	FUNDING	PHASE	GA YEAR	KYTC YEAR	AMOUNT
	1350	Parent No.:			AROUND GLASGOW FROM US 68,	SP	R	2003		\$2,000,000
	1998	03 - 7000.00			WEST OF GLASGOW TO THE LOUIE B. NUNN PARKWAY	SP	U	2003		\$2,000,000
					(CUMBERLAND PARKWAY), WEST	SP	c	2005		\$15,000,000
					OF GLASGOW, INCLUDING AN	0.	Ũ	2000	Total	
					INTERCHANGE AT THE LOUIE B. NUNN PKWY. (98CCN)				TOLAT	\$17,800,000
					Milepoints: From: To:					
					Scope: NEW ROUTE(O)					
ВАТН	1996	09 _ 121.30	KY-11	4.000	I-64 TO FLEMINGSBURG; FROM .4	FUNDING	PHASE	GA YEAR	KYTC YEAR	AMOUNT
		Parent No.:			M N OF JUNCTION WITH KY-36	STP	C	2003		\$8,500,000
	1996	09 _ 121.30			(BALD EAGLE RD.) TO .05 M S JUNCTION KY-1106 (PHASE II	- OIF	0	2003	Total	
					DESIGN)				Total	\$8,500,000
					Milepoints: From: 4.182 To: 8.167					
					Scope: MAJOR WIDENING(O)					
BATH	2002	09 _ 1057.00	CR-1309	.100	REPLACE BRIDGE OVER BRANCH	FUNDING	PHASE	GA YEAR	KYTC YEAR	AMOUNT
		Parent No .:			OF LITTLE FLAT CREEK (C16) 2.5MI NORTH SW-JCT. KY-11. (SR=23.4)	BRZ	D	2005		\$190,000
	2002	09 - 1057.00			· · · · · ·	BRZ	R	2007		\$200,000
					Milepoints: From: To: Scope: BRIDGE REPLACEMENT(P)	BRZ	U	2007		\$150,000
					Scope. BRIDGE REFERCEMENT(F)	BRZ	С	2008		\$600,000
									Total	\$1,140,000
BATH	1998	09 _ 2002.00	I-64	5.900	I-64 FROM MP 123.02, US 60 TO MP	FUNDING	PHASE	GA YEAR	KYTC YEAR	AMOUNT
		Parent No.:			128.96, ROWAN CO. LINE	IM	D	2003		\$300,000
	1998	09 - 2002.00			Milepoints: From: 123.02 To: 128.96	IM	С	2004		\$7,000,000
					Scope: PAVEMENT REHAB-INT(P)				Total	\$7,300,000
BATH	2002	09 _ 2002.01	I-64	5.900	I-64 FROM MP 123.02, US 60 TO MP	FUNDING	PHASE	GA YEAR	KYTC YEAR	AMOUNT
	2002	Parent No.:			128.96, ROWAN CO. LINE.	IM	C	2005		\$11,000,000
	1998	09 - 2002.00			(ADDITIONAL FUNDING FOR C PHASE)		C	2005	Tatal	
									Total	\$11,000,000
					Milepoints: From: 123.02 To: 128.96 Scope: PREFINANCD CONVRSN(P)					
ELL	2000	11 _ 102.00	-	.500	CONSTRUCT BRIDGE AND	FUNDING	PHASE	GA YEAR	KYTC YEAR	AMOUNT
	2000	Parent No.:			APPROACHES FROM US-119 TO THE		R	2002		\$25,000
	2000	11 _ 102.00			ASHER INDUSTRIAL SITE. (DESIGN BY BELL COUNTY AS PER	SP	U	2002		\$25,000
					AGREEMENT)	SP	c	2002		\$10,000,000
					Milepoints: From: To:		č		Total	
					Scope: NEW ROUTE(O)					\$10,075,000
ELL	2000	11 _ 110.00	KY-441	.800	CONSTRUCT NEW ROUTE FROM	FUNDING	PHASE	GA YEAR	KYTC YEAR	AMOUNT
		Parent No .:			KY441 TO US25E IN MIDDLESBORO.	SP	D	2005		\$600,000
	2000	11 - 110.00			Milepoints: From: To: Scope: NEW ROUTE(O)				Total	\$600,000
			101.5							
ELL	1996	11 _ 217.00	KY-66	.900	RECONSTRUCT KY-66 FR 500' S OF NCL PINEVILLE TO KY-221	FUNDING	PHASE	GA YEAR	KYTC YEAR	AMOUNT
	4000	Parent No.:				STP	R	2005		\$1,650,000
	1996	11 _ 217.00			Milepoints: From: .7 To: 1.568 Scope: RECONSTRUCTION(O)	STP	U	2006		\$600,000
						STP	С	2008		\$4,500,000
									Total	\$6,750,000

Page: 6 21 AUG 2002

COUNTY	ІТ	EM NO. & PARENT NO	ROUTE	LENGT	H DESCRIPTION	FUND-SCHEDULING INFORMATION
BELL	2000 2000	11 _ 909.00 Parent No.: 11 _ 909.00	US-25E	.100	ADD RIGHT TURN LANE SOUTHBOUND AT THE INTERSECTION OF US-25E AND CUMBERLAND AVENUE IN MIDDLESBORO. Milepoints: From: 1.669 To: 1.769 Scope: SAFETY-HAZARD ELIM(P)	FUNDING PHASE GA YEAR KYTC YEAR AMOUNT HES R 2002 \$100,000 HES C 2003 \$90,000 Total \$190,000 \$190,000
BOONE	2000 2000	06 _ 9.00 Parent No.: 06 _ 9.00	I-275	.600	I-275 BRIDGE OVER THE OHIO RIVER NEAR LAWRENCEBURG, INDIANA (B52); JOINT PROJECT WITH INDIANA TO PERFORM FRACTURE CRITICAL INSPECTION. Milepoints: From: 13.275 To: 13.892 Scope: BRIDGE INSPECTION(P)	FUNDING PHASE GA YEAR KYTC YEAR AMOUNT IM C 2005 \$13,000 Total \$13,000
BOONE	2000 2000	06 _ 10.00 Parent No.: 06 _ 10.00	I-71	.100	ADD RESTROOM FACILITY TO I-71 WEIGH STATION IN BOONE COUNTY. (DESIGN AUTHORIZED UNDER ITEM NO. 99-44.00) Milepoints: From: 75.376 To: 75.476 Scope: WEIGH STA REHAB(P)	FUNDING PHASE GA YEAR KYTC YEAR AMOUNT IM R 2002 \$50,000 IM C 2003 \$475,000 Total \$525,000 \$525,000
BOONE	1996 1996	06 - 64.01 Parent No.: 06 - 64.01	US-42	2.500	UNION-FLORENCE ROAD RECONSTRUCT US-42 FR KY-536 AT UNION NE TO URBAN BOUNDARY Milepoints: From: 10.17 To: 12.656 Scope: MAJOR WIDENING(O)	FUNDING PHASE GA YEAR KYTC YEAR AMOUNT STP C 2002 \$9,000,000 Total \$9,000,000
BOONE KENTON	1998 1998	06 _ 101.00 Parent No.: 06 _ 101.00	KY-536	.623	MT ZION ROAD; CONSTRUCT GRADE SEPARATION @ CNO & TP RAILROAD LOCATED 0.7 MILE EAST OF INTERSTATE 75 Milepoints: From: 14.133 To: 14.746 Milepoints: From: 0 To: .01 Scope: SAFETY-HAZARD ELIM(P)	FUNDING PHASE GA YEAR KYTC YEAR AMOUNT RRS C 2002 \$4,000,000 Total \$4,000,000
BOONE	2000 2000	06 . 152.00 Parent No.: 06 . 152.00	KY-237	3.800	RECONSTRUCT AND WIDEN KY- 237 (NORTH BEND ROAD) FROM I- 275 NORTH 3 MILES TOWARD KY-8 (BOONE COUNTY HAS CONTRIBUTED \$1 MILLION TOWARD PROJECT AS PER AGREEMENT). (00CCR) Milepoints: From: 8.972 To: 12.803	FUNDING PHASE GA YEAR KYTC YEAR AMOUNT STP R 2006 \$4,000,000 STP U 2007 \$2,500,000 Total \$6,500,000
BOONE	2000 2000	06 _ 158.00 Parent No.: 06 _ 158.00	KY-536	3.000	Scope: RECONSTRUCTION(O) RECONSTRUCT KY-536 TO A 3- LANE URBAN SECTION FROM 1500' WEST OF US-42 TO I-75 (MP 10.4 TO MP 13.4) (00CCR) Milepoints: From: 10.4 To: 13.4 Scope: RECONSTRUCTION(O)	FUNDING PHASE GA YEAR KYTC YEAR AMOUNT STP R 2006 \$3,500,000 STP U 2007 \$2,500,000 Total \$6,000,000
BOONE	1996 1996	06 - 316.01 Parent No.: 06 - 316.01	KY-1017	1.400	WIDEN TURFWAY RD FR US-25 TO KY-717 NEAR TURFWAY PARK (00CCR) Milepoints: From: 0 To: 1.437 Scope: MAJOR WIDENING(O)	FUNDING PHASE GA YEAR KYTC YEAR AMOUNT SP R 2002 \$1,325,000 SP U 2003 \$580,000 SP C 2004 \$8,700,000 Total \$10,605,000 \$10,605,000
BOONE CAMPBELL	2000 2000	06 . 331.02 Parent No.: 06 . 331.02	-		VARIOUS NORTHERN KY AREA CMAQ FUNDED PROJECTS Milepoints: From: To: Milepoints: From: To: Scope: CONGESTION MITIGTN(O)	FUNDING PHASE GA YEAR KYTC YEAR AMOUNT CM C 2004 \$1,700,000 Total \$1,700,000

Page: 7 21 AUG 2002

COUNTY	т	EM NO. & PARENT NO	ROUTE	LENGTH	DESCRIPTION	FUND-S	CHEDULING I	NFORMATION	
BOONE	1996 1996	06 _ 351.00 Parent No.: 06 _ 351.00	US-25		DRY RIDGE-FLORENCE ROAD; 3- LANE US-25 FR KY-1829 (INDUSTRIAL ROAD) TO KY-338 AT RICHWOOD	FUNDING PHA STP R STP L	2006		AMOUNT \$6,000,000 \$5,000,000
					lepoints: From: 4.9 To: 9.3 cope: MINOR WIDENING(O)			Total	\$11,000,000
BOONE	2000 1996	06 _ 965.00 Parent No.: 99 _ 206.20	KY-842	Mi	RECONSTRUCT INTERSECTION AT TAMARACK DRIVE IN FLORENCE ADDING LEFT TURN LANES IN BOTH DIRECTIONS (2000BOP) lepoints: From: 2.245 To: 2.345 sope: SAFETY-HAZARD ELIM(P)	FUNDING PHA HES R HES U HES C	2002 2002	KYTC YEAR Total	AMOUNT \$5,000 \$35,000 \$300,000 \$340,000
BOONE CAMPBELL	2002 2002	06 _ 966.00 Parent No.: 06 _ 966.00	-	Mi Mi	DEDICATED FEDERAL-AID STP FUNDS EARMARKED FOR NKY URBANIZED AREA AND SUBJECT TO MPO CONTROL lepoints: From: To: lepoints: From: To: xope: MATCHED FED FUNDS(O)	FUNDING PHA SNK C		KYTC YEAR	AMOUNT \$4,200,000 \$4,200,000
BOONE CAMPBELL	2002 2002	06 _ 966.01 Parent No.: 06 _ 966.01	-	Mi Mi	DEDICATED FEDERAL-AID STP FUNDS EARMARKED FOR NKY URBANIZED AREA AND SUBJECT TO MPO CONTROL lepoints: From: To: lepoints: From: To: sope: MATCHED FED FUNDS(O)	FUNDING PHA SNK C		KYTC YEAR	AMOUNT \$4,200,000 \$4,200,000
BOONE	2000 1996	06 _ 974.00 Parent No.: 99 _ 206.10	I-75	Mi	INSTALL OVERHEAD DYNAMIC MESSAGE SIGN (2000BOP) lepoints: From: 172 To: 179 xope: SAFETY-HAZARD ELIM(P)	FUNDING PHA HES C		KYTC YEAR	AMOUNT \$300,000 \$300,000
BOONE CAMPBELL	2000 1998	06 _ 974.01 Parent No.: 06 _ 1044.03	I-75	Mi Mi	INSTALL OVERHEAD DYNAMIC MESSAGE SIGN (2000BOP) lepoints: From: 172 To: 179 lepoints: From: To: xope: SAFETY-HAZARD ELIM(P)	FUNDING PHA		KYTC YEAR	AMOUNT \$250,000 \$250,000
BOONE	1996 1996	06 _ 979.00 Parent No.: 99 _ 206.10	US-42	Mi	RECONSTRUCT INTERSECTION WITH KY338 AT BEAVERLICK TO CORRECT GEOMETRICS. (2000BOP) lepoints: From: 5.097 To: 5.197 xope: SAFETY-HAZARD ELIM(P)	FUNDING PHA HES R HES L HES C	2002 2002	KYTC YEAR Total	AMOUNT \$100,000 \$50,000 \$250,000 \$400,000
BOONE CAMPBELL	1998 1996	06 . 1044.03 Parent No.: 99 . 219.02	-	Mi Mi	ARTIMIS REGIONAL TRAFFIC MANAGEMENT SYSTEM (KYTC SHARE) (2000BOP) lepoints: From: To: lepoints: From: To: sope: CONGESTION MITIGTN(O)	FUNDING PHA CM C		KYTC YEAR Total	AMOUNT \$1,250,000 \$1,250,000
BOONE CAMPBELL	1998 1998	06 _ 1044.04 Parent No.: 06 _ 1044.04	-	Mi Mi	ARTIMIS REGIONAL TRAFFIC MANAGEMENT SYSTEM (KYTC SHARE) lepoints: From: To: lepoints: From: To: xope: CONGESTION MITIGTN(O)	FUNDING PHA CM C		KYTC YEAR	AMOUNT \$1,700,000 \$1,700,000
BOONE CAMPBELL	1998 1998	06 _ 1044.05 Parent No.: 06 _ 1044.05	-	Mi Mi	ARTIMIS REGIONAL TRAFFIC MANAGEMENT SYSTEM (KYTC SHARE) lepoints: From: To: lepoints: From: To: cope: CONGESTION MITIGTN(O)	FUNDING PHA CM C		KYTC YEAR Total	AMOUNT \$1,500,000 \$1,500,000

Page: 8 21 AUG 2002

COUNTY	ITI	EM NO. & PARENT NO	ROUTE	LENGT	H DESCRIPTION	FUN	ID-SCHE	EDULING I	NFORMATION	
BOONE	2000	06 _ 1046.00	CS-3011	.100	REPLACE BRIDGE & APPROACHES	FUNDING	PHASE	GA YEAR	KYTC YEAR	AMOUNT
		Parent No.:			AT NS (CNO&TP) SYSTEM 100' E	BRZ	R	2003		\$1,000,000
	2000	06 - 1046.00			US-25 ON HIGH ST IN WALTON (RR604).(NON-COMPLIANCE	BRZ	U	2003		\$1,000,000
					COUNTY)	BRZ	c	2003		\$1,200,000
					Milepoints: From: To:	DIVE	U	2005	Tatal	
					Scope: BRIDGE REPLACEMENT(P)				Total	\$2,260,000
BOONE		0000040	I-275		CONSTRUCT NEW INTERCHANGE	FUNDING			KYTC YEAR	AMOUNT
BOONE	2000	06 _ 8000.10 Parent No.:	12/0		AT I-275 AND KY-20 NEAR		-		KITC TEAK	
	2000	06 - 8000.10			GREATER CINCINNATI AIRPORT	SP	D	2002		\$1,000,000
	2000	00 1 0000.10			(00CCN)				Total	\$1,000,000
					Milepoints: From: 4.842 To: 4.942 Scope: PE & ENVIRONMENTAL(O)					
BOONE	2002	06 _ 8000.11	I-275		CONSTRUCT NEW INTERCHANGE AT I-275 AND KY-20 NEAR	FUNDING	PHASE	GA YEAR	KYTC YEAR	AMOUNT
		Parent No.:			GREATER CINCINNATI AIRPORT.	NH	D	2003		\$1,500,000
	2000	06 _ 8000.10			Milepoints: From: 4.842 To: 4.942	NH	R	2006		\$3,000,000
					Scope: NEW INTERCHANGE(O)	NH	U	2007		\$2,500,000
						NH	С	2008		\$5,000,000
									Total	\$12,000,000
BOONE	2000	06 _ 8001.00	KY-237	4.681	RECONSTRUCT AND WIDEN KY-	FUNDING	PHASE	GA YEAP	KYTC YEAR	AMOUNT
	2000	06 _ 8001.00 Parent No.:	207	4.001	237 FROM KY-18 TO US-42 AT GUN					
	2000	06 - 8001.00			POWDER (00CCN).	SP	R	2005		\$2,000,000
	2000				Milepoints: From: 0 To: 4.681	SP	U	2005		\$1,500,000
					Scope: RECONSTRUCTION(O)				Total	\$3,500,000
BOURBON	1996	07 _ 310.01	US-68	13.300	PARIS-MAYSVILLE ROAD;	FUNDING	PHASE	GA YEAR	KYTC YEAR	AMOUNT
NICHOLAS		Parent No.:			RECONSTRUCT FR PARIS BYPASS	NH	D	2003		\$1,000,000
	1996	07 _ 310.01			TO KY-32 AT CARLISLE (PHASE II DESIGN)				Total	\$1,000,000
					Milepoints: From: 2.36 To: 8.5					\$1,000,000
					Milepoints: From: .4 To: 4.827					
					Scope: MAJOR WIDENING(O)					
BOURBON	2000	07 _ 310.10	US-68	5.000	PARIS-MAYSVILLE ROAD;	FUNDING	PHASE	GA YEAR	KYTC YEAR	AMOUNT
		Parent No.:			RECONSTRUCT FR PARIS BYPASS	NH	R	2004		\$4,771,000
	1996	07 _ 310.01			TO MILLERSBURG (SECTION 1)	NH	U	2004		\$2,480,000
					, ,	NH	c	2008		\$12,300,000
					Milepoints: From: 2.36 To: 8.5		0	2000	Total	
					Scope: MAJOR WIDENING(O)				Total	\$19,551,000
BOURBON	2000	07 _ 310.20	US-68	4.400	PARIS-MAYSVILLE ROAD;	FUNDING	PHASE	GA YEAR	KYTC YEAR	AMOUNT
NICHOLAS		Parent No.:			CONSTRUCT MILLERSBURG BYPASS	NH	R	2005		\$2,104,000
	1996	07 _ 310.01			(SECTION 2)	NH	U	2005		\$1,395,000
					Milepoints: From: To:	SP	С	2006		\$12,147,000
					Milepoints: From: To:				Total	\$15,646,000
					Scope: MAJOR WIDENING(O)					
BOURBON	2000	07 _ 1100.00	CR-1214	.100	REPLACE BRIDGE & APPROACHES	FUNDING	PHASE	GA YEAR	KYTC YEAR	AMOUNT
		Parent No.:			OVER CSX RAILROAD AT KISERTON, 1.8 MILES EAST OF US-	BRZ	R	2003		\$150,000
	2000	07 - 1100.00			27 JCT. (RR605)	BRZ	U	2003		\$50,000
					Milepoints: From: To:	BRZ	С	2005		\$500,000
					Scope: BRIDGE REPLACEMENT(P)				Total	\$700,000
			KV 2204	400		EL MONTO	DUAGE	04.1/515		
BOURBON	2000	07 _ 1104.00	KY-3364	.100	REPLACE BRIDGE & APPROACHES AT STRODES CREEK 2.1 MILES	FUNDING				AMOUNT
	2000	Parent No.:			EAST OF JUNCTION WITH KY-627	BRX	R	2002	2003	\$100,000
	2000	07 _ 1104.00			(B56)	BRX	U	2002	2003	\$50,000
					Milepoints: From: 2.061 To: 2.161	BRX	С	2004		\$550,000

Page: 9 21 AUG 2002

COUNTY	IT	EM NO. & PARENT NO	ROUTE	LENGT	H DESCRIPTION	FU	ND-SCH	EDULING IN	FORMATION	
BOURBON	2002	07 _ 1110.00	CR-1214	.100	REPLACE BRIDGE OVER STONER	FUNDING	PHASE	GA YEAR	KYTC YEAR	AMOUNT
		Parent No.:			CREEK (C37) 2.0MI E JCT. US-27.	BRZ	D	2005		\$240,000
	2002	07 - 1110.00			(SR=42.1)	BRZ	R	2007		\$200,000
					Milepoints: From: To:	BRZ	U	2007		\$150,000
					Scope: BRIDGE REPLACEMENT(P)	BRZ	С	2008		\$850,000
									Total	\$1,440,000
			I-64	100				0.0.1/5.0.5		
BOYD	2000	09 _ 60.00	1-04	.400	RECONSTRUCT I-64/KY-180 INTERCHANGE @ CANNONSBURG		-	GA YEAR	KYTC YEAR	AMOUNT
	2000	Parent No.: 09 - 60.00			(98CCR)	IM	R	2002		\$300,000
	2000	00 - 00.00			Milepoints: From: 185.26 To: 185.66	IM	U	2002		\$100,000
					Scope: I-CHANGE RECONST(O)	IM	С	2004		\$10,000,000
									Total	\$10,400,000
BOYD	2000	09 _ 60.01	I-64	.400	RECONSTRUCT I-64/KY-180	FUNDING	PHASE	GA YEAR	KYTC YEAR	AMOUNT
		Parent No .:			INTERCHANGE @ CANNONSBURG (98CCR) (ADDITIONAL FUNDING	IM	С	2005		\$10,000,000
	2000	09 - 60.00			FOR C PHASE)				Total	\$10,000,000
					Milepoints: From: 185.26 To: 185.66					ψι0,000,000
					Scope: PREFINANCD CONVRSN(O)					
BOYD	2002	09 _ 60.02	I-64	.400	RECONSTRUCT I-64/KY-180	FUNDING	PHASE	GA YEAR	KYTC YEAR	AMOUNT
		Parent No .:			INTERCHANGE @ CANNONSBURG. (ADDITIONAL FUNDING FOR C	L IM	С	2006		\$5,000,000
	2000	09 - 60.00			PHASE)				Total	\$5,000,000
					Milepoints: From: 185.26 To: 185.66				- otai	\$3,000,000
					Scope: PREFINANCD CONVRSN(O)					
BOYD	1998	09 _ 112.00	US-23S	.500	POWER WASH AND PAINT THE 12TH			GA YEAR	KYTC YEAR	AMOUNT
	1990	Parent No.:			STREET BRIDGE IN ASHLAND,		C			
	1998	09 - 112.00			WHICH CARRIES US-23S OVER THE	NH	C	2004		\$2,000,000
					OHIO RIVER (ANTICIPATED PARTICIPATION BY OHIO \$ 300,000)				Total	\$2,000,000
					(B58)					
					Milepoints: From: .027 To: .483					
					Scope: BRIDGE PAINTING(P)					
BOYD	2000	09 _ 114.00	US-23S	.400	POWER WASH AND PAINT THE 13TH	FUNDING	PHASE	GA YEAR	KYTC YEAR	AMOUNT
		Parent No.:			STREET OHIO RIVER BRIDGE AT ASHLAND, KY WHICH CARRIES US	NH	С	2006		\$1,250,000
	2000	09 - 114.00			23S OVER OHIO RIVER (B40).				Total	\$1,250,000
					Milepoints: From: .045 To: .476					+1,200,000
					Scope: BRIDGE PAINTING(P)					
BOYD	1996	09 _ 129.00	-	6.300	ASHLAND URBAN PENETRATOR	FUNDING	PHASE	GA YEAR	KYTC YEAR	AMOUNT
		Parent No .:			FROM I-64 TO DOWNTOWN ASHLAND.	STP	D	2005		\$1,000,000
	1996	09 - 129.00							Total	\$1,000,000
					Milepoints: From: To: Scope: SCOPING STUDY(O)					ψ1,000,000
			KV-5	700						
BOYD	1998	09 _ 141.00	KY-5	.700	RECONSTRUCT KY-5 BETWEEN MILEPOINTS 8.0 AND 8.7 TO RAISE		-	GA YEAR	KYTC YEAR	AMOUNT
	1998	Parent No.: 09 _ 141.00			ABOVE FLOODSTAGE.	SP	D	2004		\$300,000
	1990	55 <u>141.00</u>			Milepoints: From: 8 To: 8.7	SP	R	2006		\$500,000
					Scope: RECONSTRUCTION(O)	SP	U	2006		\$100,000
									Total	\$900,000
OYD	2000	09 _ 1050.00	KY-752	.100	REPLACE BRIDGE & APPROACHES	FUNDING	PHASE	GA YEAR	KYTC YEAR	AMOUNT
		Parent No.:			AT DURBIN CREEK, 0.8 MILE WEST	BRX	D	2004		\$100,000
	2000	09 - 1050.00			OF NEW US-23 (B34)	BRX	R	2004		\$100,000
					Milepoints: From: 5.076 To: 5.176	BRX	U	2005		\$100,000
					Scope: BRIDGE REPLACEMENT(P)	BRX	c	2005		\$450,000
							-		Total	
									ı oldı	\$750,000

Page: 10 21 AUG 2002

COUNTY	ш	EM NO. & PARENT NO	ROUTE	LENGT	H DESCRIPTION	FUND-SCH	EDULING IN	FORMATION	
BOYD	2002	09 _ 1053.00	KY-3293	.100	REPLACE BRIDGE OVER EAST FK-	FUNDING PHASE	GA YEAR	KYTC YEAR	AMOUNT
		Parent No.:			W. SANDY RIVER (B67) 15 FEET	BRX D	2005		\$75,000
	2002	09 - 1053.00			EAST JCT. KY-5. (SR=37.3)	BRX R	2005		\$100,000
					Milepoints: From: .05 To: .15				
					Scope: BRIDGE REPLACEMENT(P)	BRX U	2007		\$75,000
						BRX C	2008		\$350,000
								Total	\$600,000
BOYD	2002	09 _ 1054.00	KY-168	.100	REPLACE BRIDGE OVER KEYS	FUNDING PHASE	GA YEAR	KYTC YEAR	AMOUNT
		Parent No.:			CREEK (B14) 2.5MI NW OF JCT. US-	BRO D	2004		\$150,000
	2002	09 - 1054.00			23. (SR=40.7)				
					Milepoints: From: 2.65 To: 2.75	BRO R	2006		\$200,000
					Scope: BRIDGE REPLACEMENT(P)	BRO U	2006		\$125,000
						BRO C	2008		\$650,000
								Total	\$1,125,000
OYD	2002	09 _ 1056.00	-	.100	REPLACE BRIDGE OVER LITTLE	FUNDING PHASE	GA YEAR	KYTC YEAR	AMOUNT
		Parent No.:			HOOD CREEK (C28) 0.15MI S JCT.	BRZ D	2005		\$100,000
	2002	09 - 1056.00			KY-168. (SR=14.2)				
		.,			Milepoints: From: To:	BRZ R	2007		\$100,000
					Scope: BRIDGE REPLACEMENT(P)	BRZ U	2007		\$75,000
						BRZ C	2008		\$400,000
								Total	\$675,000
OYLE	1996	07 _ 210.00	KY-2168	1.800	EXTEND NEW CONNECTOR FROM	FUNDING PHASE	GA YEAP	KYTC YEAR	AMOUNT
	1330	Parent No.:	2.50		KY33 TO KY34 NE OF DANVILLE		-		
	1996	Parent No.: 07 _ 210.00			Milepoints: From: To:	SP R	2004		\$3,600,000
	1990	57 _ 210.00			Scope: NEW ROUTE(O)	SP U	2005		\$500,000
					Scope. NEW ROUTE(U)	SP C	2006		\$5,000,000
								Total	\$9,100,000
BOYLE	1996	07 _ 211.00	US-150B	2.300	WIDEN US-150B TO 4-LANES FROM	FUNDING PHASE	GA YEAP	KYTC YEAR	AMOUNT
	1330	Parent No.:			US-127 TO US-150 SOUTH OF	L			
	1996	07 - 211.00			DANVILLE (00CCR)	SP C	2005		\$5,000,000
	1330	57 - 211.00			Milepoints: From: 0 To: 2.272			Total	\$5,000,000
					Scope: MAJOR WIDENING(O)				
OYLE	2000	07 _ 1093.00	US-68	.100	REPLACE BRIDGE & APPROACHES OVER DRY FORK AT MERCER CO	FUNDING PHASE		KYTC YEAR	AMOUNT
MERCER	· · · ·	Parent No.:			LINE (B17)	BRO R	2002	2003	\$50,000
	2000	07 - 1093.00				BRO U	2002	2003	\$25,000
					Milepoints: From: 9.822 To: 9.83	BRO C	2003	2004	\$300,000
					Milepoints: From: 0 To: .092			Total	
					Scope: BRIDGE REPLACEMENT(P)			, otai	\$375,000
OYLE	2000	07 _ 8004.00	US-150	.100	REFURBISH BRIDGE ON US-150 OVER SOUTHERN RAILROAD NEAR	FUNDING PHASE	GA YEAR	KYTC YEAR	AMOUNT
		Parent No.:			CENTRE COLLEGE (00CCN)	SP C	2003		\$1,000,000
	2000	07 - 8004.00						Total	\$1,000,000
					Milepoints: From: 13.45 To: 13.55 Scope: BRIDGE REHAB(P)				φι,υυυ,υυυ
			KV-10	5 200					AMOUNT
BRACKEN	2000	06 _ 292.20	KY-19	5.300	BROOKSVILLE TO AUGUSTA SECTION 2: RECONSTRUCT KY-19	FUNDING PHASE	GA YEAR	KYTC YEAR	AMOUNT
		Parent No.:			FROM BERLIN ROAD (KY 875) TO	SP C	2003		\$8,500,000
	1996	06 - 292.00			AUGUSTA (98CCR)			Total	\$8,500,000
					Milepoints: From: 12.2 To: 17.503				\$5,000,000
					Scope: RECONSTRUCTION(O)				
RACKEN	1998	06 - 355.05	KY-8		OPERATION OF AUGUSTA FERRY	FUNDING PHASE	GA YEAR	KYTC YEAR	AMOUNT
		Parent No.:			(98CCR)	SP C	2003		\$125,000
	1998	06 - 355.05			Milepoints: From: 13.1 To: 13.2 Scope: FERRY OPERATION(P)			Total	\$125,000
			KV 0		, , ,		0.0.1	10/76 1/7-	
BRACKEN	1998	06 _ 355.06	KY-8		OPERATION OF AUGUSTA FERRY (98CCR)	FUNDING PHASE	ga year	KYTC YEAR	AMOUNT
		Parent No.:			. ,	SP C	2004		\$125,000
		00 055.00			Miles sister Essential To 40.0				
	1998	06 _ 355.06			Milepoints: From: 13.1 To: 13.2 Scope: FERRY OPERATION(P)			Total	\$125,000

Page: 11

KENTUCKY TRANSPORTATION CABINET SIX YEAR HIGHWAY PLAN FY-2002 THRU FY-2008

To: 13.2

FUND-SCHEDULING INFORMATION

2005

Total

Total

\$14,150,000

FUNDING PHASE GA YEAR KYTC YEAR

С

SP

DESCRIPTION

OPERATION OF AUGUSTA FERRY

Milepoints: From: 13.1

Scope: FERRY OPERATION(P)

COUNTY

BRACKEN

BRACKEN

BRACKEN

ITEM NO. & PARENT NO

06 _ 355.07

06 - 355.07

Parent No.:

2000

2000

ROUTE

KY-8

LENGTH

2000	06 _ 355.08	KY-8	OPERATION OF AUGUSTA FERRY	FUNDING PHASE GA YEAR KYTC YEAR	AMOUNT
	Parent No.:		Milepoints: From: 13.1 To: 13.2	SP C 2006	\$125,000
2000	06 - 355.08		Scope: FERRY OPERATION(P)	Total	\$125,000
2000	06 _ 1047.00	KY-1951 .100	REPLACE BRIDGE & APPROACHES AT FORK OF SNAG CREEK 1.5MI	FUNDING PHASE GA YEAR KYTC YEAR	AMOUNT
2000	Parent No.: 06 - 1047.00		WEST OF KY-1109 (B16).	BRX D 2003	\$50,000
2000	00 - 1047.00		Milepoints: From: 2.372 To: 2.472	BRX R 2005	\$20,000
			Scope: BRIDGE REPLACEMENT(P)	BRX U 2005	\$5,000
				BRX C 2006	\$225,000
				Total	\$300,000
2000	06 _ 1050.00	KY-435 .100	REPLACE BRIDGE & APPROACHES AT BIG BRACKEN CREEK 2.7 MI SE	FUNDING PHASE GA YEAR KYTC YEAR	AMOUNT
	Parent No.:		OF KY-8 (B09).	BRX R 2004	\$20,000
2000	06 _ 1050.00		Milepoints: From: 3.827 To: 3.927	BRX U 2004	\$20,000
			Scope: BRIDGE REPLACEMENT(P)	BRX C 2005	\$600,000
			· · · · · · · · · · · · · · · · · · ·	Total	\$640,000
2000	06 _ 1051.00	CR-1116 .100	REPLACE BRIDGE & APPROACHES AT NORTH FORK LICKING RIVER @	FUNDING PHASE GA YEAR KYTC YEAR	AMOUNT
	Parent No.:		THE ROBERTSON COUNTY LINE	BRZ D 2003	\$125,000
2000	06 - 1051.00		(C10).	BRZ R 2004	\$150,000
				BR7 11 2005	\$100.000

									Total	\$300,000
BRACKEN	2000 2000	06 _ 1050.00 Parent No.: 06 _ 1050.00	KY-435	.100	REPLACE BRIDGE & APPROACHES AT BIG BRACKEN CREEK 2.7 MI SE OF KY-8 (B09). Milepoints: From: 3.827 To: 3.927 Scope: BRIDGE REPLACEMENT(P)	FUNDING PH BRX BRX BRX	HASE G R U C	2004 2004 2005	KYTC YEAR	AMOUNT \$20,000 \$20,000 \$600,000 \$640,000
BRACKEN	2000 2000	06 - 1051.00 Parent No.: 06 - 1051.00	CR-1116	.100	REPLACE BRIDGE & APPROACHES AT NORTH FORK LICKING RIVER @ THE ROBERTSON COUNTY LINE (C10). Milepoints: From: To: Scope: BRIDGE REPLACEMENT(P)	FUNDING PH BRZ BRZ BRZ BRZ	HASE G D R U C	2003 2004 2005 2006	KYTC YEAR	AMOUNT \$125,000 \$150,000 \$100,000 \$500,000 \$875,000
BRACKEN	2002 2002	06 _ 8100.00 Parent No.: 06 _ 8100.00	KY-10	6.600	PLANNING STUDY FOR RECONSTRUCTION OF KY-10 FROM BROOKSVILLE TO GERMANTOWN. (02CCN) Milepoints: From: 14.093 To: 20.669 Scope: SCOPING STUDY DP (O)	FUNDING PH	HASE G	2003	KYTC YEAR	AMOUNT \$200,000 \$200,000
BREATHITT	1996 1996	10 _ 270.20 Parent No.: 10 _ 270.11	KY-15	1.100	HAZARD-JACKSON SECTION 10: FROM 1.1 MILES NORTH OF KY-476 NEAR HADDIX TO THE KENTUCKY RIVER. (G&D) Milepoints: From: To: Scope: RELOCATION(O)	FUNDING PH	HASE G	2004	KYTC YEAR	AMOUNT \$100,000 \$100,000
BREATHITT	2000 1996	10 _ 270.30 Parent No.: 10 _ 270.11	KY-15	.100	HAZARD-JACKSON SECTION 11: BRIDGE OVER KY 15, KY RIVER AND CSX RR. (G&D) Milepoints: From: To: Scope: RELOCATION(O)	FUNDING PH	HASE G	2004	KYTC YEAR	AMOUNT \$150,000 \$150,000
BREATHITT	2000 1996	10 _ 270.40 Parent No.: 10 _ 270.11	KY-15	2.200	HAZARD-JACKSON SECTION 12: FR THE KY RIVER TO LICK BRANCH. (G&D) Milepoints: From: To: Scope: RELOCATION(O)	FUNDING PH	HASE G	2004	KYTC YEAR	AMOUNT \$250,000 \$250,000
BREATHITT	2000 1996	10 _ 270.60 Parent No.: 10 _ 270.11	KY-15	.700	HAZARD-JACKSON SECTION 14: FROM 0.12 M N OF OLD KY 30 TO 0.43 M N OF KY 15 AT JACKSON. (G&D)	FUNDING PH NH NH	HASE G U C	A YEAR 2002 2003	KYTC YEAR 2005	AMOUNT \$850,000 \$13,300,000

Milepoints: From:

Scope: RELOCATION(O)

To:

21 AUG 2002

AMOUNT

\$125,000

\$125,000

Page: 12 21 AUG 2002

COUNTY	IT	EM NO. & PARENT NO	ROUTE	LENGT	H DESCRIPTION	FUND-SC	HEDULING I	NFORMATION	
BREATHITT	2002 2000	10 _ 270.61 Parent No.: 10 _ 270.60	KY-15	.700	HAZARD-JACKSON SECTION 14: FROM 0.12 M N OF OLD KY 30 TO 0.43 M N OF KY 15 AT JACKSON. (ADDITIONAL FUNDING FOR C PHASE)	FUNDING PHAS	E GA YEAR 2004	KYTC YEAR 2006 Total	AMOUNT \$7,000,000 \$7,000,000
					Milepoints: From: To: Scope: PREFINANCD CONVRSN(O)				
BREATHITT	2000 2000	10 _ 270.67 Parent No.: 10 _ 270.60	KY-15	.700	HAZARD-JACKSON SECTION 14 SURFACE: FROM 0.12 M N OF OLD KY 30 TO 0.43 M N OF KY 15 AT JACKSON.	FUNDING PHAS	E GA YEAR 2006	KYTC YEAR	AMOUNT \$5,500,000 \$5,500,000
					Milepoints: From: To: Scope: SURFACE(O)				
BREATHITT	2000 1996	10 _ 270.70 Parent No.: 10 _ 270.11	KY-15	1.700	HAZARD-JACKSON SECTION 15: FROM 0.43 M N OF KY 15 AT JACKSON TO 0.31 M S OF STILL HOUSE HOLLOW. (G&D) Milepoints: From: To:	FUNDING PHAS NH U NH C	E GA YEAR 2002 2003	KYTC YEAR 2004 2005 Total	AMOUNT \$200,000 \$7,000,000 \$7,200,000
BREATHITT	2002 2000	10 _ 270.71 Parent No.: 10 _ 270.70	KY-15	1.700	Scope: RELOCATION(O) HAZARD-JACKSON SECTION 15: FROM 0.43 M N OF KY 15 AT JACKSON TO 0.31 M S OF STILL HOUSE HOLLOW. (ADDITIONAL FUNDING FOR C PHASE)	FUNDING PHAS	E GA YEAR 2004	KYTC YEAR 2005 Total	AMOUNT \$7,000,000 \$7,000,000
					Milepoints: From: To: Scope: PREFINANCD CONVRSN(O)				
BREATHITT	2002 2000	10 _ 270.72 Parent No.: 10 _ 270.70	KY-15	1.700	HAZARD-JACKSON SECTION 15: FROM 0.43 M N OF KY 15 AT JACKSON TO 0.31 M S OF STILL HOUSE HOLLOW. (ADDITIONAL FUNDING FOR C PHASE)	FUNDING PHAS	E GA YEAR 2005	KYTC YEAR 2006 Total	AMOUNT \$7,300,000 \$7,300,000
					Milepoints: From: To: Scope: PREFINANCD CONVRSN(O)				
BREATHITT	2000 2000	10 _ 270.77 Parent No.: 10 _ 270.70	KY-15	1.700	HAZARD-JACKSON SECTION 15 SURFACE: FROM 0.43 M N OF KY 15 AT JACKSON TO 0.31 M S OF STILL HOUSE HOLLOW.	FUNDING PHAS	E GA YEAR 2006	KYTC YEAR	AMOUNT \$4,200,000 \$4,200,000
					Milepoints: From: To: Scope: SURFACE(O)				
BREATHITT	2000 1996	10 _ 270.80 Parent No.: 10 _ 270.11	KY-15	1.600	HAZARD-JACKSON SECTION 16: FR 0.31 MILES S OF STILL HOUSE HOLLOW TO 0.43 MILES S OF FROZEN CREEK. (G&D) Milepoints: From: To:	FUNDING PHAS	E GA YEAR 2002 2005	KYTC YEAR	AMOUNT \$350,000 \$8,000,000 \$8,350,000
BREATHITT	2000	10 _ 270.81	KY-15	1.600	Scope: RELOCATION(O) HAZARD-JACKSON SECTION 16: FR	FUNDING PHAS	E GA YEAR	KYTC YEAR	AMOUNT
	2000	Parent No.: 10 _ 270.80			0.31 MILES S OF STILL HOUSE HOLLOW TO 0.43 MILES S OF FROZEN CREEK. (ADDITIONAL FUNDING FOR C PHASE)	NH C	2006	Total	\$8,500,000 \$8,500,000
					Milepoints: From: To: Scope: PREFINANCD CONVRSN(O)				
BREATHITT	2000 1996	10 _ 270.90 Parent No.: 10 _ 270.11	KY-15	2.300	HAZARD-JACKSON SECTION 17: FROM 0.43 MILES S OF FROZEN CREEK TO 0.37MI N OF KY-205 AT VANCLEVE (G&D)	FUNDING PHAS	E GA YEAR 2002 2007	KYTC YEAR	AMOUNT \$415,000 \$11,000,000
					Milepoints: From: To: Scope: RELOCATION(O)			Total	\$11,415,000

Page: 13 21 AUG 2002

COUNTY	IT	EM NO. & PARENT NO	ROUTE	LENGT	H DESCRIPTION	FUND	SCHEDU	ULING IN	FORMATION	
BREATHITT	2000 1996	10 _ 901.00 Parent No.: 99 _ 206.01	KY-30	.200	CUT HILL BACK AT SHOULDERBLADE TO IMPROVE SIGHT DISTANCE AND CULVERT REPLACEMENT.	FUNDING P HES	HASE G	A YEAR 2002	KYTC YEAR	AMOUNT \$560,000 \$560,000
					Milepoints: From: 5.8 To: 6 Scope: SAFETY-HAZARD ELIM(P)					
BREATHITT	2000	10 _ 906.00 Parent No.:	KY-15	.160	RECONSTRUCT KY15/KY30 INTERSECTION NEAR QUICKSAND ADDING TURN LANES TO KY15 AND	FUNDING P HES	HASE G	A YEAR 2002	KYTC YEAR 2003	AMOUNT \$80,000
	1996	99 - 206.20			CORRECTING GEOMETRIC ON KY30. (2000BOP) Milepoints: From: 14.841 To: 15	HES HES	U C	2002 2003	2003 Total	\$50,000 \$300,000
					Scope: SAFETY-HAZARD ELIM(P)				Total	\$430,000
BREATHITT	2000	10 _ 1063.00 Parent No.:	CR-1322	.100	REPLACE BRIDGE & APPROACHES AT FROZEN CREEK 0.05MI W KY-	FUNDING P BRZ	HASE G	A YEAR 2003	KYTC YEAR	AMOUNT \$25,000
	2000	10 _ 1063.00			1812 (C27). Milepoints: From: To: Scope: BRIDGE REPLACEMENT(P)	BRZ BRZ	U C	2003 2004		\$25,000 \$25,000 \$325,000
									Total	\$375,000
BREATHITT	2002	10 - 1076.00 Parent No.:	CR-1360	.100	REPLACE BRIDGE OVER UPPER TWIN CREEK (C33) 0.15MI S JCT. KY-52. (SR=13.0)	FUNDING P BRZ	HASE G	A YEAR 2004	KYTC YEAR	AMOUNT \$100,000
	2002	10 - 1076.00			Milepoints: From: To: Scope: BRIDGE REPLACEMENT(P)	BRZ BRZ BRZ	R U C	2006 2006 2008		\$100,000 \$75,000 \$400,000
									Total	\$675,000
BREATHITT PERRY	1998	10 _ 7010.00 Parent No.:	-	.100	REPLACE BRIDGE AND APPROACHES ON BUCKHORN	FUNDING P	HASE G	A YEAR 2002	KYTC YEAR 2003	AMOUNT \$700,000
	1998	10 _ 7010.00			CREEK ROAD AT TROUBLESOME CREEK (C0047) (98CCN) Milepoints: From: To: Milepoints: From: To: Scope: BRIDGE REPLACEMENT(P)	01	0	2002	Total	\$700,000
BRECKINRIDGE	2000	04 _ 1054.00	KY-108	.100	REPLACE BRIDGE & APPROACHES	FUNDING P	HASE G	A YEAR	KYTC YEAR	AMOUNT
	2000	Parent No.: 04 _ 1054.00			AT LONG LICK CREEK 0.8MI NE OF KY-105 (B30). Milepoints: From: 2.574 To: 2.674	BRX BRX	R U	2004 2004		\$30,000 \$10,000
					Scope: BRIDGE REPLACEMENT(P)	BRX	С	2005	Total	\$300,000 \$340,000
BRECKINRIDGE	2002	04 _ 8100.00	CR-1312		REPLACE BRIDGE #19 OVER ROCK	FUNDING P	HASE G	A YEAR	KYTC YEAR	AMOUNT
	2002	Parent No.: 04 - 8100.00			LICK CREEK ON CR-1312 (OLD RAILROAD ROAD). (C19) (02CCN) Milepoints: From: To:	BRZ	С	2003	Total	\$50,000 \$50,000
					Scope: BRIDGE REPLACEMENT(P)					
BULLITT	1996	05 _ 117.00 Parent No.:	KY-61	5.400	WIDEN KY-61 FROM EXISTING 4- LANE TO SHEPHERDSVILLE	FUNDING P	HASE G	A YEAR 2003	KYTC YEAR	AMOUNT \$2,000,000
	1996	05 - 117.00			Milepoints: From: 14.505 To: 19.86 Scope: MAJOR WIDENING(O)				Total	\$2,000,000
BULLITT	2000	05 _ 117.10 Parent No.:	KY-61	1.500	KY-61 FROM EXISTING 4-LANE TO SHEPHERDSVILLE - SECTION 1; EPOM SOUTH OF KY 44 TO NORTH	FUNDING P	HASE G	A YEAR 2008	KYTC YEAR	AMOUNT \$7,000,000
	1996	05 - 117.00			FROM SOUTH OF KY-44 TO NORTH OF POINTE BLVD. (CONSTRUCTION SEQUENCE 3)		-		Total	\$7,000,000
					Milepoints: From: 14.505 To: 15.996 Scope: MAJOR WIDENING(O)					

Page: 14 21 AUG 2002

COUNTY	IT	EM NO. & PARENT NO	ROUTE	LENGT	H DESCRIPTION	FUN	ID-SCH	EDULING I	NFORMATION	
BULLITT	2000 1996	05 _ 117.20 Parent No.: 05 _ 117.00	KY-61	1.900	KY-61 FROM EXISTING 4-LANE TO SHEPHERDSVILLE - SECTION 2; FROM NORTH OF POINTE BLVD TO SOUTH OF BROOKS RUN. (CONSTRUCTION SEQUENCE 2)	FUNDING	PHASE C	GA YEAR 2008	KYTC YEAR Total	AMOUNT \$11,500,000 \$11,500,000
					Milepoints: From: 15.996 To: 17.922 Scope: MAJOR WIDENING(O)					
BULLITT	2000 1996	05 _ 117.30 Parent No.: 05 _ 117.00	KY-61	2.000	KY-61 FROM EXISTING 4-LANE TO SHEPHERDSVILLE - SECTION 3; FROM SOUTH OF BROOKS RUN TO	FUNDING STP	PHASE C	GA YEAR 2007	KYTC YEAR	AMOUNT \$9,250,000
	1000				EXISTING 4-LANE. (CONSTRUCTION SEQUENCE 1) Milepoints: From: 17.922 To: 19.86				Total	\$9,250,000
			KY-44	10.600	Scope: MAJOR WIDENING(O) STUDY THE POSSIBILITIES FOR		DUACE			AMOUNT
BULLITT	2000 2000	05 _ 150.00 Parent No.: 05 _ 150.00	KT-44	10.600	CONSTRUCTING TURN LANES ALONG KY-44 BETWEEN KY-61 AT SHEPHERDSVILLE AND US31E/150 AT MOUNT WASHINGTON.	SP	PHASE	2003	KYTC YEAR	AMOUNT \$200,000 \$200,000
					Milepoints: From: 12.351 To: 22.999 Scope: SCOPING STUDY DP (O)					
BULLITT	1998	05 _ 347.50 Parent No.:	KY-44	2.000	MT. WASHINGTON-TAYLORSVILLE RD; RECONSTRUCT KY44 FROM MT. WASHINGTON BYPASS EAST	FUNDING STP	PHASE D	GA YEAR 2006	KYTC YEAR	AMOUNT \$1,000,000
	1998	05 - 347.50			2.0 MILES Milepoints: From: 23.39 To: 25.5 Scope: RECONSTRUCTION(O)	STP STP	R U	2008 2008	Total	\$800,000 \$1,000,000 \$2,800,000
BULLITT	2000	05 1025 00	CR-1017	.100	REPLACE BRIDGE & APPROACHES	FUNDING	PHASE	GA YEAR	KYTC YEAR	AMOUNT
BOLLITT	2000	05 _ 1025.00 Parent No.: 05 _ 1025.00			AT SALT RIVER 0.9MI E KY-1442 (C01). Milepoints: From: To:	BRZ BRZ	R C	2003 2004	KITO TEAK	\$45,000 \$1,100,000
					Scope: BRIDGE REPLACEMENT(P)				Total	\$1,145,000
BULLITT	2000	05 _ 1030.00 Parent No.:	KY-1450	.100	REPLACE BRIDGE & APPROACHES AT BROOKS RUN 0.5MI W KY-61 (B58).	FUNDING BRO	PHASE D	GA YEAR 2004	KYTC YEAR	AMOUNT \$90,000
	2000	05 - 1030.00			Milepoints: From: .564 To: .664 Scope: BRIDGE REPLACEMENT(P)	BRO BRO BRO	R U C	2006 2006 2007		\$50,000 \$100,000 \$560,000
									Total	\$800,000
BULLITT	1998	05 _ 5004.00 Parent No.:	KY-44	.090	CORRECT ROCKFALL HAZARD @ MP 8.5 TO MP 8.59	FUNDING	PHASE D	GA YEAR 2006	KYTC YEAR	AMOUNT \$65,000
	1998	05 _ 5004.00			Milepoints: From: 8.5 To: 8.59 Scope: ROCKFALL MITIGTN(P)	SP	R	2006	Total	\$175,000 \$240,000
BULLITT	2002	05 _ 8100.00	-		NEW ROAD TO EXTEND NORTH AND WEST FROM KY-44 TO KY-61	FUNDING	PHASE	GA YEAR	KYTC YEAR	AMOUNT
	2002	Parent No.: 05 - 8100.00			TO BYPASS THE EXISTING KY- 44/KY-61 INTERSECTION IN DOWNTOWN SHEPHERDSVILLE. (02CCN)	SP SP	U C	2003 2004	Total	\$500,000 \$3,300,000 \$3,800,000
					Milepoints: From: To: Scope: BYPASS(O)					
BULLITT	2002	05 _ 8103.00	-		MT. WASHINGTON - WIDEN LANDIS LANE FROM US31EX TO THE	L		GA YEAR		AMOUNT
	2002	Parent No.: 05 - 8103.00			INDUSTRIAL PARK ENTRANCE. (02CCN) Milepoints: From: To:	SP	С	2003	2004 Total	\$200,000 \$200,000

Page: 15 21 AUG 2002

COUNTY	IT	EM NO. & PARENT NO	ROUTE	LENGT	TH DESCRIPTION	FUN	D-SCHE	EDULING IN	IFORMATION	
BUTLER	2002	03 _ 115.00	US-231	1.700	CONSTRUCT 5-LANE CURB AND	FUNDING I	FUNDING PHASE GA YEAR KYTC YEAR AN			AMOUNT
		Parent No.:			GUTTER ALONG US-231 FROM THE	STP	D	2003		\$800,000
	2002	03 _ 115.00			NATCHER PARKWAY TO BELL STREET IN DOWNTOWN	STP	R	2006		\$2,400,000
					MORGANTOWN.	STP	U	2007		\$1,340,000
					Milepoints: From: 8.947 To: 10.4	•			Total	
					Scope: MAJOR WIDENING(O)				Total	\$4,540,000
BUTLER	2000	03 _ 1004.00	KY-70	.100	REPLACE BRIDGE & APPROACHES	FUNDING F	PHASE	GA YEAR	KYTC YEAR	AMOUNT
		Parent No.:			AT LITTLE REEDY CREEK 1.5MI E	BRO	R	2003		\$75,000
	2000	03 _ 1004.00			KY-1328 (B09).	BRO	U	2003		\$75,000
					Milepoints: From: 26.701 To: 26.801	BRO	c	2004		\$600,000
					Scope: BRIDGE REPLACEMENT(P)	-			Total	\$750,000
BUTLER	2002	03 _ 1062.00	CR-1093	.100	REPLACE BRIDGE OVER E PRONG INDIAN CAMP (C10) 0.3MI NW OF	FUNDING I	PHASE	GA YEAR	KYTC YEAR	AMOUNT
		Parent No.:			JCT. CR-5092. (SR=38.3)	BRZ	D	2005		\$200,000
	2002	03 _ 1062.00			Milepoints: From: To:	BRZ	R	2007		\$100,000
					Scope: BRIDGE REPLACEMENT(P)	BRZ	U	2007		\$75,000
						BRZ	С	2008		\$700,000
									Total	\$1,075,000
			US-231	600	EMBANKMENT FAILURES @ MP					
BUTLER	1998	03 _ 5000.00	03-231	.600	12.8 NB & SB, & 13.4 NB	FUNDING F	-	-	KYTC YEAR	AMOUNT
	1998	Parent No.: 99 - 5002.00			Milepoints: From: 12.8 To: 13.4	SP	С	2003		\$425,000
	1990	99 - 3002.00			Scope: LANDSLIDE REPAIR(P)				Total	\$425,000
CALDWELL	2000	02 _ 141.00	KY-139	.600	RECONSTRUCT SUBSTANDARD	FUNDING F		GA VEAD	KYTC YEAR	AMOUNT
UNLUVVELL	2000	02 _ 141.00 Parent No.:	100		CURVES @ ROCK SPRINGS HILL	L			ATTO TEAK	
	2000	02 _ 141.00			Milepoints: From: 7.573 To: 8.173	SP	D	2006		\$400,000
					Scope: SAFETY(P)				Total	\$400,000
CALDWELL	2002	02 _ 153.00	-	2.400	NEW CONNECTOR FROM HOPKINSVILLE ROAD (KY-91) TO WILSON WAREHOUSE ROAD (KY- 293) NORTHEAST OF PRINCETON.	FUNDING F	PHASE	GA YEAR	KYTC YEAR	AMOUNT
	-002	Parent No.:				STP	D	2007		\$900,000
	2002	02 - 153.00					5	2007	Total	
									Total	\$900,000
					Milepoints: From: To: Scope: NEW ROUTE(O)					
			KV-126	100	REPLACE BRIDGE OVER DREEN	FUNDING F				
CALDWELL	2002	02 _ 1059.00 Parent No.: 02 _ 1059.00	KY-126	.100	REPLACE BRIDGE OVER DREEN CREEK (B23) 1.0MI NW OF JCT. KY- 672. (SR=49.2) Milepoints: From: 2.26 To: 2.36 Scope: BRIDGE REPLACEMENT(P)		-	-	KYTC YEAR	AMOUNT
	2002					BRX	D	2005		\$250,000
	2002					BRX	R	2007		\$50,000
						BRX	U	2007		\$100,000
									Total	\$400,000
CALDWELL	1998	02 _ 2011.00	WK-9001	7.400	18.26 TO MP 25.655, BEGIN PCC	FUNDING F	PHASE	GA YEAR	KYTC YEAR	AMOUNT
HOPKINS		Parent No.:				STP	D	2003		\$70,000
	1998	02 - 2011.00			PAVEMENT.	STP	С	2003		\$4,000,000
					Milepoints: From: 18.26 To: 21.764		-		Total	
					Milepoints: From: 21.764 To: 25.655 Scope: PAVEMENT REHAB-PRK(P)				. 5141	\$4,070,000
CALDWELL		02 _ 5005.00	WK-9001	.500	CORRECT ROCKFALL HAZARD @ MP 15.2 TO 15.72 EB & WB (00CCR)	L			KYTC YEAR	AMOUNT
	1998	Parent No.: 02 - 5005.00			Milepoints: From: 15.2 To: 15.72	SP	С	2002		\$1,100,000
	1000				Scope: ROCKFALL MITIGTN(P)				Total	\$1,100,000
	2000	01 191.00	US-68	4.000	AURORA-MURRAY RD; FROM 120		PHASE	GA YEAR	KYTC YEAR	AMOUNT
CALLOWAY	2000	2000 01 181.09 Parent No.: 1996 01 181.12		4.000	MURCHA-MURCHAY RD; FROM 120 METERS N OF NEW KY-94 CONNECTOR TO 20 METERS N OF JONES (HICO) ROAD. (SEE 1-181.12 FOR D, R & U PHASES AND 1-181.19 FOR SURFACING) (2000BOP)				ALLO LEAK	
						SP	С	2002		\$5,636,289
									Total	\$5,636,289
					Milepoints: From: To:					
					Scope: NEW ROUTE(O)	1				

Page: 16 21 AUG 2002

COUNTY	IT	EM NO. & PARENT NO	ROUTE	LENGT	H DESCRIPTION	FUND-SCHEDULING INFORMATION
CALLOWAY	2000 1996	01 _ 181.16 Parent No.: 01 _ 181.11	US-68	6.300	AURORA-MURRAY RD; SURFACING FROM US-641 TO 150 METERS N OF LES TODD ROAD (SURFACING FOR 1-181.11) Milepoints: From: To: Scope: SURFACE(O)	FUNDING PHASE GA YEAR KYTC YEAR AMOUNT SP C 2002 \$7,500,000 Total \$7,500,000
CALLOWAY	2000 1996	01 _ 181.17 Parent No.: 01 _ 181.12	US-68	2.000	AURORA-MURRAY RD; SURFACING FROM 150 METERS N OF LES TODD ROAD TO 120 METERS N OF NEW KY-94 CONNECTOR. (SEE 1-181.12 FOR D, & U PHASES AND 1-181.14 FOR G&D Milepoints: From: To:	FUNDING PHASE GA YEAR KYTC YEAR AMOUNT SP C 2003 \$4,000,000 Total \$4,000,000
CALLOWAY MARSHALL	2000 1996	01 _ 181.18 Parent No.: 01 _ 181.13	US-68	4.100	Scope: SURFACE(O) AURORA-MURRAY RD; SURFACING FROM 20 METERS N OF JONES (HICO) ROAD TO AURORA. (SURFACING FOR 1- 181.13) Milepoints: From: To: Milepoints: From: To: Scope: SURFACE(O)	FUNDING PHASE GA YEAR KYTC YEAR AMOUNT SP C 2004 \$8,000,000 Total \$8,000,000
CALLOWAY	2000 1996	01 _ 181.19 Parent No.: 01 _ 181.12	US-68	4.000	AURORA-MURRAY RD; SURFACING FROM 120 METERS N OF NEW KY-94 CONNECTOR TO 20 METERS N OF JONES (HICO) ROAD. (SEE 1-181.12 FOR D, R & U PHASES AND 1-181.09 FOR G&D) (2000BOP) Milepoints: From: To:	FUNDING PHASE GA YEAR KYTC YEAR AMOUNT SP C 2004 \$8,000,000 Total \$8,000,000
CALLOWAY	1998 1996	01 _ 181.21 Parent No.: 01 _ 181.20	KY-80	4.700	Scope: SURFACE(O) MURRAY-MAYFIELD RD; FROM 0.12 MILE WEST OF KY 1836, EAST TO 0.12 MILE EAST OF KY 299 (SECTION III GRADE & DRAIN) Milepoints: From: To: Scope: NEW ROUTE(O)	FUNDING PHASE GA YEAR KYTC YEAR AMOUNT SP U 2003 \$1,210,000 SP C 2006 \$6,500,000 Total \$7,710,000
CALLOWAY	1998 1996	01 . 181.22 Parent No.: 01 . 181.20	KY-80	4.700	MURRAY-MAYFIELD RD; FROM 0.12 MILE EAST OF KY 299 EAST TO US 641 AT THE PROPOSED I-SECT WITH MURRAY-AURORA RD (SECTION IV GRADE & DRAIN) Milepoints: From: To: Scope: NEW ROUTE(O)	FUNDING PHASE GA YEAR KYTC YEAR AMOUNT SP U 2003 \$3,300,000 SP C 2005 \$9,000,000 Total \$12,300,000
CALLOWAY GRAVES	1998 1996	01 . 181.31 Parent No.: 01 . 181.20	KY-80	6.300	MURRAY-MAYFIELD RD; FROM 0.12 N OF KY 1124 EAST TO 0.12 W OF KY 1836 (SECTION II GRADE & DRAIN) Milepoints: From: To: Milepoints: From: To: Scope: NEW ROUTE(O)	FUNDING PHASE GA YEAR KYTC YEAR AMOUNT SP C 2003 \$10,000,000 Total \$10,000,000
CALLOWAY GRAVES	2000 1996	01 _ 181.32 Parent No.: 01 _ 181.20	KY-80	6.300	MURRAY-MAYFIELD RD; FROM 0.12 N OF KY 1124 EAST TO 0.12 W OF KY 1836 (SECTION II SURFACING) Milepoints: From: To: Milepoints: From: To: Scope: NEW ROUTE(O)	FUNDING PHASE GA YEAR KYTC YEAR AMOUNT SP C 2006 \$8,000,000 Total \$8,000,000
CALLOWAY	2000 2000	01 271.01 Parent No.: 01 271.01	KY-121	.750	5-LANE KY-121 FROM US-641 TO COLDWATER ROAD IN MURRAY Milepoints: From: 14.075 To: 15.133 Scope: RECONSTRUCTION(O)	FUNDING PHASE GA YEAR KYTC YEAR AMOUNT SP R 2004 \$500,000 SP U 2004 \$750,000 SP C 2005 \$5,000,000 Total \$6,250,000 \$6,250,000

Page: 17

KENTUCKY TRANSPORTATION CABINET SIX YEAR HIGHWAY PLAN FY-2002 THRU FY-2008

DESCRIPTION

COUNTY

CALLOWAY

ITEM NO. & PARENT NO

01 _ 314.10 Parent No .:

01 _ 314.00

2000

1996

ROUTE

US-641

LENGTH

1.000

MAJOR WIDENING FROM TENN. STATE LINE TO MURRAY; PRIORITY SECTION 1 SP R 2004 SP U 2005 Milepoints: From: 5.666 To: 6.666 SP С 2006 Scope: MAJOR WIDENING(O) Total

FUND-SCHEDULING INFORMATION

FUNDING PHASE GA YEAR KYTC YEAR

CALLOWAY	2000 1996	01 _ 314.20 Parent No.: 01 _ 314.00	US-641	5.700	MAJOR WIDENING FROM TENN. STATE LINE TO MURRAY; PRIORITY SECTION 2	FUNDING PHASE GA YEAR KYTC YEAR SP D 2005 Total	AMOUNT \$650,000 \$650,000
					Milepoints: From: 0 To: 5.666 Scope: MAJOR WIDENING(O)		
CALLOWAY	2002	01 _ 1016.00	KY-893	.100	REPLACE BRIDGE ON KY-893 OVER UNNAMED STREAM (B60) 0.8MI W OF JCT. US-641. (SR=12.1)	FUNDING PHASE GA YEAR KYTC YEAR	AMOUNT
		Parent No.:				BRO D 2003	\$90,000
	2002	01 _ 1016.00			Milepoints: From: 18.071 To: 18.171	BRO R 2005	\$100,000
					Scope: BRIDGE REPLACEMENT(P)	BRO U 2005	\$75,000
						BRO C 2006	\$325,000
						Total	\$590,000
ALLOWAY	1996	01 _ 1127.00	KY-280	.100	NEW CONCORD-MCCUISTON	FUNDING PHASE GA YEAR KYTC YEAR	AMOUNT
		Parent No .:			CHURCH; BRIDGE AND APPROACHES OVER WILD CAT	BRX C 2002	\$650,000
	1996	01 - 1127.00			CREEK .3 SE OF JCT. KY-614 (B53)	Total	\$650,000
					Milepoints: From: 5.554 To: 5.654		
					Scope: BRIDGE REPLACEMENT(P)		
CALLOWAY	1996	01 _ 1128.00	KY-1824	.100	MURRAY-BENTON; BRIDGE AND	FUNDING PHASE GA YEAR KYTC YEAR	AMOUNT
		Parent No.:			APPROACHES OVER FORK OF ROCK HOUSE CREEK .9 S OF JCT.	BRX C 2003	\$938,000
	1996	01 _ 1128.00			KY-1346 (B2) (TO BE LET WITH 1-	Total	\$938,000
					1129.00)		\$530,000
					Milepoints: From: 3.501 To: 3.601 Scope: BRIDGE REPLACEMENT(P)		
CALLOWAY	1996	6 01 _ 1129.00	KY-1824	.100	MURRAY-BENTON; BRIDGE AND APPROACHES OVER ROCK HOUSE	FUNDING PHASE GA YEAR KYTC YEAR	AMOUNT
	Parent No.: 1996 01 - 1129.00					BRX C 2003	\$1,200,000
				CREEK .75 S OF JCT. KY-1346 (B3) (TO BE LET WITH 1-1128.00)	Total		
					Milepoints: From: 3.724 To: 3.824		\$1,200,000
					Scope: BRIDGE REPLACEMENT(P)		
AMPBELL	1998	06 _ 6.00 Parent No.:	I-471	71 .400	POWER WASH AND PAINT THE TWIN SUPERSTRUCTURES OF THE DANIEL CARTER BEARD BRIDGE (ANTICIPATED PARTICIPATION BY	FUNDING PHASE GA YEAR KYTC YEAR	AMOUNT
Jam Beee	1000					IM C 2002	\$3,000,000
	1996	99 - 299.00				Total	
					OHIO \$ 300,000) (B34)	l lotai	\$3,000,000
					Milepoints: From: 4.501 To: 4.901		
					Scope: BRIDGE PAINTING(P)		
AMPBELL	2000	06 _ 8.00	I-471		POWERWASH AND PAINT ALL	FUNDING PHASE GA YEAR KYTC YEAR	AMOUNT
-		Parent No .:			STEEL BRIDGES AND STEEL BEARINGS ON I-471 EXCEPT THE	IM C 2005	\$3,000,000
	2000	06 _ 8.00			DANIEL CARTER BEARD BRIDGE	Total	\$3,000,000
					Milepoints: From: To:		<i>\\</i> 0,000,000
					Scope: BRIDGE PAINTING(P)		
CAMPBELL	1996	06 _ 46.10	US-27	3.900	RECONSTRUCT FR CAMPBELL	FUNDING PHASE GA YEAR KYTC YEAR	AMOUNT
		Parent No.:				STP C 2002	\$10,000,000
	1996	06 - 46.10			COUNTY PARK TO 1.0 S OF KY10. (2000BOP)	Total	\$10,000,000
					Milepoints: From: 5 To: 8.899		φτυ,000,000
					10.0.000		

21 AUG 2002

AMOUNT

\$2,500,000

\$2,000,000

\$4,500,000

\$9,000,000

Page: 18 21 AUG 2002

COUNTY	ІТ	EM NO. & PARENT NO	ROUTE	LENGT	H DESCRIPTION	FUND-SCH	IEDULING IN	NFORMATION	
CAMPBELL	2002 1996	06 - 46.12 Parent No.: 06 - 46.10	US-27	3.900	PARIS-COVINGTON RD; RECONSTRUCT FR CAMPBELL COUNTY PARK TO 1.0 S OF KY10. (ADDITIONAL FUNDING FOR C PHASE) Milepoints: From: 5 To: 8.899 Scope: PREFINANCD CONVRSN(O)	FUNDING PHASE	GA YEAR 2003	KYTC YEAR Total	AMOUNT \$12,000,000 \$12,000,000
CAMPBELL	1996 1996	06 - 46.20 Parent No.: 06 - 46.20	US-27	2.400	PARIS-COVINGTON RD; RECONSTRUCT FR KY-154 TO CAMPBELL COUNTY PARK Milepoints: From: 2.586 To: 5 Scope: MAJOR WIDENING(O)	FUNDING PHASE	E GA YEAR 2004	KYTC YEAR Total	AMOUNT \$12,000,000 \$12,000,000
CAMPBELL KENTON	2000 1996	06 . 139.02 Parent No.: 06 . 139.00	KY-1120	.300	DEMOLITION OF EXISTING TRUSS BRIDGE Milepoints: From: 0 To: .228 Milepoints: From: 1.111 To: 1.212 Scope: BRIDGE REPLACEMENT(P)	FUNDING PHASE	GA YEAR	KYTC YEAR Total	AMOUNT \$1,000,000 \$1,000,000
CAMPBELL	2000 2000	06 . 156.00 Parent No.: 06 . 156.00	KY-547		RECONSTRUCT KY-547 FROM THE AA HWY TO KY-10 INCLUDING SIDEWALKS AT THE WESTERN END OF THE PROJECT. Milepoints: From: 0 To: 1.83 Scope: RECONSTRUCTION(O)	FUNDING PHASE	E GA YEAR 2005	KYTC YEAR Total	AMOUNT \$1,200,000 \$1,200,000
CAMPBELL	1996 1996	06 _ 352.00 Parent No.: 06 _ 352.00	KY-536	3.500	EXTEND PROPOSED POND CREEK ROAD FROM US-27 TO AA HIGHWAY VIA PORTION OF KY10/KY1997 CORRIDOR (NEW KY- 536) Milepoints: From: To: Scope: NEW ROUTE(O)	FUNDING PHASE STP R STP U	E GA YEAR 2006 2007	KYTC YEAR	AMOUNT \$5,000,000 \$1,035,000 \$6,035,000
CAMPBELL	1996 1996	06 _ 1029.00 Parent No.: 06 _ 1029.00	KY-1120	.100	10TH STMEMORIAL PKW BR & APPRS AT CSX & C&O RAILROAD IN NEWPORT (RR606) Milepoints: From: 1.05 To: 1.15 Scope: BRIDGE REPLACEMENT(P)	FUNDING PHASE BRO C	GA YEAR	KYTC YEAR Total	AMOUNT \$2,800,000 \$2,800,000
CAMPBELL	2002 2002	06 _ 1054.00 Parent No.: 06 _ 1054.00	KY-2238	.100	REPLACE BRIDGE OVER THREEMILE CREEK (B59) 0.1MI SE OF S.R.9. (SR=23.9) Milepoints: From: 2.282 To: 2.382 Scope: BRIDGE REPLACEMENT(P)	FUNDING PHASE BRO D BRO R BRO U BRO C	E GA YEAR 2003 2005 2006 2007	KYTC YEAR	AMOUNT \$100,000 \$75,000 \$750,000 \$1,025,000
CAMPBELL	2002 2002	06 _ 1055.00 Parent No.: 06 _ 1055.00	KY-2925	.100	REPLACE BRIDGE OVER OWL CREEK (B63) 0.5MI N OF JCT. CR- 5306. (SR=49.1) Milepoints: From: 1.1 To: 1.2 Scope: BRIDGE REPLACEMENT(P)	FUNDING PHASE BRX D BRX R BRX U BRX C	GA YEAR 2005 2007 2007 2008	KYTC YEAR	AMOUNT \$100,000 \$100,000 \$75,000 \$450,000 \$725,000
CAMPBELL	1998 1998	06 _ 5003.00 Parent No.: 06 _ 5003.00	KY-8	2.000	EMBANKMENT FAILURES & RIGHT OF WAY @ MP 18 TO 20 Milepoints: From: 18 To: 20 Scope: LANDSLIDE REPAIR(P)	FUNDING PHASE SP R SP U SP C	E GA YEAR 2002 2002 2004	KYTC YEAR	AMOUNT \$100,000 \$50,000 \$1,500,000 \$1,650,000
CAMPBELL	1998 1998	06 _ 5005.00 Parent No.: 06 _ 5005.00	I-275	.200	CORRECT ROCKFALL HAZARD @ MP 75 TO 75.2 Milepoints: From: 75 To: 75.2 Scope: ROCKFALL MITIGTN(P)	FUNDING PHASE	E GA YEAR 2002	KYTC YEAR Total	AMOUNT \$1,750,000 \$1,750,000

Page: 19 21 AUG 2002

COUNTY	IT	EM NO. & PARENT NO	ROUTE	LENGT	H DESCRIPTION	FUND-SCH	EDULING IN	IFORMATION	
CAMPBELL	1998	06 _ 5006.00	I-471	.500	CORRECT ROCKFALL HAZARD @	FUNDING PHASE	GA YEAR	KYTC YEAR	AMOUNT
		Parent No.:			MP 3 TO 3.5	SP C	2002		\$500,000
	1998	06 - 5006.00			Milepoints: From: 3 To: 3.5 Scope: ROCKFALL MITIGTN(P)			Total	\$500,000
CAMPBELL	2002	00 8101 00	KY-9		KY-9 RECONSTRUCTION ALONG A	FUNDING PHASE	GA VEAR	KYTC YEAR	AMOUNT
CAMPBELL	2002	06 _ 8101.00 Parent No.:	iti o		NEW ROUTE FROM MP 21.643 TO			KITC TEAK	
	2002	06 - 8101.00			KY-8 NEAR THE 4TH STREET BRIDGE. (02CCN)	SP D SP R	2003 2006		\$600,000 \$2,150,000
						SP U	2000		\$700,000
					Milepoints: From: To: Scope: NEW ROUTE(O)			Total	. ,
								TOTAL	\$3,450,000
CAMPBELL	2002	06 _ 8103.00	KY-2345	.650	RECONSTRUCT KY-2345 (JOHN'S HILL ROAD) FROM MP 0.615 TO MP	FUNDING PHASE	GA YEAR	KYTC YEAR	AMOUNT
		Parent No.:			1.263 INCLUDING REROUTING	SP D	2003		\$600,000
	2002	06 - 8103.00			UNIVERSITY DRIVE FROM NUNN	SP R	2006		\$2,150,000
					DRIVE TO KY-2345. (02CCN)	SP U	2006		\$700,000
					Milepoints: From: .615 To: 1.263 Scope: RECONSTRUCTION(O)			Total	\$3,450,000
CAMPBELL	2002	06 _ 8104.00	I-471	.100	CONSTRUCT NEW I-471 SB OFF	FUNDING PHASE	GA YEAR	KYTC YEAR	AMOUNT
	2002	Parent No.:			RAMP AT KY-8. (02CCN)	SP D	2006		\$1.900.000
	2002	06 - 8104.00			Milepoints: From: 4.722 To: 4.822			Total	• ,
					Scope: NEW ROUTE(O)			lotal	\$1,900,000
CAMPBELL	2002	06 _ 8105.00	-		CONSTRUCT A NEW CONNECTOR	FUNDING PHASE	GA YEAR	KYTC YEAR	AMOUNT
		Parent No.:			BETWEEN I-275 AND THE AA HIGHWAY. (02CCN)	SP D	2006		\$1,900,000
	2002	06 _ 8105.00			· · · · ·			Total	\$1,900,000
					Milepoints: From: To: Scope: NEW ROUTE(O)			lotai	\$1,900,000
CAMPBELL	2002	06 _ 8106.00	KY-2345	1.000	CURVE AND DRAINAGE	FUNDING PHASE	GA VEAR	KYTC YEAR	AMOUNT
	2002	Parent No.:			IMPROVEMENTS ON KY-2345	SP C	2003		\$300,000
	2002	06 - 8106.00			(JOHN'S HILL ROAD) FROM MP 2 TO MP 3. (02CCN)		2003	T-1-1	
					Milepoints: From: 2 To: 3			Total	\$300,000
					Scope: DRAINAGE IMPROVE(P)				
CARLISLE	2000	01 _ 1002.00	CR-1228	.100	REPLACE BRIDGE & APPROACHES	FUNDING PHASE	GA YEAR	KYTC YEAR	AMOUNT
	2000	Parent No.:			AT IC (SOU) RAILROAD 0.4MI W KY-	BRZ R	2002	-	\$150,000
	2000	01 _ 1002.00			51 (C26)	BRZ U	2002		\$200,000
					Milepoints: From: To:	BRZ C	2003		\$1,025,000
					Scope: BRIDGE REPLACEMENT(P)			Total	\$1,375,000
CARLISLE	2002	01 1017 00	KY-123	.100	REPLACE BRIDGE OVER TRUMAN	FUNDING PHASE	GA YEAR	KYTC YEAR	AMOUNT
O, ILLIOLL	2002	01 _ 1017.00 Parent No.:			CREEK (B29) 1.0MI W OF JCT. US-51][IEAN	\$100,000
	2002	01 - 1017.00			(SR=18.0)	BRO D BRO R	2003 2005		\$100,000
					Milepoints: From: 6.48 To: 6.58	BRO U	2005		\$120,000
					Scope: BRIDGE REPLACEMENT(P)	BRO C	2006		\$500,000
								Total	\$870,000
	447-		US-62	.414	BARDWELL-LOVELACEVILLE, BR &				
CARLISLE	1996	01 _ 1119.00 Parent No.:	00-02	.414	APPRS AT FORK OF HURRICANE	FUNDING PHASE BRO C	GA YEAR	KYTC YEAR 2003	AMOUNT
	1996	01 - 1119.00			CREEK .03MI W OF KY-121 (B16)				\$1,025,000
					Milepoints: From: 5.84 To: 6.254 Scope: BRIDGE REPLACEMENT(P)			Total	\$1,025,000
	2000	06 44740	US-42	.400	CARROLLTON TO MARKLAND	FUNDING PHASE		KYTC YEAR	AMOUNT
CARROLL	2000	06 _ 147.10 Parent No.:	00-72	00	DAM; SPOT IMPROVEMENT FOR	L		ATTO TEAK	
	1998	06 - 147.00			RECONSTRUCTION OF US-42 IN CARROLLTON FROM 400' W OF KY-	SP C	2002	Total	\$953,000 \$953,000
					36 TO 1800' E OF KY-36.				<i>\\</i> 000,000
					Milepoints: From: 7.142 To: 7.549	1			

Page: 20 21 AUG 2002

COUNTY	п	EM NO. & PARENT NO	ROUTE	LENGT	H DESCRIPTION	FUND-SCHEDULING INFORMATION	
CARROLL	2000 1998	06 _ 147.20 Parent No.: 06 _ 147.00	US-42	1.100	CARROLLTON TO MARKLAND DAM; SPOT IMPROVEMENT FOR RECONSTRUCTION OF US-42 FROM 3250' W OF FOURMILE CREEK BRIDGE TO 1550' E OF	FUNDING PHASE GA YEAR KYTC YEAR AMOUNT SP C 2003 \$3,200,0 Total \$3,200,0	
					FOURMILE CREEK BRIDGE. Milepoints: From: 9.106 To: 10.205 Scope: SPOT IMPROVEMENTS(O)		
CARROLL	2000 2000	06 _ 149.00 Parent No.: 06 _ 149.00	US-42	1.600	RECONSTRUCT US-42 FROM BURLEY ESTATES ROAD TO FOUR- MILE CREEK ROAD, INCLUDING REPLACEMENT OF THE FOURMILE	FUNDING PHASE GA YEAR KYTC YEAR AMOUNT STP R 2004 \$600,0 STP U 2004 \$1,550,0	
					CREEK BRIDGE. Milepoints: From: 7.549 To: 9.106 Scope: RECONSTRUCTION(O)	STP C 2006 \$3,950,0 Total \$6,100,0	
CARROLL	1996 1996	06 - 347.00 Parent No.: 06 - 347.00	KY-389	.100	CARROLLTON-GRATZ WEST FORK MILL CREEK .05 M S OF I-71 INTERCHANGE (B15) Milepoints: From: 4.167 To: 4.267 Scope: BRIDGE REPLACEMENT(P)	FUNDING PHASE GA YEAR KYTC YEAR AMOUNT BRX U 2002 \$75,0 BRX C 2003 \$1,100,0 Total \$1,175,0 \$1,175,0	000
CARROLL	2000 1996	06 _ 977.00 Parent No.: 99 _ 206.20	KY-227	.100	CONSTRUCT LEFT TURN LANES ON ALL APPROACHES AT THE INTERSECTION OF KY36 IN CARROLLTON. (2000BOP)	FUNDING PHASE GA YEAR KYTC YEAR AMOUNT HES R 2002 \$5,0 HES U 2002 \$35,0	
					Milepoints: From: 6.716 To: 6.816 Scope: SAFETY-HAZARD ELIM(P)	HES C 2003 \$300,0 Total \$340,0	000
CARROLL	2000 1996	06 _ 978.00 Parent No.: 99 _ 206.20	KY-227	.100	LENGTHEN SOUTHBOUND LEFT TURN LANE AT THE INTERCHANGE OF I-71 NEAR CARROLLTON. (2000BOP) Milepoints: From: 4.191 To: 4.291 Scope: SAFETY-HAZARD ELIM(P)	FUNDING PHASE GA YEAR KYTC YEAR AMOUNT HES U 2002 \$10,0 HES C 2003 \$150,0 Total \$160,0 \$160,0	000
CARROLL GALLATIN	2000 2000	06 _ 8002.00 Parent No.: 06 _ 8002.00	US-42	12.600	WIDEN TO 3 LANES 12.6 MILES OF US-42 BETWEEN CARROLLTON AND THE NEW I-71 CONNECTOR FROM THE MARKLAND DAM TO THE KENTUCKY SPEEDWAY AT SPARTA EXIT ON I-71 (00CCN) Milepoints: From: 7.218 To: 16.5	FUNDING PHASE GA YEAR KYTC YEAR AMOUNT STP R 2006 \$3,150,0 STP U 2007 \$5,390,0 STP C 2008 \$9,000,0 Total \$17,540,0 \$17,540,0	000 000
					Milepoints: From: 0 To: 3.156 Scope: MINOR WIDENING(O)		
CARTER	2000 1998	09 _ 143.00 Parent No.: 99 _ 5003.00	KY-7	.100	SLIDE CORRECTION ON KY-7 AT MP 13.80, 0.3 MILE SE OF EVERMAN. (2000BOP) Milepoints: From: 13.75 To: 13.85 Scope: LANDSLIDE REPAIR(P)	FUNDING PHASE GA YEAR KYTC YEAR AMOUNT SP C 2002 \$75,0 Total \$75,0	
CARTER	1998 1998	09 _ 144.00 Parent No.: 09 _ 144.00	-	.900	GRAYSON NORTHEAST CONNECTOR FROM US-60 EAST TO CAROL MALONE BOULEVARD (KY1/7) Milepoints: From: To: Scope: NEW ROUTE(O)	FUNDING PHASE GA YEAR KYTC YEAR AMOUNT SP D 2003 \$225,0 SP R 2005 \$6600,0 SP U 2005 \$200,0 Total \$1,025,0 \$1,025,0	000 000
CARTER	1996 1996	09 _ 159.00 Parent No.: 09 _ 159.00	US-60	1.500	RECONSTRUCT US-60 AT ROCK CRUSHER CURVE .1 M E OF KY-1025 Milepoints: From: 10.916 To: 12.416 Scope: RECONSTRUCTION(O)	FUNDING PHASE GA YEAR KYTC YEAR AMOUNT STP C 2003 \$5,500,0 Total \$5,500,0	
CARTER	2000 1996	09 _ 184.00 Parent No.: 99 _ 302.01	KY-1	1.100	INSTALL TRAFFIC SIGNAL SYSTEMS ON KY-1 IN GRAYSON FROM US-60 TO JUST NORTH OF I- 64. (2000BOP) Milepoints: From: 10.6 To: 11.7 Scope: SIGNAL SYS IMPROVE(P)	FUNDING PHASE GA YEAR KYTC YEAR AMOUNT STP C 2002 \$233,1 Total \$233,2	

Page: 21 21 AUG 2002

COUNTY	IT	EM NO. & PARENT NO	ROUTE	LENGT	H DESCRIPTION	FUND-S	CHEDULING I	NFORMATION	
CARTER	2000	09 _ 300.10 Parent No.:	I-64		I-64 WESTBOUND PORT OF ENTRY FOR A COMMERCIAL VEHICLE		ASE GA YEAR	KYTC YEAR	AMOUNT \$300,000
	1996	09 - 300.00			MONITORING STATION. (98CCR) Milepoints: From: To:	IM	J 2003		\$100,000
					Scope: WEIGH STA REHAB(P)	IM	C 2004	Total	\$7,000,000 \$7,400,000
ARTER	1996	09 _ 1041.00	KY-1947	.100	GRAYSON-OLIVE HILL-MOREHEAD; BRIDGE AND APPROACHES OVER	FUNDING PH	ASE GA YEAR	KYTC YEAR	AMOUNT
	1996	Parent No.: 09 _ 1041.00			BARRETT'S CREEK .1 E OF JCT. KY 1959 (B34)		R 2002 J 2002		\$41,000 \$45,000
					Milepoints: From: 2.705 To: 2.805		C 2002		\$650,000
					Scope: BRIDGE REPLACEMENT(P)			Total	\$736,000
ARTER	2000	09 _ 1045.00	US-60	.100	REPLACE BRIDGE & APPROACHES AT FLEMING FORK 1.0MI W KY-1662	FUNDING PH	ASE GA YEAR	KYTC YEAR	AMOUNT
	2000	Parent No.: 09 - 1045.00			(B41).	BRO	R 2003		\$200,000
					Milepoints: From: 2.35 To: 2.45		J 2003 C 2004		80,000\$ \$1,000,000
					Scope: BRIDGE REPLACEMENT(P)			Total	\$1,280,000
CARTER	2000	09 _ 2008.00	I-64	5.600	PAVEMENT REHAB FOR I-64 FROM	FUNDING PH	SE GA YEAR	KYTC YEAR	AMOUNT
	2000	Parent No.: 09 _ 2008.00			MP 148.67 ROWAN CO LINE TO MP 154.22 SMITH RUN-ROSE HILL RD	IM	2003		\$12,400,000
	2000	<u></u> 2000.00			Milepoints: From: 148.67 To: 154.22 Scope: PAVEMENT REHAB-INT(P)			Total	\$12,400,000
CARTER	2000	09 _ 2009.00	I-64	6.600	MILL 1" AND INTERMEDIATE	FUNDING PH	SE GA YEAR	KYTC YEAR	AMOUNT
		Parent No.: 00 09 - 2009.00			OVERLAY PAVEMENT REHAB FOR I-64 FROM MP 154.22, SMITH RUN-	IM	2003		\$14,600,000
	2000 09 _ 2009.00	09 - 2009.00			ROSE HILL RD, TO MP 160.86, TYGARTS CREEK BRIDGE.			Total	\$14,600,000
					Milepoints: From: 154.22 To: 160.86 Scope: PAVEMENT REHAB-INT(P)				
CARTER	2000	09 _ 2010.00	I-64	9.200		FUNDING PH	ASE GA YEAR	KYTC YEAR	AMOUNT
	2000	Parent No.: 09 - 2010.00			OVERLAY PAVEMENT REHAB FOR I-64 FROM MP 171.61 KY 1 TO MP		2003		\$500,000
	2000	2010.00			180.81 BOYD CO LN. Milepoints: From: 171.61 To: 180.81	IM	2004	Total	\$5,400,000
					Scope: PAVEMENT REHAB-INT(P)			Total	\$5,900,000
CARTER	2002	09 _ 2010.01	I-64	9.200	PAVEMENT REHAB FOR I-64 FROM	FUNDING PH	SE GA YEAR	KYTC YEAR	AMOUNT
	2000	Parent No.: 09 _ 2010.00			MP 171.61 KY 1 TO MP 180.81 BOYD CO LN. (ADDITIONAL FUNDING FOR	IM	2005		\$15,000,000
	2000	59 _ 2010.00			C PHASE) Milepoints: From: 171.61 To: 180.81			Total	\$15,000,000
					Scope: PREFINANCD CONVRSN(P)				
CARTER	2002	09 _ 2010.02	I-64	9.200	PAVEMENT REHAB FOR I-64 FROM MP 171.61 KY 1 TO MP 180.81 BOYD			KYTC YEAR	AMOUNT
	2000	Parent No.: 09 - 2010.00			CO LN. (ADDITIONAL FUNDING FOR C PHASE)	IM	2006	Total	\$6,000,000
					Milepoints: From: 171.61 To: 180.81 Scope: PREFINANCD CONVRSN(P)			Total	\$6,000,000
			1.04				05.04.15.5		
CARTER	2002	09 _ 8105.00 Parent No.:	I-64	.100	LUMINARIES AT THE INTERSECTION OF KY-2 AND I-64.			KYTC YEAR	AMOUNT
	2002	09 - 8105.00			(02CCN)	IM 0	2003	Total	\$200,000 \$200,000
					Milepoints: From: 156.22 To: 156.32 Scope: LIGHTING(P)				ψ200,000
ASEY	EY 1998 08 _ 14	08 _ 142.00	KY-70	2.400	CAMPBELLSVILLE-LIBERTY ROAD; RECONSTRUCT KY-70 FROM	FUNDING PH	SE GA YEAR	KYTC YEAR	AMOUNT
	1998	Parent No.: 08 _ 142.00			BRUSH CREEK TO WCL OF	SP	R 2003		\$1,500,000
1998	1330	JU _ 142.00			LIBERTY. Milepoints: From: 12.998 To: 15.379			Total	\$1,500,000

Page: 22 21 AUG 2002

COUNTY	IT	EM NO. & PARENT NO	ROUTE	LENGT	H DESCRIPTION	FUNE	D-SCHE	DULING IN	FORMATION	
CASEY	1998	08 _ 164.00 Parent No.:	US-127	.600	RECONSTRUCT US127 AT DUNNVILLE. (02CCR)	FUNDING F	PHASE R	GA YEAR 2003	KYTC YEAR	AMOUNT
	1998	08 - 164.00			Milepoints: From: 2.7 To: 3.3 Scope: RECONSTRUCTION(O)	STP	U	2004		\$250,000 \$100,000
						STP	С	2006	Total	\$2,750,000 \$3,100,000
CASEY	1996	08 _ 1017.00	KY-910	.100	KY-910; REPLACE BRIDGE & APPRS AT PRICE CREEK 2.5 S OF JCT. KY-	FUNDING F	-	-	KYTC YEAR	AMOUNT
	1996	Parent No.: 08 _ 1017.00			501 Milepoints: From: 6.32 To: 6.42	BRO	С	2002	Total	\$750,000 \$750,000
					Scope: BRIDGE REPLACEMENT(P)					
CASEY	2002	08 _ 1026.00 Parent No.:	KY-501	.100	REPLACE BRIDGE OVER STRONG BRANCH (B54) 3.7MI SW OF JCT. KY-1649. (SR=49.8)	FUNDING F	PHASE	GA YEAR 2005	KYTC YEAR	AMOUNT \$125,000
	2002	08 _ 1026.00				BRX	R	2007		\$100,000
					Milepoints: From: 5.2 To: 5.3	BRX	U	2007		\$100,000
					Scope: BRIDGE REPLACEMENT(P)	BRX	С	2008		\$750,000
									Total	\$1,075,000
CASEY	2000	08 _ 1033.00	KY-1742	.100	REPLACE BRIDGE @ BULL RUN CREEK 0.1 MILE NORTH OF KY-70	FUNDING F	PHASE	GA YEAR	KYTC YEAR	AMOUNT
	2000	Parent No.:			(B60).	BRX	D	2003		\$175,000
	2000	08 - 1033.00			Milepoints: From: 1.43 To: 1.53	BRX	R	2005		\$200,000
					Scope: BRIDGE REPLACEMENT(P)	BRX	U	2005		\$100,000
						BRX	С	2006	Total	\$650,000 \$1,125,000
CASEY	1998	08 _ 5002.00	US-127	.100	CORRECT ROCKFALL HAZARD @	FUNDING F	PHASE	GA YEAR	KYTC YEAR	AMOUNT
DAGET	1990	Parent No.:	00 121		MP 12.89 TO 13	SP	C	2002	KITO ILAK	
	1998	08 - 5002.00			Milepoints: From: 12.89 To: 13.103 Scope: ROCKFALL MITIGTN(P)	58	U	2002	Total	\$500,000 \$500,000
CHRISTIAN	2000	00 02 _ 100.10	EB-9004	2.700	E.T. BREATHITT PARKWAY	FUNDING F	HASE	GA YEAR	KYTC YEAR	AMOUNT
		Parent No.:			(PENNYRILE PARKWAY) EXTENSION PRIORITY SECTION 1;	NH	U	2004		\$573,000
	1998	02 - 100.00			FROM LOVERS LANE, N TO US41A	NH	С	2006		\$10,000,000
					(INCLUDING INTERCHANGE). (2000BOP)				Total	\$10,573,000
					Milepoints: From: To: Scope: NEW ROUTE(O)					
CHRISTIAN	2002	02 _ 100.11	EB-9004	2.700	E.T. BREATHITT PARKWAY (PENNYRILE PARKWAY)	FUNDING F	HASE	GA YEAR	KYTC YEAR	AMOUNT
	0000	Parent No.:			EXTENSION PRIORITY SECTION 1;	NH	С	2007		\$10,000,000
	2000	02 _ 100.10			FROM LOVERS LANE, N TO US41A (INCLUDING INTERCHANGE). (ADDITIONAL FUNDING FOR C PHASE)				Total	\$10,000,000
					Milepoints: From: To: Scope: PREFINANCD CONVRSN(O)					
CHRISTIAN	2002	02 _ 100.12	EB-9004	2.700	E.T. BREATHITT PARKWAY		HASF	GA YEAR	KYTC YEAR	AMOUNT
	2002	Parent No.:			(PENNYRILE PARKWAY)	NH	C	2008		\$10,000,000
	2000	02 - 100.10			EXTENSION PRIORITY SECTION 1; FROM LOVERS LANE, N TO US41A		C	2000	Total	
-					(INCLUDING INTERCHANGE). (ADDITIONAL FUNDING FOR C PHASE)				Total	\$10,000,000
					Milepoints: From: To: Scope: PREFINANCD CONVRSN(O)					
		02 - 100.50	EB-9004	4.900	E.T. BREATHITT PARKWAY	FUNDING F	HASE	GA YEAR	KYTC YEAR	AMOUNT
CHRISTIAN		Parent No.:			(PENNYRILE PARKWAY)	KYD	R	2003		\$1,500,000
CHRISTIAN		r arent ivo			EXTENSION SECTION 2' FROM 1-24			2000		φ1,000,000
CHRISTIAN	1998	02 - 100.00			EXTENSION SECTION 2; FROM I-24, N TO LOVERS LANE. (02KYD)	NH	U	2005		\$1,660,000
CHRISTIAN	1998									

Page: 23 21 AUG 2002

COUNTY	п	EM NO. & PARENT NO	ROUTE	LENGT	H DESCRIPTION	FUI	ND-SCHI	EDULING IN	FORMATION	
CHRISTIAN	2000 2000	02 . 136.00 Parent No.: 02 . 136.00	KY-1682	4.000	EXTEND KY-1682 FROM THE E.T. BREATHITT PARKWAY TO US68/KY80 EAST OF HOPKINSVILLE (HOPKINSVILLE NORTHEAST BYPASS). Milepoints: From: 4.979 To: 5.894	FUNDING	PHASE D	GA YEAR 2006	KYTC YEAR Total	AMOUNT \$1,000,000 \$1,000,000
CHRISTIAN	1996 1996	02 _ 213.00 Parent No.: 02 _ 213.00	I-24	.100	Scope: NEW ROUTE(O) RECONSTRUCT I-24/US-41A INTERCHANGE @ FORT CAMPBELL (PE & ENV SHOWN UNDER 2-311.00) Milepoints: From: 85.513 To: 85.613 Scope: I-CHANGE RECONST(O)		PHASE D R U C	GA YEAR 2002 2003 2004 2005	KYTC YEAR 2003 2004 2005 2006 Total	AMOUNT \$200,000 \$400,000 \$150,000 \$1,200,000 \$1,950,000
CHRISTIAN	2000 1996	02 _ 308.10 Parent No.: 02 _ 308.00	US-41A	1.700	US-41A @ FORT CAMPBELL SECTION 1; WIDEN FR TENN. STATE LINE, N TO KY-911. (2000BOP) Milepoints: From: 0 To: 1.738 Scope: MAJOR WIDENING(O)		PHASE	GA YEAR 2002	KYTC YEAR Total	AMOUNT \$8,800,000 \$8,800,000
CHRISTIAN	2000 1996	02 - 308.20 Parent No.: 02 - 308.00	US-41A	2.700	US-41A @ FORT CAMPBELL SECTION 2; WIDEN FR KY-911, N TC I-24. (2000BOP) Milepoints: From: 1.738 To: 4.427 Scope: MAJOR WIDENING(O)		PHASE	GA YEAR 2002	KYTC YEAR 2003 Total	AMOUNT \$11,100,000 \$11,100,000
CHRISTIAN	1996 1996	02 _ 311.01 Parent No.: 02 _ 311.01	US-41A	9.089	WIDEN US-41A FR I-24 N TO E.T. BREATHITT PARKWAY (PENNYRILE PARKWAY) IN HOPKINSVILLE (98CCN)(00CCR) Milepoints: From: 4.427 To: 13.516 Scope: MAJOR WIDENING(O)	FUNDING NH NH SP	PHASE D R U C	GA YEAR 2002 2003 2003 2005	KYTC YEAR 2003 2004 2005 2006 Total	AMOUNT \$1,200,000 \$7,000,000 \$3,200,000 \$14,500,000 \$25,900,000
CHRISTIAN	2000 2000	02 - 1024.00 Parent No.: 02 - 1024.00	-	.100	REPLACE BRIDGE & APPROACHES AT CSX RAILROAD ON EAST 18TH STREET IN HOPKINSVILLE (C86) Milepoints: From: To: Scope: BRIDGE REPLACEMENT(P)	FUNDING BRO BRO BRO	PHASE R U C	GA YEAR 2003 2003 2004	KYTC YEAR	AMOUNT \$100,000 \$315,000 \$750,000 \$1,165,000
CHRISTIAN	2002 2002	02 _ 1060.00 Parent No.: 02 _ 1060.00	CR-1078	.100	REPLACE BRIDGE OVER WEST FORK OF POND RIVER (C18) 200' S OF JCT. 1075. (SR=22.9) Milepoints: From: To: Scope: BRIDGE REPLACEMENT(P)	FUNDING BRZ BRZ BRZ BRZ	PHASE D R U C	GA YEAR 2004 2006 2006 2007	KYTC YEAR	AMOUNT \$150,000 \$25,000 \$50,000 \$500,000 \$725,000
CHRISTIAN	1998 1998	02 - 7000.00 Parent No.: 02 - 7000.00	US-41	3.700	FOUR LANE HIGHWAY 41 FROM INDUSTRIAL PARK DRIVE TO EXISTING 4 LANE. (98CCN) Milepoints: From: 4.173 To: 7.918 Scope: MAJOR WIDENING(O)	FUNDING SP SP SP	PHASE R U C	GA YEAR 2002 2003 2005	KYTC YEAR	AMOUNT \$2,250,000 \$5,000,000 \$12,000,000 \$19,250,000
CHRISTIAN	1998 1998	02 _ 7010.00 Parent No.: 02 _ 7010.00	KY-380		EXTEND COUNTRY CLUB LANE TO INDUSTRIAL PARK DRIVE. (98CCN) Milepoints: From: To: Scope: NEW ROUTE(O)	FUNDING SP SP SP	PHASE R U C	GA YEAR 2002 2002 2003	KYTC YEAR 2003 2003 2004 Total	AMOUNT \$600,000 \$400,000 \$3,000,000 \$4,000,000

Page: 24 21 AUG 2002

COUNTY	ITI	EM NO. & PARENT NO	ROUTE	LENGT	H DESCRIPTION	FUND-SCHEDULING INFORMATION
CLARK	2000 2000	07 _ 32.00 Parent No.: 07 _ 32.00	I-64	4.850	LEXINGTON-CATLETTSBURG; WIDEN I-64 TO 6-LANES FROM NEAR THE FAYETTE COUNTY LINE TO KY-1958 (VAN METER ROAD) AT	FUNDING PHASE GA YEAR KYTC YEAR AMOUNT NH R 2003 \$150,000 NH U 2003 \$200,000
					WINCHESTER. (NH SHARE) Milepoints: From: 89.48 To: 94.33 Scope: MAJOR WIDENING(O)	NH C 2004 \$12,000,000 Total \$12,350,000
CLARK	2000 2000	07 _ 32.01 Parent No.: 07 _ 32.01	I-64	4.850	LEXINGTON-CATLETTSBURG; WIDEN I-64 TO 6-LANES FROM NEAR THE FAYETTE COUNTY LINE TO KY-1958 (VAN METER ROAD) AT WINCHESTER. (IM SHARE) Milepoints: From: 89.48 To: 94.33	FUNDING PHASE GA YEAR KYTC YEAR AMOUNT IM C 2004 \$10,000,000 Total \$10,000,000
					Scope: MAJOR WIDENING(O)	
CLARK	2000 2000	07 _ 32.02 Parent No.: 07 _ 32.01	I-64	4.850	LEXINGTON-CATLETTSBURG; WIDEN 1-64 TO 6-LANES FROM NEAR THE FAYETTE COUNTY LINE TO KY-1958 (VAN METER ROAD) AT WINCHESTER. (ADDITIONAL "IM" FUNDING FOR C PHASE)	FUNDING PHASE GA YEAR KYTC YEAR AMOUNT IM C 2005 \$8,000,000 Total \$8,000,000
					Milepoints: From: 89.48 To: 94.33 Scope: PREFINANCD CONVRSN(O)	
CLARK	2000 2000	07 _ 33.00 Parent No.: 07 _ 33.00	I-64	3.300	LEXINGTON-CATLETTSBURG; WIDEN I-64 TO 6-LANES FROM KY- 1958 (VAN METER ROAD) TO THE MOUNTAIN PARKWAY. (NH SHARE)	FUNDING PHASE GA YEAR KYTC YEAR AMOUNT NH D 2004 \$400,000 NH R 2006 \$800,000
					Milepoints: From: 94.33 To: 97.675 Scope: MAJOR WIDENING(O)	NH U 2007 \$800,000 NH C 2008 \$5,000,000 Total \$7,000,000
ELARK	2000 2000	07 _ 33.01 Parent No.: 07 _ 33.01	I-64	3.300	LEXINGTON-CATLETTSBURG; WIDEN 1-64 TO 6-LANES FROM KY- 1958 (VAN METER ROAD) TO THE MOUNTAIN PARKWAY. (IM SHARE) Milepoints: From: 94.33 To: 97.675 Scope: MAJOR WIDENING(O)	FUNDING PHASE GA YEAR KYTC YEAR AMOUNT IM D 2004 \$600,000 IM R 2006 \$1,200,000 IM U 2007 \$1,200,000 IM C 2008 \$15,000,000
LARK	2000	07 _ 195.00	KY-627	.100	CONSTRUCT INTERLOCKING WALL	Total \$18,000,000
	2000	Parent No.: 07 - 195.00			SYSTEM AT ROCK CUT ON NORTH MAPLE STREET IN WINCHESTER. (DESIGN/BUILD PROJECT) Milepoints: From: 8.3 To: 8.4 Scope: ROCKFALL MITIGTN(P)	SP C 2002 2003 \$750,000 Total \$750,000
ELARK	1998 1998	07 _ 314.00 Parent No.: 07 _ 314.00	I-64	.200	RECONSTRUCT THE EXISTING KY1958/I-64 INTERCHANGE AT VAN METER ROAD. Milepoints: From: 94.133 To: 94.333 Scope: I-CHANGE RECONST(O)	FUNDING PHASE GA YEAR KYTC YEAR AMOUNT IM R 2002 \$3,280,080 IM U 2002 \$1,710,000 IM C 2003 \$9,520,000 Total \$14,510,080 \$14,510,080
LARK	1996 1996	07 _ 331.01 Parent No.: 07 _ 331.01	-	2.400	WINCHESTER EASTERN BYPASS, FR KY-627 N OF WINCHESTER TO KY-89 (SECTION 1; PRIORITY SECTION)	FUNDING PHASE GA YEAR KYTC YEAR AMOUNT SP C 2003 \$14,410,000
					Milepoints: From: To: Scope: BYPASS(O)	Total \$14,410,000
CLARK	2000 2000	07 _ 1091.00 Parent No.: 07 _ 1091.00	-	.100	REPLACE BRIDGE & APPROACHES AT HOWARD CREEK 1MI N KY-1923 (C31) Milepoints: From: To:	FUNDING PHASE GA YEAR KYTC YEAR AMOUNT BRZ R 2002 \$50,000 BRZ U 2002 \$30,000
					Scope: BRIDGE REPLACEMENT(P)	BRZ C 2003 \$325,000 Total \$405,000

Page: 25 21 AUG 2002

COUNTY	IT	EM NO. & PARENT NO	ROUTE	LENGT	H DESCRIPTION	FU	ND-SCHE	DULING IN	IFORMATION						
CLARK	2000	07 _ 1092.00	KY-89	.100	REPLACE BRIDGE OVER DRY FORK	FUNDING	PHASE	GA YEAR	KYTC YEAR	AMOUNT					
		Parent No.:			OF UPPER HOWARD CREEK ON KY89 AT RUCKERVILLE (B17).	BRO	R	2003		\$311,000					
	2000	07 - 1092.00				BRO	U	2003		\$475,000					
					Milepoints: From: 9.144 To: 9.244 Scope: BRIDGE REPLACEMENT(P)	BRO	С	2004		\$1,766,000					
									Total	\$2,552,000					
LARK	2000	07 _ 1103.00	US-60	.100	REPLACE BRIDGE & APPROACHES	FUNDING		GA YEAR	KYTC YEAR	AMOUNT					
JEARN	2000	Parent No.:			AT GOOSE CREEK 1.3MI E I-64	BRO	R	2003	KITO TEAK	\$100,000					
	2000	07 _ 1103.00			INTERCHANGE (B07).	BRO	U	2003		\$150,000					
					Milepoints: From: 15.55 To: 15.65 Scope: BRIDGE REPLACEMENT(P)	BRO	С	2004		\$300,000					
					Scope. BRIDGE REFLACEMENT(F)				Total	\$550,000					
LARK	2002	07 0404 00	KY-9000	.100	INTERCHANGE AT MOUNTAIN			GA YEAR	KYTC YEAR	AMOUNT					
	2002	07 _ 8101.00 Parent No.:	111 0000	.100	PARKWAY AND KY-974 (KIDDVILLE		D		KITC TEAK						
	2002	07 - 8101.00			RD.). (02CCN)	NH	U	2003	Total	\$375,000					
					Milepoints: From: 10.531 To: 10.631 Scope: NEW INTERCHANGE(O)				Total	\$375,000					
			KV 0000	100				0.0.15							
CLARK	2002	07 _ 8102.00	KY-9000	.100	INTERCHANGE AT MOUNTAIN PARKWAY AND KY-3368			GA YEAR	KYTC YEAR	AMOUNT					
	2002	Parent No.: 07 - 8102.00			(SCHOLLSVILLE RD.). (02CCN)	NH	D	2003		\$375,000					
					Milepoints: From: 6.383 To: 6.483				Total	\$375,000					
					Scope: NEW INTERCHANGE(O)										
CLAY	2000	11 _ 108.00	KY-1999	.100	RECONSTRUCT HIGHWAY/RAIL	FUNDING	PHASE	GA YEAR	KYTC YEAR	AMOUNT					
		Parent No.:			GRADE CROSSING ON KY-1999 AT THE INTERSECTION WITH US-421	SP	D	2005		\$180,000					
	2000 11	11 _ 108.00			AND KY-80.				Total	\$180,000					
					Milepoints: From: 0 To: .13 Scope: SAFETY(P)										
CLAY	1996	11 _ 273.01	273.01 US-421	US-421	US-421	US-421	US-421	US-421	3.600	WEST BYPASS OF MANCHESTER (GRADE, DRAIN & INCIDENTAL	FUNDING	PHASE	GA YEAR	KYTC YEAR	AMOUNT
	1996	Parent No.: 11 - 273.01			SURFACING)	SP	R	2002	2003	\$5,600,000					
	1990	11 - 275.01			Milepoints: From: To:	SP	U	2004		\$2,700,000					
					Scope: BYPASS(O)	SP	С	2006	T-1-1	\$10,000,000					
									Total	\$18,300,000					
CLAY	1998	11 _ 2005.00	DB-9006	7.900	DANIEL BOONE PARKWAY FROM	FUNDING	PHASE	GA YEAR	KYTC YEAR	AMOUNT					
		Parent No.:			MP 20.47, KY-80 TO MP 28.4	SP	С	2005		\$19,000,000					
	1996	99 _ 278.00			Milepoints: From: 20.47 To: 28.4 Scope: PAVEMENT REHAB-PRK(P)				Total	\$19,000,000					
	1000	11 2000 00	DB-9006	4.100	DANIEL BOONE PARKWAY FROM				KYTC YEAR	AMOUNT					
CLAY	1998	11 _ 2006.00 Parent No.:	22 0000	100	MP 31.0 TO MP 35.08, BEGIN AC	SP	C	2003	ATTOTEAR	\$9,000,000					
	1996	99 - 278.00			PAVEMENT	0	U	2003	Total						
					Milepoints: From: 31 To: 35.08 Scope: PAVEMENT REHAB-PRK(P)				ισιαι	\$9,000,000					
					, . ,										
CLAY	1998	11 <u>5000.00</u>	KY-11	.300	CORRECT ROCKFALL HAZARD @ MP 13.9 TO 14.2			GA YEAR	KYTC YEAR	AMOUNT					
	1998	Parent No.: 11 - 5000.00			Milepoints: From: 13.9 To: 14.2	SP	R	2002		\$150,000					
					Scope: ROCKFALL MITIGTN(P)	SP SP	U C	2002		\$20,000 \$2,000,000					
						55	U	2004	Total	\$2,000,000 \$2,170,000					
			10/												
CLAY	1998	11 - 5005.00	KY-66	.600	CORRECT ROCKFALL HAZARD @ MP 23.5 TO 24.1			GA YEAR	KYTC YEAR	AMOUNT					
	1998	Parent No.: 11 - 5005.00			Milepoints: From: 23.5 To: 24.1	SP	R	2003		\$100,000					
		5000.00			Scope: ROCKFALL MITIGTN(P)	SP SP	U C	2003 2006		\$20,000 \$3,250,000					
						55	U	2000	Tetal						
									Total	\$3,370,000					

Page: 26 21 AUG 2002

COUNTY	IT	EM NO. & PARENT NO	ROUTE	LENGT	H DESCRIPTION	FUND-S	CHEDULIN	G INFORMATION	
CLAY	2000 2000	11 _ 8001.00 Parent No.: 11 _ 8001.00	KY-2432		RECONSTRUCT KY-2432 FROM SECOND STREET IN EAST MANCHESTER NORTH TO THE LEFT FORK OF COAL HOLLOW ROAD (MP 1.58) (00CCN)	- SP	ASE GA YE D 200	AR KYTC YEAR 6 Total	AMOUNT \$350,000 \$350,000
					Milepoints: From: .351 To: 1.58 Scope: RECONSTRUCTION(O)				
CLAY	2000	11 _ 8002.01	-		ACCESS FROM THE DANIEL BOONE	FUNDING PH	ASE GA YE	AR KYTC YEAR	AMOUNT
	2000	Parent No.: 11 - 8002.00			PARKWAY TO THE NEW CLAY COUNTY INDUSTRIAL PARK (INCLUDES NEW INTERCHANGE AT DANIEL BOONE PARKWAY) (01KYD)(02KYD)		R 200 U 200		\$3,500,000 \$1,500,000 \$5,000,000
					Milepoints: From: To: Scope: NEW ROUTE(O)				
CLAY	2000	11 _ 8003.00	US-421		WIDEN US-421/KY-80 TO THREE LANES FROM THE DANIEL BOONE	FUNDING PH	ASE GA YE	AR KYTC YEAR	AMOUNT
	2000	Parent No.: 11 _ 8003.00			PARKWAY SOUTH TO KY-149 (LOCKARTS CREEK ROAD). (00CCN)	SP	D 200	5 Total	\$1,000,000 \$1,000,000
					Milepoints: From: 13.692 To: 15.751 Scope: MINOR WIDENING(O)				
CLINTON	2000	08 _ 115.10	US-127	18.000	RELOCATE US-127 FROM KY-90 NORTH ACROSS LAKE	FUNDING PH	ASE GA YE	AR KYTC YEAR	AMOUNT
RUSSELL	2000	Parent No.: 08 - 115.10			CUMBERLAND TO KY-55 NEAR FREEDOM (PHASE 2). (00CCN)	-	D 200 R 200		\$3,500,000 \$15,000,000
					Milepoints: From: 11.017 To: 20.967		U 200		\$8,000,000
					Milepoints: From: 0 To: 8.129	SP	C 200	6	\$20,000,000
					Scope: RELOCATION(O)			Total	\$46,500,000
CLINTON	1998	08 _ 165.00	US-127	3.530	RECONSTRUCT US127 FROM THE	FUNDING PH	ASE GA YE	AR KYTC YEAR	AMOUNT
	1998 08 _ 165.00 Parent No.:	00 00 00 000		ALBANY BYPASS NORTH TO KY90 (98CCR)(02CCR) (SEE 8-260.01	SP	R 200	3	\$3,500,000	
	1998	08 - 165.00			FOR PE & ENV)	SP	U 200	4	\$2,500,000
					Milepoints: From: 6.9 To: 10.43	SP	C 200	5	\$15,000,000
					Scope: RECONSTRUCTION(O)			Total	\$21,000,000
CLINTON	1996	08 _ 260.02	US-127	3.300	US-127 ALBANY BYPASS KY-696	FUNDING PH	ASE GA YE	AR KYTC YEAR	AMOUNT
		Parent No.:			TO CLINTON COUNTY HIGH SCHOO (98KYD)(02CCR) (PHASE I DESIGN	HPP	R 200	3	\$3,500,000
	1996	08 - 260.02			UNDER 8-260.01)		U 200		\$750,000
					Milepoints: From: To:	HPP	C 200		\$8,250,000
					Scope: BYPASS(O)			Total	\$12,500,000
CLINTON	1996	08 _ 260.10	US-127	4.100	RECONSTRUCT US-127 FROM THE TENN STATE LINE TO KY-696	FUNDING PH			AMOUNT
	1996	Parent No.: 08 - 260.10			(INITIAL CO (98KYD)(02CCR) (PE &		R 200		\$2,500,000
					ENV. UNDER 8-260.00)		U 200 C 200		\$3,000,000 \$10,000,000
					Milepoints: From: 0 To: 4.117 Scope: RELOCATION(O)		_ 200	Total	\$15,500,000
CLINTON	1996	08 _ 1015.00	KY-1076	.100	SAVAGE-CEDAR KNOB BR &	FUNDING PH	ASE GA YE	AR KYTC YEAR	AMOUNT
		Parent No.:			APPRS AT KOGER CREEK .60 S OF KY-696 (98KYD)		C 200	-	\$450,000
	1996	08 - 1015.00			Milepoints: From: 3.002 To: 3.102			Total	\$450,000
					Scope: BRIDGE REPLACEMENT(P)				
CRITTENDEN	2000	01 _ 187.20	US-641	5.200	RELOCATION OF US-641 FROM	FUNDING PH	ASE GA YE	AR KYTC YEAR	AMOUNT
		Parent No.:			MARION TO INTERSTATE 24/WENDELL H. FORD PARKWAY	SP	D 200	2	\$1,500,000
	1998	01 - 187.00			(PRIORITY SECTION 1); MARION TO KY-70 NEAR MEXICO. [PER LOCAL		R 200		\$3,300,000
					REQUESTS THIS PROJECT	-	U 200 C 200		\$3,520,000
					REPLACES 1-187.10 AND 1-267.01]	SP	C 200		\$22,000,000
					Milepoints: From: To:			Total	\$30,320,000

Page: 26 21 AUG 2002

COUNTY	IT	EM NO. & PARENT NO	ROUTE	LENGT	H DESCRIPTION	FUND-S	CHEDULIN	G INFORMATION	
CLAY	2000 2000	11 _ 8001.00 Parent No.: 11 _ 8001.00	KY-2432		RECONSTRUCT KY-2432 FROM SECOND STREET IN EAST MANCHESTER NORTH TO THE LEFT FORK OF COAL HOLLOW ROAD (MP 1.58) (00CCN)	- SP	ASE GA YE D 200	AR KYTC YEAR 6 Total	AMOUNT \$350,000 \$350,000
					Milepoints: From: .351 To: 1.58 Scope: RECONSTRUCTION(O)				
CLAY	2000	11 _ 8002.01	-		ACCESS FROM THE DANIEL BOONE	FUNDING PH	ASE GA YE	AR KYTC YEAR	AMOUNT
	2000	Parent No.: 11 - 8002.00			PARKWAY TO THE NEW CLAY COUNTY INDUSTRIAL PARK (INCLUDES NEW INTERCHANGE AT DANIEL BOONE PARKWAY) (01KYD)(02KYD)		R 200 U 200		\$3,500,000 \$1,500,000 \$5,000,000
					Milepoints: From: To: Scope: NEW ROUTE(O)				
CLAY	2000	11 _ 8003.00	US-421		WIDEN US-421/KY-80 TO THREE LANES FROM THE DANIEL BOONE	FUNDING PH	ASE GA YE	AR KYTC YEAR	AMOUNT
	2000	Parent No.: 11 _ 8003.00			PARKWAY SOUTH TO KY-149 (LOCKARTS CREEK ROAD). (00CCN)	SP	D 200	5 Total	\$1,000,000 \$1,000,000
					Milepoints: From: 13.692 To: 15.751 Scope: MINOR WIDENING(O)				
CLINTON	2000	08 _ 115.10	US-127	18.000	RELOCATE US-127 FROM KY-90 NORTH ACROSS LAKE	FUNDING PH	ASE GA YE	AR KYTC YEAR	AMOUNT
RUSSELL	2000	Parent No.: 08 - 115.10			CUMBERLAND TO KY-55 NEAR FREEDOM (PHASE 2). (00CCN)	-	D 200 R 200		\$3,500,000 \$15,000,000
					Milepoints: From: 11.017 To: 20.967		U 200		\$8,000,000
					Milepoints: From: 0 To: 8.129	SP	C 200	6	\$20,000,000
					Scope: RELOCATION(O)			Total	\$46,500,000
CLINTON	1998	08 _ 165.00	US-127	3.530	RECONSTRUCT US127 FROM THE	FUNDING PH	ASE GA YE	AR KYTC YEAR	AMOUNT
	1998 08 _ 165.00 Parent No.:	00 00 00 000		ALBANY BYPASS NORTH TO KY90 (98CCR)(02CCR) (SEE 8-260.01	SP	R 200	3	\$3,500,000	
	1998	08 - 165.00			FOR PE & ENV)	SP	U 200	4	\$2,500,000
					Milepoints: From: 6.9 To: 10.43	SP	C 200	5	\$15,000,000
					Scope: RECONSTRUCTION(O)			Total	\$21,000,000
CLINTON	1996	08 _ 260.02	US-127	3.300	US-127 ALBANY BYPASS KY-696	FUNDING PH	ASE GA YE	AR KYTC YEAR	AMOUNT
		Parent No.:			TO CLINTON COUNTY HIGH SCHOO (98KYD)(02CCR) (PHASE I DESIGN	HPP	R 200	3	\$3,500,000
	1996	08 - 260.02			UNDER 8-260.01)		U 200		\$750,000
					Milepoints: From: To:	HPP	C 200		\$8,250,000
					Scope: BYPASS(O)			Total	\$12,500,000
CLINTON	1996	08 _ 260.10	US-127	4.100	RECONSTRUCT US-127 FROM THE TENN STATE LINE TO KY-696	FUNDING PH			AMOUNT
	1996	Parent No.: 08 - 260.10			(INITIAL CO (98KYD)(02CCR) (PE &		R 200		\$2,500,000
					ENV. UNDER 8-260.00)		U 200 C 200		\$3,000,000 \$10,000,000
					Milepoints: From: 0 To: 4.117 Scope: RELOCATION(O)		00	Total	\$15,500,000
CLINTON	1996	08 _ 1015.00	KY-1076	.100	SAVAGE-CEDAR KNOB BR &	FUNDING PH	ASE GA YE	AR KYTC YEAR	AMOUNT
		Parent No.:			APPRS AT KOGER CREEK .60 S OF KY-696 (98KYD)		C 200	-	\$450,000
	1996	08 - 1015.00			Milepoints: From: 3.002 To: 3.102			Total	\$450,000
					Scope: BRIDGE REPLACEMENT(P)				
CRITTENDEN	2000	01 _ 187.20	US-641	5.200	RELOCATION OF US-641 FROM	FUNDING PH	ASE GA YE	AR KYTC YEAR	AMOUNT
		Parent No.:			MARION TO INTERSTATE 24/WENDELL H. FORD PARKWAY	SP	D 200	2	\$1,500,000
	1998	01 - 187.00			(PRIORITY SECTION 1); MARION TO KY-70 NEAR MEXICO. [PER LOCAL		R 200		\$3,300,000
					REQUESTS THIS PROJECT	-	U 200 C 200		\$3,520,000
					REPLACES 1-187.10 AND 1-267.01]	SP	C 200		\$22,000,000
					Milepoints: From: To:			Total	\$30,320,000

Page: 27 21 AUG 2002

COUNTY	ІТ	EM NO. & PARENT NO	ROUTE	LENGT	H DESCRIPTION	FUND-SCHEDULING INFORMATION	
CRITTENDEN LYON	2002 2000	01 _ 187.30 Parent No.: 01 _ 187.20	US-641	5.000	RELOCATION OF US-641 FROM MARION TO INTERSTATE 24/WENDELL H. FORD PARKWAY (PRIORITY SECTION 2); FROM KY- 70 NEAR MEXICO TO A SECTION BREAK WEST OF FREDONIA.	FUNDING PHASE GA YEAR KYTC YEAR AMOUNT SP D 2005 \$1,500,000 Total \$1,500,000	
					Milepoints: From: To: Milepoints: From: To: Scope: RELOCATION(O)		
CRITTENDEN	1998	01 _ 326.01	KY-91	.100	OPERATION OF CAVE-IN-ROCK FERRY AT OHIO RIVER	FUNDING PHASE GA YEAR KYTC YEAR AMOUNT	
	1998	Parent No.: 01 _ 326.01			Milepoints: From: 11.162 To: 11.262 Scope: FERRY OPERATION(P)	SP C 2003 \$262,000 Total \$262,000	
CRITTENDEN	1998	01 _ 326.02	KY-91	.100	OPERATION OF CAVE-IN-ROCK FERRY AT OHIO RIVER	FUNDING PHASE GA YEAR KYTC YEAR AMOUNT	
	1998	Parent No.: 01 - 326.02			Milepoints: From: 11.162 To: 11.262 Scope: FERRY OPERATION(P)	SP C 2004 \$262,000 Total \$262,000	
RITTENDEN	2000	01 _ 326.03	KY-91	.100	OPERATION OF CAVE-IN-ROCK FERRY AT OHIO RIVER	FUNDING PHASE GA YEAR KYTC YEAR AMOUNT]
	2000	Parent No.: 01 _ 326.03			Milepoints: From: 11.162 To: 11.262 Scope: FERRY OPERATION(P)	SP C 2005 \$262,000 Total \$262,000	
CRITTENDEN	2000	01 _ 326.04	KY-91	.100	OPERATION OF CAVE-IN-ROCK FERRY AT OHIO RIVER	FUNDING PHASE GA YEAR KYTC YEAR AMOUNT	
	2000	Parent No.: 01 _ 326.04			Milepoints: From: 11.162 To: 11.262 Scope: FERRY OPERATION(P)	SP C 2006 \$262,000 Total \$262,000	
CUMBERLAND	1996 1996	08 _ 158.04 Parent No.: 08 _ 158.04	KY-61	8.136	BURKESVILLE-COLUMBIA RD; BURKESVILLE TO JONES CHAPEL (98CCR) Milepoints: From: 14.3 To: 22.436 Scope: RELOCATION(O)	FUNDING PHASE GA YEAR KYTC YEAR AMOUNT STP R 2003 \$4,000,000 SP U 2003 \$3,000,000 SP C 2005 \$20,250,000)
CUMBERLAND	2000 2000	08 _ 1030.00 Parent No.: 08 _ 1030.00	KY-3115	.100	REPLACE BRIDGE & APPROACHES AT MARROWBONE CREEK 0.25MI SW KY-90 (B50). Milepoints: From: 3.093 To: 3.193 Scope: BRIDGE REPLACEMENT(P)	FUNDING PHASE GA YEAR KYTC YEAR AMOUNT BRX R 2003 \$50,000 BRX U 2003 \$40,000 BRX C 2004 \$1,200,000 Total \$1,290,000 Total \$1,290,000)))
CUMBERLAND	2000 2000	08 _ 1031.00 Parent No.: 08 _ 1031.00	KY-100	.100	REPLACE BRIDGE & APPROACHES AT MARROWBONE CREEK 0.3MI SW KY-90 (B23). Milepoints: From: 7.772 To: 7.872 Scope: BRIDGE REPLACEMENT(P)	FUNDING PHASE GA YEAR KYTC YEAR AMOUNT BRO R 2003 \$70,000 BRO U 2003 \$45,000 BRO C 2004 \$1,100,000 Total \$1,215,000 \$1,215,000)
DAVIESS	2002 2002	02 _ 150.00 Parent No.: 02 _ 150.00	US-231		RECONSTRUCT EXISTING STREET INTERSECTIONS AT SOUTH END OF GLOVER CARY BRIDGE IN DOWNTOWN OWENSBORO. (02KYD) Milepoints: From: 14.741 To: 14.89 Scope: SAFETY(P)	FUNDING PHASE GA YEAR KYTC YEAR AMOUNT KYD C 2002 \$1,250,000 Total \$1,250,000	
DAVIESS	2002 2002	02 . 151.00 Parent No.: 02 . 151.00	-		OWENSBORO RIVERFRONT REDEVELOPMENT "TCSP" FUNDING FROM FY02 FEDERAL APPROPRIATIONS. (02KYD) Milepoints: From: To: Scope: TRANSP ENHANCEMENT(P)	FUNDING PHASE GA YEAR KYTC YEAR AMOUNT KYD C 2002 \$2,250,000 Total \$2,250,000	

Page: 28 21 AUG 2002

COUNTY	П	EM NO. & PARENT NO	ROUTE	LENGT	H DESCRIPTION	FUND-SCH	EDULING IN	FORMATION	
DAVIESS	1998	02 _ 179.00	US-231	.900	POWER WASH AND PAINT THE US-	FUNDING PHASE	GA YEAR	KYTC YEAR	AMOUNT
		Parent No.:			231 BRIDGE OVER THE OHIO RIVER AT OWENSBORO (B118)	STP C	2006		\$2,500,000
	1998	02 - 179.00			Milepoints: From: 14.846 To: 15.721			Total	\$2,500,000
					Scope: BRIDGE PAINTING(P)				• • • • • • • •
DAVIESS	1996	02 _ 221.00	KY-2121	1.800	WIDEN SOUTHTOWN BLVD. FROM	FUNDING PHASE	GA YEAR	KYTC YEAR	AMOUNT
		Parent No.:			CARTER ROAD (KY-2698) TO US- 431 IN OWENSBORO	SP R	2003	2004	\$780,000
	1996	02 - 221.00			Milepoints: From: 0 To: 1.78	SP U	2004	2005	\$2,500,000
					Scope: MAJOR WIDENING(O)	SP C	2005	2006	\$6,100,000
								Total	\$9,380,000
DAVIESS	2000	02 _ 287.01	US-60	3.500	RELOCATE US-60 BYPASS EAST OF	FUNDING PHASE	GA YEAR	KYTC YEAR	AMOUNT
		Parent No.:			OWENSBORO (EAST COUNTY CORRIDOR). (98KYD)	HPP D	2002	2003	\$500,000
	1998	02 _ 287.00			, , ,	HPP R	2003		\$6,000,000
					Milepoints: From: To:	HPP U	2004		\$4,500,000
					Scope: RELOCATION(O)	HPP C	2005		\$8,000,000
								Total	\$19,000,000
DAVIESS	2000	02 _ 287.02	US-60	3.500	RELOCATE US-60 BYPASS EAST OF	FUNDING PHASE	GA YEAR	KYTC YEAR	AMOUNT
		Parent No.:			OWENSBORO (EAST COUNTY CORRIDOR) (ADDITIONAL "NH"	NH C	2005		\$10,000,000
	2000	02 - 287.01			FUNDING FOR C PHASE)		_,,,,	Total	\$10,000,000
					Milepoints: From: To:				φ10,000,000
					Scope: RELOCATION(O)				
DAVIESS	2000	02 _ 287.03	US-60	3.500	RELOCATE US-60 BYPASS EAST OF	FUNDING PHASE	GA YEAR	KYTC YEAR	AMOUNT
DAVIEGO	2000	Parent No.:			OWENSBORO (EAST COUNTY	NH C	2006		\$15,000,000
	2000 02 _ 287.01			CORRIDOR) (ADDITIONAL 'NH' FUNDING FOR C PHASE)		2000	T-1-1		
					Milepoints: From: To:			Total	\$15,000,000
					Scope: PREFINANCD CONVRSN(O)				
DAVIESS	2000 02 _ 287.04		3.500	RELOCATE US-60 BYPASS EAST OF	FUNDING PHASE	GA YEAR	KYTC YEAR	AMOUNT	
		Parent No.:			OWENSBORO (EAST COUNTY CORRIDOR) (ADDITIONAL 'NH'	NH C	2007		\$15,000,000
	2000	02 - 287.01			FUNDING FOR C PHASE)			Total	\$15,000,000
					Milepoints: From: To:				\$10,000,000
					Scope: PREFINANCD CONVRSN(O)				
DAVIESS	2000	02 _ 1053.00	KY-334	.100	REPLACE BRIDGE & APPROACHES	FUNDING PHASE	GA YEAR	KYTC YEAR	AMOUNT
		Parent No.:			AT BLACKFORD CREEK 0.3MI NE US-60 (B02).	BRO R	2002		\$40,000
	2000	02 _ 1053.00			. ,	BRO U	2002		\$25,000
					Milepoints: From: .351 To: .451 Scope: BRIDGE REPLACEMENT(P)	BRO C	2003		\$375,000
								Total	\$440,000
DAVIESS	2002	02 _ 1057.00	KY-764	.100	REPLACE BRIDGE OVER DESERTER	FUNDING PHASE	GA YEAR	KYTC YEAR	AMOUNT
		Parent No.:			CREEK (B112) NEAR THE OHIO-	BRX D	2005		\$130,000
	2002	02 - 1057.00			DAVIESS COUNTY LINE. (SR=43.3)	BRX R	2007		\$25,000
					Milepoints: From: 1.1 To: 1.2 Scope: BRIDGE REPLACEMENT(P)	BRX U	2007		\$75,000
					COOPO. DIVIDUE NEI ENGLIVIENI(F)	BRX C	2008		\$600,000
								Total	\$830,000
DAVIESS	2002	02 _ 2024.00	WN-9007	6.200	RECONSTRUCT NORTHBOUND	FUNDING PHASE	GA YEAR	KYTC YEAR	AMOUNT
		Parent No.:			LANES OF THE NATCHER	NH D	2003		\$400,000
	2002	02 - 2024.00			PARKWAY FROM MP 64.0, KY-142 UNDERPASS, TO MP 70.2, US-60	NH C	2004		\$15,000,000
					BYPASS BRIDGE.	_		Total	\$15,400,000
					Milepoints: From: 64 To: 70.2				÷10,-00,000
					Scope: PAVEMENT REHAB-PRK(P)				
DAVIESS	2002	02 _ 2025.00	US-60B	5.200	REPAIR AND DIAMOND GRIND US-	FUNDING PHASE	GA YEAR	KYTC YEAR	AMOUNT
		Parent No.:			60 BYPASS IN OWENSBORO FROM MP 0.0 TO MP 5.2.	NH C	2003		\$1,500,000
	2002	02 _ 2025.00			Milepoints: From: 0 To: 5.2			Total	\$1,500,000
					Scope: PAVEMENT REHAB-PRI(P)				

Page: 29 21 AUG 2002

COUNTY	ITI	EM NO. & PARENT NO	ROUTE	LENGT	H DESCRIPTION	FUND-SCHEDULING INFORMATION
EDMONSON BARREN	2000 2000	03 _ 12.00 Parent No.: 03 _ 12.00	I-65	4.000	TENN. STATE LINE- ELIZABETHTOWN; WIDEN TO 6- LANES FROM KY 1339 TO 0.6MI N OF THE KY 255 I-CHNG (B48). Milepoints: From: 43.979 To: 45.935 Milepoints: From: 45.935 To: 48 Scope: MAJOR WIDENING(O)	FUNDING PHASE GA YEAR KYTC YEAR AMOUNT NH R 2002 2003 \$500,000 NH U 2002 2003 \$500,000 Total \$1,000,000 \$1,000,000 \$1,000,000
EDMONSON	2002 2002	03 _ 117.00 Parent No.: 03 _ 117.00	KY-101	2.400	WIDEN KY-101 TO MATCH PROPOSED IMPROVEMENTS BETWEEN RHODA AND CHALYBEATE. (02CCR) Milepoints: From: .485 To: 2.85 Scope: MINOR WIDENING(O)	FUNDING PHASE GA YEAR KYTC YEAR AMOUNT STP D 2003 \$450,000 STP R 2004 2005 \$1,225,000 Total \$1,675,000 \$1,675,000 \$1,675,000
EDMONSON WARREN	1998 1998	03 _ 140.00 Parent No.: 03 _ 140.00	KY-101	1.700	BROWNSVILLE-BOWLING GREEN; SPOT IMPROVEMENT THROUGH THE KNOBS SOUTH OF CHALYBEATE. Milepoints: From: 0 To: .485 Milepoints: From: 11.641 To: 12.85 Scope: SPOT IMPROVEMENTS(O)	FUNDING PHASE GA YEAR KYTC YEAR AMOUNT SP C 2003 \$5,000,000 Total \$5,000,000
EDMONSON EDMONSON	1998 1998	03 _ 141.00 Parent No.: 03 _ 141.00	KY-70	.833	RECONSTRUCT KY70/KY259 FROM SOUTH OF THE KY70 JUNCTION TO BROWNSVILLE Milepoints: From: 11.801 To: 12.388 Milepoints: From: 11.85 To: 12.096 Scope: RECONSTRUCTION(O)	FUNDING PHASE GA YEAR KYTC YEAR AMOUNT SP C 2003 2004 \$3,000,000 Total \$3,000,000
DMONSON	2000 1996	03 _ 972.00 Parent No.: 99 _ 206.20	KY-259	.100	WIDEN EXISTING CULVERT AND ADD SUPER ELEVATION IN THE CURVE (2000BOP) Milepoints: From: 10.7 To: 10.8 Scope: SAFETY-HAZARD ELIM(P)	FUNDING PHASE GA YEAR KYTC YEAR AMOUNT HES R 2002 \$15,000 HES U 2002 \$40,000 HES C 2003 \$150,000 Total \$205,000 \$205,000
DMONSON	2000 2000	03 _ 1057.00 Parent No.: 03 _ 1057.00	KY-238	.100	REPLACE BRIDGE & APPROACHES AT WEST FORK BIG REEDY CREEK 1.1MI WEST OF KY-185 (B17). Milepoints: From: 2.333 To: 2.433 Scope: BRIDGE REPLACEMENT(P)	FUNDING PHASE GA YEAR KYTC YEAR AMOUNT BRX R 2004 \$40,000 BRX U 2004 \$25,000 BRX C 2005 \$660,000 Total \$665,000
DMONSON	1998 1998	03 _ 7010.00 Parent No.: 03 _ 7010.00	KY-259	.680	RECONSTRUCT KY 259 THROUGH THE KNOBS AREA, BEGINNING 0.4 MILE NORTH OF US-31W. (98CCN) Milepoints: From: 2.483 To: 3.158 Scope: RECONSTRUCTION(O)	FUNDING PHASE GA YEAR KYTC YEAR AMOUNT SP R 2003 \$400,000 SP U 2003 \$500,000 SP C 2004 \$2,500,000 Total \$3,400,000 \$3,400,000
DMONSON	1998 1998	03 _ 7030.00 Parent No.: 03 _ 7030.00	KY-259	4.700	RECONSTRUCT KY70/KY259 FROM THE NORTH END OF THE EXISTING GREEN RIVER BRIDGE AT BROWNSVILLE, NORTH TO THE KYROCK ELEMENTARY SCHOOL. (98CCN) Milepoints: From: 12.096 To: 16.1 Scope: SPOT IMPROVEMENTS(O)	FUNDING PHASE GA YEAR KYTC YEAR AMOUNT SP R 2004 \$2,000,000 SP U 2004 \$1,500,000 SP C 2005 2006 \$12,000,000 Total \$15,500,000 \$15,500,000 \$15,500,000
DMONSON	2002 2002	03 _ 8101.00 Parent No.: 03 _ 8101.00	KY-70	.100	LOWER GRADE ON KY-70 AT KY-187 INTERSECTION TO IMPROVE SIGHT DISTANCE. (02CCN) Milepoints: From: 3.777 To: 3.877 Scope: SAFETY(P)	

Page: 30 21 AUG 2002

COUNTY	ITI	EM NO. & PARENT NO	ROUTE	LENGT	H DESCRIPTION	FUND-SCHEDULING IN	IFORMATION	
ELLIOTT	1998 1998	09 - 126.00 Parent No.: 09 - 126.00	KY-7	2.700	SANDY HOOK - I-64; RECONSTRUCT KY-7 FROM KY-32 AT NEWFOUNDLAND TO NORTH OF KY-706	FUNDING PHASE GA YEAR SP C 2002	KYTC YEAR AMOUNT \$13,500,00 Total \$13,500,00	
					Milepoints: From: 11.402 To: 14.108 Scope: RECONSTRUCTION(O)		, ota, 913,500,00	0
ELLIOTT	1998 1998	09 _ 126.50 Parent No.: 09 _ 126.50	KY-7	5.200	SANDY HOOK - I-64; RECONSTRUCT KY-7 FROM 0.4 M NORTH OF KY-706 TO THE CARTER COUNTY LINE (98CCR) Milepoints: From: 14.108 To: 19.312 Scope: RECONSTRUCTION(O)	FUNDING PHASEGA YEARSTPR2003STPU2004STPC2005	KYTC YEAR AMOUNT \$3,500,00 \$1,400,00 \$14,000,00 \$14,000,00 Total \$18,900,00	0 0
ELLIOTT	1996 1996	09 _ 293.01 Parent No.: 09 _ 293.01	KY-7	1.444	SANDY HOOK - I-64; FROM .8 S OF KY-557 TO SANDY HOOK Milepoints: From: 7.173 To: 8.617 Scope: RELOCATION(O)	FUNDING PHASEGA YEARSPR2004SPU2004SPC2006	KYTC YEAR AMOUNT \$5,000,00 \$2,500,00 \$2,500,00 \$3,500,00 Total \$11,000,00	0 0
ELLIOTT	2002 2002	09 _ 8100.00 Parent No.: 09 _ 8100.00	KY-7		FEASIBLITY STUDY FOR RECONSTRUCTION OF KY-7 AT THE END OF THE SANDY HOOK CITY LIMITS, SOUTH TO THE ELLIOTT/MORGAN COUNTY LINE. (02CCN) Milepoints: From: 0 To: 6.4	FUNDING PHASE GA YEAR SP P 2003	KYTC YEAR AMOUNT \$300,00 \$300,00 Total \$300,00	
ESTILL	2002 2002	10 _ 134.00 Parent No.: 10 _ 134.00	-		Scope: FEASIBILITY STUDY(O) "TCSP" FUNDING FOR INDUSTRIAL PARK ACCESS ROAD. (02KYD) Milepoints: From: To: Scope: NEW ROUTE(O)	FUNDING PHASE GA YEAR KYD C 2002	KYTC YEAR AMOUNT \$375,00 Total \$375,00	
ESTILL	2002 2002	10 _ 135.00 Parent No.: 10 _ 135.00	KY-499		"TCSP" FUNDING FOR LIGHTING FOR THE IRVINE BYPASS. (02KYD) Milepoints: From: 7.741 To: 9.215 Scope: LIGHTING(P)	FUNDING PHASE GA YEAR KYD C 2002	KYTC YEAR AMOUNT \$62,50 Total \$62,50	
ESTILL	2000 1996	10 - 363.10 Parent No.: 10 - 363.00	KY-89	.900	RECONST. KY-89 FROM 260' SOUTH OF RICE ST. IN IRVINE TO THE IRVINE BY-PASS. Milepoints: From: 11.951 To: 12.881 Scope: RECONSTRUCTION(O)	FUNDING PHASE GA YEAR SP C 2006	KYTC YEAR AMOUNT \$3,000,00 Total \$3,000,00	
ESTILL	2000 1996	10 _ 363.20 Parent No.: 10 _ 363.00	KY-89	1.700	RECONST. KY-89 FROM THE IRVINE BY-PASS TO 2000' NORTH OF THE ESTILL CO. HIGH SCHOOL (PRIORIT SECTION). Milepoints: From: 12.881 To: 14.578	FUNDING PHASE GA YEAR SP C 2005	KYTC YEAR AMOUNT \$4,000,00 \$4,000,00 Total \$4,000,00	
ESTILL	1996 1996	10 _ 364.00 Parent No.: 10 _ 364.00	KY-82	.100	Milepoints: From: 12.881 10: 14.578 Scope: RECONSTRUCTION(O) KY-82 CURVE REVISION AT SALEM CHURCH (MP 4.5) Milepoints: From: 4.5 To: 4.6 Scope: RECONSTRUCTION(O)	FUNDING PHASE GA YEAR SP U 2003 SP C 2004	KYTC YEAR AMOUNT \$100,00 \$1,300,00 Total \$1,400,00	0
ESTILL	2000 1996	10 _ 993.00 Parent No.: 99 _ 135.00	KY-52	.600	KY-52 IN IRVINE; CONSTRUCT TWO WAY LEFT TURN LANES FROM KY- 499 TO KENTUCKY RIVER BRIDGE. Milepoints: From: 6.748 To: 7.37 Scope: SAFETY-HAZARD ELIM(P)	FUNDING PHASEGA YEARHESR2002HESU2002HESC2003	KYTC YEAR AMOUNT 2003 \$100,00 2003 \$100,00 \$350,00 \$550,00	0 0 0

Page: 31 21 AUG 2002

KENTUCKY TRANSPORTATION CABINET SIX YEAR HIGHWAY PLAN FY-2002 THRU FY-2008

DESCRIPTION

GEORGETOWN ROAD FROM I-75 TO

Milepoints: From: 20.249 To: 22.286

LEXINGTON-GEORGETOWN;

ETTER LANE

COUNTY

FAYETTE

FAYETTE

FAYETTE

FAYETTE JESSAMINE

FAYETTE

FAYETTE

JESSAMINE

SCOTT

SCOTT

ITEM NO. & PARENT NO

07 _ 122.00

07 - 122.00

Parent No .:

1996

1996

2000

1996

1996

1996

ROUTE

US-25

LENGTH

4.100

			Milepoints: Milepoints:	From: 20.249 From: 0	To: 22.286 To: 2.032	STP	С	2007		\$10,000,000
			•	AJOR WIDENIN					Total	\$20,026,000
07 . 122.01 Parent No.: 07 . 122.00	US-25	4.100	GEORGI ETTER L	FON-GEORGET ETOWN ROAD F ANE (ADDITION G FOR C PHASE	ROM I-75 TO	FUNDING	PHASE C	GA YEAR 2008	KYTC YEAR	AMOUNT \$10,000,000 \$10,000,000
			Milepoints:	From: 20.249 From: 0 REFINANCD CO	To: 22.286 To: 2.032 NVRSN(O)					\$10,000,000
07 _ 128.03 Parent No.: 07 _ 128.03	US-68	3.400	FR 4800 MAN-O-\ 7-128.04 FUNDING Milepoints:	,	N RD TO CR) (SEE	FUNDING	PHASE	GA YEAR 2002	KYTC YEAR	AMOUNT \$5,000,000 \$5,000,000
			•	AJOR WIDENIN						

				Scope: MA	JOR WIDENIN	G(O)					
2000 1996	07 _ 128.04 Parent No.: 07 _ 128.03	US-68	3.400	FR 4800' S MAN-O-W	SBURG-LEXIN S OF BRANNO 'AR BLVD (98C NAL 'STP' FUN	N RD TO CR)	FUNDING	PHASE C	GA YEAR 2002	KYTC YEAR Total	-
					From: 0 From: 10.201	To: 1.5 To: 12.06					
				Scope: MA	JOR WIDENIN	G(O)					
1998 1998	07 _ 144.00 Parent No.: 07 _ 144.00	US-68	1.400	FROM NE O WAR BO Milepoints:	ARRODSBURG W CIRCLE RO DULEVARD. From: 1.7 & ENVIRONME	AD TO MAN To: 3.11	FUNDING	PHASE D	GA YEAR 2004	KYTC YEAR Total	-
1996 1996	07 - 153.00 Parent No.: 07 - 153.00	KY-1681	.100	AT STEEL WOODFO Milepoints:	NKFORT PIKE ES RUN NEAF RD CO. LINE. From: .038 IDGE REPLAC	R FAYETTE &	FUNDING BRO	PHASE	GA YEAR 2002	KYTC YEAR 2003 Total	-

			Scope: BRIDGE REPLACEMENT(P)					
FAYETTE 2000 1996	07 _ 218.00 Parent No.: 07 _ 996.04	-	LOUDON AVENUE IN LEXINGTON; WIDEN TO 3-LANES FROM OAKHILL DRIVE TO WINCHESTER ROAD. (LFUCG T.I.P.) (LOCAL MATCH) (ALL WORK BY LFUCG)	SLX	PHASE R U C	GA YEAR 2002 2002 2003	KYTC YEAR	AMOUNT \$1,294,000 \$906,000 \$1,164,000
			Milepoints: From: To: Scope: MINOR WIDENING(O)				Total	\$3,364,000
FAYETTE 2000 1996	07 _ 220.00 Parent No.: 07 _ 996.04	-	RICHMOND ROAD MULTIUSE PATH IN LEXINGTON BETWEEN EAGLE CREEK DRIVE AND JACOBSON PARK. (LFUCG T.I.P.) (LOCAL MATCH) (ALL WORK BY LFUCG) Milepoints: From: To: Scope: BIKE/PED FACIL(O)	FUNDING SLX SLX SLX	PHASE R U C	GA YEAR 2002 2002 2003	KYTC YEAR 2003 2003 2004 Total	AMOUNT \$35,000 \$15,000 \$170,000 \$220,000
FAYETTE 2000 1996	07 _ 223.00 Parent No.: 07 _ 996.04	US-421	1.500 LEESTOWN ROAD; WIDEN TO 4 LANES FROM EXISTING 4-LANE NEAR NEW CIRCLE ROAD TO MASTERSON PARK (LFUCG T.I.P.)	SLX SLX	R U	GA YEAR 2002 2002	KYTC YEAR 2004 2004	AMOUNT \$375,000 \$1,000,000
			Milepoints: From: 2.296 To: 3.842 Scope: MAJOR WIDENING(O)	SLX	С	2004	2006 Total	\$8,700,000 \$10,075,000

AMOUNT

AMOUNT

AMOUNT

\$400,000

\$400,000

AMOUNT

\$360,000

\$360,000

\$9,800,000

\$9,800,000

\$4,826,000

\$5,200,000

FUND-SCHEDULING INFORMATION

2004

2005

FUNDING PHASE GA YEAR KYTC YEAR

R

U

STP

STP

Page: 32 21 AUG 2002

COUNTY	IT	EM NO. & PARENT NO	ROUTE	LENGT	DESCRIPTION	FUI	ND-SCHE	EDULING IN	NFORMATION	
FAYETTE	2002 2000	07 . 223.01 Parent No.: 07 . 223.00	US-421	1.500	LEESTOWN ROAD; WIDEN TO 4 LANES FROM EXISTING 4-LANE NEAR NEW CIRCLE ROAD TO MASTERSON PARK (LFUCG T.I.P.) (SUPPLEMENTAL "KYD" FUNDING FOR R PHASE) (02KYD)	FUNDING	PHASE	GA YEAR 2002	KYTC YEAR 2003 Total	AMOUNT \$625,000 \$625,000
					Milepoints: From: 2.296 To: 3.842 Scope: MAJOR WIDENING(O)					
FAYETTE	2000 2000	07 _ 224.10 Parent No.: 07 _ 224.00	-		CLAYS MILL ROAD; WIDEN FROM HARRODSBURG ROAD TO NEW CIRCLE ROAD (SECTION 1) (LFUCG T.I.P.) (LOCAL MATCH) (ALL WORK BY LFUCG) Milepoints: From: To: Scope: MINOR WIDENING(O)	FUNDING SLX SLX	PHASE D R	GA YEAR 2005 2006	KYTC YEAR	AMOUNT \$460,000 \$805,000 \$1,265,000
FAYETTE	2000 2000	07 _ 224.50 Parent No.: 07 _ 224.00			CLAYS MILL ROAD; WIDEN FROM NEW CIRCLE ROAD TO MAN O' WAR BLVD (SECTION 2) (LFUCG T.I.P.) (LOCAL MATCH) (ALL WORK BY LFUCG) Milepoints: From: To: Scope: MINOR WIDENING(O)	FUNDING	PHASE	GA YEAR 2005	KYTC YEAR	AMOUNT \$345,000 \$345,000
FAYETTE	2000 2000	07 . 225.00 Parent No.: 07 . 225.00	KY-1927		LIBERTY ROAD/TODDS ROAD; WIDEN TO 4 LANES FROM 0.2MI S OF ANDOVER FOREST DRIVE/FOREST HILL DRIVE TO I-75 (SECTION 2) (LFUCG T.I.P.)(ALL WORK BY LFUCG) Milepoints: From: 2.45 To: 3.907 Scope: MAJOR WIDENING(O)	FUNDING SLX SLX SLX SLX SLX	PHASE D R U C	GA YEAR 2002 2004 2005 2006	KYTC YEAR	AMOUNT \$200,000 \$1,340,000 \$450,000 \$3,600,000 \$5,590,000
FAYETTE	2000 2000	07 - 226.01 Parent No.: 07 - 226.00	-		CITATION BOULEVARD - PHASE II; FROM SOUTHERN RR TO LEESTOWN ROAD (LFUCG T.I.P.) (LOCAL MATCH) (ALL WORK BY LFUCG) Milepoints: From: To: Scope: NEW ROUTE(O)	FUNDING STP STP STP	PHASE R U C	GA YEAR 2004 2005 2007	KYTC YEAR Total	AMOUNT \$2,600,000 \$320,000 \$7,000,000 \$9,920,000
FAYETTE JESSAMINE	2000 2000	07 _ 227.01 Parent No.: 07 _ 227.01			VARIOUS 'SLX' CONTINUING PROGRAM PROJECTS (RIDESHARE/MOBILITY, AIR QUALITY PLANNING, TRAFFIC SIGNAL) (LFUCG T.I.P.) (LOCAL MATCH) (ALL WORK BY LFUCG) Milepoints: From: To: Milepoints: From: To: Scope: MATCHED FED FUNDS(O)	FUNDING	PHASE	GA YEAR 2002	KYTC YEAR	AMOUNT \$320,000 \$320,000
FAYETTE JESSAMINE	2000 2000	07 _ 227.02 Parent No.: 07 _ 227.02			VARIOUS 'SLX' CONTINUING PROGRAM PROJECTS (RIDESHARE/MOBILITY, AIR QUALITY PLANNING, TRAFFIC SIGNAL) (LFUCG T.I.P.) (LOCAL MATCH)(ALL WORK BY LFUCG) Milepoints: From: To:	FUNDING	PHASE	GA YEAR 2003	KYTC YEAR	AMOUNT \$320,000 \$320,000
FAYETTE JESSAMINE	2000 2000	07 _ 227.03 Parent No.: 07 _ 227.03			Milepoints: From: To: Scope: MATCHED FED FUNDS(O) VARIOUS 'SLX' CONTINUING PROGRAM PROJECTS (RIDESHARE/MOBILITY, AIR QUALITY PLANNING, TRAFFIC SIGNAL) (LFUCG T.I.P.) (LOCAL MATCH) (ALL WORK BY LFUCG) Milepoints: From: To: Milepoints: From: To:	FUNDING	PHASE	GA YEAR 2004	KYTC YEAR Total	AMOUNT \$320,000 \$320,000

Page: 33 21 AUG 2002

COUNTY	ІТ	EM NO. & PARENT NO	ROUTE	LENGTH	DESCRIPTION		FUN	D-SCHE	DULING IN	FORMATION		
FAYETTE JESSAMINE	2000 2000	07 - 227.04 Parent No.: 07 - 227.04		PF (R QI SI M/	ARIOUS 'SLX' CONTINUIN ROGRAM PROJECTS IDESHARE/MOBILITY, AI JALITY PLANNING, TRAF GNAL) (LFUCG T.I.P.) (LC ATCH) (ALL WORK BY LF	R FIC DCAL FUCG)	FUNDING F	PHASE C	GA YEAR 2005	KYTC YEAR Total	AMOUNT \$320,000 \$320,000	
				Mile		o: o: DS(O)						
FAYETTE	2000	07 _ 227.05	-		ARIOUS 'SLX' CONTINUIN ROGRAM PROJECTS	IG	FUNDING F	PHASE	GA YEAR	KYTC YEAR	AMOUNT	
JESSAMINE	2000	Parent No.: 07 _ 227.05		(R Ql Sl	IDESHARE/MOBILITY, AI JALITY PLANNING, TRAF GNAL) (LFUCG T.I.P.) (LC ATCH) (ALL WORK BY LF	FIC	SLX	С	2006	Total	\$320,000 \$320,000	
				Mile		io: io: DS(O)						
FAYETTE	2000 2000	07 _ 228.00 Parent No.: 07 _ 228.00	-	LE W. (LI	RIGHTON RAIL TRAIL IN XINGTON; MAN O' WAR ALNUT HILL-CHILESBUR FUCG T.I.P.) (LOCAL MA' ORK BY LFUCG)	.G RD	FUNDING F SLX SLX SLX	PHASE R U C	GA YEAR 2002 2002 2003	KYTC YEAR	AMOUNT \$120,000 \$50,000 \$580,000	
					points: From: 7 pe: BIKE/PED FACIL(O)	o:				Total	\$750,000	
FAYETTE	2000 2000	07 _ 229.00 Parent No.: 07 _ 229.00	-	LE TC	DUTH ELKHORN TRAIL II XINGTON; NICHOLASVI) GRASSY CREEK ROAD .P.) (LOCAL MATCH)(AL	LE ROAD (LFUCG	FUNDING F SLX SLX	PHASE D R	GA YEAR 2002 2002	KYTC YEAR	AMOUNT \$35,000 \$320,000	
				B) Milep	(LFUCG)	o:	SLX	C	2003	Total	\$200,000 \$555,000	
AYETTE	2000	07 _ 230.00	-		EST HICKMAN TRAIL IN		FUNDING F	PHASE	GA YEAR	KYTC YEAR	AMOUNT	
	2000	Parent No.: 07 - 230.00		RC (LI	XINGTON; BELLEFONTE DUTE TO VETERANS PA FUCG T.I.P.) (LOCAL MA ORK BY LFUCG)	к κ	SLX SLX	R C	2003 2004	Total	\$80,000 \$170,000 \$250,000	
					points: From: 7 pe: BIKE/PED FACIL(O)	o:					\$200,000	
AYETTE	2000	07 _ 231.00			RTERIAL RESTRIPING PF FUCG T.I.P.) (LOCAL MA		FUNDING F				AMOUNT	
IESSAMINE	2000	Parent No.: 07 _ 231.00		W Miler Mile	ORK BY LFÚČG) points: From: 1	ю: ю:	SLX	С	2002	2003 Total	\$26,000 \$26,000	
AYETTE	2000	07 _ 231.01	-		TERIAL RESTRIPING PF		FUNDING F	PHASE	GA YEAR	KYTC YEAR	AMOUNT	
ESSAMINE	2000	Parent No.: 07 _ 231.01		W Miler Mile		io: io:	SLX	С	2003	Total	\$26,000 \$26,000	
AYETTE	2002	07 _ 233.00	-	LE	XINGTON 'ITS' PROJEC	r AS	FUNDING F	PHASE	GA YEAR	KYTC YEAR	AMOUNT	
	2002	Parent No.: 07 - 233.00			ENTIFIED IN FY2002 FEE PROPRIATION BILL. (02		KYD	С	2002	Total	\$937,500	
					points: From: 7 pe: ITS(P)	o:				Total	\$937,500	
AYETTE	2000	07 _ 252.00 Parent No.:	KY-922		X-LANE NEWTOWN PIKE '4 TO I-75.	FROM				KYTC YEAR	AMOUNT	
	2000	07 - 252.00			points: From: 1.023 T be: MINOR WIDENING(0	o: 2.86	NH	D	2005	Total	\$1,000,000 \$1,000,000	

KENTUCKY TRANSPORTATION CABINET SIX YEAR HIGHWAY PLAN FY- 2002 THRU FY- 2008 Page: 34

21 AUG 2002

COUNTY	Ш	EM NO. & PARENT NO	ROUTE	LENGTH	DESCRIPTION	FUND-SCH	EDULING IN	FORMATION	
FAYETTE	1996 1996	07 _ 325.01 Parent No.: 07 _ 325.01	US-25	NEV WAR Milepo	HMOND ROAD; WIDEN FROM W CIRCLE RD. (KY-4) TO MAN-O- R BLVD. pints: From: 9.5 To: 10.788 :: MAJOR WIDENING(O)	FUNDING PHASE SP C	GA YEAR 2003	KYTC YEAR Total	AMOUNT \$5,700,000 \$5,700,000
FAYETTE MADISON	1998 1998	07 _ 357.01 Parent No.: 07 _ 357.01	KY-169	OPE FER Milepo Milepo	ERATION OF VALLEY VIEW RRY AT KY RIVER (98CCR) bints: From: 0 To: .1 bints: From: 12.411 To: 12.511 b: FERRY OPERATION(P)	FUNDING PHASE SP C	GA YEAR 2003	KYTC YEAR	AMOUNT \$125,000 \$125,000
FAYETTE JESSAMINE	1998 1998	07 _ 357.02 Parent No.: 07 _ 357.02	KY-169	FER Milepo Milepo	ERATION OF VALLEY VIEW RRY AT KY RIVER (98CCR) pints: From: 0 To: .1 pints: From: 0 To: .1 p: FERRY OPERATION(P)	FUNDING PHASE SP C	GA YEAR 2004	KYTC YEAR	AMOUNT \$125,000 \$125,000
FAYETTE MADISON	2000 2000	07 _ 357.03 Parent No.: 07 _ 357.03	KY-169	FER Milepo Milepo	ERATION OF VALLEY VIEW RRY AT KY RIVER pints: From: 0 To: .1 pints: From: 12.411 To: 12.511 p: FERRY OPERATION(P)	FUNDING PHASE SP C	GA YEAR 2005	KYTC YEAR	AMOUNT \$125,000 \$125,000
FAYETTE MADISON	2000 2000	07 _ 357.04 Parent No.: 07 _ 357.04	KY-169	FER Milepo Milepo	ERATION OF VALLEY VIEW RRY AT KY RIVER pints: From: 0 To: .1 pints: From: 12.411 To: 12.511 p: FERRY OPERATION(P)	FUNDING PHASE SP C	GA YEAR 2006	KYTC YEAR Total	AMOUNT \$125,000 \$125,000
FAYETTE	2000 2000	07 _ 487.11 Parent No.: 07 _ 487.11	-	(LO0 Milepo	: PUBLIC TRANSIT (LFUCG T.I.P.) CAL MATCH) pints: From: To: pintChED FED FUNDS(O)	FUNDING PHASE	GA YEAR 2002	KYTC YEAR	AMOUNT \$210,000 \$210,000
FAYETTE	2000 2000	07 _ 487.12 Parent No.: 07 _ 487.12	-	(LOC Milepo	: PUBLIC TRANSIT (LFUCG T.I.P.) CAL MATCH) pints: From: To: pintCHED FED FUNDS(O)	FUNDING PHASE SLX C	GA YEAR 2003	KYTC YEAR	AMOUNT \$60,000 \$60,000
FAYETTE	2000 2000	07 - 590.00 Parent No.: 07 - 590.00	KY-1927	CAE REC ANE HILL GRA LAN LFU 2)	ERTY ROAD/TODDS ROAD DENTOWN BYPASS: CONSTRUCT FROM 0.2 MI S OF DOVER FOREST DRIVE/FOREST L DRIVE TO 0.1 MI S OF AFTONS MILL IE.(98KYDN)(TO BE LET BY ICG)(SEE 7-225.00 FOR SECTION	FUNDING PHASE HPP R HPP U HPP C	GA YEAR 2002 2002 2003	KYTC YEAR 2003 2003 Total	AMOUNT \$580,000 \$64,000 \$7,500,000 \$8,144,000
FAYETTE	2000 2000	07 _ 593.00 Parent No.: 07 _ 593.00		Scope NEV WES LIMI (98M Milepo	ints: From: 1 To: 2.45 :: RECONSTRUCTION(O) VTOWN PIKE EXTENSION FROM ST MAIN ST. TO SOUTH ESTONE STREET IN LEXINGTON. (YDN)(TO BE LET BY LFUCG) oints: From: To: :: NEW ROUTE(O)	FUNDING PHASE HPP R	GA YEAR 2003	KYTC YEAR Total	AMOUNT \$5,900,000 \$5,900,000
FAYETTE	2000 2000	07 _ 593.01 Parent No.: 07 _ 593.00	-	WES LIMI (STF LFU Milepo	WTOWN PIKE EXTENSION FROM ST MAIN ST. TO SOUTH ESTONE STREET IN LEXINGTON. P SHARE) (TO BE LET BY ICG) pints: From: To: b: NEW ROUTE(O)	FUNDING PHASE STP R STP U STP C	GA YEAR 2004 2006 2007	KYTC YEAR	AMOUNT \$6,100,000 \$5,400,000 \$4,000,000 \$15,500,000

Page: 35 21 AUG 2002

COUNTY	IT	EM NO. & PARENT NO	ROUTE	LENGTH	DESCRIPTION	FUND-SCHEDULING INFORMATION	
FAYETTE	2002 2000	07 _ 593.02 Parent No.: 07 _ 593.01	-		NEWTOWN PIKE EXTENSION FROM WEST MAIN ST. TO SOUTH LIMESTONE STREET IN LEXINGTON. (ADDITIONAL "STP" FUNDING FOR C PHASE)	FUNDING PHASE GA YEAR KYTC YEAR STP C 2008 Total	AMOUNT \$8,000,000 \$8,000,000
					filepoints: From: To: Scope: PREFINANCD CONVRSN(O)		
FAYETTE	2000 1996	07 _ 912.00 Parent No.: 99 _ 206.20	KY-1681		INTERSECTION OF KY1681 & ALEXANDRIA DRIVE AT WUB OF LEXINGTON; CONSTRUCT LEFT TURN LANES AND IMPROVE SIGHT DISTANCE (2000BOP) filepoints: From: 4.5 To: 4.7 Scope: SAFETY-HAZARD ELIM(P)	FUNDING PHASE GA YEAR KYTC YEAR HES R 2003 HES U 2003 HES C 2004 Total	AMOUNT \$230,000 \$80,000 \$540,000 \$850,000
FAYETTE JESSAMINE	1998 1998	07 . 996.08 Parent No.: 07 . 996.08	-	N	DEDICATED FEDERAL-AID STP FUNDS EARMARKED FOR LEXINGTON URBANIZED AREA AND SUBJECT TO MPO CONTROL Nilepoints: From: To: Nilepoints: From: To: Scope: MATCHED FED FUNDS(O)	FUNDING PHASE GA YEAR KYTC YEAR SLX C 2004 Total	AMOUNT \$500,000 \$500,000
FAYETTE IESSAMINE	2000 2000	07 _ 996.10 Parent No.: 07 _ 996.10	-	Ν	DEDICATED FEDERAL-AID STP FUNDS EARMARKED FOR LEXINGTON URBANIZED AREA AND SUBJECT TO MPO CONTROL tilepoints: From: To: dilepoints: From: To: Scope: MATCHED FED FUNDS(O)	FUNDING PHASE GA YEAR KYTC YEAR SLX C 2006 Total	AMOUNT \$500,000 \$500,000
-AYETTE JESSAMINE	2002 2002	07 _ 996.11 Parent No.: 07 _ 996.11	-	Ν	DEDICATED FEDERAL-AID STP FUNDS EARMARKED FOR LEXINGTON URBANIZED AREA AND SUBJECT TO MPO CONTROL filepoints: From: To: filepoints: From: To: Scope: MATCHED FED FUNDS(O)	FUNDING PHASE GA YEAR KYTC YEAR SLX C 2007 Total	AMOUNT \$4,500,000 \$4,500,000
AYETTE IESSAMINE	2002 2002	07 _ 996.12 Parent No.: 07 _ 996.12	-	N	DEDICATED FEDERAL-AID STP FUNDS EARMARKED FOR LEXINGTON URBANIZED AREA AND SUBJECT TO MPO CONTROL filepoints: From: To: filepoints: From: To: Scope: MATCHED FED FUNDS(O)	FUNDING PHASE GA YEAR KYTC YEAR SLX C 2008 Total	AMOUNT \$4,500,000 \$4,500,000
FAYETTE	1996 1996	07 . 1069.00 Parent No.: 07 . 1069.00	US-421		W. MAIN-LEESTOWN BR & APPRS OVER CNO & TP RAILROAD .25 E OF KY-1723 filepoints: From: .6 To: .7 Scope: BRIDGE REPLACEMENT(P)	FUNDING PHASE GA YEAR KYTC YEAR BRO C 2003 2004 Total	AMOUNT \$6,500,000 \$6,500,000
AYETTE	1996 1996	07 . 1088.00 Parent No.: 07 . 1088.00	KY-1970		BRYAN STATION; BRIDGE AND APPRS AT BRANCH OF N ELKHORN .80 SW OF JCT. KY-1973 (B50) filepoints: From: 1.91 To: 2.01 Scope: BRIDGE REPLACEMENT(P)	FUNDING PHASE GA YEAR KYTC YEAR BRX R 2002 BRX U 2002 BRX C 2003 Total	AMOUNT \$165,000 \$335,000 \$350,000 \$850,000
FAYETTE CLARK	2002 2002	07 _ 1111.00 Parent No.: 07 _ 1111.00	CR-1122	Ν	REPLACE BRIDGE OVER BOONE CREEK (C10) @ THE CLARK COUNTY LINE. (SR=16.2) tilepoints: From: To: tilepoints: From: To: Scope: BRIDGE REPLACEMENT(P)	FUNDING PHASE GA YEAR KYTC YEAR BRX D 2005 BRX R 2007 BRX U 2007 BRX C 2008 Total	AMOUNT \$125,000 \$250,000 \$100,000 \$700,000 \$1,175,000

Page: 36 21 AUG 2002

COUNTY	IT	EM NO. & PARENT NO	ROUTE	LENGT	TH DESCRIPTION	FUND-SC	HEDULING IN	FORMATION	
AYETTE	1998	07 _ 5004.00	US-421	.100	CORRECT ROCKFALL HAZARD @ MP 7.1 TO 7.2	FUNDING PHAS	E GA YEAR	KYTC YEAR	AMOUNT
	1998	Parent No.: 07 _ 5004.00			Milepoints: From: 7.1 To: 7.2	SP U	2003		\$10,000
	1550	07 - 0004.00			Scope: ROCKFALL MITIGTN(P)	SP C	2006	Tetal	\$750,000
								Total	\$760,000
LEMING	1996	09 _ 174.00	KY-11	5.600	I-64 TO FLEMINGSBURG;	FUNDING PHAS	E GA YEAR	KYTC YEAR	AMOUNT
	1996	Parent No.: 09 - 174.00			RECONSTRUCT KY-11 FR 2.6 N OF SHERBURNE AT END OF NEW	STP C	2003		\$16,500,000
	1990	09 - 174.00			CONSTRUCTION TO 2.0 N OF TILTON			Total	\$16,500,000
					Milepoints: From: 2 To: 7.6				
					Scope: RECONSTRUCTION(O)				
LEMING	1998	09 _ 174.50	KY-11	3.000	I-64 TO FLEMINGSBURG;	FUNDING PHAS	E GA YEAR	KYTC YEAR	AMOUNT
		Parent No.:			RECONSTRUCT KY-11 FROM 2.0 MILES N OF TILTON TO	STP C	2004		\$8,100,000
	1998	09 _ 174.50			FLEMINGSBURG BYPASS (98CCR)			Total	\$8,100,000
					Milepoints: From: 7.6 To: 10.6				
					Scope: RECONSTRUCTION(O)				
FLEMING	2000	09 - 177.00	-		EXTEND MT. TABOR ROAD TO OLD US-68 TO CREATE AN	FUNDING PHAS	E GA YEAR	KYTC YEAR	AMOUNT
	2000	Parent No.: 09 - 177.00			IMPOUNDMENT OF ELK CREEK.	SP C	2002		\$4,000,000
	2000				THESE FUNDS TO BE MATCHED 50/50 BY FEDERAL DOLLARS TO			Total	\$4,000,000
					COMPLETELY FUND THE CONSTRUCTION OF THE DAM.				
					(00CCR)				
					Milepoints: From: To:				
					Scope: NEW ROUTE(O)				
LEMING	2000	09 _ 179.00	-	1.500	EXTEND THE FLEMINGBURG	FUNDING PHAS	E GA YEAR	KYTC YEAR	AMOUNT
	2000	Parent No.: 09 - 179.00			BYPASS TO THE TOLLESBORO-MT. CARMEL ROAD (KY-57). (00CCR)	SP R	2005		\$1,000,000
	2000	05 - 179.00			Milepoints: From: To:	SP U SP C	2005 2006		\$200,000 \$4,500,000
					Scope: NEW ROUTE(O)		2000	Total	\$5,700,000
									<i>QQ,1 OQ,000</i>
LEMING	2000	09 _ 181.00	KY-32	.800	IMPROVE KY-32 FROM THE FLEMINGSBURG BYPASS TO 500	FUNDING PHAS	E GA YEAR	KYTC YEAR	AMOUNT
	2000	Parent No.: 09 - 181.00			FEET PAST THE FLEMING COUNTY	SP R	2002		\$150,000
	2000				HIGH SCHOOL. Milepoints: From: 9.852 To: 10.615	SP U SP C	2002 2003		\$150,000 \$1,750,000
					Milepoints: From: 9.852 To: 10.615 Scope: SAFETY(P)			Total	\$2,050,000
									. ,,
LEMING	2000	09 _ 1042.00	KY-111	.100	REPLACE BRIDGE & APPROACHES AT LOCUST BRANCH .35MI S KY-			KYTC YEAR	AMOUNT
	2000	Parent No.: 09 - 1042.00			1515 (B19).	BRO R	2002		\$50,000
					Milepoints: From: 6.863 To: 6.963	BRO U BRO C	2002 2003		\$100,000 \$700,000
					Scope: BRIDGE REPLACEMENT(P)		2000	Total	\$850,000
LEMING	2000	09 _ 1043.00	KY-111	.100	REPLACE BRIDGE & APPROACHES AT HILLSBORO CREEK .55MI N KY-	FUNDING PHAS		KYTC YEAR	AMOUNT
	2000	Parent No.: 09 - 1043.00			158 (B20)	BRO R BRO U	2002 2002		\$50,000 \$50,000
					Milepoints: From: 6.178 To: 6.278	BRO U BRO C	2002		\$50,000 \$630,000
					Scope: BRIDGE REPLACEMENT(P)			Total	\$730,000
			00.000						
LEMING	2000	09 _ 1044.00 Parent No.:	CR-1106	.100	REPLACE BRIDGE & APPROACHES AT FOX CREEK 0.5MI E KY-32 (C18)	FUNDING PHAS		KYTC YEAR	AMOUNT
	2000	09 _ 1044.00			Milepoints: From: To:	BRZ R BRZ U	2003 2003		\$80,000 \$40,000
					Scope: BRIDGE REPLACEMENT(P)	BRZ C	2003		\$400,000
								Total	\$520,000

Page: 37 21 AUG 2002

COUNTY	IT	EM NO. & PARENT NO	ROUTE	LENGT	H DESCRIPTION	FUND-SCH	EDULING IN	FORMATION	
FLEMING	2002	09 _ 1055.00	KY-3302	.100	REPLACE BRIDGE OVER FOX RUN	FUNDING PHASE	GA YEAR	KYTC YEAR	AMOUNT
		Parent No .:			CREEK (B82) 0.1MI NE JCT. CR-5111.	BRX D	2005		\$100,000
	2002	09 _ 1055.00			(SR=35.4)	BRX R	2007		\$115,000
					Milepoints: From: 3.52 To: 3.62	BRX U	2007		\$100,000
					Scope: BRIDGE REPLACEMENT(P)	BRX C	2007		\$350,000
							2000	Tetal	
								Total	\$665,000
LEMING	2002	09 _ 8101.00	KY-11		FEASIBILITY STUDY TO REPLACE	FUNDING PHASE	GA YEAR	KYTC YEAR	AMOUNT
		Parent No.:			THE SHERBURNE BRIDGE. (02CCN)	SP P	2003		\$50,000
	2002	09 - 8101.00			Milepoints: From: 0 To: .1			Total	¢50.000
					Scope: FEASIBILITY STUDY(O)			- Otal	\$50,000
LOYD	2000	12 _ 101.00	KY-114	2.200	4-LANE KY-114 FROM THE WEST	FUNDING PHASE	GA YEAR	KYTC YEAR	AMOUNT
		Parent No.:			END OF RICHARDSON CREEK TO	NH D	2004		\$1,400,000
	2000	12 - 101.00			0.7 MILE WEST OF KY-404.	NH R	2007		\$1,000,000
					Milepoints: From: 7.33 To: 8.78	NH U	2007		\$1,000,000
					Scope: MAJOR WIDENING(O)	0	2001	Total	\$3,400,000
									φ3,400,000
LOYD	1998	12 _ 282.00	KY-122	.800	KY-80 - HI HAT ROAD; RELOCATE	FUNDING PHASE	GA YEAR	KYTC YEAR	AMOUNT
		Parent No.:			KY-122 AT MEADE HILL	SP C	2003	2004	\$6,300,000
	1998	12 - 282.00			Milepoints: From: 27 To: 27.8			Total	\$6,300,000
					Scope: RELOCATION(O)				
LOYD	1996	12 _ 293.00	KY-1428	.700	RECONSTRUCT KY-1428 FR LEVISA	FUNDING PHASE	GA YEAR	KYTC YEAR	AMOUNT
		Parent No .:			FORK BRIDGE TO OLD US-23 NEAR PRESTONSBURG HIGH (3-LANE	STP C	2002		\$2,800,000
	1996	12 - 293.00			PROJECT)			Total	\$2,800,000
					Milepoints: From: 16.091 To: 16.802				φ 2,000,000
					Scope: RECONSTRUCTION(O)				
LOYD	1996	12 _ 301.00	KY-979	2.400	MINNIE-HAROLD CONNECTOR;	FUNDING PHASE	GA YEAR	KYTC YEAR	AMOUNT
LOID	1990	Parent No.:			RECONSTRUCT ALONG KY-979	SP C	2003		\$37,144,000
	1996	12 - 301.00			FROM MOUTH OF TACKETT BRANCH TO HAROLD, WITH A			Total	\$37,144,000
					CONNECTOR TO KY 979 (SECTION			1 otal	\$37,144,000
					3)				
					Milepoints: From: 14.983 To: 18.688 Scope: RECONSTRUCTION(O)				
FLOYD	1998	12 _ 301.10	KY-680	3.800	MINNIE-HAROLD CONNECTOR; FROM KY122 AT MINNIE TO LITTLE	FUNDING PHASE	GA YEAR	KYTC YEAR	AMOUNT
		Parent No.:			MUD CREEK ROAD (SECTION 1)	SP R	2002	2003	\$9,000,000
	1996	12 - 301.00			(98CCR)(00CCR)	SP U	2002	2003	\$1,380,000
					Milepoints: From: To:	SP C	2005		\$23,500,000
					Scope: NEW ROUTE(O)			Total	\$33,880,000
					, , , , , , , , , , , , , , , , , , , ,				φ00,000,000
LOYD	1998	12 _ 301.20	KY-680	2.800	MINNIE-HAROLD CONNECTOR;	FUNDING PHASE	GA YEAR	KYTC YEAR	AMOUNT
		Parent No.:			FROM LITTLE MUD CREEK ROAD TO MOUTH OF TACKETT CREEK	SP R	2003		\$2,500,000
	1996	12 _ 301.00			(ALT. 3B, SECTION 2)	SP U	2005		\$500,000
					Milepoints: From: To:	SP C	2006		\$23,900,000
					Scope: NEW ROUTE(O)			Total	\$26,900,000
LOYD	1998	12 _ 328.00	-	1.000	CONSTRUCT ACCESS ROAD FROM KY-302 TO DEVELOPMENT SITE	FUNDING PHASE		KYTC YEAR	AMOUNT
		Parent No.:			NEAR JENNY WILEY STATE PARK.	SP C	2003	2004	\$11,255,000
	1998	12 - 328.00			Milepoints: From: To:			Total	\$11,255,000
					Scope: NEW ROUTE(O)				. ,
			CP 4005	400			04.)/545		
LOYD	1996	12 _ 1060.00	CR-1265	.100	NEW BRIDGES ROAD; BRIDGE AND APPROACHES AT RIGHT FORK	FUNDING PHASE		KYTC YEAR	AMOUNT
	1006	Parent No.:			BEAVER CREEK 0.5 S OF KY-7 (C21)		2002		\$60,000
	1996	12 - 1060.00			Milepoints: From: To:	BRZ U	2002		\$200,000
					Scope: BRIDGE REPLACEMENT(P)	BRZ C	2003		\$400,000

Page: 38 21 AUG 2002

COUNTY	IT	EM NO. & PARENT NO	ROUTE	LENGT	H DESCRIPTION	FUND-SCH	EDULING INFORMATION	
LOYD	2000	12 _ 1067.00	CR-1277	.100	REPLACE BOSCO BRIDGE &	FUNDING PHASE	GA YEAR KYTC YEAR	AMOUNT
		Parent No .:			APPROACHES AT RIGHT FORK BEAVER CREEK 0.3MI W KY-550	BRZ R	2004	\$75,000
	2000	12 _ 1067.00			(C23).	BRZ U	2004	\$75,000
					Milepoints: From: To:	BRZ C	2006	\$750,000
					Scope: BRIDGE REPLACEMENT(P)		Total	\$900,000
FLOYD	2002	12 _ 1069.00	KY-1101	.100	REPLACE BRIDGE OVER LEFT FORM	FUNDING PHASE	GA YEAR KYTC YEAR	AMOUNT
	2002	Parent No.:			BEAVER CREEK (B126) 500 FEET	BRX D	2005	\$150,000
	2002	12 _ 1069.00			EAST OF KY-122 AT DRIFT. (SR=30.6)	BRX R	2007	\$200,000
					Milepoints: From: .9 To: 1	BRX U	2007	\$175,000
					Scope: BRIDGE REPLACEMENT(P)	BRX C	2008	\$800,000
							Total	\$1,325,000
		10 1071 00	KY-1428	.100	REPLACE BRIDGE OVER COW	FUNDING PHASE		AMOUNT
FLOYD	2002	12 _ 1071.00 Parent No.:	K1-1420	.100	CREEK (B03) 0.02MI S JCT. KY-194.	L		AMOUNT
	2002	12 - 1071.00			(SR=35.1)	BRX D	2004	\$125,000 \$125,000
					Milepoints: From: 8.7 To: 8.8	BRX R BRX U	2006 2006	\$125,000 \$100,000
					Scope: BRIDGE REPLACEMENT(P)	BRX C	2008	\$850,000
							Total	
							ı ola	\$1,200,000
LOYD	2002	12 _ 1074.00	CR-1962	.100	REPLACE BRIDGE OVER RIGHT	FUNDING PHASE	GA YEAR KYTC YEAR	AMOUNT
		Parent No.:			FORK BEAVER CREEK (C59) 300' WEST JCT. KY-7. (SR=16.8)	BRX D	2005	\$175,000
	2002	12 _ 1074.00			· · · · · · · · · · · · · · · · · · ·	BRX R	2007	\$300,000
					Milepoints: From: To: Scope: BRIDGE REPLACEMENT(P)	BRX U	2007	\$150,000
					Scope. BRIDGE REFLACEMENT(F)	BRX C	2008	\$800,000
							Total	\$1,425,000
FLOYD	1998	12 _ 5004.00	KY-80	.150	CORRECT ROCKFALL HAZARD @	FUNDING PHASE	GA YEAR KYTC YEAR	AMOUNT
LOID	1990	Parent No.:			MP 12.75 TO 12.9 WB	SP C	2003	
	1998	12 _ 5004.00			Milepoints: From: 12.75 To: 12.9	SP C		\$1,000,000
					Scope: ROCKFALL MITIGTN(P)		Total	\$1,000,000
LOYD	1998	12 _ 5007.00	KY-80	.150	CORRECT ROCKFALL HAZARD @	FUNDING PHASE	GA YEAR KYTC YEAR	AMOUNT
		Parent No.:			MP 8.7 TO 8.85 (BOTH SIDES)	SP D	2006	\$210.000
	1998	12 _ 5007.00			Milepoints: From: 8.7 To: 8.85		Total	• • • • • •
					Scope: ROCKFALL MITIGTN(P)		TOTAL	\$210,000
LOYD	2002	12 _ 8100.00	KY-122	.100	CURVE REVISION TO INCLUDE	FUNDING PHASE	GA YEAR KYTC YEAR	AMOUNT
		Parent No.:			IMPROVED SIGHT DISTANCE AND A LEFT TURN LANE ON KY-122 AT THE		2004	\$400,000
	2002	12 - 8100.00			KY-680 INTERSECTION IN	SP R	2005	\$450,000
					MCDOWELL. (02CCN)	SP U	2005	\$250,000
					Milepoints: From: 18.751 To: 18.851	SP C	2006	\$1,850,000
					Scope: SAFETY(P)		Total	\$2,950,000
			118.60	4 400				
RANKLIN	1998	05 _ 97.50	US-60	1.400	WIDEN US60 FROM END OF TRUCK CLIMBING LANE JUST WEST OF			AMOUNT
	1998	Parent No.: 05 - 97.50			SOUTH BENSON CREEK BRIDGE	STP R	2004	\$2,500,000
					(B97) TO VICKY WAY.	STP U STP C	2005 2007	\$1,800,000 \$6,000,000
					Milepoints: From: 2.5 To: 3.913 Scope: MAJOR WIDENING(O)		2007 Total	
							ı Jidi	\$10,300,000
RANKLIN	2000	05 _ 121.00	-		HIGHWAY FUNDS SET ASIDE AS	FUNDING PHASE	GA YEAR KYTC YEAR	AMOUNT
		Parent No .:			THE TRANSPORTATION CABINET'S SHARE OF THE CITY OF	SP C	2002	\$3,000,000
	2000	05 - 121.00			FRANKFORT'S PROPOSAL TO		Total	\$3,000,000
					IMPROVE HIGHWAY DRAINAGE IN THE VICINITY OF HOLMES STREET.			,.,,,
					(CITY/FINANCE CABINET			
					AGREEMENT)			
					Milepoints: From: To:			
					AGREEMENT)			

Page: 39 21 AUG 2002

COUNTY	IT	EM NO. & PARENT NO	ROUTE	LENGT	H DESCRIPTION	FUND-	SCHEDULING	G INFORMATION	
FRANKLIN FRANKLIN	1996	05 _ 305.01 Parent No.:	US-421	2.300	FRANKFORT-LEXINGTON US 421, LEESTOWN ROAD; WIDEN TO 5- LANES FR WEST OF US-60 TO 1600'	STP	R 2003		AMOUNT \$2,800,000
	1996	05 _ 305.01			EAST OF CHENAULT INDUSTRIAL ROAD. (SECTION 1) Milepoints: From: 1.283 To: 3.072	STP STP	U 2003 C 2005	5	\$1,000,000 \$6,600,000
					Milepoints: From: 4.787 To: 5.287 Scope: MAJOR WIDENING(O)			Total	\$10,400,000
FRANKLIN	2000	05 _ 305.02	US-421	1.000	FRANKFORT-LEXINGTON	FUNDING PH	HASE GA YEA	AR KYTC YEAR	AMOUNT
	1996	Parent No.: 05 - 305.01			LEESTOWN RD; WIDEN FROM 1600' EAST OF CHENAULT INDUSTRIAL ROAD TO 1200' EAST OF DUCKERS STATION ROAD. (SECTION 2)	STP	D 2006	5 Total	\$500,000 \$500,000
					Milepoints: From: .251 To: 1.283 Scope: MAJOR WIDENING(O)				
FRANKLIN	2000	05 _ 316.00	KY-420		ROAD CONSTRUCTION COSTS ASSOCIATED WITH THE NEW STATE		HASE GA YEA	AR KYTC YEAR	AMOUNT
	2000	Parent No.: 05 - 316.00			OFFICE BUILDING TO BE CONSTRUCTED ALONG MERO STREET IN FRANKFORT. (02CCR)	SP	C 2003	3 Total	\$1,000,000 \$1,000,000
					Milepoints: From: 4.5 To: 4.6 Scope: RECONSTRUCTION(O)				
FRANKLIN	2000	05 _ 372.01	US-460	1.700	FRANKFORT-GEORGETOWN; WIDEN US-460 FROM END OF 4-	FUNDING PH	ASE GA YE	AR KYTC YEAR	AMOUNT
	1996	Parent No.: 05 - 372.00			LANE AT FRANKFORT TO REDDING ROAD.	STP STP	R 2006 U 2007		\$4,500,000 \$1,500,000
					Milepoints: From: 1.29 To: 2.987 Scope: MAJOR WIDENING(O)	STP	C 2008	Total	\$5,000,000 \$11,000,000
FRANKLIN	2000	05 _ 963.00	KY-151	.400	CORRECT SIGHT DISTANCE ISSUES	FUNDING PH	HASE GA YEA	AR KYTC YEAR	AMOUNT
	1996	Parent No.: 99 - 206.20			ON KY-151 S OF I-64, IMPROVE SAFETY AND OPERATION OF I- 64/KY-151 I-CHNG AND WIDEN KY- 151 TO ACCOMODATE LEFT TURN	HES HES	R 2002 U 2002	2003	\$70,000 \$10,000
					LANES. (2000BOP) Milepoints: From: 1.8 To: 2.2	HES	C 2004	Total	\$1,000,000 \$1,080,000
FRANKLIN	2002	05 _ 1034.00	KY-12	.100	Scope: SAFETY-HAZARD ELIM(P) REPLACE BRIDGE OVER FLAT		ASE GA YE	AR KYTC YEAR	AMOUNT
	2002	Parent No.: 05 - 1034.00			CREEK (B40) 6.2MI NE OF JCT. US- 421. (SR=35.5)	BRX BRX	R 2006 U 2006		\$100,000 \$75,000
					Milepoints: From: 9.6 To: 9.7 Scope: BRIDGE REPLACEMENT(P)	BRX	C 2007	,	\$350,000
								Total	\$525,000
FRANKLIN	2002	05 _ 1037.00 Parent No.:	KY-12	.100	REPLACE BRIDGE OVER TRIBUTARY OF FLAT CREEK (B79) 4.6MI NE OF JCT. US-421. (SR=20.6)	FUNDING PH BRX	ASE GA YEA		AMOUNT \$100,000
	2002	05 - 1037.00			4.600 NE OF 3C1: 03-421: (3K=20.6) Milepoints: From: 8.16 To: 8.26	BRX	U 2006	3	\$75,000
					Scope: BRIDGE REPLACEMENT(P)	BRX	C 2007	Total	\$350,000 \$525,000
FRANKLIN	2002	05 _ 1039.00	CR-1316	.100	REPLACE BRIDGE OVER STONY CREEK (C26) 0.01MI N OF JCT. CR-	FUNDING PH	HASE GA YEA	AR KYTC YEAR	AMOUNT
	2002	Parent No.: 05 - 1039.00			5315. (SR=9.1)	BRZ	D 2005		\$75,000 \$100,000
					Milepoints: From: To: Scope: BRIDGE REPLACEMENT(P)	BRZ BRZ	R 2007 U 2007		\$100,000 \$75,000
					Supe. DRIDGE REFLACEMENT(P)	BRZ	C 2008		\$300,000
								Total	\$550,000
FRANKLIN	2000	05 _ 2028.00 Parent No.:	I-64	5.400	THIN OVERLAY FROM KY-151 (MP 47.7) TO US-127 (MP 53.1).	L	ASE GA YEA		AMOUNT
	2000	05 _ 2028.00			Milepoints: From: 47.7 To: 53.1	IM IM	D 2004 C 2006		\$150,000 \$5,400,000
					Scope: PAVEMENT REHAB-INT(P)			Total	\$5,550,000

Page: 40 21 AUG 2002

COUNTY	IT	EM NO. & PARENT NO	ROUTE	LENGT	TH DESCRIPTION	FUND-SCHEDULING INFORMATION	
FRANKLIN	1998 1998	05 _ 5007.00 Parent No.: 05 _ 5007.00	KY-1900	.200	CORRECT ROCKFALL HAZARD @ MP 5.7 TO 5.9 Milepoints: From: 5.7 To: 5.9 Scope: ROCKFALL MITIGTN(P)	FUNDING PHASE GA YEAR KYTC YEAR AMOUNT SP R 2002 2003 \$5,000 SP C 2005 \$650,000 Total \$655,000 \$655,000)
FRANKLIN	2002 2002	05 _ 8101.00 Parent No.: 05 _ 8101.00	1-64		CONSTRUCTION OF RETENTION/DETENTION BASIN ON I-64 MP 58 ASSOCIATED WITH FLOODING DUE TO ROAD CONSTRUCTION. (02CCN) Milepoints: From: 58 To: 58.1 Scope: DRAINAGE IMPROVE(P)	FUNDING PHASE GA YEAR KYTC YEAR AMOUNT IM C 2003 \$250,000 Total \$250,000	
FRANKLIN	2002 2002	05 _ 8104.00 Parent No.: 05 _ 8104.00	US-421		CONSTRUCTION OF RETENTION/DETENTION BASIN ON US-421 MP 2 SOUTH SIDE ASSOCIATED WITH FLOODING DUE TO ROAD CONSTRUCTION. (02CCN)	FUNDING PHASE GA YEAR KYTC YEAR AMOUNT STP C 2003 \$500,000 Total \$500,000	
FRANKLIN	2002 2002	05 _ 8108.00 Parent No.: 05 _ 8108.00	KY-1681		Milepoints: From: 2 To: 2.1 Scope: DRAINAGE IMPROVE(P) WIDEN MILLVILLE/DUNCAN ROAD IN THE VICINITY OF THE FRANKLIN INDUSTRIAL PARK. (02CCN) Milepoints: From: .6 To: .9 Scope: MINOR WIDENING(O)	FUNDING PHASE GA YEAR KYTC YEAR AMOUNT SP C 2003 2004 \$800,000 Total \$800,000	
FRANKLIN	2002 2002	05 _ 8109.00 Parent No.: 05 _ 8109.00	US-421	4.400	SCOPING STUDY TO WIDEN US-421 FROM TOP OF BALD KNOB HILL TO ST. JOHNS ROAD. (02CCN) Milepoints: From: 6.7 To: 11.132 Scope: SCOPING STUDY(O)	FUNDING PHASE GA YEAR KYTC YEAR AMOUNT SP P 2004 \$250,000 Total \$250,000	
FULTON	1998 1998	01 _ 320.01 Parent No.: 01 _ 320.01	KY-1354	.100	OPERATION OF HICKMAN FERRY AT MISSISSIPPI RIVER (98CCR) Milepoints: From: 0 To: .1 Scope: FERRY OPERATION(P)	FUNDING PHASE GA YEAR KYTC YEAR AMOUNT SP C 2003 \$125,000 Total \$125,000	
FULTON	1998 1998	01 _ 320.02 Parent No.: 01 _ 320.02	KY-1354	.100	OPERATION OF HICKMAN FERRY AT MISSISSIPPI RIVER (98CCR) Milepoints: From: 0 To: .1 Scope: FERRY OPERATION(P)	FUNDING PHASE GA YEAR KYTC YEAR AMOUNT SP C 2004 \$125,000 Total \$125,000 \$125,000	
FULTON	2000 2000	01 _ 320.03 Parent No.: 01 _ 320.03	KY-1354	.100	OPERATION OF HICKMAN FERRY AT MISSISSIPPI RIVER Milepoints: From: 0 To: .1 Scope: FERRY OPERATION(P)	FUNDING PHASE GA YEAR KYTC YEAR AMOUNT SP C 2005 \$125,000 Total \$125,000	
FULTON	2000 2000	01 _ 320.04 Parent No.: 01 _ 320.04	KY-1354	.100	OPERATION OF HICKMAN FERRY AT MISSISSIPPI RIVER Milepoints: From: 0 To: .1 Scope: FERRY OPERATION(P)	FUNDING PHASE GA YEAR KYTC YEAR AMOUNT SP C 2006 \$125,000 Total \$125,000	
FULTON	1996 1996	01 _ 1118.00 Parent No.: 01 _ 1118.00	US-45	.100	FULTON-MAYFIELD BR & APPRS AT HARRIS FORK .20 E OF US-45B (B17 Milepoints: From: 1.806 To: 1.906 Scope: BRIDGE REPLACEMENT(P)	FUNDING PHASE GA YEAR KYTC YEAR AMOUNT BRO C 2002 \$425,000 Total \$425,000	
GALLATIN	1996 1996	06 - 202.00 Parent No.: 06 - 202.00	US-42	3.500	RECONSTRUCT US-42 ALONG THE OHIO RIVER TO CORRECT LANDSLIDE PROBLEMS BETWEEN MARKLAND DAM AND CRAIGS CREEK. Milepoints: From: 3.325 To: 4.636 Scope: LANDSLIDE REPAIR(P)	FUNDING PHASE GA YEAR KYTC YEAR AMOUNT SP R 2003 \$2,000,000 SP U 2003 \$400,000 SP C 2005 \$12,700,000 Total \$15,100,000 \$15,100,000)

Page: 41 21 AUG 2002

COUNTY	ІТ	EM NO. & PARENT NO	ROUTE	LENGT	H DESCRIPTION	FUND-SCHEDULING INFORMATION
GALLATIN	1998 1996	06 . 333.02 Parent No.: 06 . 333.00	-	4.500	NEW ROUTE FROM I-71 TO US-42; FROM 1.5MI N OF I-71, N TO US-42 @ MARKLAND DAM ("SP FUNDS" FOR DESIGN, R/W & UTIL. PHASE) Milepoints: From: To: Scope: NEW ROUTE(O)	FUNDING PHASE GA YEAR KYTC YEAR AMOUNT STP C 2004 \$10,000,000 Total \$10,000,000
GALLATIN	2000 1996	06 . 333.03 Parent No.: 06 . 333.00	I-71	2.300	RECONSTRUCT KY35/I-71 INTERCHANGE AND 6-LANE I-71 BETWEEN THE NEW I-CHNG AND 0.432MI N OF THE KY-35 I-CHNG. (2000BOP) Milepoints: From: 54.8 To: 57.105 Scope: I-CHANGE RECONST(O)	FUNDING PHASE GA YEAR KYTC YEAR AMOUNT NH U 2002 \$60,000 NH C 2002 \$27,200,000 Total \$27,260,000 \$27,260,000
GALLATIN	2000 1998	06 _ 333.05 Parent No.: 06 _ 333.02	-	4.500	NEW ROUTE FROM I-71 TO US-42; FROM 1.5MI N OF I-71, N TO US-42 @ MARKLAND DAM (ADDITIONAL FUNDING FOR C PHASE) Milepoints: From: To: Scope: PREFINANCD CONVRSN(O)	FUNDING PHASE GA YEAR KYTC YEAR AMOUNT STP C 2005 \$10,000,000 Total \$10,000,000
GALLATIN	2002 1998	06 _ 333.07 Parent No.: 06 _ 333.02	-	4.500	NEW ROUTE FROM I-71 TO US-42; FROM 1.5MI N OF I-71, N TO US-42 @ MARKLAND DAM. (ADDITIONAL FUNDING FOR C PHASE) Milepoints: From: To: Scope: PREFINANCD CONVRSN(O)	FUNDING PHASE GA YEAR KYTC YEAR AMOUNT STP C 2006 \$6,000,000 Total \$6,000,000
GARRARD	1996 1996	07 _ 26.01 Parent No.: 07 _ 26.01	US-27	5.000	SOMERSET-LEXINGTON; WIDEN US-27 FR S OF CAMP NELSON TO 1500' S OF KY-34. Milepoints: From: 10.2 To: 15.2 Scope: RELOCATION(O)	FUNDING PHASE GA YEAR KYTC YEAR AMOUNT NH R 2002 2004 \$12,500,000 NH U 2002 2004 \$1,500,000 NH C 2005 2006 \$10,000,000 Total \$24,000,000 \$200,000 \$200,000
GARRARD	1998 1996	07 _ 26.02 Parent No.: 07 _ 26.01	US-27	5.000	SOMERSET-LEXINGTON; WIDEN US-27 FR S OF CAMP NELSON TO 1500' S OF KY-34 (ADDITIONAL FUNDING FOR C PHASE). Milepoints: From: 10.2 To: 15.2 Scope: PREFINANCD CONVRSN(O)	FUNDING PHASE GA YEAR KYTC YEAR AMOUNT NH C 2006 \$5,000,000 Total \$5,000,000
GARRARD	2002 1996	07 _ 26.03 Parent No.: 07 _ 26.01	US-27	5.000	SOMERSET-LEXINGTON; WIDEN US-27 FR S OF CAMP NELSON TO 1500' S OF KY-34 (ADDITIONAL FUNDING FOR C PHASE). Milepoints: From: 10.2 To: 15.2 Scope: PREFINANCD CONVRSN(O)	FUNDING PHASE GA YEAR KYTC YEAR AMOUNT NH C 2007 \$6,300,000 Total \$6,300,000
GARRARD	2000 2000	07 _ 196.00 Parent No.: 07 _ 196.00	US-27	14.200	PRELIMINARY ENGINEERING AND ENVIRONMENTAL STUDIES FOR THE WIDENING AND RELOCATION OF US-27 FROM KY-34 TO THE US- 150 BYPASS @ STANFORD. Milepoints: From: 0 To: 10.331 Milepoints: From: 18.155 To: 21.982 Scope: PE & ENVIRONMENTAL(O)	FUNDING PHASE GA YEAR KYTC YEAR AMOUNT NH D 2003 \$1,000,000 Total \$1,000,000
SARRARD	2000 2000	07 _ 201.00 Parent No.: 07 _ 201.00	KY-52	4.500	RECONSTRUCT KY-52 FROM KY- 954 IN GARRARD COUNTY TO WALLACE MILL ROAD IN MADISON COUNTY. (00CCR)(02CCR) Milepoints: From: 13.476 To: 16.8 Milepoints: From: 0 To: 1.17 Scope: RECONSTRUCTION(O)	FUNDING PHASE GA YEAR KYTC YEAR AMOUNT STP R 2004 \$2,500,000 STP U 2005 \$3,300,000 STP C 2006 \$12,000,000 Total \$17,800,000
GARRARD	1996 1996	07 _ 302.03 Parent No.: 07 _ 302.03	KY-52	2.000	DANVILLE-RICHMOND; EAST FORK OF BACK CREEK TO KY-954 Milepoints: From: 11.476 To: 13.476 Scope: MAJOR WIDENING(O)	FUNDING PHASE GA YEAR KYTC YEAR AMOUNT STP C 2002 \$4,136,000 Total \$4,136,000

Page: 42 21 AUG 2002

COUNTY	IT	EM NO. & PARENT NO	ROUTE	LENGT	H DESCRIPTION	FUND-SCHI	EDULING I	NFORMATION	
GARRARD	2000 2000	07 - 1095.00 Parent No.: 07 - 1095.00	CR-1109	.100	REPLACE BRIDGE & APPROACHES AT WHITE LICK CREEK 0.5MI SE KY- 52 (C14). Milepoints: From: To: Scope: BRIDGE REPLACEMENT(P)	FUNDING PHASE BRZ R BRZ U BRZ C	GA YEAR 2002 2002 2003	KYTC YEAR 2003 2003 2004 Total	AMOUNT \$20,000 \$15,000 \$400,000 \$435,000
GRANT	1996 1996	06 _ 72.02 Parent No.: 06 _ 72.02	I-75	1.440	LEXINGTON-COVINGTON; NORTH OF BANISTER ROAD TO 0.3MI N OF KY-1994 UNDERPASS (CONSTRUCTION SECTION 1A) (IM SHARE) (2000BOP) Milepoints: From: 160.85 To: 162.29 Scope: MAJOR WIDENING(O)	FUNDING PHASE	GA YEAR 2006	KYTC YEAR	AMOUNT \$7,100,000 \$7,100,000
GRANT	1996 1996	06 - 72.03 Parent No.: 06 - 72.03	I-75	1.440	LEXINGTON-COVINGTON; NORTH OF BANISTER ROAD TO 0.3MI N OF KY-1994 UNDERPASS (CONSTRUCTION SECTION 1A)(NH SHARE)(2000BOP) Milepoints: From: 160.85 To: 162.29 Scope: MAJOR WIDENING(O)	FUNDING PHASE	GA YEAR 2006	KYTC YEAR	AMOUNT \$4,900,000 \$4,900,000
GRANT	1996 1996	06 _ 72.04 Parent No.: 06 _ 72.04	I-75	4.300	LEXINGTON-COVINGTON; SOUTH OF BATON ROUGE RD TO NORTH OF BANISTER RD (CONSTRUCTION SECTION 1B) (IM SHARE) Milepoints: From: 156.56 To: 160.85 Scope: MAJOR WIDENING(O)	FUNDING PHASE	GA YEAR 2004	KYTC YEAR	AMOUNT \$8,800,000 \$8,800,000
GRANT	1996 1996	06 - 72.05 Parent No.: 06 - 72.05	I-75	4.300	LEXINGTON-COVINGTON; SOUTH OF BATON ROUGE RD TO NORTH OF BANISTER RD (CONSTRUCTION SECTION-1B) (NH SHARE) Milepoints: From: 156.56 To: 160.85 Scope: MAJOR WIDENING(O)	FUNDING PHASE	GA YEAR 2004	KYTC YEAR	AMOUNT \$13,200,000 \$13,200,000
GRANT	2000 1996	06 - 72.06 Parent No.: 06 - 72.00	I-75	3.200	LEXINGTON-COVINGTON; FROM SOUTH OF KY-36 TO SOUTH OF BATON ROUGE RD (CONSTRUCTION SECTION-1C) (IM SHARE) (INCLUDES MAINLINE PAVING OF I-75 THROUGH BARNES PIKE I-CHNG) Milepoints: From: 153.35 To: 156.56	FUNDING PHASE	GA YEAR 2005	KYTC YEAR Total	AMOUNT \$8,000,000 \$8,000,000
GRANT	2000 1996	06 _ 72.07 Parent No.: 06 _ 72.01	I-75	3.200	Scope: MAJOR WIDENING(O) LEXINGTON-COVINGTON; FROM SOUTH OF KY-36 TO SOUTH OF BATON ROUGE RD (CONSTRUCTION SECTION-1C) (NH SHARE) (INCLUDES MAINLINE PAVING OF I-75 THROUGH BARNES PIKE I-CHNG)	FUNDING PHASE	GA YEAR 2005	KYTC YEAR	AMOUNT \$8,000,000 \$8,000,000
GRANT	2002 1998	06 _ 72.14 Parent No.: 06 _ 72.12	I-75	1.500	Milepoints: From: 153.35 To: 156.56 Scope: MAJOR WIDENING(O) LEXINGTON-COVINGTON; FROM HEEKIN PIKE UNDERPASS, N TO 0.8MI S OF KY-36 (CONSTRUCTION SECTION-2A) (IM SHARE) Milepoints: From: 151.9 To: 153.35 Scope: MAJOR WIDENING(O)	FUNDING PHASE	GA YEAR 2006	KYTC YEAR Total	AMOUNT \$4,800,000 \$4,800,000
GRANT	2002 1998	06 _ 72.15 Parent No.: 06 _ 72.12	I-75	1.500	LEXINGTON-COVINGTON; FROM HEEKIN PIKE UNDERPASS, N TO 0.8MI S OF KY-36 (CONSTRUCTION SECTION-2A) (NH SHARE) Milepoints: From: 151.9 To: 153.35 Scope: MAJOR WIDENING(O)	FUNDING PHASE	GA YEAR 2006	KYTC YEAR	AMOUNT \$7,200,000 \$7,200,000

Page: 43 21 AUG 2002

COUNTY	ITE	EM NO. & PARENT NO	ROUTE	LENGT	H DESCRIPTION	FUND-SCHEDULING INFORMATION	
GRANT	2002 1998	06 . 72.16 Parent No.: 06 . 72.12	I-75	4.900	LEXINGTON-COVINGTON; FROM THE KEEFER ROAD UNDERPASS, N TO THE HEEKIN PIKE UNDERPASS. (CONSTRUCTION SECTION-2B) (IM SHARE) Milepoints: From: 147 To: 151.9	FUNDING PHASE GA YEAR KYTC YEAR IM C 2007 Total	AMOUNT \$10,800,000 \$10,800,000
GRANT	2002	06 _ 72.17	I-75	4.900	Scope: MAJOR WIDENING(O) LEXINGTON-COVINGTON; FROM THE KEEFER ROAD UNDERPASS, N	FUNDING PHASE GA YEAR KYTC YEAR	AMOUNT
	1998	Parent No.: 06 - 72.12			TO THE HEEKIN PIKE UNDERPASS. (CONSTRUCTION SECTION-2B) (NH SHARE) Milepoints: From: 147 To: 151.9	NH C 2007 Total	\$10,000,000 \$10,000,000
					Scope: MAJOR WIDENING(O)		
GRANT	2002 1998	06 _ 72.18 Parent No.: 06 _ 72.12	I-75	3.800	LEXINGTON-COVINGTON; FROM GRANT CO LINE TO THE KEEFER ROAD UNDERPASS. (CONSTRUCTION SECTION-2C) (IM SHARE)	FUNDING PHASE GA YEAR KYTC YEAR IM C 2008 Total	AMOUNT \$10,800,000 \$10,800,000
					Milepoints: From: 143.24 To: 147 Scope: MAJOR WIDENING(O)		
GRANT	2002	06 _ 72.19	I-75	3.800	LEXINGTON-COVINGTON; FROM	FUNDING PHASE GA YEAR KYTC YEAR	AMOUNT
	1998	Parent No.: 06 - 72.12			GRANT CO LINE TO THE KEEFER ROAD UNDERPASS. (CONSTRUCTION SECTION-2C) (NH SHARE)	NH C 2008 Total	\$10,000,000 \$10,000,000
					Milepoints: From: 143.24 To: 147 Scope: MAJOR WIDENING(O)		
GRANT	2000	06 _ 104.00 Parent No.:	KY-22	.800	INSTALL TRAFFIC SIGNAL SYSTEMS ON KY-22 IN DRY RIDGE	FUNDING PHASE GA YEAR KYTC YEAR	AMOUNT \$81,550
	1996	99 - 302.01			FROM KY-467 TO US-25. (2000BOP) Milepoints: From: 10.748 To: 11.761 Scope: SIGNAL SYS IMPROVE(P)	Total	\$81,550
GRANT	2000 2000	06 _ 165.00 Parent No.: 06 _ 165.00	KY-22	1.100	RELOCATION OF KY22 FROM US25 TO I-75 VIA BARNES ROAD CORRIDOR (CONTINUATION OF	SP D 2006	AMOUNT \$750,000
					ITEM 6-339.00). Milepoints: From: 11.076 To: 11.761 Scope: RELOCATION(O)	Total	\$750,000
GRANT	2000	06 _ 339.01	I-75	1.000	BARNES PIKE INTERCHANGE; BRIDGES OVER MAINLINE I-75 AND	FUNDING PHASE GA YEAR KYTC YEAR	AMOUNT
	1996	Parent No.: 06 - 339.00			RELATED ROADWAY EXCAVATION (NH PORTION) Milepoints: From: 155.52 To: 156.56	NH C 2002 Total	\$4,000,000 \$4,000,000
					Scope: NEW INTERCHANGE(O)		
GRANT	2000	06 _ 339.02	I-75	.500	BARNES PIKE INTERCHANGE; BARNES PIKE & I-75 RAMPS (STP	FUNDING PHASE GA YEAR KYTC YEAR	AMOUNT
	1996	Parent No.: 06 _ 339.00			PORTION) (TO BE LET WITH 6- 339.01) Milepoints: From: 155.52 To: 156.56	STP C 2002 Total	\$6,000,000 \$6,000,000
					Scope: NEW INTERCHANGE(O)		
GRANT	1996	06 _ 345.00 Parent No.:		1.000	CONSTRUCT EAST DRY RIDGE CONNECTOR FROM KY467 NORTH		AMOUNT
	1996	06 _ 345.00			& WEST TO KY22 (3-LANE ROADWAY)	SP C 2002 Total	\$11,451,910 \$11,451,910
					Milepoints: From: To: Scope: NEW ROUTE(O)		
GRANT	1998	06 _ 345.10	-	.500	CONSTRUCT EAST DRY RIDGE CONNECTOR FROM KY467 SOUTH		AMOUNT
	1998	Parent No.: 06 - 345.10			TO US25 (3-LANE ROADWAY)	SP C 2003	\$2,500,000

Page: 44 21 AUG 2002

COUNTY	IT	EM NO. & PARENT NO	ROUTE	LENGT	H DESCRIPTION	FUND-SCHEDULING I	NFORMATION	
GRANT	2000 1996	06 - 976.00 Parent No.: 99 - 206.20	KY-22	.100	RECONSTRUCT INTERSECTION OF KY22/KY36 AT FOUR CORNERS TO CORRECT SIGHT DISTANCE PROBLEM. (2000BOP)	FUNDING PHASE GA YEAR HES C 2003	\$	JNT 290,000 290,000
					Milepoints: From: 5.708 To: 5.808 Scope: SAFETY-HAZARD ELIM(P)			
GRANT	2000	06 _ 1009.00 Parent No.:	KY-330	.100	REPLACE BRIDGE & APPROACHES AT CNO&TP RAILROAD AT	FUNDING PHASE GA YEAR BRX R 2002		JNT 500,000
	2000	06 - 1009.00			CORINTH 0.1MI E US-25 (RR601). Milepoints: From: 3.38 To: 3.48 Scope: BRIDGE REPLACEMENT(P)	BRX U 2002 BRX C 2004	\$. \$1,1	200,000 500,000 200,000
GRANT OWEN	2000	06 _ 1012.00 Parent No.:	CR-1228	.100	REPLACE BRIDGE & APPROACHES AT THREE FORKS CREEK ON	FUNDING PHASE GA YEAR BRZ R 2003		JNT 100,000
	2000	06 _ 1012.00			GRANT/OWEN CO LINE (C20). Milepoints: From: To: Milepoints: From: To: Scope: BRIDGE REPLACEMENT(P)	BRZ U 2003 BRZ C 2004	\$	\$50,000 \$50,000 000,000
GRANT	2000	06 _ 1049.00	US-25	.100	REPLACE BRIDGE & APPROACHES	FUNDING PHASE GA YEAR		
	2000	Parent No.: 06 - 1049.00			AT NS (CNO&TP) SYSTEM & PARK RD 0.4MI S S-JCT KY-22 (B35)(NOTE: REPLACEMENT BRIDGE RAILINGS AND ARCHITECTURAL DETAILS TO BE CONSISTENT WITH EXISTING BRIDGE).	BRO R 2003 BRO U 2004 BRO C 2006	\$ \$5,;	500,000 750,000 500,000 750,000
					Milepoints: From: 10.69 To: 10.79 Scope: BRIDGE REPLACEMENT(P)			
GRANT	1998 1998	06 - 7000.00 Parent No.: 06 - 7000.00	CR-1315		BRIDGE AND APPROACHES OVER TEN MILE CREEK AND AT GRADE CROSSING OF CSX RAILROAD (C26). (98CCN) Milepoints: From: To:	FUNDING PHASE GA YEAR SP R 2003 SP U 2005 SP C 2006	\$- \$2	JNT 400,000 245,000 500,000
					Scope: BRIDGE REPLACEMENT(P)		Total \$2,	145,000
GRANT OWEN	2002 2002	06 - 8102.00 Parent No.: 06 - 8102.00	KY-22	18.000	SCOPING STUDY FOR KY-22 FROM OWENTON TO I-75. (02CCN) Milepoints: From: 0 To: 10.748 Milepoints: From: 11.184 To: 18.444 Scope: SCOPING STUDY(O)	FUNDING PHASE GA YEAR SP P 2003		JNT \$67,000 \$67,000
GRAVES	1998 1996	01 _ 181.30 Parent No.: 01 _ 181.20	KY-80	3.600	MURRAY-MAYFIELD RD; FROM THE INTERSECTION OF THE KY 121 TRUCK ROUTE EAST OF MAYFIELD, EAST TO KY 1124 (SECTION I GRADE, DRAIN & SURFACE)	FUNDING PHASE GA YEAR SP C 2004	\$15,0	JNT 000,000 000,000
					Milepoints: From: To: Scope: NEW ROUTE(O)			
GRAVES GRAVES	2000 1998	01 _ 181.40 Parent No.: 01 _ 181.30	KY-121	1.000	MURRAY-MAYFIELD RD; FROM THE INTERSECTION OF THE KY 121 TRUCK ROUTE EAST OF MAYFIELD, SOUTHWEST TO KY 303 (EXTENSION OF 1-181.30)(00CCR)	FUNDING PHASE GA YEAR SP R 2002 SP U 2003 SP C 2004	\$1,i \$1,	JNT 800,000 000,000 600,000
					Milepoints: From: To: Milepoints: From: To: Scope: NEW ROUTE(O)		Total \$6,	400,000
GRAVES	2000 1998	01 _ 181.50 Parent No.: 01 _ 181.30	KY-303	2.800	MURRAY-MAYFIELD RD; FROM KY 303 SOUTH OF MAYFIELD, NORTHWEST TO PURCHASE PARKWAY. (EXTENSION OF 1- 181.30)(00CCR)	FUNDING PHASE GA YEAR SP R 2002 SP U 2003	\$3,	JNT 000,000 000,000 000,000
					Milepoints: From: To: Scope: NEW ROUTE(O)		ψ τ ,	

Page: 45 21 AUG 2002

COUNTY	IT	EM NO. & PARENT NO	ROUTE	LENGT	H DESCRIPTION	FUI	ND-SCH	EDULING IN	NFORMATION		
GRAVES	2000	01 _ 964.00	KY-131	.450	WIDEN EXISTING BRIDGE OVER	FUNDING	PHASE	GA YEAR	KYTC YEAR	AMOUNT	
		Parent No .:			JACKSON PURCHASE PKWY TO IMPROVE SIGHT DISTANCE	HES	U	2002		\$100,000	
	1996	99 - 206.10			(2000BOP)	HES	С	2003		\$500,000	
					Milepoints: From: .85 To: 1.3				Total	\$600,000	
					Scope: SAFETY-HAZARD ELIM(P)					••••	
BRAVES	2000	01 _ 1000.00	KY-384	.100	REPLACE BRIDGE & APPROACHES	FUNDING	PHASE	GA YEAR	KYTC YEAR	AMOUNT	
		Parent No.:			AT OBION CREEK 2.8MI W KY-80 (B100).	BRX	R	2002		\$100,000	
	2000	01 - 1000.00				BRX	U	2002		\$100,000	
					Milepoints: From: 2.851 To: 2.951 Scope: BRIDGE REPLACEMENT(P)	BRX	С	2003		\$375,000	
					Scope. BRIDGE REFERCEMENT(F)				Total	\$575,000	
BRAVES		04 4004 00	CR-1419	.100	REPLACE BRIDGE & APPROACHES		DUASE	GA YEAR	KYTC YEAR	AMOUNT	
SKAVES	2000	01 _ 1001.00 Parent No.:	OIT 1410	.100	AT P&L RAILWAY 0.4MI NW KY-339				KITC TEAK		
	2000	01 _ 1001.00			(C169).	BRZ	R	2002		\$100,000	
	2000				Milepoints: From: To:	BRZ	U	2002		\$188,000	
					Scope: BRIDGE REPLACEMENT(P)	BRZ	С	2003		\$875,000	
									Total	\$1,163,000	
GRAVES	2000	01 _ 1003.00	KY-97	.100	REPLACE BRIDGE & APPROACHES	FUNDING	PHASE	GA YEAR	KYTC YEAR	AMOUNT	
		Parent No.:			AT LEACH CREEK 1.8MI SE E-JCT KY-339 (B51).	BRO	D	2003		\$150,000	
	2000	01 - 1003.00				BRO	R	2005		\$100,000	
					Milepoints: From: 10.092 To: 10.192 Scope: BRIDGE REPLACEMENT(P)	BRO	U	2005		\$100,000	
						BRO	С	2006		\$750,000	
									Total	\$1,100,000	
GRAVES	2000	01 _ 1009.00	CR-1423	.100	REPLACE BRIDGE & APPROACHES	FUNDING	PHASE	GA YEAR	KYTC YEAR	AMOUNT	
	2000	Parent No.:			AT P&L RAILROAD 0.1MI EAST OF	BRZ	R	2003		\$150,000	
	2000	01 - 1009.00			THE JUNCTION OF CR 5485 (C178)	BRZ	U	2003		\$100,000	
					Milepoints: From: To:	BRZ	c	2005		\$750,000	
					Scope: BRIDGE REPLACEMENT(P)	DICE	0	2005	Total	\$1,000,000	
GRAVES	2000	01 _ 1010.00	CR-1102	.100	REPLACE BRIDGE & APPROACHES AT RAY BRANCH 400 FEET SOUTH			GA YEAR	KYTC YEAR	AMOUNT	
	2000	Parent No.: 01 - 1010.00			OF THE JUNCTION WITH KY58/80	BRZ	R	2003		\$50,000	
	2000	01 - 1010.00			(C231)	BRZ	U	2003		\$50,000	
					Milepoints: From: To:	BRZ	С	2004		\$350,000	
					Scope: BRIDGE REPLACEMENT(P)				Total	\$450,000	
GRAVES	2002	01 _ 1041.00	CR-1430	.100	REPLACE BRIDGE OVER P&L	FUNDING	PHASE	GA YEAR	KYTC YEAR	AMOUNT	
		Parent No.:			RAILWAY (C179) 0.2MI E OF JCT. CR-5485. (SR=36.8)	BRZ	D	2005		\$170,000	
	2002	01 - 1041.00				BRZ	R	2007		\$200,000	
					Milepoints: From: To: Scope: BRIDGE REPLACEMENT(P)	BRZ	U	2007		\$175,000	
						BRZ	С	2008		\$700,000	
									Total	\$1,245,000	
RAVES	2002	01 _ 1044.00	CR-1334	.100	REPLACE BRIDGE OVER BRANCH	FUNDING	PHASF	GA YEAR	KYTC YEAR	AMOUNT	
	-002	Parent No.:			OF CANE CREEK (C85) 0.2MI S OF	BRZ	D	2005		\$90,000	
	2002	01 - 1044.00			KY-58. (SR=31.3)	BRZ	R	2003		\$100,000	
					Milepoints: From: To:	BRZ	U	2007		\$100,000	
					Scope: BRIDGE REPLACEMENT(P)	BRZ	c	2007		\$300,000	
						2.12	Ũ	2000	Total	\$570,000	
			110.45						10 (20		
GRAVES	2000	01 _ 8000.00	US-45		WIDEN US-45 TO 4 LANES FROM OAK GROVE CREEK TO PURCHASE			GA YEAR	KYTC YEAR	AMOUNT	
	2000	Parent No.: 01 - 8000.00			PARKWAY (00CCN)	SP	R	2002		\$2,500,000	
	2000	51 - 0000.00			Milepoints: From: 18.371 To: 19.045	SP	U	2003		\$2,000,000	
					Scope: MAJOR WIDENING(O)	SP	С	2004		\$4,000,000	
									Total	\$8,500,000	

Page: 46 21 AUG 2002

COUNTY	ІТ	EM NO. & PARENT NO	ROUTE	LENGT	H DESCRIPTION	FU	ND-SCHI	EDULING IN	FORMATION	
GRAVES	2000	01 _ 8001.00	KY-1830	1.600	RECONSTRUCT KY-1830 FROM KY-	FUNDING	PHASE	GA YEAR	KYTC YEAR	AMOUNT
		Parent No.:			121 TO US-45 (00CCN)	SP	R	2002		\$1,500,000
	2000	01 - 8001.00			Milepoints: From: 0 To: 1.592	SP	U	2003		\$2,000,000
					Scope: RECONSTRUCTION(O)	SP	С	2004		\$5,000,000
									Total	\$8,500,000
GRAVES	2002	01 _ 8100.00	KY-121		PLANNING STUDY TO	FUNDING	PHASE	GA YEAR	KYTC YEAR	AMOUNT
GIUNEO	2002	Parent No.:			RECONSTRUCT KY-121 FROM	SP	P	2003		\$200,000
	2002	01 _ 8100.00			GRAVES CO. HIGH SCHOOL ENTRANCE TO KY-440		•	2005	Tatal	
					INTERSECTION. (02CCN)				Total	\$200,000
					Milepoints: From: 12.714 To: 16.588 Scope: SCOPING STUDY(O)					
			10/ 202	0.000	, ,					
GRAYSON	1998	04 _ 122.00	KY-737	2.000	LEITCHFIELD-HARNED ROAD; RECONSTRUCT KY 737 AT ROUGH			GA YEAR	KYTC YEAR	AMOUNT
BRECKINRIDGE	1998	Parent No.: 04 _ 122.00			RIVER.	SP	R	2004		\$1,000,000
					Milepoints: From: 5.092 To: 6.092	SP SP	U C	2004 2005		\$750,000 \$4,900,000
					Milepoints: From: 0 To: 1	55	U	2005	Total	
					Scope: RECONSTRUCTION(O)				Total	\$6,650,000
GRAYSON	2000	04 _ 126.00	WK-9001	.100	ADD WESTBOUND ON RAMP AND	FUNDING	PHASE	GA YEAR	KYTC YEAR	AMOUNT
		Parent No.:			EASTBOUND OFF RAMP TO THE KY-224 INTERCHANGE AT	STP	R	2004		\$900,000
	2000	04 _ 126.00			CLARKSON.	STP	U	2004		\$150,000
					Milepoints: From: 111.88 To: 111.98	STP	С	2005		\$800,000
					Scope: NEW INTERCHANGE(O)				Total	\$1,850,000
GRAYSON	1996	04 _ 193.00	US-62	1.100	LEITCHFIELD-ELIZABETHTOWN;	FUNDING	PHASE	GA YEAR	KYTC YEAR	AMOUNT
RAYSON		Parent No.:			RECONSTRUCT FR KY-259 TO	SP	С	2004		\$3,000,000
1	1996	04 - 193.00			WALMART (3-LANE MINOR WIDENING AND				Total	\$3,000,000
					RECONSTRUCTION)				lota	\$3,000,000
					Milepoints: From: 21.296 To: 22.396 Scope: RECONSTRUCTION(O)					
GRAYSON	1998	04 _ 308.00	_	4.000	NORTHWEST BYPASS OF		DUAGE	GA YEAR	KYTC YEAR	AMOUNT
GRATSON	1990	Parent No.:			LEITCHFIELD; WK PARKWAY TO	STP	P	2003	KITO TEAK	\$500,000
	1998	04 _ 308.00			KY259 NORTH	517	Г	2005	Total	
					Milepoints: From: To: Scope: SCOPING STUDY DP (O)				TOLAI	\$500,000
GRAYSON	2000	04 _ 1013.10	KY-259	2.318	RELOCATE KY-259 FROM NEAR		PHASE	GA YEAR	KYTC YEAR	AMOUNT
	2000	04 _ 1013.10 Parent No.:	200	2.010	GRAYSON CO. HOSPITAL TO KY 920		С	2002	KITO TEAN	\$8,197,024
	1996	04 - 1013.01			(SECTION 1) (2000BOP)	517	U	2002	Total	
					Milepoints: From: To: Scope: NEW ROUTE(O)				Total	\$8,197,024
			10/ 6		,					
GRAYSON	2000	04 _ 1013.20	KY-259	1.200	RELOCATE KY-259 FROM KY 920 TO KY 259 NORTH OF			GA YEAR	KYTC YEAR	AMOUNT
	1996	Parent No.: 04 - 1013.01			LEITCHFIELD(SECTION 2)	STP	С	2002		\$2,700,000
	1330	5 4 - 1013.01			(2000BOP)				Total	\$2,700,000
					Milepoints: From: To: Scope: NEW ROUTE(O)					
			MIK 0001	E 105	, , ,				10 (22	
GRAYSON	1998	04 _ 2008.00	WK-9001	5.100	WESTERN KY PARKWAY EASTBOUND FROM MP 95.15, .05MI	L		GA YEAR	KYTC YEAR	AMOUNT
	1998	Parent No.: 04 _ 2008.00			W OF KY-185 TO MP 100.25, .5MI W	NH	D	2002		\$250,000
		2. 2000.00			OF LAUREL FORK.	NH	С	2003		\$7,000,000
					Milepoints: From: 95.15 To: 100.25 Scope: PAVEMENT REHAB-PRK(P)				Total	\$7,250,000
			WK-9001	2 200			DUAGE			
GRAYSON	1998	04 _ 2009.00	1006-3101	2.200	WESTERN KY PARKWAY FROM MP 112.65EB; 112.75WB TO MP 114.8.			GA YEAR	KYTC YEAR	AMOUNT
	1998	Parent No.: 04 - 2009.00			Milepoints: From: 112.65 To: 114.8	NH	D	2002		\$70,000
					Scope: PAVEMENT REHAB-PRK(P)	NH	С	2002	T-1-1	\$6,000,000
					. ,				Total	\$6,070,000

Page: 47 21 AUG 2002

COUNTY	IT	EM NO. & PARENT NO	ROUTE	LENGT	H DESCRIPTION	FUND-SC	HEDULING II	NFORMATION	
GRAYSON	2000	04 _ 2010.00 Parent No.:	WK-9001	3.400	WESTERN KY PARKWAY EASTBOUND FROM MP 107.8 TO MP 111.15	FUNDING PHAS	E GA YEAR 2004	KYTC YEAR	AMOUNT \$200,000
	2000	04 _ 2010.00			Milepoints: From: 107.8 To: 111.15 Scope: PAVEMENT REHAB-PRK(P)	SP C	2004	Total	\$5,400,000 \$5,600,000
GRAYSON	2000	04 _ 2011.00	WK-9001	3.700	WESTERN KY PARKWAY WESTBOUND FROM MP 100.25,	FUNDING PHAS		KYTC YEAR	AMOUNT
	2000	Parent No.: 04 - 2011.00			.5MI W OF LAUREL FORK TO MP 103.976, KY-187	SP D SP C	2004 2004		\$60,000 \$1,500,000
					Milepoints: From: 100.25 To: 103.98 Scope: PAVEMENT REHAB-PRK(P)			Total	\$1,560,000
GRAYSON	1998	04 _ 7050.00 Parent No.:	WK-9001	.410	RECONSTRUCT INTERCHANGE ON WESTERN KENTUCKY PARKWAY	FUNDING PHAS		KYTC YEAR	AMOUNT
	1998	04 <u>-</u> 7050.00			AT KY 259. (98CCN) Milepoints: From: 106.77 To: 107.17	SP U SP C	2002 2003		\$300,000 \$6,000,000
					Scope: I-CHANGE RECONST(O)			Total	\$6,300,000
BREEN	2000	04 _ 120.01	KY-61	1.800	CONSTRUCT A 2-LANE RURAL COLLECTOR FROM CARLISLE	FUNDING PHAS	E GA YEAR	KYTC YEAR	AMOUNT
	1996	Parent No.: 04 - 120.00			AVENUE/LONG MEADOW DRIVE TO US-68/KY-61 INTERSECTION.	SP R SP U	2002		\$400,000
					Milepoints: From: To:	SP U SP C	2002 2003		\$200,000 \$2,000,000
					Scope: NEW ROUTE(O)			Total	\$2,600,000
GREEN	2000	04 _ 128.10	KY-61	4.100	GREENSBURG TO COLUMBIA	FUNDING PHAS	E GA YEAR	KYTC YEAR	AMOUNT
		Parent No.:			PRIORITY SECTION; KY 61 FROM US 68 IN GREENSBURG TO KY 487.	KYD D	2002		\$312,500
200	2000	04 - 128.10			(SPECIAL FEDERAL	KYD R	2003	2004	\$1,250,000
					APPROPRIATION OF KENTUCKY DISCRETIONARY FUNDS	KYD U KYD C	2004	2005 2006	\$1,250,000
					REQUIRED: FUNDS NOT CURRENTLY AVAILABLE FOR R, U & C). (02CCR)(02KYD)	KYD C	2005	Total	\$7,500,000 \$10,312,500
					Milepoints: From: 4.053 To: 8.194 Scope: RECONSTRUCTION(O)				
GREEN	2002	04 _ 128.50	KY-61		RECONSTRUCT KY-61 FROM KY-	FUNDING PHAS	E GA YEAR	KYTC YEAR	AMOUNT
ADAIR		Parent No .:			487 TO COLUMBIA. (02KYD)	KYD D	2002		\$1,250,000
	2002	04 - 128.50			Milepoints: From: 0 To: 4.053 Milepoints: From: 17.63 To: 23.997 Scope: RECONSTRUCTION(O)			Total	\$1,250,000
GREEN	2000	04 - 1055.00	CR-1142	.100	REPLACE BRIDGE & APPROACHES	FUNDING PHAS		KYTC YEAR	AMOUNT
	2000	Parent No.:			AT RUSSELL CREEK 1.1MI S KY-487	BRZ R	2003		\$50,000
	2000	04 - 1055.00			(C09). Milepoints: From: To:	BRZ U	2003		\$20,000
					Milepoints: From: To: Scope: BRIDGE REPLACEMENT(P)	BRZ C	2005	Total	\$550,000 \$620,000
	4008	00 100 00	KY-8S	.600	POWER WASH AND PAINT THE	FUNDING PHAS			
GREENUP	1998	09 _ 109.00 Parent No.:	00	.000	CARL D. PERKINS BRIDGE	STP C	2006	KIIG TEAK	AMOUNT \$2,500,000
	1998	09 _ 109.00			CARRYING KY-8S OVER THE OHIO RIVER BETWEEN SOUTH SHORE,		2000	Total	\$2,500,000
					KENTUCKY AND PORTSMOUTH, OHIO (ANTICIPATED PARTICIPATION FROM OHIO \$ 300,000) (B64)				¢∠,ວບບ,ປປປ
					Milepoints: From: .042 To: .61 Scope: BRIDGE PAINTING(P)				
GREENUP	1998	09 _ 132.00	KY-2	4.000	RECONSTRUCT KY-2 FROM MP	FUNDING PHAS	E GA YEAR	KYTC YEAR	AMOUNT
	4000	Parent No.:			13.2 TO US-23 (MP 17.2)	SP D	2004		\$500,000
	1998	09 _ 132.00			Milepoints: From: 13.2 To: 17.188 Scope: PE & ENVIRONMENTAL(O)			Total	\$500,000

Page: 47 21 AUG 2002

COUNTY	IT	EM NO. & PARENT NO	ROUTE	LENGT	H DESCRIPTION	FUND-SC	HEDULING II	NFORMATION	
GRAYSON	2000	04 _ 2010.00 Parent No.:	WK-9001	3.400	WESTERN KY PARKWAY EASTBOUND FROM MP 107.8 TO MP 111.15	FUNDING PHAS	E GA YEAR 2004	KYTC YEAR	AMOUNT \$200,000
	2000	04 _ 2010.00			Milepoints: From: 107.8 To: 111.15 Scope: PAVEMENT REHAB-PRK(P)	SP C	2004	Total	\$5,400,000 \$5,600,000
GRAYSON	2000	04 _ 2011.00	WK-9001	3.700	WESTERN KY PARKWAY WESTBOUND FROM MP 100.25,	FUNDING PHAS		KYTC YEAR	AMOUNT
	2000	Parent No.: 04 - 2011.00			.5MI W OF LAUREL FORK TO MP 103.976, KY-187	SP D SP C	2004 2004		\$60,000 \$1,500,000
					Milepoints: From: 100.25 To: 103.98 Scope: PAVEMENT REHAB-PRK(P)			Total	\$1,560,000
GRAYSON	1998	04 _ 7050.00 Parent No.:	WK-9001	.410	RECONSTRUCT INTERCHANGE ON WESTERN KENTUCKY PARKWAY	FUNDING PHAS		KYTC YEAR	AMOUNT
	1998	04 <u>-</u> 7050.00			AT KY 259. (98CCN) Milepoints: From: 106.77 To: 107.17	SP U SP C	2002 2003		\$300,000 \$6,000,000
					Scope: I-CHANGE RECONST(O)			Total	\$6,300,000
BREEN	2000	04 _ 120.01	KY-61	1.800	CONSTRUCT A 2-LANE RURAL COLLECTOR FROM CARLISLE	FUNDING PHAS	E GA YEAR	KYTC YEAR	AMOUNT
	1996	Parent No.: 04 - 120.00			AVENUE/LONG MEADOW DRIVE TO US-68/KY-61 INTERSECTION.	SP R SP U	2002		\$400,000
					Milepoints: From: To:	SP U SP C	2002 2003		\$200,000 \$2,000,000
					Scope: NEW ROUTE(O)			Total	\$2,600,000
GREEN	2000	04 _ 128.10	KY-61	4.100	GREENSBURG TO COLUMBIA	FUNDING PHAS	E GA YEAR	KYTC YEAR	AMOUNT
		Parent No.:			PRIORITY SECTION; KY 61 FROM US 68 IN GREENSBURG TO KY 487.	KYD D	2002		\$312,500
200	2000	04 - 128.10			(SPECIAL FEDERAL	KYD R	2003	2004	\$1,250,000
					APPROPRIATION OF KENTUCKY DISCRETIONARY FUNDS	KYD U KYD C	2004	2005 2006	\$1,250,000
					REQUIRED: FUNDS NOT CURRENTLY AVAILABLE FOR R, U & C). (02CCR)(02KYD)	KYD C	2005	Total	\$7,500,000 \$10,312,500
					Milepoints: From: 4.053 To: 8.194 Scope: RECONSTRUCTION(O)				
GREEN	2002	04 _ 128.50	KY-61		RECONSTRUCT KY-61 FROM KY-	FUNDING PHAS	E GA YEAR	KYTC YEAR	AMOUNT
ADAIR		Parent No.:			487 TO COLUMBIA. (02KYD)	KYD D	2002		\$1,250,000
	2002	04 - 128.50			Milepoints: From: 0 To: 4.053 Milepoints: From: 17.63 To: 23.997 Scope: RECONSTRUCTION(O)			Total	\$1,250,000
GREEN	2000	04 - 1055.00	CR-1142	.100	REPLACE BRIDGE & APPROACHES	FUNDING PHAS		KYTC YEAR	AMOUNT
	2000	Parent No.:			AT RUSSELL CREEK 1.1MI S KY-487	BRZ R	2003		\$50,000
	2000	04 - 1055.00			(C09). Milepoints: From: To:	BRZ U	2003		\$20,000
					Milepoints: From: To: Scope: BRIDGE REPLACEMENT(P)	BRZ C	2005	Total	\$550,000 \$620,000
	4008	00 100 00	KY-8S	.600	POWER WASH AND PAINT THE	FUNDING PHAS			
GREENUP	1998	09 _ 109.00 Parent No.:	00	.000	CARL D. PERKINS BRIDGE	STP C	2006	KIIG TEAK	AMOUNT \$2,500,000
	1998	09 _ 109.00			CARRYING KY-8S OVER THE OHIO RIVER BETWEEN SOUTH SHORE,		2000	Total	\$2,500,000
					KENTUCKY AND PORTSMOUTH, OHIO (ANTICIPATED PARTICIPATION FROM OHIO \$ 300,000) (B64)				¢∠,ວບບ,ປປປ
					Milepoints: From: .042 To: .61 Scope: BRIDGE PAINTING(P)				
GREENUP	1998	09 _ 132.00	KY-2	4.000	RECONSTRUCT KY-2 FROM MP	FUNDING PHAS	E GA YEAR	KYTC YEAR	AMOUNT
	4000	Parent No.:			13.2 TO US-23 (MP 17.2)	SP D	2004		\$500,000
	1998	09 _ 132.00			Milepoints: From: 13.2 To: 17.188 Scope: PE & ENVIRONMENTAL(O)			Total	\$500,000

Page: 48 21 AUG 2002

COUNTY	п	EM NO. & PARENT NO	ROUTE	LENGT	H DESCRIPTION	FUND-SCI	IEDULING I	NFORMATION	
GREENUP	2000 2000	09 - 163.00 Parent No.: 09 - 163.00	KY-2	.100	REMOVE OVERHANGING ROCKS @ KY-784 NEAR THE GREENUP/CARTER COUNTY LINE. Milepoints: From: .15 To: .25 Scope: ROCKFALL MITIGTN(P)	FUNDING PHASI SP D SP R SP U SP C	E GA YEAR 2002 2003 2003 2004	KYTC YEAR	AMOUNT \$50,000 \$50,000 \$50,000 \$400,000 \$550,000
GREENUP	1996 1996	09 _ 1038.00 Parent No.: 09 _ 1038.00	KY-2541	.100	MAIN STREET BR & APPRS AT LITTLE SANDY RIVER .20 S OF US- 23 Milepoints: From: 1.196 To: 1.296 Scope: BRIDGE REPLACEMENT(P)	FUNDING PHASI BRX R BRX U BRX C	E GA YEAR 2002 2002 2003	KYTC YEAR	AMOUNT \$70,000 \$30,000 \$2,000,000 \$2,100,000
GREENUP	2000 2000	09 _ 1047.00 Parent No.: 09 _ 1047.00	CS-1023	.100	REPLACE BRIDGE & APPROACHES ON JEFFERSON ST IN GREENUP AT TOWN BRANCH 100' S KY-2541 (C51). Milepoints: From: To: Scope: BRIDGE REPLACEMENT(P)	FUNDING PHASI BRZ R BRZ U BRZ C	E GA YEAR 2004 2004 2006	KYTC YEAR Total	AMOUNT \$40,000 \$25,000 \$450,000 \$515,000
GREENUP	1998 1998	09 _ 5001.00 Parent No.: 09 _ 5001.00	KY-503	1.000	EMBANKMENT FAILURE & RIGHT OF WAY @ MP 8 TO 9. (FUNDING SWAP WITH 9-163.00 AS SHOWN IN THE 2000 HIGHWAY PLAN) Milepoints: From: 8 To: 9 Scope: LANDSLIDE REPAIR(P)	FUNDING PHASI	E GA YEAR 2005	KYTC YEAR	AMOUNT \$100,000 \$100,000
GREENUP	2002 2002	09 _ 8102.00 Parent No.: 09 _ 8102.00	KY-503		CURVE IMPROVEMENT AT KY-503 NEAR THE WURTLAND CHURCH OF GOD. (02CCN) Milepoints: From: 5.8 To: 6 Scope: SAFETY(P)	FUNDING PHASI	E GA YEAR 2003	KYTC YEAR 2004 Total	AMOUNT \$325,000 \$325,000
HANCOCK DAVIESS	1998 1998	02 _ 125.00 Parent No.: 02 _ 125.00	US-60	6.500	WIDEN US-60 TO 4-LANES NEAR MACEO TO LEWISPORT. Milepoints: From: 0 To: 4.23 Milepoints: From: 24.055 To: 28.288 Scope: MAJOR WIDENING(O)	FUNDING PHASI STP D STP R	E GA YEAR 2005 2007	KYTC YEAR Total	AMOUNT \$1,000,000 \$5,400,000 \$6,400,000
HANCOCK	2000 2000	02 _ 132.00 Parent No.: 02 _ 132.00	KY-69	.500	HAWESVILLE, KY - TELL CITY, IN. BRIDGE OVER THE OHIO RIVER (B43); JOINT PROJECT WITH INDIANA TO ACCOMPLISH OVERLAY AND STEEL REPAIRS. Milepoints: From: 13.622 To: 14.135 Scope: BRIDGE REHAB(P)	FUNDING PHASI	E GA YEAR 2004	KYTC YEAR Total	AMOUNT \$1,500,000 \$1,500,000
HANCOCK	2000 2000	02 _ 133.00 Parent No.: 02 _ 133.00	KY-69	.500	HAWESVILLE, KY - TELL CITY, IN. BRIDGE OVER THE OHIO RIVER (B43); JOINT PROJECT WITH INDIANA TO PAINT THIS BRIDGE. Milepoints: From: 13.622 To: 14.135 Scope: BRIDGE PAINTING(P)	FUNDING PHASE	E GA YEAR 2006	KYTC YEAR	AMOUNT \$3,000,000 \$3,000,000
HANCOCK	1996 1996	02 . 216.00 Parent No.: 02 . 216.00	CR-1102	.100	GOERING RD BLACKFORD CREEK BRIDGE AND APPROACHES 1.8 M W OF JUNCTION OF KY-144 Milepoints: From: To: Scope: BRIDGE REPLACEMENT(P)		E GA YEAR 2002	KYTC YEAR Total	AMOUNT \$300,900 \$300,900
HANCOCK DAVIESS	2000 2000	02 _ 1003.00 Parent No.: 02 _ 1003.00	KY-661	.100	REPLACE BRIDGE & APPROACHES AT BLACKFORD CREEK ON HANCOCK CO LINE (B20). Milepoints: From: 0 To: .05 Milepoints: From: 1.948 To: 1.998 Scope: BRIDGE REPLACEMENT(P)	FUNDING PHASI BRX R BRX U BRX C	E GA YEAR 2002 2002 2003	KYTC YEAR Total	AMOUNT \$25,000 \$50,000 \$325,000 \$400,000

Page: 49 21 AUG 2002

COUNTY	IT	EM NO. & PARENT NO	ROUTE	LENGT	H DESCRIPTION	FUND-SCH	EDULING IN	FORMATION	
HANCOCK	2002 2002	02 _ 1062.00 Parent No.: 02 _ 1062.00	CR-1324	.100	REPLACE BRIDGE OVER BLACKFORD CREEK (C28) 0.1MI NW JCT. US-60. (SR=21.0) Milepoints: From: To: Scope: BRIDGE REPLACEMENT(P)	FUNDING PHASI BRX D BRX R BRX U BRX C	E GA YEAR 2005 2007 2007 2008	KYTC YEAR	AMOUNT \$75,000 \$100,000 \$100,000 \$250,000 \$525,000
HANCOCK	1998 1998	02 . 2022.00 Parent No.: 02 . 2022.00	US-60	1.900	US-60 FROM MP 0.000, DAVIESS COUNTY LINE TO MP 1.933, KY-657 Milepoints: From: 0 To: 1.933 Scope: PAVEMENT REHAB-PRI(P)	FUNDING PHASI SP D SP C	E GA YEAR 2003 2004	KYTC YEAR	AMOUNT \$50,000 \$1,500,000 \$1,550,000
HARDIN	2000 2000	04 _ 18.00 Parent No.: 04 _ 18.00	I-65	5.000	TENN. STATE LINE- ELIZABETHTOWN; WIDEN TO 6- LANES FROM THE ENTRANCE TO THE EXISTING NB REST AREA TO 0.4MI N OF KY 222 (NH SHARE) Milepoints: From: 81 To: 86 Scope: MAJOR WIDENING(O)	FUNDING PHASI NH R NH U	E GA YEAR 2004 2004	KYTC YEAR	AMOUNT \$500,000 \$500,000 \$1,000,000
HARDIN	2000 2000	04 _ 19.00 Parent No.: 04 _ 19.00	I-65	5.000	TENN. STATE LINE- ELIZABETHTOWN; WIDEN TO 6- LANES FROM 0.4MI N OF KY 222 TO THE US 31W BRIDGE (MP 91.341) @ ELIZABETHTOWN. Milepoints: From: 86 To: 91.341 Scope: MAJOR WIDENING(O)	FUNDING PHASI NH R NH U	E GA YEAR 2002 2002	KYTC YEAR 2003 2003 Total	AMOUNT \$500,000 \$500,000 \$1,000,000
HARDIN	2002 2002	04 _ 20.00 Parent No.: 04 _ 20.00	I-65		CONSTRUCT NEW INTERCHANGE ON I-65 TO ACCOMODATE MAJOR DEVELOPMENT POSSIBILITIES SOUTH OF ELIZABETHTOWN. Milepoints: From: To: Scope: NEW INTERCHANGE(O)	FUNDING PHASI NH D NH R NH U NH C	E GA YEAR 2002 2003 2003 2004	KYTC YEAR	AMOUNT \$1,000,000 \$2,000,000 \$1,500,000 \$5,000,000 \$9,500,000
HARDIN	2002 2002	04 - 20.01 Parent No.: 04 - 20.00	I-65		CONSTRUCT NEW INTERCHANGE ON I-65 TO ACCOMODATE MAJOR DEVELOPMENT POSSIBILITIES SOUTH OF ELIZABETHTOWN. (ADDITIONAL FUNDING FOR C PHASE) Milepoints: From: To:	FUNDING PHASI	E GA YEAR 2005	KYTC YEAR	AMOUNT \$10,000,000 \$10,000,000
HARDIN	2002 2002	04 _ 20.02 Parent No.: 04 _ 20.00	I-65		Scope: PREFINANCD CONVRSN(O) CONSTRUCT NEW INTERCHANGE ON I-65 TO ACCOMODATE MAJOR DEVELOPMENT POSSIBILITIES SOUTH OF ELIZABETHTOWN. (ADDITIONAL FUNDING FOR C PHASE) Milepoints: From: To:	FUNDING PHASI	E GA YEAR 2006	KYTC YEAR	AMOUNT \$5,000,000 \$5,000,000
HARDIN	2000 2000	04 - 124.00 Parent No.: 04 - 124.00	KY-84	.500	Scope: PREFINANCD CONVRSN(O) RECONSTRUCT, INCLUDING CURB AND GUTTER, 0.5 MILE OF KY-84 AT SONORA TO ELIMINATE FLOODING PROBLEMS.(00CCR) Milepoints: From: 25.2 To: 25.7 Scope: RECONSTRUCTION(O)	FUNDING PHASI SP R SP U SP C	E GA YEAR 2002 2002 2003	KYTC YEAR	AMOUNT \$96,000 \$75,000 \$300,000 \$471,000
HARDIN	2002 2002	04 _ 131.00 Parent No.: 04 _ 131.00	-		FEDERAL "TCSP" FUNDING FOR VINE GROVE SIDEWALKS. (02KYD) Milepoints: From: To: Scope: TRANSP ENHANCEMENT(P)	FUNDING PHASI	E GA YEAR 2002	KYTC YEAR Total	AMOUNT \$156,200 \$156,200

Page: 50 21 AUG 2002

COUNTY	IT	EM NO. & PARENT NO	ROUTE	LENGT	H DESCRIPTION	FUND-SC	IEDULING I	NFORMATION	
ARDIN	1996	04 _ 190.00	US-31W	.700	WIDEN FR KY-251 TO KY-1357 IN E-	FUNDING PHAS	E GA YEAR	KYTC YEAR	AMOUNT
		Parent No.:			TOWN	SP C	2004		\$1,720,000
	1996	04 _ 190.00			Milepoints: From: 16.943 To: 17.677 Scope: MAJOR WIDENING(O)			Total	\$1,720,000
ARDIN	2000	04 _ 286.10	I-65	.100	I-65 SOUTHBOUND PORT OF ENTRY	FUNDING PHAS	E GA YEAR	KYTC YEAR	AMOUNT
EFFERSON	2000	Parent No.:			FOR A COMMERCIAL VEHICLE	IM C	2004		\$7,000,000
	1996	04 - 286.00			MONITORING STATION.		2004	T	
					Milepoints: From: To:			Total	\$7,000,000
					Milepoints: From: To:				
					Scope: WEIGH STA REHAB(P)				
			KY-313	6.000	KY-313 EXTENSION; VINE GROVE				
IARDIN /IEADE	2000	04 _ 297.20	K1-515	0.000	TO US60 (SECTION I)	FUNDING PHAS		KYTC YEAR	AMOUNT
NEADE	1998	Parent No.: 04 - 297.10			(98CCR)(00CCR)(02CCR)	STP D	2002		\$1,250,000
	1000	04 - 201.10			Milepoints: From: To:	STP R	2004		\$4,500,000
					Milepoints: From: To:	STP U	2005		\$1,800,000
					Scope: NEW ROUTE(O)	SP C	2006		\$18,000,000
					· ,			Total	\$25,550,000
		04 050.00	WK-9001	.100	RECONSTRUCT WESTERN KY			KYTC YEAR	AMOUNT
ARDIN	2000	04 _ 958.00	WK-9001	.100	PKWAY EB LANE @ I-65 NB ON-	FUNDING PHAS		KTIC YEAR	
	1996	Parent No.: 99 _ 206.20				HES C	2002		\$230,000
		10 1 200.20			(2000BOP)(TO BE LET WITH 4- 2019.00)			Total	\$230,000
					Milepoints: From: 136.55 To: 136.65 Scope: SAFETY-HAZARD ELIM(P)				
IARDIN	2000	04 - 959.00	KY-251	3.600	KY-251 FROM RING ROAD, NCL OF	FUNDING PHAS	E GA YEAR	KYTC YEAR	AMOUNT
		Parent No.:			ELIZABETHTOWN, TO KY-434;	HES R	2002	2003	\$25,000
	1996	99 - 206.20			CONSTRUCT GUARDRAIL AND FLATTEN SLOPES(2000BOP)	HES U	2002	2003	\$15,000
					Milepoints: From: 2.722 To: 6.326	HES C	2003		\$100,000
					Scope: SAFETY-HAZARD ELIM(P)			Total	\$140,000
					, · · · · · · · · · · · · · · · · · · ·				φ i 4 0,000
IARDIN	2000	04 _ 966.00	KY-220	.200	LOWER VERTICAL CURVE ON KY-	FUNDING PHAS	E GA YEAR	KYTC YEAR	AMOUNT
		Parent No.:			220 AT DECKARD SCHOOL RD TO IMPROVE SIGHT DISTANCE.	HES C	2002		\$350,000
	1996	99 _ 206.10			(2000BOP)			Total	. ,
					Milepoints: From: 15.8 To: 16			. 5101	\$350,000
					Scope: SAFETY-HAZARD ELIM(P)				
ARDIN	1998	04 _ 2003.00	US-31W	2.700	US-31W FROM MP 30.31, BEGIN	FUNDING PHAS	E GA YEAR	KYTC YEAR	AMOUNT
		Parent No.:			PCC PAVEMENT TO MP 33.04, MEADE CO. LINE (TO BE LET WITH	SP C	2005		\$6,500,000
	1996	99 - 278.00			4-2006.00)			Total	\$6,500,000
					Milepoints: From: 30.31 To: 33.04				
					Scope: PAVEMENT REHAB-PRI(P)				
IARDIN	1000	04 2007 00	US-31WB	3.000	US-31WB FROM MP 0.946, US-62	FUNDING PHAS		KVTC VEAD	AMOUNT
	1998	04 _ 2007.00 Parent No.:		0.000	TO MP 3.758, US-31W			ATTO TEAN	
	1998	04 - 2007.00			Milepoints: From: .946 To: 3.758	SP D	2003		\$85,000
					Scope: PAVEMENT REHAB-PRI(P)			Total	\$85,000
			1.05	1 500				10/2010-1-	A. A. C. C. L. 197
IARDIN	2002	04 _ 2017.00	I-65	4.500	RECONSTRUCT THE PAVEMENT ON I-65 FROM MP 97.5 TO MP 102.0	FUNDING PHAS		KYTC YEAR	AMOUNT
	2002	Parent No.: 04 - 2017.00			(MULDRAUGH HILL).	IM D	2003		\$250,000
	2002	04 - 2017.00			Milepoints: From: 97.5 To: 102	IM C	2005		\$6,000,000
					Scope: PAVEMENT REHAB-INT(P)			Total	\$6,250,000
			1.05					10/20	
ARDIN	2002	04 _ 2017.01	I-65	4.500	RECONSTRUCT THE PAVEMENT ON I-65 FROM MP 97.5 TO MP 102.0	FUNDING PHAS		KYTC YEAR	AMOUNT
	2002	Parent No.:			(MULDRAUGH HILL). (ADDITIONAL	IM C	2006		\$12,000,000
	2002	04 _ 2017.00			FUNDING FOR C PHASE)			Total	\$12,000,000
					Milepoints: From: 97.5 To: 102				
					Scope: PREFINANCD CONVRSN(P)	1			

Page: 51 21 AUG 2002

COUNTY	IT	EM NO. & PARENT NO	ROUTE	LENGTH	DESCRIPTION	FUND-SCHEDULING INFORMATION	
HARDIN MEADE	1998 1998	04 _ 5002.00 Parent No.: 04 _ 5002.00	US-31W	.720	CORRECT ROCKFALL HAZARD @ MP 33.0 TO 33.34 SB, MP 33.34 TO MP 33.48 SB, & MP 33.68 TO MP 33.76 NB, & MP 3.6 TO MP 3.8 IN MEADE CO.	FUNDING PHASE GA YEAR KYTC YEAR AMOUNT SP C 2002 \$1,500,00 Total \$1,500,00	
				I	Milepoints: From: 33.04 To: 33.76 Milepoints: From: 3.627 To: 3.827 Scope: ROCKFALL MITIGTN(P)		
IARDIN	1998 1998	04 _ 5003.00 Parent No.: 04 _ 5003.00	BG-9002		CORRECT ROCKFALL HAZARD @ MP 3.2 TO 3.5 Vilepoints: From: 3.2 To: 3.5 Scope: ROCKFALL MITIGTN(P)	FUNDING PHASE GA YEAR KYTC YEAR AMOUNT SP D 2006 \$65,00 Total \$65,00	
IARDIN	1998 1998	04 _ 5004.00 Parent No.: 04 _ 5004.00	BG-9002	.100	CORRECT ROCKFALL HAZARD @ MP 5.2 TO 5.3 Wilepoints: From: 5.2 To: 5.3 Scope: ROCKFALL MITIGTN(P)	FUNDING PHASE GA YEAR KYTC YEAR AMOUNT SP R 2002 \$25,00 SP C 2005 \$750,00 Total \$775,00	00
IARDIN	1998 1998	04 _ 5005.00 Parent No.: 04 _ 5005.00	I-65		CORRECT ROCKFALL HAZARD @ MP 96.8 TO 97.2 SB Vilepoints: From: 96.8 To: 97.2 Scope: ROCKFALL MITIGTN(P)	FUNDING PHASE GA YEAR KYTC YEAR AMOUNT SP D 2006 \$100,00 Total \$100,00	
IARDIN	1998 1998	04 _ 7010.00 Parent No.: 04 _ 7010.00	KY-3005		EXTEND RING ROAD (KY 3005) FROM US 62, SOUTHWEST OF ELIZABETHTOWN, TO THE WESTERN KENTUCKY PARKWAY, INCLUDING A DIAMOND INTERCHANGE. (98CCN) Villepoints: From: To: Scope: NEW ROUTE(O)	FUNDING PHASE GA YEAR KYTC YEAR AMOUNT SP R 2003 \$1,000,00 SP U 2004 \$750,00 SP C 2005 \$18,000,00 Total \$19,750,00 \$19,750,00	00 00
ARDIN	1998 1998	04 - 7020.00 Parent No.: 04 - 7020.00	KY-1600		RELOCATE INTERSECTION OF WOODLAND DRIVE AT US-31W. (CITY OF E-TOWN RESPONSIBLE FOR ALL PHASES) (KYTC TO PROVIDE A TOTAL OF \$510,000 AS PER AGREEMENT) (98CCN) Villepoints: From: 0 To: .2 Scope: SAFETY(P)	FUNDING PHASE GA YEAR KYTC YEAR AMOUNT STP C 2003 \$460,00 Total \$460,00	
ARDIN	1998 1998	04 _ 7030.00 Parent No.: 04 _ 7030.00	KY-251	١	EXTEND MILES STREET FROM PEAR ORCHARD TO RING ROAD. (98CCN) Villepoints: From: 1.185 To: 2.722 Scope: RECONSTRUCTION(O)	FUNDING PHASE GA YEAR KYTC YEAR AMOUNT SP R 2005 \$1,500,00 SP U 2006 \$2,000,00 Total \$3,500,00 \$3,500,00	00
ARDIN	2000 2000	04 _ 8003.00 Parent No.: 04 _ 8003.00	-		CONSTRUCT TOWNE MALL BYPASS FROM KY-3005 TO US-31W @ WISE LANE (00CCN) Vilepoints: From: To: Scope: BYPASS(O)	FUNDING PHASE GA YEAR KYTC YEAR AMOUNT SP U 2002 \$750,00 SP C 2003 \$3,300,00 Total \$4,050,00 \$4,050,00	00
ARDIN	2002 2002	04 . 8102.00 Parent No.: 04 . 8102.00	KY-3005		CONSTRUCTION OF TURNING LANES ON KY-3005 (RING ROAD) BETWEEN US-31W AND PEAR ORCHARD ROAD. (02CCN) Vilepoints: From: 4.642 To: 5.9 Scope: SAFETY(P)	FUNDING PHASE GA YEAR KYTC YEAR AMOUNT SP C 2003 \$750,00 Total \$750,00	
ARDIN	2002 2002	04 _ 8103.00 Parent No.: 04 _ 8103.00	-		CONSTRUCT A NEW CONNECTOR ROAD FROM KY-313 AT RADCLIFF WEST OF US-31W TO THE ELIZABETHTOWN BYPASS (RING ROAD). (02CCN) Vilepoints: From: To: Scope: NEW ROUTE(O)	FUNDING PHASE GA YEAR KYTC YEAR AMOUNT STP R 2005 \$11,500,00 STP U 2006 \$8,000,00 STP C 2008 \$42,000,00 Total \$61,500,00	00 00

Page: 52 21 AUG 2002

2000 1996	11 _ 114.00 Parent No.:	US-421	1.200						
	99 - 302.01			INSTALL TRAFFIC SIGNAL SYSTEMS ON US-421 IN HARLAN FROM ISLAND STREET TO US-119 NORTH. (2000BOP)	STP	PHASE C	GA YEAR 2002	KYTC YEAR	AMOUNT \$116,000 \$116,000
				Milepoints: From: 16.7 To: 17.9 Scope: SIGNAL SYS IMPROVE(P)					\$110,000
1996 1996	11 _ 254.00 Parent No.: 11 _ 254.00	US-421	3.100	HARLAN-VA. STATE LINE; RECONSTRUCT FROM 0.40 MILE EAST OF THE US-421 AND KY-1137 INTERSECTION TO BARN BRANCH.	FUNDING F	PHASE C	GA YEAR 2002		AMOUNT \$19,451,504 \$19,451,504
				Milepoints: From: 3.832 To: 6.962 Scope: RELOCATION(O)				- Otal	\$13,401,504
1996	11 _ 269.00	US-421	3.800	HARLAN-VA. STATE LINE; RECONSTRUCT US-421 FROM BARN BRANCH TO VIRGINIA STATE				KYTC YEAR	AMOUNT
1996	Parent No.: 11 - 269.00								\$430,000
				Milepoints: From: 0 To: 3.832 Scope: MAJOR WIDENING(O)	3r	C	2006	Total	\$10,000,000 \$10,430,000
1996	11 _ 1049.00	KY-1601	.100	BRIDGE AND APPROACHES AT	FUNDING F	HASE	GA YEAR	KYTC YEAR	AMOUNT
4000	Parent No.:			(B74)	BRX	R	2002		\$55,000
1996	11 - 1049.00			Milepoints: From: 1.067 To: 1.167	BRX	U	2002		\$55,000
				Scope: BRIDGE REPLACEMENT(P)	BRX	C	2003	Total	\$300,000 \$410,000
2000	11 _ 1052.00	KY-3455	.100	REPLACE BRIDGE & APPROACHES	FUNDING F	HASE	GA YEAR	KYTC YEAR	AMOUNT
2000				CUMBERLAND RIVER 0.1MI S KY-	BRX	R	2003		\$350,000
2000	11 1 1002.00								\$85,000 \$815,000
				Milepoints: From: .652 10: .752 Scope: BRIDGE REPLACEMENT(P)	BIXX	U	2004	Total	\$1,250,000
2002	11 _ 1058.00	KY-219 .100	.100		FUNDING F	HASE	GA YEAR	KYTC YEAR	AMOUNT
2002				2007. (SR=45.0)	BRX	D	2004		\$100,000
2002	11 - 1000.00			Milepoints: From: 2.4 To: 2.5					\$400,000 \$75,000
				Scope: BRIDGE REPLACEMENT(P)					\$525,000
								Total	\$1,100,000
2002	11 _ 1061.00	KY-413	.100	REPLACE BRIDGE OVER	FUNDING F	HASE	GA YEAR	KYTC YEAR	AMOUNT
2002				JCT. KY-840. (SR=25.1)	BRX	D	2005		\$100,000
				Milepoints: From: .02 To: .12					\$75,000 \$150,000
				Scope: BRIDGE REPLACEMENT(P)	BRX	c			\$270,000
								Total	\$595,000
2002	11 _ 1062.00 Parent No.: 11 _ 1062.00	KY-1780	.100	REPLACE BRIDGE OVER SALT TRACE BRANCH (B157) 1.0MI W JCT. KY-221. (SR=18.1)	L			KYTC YEAR	AMOUNT
2002					BRX	D	2005		\$100,000
				Milepoints: From: .98 To: 1.08					\$50,000 \$25,000
				Scope: BRIDGE REPLACEMENT(P)	BRX	c	2007		\$25,000
						-		Total	\$475,000
1998		KY-179		RECONSTRUCT EXISTING KY-179 FROM US 119 TO SOUTHEAST				KYTC YEAR	AMOUNT
1998	Parent No.: 11 _ 7030.00			COMMUNITY COLLEGE. (98CCN) Milepoints: From: 7.58 To: 8.05	SP	С	2002	Total	\$960,000 \$960,000
	1996 1996 1996 2000 2000 2002 2002 2002 2002 2002 2	Parent No.: 1996 11 254.00 1996 11 269.00 Parent No.: 1996 11 269.00 1996 11 269.00 1996 11 269.00 1996 11 269.00 1996 11 1049.00 Parent No.: 11 1049.00 2000 11 1052.00 2000 11 1052.00 2002 11 1058.00 Parent No.: 2002 11 1058.00 Parent No.: 2002 11 1061.00 Parent No.: 2002 11 1061.00 Parent No.: 2002 11 1061.00 Parent No.: 2002 11 1062.00 Parent No.: 2002 11 1062.00 Parent No.: 2002 11 1062.00 Parent No.: 2002 11 1062.00	Parent No.: 11 254.00 1996 11 269.00 US-421 1996 11 269.00 US-421 1996 11 269.00 KY-1601 1996 11 1049.00 KY-1601 1996 11 1049.00 KY-1601 2000 11 1052.00 KY-3455 2000 11 1052.00 KY-219 Parent No.: 2002 11 1058.00 Parent No.: 2002 11 1058.00 Parent No.: 2002 11 1061.00 Parent No.: 2002 11 1062.00 Parent No.: 2002 11 1062.00	Parent No:: 11 254.00 1996 11 269.00 US-421 3.800 Parent No:: 1996 11 269.00 US-421 3.800 1996 11 1049.00 KY-1601 .100 Parent No:: 11 1049.00 KY-1601 .100 Parent No:: 11 1052.00 KY-3455 .100 2000 11 1052.00 KY-3455 .100 Parent No:: 2000 11 1052.00 KY-219 .100 2002 11 1058.00 KY-219 .100 Parent No:: 2002 11 1061.00 KY-413 .100 2002 11 1061.00 KY-1780 .100 Parent No:: 2002 11 .1062.00 KY-1780 .100 2002 11 .1062.00 KY-179 .100 Parent No:: 11 .1062.00 KY-179 .100 Parent No:: 11 .1062.00 KY-179 .100	Parent No.: Parent No.: Parent No.: Parent No.: 1996 11 269.00 US-421 3.800 HARLAN-VA. STATE LINE; RECONSTRUCT US-421 FROM BARN BRANCH TO VIRGINIA STATE LINE 1996 11 269.00 US-421 3.800 HARLAN-VA. STATE LINE; RECONSTRUCT US-421 FROM BARN BRANCH TO VIRGINIA STATE LINE 1996 11 1049.00 KY-1601 .100 BRIDGE AND APPROACHES AT JONES CREEK 1.2 S OF JCT. KY38 (874) 1996 11 1049.00 KY-1601 .100 BRIDGE AND APPROACHES AT JONES CREEK 1.2 S OF JCT. KY38 (874) 2000 11 1052.00 KY-3455 .100 REPLACE BRIDGE & APPROACHES AT CLOVER FORK OF CLIMBERLAND RIVER 0.1MI S KY- 38 (THE YAGES' BRIDGE NEDACHES AT JONES CREEK 1.2 S OF JCT. KY- 38 (THE YAGES' BRIDGE NEDACHES AT LOVER FORK OF CLIMBERLAND RIVER 0.500 2002 11 .1058.00 KY-219 .100 REPLACE BRIDGE OVER WALLINS CREEK (B45) 2.0MI S OF JCT. KY- 2007, (SR-45.0) 2002 11 .1061.00 KY-413 .100 REPLACE BRIDGE OVER CLIMBERLAND RIVER (B99.0.1MI N JCT. KY-340, (SR-25.1) 2002 11 .1061.00 KY-1780 .100 REPLACE BRIDGE OVER CLIMBERLAND RIVER (B99.0.1MI N JCT. KY-240, (SR-25.1) </td <td>Parent No.: RECONSTRUCT FROM 0.40 MILE EAST OF THE US-21 AND KY-1137 INTERSECTION TO BARN BRANCH. SP 1996 11 - 254.00 INTERSECTION TO BARN BRANCH. SP 1996 11 - 269.00 US-421 3.800 HARLAN-VA. STATE LINE: RECONSTRUCT US-421 FROM BARN BRANCH TO VIRGINIA STATE LINE FUNDING F 1996 11 - 269.00 US-421 3.800 HARLAN-VA. STATE LINE: RECONSTRUCT US-421 FROM BARN BRANCH TO VIRGINIA STATE LINE FUNDING F 1996 11 - 1049.00 KY-1601 .100 BRIDGE AND APPROACHES AT JONES CREEK 1.2 S OF JCT. KY33 (B74) FUNDING F 1996 11 - 1049.00 KY-4601 .100 BRIDGE REPLACEMENT(P) BRX BRX 2000 11 - 1052.00 KY-455 .100 REPLACE BRIDGE & APPROACHES AT CLOVER PORK OF CUMBERLAND RIVER 0.110 S KY- 38 (THE 'AGES' BRIDGE REPLACEMENT(P) FUNDING F 2002 11 - 1058.00 KY-219 .100 REPLACE BRIDGE OVER WALLINS CREEK (#65) 2.0MI S OF JCT. KY- 2007. (SR=45.0) FUNDING F 2002 11 - 1061.00 KY-413 .100 REPLACE BRIDGE OVER WALLINS CREEK (#65) 2.0MI S OF JCT. KY- 2007. (SR=45.0) FUNDING F 2002 11 - 1061.00 KY-413 .</td> <td>Parent No.: RECONSTRUCT FROM 0.40 MILE EAST OF HE US-421 MOK V-1131 INTERSECTION TO BARN BRANCH. SP C 1996 11 269.00 US-421 3.800 HARLAN-VA. STATE LINE: RECONSTRUCT US-421 FROM BARN BRANCH TO VIRGINA STATE UNE FUNDING PHASE 1996 11 269.00 US-421 3.800 HARLAN-VA. STATE LINE: RECONSTRUCT US-421 FROM BARN BRANCH TO VIRGINA STATE UNE FUNDING PHASE 1996 11 049.00 KY-1601 .100 BRIDGE AND APPROACHES AT JONES CREEK 1.2 S OF JCT. KY38 (874) FUNDING PHASE 2000 11 1049.00 KY-1601 .100 BRIDGE AND APPROACHES AT JONES CREEK 1.2 S OF JCT. KY38 (874) FUNDING PHASE 2000 11 1052.00 KY-3455 .100 REPLACE BRIDGE & APPROACHES AT CLOVER FORK OF CUMBERIAND RIVER 0 INI S KY- CUMBERIAND RIVER 0 INI S KY- CUMBERIAND RIVER 0 INI S KY- 2007. (SR-45.0) FUNDING PHASE 2002 11 1052.00 KY-219 .100 REPLACE BRIDGE OVER WALLINS COMEWALINE: From: 52 TC: X2 Scope: BRIDGE REPLACEMENT(P) BRX BRX</td> <td>Parent No:: RECONSTRUCT FNOM 0.40 MLE EAST OF THE US-421 AND KY+1137 INTERRECTION TO BARN BRANCH. SP C 2002 11 . 258.00 US-421 Parent No:: 3.800 HAELANAY, STATE LINE: Soope: RELOCATION(O) FUNDING PHASE GA YEAR 1996 11 . 269.00 US-421 Parent No:: 3.800 HAELANAY, STATE LINE: Soope: MAJOR WIDENING(O) FUNDING PHASE GA YEAR 1996 11 . 104.00 KY-1601 .100 BRIOGE AND APPROACHES AT JONES CREEK 1.2 SOF JCT. KY33 FUNDING PHASE GA YEAR 1996 11 . 104.00 KY-1601 .100 BRIOGE AND APPROACHES AT JONES CREEK 1.2 SOF JCT. KY33 FUNDING PHASE GA YEAR 2000 11 . 1052.00 KY-3455 .100 REPLACE BRIDGE APPROACHES AT CLOVER FORK OF CUMBERLAND RIVER 0.1M SKY 30 (THE AGES BRIDGE REPLACEMENT(P) FUNDING PHASE GA YEAR 2000 11 . 1052.00 KY-219 .100 REPLACE BRIDGE COVER WALLINS CREEK (L453 JCAM S OF JCT. KY- ZOOY, (RF-45.0) FUNDING PHASE GA YEAR 2002 11 . 1058.00 KY-219 .100 REPLACE BRIDGE OVER WALLINS CREEK (L453 JCAM S OF JCT. KY- ZOOY, (RF-45.0) FUNDING PHASE GA YEAR 2002</td> <td>Parent No:: Parent No::</td>	Parent No.: RECONSTRUCT FROM 0.40 MILE EAST OF THE US-21 AND KY-1137 INTERSECTION TO BARN BRANCH. SP 1996 11 - 254.00 INTERSECTION TO BARN BRANCH. SP 1996 11 - 269.00 US-421 3.800 HARLAN-VA. STATE LINE: RECONSTRUCT US-421 FROM BARN BRANCH TO VIRGINIA STATE LINE FUNDING F 1996 11 - 269.00 US-421 3.800 HARLAN-VA. STATE LINE: RECONSTRUCT US-421 FROM BARN BRANCH TO VIRGINIA STATE LINE FUNDING F 1996 11 - 1049.00 KY-1601 .100 BRIDGE AND APPROACHES AT JONES CREEK 1.2 S OF JCT. KY33 (B74) FUNDING F 1996 11 - 1049.00 KY-4601 .100 BRIDGE REPLACEMENT(P) BRX BRX 2000 11 - 1052.00 KY-455 .100 REPLACE BRIDGE & APPROACHES AT CLOVER PORK OF CUMBERLAND RIVER 0.110 S KY- 38 (THE 'AGES' BRIDGE REPLACEMENT(P) FUNDING F 2002 11 - 1058.00 KY-219 .100 REPLACE BRIDGE OVER WALLINS CREEK (#65) 2.0MI S OF JCT. KY- 2007. (SR=45.0) FUNDING F 2002 11 - 1061.00 KY-413 .100 REPLACE BRIDGE OVER WALLINS CREEK (#65) 2.0MI S OF JCT. KY- 2007. (SR=45.0) FUNDING F 2002 11 - 1061.00 KY-413 .	Parent No.: RECONSTRUCT FROM 0.40 MILE EAST OF HE US-421 MOK V-1131 INTERSECTION TO BARN BRANCH. SP C 1996 11 269.00 US-421 3.800 HARLAN-VA. STATE LINE: RECONSTRUCT US-421 FROM BARN BRANCH TO VIRGINA STATE UNE FUNDING PHASE 1996 11 269.00 US-421 3.800 HARLAN-VA. STATE LINE: RECONSTRUCT US-421 FROM BARN BRANCH TO VIRGINA STATE UNE FUNDING PHASE 1996 11 049.00 KY-1601 .100 BRIDGE AND APPROACHES AT JONES CREEK 1.2 S OF JCT. KY38 (874) FUNDING PHASE 2000 11 1049.00 KY-1601 .100 BRIDGE AND APPROACHES AT JONES CREEK 1.2 S OF JCT. KY38 (874) FUNDING PHASE 2000 11 1052.00 KY-3455 .100 REPLACE BRIDGE & APPROACHES AT CLOVER FORK OF CUMBERIAND RIVER 0 INI S KY- CUMBERIAND RIVER 0 INI S KY- CUMBERIAND RIVER 0 INI S KY- 2007. (SR-45.0) FUNDING PHASE 2002 11 1052.00 KY-219 .100 REPLACE BRIDGE OVER WALLINS COMEWALINE: From: 52 TC: X2 Scope: BRIDGE REPLACEMENT(P) BRX BRX	Parent No:: RECONSTRUCT FNOM 0.40 MLE EAST OF THE US-421 AND KY+1137 INTERRECTION TO BARN BRANCH. SP C 2002 11 . 258.00 US-421 Parent No:: 3.800 HAELANAY, STATE LINE: Soope: RELOCATION(O) FUNDING PHASE GA YEAR 1996 11 . 269.00 US-421 Parent No:: 3.800 HAELANAY, STATE LINE: Soope: MAJOR WIDENING(O) FUNDING PHASE GA YEAR 1996 11 . 104.00 KY-1601 .100 BRIOGE AND APPROACHES AT JONES CREEK 1.2 SOF JCT. KY33 FUNDING PHASE GA YEAR 1996 11 . 104.00 KY-1601 .100 BRIOGE AND APPROACHES AT JONES CREEK 1.2 SOF JCT. KY33 FUNDING PHASE GA YEAR 2000 11 . 1052.00 KY-3455 .100 REPLACE BRIDGE APPROACHES AT CLOVER FORK OF CUMBERLAND RIVER 0.1M SKY 30 (THE AGES BRIDGE REPLACEMENT(P) FUNDING PHASE GA YEAR 2000 11 . 1052.00 KY-219 .100 REPLACE BRIDGE COVER WALLINS CREEK (L453 JCAM S OF JCT. KY- ZOOY, (RF-45.0) FUNDING PHASE GA YEAR 2002 11 . 1058.00 KY-219 .100 REPLACE BRIDGE OVER WALLINS CREEK (L453 JCAM S OF JCT. KY- ZOOY, (RF-45.0) FUNDING PHASE GA YEAR 2002	Parent No:: Parent No::

Page: 53 21 AUG 2002

COUNTY	IT	EM NO. & PARENT NO	ROUTE	LENGT	H DESCRIPTION	FUND-SCH	EDULING INFORMATION	
HARRISON	1996	06 _ 119.02	US-27	3.500	PARIS-COVINGTON; WEST US27 CYNTHIANA BYPASS	FUNDING PHASE	GA YEAR KYTC YEAR	AMOUNT
	1996	Parent No.: 06 - 119.02			(98CCR)(00CCR)	SP R	2002	\$3,000,000
	1990	00 - 119.02			Milepoints: From: To:	SP U	2002	\$1,000,000
					Scope: BYPASS(O)	SP C	2004	\$25,000,000
							Total	\$29,000,000
HARRISON	1996	06 _ 1043.00	CR-1062	.100	ROBINSON-UNION ROAD; BRIDGE	FUNDING PHASE	GA YEAR KYTC YEAR	AMOUNT
		Parent No.:			AND APPROACHES AT SOUTH FORK LICKING RIVER (C26). (NON-	BRZ R	2003	\$400,000
	1996	06 _ 1043.00			COMPLIANCE COUNTY)	BRZ U	2003	\$100,000
					Milepoints: From: To:	BRZ C	2006	\$2,200,000
					Scope: BRIDGE REPLACEMENT(P)		Total	\$2,700,000
HARRISON	2002	06 _ 1052.00	KY-356	.100	REPLACE BRIDGE OVER MILL	FUNDING PHASE	GA YEAR KYTC YEAR	AMOUNT
		Parent No .:			CREEK (B30) 2.5MI W OF JCT. KY- 36. (SR=33.3)	BRX D	2005	\$175,000
	2002	06 - 1052.00			Milepoints: From: 12 To: 12.1	BRX R	2007	\$200,000
					Scope: BRIDGE REPLACEMENT(P)	BRX U	2007	\$150,000
						BRX C	2008	\$900,000
							Total	\$1,425,000
HARRISON	2002	06 _ 1053.00	US-27	.100	REPLACE BRIDGE OVER CSX RR	FUNDING PHASE	GA YEAR KYTC YEAR	AMOUNT
		Parent No .:			(B02) 0.5MI N OF N-JCT. US-62. (SR=26.9)	BRO D	2003	\$450,000
	2002	06 - 1053.00			Milepoints: From: 6.278 To: 6.378	BRO R	2005	\$750,000
					Scope: BRIDGE REPLACEMENT(P)	BRO U	2005	\$400,000
					BRO C	2007	\$5,000,000	
							Total	\$6,600,000
HART 1998 04	04 _ 11.00	I-65	1.100	CONSTRUCT NEW I-65	FUNDING PHASE	GA YEAR KYTC YEAR	AMOUNT	
		Parent No.:			NORTHBOUND REST AREA IN HART	IM C	2002	\$5,350,000
	1998	04 - 11.00			COUNTY. (TO BE LET WITH 4-11.10)		Total	\$5,350,000
					Milepoints: From: 59.5 To: 60.6 Scope: REST AREA REHAB(P)		, etc.	\$3,330,000
	1000		I-65	1.100	CONSTRUCT NEW I-65	FUNDING PHASE		AMOUNT
IART	1998	04 _ 11.10 Parent No.:	1-05	1.100	SOUTHBOUND REST AREA IN HART			AMOUNT
	1998	04 - 11.10			COUNTY. (TO BE LET WITH 4-11.00)	IM C	2002	\$5,800,000
					Milepoints: From: 59.5 To: 60.6 Scope: REST AREA REHAB(P)		Total	\$5,800,000
					, , , , , , , , , , , , , , , , , , , ,			
IART	2000	04 _ 13.00	I-65	3.000	TENN. STATE LINE- ELIZABETHTOWN; WIDEN TO 6-		GA YEAR KYTC YEAR	AMOUNT
	2000	Parent No.: 04 _ 13.00			LANES FROM 0.4MI N OF THE KY	NH R	2003	\$500,000
	2000	04 _ 10.00			218 I-CHNG TO 0.1MI S OF THE GREEN RIVER BRIDGE (B31)	NH U	2003	\$500,000
					Milepoints: From: 58 To: 61		Total	\$1,000,000
					Scope: MAJOR WIDENING(O)			
IART	2000	04 - 14.00	I-65	3.300	TENN. STATE LINE-	FUNDING PHASE	GA YEAR KYTC YEAR	AMOUNT
	2000	04 - 14.00 Parent No.:	-		ELIZABETHTOWN; WIDEN TO 6-	NH R	2002 2003	\$500,000
	2000	04 - 14.00			LANES FROM 0.1MI S OF THE GREEN RIVER BRIDGE (B31) TO	NH U	2002 2003	\$500,000
					0.1MI N OF THE US 31W BRIDGE		Total	\$1,000,000
					(B27) Milepoints: From: 61 To: 64.3			φ1,000,000
					Scope: MAJOR WIDENING(O)			
HART	2000	04 _ 15.00	I-65	6.700	TENN. STATE LINE-	FUNDING PHASE	GA YEAR KYTC YEAR	AMOUNT
	_000	Parent No.:			ELIZABETHTOWN; WIDEN TO 6-	NH R	2003	\$500,000
	2000	04 - 15.00			LANES FROM 0.1MI N OF THE US 31W BRIDGE (B27) TO 0.6MI N OF	NH U	2003	\$500,000
					THE KY 728 BRIDGE.		Total	\$1,000,000
					Milepoints: From: 64.3 To: 71			÷.,000,000
					Scope: MAJOR WIDENING(O)			

Page: 54 21 AUG 2002

KENTUCKY TRANSPORTATION CABINET SIX YEAR HIGHWAY PLAN FY-2008

2002 THRU FY-

COUNTY	IT	EM NO. & PARENT NO	ROUTE	LENGT	H DESCRIPTION	FUND-SCHEDULING INFORMATION	
HART LARUE	2000 2000	04 _ 16.00 Parent No.: 04 _ 16.00	I-65	5.000	TENN. STATE LINE- ELIZABETHTOWN; WIDEN TO 6- LANES FROM 0.6MI N OF THE KY 728 BRIDGE TO 0.1MI N OF KY 224. Milepoints: From: 71 To: 74.622 Milepoints: From: 74.622 To: 76 Scope: MAJOR WIDENING(O)	FUNDING PHASE GA YEAR KYTC YEAR AMOUNT NH R 2005 \$500, NH U 2005 \$500, Total \$1,000, \$1,000,	000 000
HART	1996 1996	04 _ 194.00 Parent No.: 04 _ 194.00	US-31W	1.200	WIDEN US-31W TO THREE LANES, INCLUDING CURB & GUTTER AND SIDEWALKS, FROM NEW ROAD TO LOUISVILLE BEDDING CO. IN MUNFORDVILLE NORTH TO I-65. Milepoints: From: 10.949 To: 12.149 Scope: MINOR WIDENING(O)	FUNDING PHASE GA YEAR KYTC YEAR AMOUNT SP U 2003 \$100, SP C 2004 \$1,800, Total \$1,900,	000 000
HART	2002 2002	04 - 8101.00 Parent No.: 04 - 8101.00	KY-88	17.000	PLANNING STUDY FOR KY-88 FROM MUNFORDVILLE TO NOLIN LAKE TO DETERMINE SCOPE AND PRIORITIES FOR FUTURE IMPROVEMENTS. (02CCN) Milepoints: From: 0 To: 17 Scope: SCOPING STUDY(O)	FUNDING PHASE GA YEAR KYTC YEAR AMOUNT SP P 2003 \$250, Total \$250,	.000
HENDERSON	1998 1996	02 _ 79.02 Parent No.: 02 _ 79.00	US-60	5.300	PADUCAH-HENDERSON; RECONSTRUCT US60 FROM CORYDON TO THE HENDERSON BYPASS (KY425) Milepoints: From: 4.8 To: 8.71 Scope: RECONSTRUCTION(O)	FUNDING PHASE GA YEAR KYTC YEAR AMOUNT STP D 2002 \$1,600, STP R 2005 \$4,000, STP U 2005 \$2,000, STP C 2007 \$6,000, Total \$13,600, \$13,600,	000 000 000 000
HENDERSON	2002 1998	02 _ 79.03 Parent No.: 02 _ 79.02	US-60	5.300	PADUCAH-HENDERSON; RECONSTRUCT US60 FROM CORYDON TO THE HENDERSON BYPASS (KY425). (ADDITIONAL FUNDING FOR C PHASE) Milepoints: From: 4.8 To: 8.71 Scope: PREFINANCD CONVRSN(O)	FUNDING PHASE GA YEAR KYTC YEAR AMOUNT STP C 2008 \$5,000, Total \$5,000,	000
HENDERSON	1998 1996	02 . 79.10 Parent No.: 02 . 79.00	US-60	3.000	PADUCAH-HENDERSON; CONSTRUCT US60 BYPASS OF CORYDON Milepoints: From: To: Scope: NEW ROUTE(O)	FUNDING PHASE GA YEAR KYTC YEAR AMOUNT STP D 2004 \$1,200, STP R 2006 \$2,500, STP U 2006 \$1,500, STP C 2008 \$5,000, Total \$10,200, \$10,200,	000 000 000 000
IENDERSON	2000 2000	02 _ 108.00 Parent No.: 02 _ 108.00	US-41	1.000	US-41 BRIDGES OVER THE OHIO RIVER @ HENDERSON (B7); JOINT PROJECT WITH INDIANA TO WASH AND PAINT NORTHBOUND STRUCTURE. Milepoints: From: 19.243 To: 20.271 Scope: BRIDGE PAINTING(P)	FUNDING PHASE GA YEAR KYTC YEAR AMOUNT NH C 2005 \$2,500, Total \$2,500,	.000
IENDERSON	2000 2000	02 _ 109.00 Parent No.: 02 _ 109.00	US-41	1.000	US-41 BRIDGES OVER THE OHIO RIVER @ HENDERSON (B7); JOINT PROJECT WITH INDIANA TO WASH AND PAINT SOUTHBOUND STRUCTURE. Milepoints: From: 19.243 To: 20.271 Scope: BRIDGE PAINTING(P)	FUNDING PHASE GA YEAR KYTC YEAR AMOUNT NH C 2006 \$2,500, Total \$2,500,	.000
IENDERSON	1998 1998	02 _ 126.00 Parent No.: 02 _ 126.00	US-60	1.700	RECONSTRUCT US-60 FROM KY- 425 TO US-41A IN WEST HENDERSON TO ALLEVIATE TRAFFIC FLOW PROBLEMS NEAR INDUSTRIAL AREA. Milepoints: From: 8.71 To: 10.435 Scope: RECONSTRUCTION(O)	FUNDING PHASE GA YEAR KYTC YEAR AMOUNT STP R 2002 \$3,000, STP U 2003 \$4,000, STP C 2004 \$9,000, Total \$16,000, \$16,000,	000 000 000

Page: 55 21 AUG 2002

COUNTY	п	EM NO. & PARENT NO	ROUTE	LENGT	H DESCRIPTION	FUND-SCHEDULING INFORMATION	
HENDERSON	2002 1998	02 _ 126.01 Parent No.: 02 _ 126.00	US-60	1.700	RECONSTRUCT US-60 FROM KY- 425 TO US-41A IN WEST HENDERSON TO ALLEVIATE TRAFFIC FLOW PROBLEMS NEAR INDUSTRIAL AREA. (SUPPLEMENTAL "KYD" FUNDING FOR R PHASE) (02KYD)	FUNDING PHASE GA YEAR KYTC YEAR AMOUNT KYD R 2002 \$625,00 Total \$625,00	
					Milepoints: From: 8.71 To: 10.435 Scope: RECONSTRUCTION(O)		
HENDERSON	2000 2000	02 - 140.00 Parent No.: 02 - 140.00	US-41A	1.200	WIDEN GREEN STREET TO PROVIDE CONTINUOUS 2 WAY LEFT TURN LANE FROM US 60 TO US 41 IN HENDERSON. Milepoints: From: 13.235 To: 17.76 Scope: SAFETY(P)	FUNDING PHASE GA YEAR KYTC YEAR AMOUNT STP D 2007 \$850,00 Total \$850,00	
IENDERSON	2002 2002	02 . 152.00 Parent No.: 02 . 152.00	-		FEDERAL "TCSP" FUNDING FOR HENDERSON RIVERFRONT PROJECT. (02KYD) Milepoints: From: To: Scope: TRANSP ENHANCEMENT(P)	FUNDING PHASE GA YEAR KYTC YEAR AMOUNT KYD C 2002 \$1,250,00 Total \$1,250,00	
HENDERSON	2000 1996	02 _ 966.00 Parent No.: 99 _ 206.20	US-41A	.100	WIDENING OF US-41A AT KY-136 IN HENDERSON TO CONSTRUCT TWO WAY LEFT TURN LANE (2000BOP) Milepoints: From: 14.483 To: 14.548 Scope: SAFETY-HAZARD ELIM(P)	FUNDING PHASE GA YEAR KYTC YEAR AMOUNT HES R 2002 \$250,00 HES U 2002 \$255,00 HES C 2003 \$300,00 Total \$805,00	00 00
HENDERSON	2002 2002	02 _ 2026.00 Parent No.: 02 _ 2026.00	US-41	2.600	REPAIR AND STRUCTURAL OVERLAY OF US-41 FROM MP 13.8, THE PENNYRILE PARKWAY, TO MP 16.4, BEGINNING OF CONCRETE PAVEMENT. Milepoints: From: 13.8 To: 16.4 Scope: PAVEMENT REHAB-PRI(P)	FUNDING PHASE GA YEAR KYTC YEAR AMOUNT NH D 2003 \$150,00 NH C 2004 \$10,000,00 Total \$10,150,00	00
IENRY	1996 1996	05 . 350.00 Parent No.: 05 . 350.00	I-71		I-71 NORTHBOUND PORT OF ENTR FOR A COMMERCIAL VEHICLE MONITORING STATION. Milepoints: From: To: Milepoints: From: To: Scope: WEIGH STA REHAB(P)	FUNDING PHASE GA YEAR KYTC YEAR AMOUNT IM R 2002 \$300,00 IM U 2002 \$500,00 IM C 2003 \$6,500,00 Total \$7,300,00 \$7,300,00	00 00
HENRY DWEN	2000 2000	05 _ 1031.00 Parent No.: 05 _ 1031.00	KY-22	.100	REPLACE BRIDGE & APPROACHES OVER KENTUCKY RIVER AT GRATZ ON THE OWEN-HENRY COUNTY LINE (B15).(00CCR) Milepoints: From: 22.473 To: 22.528 Milepoints: From: 0 To: .045 Scope: BRIDGE REPLACEMENT(P)	FUNDING PHASE GA YEAR KYTC YEAR AMOUNT BRO R 2004 \$1,500,00 BRO U 2004 \$800,00 BRO C 2006 \$5,000,00 Total \$7,300,00 \$7,300,00	00 00
HENRY OWEN	2002 2000	05 _ 1031.01 Parent No.: 05 _ 1031.00	KY-22	.100	REPLACE BRIDGE & APPROACHES OVER KENTUCKY RIVER AT GRATZ ON THE OWEN-HENRY COUNTY LINE (B15).(ADDITIONAL FUNDING FOR C PHASE) Milepoints: From: 22.473 To: 22.522 Milepoints: From: 0 To: .045	FUNDING PHASE GA YEAR KYTC YEAR AMOUNT BRO C 2007 \$6,500,00 Total \$6,500,00	
IENRY	2002 2002	05 _ 1035.00 Parent No.: 05 _ 1035.00	US-421	.100	Scope: PREFINANCD CONVRSN(P) REPLACE BRIDGE OVER BRANCH OF DRENNON CREEK (B20) 1.7MI SE OF JCT. KY-22. (SR=34.8) Milepoints: From: 8.854 To: 8.954 Scope: BRIDGE REPLACEMENT(P)	FUNDING PHASE GA YEAR KYTC YEAR AMOUNT BRO D 2003 \$75,00 BRO R 2005 \$150,00 BRO U 2005 \$100,00 BRO C 2006 \$400,00 Total \$725,00 \$75,00	00 00 00

Page: 56 21 AUG 2002

COUNTY	ІТ	EM NO. & PARENT NO	ROUTE	LENGT	TH DESCRIPTION	FUND-S	CHEDULING I	NFORMATION	
HICKMAN	2000	01 _ 1005.00	KY-307	.100	REPLACE BRIDGE & APPROACHES	FUNDING PH	SE GA YEAR	KYTC YEAR	AMOUNT
		Parent No.:			AT UNNAMED STREAM 1.1MI S KY-	BRO	2003		\$150,000
	2000	01 - 1005.00			944 (B14)		R 2005		\$125,000
					Milepoints: From: 4.678 To: 4.778		J 2005		\$125,000
					Scope: BRIDGE REPLACEMENT(P)		2007		\$1,000,000
								Total	\$1,400,000
IICKMAN	2000	01 _ 1006.00	KY-1826	.100	REPLACE BRIDGE & APPROACHES	FUNDING PH	SE GA YEAR	KYTC YEAR	AMOUNT
		Parent No.:			OVER TOWN CREEK ON DEPOT STREET IN CLINTON (B79).	BRX	2003		\$125,000
	2000	01 - 1006.00			Milepoints: From: 4.896 To: 4.996	BRX	R 2005		\$100,000
					Scope: BRIDGE REPLACEMENT(P)	BRX	J 2005		\$400,000
						BRX	2006		\$650,000
								Total	\$1,275,000
	2000	01 1007 00	-	.100	REPLACE BRIDGE & APPROACHES			KYTC YEAR	AMOUNT
IICKMAN	2000	01 _ 1007.00 Parent No.:		.100	AT BRANCH OF CANE CREEK ON			ATTO TEAK	
	2000	Parent No.: 01 - 1007.00			WATER ST 300' S OF DEPOT		2003		\$100,000
	2000	51 - 1007.00			STREET IN CLINTON (C39).		R 2005		\$100,000
					Milepoints: From: To:		J 2005		\$250,000
					Scope: BRIDGE REPLACEMENT(P)	BRZ	2006		\$300,000
								Total	\$750,000
IICKMAN	2002	01 _ 1018.00	KY-307	.100	REPLACE BRIDGE ON KY-307 OVER	FUNDING PH	SE GA YEAR	KYTC YEAR	AMOUNT
		Parent No.:			UNNAMED STREAM (B15) 0.95MI S	BRO	2003		\$150,000
	2002	01 _ 1018.00			OF JCT. KY-944. (SR=18.3)		R 2005		\$250,000
					Milepoints: From: 4.834 To: 4.934		J 2006		\$200,000
					Scope: BRIDGE REPLACEMENT(P)		2007		\$750,000
								Total	
								TOLAI	\$1,350,000
Parent No.:	2000	02 _ 137.00	US-41A		WIDEN US-41A TO 5-LANES FROM	FUNDING PH	SE GA YEAR	KYTC YEAR	AMOUNT
	Parent No.:			US-41 WEST TO KINGDOM HALL ROAD IN MADISONVILLE. (02KYD)	KYD	2002		\$100,000	
	2000	02 - 137.00			· · · · · ·	STP	2005		\$800,000
					Milepoints: From: 0 To: 3.426 Scope: MAJOR WIDENING(O)			Total	\$900,000
			110 44	1 000			05.04.1/54.5		
IOPKINS	2000	02 _ 146.00	US-41	1.600	INSTALL TRAFFIC SIGNAL SYSTEMS ON US-41 IN	FUNDING PH		KYTC YEAR	AMOUNT
	1996	Parent No.: 99 _ 302.01			MADISONVILLE FROM EAST	STP	2002		\$239,000
	1990	39 _ 302.01			BROADWAY, NORTH TO US41A/KY281. (2000BOP)			Total	\$239,000
					Milepoints: From: 15.945 To: 17.548 Scope: SIGNAL SYS IMPROVE(P)				
IOPKINS	1996	02 045 00	KY-70	3.400	MADISONVILLE-CENTRAL CITY;			KYTC YEAR	AMOUNT
01 14140	1990	02 _ 215.00 Parent No.:		0.100	MAJOR WIDENING FR E.T.			KITO TEAK	
	1996	02 - 215.00			BREATHITT PARKWAY (PENNYRILE		J 2003		\$3,000,000
					PARKWAY) TO KY-85 (EAST OF THE E.B. PARKWAY)	SP	2004		\$13,000,000
					,			Total	\$16,000,000
					Milepoints: From: 19.868 To: 23.247 Scope: MAJOR WIDENING(O)				
		00 001-55	KY-109	.100	LOWER GRADE ON SB APPROACH			KYTC YEAR	
OPKINS	1996	02 _ 964.00	111109	.100	OF KY109 AT KY70 (MP 7.096) BY A			KTIC YEAR	AMOUNT
	1996	Parent No.: 99 - 206.10			MAXIMUM OF 1.4 METERS TO		R 2002		\$25,000
	1330	55 - 200.10			CREATE ADEQUATE SIGHT DISTANCE. (2000BOP)		J 2002		\$80,000
					, , , , , , , , , , , , , , , , , , ,	HES	2003		\$210,000
					Milepoints: From: 9.325 To: 9.425 Scope: SAFETY-HAZARD ELIM(P)			Total	\$315,000
			KY-254	.100	REPLACE BRIDGE & APPROACHES				
OPKINS	2000	02 _ 1051.00	111-204	.100	AT N FORK OF ELK CREEK			KYTC YEAR	AMOUNT
	2000	Parent No.: 02 _ 1051.00			BETWEEN JCTS WITH KY-862 (B25).		2003		\$150,000
	2000				Milepoints: From: 5.206 To: 5.306		R 2005		\$75,000
					Scope: BRIDGE REPLACEMENT(P)		J 2005		\$75,000
						BRX	2006		\$425,000
									+

Page: 57 21 AUG 2002

COUNTY	п	EM NO. & PARENT NO	ROUTE	LENGT	TH DESCRIPTION	FUND	-SCHE	EDULING IN	FORMATION	
HOPKINS	1998	02 _ 2010.00	EB-9004	7.000	E.T. BREATHITT PARKWAY	FUNDING PI	HASE	GA YEAR	KYTC YEAR	AMOUNT
		Parent No.:			(PENNYRILE PARKWAY) FROM MP	NH	D	2003		\$300,000
	1998	02 _ 2010.00			46.1 TO MP 53.1, 1.0MI S OF KY-138.	NH	С	2005		\$8,000,000
					Milepoints: From: 46.1 To: 53.07				Total	\$8,300,000
					Scope: PAVEMENT REHAB-PRK(P)					40,000,000
HOPKINS	2000	02 _ 2010.01	EB-9004	7.000	(E.T. BREATHITT PARKWAY		HASE	GA YEAR	KYTC YEAR	AMOUNT
	2000	Parent No.:			(PENNYRILE PARKWAY) FROM MP	NH	С	2006		\$10,000,000
	1998	02 _ 2010.00			46.1 TO MP 53.1, 1.0MI S OF KY-138. (ADDITIONAL FUNDING FOR C		0	2000	Total	
					PHASE)				1 otal	\$10,000,000
					Milepoints: From: 46.1 To: 53.07					
					Scope: PREFINANCD CONVRSN(O)					
HOPKINS		00 0100 00	EB-9004		RAMP LIGHTS AT E.T. BREATHITT	FUNDING PI			KYTC YEAR	AMOUNT
10PKIN5	2002	02 _ 8100.00 Parent No.:	LD-3004		PKWY & US-62 INTERSECTION AT				KITC TEAR	
	2002	02 _ 8100.00			NORTONVILLE, KY. (02CCN)	NH	С	2003	Tatal	\$225,000
					Milepoints: From: 32.81 To: 32.91				Total	\$225,000
					Scope: LIGHTING(P)					
HOPKINS	2002	02 _ 8104.00	EB-9004		RAMP LIGHTS AT E.T. BREATHITT	FUNDING PI	HASE	GA YEAR	KYTC YEAR	AMOUNT
	2002	Parent No.:			PKWY & VETERANS DR.	NH	C	2004		\$225,000
	2002	02 - 8104.00			INTERSECTION AT HANSON, KY. (02CCN)		U	2004	Total	. ,
					Milepoints: From: 48.929 To: 49.029				ıolai	\$225,000
					Scope: LIGHTING(P)					
JACKSON	1998	11 _ 113.00	US-421		PERFORM SCOPING STUDY TO	FUNDING P	HASE	GA YEAR	KYTC YEAR	AMOUNT
199		Parent No.:			DETERMINE PRIORITY SECTIONS FROM KY-89 TO THE ROCKCASTLE	STP	D	2003		\$200,000
	1998	11 _ 113.00			COUNTY LINE.				Total	\$200,000
					Milepoints: From: 14.808 To: 29.44					
					Scope: SCOPING STUDY(O)					
JACKSON	2000	0 11 _ 278.24	KY-30	KY-30 6.800	6.800 I-75 TO MOUNTAIN PARKWAY;	FUNDING PI	HASE	GA YEAR	KYTC YEAR	AMOUNT
LAUREL	2000	Parent No.:			RELOCATE KY-30 FROM 0.1MI E OF	SP	R	2003		\$2,126,000
	1996	11 _ 278.20			THE ROCKCASTLE RIVER E TO 0.3MI W OF THE WELCHBURG	SP	U	2005		\$550,000
					ROAD.				Total	\$2,676,000
					Milepoints: From: To:					ψ2,070,000
					Milepoints: From: To:					
					Scope: RELOCATION(O)					
JACKSON	2000	11 _ 278.27	KY-30	2.900	I-75 TO MOUNTAIN PARKWAY;		HASE	GA YEAP	KYTC YEAR	AMOUNT
	2000	Parent No.:			RELOCATE KY-30 FROM 0.3MI W		R	2003		\$575,000
	1996	11 _ 278.20			OF WELCHBURG ROAD E TO US-42' NEAR TYNER.	SP	U	2003		\$880,000
					Milepoints: From: To:	SP	С	2004		\$15,600,000
					Scope: RELOCATION(O)				Total	\$17,055,000
										. ,,
IACKSON	2000	11 _ 1055.00	KY-578	.100	REPLACE BRIDGE & APPROACHES	FUNDING P	HASE	GA YEAR	KYTC YEAR	AMOUNT
		Parent No.:			AT POND CREEK 0.1MI SOUTH OF KY-30 (B18).	BRX	R	2004		\$65,000
	2000	11 _ 1055.00			Milepoints: From: 5.471 To: 5.571	BRX	U	2004		\$45,000
					Scope: BRIDGE REPLACEMENT(P)	BRX	С	2005		\$360,000
									Total	\$470,000
			00.000			[
JACKSON	2000	11 _ 1057.00	CR-1304	.100	REPLACE BRIDGE & APPROACHES AT POND CREEK 0.2MI S KY-30 @	FUNDING P			KYTC YEAR	AMOUNT
	2000	Parent No.: 11 - 1057.00			ANNVILLE (C14).	BRZ	R	2003		\$25,000
	2000	.1 - 1007.00			Milepoints: From: To:	BRZ	U	2003		\$6,000
					Scope: BRIDGE REPLACEMENT(P)	BRZ	С	2004	T	\$330,000
									Total	\$361,000

Page: 58 21 AUG 2002

COUNTY	ITI	EM NO. & PARENT NO	ROUTE	LENGT	H DESCRIPTION	FUND-SCHEDULING INFO	RMATION
JACKSON	2002 2002	11 _ 1059.00 Parent No.: 11 _ 1059.00	US-421	.100	REPLACE BRIDGE OVER MCCAMMON CREEK (B04) 1.4MI NW OF JCT. KY-1071. (SR=25.5) Milepoints: From: 8.821 To: 8.921 Scope: BRIDGE REPLACEMENT(P)	FUNDING PHASEGA YEARKBROD2003BROR2005BROU2005BROC2006Tot	YTC YEAR AMOUNT \$85,000 \$30,000 \$10,000 \$300,000 tal \$425,000
JEFFERSON	2000 2000	05 _ 15.00 Parent No.: 05 _ 15.00	I-264		POWER WASH AND PAINT ALL STEEL BRIDGES AND STEEL BEARINGS ON THE WATTERSON EXPRESSWAY Milepoints: From: To: Scope: BRIDGE PAINTING(P)	FUNDING PHASE GA YEAR K IM C 2004 Tot	YTC YEAR AMOUNT \$3,500,000 al \$3,500,000
JEFFERSON	2000 2000	05 - 21.00 Parent No.: 05 - 21.00	I-265	.300	SNYDER FREEWAY; RECONSTRUCT I-265/I-64 INTERCHANGE EAST OF LOUISVILLE (designed with 5-41.00) Milepoints: From: 25.3 To: 25.6 Scope: I-CHANGE RECONST(O)		YTC YEAR AMOUNT \$5,000,000 \$5,000,000 \$15,000,000 al \$25,000,000
JEFFERSON	2000 2000	05 _ 21.01 Parent No.: 05 _ 21.00	I-265	.300	SNYDER FREEWAY; RECONSTRUCT I-265/I-64 INTERCHANGE EAST OF LOUISVILLE. (ADDITIONAL FUNDING FOR R & C PHASE) Milepoints: From: 25.3 To: 25.6 Scope: PREFINANCD CONVRSN(O)	IM R 2007	YTC YEAR AMOUNT \$5,000,000 al \$5,000,000
JEFFERSON	2002 2000	05 _ 21.02 Parent No.: 05 _ 21.00	I-265	.300	SNYDER FREEWAY; RECONSTRUCT I-265/I-64 INTERCHANGE EAST OF LOUISVILLE. (ADDITIONAL FUNDING FOR R & C PHASE) Milepoints: From: 25.3 To: 25.6	IM R 2007	YTC YEAR AMOUNT \$5,000,000 al \$5,000,000
JEFFERSON	2002 2000	05 _ 21.03 Parent No.: 05 _ 21.00	I-265	.300	Scope: PREFINANCD CONVRSN(O) SNYDER FREEWAY; RECONSTRUCT I-265/I-64 INTERCHANGE EAST OF LOUISVILLE. (ADDITIONAL FUNDING FOR R & C PHASE) Milepoints: From: 25.3 To: 25.6	FUNDING PHASE GA YEAR K IM R 2008 Tot	\$5,000,000
JEFFERSON	2000 2000	05 _ 28.00 Parent No.: 05 _ 28.00	1-264	.100	Wilepoints: From: 23.3 To: 23.3 Scope: PREFINANCD CONVRSN(O) WATTERSON EXPWY; WESTPORT RD I-CHANGE CONSTRUCT NEW I- CHANGE AT WESTPORT RD. Milepoints: From: 21.009 Scope: NEW INTERCHANGE(O)	FUNDING PHASE GA YEAR K NH R 2002 NH U 2002 NH C 2004 Tot	YTC YEAR AMOUNT 2003 \$650,000 2003 \$3,663,000 2005 \$10,000,000 tal \$14,313,000
JEFFERSON	2000 2000	05 _ 28.03 Parent No.: 05 _ 28.00	I-264	.100	WATTERSON EXPWY; WESTPORT RD I-CHANGE CONSTRUCT NEW I- CHANGE AT WESTPORT RD. (ADDITIONAL FUNDING FOR C PHASE) Milepoints: From: 21.009 To: 21.109 Scope: PREFINANCD CONVRSN(O)	FUNDING PHASE GA YEAR K NH C 2005 Tot	YTC YEAR AMOUNT \$5,000,000
JEFFERSON	2000 2000	05 _ 28.04 Parent No.: 05 _ 28.00	1-264	.100	WATTERSON EXPWY; WESTPORT RD I-CHANGE CONSTRUCT NEW I- CHANGE AT WESTPORT RD. (ADDITIONAL FUNDING FOR C PHASE) Milepoints: From: 21.009 To: 21.109 Scope: PREFINANCD CONVRSN(O)	FUNDING PHASE GA YEAR K NH C 2006 Tot	YTC YEAR AMOUNT \$6,100,000 ral \$6,100,000

Page: 59 21 AUG 2002

28.10 KY-1 No.: 28.10 28.20 KY-1 No.: 28.20 41.00 I-265		WESTPORT ROAD HUBBARDS LANE TO WATTERSON (LOU T.I.P.) (KYTC MATCH) (E) Milepoints: From: .926 To: 2.002 Scope: MAJOR WIDENING(O) WESTPORT ROAD FR WATTERSON EXP. TO HERR LANE (LOU T.I.P.) (KYTC MATCH) Milepoints: From: 2 To: 2.574	FUNDING PHASE SLO C FUNDING PHASE SLO C	2003	KYTC YEAR 2004 Total KYTC YEAR	AMOUNT \$3,300,000 \$3,300,000
Vo.: 28.10 28.20 KY-1 No.: 28.20 41.00 I-265		LANE TO WATTERSON (LOU T.I.P.) (KYTC MATCH) (E) Milepoints: From: .926 To: 2.002 Scope: MAJOR WIDENING(O) WESTPORT ROAD FR WATTERSON EXP. TO HERR LANE (LOU T.I.P.) (KYTC MATCH)	SLO C	2003	2004 Total	\$3,300,000 \$3,300,000
28.20 KY-1 No.: 28.20 41.00 I-265	447 .500	Milepoints: From: .926 To: 2.002 Scope: MAJOR WIDENING(O) WESTPORT ROAD FR WATTERSON EXP. TO HERR LANE (LOU T.I.P.) (KYTC MATCH)	FUNDING PHASE			\$3,300,000
41.00 I-265	447 .500	Scope: MAJOR WIDENING(O) WESTPORT ROAD FR WATTERSON EXP. TO HERR LANE (LOU T.I.P.) (KYTC MATCH)		GA YEAR		
41.00 I-265	447 .500	WESTPORT ROAD FR WATTERSON EXP. TO HERR LANE (LOU T.I.P.) (KYTC MATCH)		GA YEAR	KYTC YEAR	
41.00 I-265	447 .500	EXP. TO HERR LANE (LOU T.I.P.) (KYTC MATCH)		GA YEAR	KYTC YEAR	
28.20 41.00 I-265		(KYTC MATCH)	SLO C		KYTC YEAR AMOUNT	
41.00 I-265		Milepoints: From: 2 To: 2.574		2003	2004	\$2,000,000
41.00		winopolitid. 11011.2 10.2.374			Total	\$2,000,000
41.00		Scope: MAJOR WIDENING(O)				
41.00	5.300	SNYDER FREEWAY;	FUNDING PHASE	GA YEAR	KYTC YEAR	AMOUNT
No.:		RECONSTRUCT I-265/US-60	IM R	2006		\$5,000,000
41.00		INTERCHANGE TO ENHANCE CAPACITY AND SAFETY (designed		2000		\$3,000,000
		with 5-21.00)	IM C	2008		\$10,000,000
		Milepoints: From: 26.645 To: 26.945			Total	\$18,000,000
		Scope: I-CHANGE RECONST(O)				
41 01 I-265	5.300	SNYDER FREEWAY;	FUNDING PHASE	GA YEAR	KYTC YEAR	AMOUNT
41.01		RECONSTRUCT I-265/US-60	L			\$15,000,000
41.00				2007	Total	
(ADDITIONAL FUNDING FOR R & C				\$15,000,000		
		•				
41.02 I-265	5 .300	SNYDER FREEWAY;	FUNDING PHASE	GA YEAR	KYTC YEAR	AMOUNT
		INTERCHANGE TO ENHANCE	IM R	2008		\$10,000,000
41.00		CAPACITY AND SAFETY			Total	\$10,000,000
		(ADDITIONAL FUNDING FOR R PHASE)				
		Milepoints: From: 26.645 To: 26.945				
		Scope: PREFINANCD CONVRSN(O)				
40.04 I-71	9 100	LOUISVILLE LAGRANGE: 1.71 FROM				AMOUNT
40.01	0.100	I-64 TO I-265 (SNYDER FREEWAY)			KITC TEAK	\$3,500,000
		. , ,		2002	Total	
		•			TOLAI	\$3,500,000
		Scope: PE & ENVIRONMENTAL(O)				
48.02 I-71	9.100		FUNDING PHASE	GA YEAR	KYTC YEAR	AMOUNT
		I-64 TO I-265 (SNYDER FREEWAY) (ADD LANE EACH DIRECTION)	NH D	2003		\$2,000,000
48.01		· · · · · · · · · · · · · · · · · · ·	NH R	2005		\$4,000,000
		Scope: MAJOR WIDENING(O)	NH U	2007		\$2,000,000
					Total	\$8,000,000
49.02 I-71	9 100	I OUISVILLE-LAGRANGE: 1-71 FROM		GA VEAP		AMOUNT
40.00	3.100	I-64 TO I-265 (SNYDER FREEWAY)			KITO TEAK	\$10,000,000
				2007	Total	
		FOR C PHASE)			ı Uldı	\$10,000,000
		Milepoints: From: 0 To: 9.063				
		Scope: PREFINANCD CONVRSN(O)				
52 00 I-64	.200	I-64/HURSTBOURNE ICHG:	FUNDING PHASE	GA YEAR	KYTC YEAR	AMOUNT
02.00	.200	RECONSTRUCT RAMP FROM WB I-	L			\$5,000,000
						\$2,500,000
		HURSTBOURNE	IM C	2000		\$10,000,000
					Total	\$17,500,000
		Milepoints: From: 14.894 To: 15.094				φ11,000,000
	. 41.01 I-265 No.: . 41.00 . 41.02 I-265 No.: . 41.00 . 48.01 I-71 No.: . 48.01 I-71 No.: . 48.01 I-71 No.: . 48.01 I-71 No.: . 48.03 I-71 No.: . 48.02 I-71 No.: . 48.03 I-71 No.: . 52.00 I-64 No.:	. 41.01 I-265 .300 No.: . 41.00 I-265 .300 No.: . 41.00 I-265 .300 No.: . 48.01 I-71 9.100 No.: . 48.02 I-71 9.100 No.: . 48.03 I-71 9.100 No.: . 48.03 I-71 9.100 No.: . 48.02 I-71 9.100 No.: . 48.02 I-71 9.100 No.: . 48.02 I-71 9.100 No.: . 52.00 I-64 .200 No.:	 41.01 1-265 .300 SNYDER FREEWAY; RECONSTRUCT 1-265/US-60 INTERCHANGE TO ENHANCE CAPACITY AND SAFETY. (ADDITIONAL FUNDING FOR R & C PHASE) 41.00 41.02 1-265 .300 SNYDER FREEWAY; RECONSTRUCT 1-265/US-60 INTERCHANGE TO ENHANCE CAPACITY AND SAFETY. (ADDITIONAL FUNDING FOR R & C PHASE) Milepoints: From: 26.645 To: 26.945 Scope: PREFINANCD CONVRSN(O) 41.00 41.00 SNYDER FREEWAY; RECONSTRUCT 1-265/US-60 INTERCHANGE TO ENHANCE CAPACITY AND SAFETY (ADDITIONAL FUNDING FOR R PHASE) Milepoints: From: 26.645 To: 26.945 Scope: PREFINANCD CONVRSN(O) 48.01 I-71 9.100 LOUISVILLE-LAGRANGE; I-71, FROM I-64 TO I-265 (SNYDER FREEWAY) (ADD LANE EACH DIRECTION) Milepoints: From: 0 To: 9.063 Scope: MAJOR WIDENING(O) 48.01 48.01 I-71 9.100 LOUISVILLE-LAGRANGE; I-71, FROM I-64 TO I-265 (SNYDER FREEWAY) (ADD LANE EACH DIRECTION) Milepoints: From: 0 To: 9.063 Scope: MAJOR WIDENING(O) 48.02 I-71 9.100 LOUISVILLE-LAGRANGE; I-71, FROM I-64 TO I-265 (SNYDER FREEWAY) (ADD LANE EACH DIRECTION)(ADDITIONAL FUNDING FOR C PHASE) Milepoints: From: 0 To: 9.063 Scope: MAJOR WIDENING(O) 52.00 I-64 200 I-64/HURSTBOURNE ICHG; RECONSTRUCT RAMP FROM WB I- 64 TO SB HURSTBOURNE LANE (PROVIDE LOOP RAMP PER HURSTBOURNE RECOMMENDATION II-B) 	with 5-21.00 IM C with 5-21.00 IM C Milepoints: From: 26.645 To: 26.945 Scope: I-265 300 SNYDER FREEWAY; RECONSTRUCT I-265/US-60 FUNDING PHASE No: 41.00 IPERCINSTRUCT I-265/US-60 IM R Milepoints: From: 26.645 To: 26.945 Scope: PREFINANCE FUNDING PHASE No: A1.00 IPERCINSTRUCT I-265/US-60 IM R Milepoints: From: 26.645 To: 26.945 Scope: PREFINANCD CONVRSN(O) IM R 41.00 IPASE) Milepoints: From: 26.645 To: 26.945 No: A8.01 I-71 9.100 LOUISVILLE-LAGRANGE: I-71, FROM FUNDING PHASE No: Milepoints: From: 0 To: 9.063 Scope: PE & ENVIRONMENTAL(O) 48.01 I-71 9.100 LOUISVILLE-LAGRANGE: I-71, FROM FUNDING PHASE No: A8.01 </td <td>Unit Sci 100 Milepoints: From: 26.645 To: 26.945 Scope: I-CHANGE RECONSTQ() IM C 2008 Milepoints: From: 26.645 To: 26.945 Scope: IM R 2007 41.01 I-265 .300 SNYDER FREEWAY: CAPACITY AND SAFETY, (ADDITIONAL FUNDING FOR R & C PHASE) FUNDING PHASE GA YEAR Milepoints: FOR: 26.945 Scope: PREFINANCE TO ENHANCE CAPACITY AND SAFETY (ADDITIONAL FUNDING FOR R & C PHASE) FUNDING PHASE GA YEAR Milepoints: FOR: 26.645 To: 26.945 Scope: PREFINANCE TO ENHANCE CAPACITY AND SAFETY (ADDITIONAL FUNDING FOR R PHASE) FUNDING PHASE GA YEAR Milepoints: Form: 26.645 To: 26.945 Scope: PREFINANCE Milepoints: Form: 26.645 To: 26.945 Scope: PREFINANCE Milepoints: Form: 26.645 To: 26.945 Scope: PREFINANCE Milepoints: Form: 0 To: 26.945 Scope: PREFINANCE Mo: 48.01 I-71 9.100 LOUISVILE-LAGRANGE: I-71, FROM (ADD LANE EACH DIRECTION) F</td> <td>Milepoints: Form: 26.645 To: 26.945 Total M C 2007 Total M C 2007 Total M C 2007 Total Mo: </td>	Unit Sci 100 Milepoints: From: 26.645 To: 26.945 Scope: I-CHANGE RECONSTQ() IM C 2008 Milepoints: From: 26.645 To: 26.945 Scope: IM R 2007 41.01 I-265 .300 SNYDER FREEWAY: CAPACITY AND SAFETY, (ADDITIONAL FUNDING FOR R & C PHASE) FUNDING PHASE GA YEAR Milepoints: FOR: 26.945 Scope: PREFINANCE TO ENHANCE CAPACITY AND SAFETY (ADDITIONAL FUNDING FOR R & C PHASE) FUNDING PHASE GA YEAR Milepoints: FOR: 26.645 To: 26.945 Scope: PREFINANCE TO ENHANCE CAPACITY AND SAFETY (ADDITIONAL FUNDING FOR R PHASE) FUNDING PHASE GA YEAR Milepoints: Form: 26.645 To: 26.945 Scope: PREFINANCE Milepoints: Form: 26.645 To: 26.945 Scope: PREFINANCE Milepoints: Form: 26.645 To: 26.945 Scope: PREFINANCE Milepoints: Form: 0 To: 26.945 Scope: PREFINANCE Mo: 48.01 I-71 9.100 LOUISVILE-LAGRANGE: I-71, FROM (ADD LANE EACH DIRECTION) F	Milepoints: Form: 26.645 To: 26.945 Total M C 2007 Total M C 2007 Total M C 2007 Total Mo:

Page: 60 21 AUG 2002

COUNTY	ITEM NO. 8	PARENT NO	ROUTE	LENGT	H DESCRIPTION	FUI	ND-SCHE	EDULING IN	IFORMATION	
JEFFERSON	2002 05 - Parent 2000 05 -	No.:	I-64	.200	I-64/HURSTBOURNE ICHG; RECONSTRUCT RAMP FROM WB I- 64 TO SB HURSTBOURNE LANE. (ADDITIONAL FUNDING FOR R & C PHASE) Milepoints: From: 14.894 To: 15.094 Scope: PREFINANCD CONVRSN(O)	FUNDING IM IM	PHASE R C	GA YEAR 2006 2008	KYTC YEAR Total	AMOUNT \$5,000,000 \$10,000,000 \$15,000,000
JEFFERSON	2000 05 - Parent 2000 05 -		I-64	.300	I-64 BRIDGE (SHERMAN MINTON) OVER OHIO RIVER @ LOUISVILLE (B279); JOINT PROJECT WITH INDIANA TO PERFORM IN-DEPTH INSPECTION. Milepoints: From: 2 To: .532 Scope: BRIDGE INSPECTION(P)	FUNDING	PHASE C	GA YEAR 2005	KYTC YEAR	AMOUNT \$150,000 \$150,000
JEFFERSON	2000 05 . Parent 2000 05 .	No.:	I-64	.300	I-64 BRIDGE (SHERMAN MINTON) OVER THE OHIO RIVER @ LOUISVILLE (B279); JOINT PROJECT WITH INDIANA TO PAINT THIS BRIDGE. Milepoints: From: .2 To: .532 Scope: BRIDGE PAINTING(P)		PHASE	GA YEAR 2004	KYTC YEAR Total	AMOUNT \$4,000,000 \$4,000,000
JEFFERSON SHELBY	2000 05 . Parent 2000 05 .	No.:	I-64	16.000	WIDEN I-64 TO 6-LANES FROM NEAR THE SNYDER FREEWAY TO THE KY-53 INTERCHANGE @ SHELBYVILLE. (IM SHARE) Milepoints: From: 19 To: 23.974 Milepoints: From: 23.974 To: 35 Scope: MAJOR WIDENING(O)	FUNDING	PHASE	GA YEAR 2003	KYTC YEAR Total	AMOUNT \$2,000,000 \$2,000,000
JEFFERSON SHELBY	Parent	65.01 No.: 65.01	I-64	16.000	WIDEN I-64 TO 6-LANES FROM NEAR THE SNYDER FREEWAY TO THE KY-53 INTERCHANGE @ SHELBYVILLE. (NH SHARE) Milepoints: From: 19 To: 23.974 Milepoints: From: 23.974 To: 35 Scope: MAJOR WIDENING(O)	FUNDING	PHASE D	GA YEAR 2003	KYTC YEAR Total	AMOUNT \$3,000,000 \$3,000,000
JEFFERSON	2000 05 . Parent 2000 05 .		-	1.500	RIVER ROAD FROM EAST OF BEARGRASS CREEK NEAR POPE AVE. TO ZORN AVE. (LOU T.I.P.) (KYTC MATCH) (SEE 5-91.07 FOR ADDITIONAL R PHASE FUNDING) Milepoints: From: To: Scope: MAJOR WIDENING(O)	FUNDING SLO SLO SLO	PHASE R U C	GA YEAR 2003 2004 2005	KYTC YEAR	AMOUNT \$2,000,000 \$950,000 \$5,000,000 \$7,950,000
JEFFERSON	Parent	110.00 No.: 110.00	US-31	1.100	POWER WASH AND PAINT THE GEORGE ROGERS CLARK MEMORIAL BRIDGE CARRYING US- 31 OVER THE OHIO RIVER BETWEEI LOUISVILLE, KENTUCKY AND JEFFERSONTOWN, INDIANA (THIS STRUCTURE IS %100 OWNED AND MAINTAINED BY KENTUCKY) (B118) Milepoints: From: 0 To: 1.089 Scope: BRIDGE PAINTING(P)	NH	PHASE	GA YEAR 2004	KYTC YEAR	AMOUNT \$2,500,000 \$2,500,000
JEFFERSON	Parent	118.10 No.: 118.00	-		FUNDING SET ASIDE TO FACILITATE PHASE II DESIGN OF LOUISVILLE BRIDGE PROJECTS (ACTUAL USE DEPENDENT UPON ULTIMATE FUNDING SCENARIOS) (98KYD) Milepoints: From: To: Scope: NEW ROUTE(O)	FUNDING	PHASE D	GA YEAR 2002	KYTC YEAR	AMOUNT \$6,000,000 \$6,000,000

Page: 61 21 AUG 2002

COUNTY	п	EM NO. & PARENT NO	ROUTE	LENGTH	DESCRIPTION	FUND-SCHEDULING INFORMATION	
IEFFERSON	2000 1998	05 _ 118.11 Parent No.: 05 _ 118.00	-	F L (/ U (S Mile	UNDING SET ASIDE TO ACILITATE PHASE II DESIGN OF OUISVILLE BRIDGE PROJECTS ACTUAL USE DEPENDENT UPON LTIMATE FUNDING SCENARIOS) J8KYD) popints: From: To: ppe: NEW ROUTE(O)	HPP D 2003 \$	OUNT 6,000,000 66,000,000
IEFFERSON	2002 2002	05 . 118.12 Parent No.: 05 . 118.12	-	F L (/ U ((UNDING SET ASIDE TO ACILITATE PHASE II DESIGN OF OUISVILLE BRIDGE PROJECTS ACTUAL USE DEPENDENT UPON LTIMATE FUNDING SCENARIOS) 12KYD) popints: From: To: pope: NEW ROUTE(O)	KYD D 2002 \$	OUNT 33,125,000 33,125,000
EFFERSON	2000 1998	05 _ 118.20 Parent No.: 05 _ 118.00	-	F R C (/ U Mile	TATE FUNDING SET ASIDE TO ACILITATE ENVIRONMENTAL EMEDIATION AND RIGHT OF WAY FLOUISVILLE BRIDGE PROJECTS ACTUAL USE DEPENDENT UPON LTIMATE FUNDING SCENARIOS) epoints: From: To: ppe: NEW ROUTE(O)	SP R 2004 S	OUNT 66,000,000 66,000,000
EFFERSON	2000 1998	05 _ 118.30 Parent No.: 05 _ 118.00	-	F F C L	UNDING SET ASIDE TO ACILITATE THE INITIAL ONSTRUCTION PHASES OF THE OUISVILLE BRIDGES PROJECT. Appoints: From: To: Appe: NEW ROUTE(O)	NH C 2007 \$1	OUNT 0,000,000 0,000,000
EFFERSON	2000 1998	05 - 118.31 Parent No.: 05 - 118.00		F C L' Mile	UNDING SET ASIDE TO ACILITATE THE INITIAL ONSTRUCTION PHASES OF THE OUISVILLE BRIDGES PROJECT. points: From: To: ppe: NEW ROUTE(O)	SP C 2006 \$2	OUNT 0,000,000 20,000,000
EFFERSON	2002 2000	05 . 118.32 Parent No.: 05 . 118.30	-	F C (/ P Mile	UNDING SET ASIDE TO ACILITATE THE INITIAL ONSTRUCTION PHASES OF THE OUISVILLE BRIDGES PROJECT. ADDITIONAL 'NH' FUNDING FOR C HASE) points: From: To: ppe: PREFINANCD CONVRSN(O)	NH C 2008 \$1	OUNT 0,000,000 0,000,000
EFFERSON	2000 2000	05 _ 119.00 Parent No.: 05 _ 119.00		C P IN S Mile	ONSTRUCT NEW BUNSEN ARKWAY BETWEEN BLUEGRASS IDUSTRIAL PARK AND HELBYVILLE ROAD (US-60). IPPOINTS: From: To: IPPO: NEW ROUTE(O)	SP C 2006 \$1	OUNT 5,000,000 5,000,000
EFFERSON EFFERSON	2000 2000	05 . 122.00 Parent No.: 05 . 122.00	KY-1065	II C A Mile Mile	IAJOR REVISION OF THE ITERSECTION LOCATED AT THE IUTER LOOP, FEGENBUSH LANE, ND BEULAH CHURCH ROAD. epoints: From: 9.944 To: 10.009 epoints: From: 4.33 To: 4.471 upe: SAFETY(P)	SP R 2003 2004 \$ SP U 2003 2004 \$ SP C 2005 2006 \$	OUNT 4,600,000 \$850,000 11,750,000 57,200,000
EFFERSON	2000 2000	05 - 136.00 Parent No.: 05 - 136.00	I-265	S B F Mile	OWER WASH AND PAINT ALL TEEL BRIDGES AND STEEL EARINGS ON THE GENE SNYDER REEWAY points: From: To: ppe: BRIDGE PAINTING(P)	NH C 2004 S	OUNT 3,500,000 53,500,000

Page: 62 21 AUG 2002

COUNTY	IT	EM NO. & PARENT NO	ROUTE	LENGT	H DESCRIPTION	FUND-SCH	EDULING IN	FORMATION	
IEFFERSON	2000	05 _ 139.00 Parent No.:	KY-864	.300	REALIGN FEGENBUSH LANE (KY- 864) FROM POPLAR LEVEL ROAD EXTENDING SOUTH 0.05 MILE AND	FUNDING PHASE	GA YEAR 2002	KYTC YEAR 2003	AMOUNT \$450,000
	2000	05 - 139.00			CONSTRUCT NEW BRIDGE AT FERN CREEK.(00CCR)	SP U SP C	2003 2004		\$50,000 \$1,500,000
					Milepoints: From: 6.369 To: 6.669 Scope: SAFETY(P)			Total	\$2,000,000
EFFERSON	2000	05 _ 141.00 Parent No.:	KY-22	.200	ADD LEFT TURN LANE ON KY-22 AT MURPHY LANE AND CORRECT SIGHT DISTANCE	FUNDING PHASE	GA YEAR 2002	KYTC YEAR 2003	AMOUNT \$80,000
	2000	05 - 141.00			PROBLEM.(00CCR) Milepoints: From: 5.946 To: 6.146 Scope: SAFETY(P)	SP C	2002	2004 Total	\$315,000 \$395,000
EFFERSON	2000	05 _ 142.00	KY-22	.200	ADD LEFT TURN LANE ON KY-22 AT	FUNDING PHASE	GA YEAR	KYTC YEAR	AMOUNT
	2000	Parent No.: 05 _ 142.00			KY-1694. (00CCR) Milepoints: From: 4.727 To: 4.927 Scope: SAFETY(P)	SP U SP C	2002 2003		\$50,000 \$260,000
								Total	\$310,000
EFFERSON	2000 2000	05 - 159.00 Parent No.: 05 - 159.00	I-64	.400	WIDEN I-64 WESTBOUND RAMP TO I-264 WESTBOUND FROM ONE TO TWO LANES FOR ENTIRE LENGTH.	FUNDING PHASE	GA YEAR 2004	KYTC YEAR	AMOUNT \$600,000
	2000	05 - 159.00			Milepoints: From: 12.118 To: 12.518 Scope: RECONSTRUCTION(O)			Total	\$600,000
EFFERSON	N 2000 05 _ 247.10 Parent No.:	KY-1450	1.600	WIDEN BLUE LICK ROAD FROM SNYDER FREEWAY NORTH TO KY-	FUNDING PHASE	-	-	AMOUNT	
	1996				Milepoints: From: 1.873 To: 3.542	SP R SP U SP C	2002 2003 2006	2003	\$9,000,000 \$5,000,000 \$8,000,000
					Scope: MAJOR WIDENING(O)		2000	Total	\$22,000,000
EFFERSON	2000 05 _ 247.20 Parent No.:	KY-1450	1.900	WIDEN BLUE LICK ROAD FROM BULLITT COUNTY LINE NORTH TO	FUNDING PHASE	GA YEAR 2002	KYTC YEAR	AMOUNT \$600,000	
	1996	05 - 247.00			THE SNYDER FREEWAY (LOU T.I.P.) Milepoints: From: 0 To: 1.873 Scope: MAJOR WIDENING(O)	SP R SP U	2005 2006		\$6,500,000 \$7,000,000
								Total	\$14,100,000
EFFERSON	2000 2000	05 _ 261.20 Parent No.: 05 _ 261.00	-		JEFFERSON BLVD. EXTENSION - SECTION 2; NORTHERN DITCH TO POPLAR LEVEL ROAD (G&D FOR	FUNDING PHASE	GA YEAR 2002	KYTC YEAR	AMOUNT \$6,063,400
	2000	05 _ 201.00			SECTION 2, SURFACING FOR SECTIONS 1 & 2) (LOU T.I.P.) (98CCR) (2000BOP) Milepoints: From: To:			Total	\$6,063,400
					Scope: NEW ROUTE(O)				
EFFERSON	2002	05 _ 311.60 Parent No.:	-		FEDERAL "TCSP" FUNDING FOR LOUISVILLE WATERFRONT REDEVELOPMENT PROJECT.	FUNDING PHASE	GA YEAR 2002	KYTC YEAR	AMOUNT \$1,250,000
	2002	05 _ 311.60			(02KYD) Milepoints: From: To:			Total	\$1,250,000
			1414 000		Scope: TRANSP ENHANCEMENT(P)				
EFFERSON	2000 2000	05 _ 320.00 Parent No.: 05 _ 320.00	KY-22	1.000	IMPLEMENT TRAFFIC FLOW IMPROVEMENT ALONG KY-22 IN THE VICINITY OF THE I-265	FUNDING PHASE	2003	KYTC YEAR	AMOUNT \$4,500,000
	2000				INTERCHANGE. (LOCAL PARTICIPATION) Milepoints: From: 3.74 To: 4.4	SP U SP C	2003 2004	Total	\$900,000 \$4,500,000 \$9,900,000
					Scope: SAFETY(P)				φ3,300,000
JEFFERSON 2000 2000	2000	05 _ 322.00 Parent No.: 05 _ 322.00	-	3.300	HURSTBOURNE PKWY EXTENSION FROM BARDSTOWN RD. TO FERN VALLEY RD. (LOU T.I.P.) (KYTC	FUNDING PHASE	GA YEAR 2002	KYTC YEAR	AMOUNT \$6,913,000
	2000	00 - 022.00			MATCH) Milepoints: From: To: Scope: NEW ROUTE(O)			Total	\$6,913,000

Page: 63 21 AUG 2002

COUNTY	IT	EM NO. & PARENT NO	ROUTE	LENGT	TH DESCRIPTION	FUND-SCHEDULING INFORM	ATION
JEFFERSON	2000 2000	05 _ 322.02 Parent No.: 05 _ 322.00	-	3.300	HURSTBOURNE PKWY EXTENSION FROM BARDSTOWN RD. TO FERN VALLEY RD. (LOU T.I.P.) (98KYD) "ADDITIONAL CONSTRUCTION FUNDS FOR 5-322.00"	FUNDING PHASE GA YEAR KYTC HPP C 2002 Total	XYEAR AMOUNT \$10,087,000 \$10,087,000
					Milepoints: From: To: Scope: NEW ROUTE(O)		
JEFFERSON	2000 2000	05 _ 323.01 Parent No.: 05 _ 323.01	KY-1931	2.600	WIDEN GREENWOOD ROAD FROM GREENBELT HWY TO DIXIE HWY (US-31W) (5-LANE IMPROVEMENT) (98CCR) Milepoints: From:.54 To: 3.139 Scope: MAJOR WIDENING(O)		2 YEAR AMOUNT 1003 \$5,000,000 \$3,500,000 \$10,000,000 \$18,500,000
JEFFERSON	2000 2000	05 _ 325.01 Parent No.: 05 _ 325.01	KY-1447	2.500	WESTPORT ROAD FROM HERR LANE TO HURSTBOURNE PARKWAY. Milepoints: From: 2.63 To: 5.22 Scope: MAJOR WIDENING(O)		YEAR AMOUNT 004 \$6,600,000 \$6,600,000
JEFFERSON	2000 2000	05 _ 344.00 Parent No.: 05 _ 344.00	KY-1747	1.600	WIDEN SOUTHBOUND HURSTBOURNE LANE TO 3 LANES FROM I-64 TO US-60 Milepoints: From: 4.443 To: 6.014 Scope: PE & ENVIRONMENTAL(O)	FUNDING PHASE GA YEAR KYTC SP D 2003 Total	\$1,500,000 \$1,500,000
JEFFERSON	2000 2000	05 _ 344.01 Parent No.: 05 _ 344.00	KY-1747	1.600	WIDEN SOUTHBOUND HURSTBOURNE LANE TO 3 LANES FROM I-64 TO US-60 Milepoints: From: 4.443 To: 6.014 Scope: RECONSTRUCTION(O)	FUNDING PHASE GA YEAR KYTC SP D 2005 SP R 2006 SP U 2006 Total Total	YEAR AMOUNT \$600,000 \$1,000,000 \$1,500,000 \$1,500,000 \$3,100,000 \$3,100,000
JEFFERSON	2000 1998	05 - 353.00 Parent No.: 05 - 965.08	-	.850	ENGLISH STATION ROAD IN LOUISVILLE; WIDEN TO 3 LANES FROM AVOCA ROAD TO AIKEN ROAD. Milepoints: From: To: Scope: MINOR WIDENING(O)	SLO R 2002 20 SLO U 2002 20	CYEAR AMOUNT 003 \$600,000 003 \$200,000 005 \$2,500,000 \$3,300,000 \$3,300,000
IEFFERSON	2000 2000	05 _ 373.00 Parent No.: 05 _ 373.00	KY-1819	1.900	RECONSTRUCT AND WIDEN WATTERSON TRAIL FROM PLANTSIDE DRIVE TO BLANKENBAKER ROAD. (98CCR) Milepoints: From: 10.95 To: 12.879 Scope: RECONSTRUCTION(O)	FUNDING PHASE GA YEAR KYTC SP R 2006 SP U 2006 Total	EYEAR AMOUNT \$3,000,000 \$2,500,000 \$5,500,000 \$5,500,000
JEFFERSON	1998 1998	05 _ 383.00 Parent No.: 05 _ 383.00	-		LOUISVILLE RIDESHARE PROGRAM Milepoints: From: To: Scope: CONGESTION MITIGTN(O)	FUNDING PHASE GA YEAR KYTC SLO C 2003 Total	YEAR AMOUNT \$588,000 \$588,000
IEFFERSON	1998 1998	05 _ 384.00 Parent No.: 05 _ 384.00	-		LOUISVILLE RIDESHARE PROGRAM Milepoints: From: To: Scope: CONGESTION MITIGTN(O)	FUNDING PHASE GA YEAR KYTC SLO C 2004 Total	XYEAR AMOUNT \$676,000 \$676,000
IEFFERSON	2000 1998	05 _ 387.20 Parent No.: 05 _ 387.00	-	.631	STONESTREET ROAD (SECTION 2); WIDEN TO 3-LANES FROM GENE SNYDER FREEWAY TO VALLEY STATION ROAD (2000BOP) Milepoints: From: To: Scope: MAJOR WIDENING(O)	FUNDING PHASE GA YEAR KYTC SLO C 2003 Total	\$1,500,000 \$1,500,000
JEFFERSON	2000 2000	05 _ 400.02 Parent No.: 05 _ 400.02	-		BICYLCE AND PEDESTRIAN FACILITIES IN THE LOUISVILLE URBANIZED AREA (LOU T.I.P.) Milepoints: From: To: Scope: MATCHED FED FUNDS(O)	FUNDING PHASE GA YEAR KYTC SLO C 2002 Total	2 YEAR AMOUNT \$203,046 \$203,046

Page: 64 21 AUG 2002

COUNTY	ІТ	EM NO. & PARENT NO	ROUTE	LENGT	H DESCRIPTION	FUND-SCHEDULING INFORMATION	
JEFFERSON	2000 2000	05 _ 401.00 Parent No.: 05 _ 401.00	KY-913	.600	EXTEND BLANKENBAKER ROAD FROM BLANKENBAKER ACCESS ROAD TO TAYLORSVILLE ROAD (LOU T.I.P.)(KYTC MATCH) Milepoints: From: To: Scope: NEW ROUTE(O)),000),000),000
JEFFERSON	2000 2000	05 _ 402.00 Parent No.: 05 _ 402.00	-		REPLACE 4 BRIDGES: BRECKENRIDGE ST OVER S FORK BEARGRASS CREEK, OAK ST OVER S FORK BEARGRASS CREEK, PAYNE ST OVER BEARGRASS CREEK & SCHUFF AVE OVER FORK OF BEARGRASS CREEK (LOU T.I.P.) Milepoints: From: To: Scope: BRIDGE REPLACEMENT(P)	FUNDING PHASE GA YEAR KYTC YEAR AMOUNT SLO C 2002 \$1,875 Total \$1,875	5,000
JEFFERSON	2000 2000	05 _ 403.00 Parent No.: 05 _ 403.00	-	1.800	WIDEN COOPER CHAPEL RD ADDING TURN LANE AT INTERSECTIONS FROM PRESTON HWY TO SMYRNA RD (LOU T.I.P.)(ALL WORK BY JEFFERSON COUNTY)(LOCAL MATCH) Milepoints: From: To: Scope: MINOR WIDENING(O)	FUNDING PHASE GA YEAR KYTC YEAR AMOUNT SLO R 2002 \$2,500 SLO U 2003 \$600 SLO C 2004 \$3,800 Total \$6,900 \$6,900),000),000),000
JEFFERSON	2000 2000	05 - 405.00 Parent No.: 05 - 405.00	-	1.000	WIDEN JOHNSONTOWN ROAD ADDING CENTER TURN LANE FROM MAHONEY DR TO BLACK POND CREEK (LOU T.I.P.)(ALL WORK BY JEFFERSON COUNTY)(LOCAL MATCH) Milepoints: From: To: Scope: MINOR WIDENING(O)),000),000),000
JEFFERSON	2000 2000	05 _ 406.00 Parent No.: 05 _ 406.00	-	.100	RIVER ROAD BRIDGE; RECONSTRUCT 1-LANE BRIDGE TO 2 LANES OVER HARRODS CREEK (LOU T.I.P.)(ALL WORK BY JEFFERSON COUNTY)(LOCAL MATCH) Milepoints: From: To: Scope: BRIDGE REHAB(P)		5,000 0,000 0,000
JEFFERSON	2002 2002	05 _ 419.00 Parent No.: 05 _ 419.00			RECONSTRUCT JOHNSONTOWN ROAD IN THE VICINITY OF THE RIVERPORT INDUSTRIAL PARK IN WESTERN JEFFERSON COUNTY. (02KYD) Milepoints: From: To: Scope: RECONSTRUCTION(O)	FUNDING PHASE GA YEAR KYTC YEAR AMOUN KYD C 2002 \$1,000 Total \$1,000	0,000
JEFFERSON	2002 2002	05 - 420.00 Parent No.: 05 - 420.00	-		FEDERAL "TCSP" FUNDING DEDICATED TO FEGENBUSH LANE IN JEFFERSON COUNTY. (02KYD) Milepoints: From: To: Scope: MATCHED FED FUNDS(O)		T),000),000
JEFFERSON	1998 1996	05 _ 430.02 Parent No.: 05 _ 430.01	KY-1020	.600	WIDEN 2ND STREET FROM JEFFERSON TO BROADWAY (TO BE LET BY THE CITY OF LOUISVILLE) (LOU T.I.P.) (LOCAL MATCH) Milepoints: From: 12.047 To: 12.627 Scope: MINOR WIDENING(O)	FUNDING PHASE GA YEAR KYTC YEAR AMOUNT SLO C 2002 \$4,300 Total \$4,300	0,000
JEFFERSON	1998 1998	05 _ 430.03 Parent No.: 05 _ 430.03	KY-1020	.500	SECOND STREET IN LOUISVILLE; WIDEN SECOND STREET FROM JEFFERSON TO BROADWAY (STATE CONTRIBUTION) Milepoints: From: 12.097 To: 12.627 Scope: MINOR WIDENING(O)	FUNDING PHASE GA YEAR KYTC YEAR AMOUN' SP C 2002 \$1,000 Total \$1,000	0,000

COUNTY	IT	EM NO. & PARENT NO	ROUTE	LENGT	H DESCRIPTION	FUND	-SCHE	DULING IN	IFORMATION	
JEFFERSON	2000 1996	05 - 964.00 Parent No.: 99 - 206.20	-		I-65 CONNECTOR (WARNOCK) & CRITTENDEN DRIVE IN LOUISVILLE; RECONSTRUCT INTERSECTION CORRECTING SIGHT DISTANCE AND WRONG TURN MOVEMENTS (CITY OF LOUISVILLE) (2000BOP)	FUNDING PI	HASE C	GA YEAR 2002	KYTC YEAR 2003 Total	AMOUNT \$130,000 \$130,000
					Milepoints: From: To: Scope: SAFETY-HAZARD ELIM(P)					
JEFFERSON	2000 2000	05 _ 965.09 Parent No.: 05 _ 965.09	-		DEDICATED FEDERAL AID STP FUNDS EARMARKED FOR LOUISVILLE URBANIZED AREA AND SUBJECT TO MPO CONTROL Milepoints: From: To: Scope: MATCHED FED FUNDS(O)	FUNDING PH	HASE C	GA YEAR 2005	KYTC YEAR	AMOUNT \$5,000,000 \$5,000,000
IEFFERSON	1998 1996	05 _ 972.00 Parent No.: 99 _ 134.00	US-42	1.000	US 42, ADD FIFTH (5TH) LANE FOR LEFT TURNS, FROM FOX HARBOR LANE TO RIVER ROAD. Milepoints: From: 9.628 To: 10.548 Scope: SAFETY-HAZARD ELIM(P)	FUNDING PH SP SP SP	HASE R U C	GA YEAR 2004 2004 2006	KYTC YEAR	AMOUNT \$1,800,000 \$700,000 \$900,000 \$3,400,000
IEFFERSON	2002 1998	05 _ 972.01 Parent No.: 05 _ 972.00	US-42	1.000	US 42, ADD FIFTH (5TH) LANE FOR LEFT TURNS, FROM HARRODS CREEK TO RIVER ROAD. (02KYD) Milepoints: From: 9.628 To: 10.548 Scope: SAFETY-HAZARD ELIM(P)	FUNDING PI	HASE C	GA YEAR 2002	KYTC YEAR Total	AMOUNT \$750,000 \$750,000
JEFFERSON	1998 1996	05 _ 981.00 Parent No.: 99 _ 135.00	KY-1065	.500	KY 1065, ALIGN OFFSET INTERSECTION AT VAUGHN MILL ROAD; SIGNALIZE Milepoints: From: 9.116 To: 9.616 Scope: SAFETY-HAZARD ELIM(P)	FUNDING PH HES HES HES	HASE R U C	GA YEAR 2002 2002 2003	KYTC YEAR 2003 2003 2004 Total	AMOUNT \$200,000 \$115,000 \$350,000 \$665,000
JEFFERSON	1998 1998	05 - 982.00 Parent No.: 05 - 982.00	-		TREVILLIAN WAY; INTERSECTION IMPROVEMENT @ POPLAR LEVEL ROAD (ALL WORK BY CITY OF LOUISVILLE) Milepoints: From: To: Scope: SAFETY(P)	FUNDING PH SLO SLO SLO	HASE R U C	GA YEAR 2003 2004 2004	KYTC YEAR	AMOUNT \$150,000 \$100,000 \$400,000 \$650,000
IEFFERSON	1998 1998	05 _ 1012.07 Parent No.: 05 _ 1012.07	-		LOUISVILLE INCIDENT MANAGEMENT PROGRAM (TRIMARC) CONSTRUCTION. (KYTC SHARE) Milepoints: From: To: Scope: CONGESTION MITIGTN(O)	FUNDING PH CM CM	HASE D C	GA YEAR 2003 2003	KYTC YEAR	AMOUNT \$350,000 \$4,100,000 \$4,450,000
JEFFERSON	1998 1998	05 _ 1012.08 Parent No.: 05 _ 1012.08	-		LOUISVILLE INCIDENT MANAGEMENT PROGRAM (TRIMARC) CONSTRUCTION. (KYTC SHARE) Milepoints: From: To: Scope: CONGESTION MITIGTN(O)	FUNDING PI CM CM	HASE D C	GA YEAR 2004 2004	KYTC YEAR	AMOUNT \$200,000 \$4,600,000 \$4,800,000
JEFFERSON	2000 1996	05 _ 1012.09 Parent No.: 05 _ 1012.01	-		LOUISVILLE INCIDENT MANAGEMENT PROGRAM (TRIMARC) CONSTRUCTION. (KYTC SHARE) Milepoints: From: To: Scope: CONGESTION MITIGTN(O)	FUNDING P CM CM	HASE D C	GA YEAR 2005 2005	KYTC YEAR	AMOUNT \$200,000 \$4,900,000 \$5,100,000
JEFFERSON	2000 1996	05 - 1012.10 Parent No.: 05 - 1012.01	-		LOUISVILLE INCIDENT MANAGEMENT PROGRAM (TRIMARC) CONSTRUCTION. (KYTC SHARE) Milepoints: From: To: Scope: CONGESTION MITIGTN(O)	FUNDING P	HASE C	GA YEAR 2006	KYTC YEAR	AMOUNT \$1,600,000 \$1,600,000

Page: 66 21 AUG 2002

COUNTY	п	EM NO. & PARENT NO	ROUTE	LENGT	H DESCRIPTION	FUND-SCH	EDULING I	NFORMATION	
JEFFERSON	2000	05 _ 1023.00	KY-2265	.100	REPLACE BRIDGE & APPROACHES	FUNDING PHASE	GA YEAR	KYTC YEAR	AMOUNT
		Parent No.:			AT BRANCH OF FLOYDS FORK 1.2MI N KY-1531 (B84).	BRX R	2002		\$5,000
	2000	05 _ 1023.00			Milepoints: From: 1.153 To: 1.253	BRX U	2002		\$15,000
					Scope: BRIDGE REPLACEMENT(P)	BRX C	2003		\$82,000
								Total	\$102,000
JEFFERSON	2000	05 _ 1026.00	US-60	.100	REPLACE BRIDGE & APPROACHES	FUNDING PHASE	GA YEAR	KYTC YEAR	AMOUNT
		Parent No .:			AT FLOYDS FORK 0.8MI E BECKLEY STATION ROAD (B09).	BRO R	2005		\$235,000
	2000	05 _ 1026.00			. ,	BRO U	2005		\$300,000
					Milepoints: From: 13.507 To: 13.607 Scope: BRIDGE REPLACEMENT(P)	BRO C	2006		\$3,160,000
					Scope. BRIDGE REFERCEMENT(F)			Total	\$3,695,000
EFFERSON	2000	05 _ 1027.00	-	.100	REPLACE BRIDGE & APPROACHES	FUNDING PHASE	GA YEAR	KYTC YEAR	AMOUNT
22	2000	Parent No.:			ON OLD TAYLORSVILLE RD AT		-		
	2000	05 - 1027.00			CANE RUN 0.1MI N-JCT NEW KY-155	BRZ D BRZ R	2002 2003		\$40,000 \$15,000
					(C172).				\$15,000 \$15,000
					Milepoints: From: To:	BRZ U BRZ C	2003		\$15,000
					Scope: BRIDGE REPLACEMENT(P)	BRZ C	2004		\$260,000
								Total	\$330,000
IEFFERSON	2002	05 _ 1038.00	-	.100	REPLACE BRIDGE OVER BIG RUN	FUNDING PHASE	GA YEAR	KYTC YEAR	AMOUNT
		Parent No.:			(C55). (SR=37.8)	BRZ D	2005		\$125,000
	2002	05 - 1038.00			Milepoints: From: To:	BRZ R	2007		\$300,000
					Scope: BRIDGE REPLACEMENT(P)	BRZ U	2007		\$175,000
						BRZ C	2008		\$450,000
								Total	\$1,050,000
JEFFERSON 199	1008	05 _ 2000.00	I-264	5.500	I-264 FROM MP 0.46 TO MP 5.96,	FUNDING PHASE	GA YEAR	KYTC YEAR	AMOUNT
	1550	Parent No.:			KY 2049 (CRUMS LANE). (TO BE				
	1996	99 - 300.00			LET WITH 5-2001.00 & 5-2026)	IM C	2002		\$12,500,000
					Milepoints: From: .46 To: 5.96			Total	\$12,500,000
					Scope: PAVEMENT REHAB-INT(P)				
JEFFERSON	1998	05 _ 2000.01	I-264	5.500	I-264 FROM MP 0.46 TO MP 5.96,	FUNDING PHASE	GA YEAR	KYTC YEAR	AMOUNT
		Parent No.:			KY2049 (CRUMS LANE). (ADDITIONAL FUNDING FOR C	IM C	2003		\$10,000,000
	1998	05 - 2000.00			PHASE)			Total	\$10,000,000
					Milepoints: From: .46 To: 5.96				• •,• • • • • • •
					Scope: PREFINANCD CONVRSN(P)				
IEFFERSON	2002	05 _ 2000.02	I-264	5.500	I-264 FROM MP 0.46 TO MP 5.96,	FUNDING PHASE	GA YEAR	KYTC YEAR	AMOUNT
		Parent No.:			KY 2049 (CRUMS LANE). (ADDITIONAL FUNDING FOR C	IM C	2004		\$10,000,000
	1998	05 - 2000.00			PHASE)			Total	\$10,000,000
					Milepoints: From: .46 To: 5.96				÷10,000,000
					Scope: PREFINANCD CONVRSN(P)				
EFFERSON	2002	05 _ 2000.03	I-264	5.500	I-264 FROM MP 0.46 TO MP 5.96,	FUNDING PHASE	E GA YEAR	KYTC YEAR	AMOUNT
		Parent No .:			KY 2049 (CRUMS LANE). (ADDITIONAL FUNDING FOR C	IM C	2005		\$7,500,000
	1998	05 - 2000.00			PHASE)			Total	\$7,500,000
					Milepoints: From: .46 To: 5.96				$\psi_{1}, 300, 000$
					Scope: PREFINANCD CONVRSN(P)				
EFFERSON	1998	05 _ 2001.00	I-264	2.100	I-264 FROM MP 5.96, KY 2049 TO	FUNDING PHASE	GA YEAR	KYTC YEAR	AMOUNT
		Parent No.:			MP 8.04, W OF KY 1931. (TO BE LET	IM C	2002		\$11,500,000
	1996	99 - 300.00			WITH 5-2000.00 & 5-2026.00)		2002	Total	
					Milepoints: From: 5.96 To: 8.04 Scope: PAVEMENT REHAB-INT(P)			Total	\$11,500,000
		05 0000	1-265	2 100					AMOUNT
IEFFERSON	1998	05 _ 2002.00	1-200	3.100	SNYDER FREEWAY; I-265 FROM MP 15.64,.47 E OF KY 864 TO MP	FUNDING PHASE		KYTC YEAR	AMOUNT
		Parent No.:			18.8,.46 E OF BILLTOWN RD.	IM C	2003		\$7,000,000
	2000	00 201.00			10.0,.40 L OF BILLTOWN ND.				
	2000	99 - 301.00			Milepoints: From: 15.642 To: 18.8			Total	\$7,000,000

Page: 67 21 AUG 2002

COUNTY	п	EM NO. & PARENT NO	ROUTE	LENGT	DESCRIPTION	FUND-SCHEDULING INFORMATION	
JEFFERSON	2000 2000	05 _ 2021.00 Parent No.: 05 _ 2021.00	KY-1065	2.400	KY-1065 FROM MP 5.25, BRIARCLIFF ROAD TO MP 7.655, KY-2052	FUNDING PHASE GA YEAR KYTC YEAR SP C 2005	AMOUNT \$2,000,000
					Milepoints: From: 5.25 To: 7.655 Scope: PAVEMENT REHAB-PRI(P)	i otai	\$2,000,000
JEFFERSON	2000	05 _ 2022.00 Parent No.:	KY-1631	1.400	KY-1631 FROM MP 3.371, .09MI E OF ULRICH ROAD TO MP 4.774, GRADE LANE	FUNDING PHASE GA YEAR KYTC YEAR A	AMOUNT \$650,000
	2000	05 - 2022.00			Milepoints: From: 3.371 To: 4.774 Scope: PAVEMENT REHAB-PRI(P)	Total	\$650,000
JEFFERSON	1998	05 _ 2026.00 Parent No.:	US-31W	.400	US-31W FR MP 14.59, BEGIN PCC TC MP 14.96, END PCC. (TO BE LET WITH 5-2000.00 & 5-2001.00)	FUNDING PHASE GA YEAR KYTC YEAR	AMOUNT \$350,000
	1996	99 _ 277.00			Milepoints: From: 14.59 To: 14.96 Scope: PAVEMENT REHAB-PRI(P)	Total	\$350,000
JEFFERSON DLDHAM	2000	05 _ 2029.00 Parent No.:	I-71	12.400	MILL AND INTERMEDIATE OVERLAY FROM THE I-265/KY-481		
	2000	05 - 2029.00			ICHNG (MP 9.1) TO MP 21.6 Milepoints: From: 9.1 To: 11.315 Milepoints: From: 11.315 To: 21.6	IM D 2004 IM C 2006 Total	\$6,000,000 \$6,500,000
					Scope: PAVEMENT REHAB-INT(P)		
JEFFERSON OLDHAM	2002 2000	05 _ 2029.01 Parent No.: 05 _ 2029.00	I-71	12.400	MILL AND INTERMEDIATE OVERLAY FROM THE I-265/KY-841 ICHNG (MP 9.1) TO MP 21.6. (ADDITIONAL FUNDING FOR C PHASE)	FUNDING PHASE GA YEAR KYTC YEAR // IM C 2007 Total	AMOUNT \$9,000,000 \$9,000,000
					Milepoints: From: 9.1 To: 11.315 Milepoints: From: 11.315 To: 21.6 Scope: PREFINANCD CONVRSN(P)		
JEFFERSON	2000	05 _ 2030.00	I-64	6.000	THIN OVERLAY FROM MP 13.2 TO I- 265 (MP 19.2)		\$2,000,000 AMOUNT \$650,000 \$650,000 AMOUNT \$350,000 \$350,000 \$6,000,000 \$6,500,000 \$6,500,000 AMOUNT \$9,000,000
	2000	Parent No.: 05 - 2030.00			Milepoints: From: 13.2 To: 19.2 Scope: PAVEMENT REHAB-INT(P)	IM C 2005 Total	
IEFFERSON	2000	05 _ 8000.00 Parent No.:	-	.200	WIDEN BASHFORD MANOR LANE TO 3 LANES FROM NEWBURG ROAD TO GLADDEN DRIVE AND	FUNDING PHASE GA YEAR KYTC YEAR	
	2000	05 - 8000.00			REPLACE 2-LANE BRIDGE (00CCN) Milepoints: From: To:	SP U 2002 2003 SP C 2004	\$75,000
					Scope: MINOR WIDENING(O)	Total	
EFFERSON	2002 2002	05 _ 8102.00 Parent No.: 05 _ 8102.00	I-65	.650	IMPROVEMENTS TO I-65 FROM CRITTENDEN DRIVE TO ARTHUR STREET. (02CCN)	IM D 2003	\$250,000
					Milepoints: From: 132.60 To: 133.25 Scope: SPOT IMPROVEMENTS(O)	Total	\$250,000
EFFERSON	2002	05 _ 8105.00 Parent No.:	-		WIDEN BUECHEL BANK RD. TO 3 LANES FROM GE APPLIANCE PARK TO BUECHEL BY-PASS. (02CCN)	FUNDING PHASE GA YEAR KYTC YEAR SP R 2004	
	2002	05 - 8105.00			Milepoints: From: To: Scope: MINOR WIDENING(O)	SP U 2004 SP C 2004 2005 Total	\$2,500,000
JEFFERSON	2002	05 _ 8106.00	I-264		INSTALL SOUND BARRIER ON THE NORTHSIDE OF WATTERSON		
	2002	Parent No.: 05 - 8106.00			EXPRESSIVAT FROM THE WEST SIDE OF THE NEWBURG INTERCHANGE GOING 1,000 FEET WEST. (02CCN)	SP C 2004 Total	
					Milepoints: From: 14.5 To: 14.7 Scope: ENVIRO MITIGATION(P)		

Page: 68 21 AUG 2002

COUNTY	п	EM NO. & PARENT NO	ROUTE	LENGT	H DESCRIPTION	FUND-SCHEDULING INFORMATION	
JEFFERSON	2002 2002	05 _ 8107.00 Parent No.: 05 _ 8107.00	I-264		INSTALL SOUND BARRIER ON THE SOUTHSIDE OF WATTERSON EXPRESSWAY BETWEEN TAYLORSVILLE RD. AND BRECKENRIDGE LANE. (02CCN)	FUNDING PHASE GA YEAR KYTC YEAR SP C 2004 Total	AMOUNT \$400,000 \$400,000
					Milepoints: From: 17.085 To: 17.943 Scope: ENVIRO MITIGATION(P)		
JESSAMINE	2000 1998	07 _ 87.10 Parent No.: 07 _ 87.02	-	4.300	EAST NICHOLASVILLE BYPASS SECTION I; FROM US-27 NORTH OF NICHOLASVILLE, EXTENDING SOUTHEASTERLY TO KY-39. (2000BOP) Milepoints: From: To:	FUNDING PHASE GA YEAR KYTC YEAR STP R 2006 STP U 2007 Total	AMOUNT \$5,000,000 \$726,000 \$5,726,000
					Scope: NEW ROUTE(O)		
JESSAMINE	2002 2000	07 _ 87.11 Parent No.: 07 _ 87.10	-	4.300	EAST NICHOLASVILLE BYPASS SECTION I; FROM US-27 NORTH OF NICHOLASVILLE, EXTENDING SOUTHEASTERLY TO KY-39. (ADDITIONAL FUNDING FOR R PHASE)	FUNDING PHASE GA YEAR KYTC YEAR STP R 2007 Total	AMOUNT \$5,000,000 \$5,000,000
					Milepoints: From: To: Scope: PREFINANCD CONVRSN(O)		
JESSAMINE	2002 2000	07 _ 87.12 Parent No.: 07 _ 87.10	-	4.300	EAST NICHOLASVILLE BYPASS SECTION I; FROM US-27 NORTH OF NICHOLASVILLE, EXTENDING SOUTHEASTERLY TO KY-39. (ADDITIONAL FUNDING FOR R PHASE)	FUNDING PHASE GA YEAR KYTC YEAR STP R 2008 Total	AMOUNT \$5,000,000 \$5,000,000
					Milepoints: From: To: Scope: PREFINANCD CONVRSN(O)		
JESSAMINE	1996 1996	07 - 318.01 Parent No.: 07 - 318.00	US-68	6.000	HARRODSBURG-LEXINGTON RD; RECONST FR KY-29 N OF WILMORE TO 4800' S OF BRANNON RD (PHASE-II DESIGN) Milepoints: From: 4.504 To: 10.201 Scope: RECONSTRUCTION(O)	FUNDING PHASE GA YEAR KYTC YEAR SP R 2003 SP U 2004 SP C 2006	AMOUNT \$2,500,000 \$1,000,000 \$7,000,000 \$10,500,000
JOHNSON	2002 2002	12 . 133.00 Parent No.: 12 . 133.00	-	.500	NEW CONSTRUCTION OF A BRIDGE OVER LEVISA FORK OF THE BIG SANDY RIVER FROM KY-40 TO CONCORD @ KY-1145. Milepoints: From: To: Scope: NEW ROUTE(O)	FUNDING PHASE GA YEAR KYTC YEAR RRS D 2002 RRS R 2004 RRS U 2004 RRS C 2005	AMOUNT \$500,000 \$200,000 \$100,000 \$3,200,000 \$4,000,000
JOHNSON	2002 2002	12 . 134.00 Parent No.: 12 . 134.00	-		FEDERAL HIGHWAY FUNDS DEDICATED TO RECONSTRUCT STONE COAL ROAD IN JOHNSON COUNTY. (02KYD) Milepoints: From: To: Scope: RECONSTRUCTION(O)	FUNDING PHASE GA YEAR KYTC YEAR KYD C 2002 Total	AMOUNT \$1,875,000 \$1,875,000
JOHNSON	1996 1996	12 297.00 Parent No.: 12 297.00	-		LOCATE NEW BRIDGE OVER LEVISA FORK AT RIVER, KY. Milepoints: From: To: Scope: DESIGN ENGINEERING(O)	FUNDING PHASE GA YEAR KYTC YEAR SP U 2002 SP C 2004 Total	AMOUNT \$250,000 \$4,100,000 \$4,350,000
JOHNSON JOHNSON	1996 1996	12 _ 1036.00 Parent No.: 12 _ 1036.00	KY-40	.100	PAINTSVILLE-SALYERSVILLE, BRIDGES & APPRS AT BIG PAINT CREEK.68 W OF KY-172 AND BARNETTS CREEK 0.83 W OF KY- 172 (R,U & C FOR 12-1038.00).	FUNDING PHASE GA YEAR KYTC YEAR BRO R 2002 BRO C 2004 Total	AMOUNT \$700,000 \$2,800,000 \$3,500,000
					Milepoints: From: 6.408 To: 6.508 Milepoints: From: 6.25 To: 6.35		
					Scope: BRIDGE REPLACEMENT(P)		

Page: 69 21 AUG 2002

COUNTY	ІТ	EM NO. & PARENT NO	ROUTE	LENGT	H DESCRIPTION	FUND-SCHEDULING INFORMATION
JOHNSON	2000 2000	12 . 1068.00 Parent No.: 12 . 1068.00	KY-2040	.100	REPLACE BRIDGE & APPROACHES AT GREASY CREEK 0.1MI NW OF KY-40 (B42). Milepoints: From: .006 To: .106 Scope: BRIDGE REPLACEMENT(P)	FUNDING PHASE GA YEAR KYTC YEAR AMOUNT BRX R 2003 \$350,000 BRX U 2003 \$250,000 BRX C 2004 \$800,000 Total \$1,400,000
JOHNSON	1998 1998	12 _ 5002.00 Parent No.: 12 _ 5002.00	KY-1100	.100	EMBANKMENT FAILURE @ MP .2 TO .3 Milepoints: From: .2 To: .3 Scope: LANDSLIDE REPAIR(P)	FUNDING PHASE GA YEAR KYTC YEAR AMOUNT SP R 2003 \$300,000 SP U 2003 \$150,000 SP C 2006 \$500,000 Total \$950,000 \$950,000
JOHNSON	1998 1998	12 _ 5008.00 Parent No.: 12 _ 5008.00	KY-321	1.250	CORRECT ROCKFALL HAZARD @ MP 1.80 TO 3.05 Milepoints: From: 1.8 To: 3.05 Scope: ROCKFALL MITIGTN(P)	FUNDING PHASE GA YEAR KYTC YEAR AMOUNT SP D 2006 \$300,000 Total \$300,000
KENTON	2000 2000	06 - 11.00 Parent No.: 06 - 11.00	I-75	.100	ADD RESTROOM FACILITY TO I-75 WEIGH STATION IN KENTON COUNTY (DESIGN AUTHORIZED UNDER ITEM NO. 99-44.00) Milepoints: From: 168.58 To: 168.68 Scope: WEIGH STA REHAB(P)	FUNDING PHASE GA YEAR KYTC YEAR AMOUNT IM C 2003 \$475,000 Total \$475,000
KENTON	2000 2000	06 _ 17.00 Parent No.: 06 _ 17.00	I-75	.500	INITIATE PRELIMINARY ENGINEERING AND ENVIRONMENTAL STUDIES TO EVALUATE THE REPLACEMENT OF THE EXISTING I-71/75 BRENT SPENCE BRIDGE OVER THE OHIO RIVER BETWEEN COVINGTON, KY AND CINCINNATI, OHIO. (02KYD) Milepoints: From: 191.28 To: 191.78 Scope: BRIDGE REPLACEMENT(P)	FUNDING PHASE GA YEAR KYTC YEAR AMOUNT KYD D 2002 \$2,000,000 Total \$2,000,000
KENTON	1996 1996	06 _ 71.02 Parent No.: 06 _ 71.02	KY-1303	1.400	TURKEYFOOT ROAD FROM DUDLEY RD. TO LINDENWOOD (OKI T.I.P.) (98CCR) Milepoints: From: 3.667 To: 5.017 Scope: RELOCATION(O)	FUNDING PHASE GA YEAR KYTC YEAR AMOUNT SNK C 2002 \$8,000,000 Total \$8,000,000
KENTON	1996 1996	06 _ 71.03 Parent No.: 06 _ 71.03	KY-1303	1.800	TURKEYFOOT ROAD FROM AUTUMN TO WEST RICHARDSON ROAD (OKI TIP) Milepoints: From: 1.257 To: 3.007 Scope: RELOCATION(O)	FUNDING PHASE GA YEAR KYTC YEAR AMOUNT SNK U 2004 \$1,400,000 SNK C 2005 \$10,000,000 Total \$11,400,000
KENTON	1996 1996	06 . 273.00 Parent No.: 06 . 273.00	KY-1120	.700	RECONSTRUCT 12TH ST. FR I-75 TC SCOTT STREET (OKI T.I.P.) Milepoints: From: 0 To: .685 Scope: MINOR WIDENING(O)	FUNDING PHASE GA YEAR KYTC YEAR AMOUNT SNK D 2004 \$300,000 SNK R 2005 \$7,000,000 SNK U 2005 \$1,140,000 SNK C 2007 \$6,500,000 Total \$14,940,000 \$14,940,000
KENTON	1996 1996	06 - 300.00 Parent No.: 06 - 300.00	KY-17	.200	NEW OHIO RIVER BR. FR COVINGTON TO CINN. NEAR SUSPENSION BR. BRIDGE & APPROACHES; KY. SHARE (CONST. PHASE-I). (MONEYS FROM THIS PROJECT MAY BE USED FOR THE INDUSTRIAL ROAD WIDENING PROJECT IN BOONE CO.) Milepoints: From: 24.009 To: 24.401 Scope: BRIDGE REPLACEMENT(P)	FUNDING PHASE GA YEAR KYTC YEAR AMOUNT STP D 2003 \$2,100,000 STP C 2005 \$9,000,000 Total \$11,100,000

Page: 70 21 AUG 2002

COUNTY	IT	EM NO. & PARENT NO	ROUTE	LENGT	H DESCRIPTION	FUND-SCH	EDULING IN	NFORMATION		
KENTON	1996 1996	06 _ 313.10 Parent No.: 06 _ 313.10	KY-17	3.500	COVINGTON-INDEPENDENCE; MADISON ROAD FR PELLEY ROAD TO KY-16	FUNDING PHASE	GA YEAR 2003	KYTC YEAR	AMOUNT \$26,000,000	
	1990	06 - 313.10			Milepoints: From: 9.521 To: 13.032 Scope: MAJOR WIDENING(O)			Total	\$26,000,000	
ENTON	1996	06 _ 344.00	KY-16	4.200	RECONSTRUCT KY-16 (TAYLOR	FUNDING PHASE	GA YEAR	KYTC YEAR	AMOUNT	
		Parent No.:			MILL ROAD) FROM I-275 TO HANDS PIKE. (98CCR)	SP R	2004		\$15,000,000	
	1996	06 - 344.00			Milepoints: From: 9.541 To: 13.786	SNK U	2004		\$7,000,000	
					Scope: RELOCATION(O)	SP C	2006		\$17,000,000	
								Total	\$39,000,000	
ENTON	1996	06 _ 350.00	-	.500	CONSTRUCT NEW CONNECTOR FROM KY-17 AT HIGHLAND PIKE	FUNDING PHASE	GA YEAR	KYTC YEAR	AMOUNT	
	1996	Parent No.:			DIRECTLY TO FIDELITY	SP D	2002		\$300,000	
	1990	06 _ 350.00			INVESTMENTS COMPLEX.	SP R	2003			
					Milepoints: From: To:	SP U	2003			
					Scope: NEW ROUTE(O)	SP C	2004			
								Total	\$19,300,000	
KENTON	2000	06 _ 973.00	KY-16	.100	RECONSTRUCT I-SECT WITH KY- 536 WEST (CUT VERTICAL CURVE).	FUNDING PHASE	GA YEAR	KYTC YEAR	AMOUNT	
	1996	Parent No.:			, , , , , , , , , , , , , , , , , , ,	HES C	2002		\$290,000	
	1996	99 - 206.01			Milepoints: From: 5.46 To: 5.56 Scope: SAFETY-HAZARD ELIM(P)			Total	\$290,000	
KENTON	1996	06 _ 1030.00	KY-8	.100	ELIMINATE BRIDGE OVER	FUNDING PHASE	GA YEAR	KYTC YEAR	AMOUNT	
	Parent N	Parent No.:			ABANDONED CNO & TP RAILROAD .7 NE OF KY-1072 IN LUDLOW	BRO C	2003		\$1,500,000	
1996	06 _ 1030.00			Milepoints: From: 4.773 To: 4.873			Total	\$1,500,000		
					Scope: BRIDGE REPLACEMENT(P)					
KNOTT 2	2000	12 _ 283.20	KY-550	.100	IMPROVEMENTS TO KY-550 IN	FUNDING PHASE	GA YEAR	KYTC YEAR	AMOUNT	
		Parent No.:			HINDMAN; REPLACE THE BLUE THRU GIRDER BRIDGE (B54) OVER	SP C	2003		\$26,000,000 \$26,000,000 \$15,000,000 \$17,000,000 \$17,000,000 \$17,000,000 \$39,000,000 AMOUNT \$300,000 \$18,000,000 \$19,300,000 \$19,300,000 \$19,300,000 \$11,500,000 \$1,500,000 \$1,500,000	
	1998	12 _ 283.00			THE LEFT FORK OF TROUBLESOME CREEK @ KY 160.			Total	\$1,114,000	
					Milepoints: From: 11.65 To: 11.75 Scope: BRIDGE REPLACEMENT(P)					
KNOTT	2000	12 _ 283.30	-	.100	IMPROVEMENTS TO KY-550 IN	FUNDING PHASE	GA YEAR	KYTC YEAR	AMOUNT	
		Parent No.:			HINDMAN; REPLACE BRIDGE OVER TROUBLESOME CREEK NEAR THE	SP R	2002		\$150,000	
	1998	12 _ 283.00			KNOTT COUNTY COURTHOUSE.	SP U	2002		\$100,000	
					Milepoints: From: To:	SP C	2003	2004	\$675,000	
					Scope: BRIDGE REPLACEMENT(P)			Total	\$925,000	
NOTT	2000	12 _ 283.40	-	.500	IMPROVEMENTS TO KY-550 IN	FUNDING PHASE	GA YEAR	KYTC YEAR	AMOUNT	
		Parent No.:			HINDMAN; CONSTRUCT NEW BRIDGE OVER TROUBLESOME	SP U	2002	2004	\$100,000	
	1998	12 - 283.00			CREEK AT THE NEW ARTS AND	SP C	2003	2004	\$900,000	
					CRAFTS COLLEGE @ KY 160.			Total	\$1,000,000	
					Milepoints: From: To: Scope: SAFETY(P)					
NOTT	1998	12 242.02	_		KNOTT COUNTY INDUSTRIAL AND	FUNDING PHASE		KYTC YEAR	AMOUNT	
	1998	12 _ 343.02 Parent No.:			RECREATIONAL ACCESS ROAD.	SP C	2003	KITO LEAK		
	1998	12 - 343.02			Milepoints: From: To:		2003	Total		
					Scope: NEW ROUTE(O)			Total	\$4,800,000	
NOTT	2000	12 _ 1013.00	KY-3392	.100	REPLACE BRIDGE & APPROACHES	FUNDING PHASE	GA YEAR	KYTC YEAR	AMOUNT	
		Parent No.:			AT TROUBLESOME CREEK 0.1 MILE SOUTH OF KY-550 AT CARRIE (B68)	BRX D	2003		\$225,000	
	2000	12 _ 1013.00			Milepoints: From: 2.747 To: 2.847	BRX R	2005			
					Scope: BRIDGE REPLACEMENT(P)	BRX U	2005			
						BRX C	2006		\$1,250,000	
								Total	\$1,725,000	

Page: 71 21 AUG 2002

COUNTY	IT	EM NO. & PARENT NO	ROUTE	LENGT	H DESCRIPTION	FUND-SCHEDULING I	NFORMATION	
KNOTT	1998 1996	12 _ 2000.00 Parent No.: 99 _ 40.00	KY-80	5.100	REPAIR AND STRUCTURAL OVERLAY OF KY-80 FROM MP 0.0, PERRY CO. LINE TO MP 5.129, END PCC PAVEMENT.	FUNDING PHASE GA YEAR SP D 2006 SP C 2006	KYTC YEAR	AMOUNT \$25,000 \$5,000,000
					Milepoints: From: 0 To: 5.129 Scope: PAVEMENT REHAB-PRI(P)		Total	\$5,025,000
KNOTT	1998 1998	12 _ 5006.00 Parent No.: 12 _ 5006.00	KY-80	.450	CORRECT ROCKFALL HAZARD @ MP 1.08 TO 1.53 Milepoints: From: 1.08 To: 1.53 Scope: ROCKFALL MITIGTN(P)	FUNDING PHASE GA YEAR SP R 2002 SP U 2002 SP C 2004	KYTC YEAR 2003 2003 Total	AMOUNT \$50,000 \$50,000 \$4,000,000 \$4,100,000
(NOTT	1998 1998	12 _ 7010.00 Parent No.: 12 _ 7010.00	KY-7	.200	IMPROVEMENTS TO CURVES, CONSTRUCTION OF TURN LANES AND BRIDGE REPLACEMENT ON KY7 AT DRY CREEK. (98CCN) (ITEM NUMBER 12-7020.00 COMBINED INTO THIS PROJECT) Milepoints: From: 9.678 To: 9.878 Scope: SAFETY(P)	FUNDING PHASE GA YEAR SP C 2003	KYTC YEAR Total	AMOUNT \$2,250,000 \$2,250,000
KNOX VHITLEY	1998 1998	11 _ 112.00 Parent No.: 11 _ 112.00	-	1.200	NEW CONNECTOR FROM KY-6 @ WOODBINE TO THE CORBIN BYPASS Milepoints: From: To: Milepoints: From: To: Scope: NEW ROUTE(O)	FUNDING PHASE GA YEAR SP D 2003 SP R 2005 SP U 2005	KYTC YEAR Total	AMOUNT \$410,000 \$500,000 \$250,000 \$1,160,000
NOX	1996 1996	11 - 218.00 Parent No.: 11 - 218.00	KY-11	.300	CURVE REVISION ON KY-11 FR POPLAR ST. TO CUMBERLAND RIVER BRIDGE IN BARBOURVILLE Milepoints: From: 9.088 To: 9.351 Scope: RECONSTRUCTION(O)	FUNDING PHASE GA YEAR SP C 2002	KYTC YEAR	AMOUNT \$405,000 \$405,000
KNOX	2000 2000	11 _ 1053.00 Parent No.: 11 _ 1053.00	KY-1232	.100	REPLACE BRIDGE & APPROACHES AT HAZEL CREEK 0.3MI E E-JCT KY- 830 (B04). Milepoints: From: 1.916 To: 2.016 Scope: BRIDGE REPLACEMENT(P)	FUNDING PHASE GA YEAR BRO R 2003 BRO U 2003 BRO C 2004	KYTC YEAR	AMOUNT \$80,000 \$60,000 \$365,000 \$505,000
AUREL	2000 2000	11 _ 9.12 Parent No.: 99 _ 301.00	I-75	4.200	WIDEN I-75 TO 6-LANES FROM US- 25E TO THE LITTLE LAUREL RIVER (INCLUDING SB BRIDGE). (2000BOP) Milepoints: From: 28.85 To: 33.162 Scope: MAJOR WIDENING(O)	FUNDING PHASE GA YEAR	KYTC YEAR	AMOUNT \$30,000 \$30,000
AUREL	2000 2000	11 - 11.12 Parent No.: 99 - 301.00	I-75	5.400	TENN. STATE LINE-LEXINGTON; RECONSTRUCT AND WIDEN TO 6- LANES FROM KY80 AT LONDON TO 0.2 MILE N OF THE NORTH US-25 OVERPASS (STA. 10+083 TO STA. 17+680) (2000BOP) Milepoints: From: 40.704 To: 46.101 Scope: MA IOP WIDENING(0)	FUNDING PHASE GA YEAR NH R 2002 NH U 2002	KYTC YEAR	AMOUNT \$75,000 \$200,000 \$275,000
AUREL 20CKCASTLE	2000 1996	11 _ 11.30 Parent No.: 11 _ 11.00	I-75	1.000	Scope: MAJOR WIDENING(O) TENN ST LINE-LEXINGTON; WIDEN THE ROCKCASTLE RIVER BRIDGES TO 6 LANES. (NH SHARE) Milepoints: From: 50.2 To: 50.767 Milepoints: From: 50.767 To: 51.206 Scope: MAJOR WIDENING(O)	FUNDING PHASE GA YEAR	KYTC YEAR Total	AMOUNT \$10,500,000 \$10,500,000

Page: 72 21 AUG 2002

COUNTY	IT	EM NO. & PARENT NO	ROUTE	LENGT	H DESCRIPTION	FUND	SCHE		FORMATION		
LAUREL ROCKCASTLE	2000 2000	11 _ 11.31 Parent No.: 11 _ 11.30	I-75	1.000	TENN ST LINE-LEXINGTON RD; WIDEN ROCKCASTLE RIVER BRIDGES (B40) TO 6 LANES. (IM SHARE) Milepoints: From: 50.2 To: 50.767 Milepoints: From: 50.767 To: 51.206 Scope: MAJOR WIDENING(O)	FUNDING PH	HASE C	GA YEAR 2003	KYTC YEAR	AMOUNT \$7,000,000 \$7,000,000	
LAUREL	2000 2000	11 _ 109.00 Parent No.: 11 _ 109.00	US-25E	.500	RECONSTRUCT US25E/US25W/US25 INTERSECTION. Milepoints: From: .094 To: .594 Scope: SAFETY(P)	FUNDING PH	HASE D	GA YEAR 2004	KYTC YEAR Total	AMOUNT \$500,000 \$500,000	
LAUREL	2002 2002	11 _ 121.00 Parent No.: 11 _ 121.00	-		FEDERAL LANDS HIGHWAYS FUNDS DEDICATED TO COLD HILL ROAD IN THE DANIEL BOONE NATIONAL FOREST. (02KYD) Milepoints: From: To: Scope: FOREST HIGHWAY(P)	FUNDING PH	HASE C	GA YEAR 2002	KYTC YEAR Total	AMOUNT \$1,400,000 \$1,400,000	
LAUREL	2002 2002	11 _ 122.00 Parent No.: 11 _ 122.00	-		FEDERAL LANDS HIGHWAYS FUNDS DEDICATED TO CRAIGS CREEK ROAD IN LAUREL COUNTY. (02KYD) Milepoints: From: To: Scope: RECONSTRUCTION(O)	FUNDING PH	HASE C	GA YEAR 2002	KYTC YEAR	AMOUNT \$995,000 \$995,000	
LAUREL	2002 2002	11 _ 123.00 Parent No.: 11 _ 123.00	-		FEDERAL HIGHWAY FUNDS SET ASIDE FOR "SOUTHERN KY INTERMODAL TRANSPORTATION PARK" AS CONTAINED IN FY02 FEDERAL APPROPRIATIONS BILL. (02KYD) Milepoints: From: To: Scope: TRANSP ENHANCEMENT(P)	FUNDING PH	HASE C	GA YEAR 2002	KYTC YEAR Total	AMOUNT \$6,250,000 \$6,250,000	
AUREL	1998 1996	11 _ 278.12 Parent No.: 11 _ 278.10	KY-30	4.120	I-75 TO MOUNTAIN PARKWAY; RECONSTRUCT FR LONDON (DBP) TO EAST BERNSTADT. (SURFACING FOR 11-278.10) Milepoints: From: To: Scope: SURFACE(O)	FUNDING PH SP	HASE C	GA YEAR 2003	KYTC YEAR	AMOUNT \$7,350,000 \$7,350,000	
AUREL	2000 1996	11 _ 278.21 Parent No.: 11 _ 278.20	KY-30	5.300	I-75 TO MOUNTAIN PARKWAY; RELOCATE KY-30 FROM VIVA EXTENDING E TO 0.1MI E OF THE ROCKCASTLE RIVER Milepoints: From: To: Scope: RELOCATION(O)	FUNDING PH SP SP SP	HASE R U C	GA YEAR 2003 2005 2006	KYTC YEAR Total	AMOUNT \$1,500,000 \$1,430,000 \$13,300,000 \$16,230,000	
AUREL	2000 1996	11 _ 904.00 Parent No.: 99 _ 206.01	KY-363	.200	ADD LEFT TURN LANES ON KY-363 AT INTERSECTION & RELOCATE EAST KY-1006 APPROACH. Milepoints: From: 9.1 To: 9.3 Scope: SAFETY-HAZARD ELIM(P)	FUNDING PH HES HES HES	HASE R U C	GA YEAR 2002 2002 2004	KYTC YEAR 2003 2003 Total	AMOUNT \$225,000 \$40,000 \$225,000 \$490,000	
AUREL	2000 1996	11 _ 905.00 Parent No.: 99 _ 206.20	US-25	.100	CONSTRUCT TWO-WAY LEFT TURN LANE AT THE INTERSECTION OF US25 AND KY3432 (16TH ST) IN LONDON. (2000BOP) Milepoints: From: 12.866 To: 12.966 Scope: SAFETY-HAZARD ELIM(P)	FUNDING PH HES	HASE C	GA YEAR 2002	KYTC YEAR Total	AMOUNT \$55,000 \$55,000	

Page: 73 21 AUG 2002

COUNTY	IT	EM NO. & PARENT NO	ROUTE	LENGT	TH DESCRIPTION	FUND-SCHEDULING INFORMATION
LAUREL	2000 1996	11 _ 910.00 Parent No.: 99 _ 206.20	KY-1006	.100	RECONSTRUCT INTERSECTION AT KY1006 AND KY2069 IN SUBLIMITY CITY TO CORRECT SIGHT DISTANCE. (STATE FORCES) (2000BOP) Milepoints: From: 3.817 To: 3.917 Scope: SAFETY-HAZARD ELIM(P)	FUNDING PHASE GA YEAR KYTC YEAR AMOUNT HES C 2002 \$400,000 Total \$400,000
LAUREL	2000 2000	11 _ 1056.00 Parent No.: 11 _ 1056.00	KY-1305	.100	REPLACE BRIDGE & APPROACHES AT MUDDYGUN CREEK 0.25MI SE OF DANIEL BOONE PKWY O-PASS (B55). Milepoints: From: 4.515 To: 4.615 Scope: BRIDGE REPLACEMENT(P)	FUNDING PHASE GA YEAR KYTC YEAR AMOUNT BRX R 2003 \$55,000 BRX U 2003 \$30,000 BRX C 2004 \$275,000 Total \$360,000
LAUREL ROCKCASTLE	2002 2002	11 - 1060.00 Parent No.: 11 - 1060.00	KY-490	.100	REPLACE BRIDGE OVER ROCKCASTLE RIVER (B04) AT THE ROCKCASTLE-LAUREL COUNTY LINE. (SR=38.7) Milepoints: From: 11.282 To: 11.332 Milepoints: From: 0 To: .05 Scope: BRIDGE REPLACEMENT(P)	FUNDING PHASE GA YEAR KYTC YEAR AMOUNT BRO D 2004 \$125,000 BRO R 2006 \$75,000 BRO U 2006 \$75,000 BRO C 2008 \$950,000 Total \$1,225,000
LAUREL	1998 1998	11 . 2004.01 Parent No.: 11 . 2004.00	DB-9006	4.900	DANIEL BOONE PARKWAY FROM MP 3.88, KY192 TO MP 8.8, 0.4MI W OF KY-1305 Milepoints: From: 3.88 To: 8.8 Scope: PAVEMENT REHAB-PRK(P)	FUNDING PHASE GA YEAR KYTC YEAR AMOUNT SP C 2005 \$12,000,000 Total \$12,000,000
AUREL	1998 1998	11 _ 2007.00 Parent No.: 11 _ 2007.00	US-25E	1.700	REPAIR AND DIAMOND GRIND US- 25E FROM MP 0.344, US-25 & US- 25W TO MP 2.024, WEST RAMP TO I-75 Milepoints: From: .34 To: 2.024 Scope: PAVEMENT REHAB-PRI(P)	FUNDING PHASE GA YEAR KYTC YEAR AMOUNT SP C 2005 \$2,600,000 Total \$2,600,000
AWRENCE	1996 1996	12 - 3.00 Parent No.: 12 - 3.00	US-23	.100	CONSTRUCT INTERCHANGE AT US- 23/KY-3 INTERSECTION AT LOUISA Milepoints: From: 18.36 To: 18.46 Scope: NEW INTERCHANGE(O)	FUNDING PHASE GA YEAR KYTC YEAR AMOUNT NH R 2003 \$3,000,000 NH U 2004 \$1,000,000 NH C 2006 \$6,500,000 Total \$10,500,000 \$10,500,000
LAWRENCE	2002 1996	12 - 3.01 Parent No.: 12 - 3.00	US-23	.100	CONSTRUCT INTERCHANGE AT US- 23/KY-3 INTERSECTION AT LOUISA. (ADDITIONAL FUNDING FOR C PHASE) Milepoints: From: 18.36 To: 18.46 Scope: PREFINANCD CONVRSN(O)	FUNDING PHASE GA YEAR KYTC YEAR AMOUNT NH C 2007 \$3,000,000 Total \$3,000,000
LAWRENCE	2000 2000	12 _ 112.00 Parent No.: 12 _ 112.00	-	.200	CONSTRUCT NEW BRIDGE OVER BLAINE CREEK NEAR HARGIS BRANCH TO CONNECT NORTH CHAFFIN RD (CR 1054-AKA LEFT FORK MORGAN'S CREEK RD) TO KY-1185 (YATESVILLE LAKE RD),(RW AND UTIL TO BE PROVIDED BY COUNTY) Milepoints: From: To: Scope: NEW ROUTE(O)	FUNDING PHASE GA YEAR KYTC YEAR AMOUNT SP C 2004 \$500,000 Total \$500,000
AWRENCE	1998 1998	12 . 284.00 Parent No.: 12 . 284.00	KY-32	4.000	LOUISA-SANDY HOOK ROAD; RECONSTRUCT A PRIORITY SECTION OF KY32 BETWEEN THE END OF CORPS OF ENGRS RECONSTRUCTION AT YATESVILLE LAKE AND US23 Milepoints: From: 23.64 To: 27.64 Scope: RECONSTRUCTION(O)	FUNDING PHASE GA YEAR KYTC YEAR AMOUNT STP D 2003 \$1,100,000 STP R 2005 \$3,500,000 STP U 2006 \$2,000,000 STP C 2007 \$5,000,000 Total \$11,600,000 \$11,600,000

Page: 74 21 AUG 2002

COUNTY	IT	EM NO. & PARENT NO	ROUTE	LENGT	H DESCRIPTION	FUND-SCHEDULING INFORMATION	
AWRENCE	2002 1998	12 _ 284.01 Parent No.: 12 _ 284.00	KY-32	4.000	LOUISA-SANDY HOOK ROAD; RECONSTRUCT A PRIORITY SECTION OF KY32 BETWEEN THE END OF CORPS OF ENGRS RECONSTRUCTION AT YATESVILLE LAKE AND US23. (ADDITIONAL FUNDING FOR C PHASE) Milepoints: From: 23.64 To: 27.64	FUNDING PHASE GA YEAR KYTC YEAR STP C 2008 Total	AMOUNT \$13,000,000 \$13,000,000
LEE	2000 2000	10 _ 132.00 Parent No.: 10 _ 132.00	KY-52	.100	Scope: PREFINANCD CONVRSN(O) CORRECT ROCKFALL PROBLEM AT SHARP ROCK ON KY-52 EAST OF BEATTYVILLE. Milepoints: From:14 To:14.1 Scope: ROCKFALL MITIGTN(P)	FUNDING PHASE GA YEAR KYTC YEAR SP C 2004 Total	AMOUNT \$2,000,000 \$2,000,000
EE	2000 2000	10 _ 133.00 Parent No.: 10 _ 133.00	-	.900	CONSTRUCT NEW ROUTE FROM KY-1144 TO KY-11 ACROSS CRYSTAL LAKE DAM (PROJECT IS CONTINGENT UPON THE COMPLETION OF THE DAM). (00CCR) Milepoints: From: To: Scope: NEW ROUTE(O)	FUNDING PHASE GA YEAR KYTC YEAR SP D 2006 Total	AMOUNT \$200,000 \$200,000
EE	1996 1996	10 _ 274.00 Parent No.: 10 _ 274.00	KY-52	.500	GRADE SEPARATION RECONST UNDERPASS WITH CSX R.R. IN BEATTYVILLE Milepoints: From: 12.35 To: 12.85 Scope: SAFETY-RR SEPARATN(P)	FUNDING PHASE GA YEAR KYTC YEAR RRS C 2004 Total	AMOUNT \$3,800,000 \$3,800,000
EE DWSLEY	1996 1996	10 _ 292.00 Parent No.: 10 _ 292.00	KY-11	7.200	I-75 TO MOUNTAIN PARKWAY; RECONSTRUCT KY-11 FROM KY-30 AT LEVI TO BEATTYVILLE Milepoints: From: 0 To: 4.148 Milepoints: From: 14.227 To: 17.307 Scope: RECONSTRUCTION(O)	FUNDING PHASE GA YEAR KYTC YEAR SP D 2002 SP R 2005 SP U 2006 Total	AMOUNT \$1,100,000 \$3,000,000 \$3,000,000 \$7,100,000
EE	1996 1996	10 _ 1056.00 Parent No.: 10 _ 1056.00	CR-1147	.100	PINE GROVE ROAD; BRIDGE AND APPROACHES AT SOUTH FORK KY. RIVER .1 N JCT. WITH CR-5146 (C6) Milepoints: From: To: Scope: BRIDGE REPLACEMENT(P)	FUNDING PHASE GA YEAR KYTC YEAR BRZ R 2002 2003 BRZ U 2002 2003 BRZ C 2003 2004 Total	AMOUNT \$50,000 \$50,000 \$1,200,000 \$1,300,000
EE	2000 2000	10 _ 1070.00 Parent No.: 10 _ 1070.00	KY-851	.100	REPLACE BRIDGE & APPROACHES AT ROSS CREEK 0.75 MILE EAST OF THE ESTILL COUNTY LINE (B11) Milepoints: From: .691 To: .791 Scope: BRIDGE REPLACEMENT(P)	FUNDING PHASE GA YEAR KYTC YEAR BRX D 2004 BRX R 2005 BRX U 2005 BRX C 2006 Total	AMOUNT \$100,000 \$100,000 \$75,000 \$400,000 \$675,000
ESLIE	1996 1996	11 - 12.00 Parent No.: 11 - 12.00	US-421	2.100	CONSTRUCT HYDEN BYPASS FROM LESLIE COUNTY HIGH SCHOOL TO HYDEN SPUR (KY-118). (00CCR) Milepoints: From: To: Scope: NEW ROUTE(O)	FUNDING PHASE GA YEAR KYTC YEAR STP R 2006 STP U 2006 Total	AMOUNT \$3,450,000 \$575,000 \$4,025,000
ESLIE	2000 2000	11 _ 140.10 Parent No.: 11 _ 140.00	DB-9006	2.000	RECONSTRUCT THE DANIEL BOONE PARKWAY TO 4-LANES FROM MP 37 TO MP 39 (FEDERAL PUBLIC LAND HIGHWAY FUNDS ARE BEING USED). (99KYDN) (02KYD) Milepoints: From: 37 To: 39 Scope: MAJOR WIDENING(O)	FUNDING PHASEGA YEARKYTC YEARKYDR20022003KYDU2003000NHC2008Total	AMOUNT \$1,500,000 \$1,000,000 \$10,000,000 \$12,500,000

Page: 75 21 AUG 2002

COUNTY	ITI	EM NO. & PARENT NO	ROUTE	LENGT	H DESCRIPTION	FUND-SC	HEDULING I	NFORMATION	
ETCHER	2000	12 _ 103.00 Parent No.:	KY-15X	.200	PROVIDE LEFT TURN LANE ON KY- 15 @ WEST END OF WHITESBURG	FUNDING PHAS	E GA YEAR 2005	KYTC YEAR	AMOUNT \$450,000
	2000	12 - 103.00			BYPASS. Milepoints: From: 2.73 To: 3	NH R NH U	2005 2007 2007		\$450,000 \$650,000 \$350,000
					Scope: SAFETY(P)			Total	\$1,450,000
ETCHER	1998	12 _ 121.00 Parent No.:	KY-15	1.000	HAZARD-WHITESBURG; CONSTRUCT NEW INTERSECTION	FUNDING PHAS	E GA YEAR	KYTC YEAR	AMOUNT \$150.000
	1998	12 _ 121.00			WITH LEFT TURN LANES AT KY-160 NEAR VAN. Milepoints: From: 5.725 To: 6.725	SP R SP U	2005 2005		\$130,000 \$70,000
					Scope: SAFETY(P)			Total	\$350,000
ETCHER	1998	12 _ 311.10 Parent No.:	US-119	8.800	HARLAN-WHITESBURG; PINE MOUNTAIN; PARTRIDGE TO OVEN	FUNDING PHAS	E GA YEAR 2005	KYTC YEAR	AMOUNT \$2,000,000
	1996	12 - 311.04			FORK (F16) (2001APD-KYD) (2000BOP)	AFD 0	2005	Total	\$2,000,000
					Milepoints: From: 1.3 To: 8.3 Scope: RELOCATION(O)				
ETCHER	2000	12 _ 311.30 Parent No.:	US-119	5.700	HARLAN-WHITESBURG; PINE MOUNTAIN; PARTRIDGE TO OVEN	FUNDING PHAS	E GA YEAR	KYTC YEAR	AMOUNT \$3,000,000
	1998	12 - 311.10			FORK (CONSTRUCTION SECTION 1) BEGINNING 1.3 MILES EAST OF THE HARLAN COUNTY LINE TO 2.2 MILES WEST OF KY-806 (F16)		2003	Total	\$3,000,000 \$10,000,000 \$13,000,000
					(2000BOP) Milepoints: From: 1.3 To: 6.955				
FTOUED			US-119	5.700	Scope: RELOCATION(O) HARLAN-WHITESBURG; PINE	FUNDING PHAS		KYTC YEAR	
LETCHER	2002 2000	12 _ 311.31 Parent No.: 12 _ 311.30		5.700	MOUNTAIN; PARTRIDGE TO OVEN FORK (CONSTRUCTION SECTION 1) BEGINNING 1.3 MILES EAST OF THE HARLAN COUNTY LINE TO 2.2	APD C	2007	Total	AMOUNT \$10,000,000 \$10,000,000
					MILES WEST OF KY-806 (F16). (ADDITIONAL FUNDING FOR C PHASE)				
					Milepoints: From: 1.3 To: 6.955 Scope: PREFINANCD CONVRSN(O)				
ETCHER	2002	12 _ 311.32	US-119	5.700	HARLAN-WHITESBURG; PINE MOUNTAIN: PARTRIDGE TO OVEN	FUNDING PHAS		KYTC YEAR	AMOUNT
	2000	Parent No.: 12 _ 311.30			FORK (CONSTRUCTION SECTION 1) BEGINNING 1.3 MILES EAST OF THE HARLAN COUNTY LINE TO 2.2 MILES WEST OF KY-806 (F16). (ADDITIONAL FUNDING FOR C PHASE)		2008	Total	\$20,000,000 \$20,000,000
					Milepoints: From: 1.3 To: 6.955 Scope: PREFINANCD CONVRSN(O)				
ETCHER	2000 1998	12 - 311.70 Parent No.: 12 - 311.10	US-119	3.100	HARLAN-WHITESBURG; PINE MOUNTAIN; PARTRIDGE TO OVEN FORK (CONSTRUCTION SECTION 2); BEGINNING 2.2 MILES WEST OF	FUNDING PHAS	E GA YEAR 2003 2006	KYTC YEAR	AMOUNT \$3,000,000 \$10,000,000
					2), DEGRATING 2.2 MILES WEST OF KY-806 TO KY-932. (F16) (2000BOP) Milepoints: From: 6.9 To: 7.5	AFD C	2000	Total	\$13,000,000
FTOUES				0.400	Scope: RELOCATION(O)				
ETCHER	2002 2000	12 _ 311.71 Parent No.: 12 _ 311.70	US-119	3.100	HARLAN-WHITESBURG; PINE MOUNTAIN; PARTRIDGE TO OVEN FORK (CONSTRUCTION SECTION 2); BEGINNING 2.2 MILES WEST OF KY-806 TO KY-932. (F16) (ADDITIONAL FUNDING FOR C PHASE)	FUNDING PHAS	E GA YEAR 2007	KYTC YEAR	AMOUNT \$10,000,000 \$10,000,000
					Milepoints: From: 6.9 To: 7.5 Scope: PREFINANCD CONVRSN(O)				

Page: 76 21 AUG 2002

COUNTY	IT	EM NO. & PARENT NO	ROUTE	LENGT	H DESCRIPTION	FUND-SCHEDULING INFORMATION	
ETCHER	2002 2000	12 _ 311.72 Parent No.: 12 _ 311.70	US-119	3.100	HARLAN-WHITESBURG; PINE MOUNTAIN; PARTRIDGE TO OVEN FORK (CONSTRUCTION SECTION 2); BEGINNING 2.2 MILES WEST OF KY-806 TO KY-932. (F16) (ADDITIONAL FUNDING FOR C PHASE)	FUNDING PHASE GA YEAR KYTC YEAR AMOUN APD C 2008 \$10,00 Total \$10,00	0,000
					Milepoints: From: 6.9 To: 7.5 Scope: PREFINANCD CONVRSN(O)		
ETCHER	1998 1996	12 _ 314.00 Parent No.: 12 _ 311.04	US-119	6.900	HARLAN-WHITESBURG; PINE MOUNTAIN; OVEN FORK TO WHITESBURG (F16.1) Milepoints: From: To: Scope: RECONSTRUCTION(O)	FUNDING PHASE GA YEAR KYTC YEAR AMOUN APD D 2003 \$3,50 Total \$3,50	0,000
ETCHER	2000 1998	12 _ 314.10 Parent No.: 12 _ 314.00	US-119	2.500	HARLAN-WHITESBURG; PINE MOUNTAIN; SECTION 1 - FROM KY- 932 N ON NEW ALIGNMENT TO 400 METERS N OF KY-1679. (F16.1) Milepoints: From: To: Scope: RECONSTRUCTION(O)	FUNDING PHASE GA YEAR KYTC YEAR AMOUN APD R 2006 \$1,52 APD U 2006 \$63 Total \$2,16	8,000 3,000
ETCHER	1998 1998	12 - 314.30 Parent No.: 12 - 314.00	US-119	1.900	HARLAN-WHITESBURG; PINE MOUNTAIN; SECTION 3 - FROM 2900 METERS S OF KY-15 N ON NEW ALIGNMENT TO KY-15 (F16.1) Milepoints: From: To: Scope: RECONSTRUCTION(O)	FUNDING PHASE GA YEAR KYTC YEAR AMOUN APD R 2003 \$1,13 APD U 2004 \$47 Total \$1,60	6,000 2,000
ETCHER	1996 1996	12 _ 1061.00 Parent No.: 12 _ 1061.00	KY-113	.100	MILLSTONE-DEMOCRAT BRIDGE AND APPROACHES AT N. FORK OF KENTUCKY RIVER .1 NW OF JCT. KY-805 (B5) Milepoints: From: 1.439 To: 1.539		0,000 1,000
ETCHER	2002 2002	12 _ 1072.00 Parent No.: 12 _ 1072.00	CR-1146	.100	Scope: BRIDGE REPLACEMENT(P) REPLACE BRIDGE OVER CRAFTS COLLY CREEK (C15) 0.1MI W KY- 2034. (SR=7.6) Milepoints: From: Scope: BRIDGE REPLACEMENT(P)	BRZ R 2006 \$12 BRZ U 2006 \$12 BRZ C 2007 \$50	T 0,000 5,000 5,000 0,000 0,000
EWIS	2000 2000	09 _ 1049.00 Parent No.: 09 _ 1049.00	KY-1662	.100	REPLACE BRIDGE & APPROACHES AT GRASSY CREEK 1.7MI SW OF KY-59 (B61). Milepoints: From: 1.198 To: 1.298 Scope: BRIDGE REPLACEMENT(P)	BRX U 2004 \$2 BRX C 2005 \$40	T 0,000 0,000 0,000 0,000
EWIS	2000 2000	09 - 8010.00 Parent No.: 09 - 8010.00	-	1.000	CONSTRUCT NEW ROAD FROM BLACK OAK INDUSTRIAL PARK TO AA HIGHWAY (APPROX 1 MILE). (00CCN) Milepoints: From: To: Scope: NEW ROUTE(O)	FUNDING PHASE GA YEAR KYTC YEAR AMOUN SP R 2002 \$2,50 SP U 2003 \$57 SP C 2004 \$12,50 Total \$15,57	0,000 5,000 0,000
INCOLN ROCKCASTLE	1998 1998	08 _ 163.00 Parent No.: 08 _ 163.00	US-150	7.150	STANFORD-MT. VERNON RD; RECONSTRUCT US150 FROM CRAB ORCHARD TO BRODHEAD (PE & ENV UNDER 8-244.50) Milepoints: From: To: Milepoints: From: To: Scope: RECONSTRUCTION(O)	FUNDING PHASE GA YEAR KYTC YEAR AMOUN SP R 2003 \$7,25 SP U 2005 \$2,20 SP C 2006 \$18,60 Total \$28,05	0,000 0,000 0,000

Page: 77 21 AUG 2002

COUNTY	ІТ	EM NO. & PARENT NO	ROUTE	LENGT	H DESCRIPTION	FUND-SCH	EDULING I	FORMATION	
INCOLN	2000	08 _ 904.00	KY-501	.300	REALIGN ROADWAY THRU KINGS	FUNDING PHASE	GA YEAR	KYTC YEAR	AMOUNT
		Parent No .:			MTN. TO ELIMINATE TWO 90 DEGREE CURVES.	HES C	2002		\$427,000
	1996	99 - 206.01						Total	\$427,000
					Milepoints: From: 2.5 To: 2.8 Scope: SAFETY-HAZARD ELIM(P)				ψ 1 21,000
					Scope: SAFETT-HAZARD ELIM(P)				
INCOLN	2000	08 _ 1024.00	KY-78	.100	REPLACE BRIDGE & APPROACHES	FUNDING PHASE	GA YEAR	KYTC YEAR	AMOUNT
		Parent No.:			AT MCCORMICKS BRANCH 0.2MI E	BRO R	2003		\$75,000
	2000	08 - 1024.00			KY-198 (B28).	BRO U	2003		\$55,000
					Milepoints: From: 7.084 To: 7.184	BRO C	2004		\$550,000
					Scope: BRIDGE REPLACEMENT(P)			Total	\$680,000
INCOLN	2000	08 _ 1025.00	CR-1037	.100	REPLACE BRIDGE & APPROACHES	FUNDING PHASE	GA YEAR	KYTC YEAR	AMOUNT
		Parent No .:			AT DIX RIVER 2.0MI E KY-39 (C07).	BRZ R	2003		\$35,000
	2000	08 _ 1025.00			Milepoints: From: To:	BRZ U	2003		\$40,000
					Scope: BRIDGE REPLACEMENT(P)	BRZ C	2004		\$700,000
								Total	\$775,000
INCOLN	1998	08 _ 5006.00	US-27	.600	CORRECT ROCKFALL HAZARD AND	FUNDING PHASE	GA YEAR	KYTC YEAR	AMOUNT
		Parent No.:			SLIDE FROM MP 12 TO 12.6. (WORK TO BE PERFORMED BY	SP R	2003		\$150,000
	1998	08 - 5006.00			OPERATIONS/STATE FORCES)	SP U	2003		\$60,000
					Milepoints: From: 12 To: 12.6	SP C	2006		\$1,250,000
					Scope: ROCKFALL MITIGTN(P)			Total	\$1,460,000
IVINGSTON	1996	01 _ 184.00	US-60	2.100	PADUCAH-HENDERSON;	FUNDING PHASE	GA YEAR	KYTC YEAR	AMOUNT
		Parent No .:			RECONSTRUCT FROM 0.5 MILES EAST OF DYER HILL MINE ROAD TO	STP R	2004		\$1,250,000
	1996	01 - 184.00			LIVINGSTON CENTRAL MIDDLE	STP U	2005		\$1,000,000
				SCHOOL	STP C	2008		\$7,250,000	
					Milepoints: From: 17.163 To: 19.3			Total	\$9,500,000
					Scope: RECONSTRUCTION(O)				
IVINGSTON	1998	01 220.00	US-60	3.300	PADUCAH-HENDERSON;	FUNDING PHASE	GA YEAR	KYTC YEAR	AMOUNT
	1998	01 _ 330.00	Parent No.:	RELOCATION OF US-60 FROM			KITC TEAK		
	1998	01 - 330.00			APPROX. 0.8 MILE EAST OF TENN. RIVER BRIDGE TO 0.5 MILE EAST	SP R SP U	2004 2004		\$3,000,000 \$3,250,000
					OF RUDD-SPEES ROAD (00CCR)		2004	Total	
					Milepoints: From: To:			Total	\$6,250,000
					Scope: RELOCATION(O)				
IVINGSTON	2000	01 _ 1011.00	CR-1043	.100	REPLACE BRIDGE & APPROACHES AT BRANCH OF DEER CREEK 50	FUNDING PHASE	GA YEAR	KYTC YEAR	AMOUNT
	2000	Parent No.:			FEET WEST OF KY-133 (C34)	BRZ R	2003		\$50,000
	2000	01 _ 1011.00			Milepoints: From: To:	BRZ U	2003		\$50,000
					Scope: BRIDGE REPLACEMENT(P)	BRZ C	2005		\$350,000
								Total	\$450,000
				750			04.)/545		
.OGAN	1996	03 - 148.00	-	.750	CONSTRUCT CONNECTOR BETWEEN RUSSELLVILLE BYPASS	FUNDING PHASE			AMOUNT
	1996	Parent No.: 03 - 148.00			AND KY-100 EAST OF	SP R	2003	2004	\$2,000,000
	1330				RUSSELLVILLE	SP U	2003	2004	\$500,000
					Milepoints: From: To:	SP C	2004	2005	\$3,000,000
					Scope: NEW ROUTE(O)			Total	\$5,500,000
0041			US-431	2 000	DECONSTRUCT US 424 FROM				AMOUNT
.OGAN	2000	03 _ 273.00	03-431	3.000	RECONSTRUCT US-431 FROM EPLEYS STATION NORTH TO	FUNDING PHASE		KYTC YEAR	AMOUNT
	2000	Parent No.: 03 _ 273.00			LEWISBURG. (02KYD)	KYD D	2002		\$850,000
	2000	20 - 210.00			Milepoints: From: 21.311 To: 24.311			Total	\$850,000
					Scope: RECONSTRUCTION(O)				
				4 000			04.)/=	10/70 \ 7 - 5	11101
.OGAN	2002	03 _ 311.10	-	4.000	RUSSELLVILLE SOUTHERN BYPASS	L		KYTC YEAR	AMOUNT
	1998	Parent No.: 03 - 311.01			Milepoints: From: To:	STP R	2006		\$4,000,000
	1330	00 - 011.UT			Scope: NEW ROUTE(O)	STP U	2007		\$2,500,000
								Total	+=,,

Page: 78 21 AUG 2002

KENTUCKY TRANSPORTATION CABINET SIX YEAR HIGHWAY PLAN FY-2008

2002 THRU FY-

COUNTY	IT	EM NO. & PARENT NO	ROUTE	LENGT	H DESCRIPTION	FUND-SC	HEDULING I	NFORMATION	
LOGAN	2000	03 _ 1053.00	KY-2375	.100	REPLACE BRIDGE & APPROACHES	FUNDING PHAS	E GA YEAR	KYTC YEAR	AMOUNT
		Parent No .:			AT WHIPPOORWILL CREEK 0.3MI W	BRX U	2002		\$30,000
	2000	03 - 1053.00			KY-1041 (B79).	BRX C	2002		\$650,000
					Milepoints: From: 4.332 To: 4.432 Scope: BRIDGE REPLACEMENT(P)			Total	\$680,000
					Scope. BRIDGE REFLACEMENT(F)				\$666,666
OGAN	2000	03 _ 1054.00	CR-1388	.100	REPLACE BRIDGE & APPROACHES AT WOLF LICK CREEK 1.9MI W KY-	FUNDING PHAS	E GA YEAR	KYTC YEAR	AMOUNT
		Parent No.:			107 (C41).	BRZ R	2002		\$40,000
	2000	03 _ 1054.00			Milepoints: From: To:	BRZ U	2002		\$25,000
					Scope: BRIDGE REPLACEMENT(P)	BRZ C	2003		\$500,000
					,			Total	\$565,000
LOGAN	2000	03 _ 1055.00	CR-1357	.100	REPLACE BRIDGE & APPROACHES	FUNDING PHAS	F GA YFAR	KYTC YEAR	AMOUNT
	2000	Parent No.:			AT MUD RIVER 0.8MI SE KY-1153	BRZ R	2002		\$40,000
	2000	03 _ 1055.00			(C38).	BRZ U	2002		\$25,000
					Milepoints: From: To:	BRZ C	2002		\$600,000
					Scope: BRIDGE REPLACEMENT(P)		2000	Total	
								iotai	\$665,000
YON	2000	01 _ 7.00	I-24	.100	ADD RESTROOM FACILITY TO I-24	FUNDING PHAS	E GA YEAR	KYTC YEAR	AMOUNT
		Parent No.:			EASTBOUND & WESTBOUND WEIGH STATIONS IN LYON COUNTY	IM C	2003		\$950,000
	2000	01 - 7.00			(DESIGN FUNDS AUTHORIZED			Total	\$950,000
					UNDER ITEM NO. 99-44.00)				+100,000
					Milepoints: From: 35.2 To: 35.3				
					Scope: WEIGH STA REHAB(P)				
LYON	1996	01 _ 307.01	US-62	2.900	FROM END OF 4-LANE AT	FUNDING PHAS	E GA YEAR	KYTC YEAR	AMOUNT
	Parent No.:			EDDYVILLE E TO WESTERN	SP R	2002		\$2,000,000	
	1996	01 _ 307.01			KENTUCKY PARKWAY	SP U	2004		\$4,000,000
					Milepoints: From: 9.352 To: 12.213	SP C	2006		\$11,000,000
					Scope: MAJOR WIDENING(O)			Total	\$17,000,000
MADISON	1996	07 _ 7.00	I-75	.100	RECONSTRUCT NB & SB REST AREA (TO BE LET WITH 7-28.00)	FUNDING PHAS	E GA YEAR		AMOUNT
	1996	Parent No.:	Parent No.: 07 - 7.00		Milepoints: From: 82.439 To: 82.539	IM R	2002	2003	\$1,200,000
	1990	07 - 7.00			Scope: REST AREA REHAB(P)	IM U	2002	2003	\$400,000
						IM C	2003	2004	\$10,780,000
								Total	\$12,380,000
MADISON	1996	07 _ 28.00	I-75	.500	TENN. STATE LINE-LEXINGTON;	FUNDING PHAS	E GA YEAR	KYTC YEAR	AMOUNT
		Parent No.:			CONSTRUCT NEW INTERCHANGE	NH R	2002	2003	\$1,000,000
	1996	07 - 28.00			AT I-75 AND DUNCANNON ROAD (TO BE LET WITH 7-7.00)	NH U	2002	2003	\$500,000
					Milepoints: From: 82.68 To: 83.18	NH C	2002	2004	\$11,000,000
					Scope: NEW INTERCHANGE(O)			Total	\$12,500,000
									ψ12,300,000
ADISON	1998	07 _ 28.10	CR-1206	4.000	WIDEN AND IMPROVE DUNCANNON ROAD FROM THE	FUNDING PHAS	E GA YEAR	KYTC YEAR	AMOUNT
		Parent No.:			NEW I-75 INTERCHANGE TO US-25	SP R	2003		\$2,900,000
	1998	07 - 28.10			Milepoints: From: To:	SP U	2003		\$2,400,000
					Scope: RECONSTRUCTION(O)	SP C	2004		\$7,800,000
								Total	\$13,100,000
				5.280	CONSTRUCT 4-LANE BEREA				AMOUNT
MADISON	2000	07 _ 192.00 Parent No.:	-	J.20U	BYPASS FROM KY 21 TO KY-595	FUNDING PHAS		KYTC YEAR	AMOUNT
	2000	07 - 192.00			NEAR I-75 EXIT #77. (CITY	SP R	2003		\$2,475,000
	2000	102.00			RESPONSIBLE FOR DESIGN & UTILITIES)(01KYD)	SP U	2004		\$1,000,000
					Milepoints: From: To:	SP C	2005	-	\$20,000,000
					Scope: NEW ROUTE(O)			Total	\$23,475,000
			10/ 105					10.000	
MADISON	1998	07 _ 214.00	KY-169	2.200	RECONSTRUCT TATES CREEK PIKE FROM GOGGINS LANE TO US-421 IN			KYTC YEAR	AMOUNT
1998 1998 1998	1000	Parent No.:			RICHMOND	SP U	2003		\$3,490,000
		07 _ 214.00				SP C	2004		\$6,500,000
	1990				Milepoints: From: 0 To: 2.24		2004		ψ0,000,000

KENTUCKY TRANSPORTATION CABINET SIX YEAR HIGHWAY PLAN FY- 2002 THRU FY- 2008

Page:
21 AU

21 AUG 2002

79

COUNTY	IT	EM NO. & PARENT NO	ROUTE	LENGT	H DESCRIPTION	FUND-SCH	IEDULING I	NFORMATION	
MADISON	2002 2002	07 _ 235.00 Parent No.: 07 _ 235.00	KY-52	7.000	RECONSTRUCT KY-52 FROM WALLACE MILL ROAD TO INTERSTATE 75. (02CCR)	FUNDING PHASE STP D	E GA YEAR 2005	KYTC YEAR	AMOUNT \$2,000,000
					Milepoints: From: 1.17 To: 8.25 Scope: RECONSTRUCTION(O)			Total	\$2,000,000
MADISON	2000	07 _ 251.00 Parent No.:	US-25	3.500	WIDENING US 25 TO 4-LANES FROM US 421 TO KY 876 @ RICHMOND. (02CCR)	FUNDING PHASE	GA YEAR	KYTC YEAR	AMOUNT \$1,000,000
	2000	07 - 251.00			Milepoints: From: 11.96 To: 15.5 Scope: MAJOR WIDENING(O)			Total	\$1,000,000
MADISON 1996	1996	07 _ 309.00 Parent No.:	KY-52	3.500	RICHMOND-IRVINE; RECONSTRUCT FROM RICHMOND	FUNDING PHASE	GA YEAR	KYTC YEAR	AMOUNT \$8,000,000
	1996	07 _ 309.00			BYPASS (KY-876) TO CHARLIE NORRIS ROAD Milepoints: From: 12.97 To: 16.496 Scope: MAJOR WIDENING(O)			Total	\$8,000,000
MADISON 2000	07 _ 1099.00	US-421	.100	REPLACE BRIDGE & APPROACHES	FUNDING PHASE	GA YEAR	KYTC YEAR	AMOUNT	
	Parent No.: 2000 07 - 1099.00			AT BRANCH OF JOE LICK FORK 1.3MI N KY-594 (B19). Milepoints: From: 5.853 To: 5.953	BRO R BRO U	2004 2004		\$50,000 \$75,000	
				Scope: BRIDGE REPLACEMENT(P)	BRO C	2005	Total	\$300,000 \$425,000	
IADISON	1998 07 ₋ 5003.00 Parent No.:	KY-52	1.000	CORRECT ROCKFALL HAZARD @ MP 21.6 TO 22.6	FUNDING PHASE		KYTC YEAR	AMOUNT	
	1998	Parent No.: 07 _ 5003.00			Milepoints: From: 21.6 To: 22.6 Scope: ROCKFALL MITIGTN(P)	SPRSPUSPC	2002 2002 2003		\$50,000 \$10,000 \$1,250,000
			10/ 1000	4.000				Total	\$1,310,000
MADISON	2002 2002	07 - 8103.00 Parent No.: 07 - 8103.00	KY-1983	1.800	WIDEN MENELAUS ROAD TO FIVE LANES FROM KY-595 TO MAYDE ROAD. (02CCN)	FUNDING PHASE	2004 2004		AMOUNT \$2,000,000
	1001	0, 1 0,000			Milepoints: From: 0 To: 1.847 Scope: MAJOR WIDENING(O)			Total	\$2,000,000
IAGOFFIN	2000	10 _ 124.30 Parent No.:	KY-9009	1.000	SALYERSVILLE-PRESTONSBURG; WIDEN THE MOUNTAIN PARKWAY	FUNDING PHASE	-	KYTC YEAR	AMOUNT
	1998	10 - 124.00			EXTENSION FROM JUST EAST OF KY-7 NEAR SALYERSVILLE TO US- 460, 0.5MI EAST OF KY-1888. (SEE 12-1.01 FOR PE & ENV)	NH D NH R NH U	2002 2003 2004		\$3,100,000 \$3,600,000 \$750,000
					Milepoints: From: To: Scope: MAJOR WIDENING(O)	NH C	2007	Total	\$10,000,000 \$17,450,000
IAGOFFIN	2002	10 <u>124.31</u>	KY-9009	1.000	SALYERSVILLE-PRESTONSBURG; WIDEN THE MOUNTAIN PARKWAY	FUNDING PHASE		KYTC YEAR	AMOUNT
	2000	Parent No.: 10 - 124.30			EXTENSION FROM JUST EAST OF KY-7 NEAR SALYERSVILLE TO US- 460, 0.5MI EAST OF KY-1888. (ADDITIONAL FUNDING FOR C PHASE)	NH C	2008	Total	\$10,000,000 \$10,000,000
					Milepoints: From: To: Scope: PREFINANCD CONVRSN(O)				
MAGOFFIN	1996	10 _ 280.00 Parent No.:	US-460	1.300	RECONSTRUCT FR MT. PARKWAY TO SALYERSVILLE	FUNDING PHASE	GA YEAR	KYTC YEAR 2003	AMOUNT \$4,500,000
	1996	10 - 280.00			Milepoints: From: 11.211 To: 12.546 Scope: MAJOR WIDENING(O)		2002	Total	\$4,500,000 \$4,500,000

Page: 80 21 AUG 2002

COUNTY	п	EM NO. & PARENT NO	ROUTE	LENGT	H DESCRIPTION	FUND-SCHEDULING INFORMATION
MAGOFFIN MAGOFFIN	2000 1996	10 _ 904.00 Parent No.: 99 _ 206.20	KY-7	.200	KY7 (MP 19.047) AND KY867 (MP 5.710) AT ROYALTON; REMOVAL OF EMBANKMENT FOR SIGHT DISTANCE CORRECTION (STATE FORCES) (2000BOP) Milepoints: From: 18.997 To: 19.097	FUNDING PHASE GA YEAR KYTC YEAR AMOUNT HES C 2002 \$50,000 Total \$50,000
					Milepoints: From: 5.61 To: 5.71 Scope: SAFETY-HAZARD ELIM(P)	
MAGOFFIN	2000 2000	10 _ 1061.00 Parent No.: 10 _ 1061.00	US-460	.100	REPLACE BRIDGE & APPROACHES AT LICKING RIVER 0.1MI N N-JCT KY-1081 (B16). Milepoints: From: 1.75 To: 1.85 Scope: BRIDGE REPLACEMENT(P)	FUNDING PHASE GA YEAR KYTC YEAR AMOUNT BRO R 2002 2003 \$50,000 BRO U 2002 2003 \$50,000 BRO C 2003 \$50,000 BRO C 2003 \$50,000 BRO C 2003 \$50,000 Total \$1,000,000 \$1,000,000
MAGOFFIN	2000 2000	10 _ 1062.00 Parent No.: 10 _ 1062.00	CR-1358	.100	REPLACE BRIDGE & APPROACHES AT LICKING RIVER 0.1MI S US- 460/KY-7 (C25). Milepoints: From: To: Scope: BRIDGE REPLACEMENT(P)	FUNDING PHASE GA YEAR KYTC YEAR AMOUNT BRZ R 2002 2003 \$25,000 BRZ U 2002 2003 \$25,000 BRZ C 2003 \$300,000 Total
MAGOFFIN	2000 2000	10 _ 1069.00 Parent No.: 10 _ 1069.00	KY-1471	.100	REPLACE BRIDGE & APPROACHES OVER THE LICKING RIVER 0.3MI SOUTHWEST OF THE JUNCTION WITH KY-7 (B30) Milepoints: From: 3.913 To: 4.013 Scope: BRIDGE REPLACEMENT(P)	FUNDING PHASE GA YEAR KYTC YEAR AMOUNT BRX R 2004 \$400,000 BRX U 2004 \$350,000 BRX C 2005 \$1,000,000 Total \$1,750,000
MAGOFFIN	2002 2002	10 _ 1078.00 Parent No.: 10 _ 1078.00	CR-1134	.100	REPLACE BRIDGE OVER LICKING RIVER (C06) 0.1MI NE OF JCT. KY-7. (SR=7.5) Milepoints: From: To: Scope: BRIDGE REPLACEMENT(P)	FUNDING PHASE GA YEAR KYTC YEAR AMOUNT BRX D 2005 \$80,000 BRX R 2007 \$150,000 BRX U 2007 \$100,000 BRX C 2008 \$400,000 Total \$730,000
MARION	2000 2000	04 . 125.10 Parent No.: 04 . 125.00	KY-2154	3.000	CONSTRUCT NORTH BYPASS OF LEBANON BEGINNING ON KY-55 ACROSS FROM HENDRICKSON DRIVE AND ENDING ON US-68 APPROX 1000' SOUTH OF KY 208. (00CCR)(02CCR)(2000BOP) Milepoints: From: To: Scope: NEW ROUTE(O)	FUNDING PHASE GA YEAR KYTC YEAR AMOUNT STP D 2003 \$450,000 STP R 2004 \$1,300,000 STP U 2005 \$1,000,000 Total \$2,750,000 \$2,750,000
MARION BOYLE	1996 1996	04 _ 192.00 Parent No.: 04 _ 192.00	US-68	13.000	LEBANON-DANVILLE; RECONSTRUCT FR LEBANON TO 1.5 M E OF BOYLE CO. LINE (EXCLUDES SPOT IMPROVEMENTS) "PRIORITY SECTION I" Milepoints: From: 12.322 To: 23.819 Milepoints: From: 0 To: 1.5 Scope: RECONSTRUCTION(O)	FUNDING PHASE GA YEAR KYTC YEAR AMOUNT SP R 2003 \$3,155,925 SP U 2005 \$2,762,000 SP C 2006 \$17,000,000 Total \$22,917,925
MARION	1998 1998	04 _ 309.00 Parent No.: 04 _ 309.00	KY-49	1.200	LEBANON-BRADFORDSVILLE ROAD; RECONSTRUCT KY49 FROM POPE CREEK BRIDGE TO RIVERSIDE BRIDGE. (98CCR) Milepoints: From: 10.5 To: 11.73 Scope: RECONSTRUCTION(O)	FUNDING PHASE GA YEAR KYTC YEAR AMOUNT STP D 2002 \$250,000 STP R 2003 \$300,000 STP U 2003 \$2200,000 STP C 2004 \$2,000,000 Total \$2,750,000 \$22,750,000
MARION	2000 1996	04 _ 967.00 Parent No.: 99 _ 206.10	US-68	.300	CONSTRUCT LEFT-TURN LANE ON US-68 (EB APPROACH) AT MARION CO TECH SCHOOL AND MARION CO HIGH SCHOOL (2000BOP) Milepoints: From: 12.9 To: 13.2 Scope: SAFETY-HAZARD ELIM(P)	FUNDING PHASE GA YEAR KYTC YEAR AMOUNT HES C 2002 \$225,000 Total \$225,000

KENTUCKY TRANSPORTATION CABINET SIX YEAR HIGHWAY PLAN FY- 2002 THRU FY- 2008

FUND-SCHEDULING INFORMATION

 2 01 _ 106.00 Parent No.: 0 01 _ 106.00 9 01 _ 117.00 Parent No.: 0 01 _ 117.00 9 01 _ 117.00 9 01 _ 117.00 9 01 _ 180.70 9 Parent No.: 0 1 _ 180.70 9 01 _ 1015.00 9 Parent No.: 0 1 _ 1015.00 	- US-68 US-68 KY-282	1.200	FEDERAL LANDS FUNDING DEDICATED TO CLARK'S RIVER NATIONAL WILDLIFE REFUGE ROADS AND BRIDGES. (02KYD) Milepoints: From: To: Scope: TRANSP ENHANCEMENT(P) IMPROVEMENTS TO US-68 TO PROVIDE LEFT TURN LANES FOR MARSHALL CO. HIGH SCHOOL AND CHRISTIAN FELLOWSHIP HIGH SCHOOL. Milepoints: From: 10.1 To: 11.3 Scope: SAFETY(P) CADIZ-AURORA; BRIDGE OVER KY. LAKE (ESTIMATED CONSTRUCTION PHASE COST IS \$72 MILLION) Milepoints: From: 27.801 To: 28.085 Milepoints: From: 0 To: .378 Scope: BRIDGE REPLACEMENT(P) REPLACE BRIDGE OVER CYPRESS CREEK (B15) 0.16MI N OF JCT. KY- 95. (SR=35.7) To: .25 Milepoints: From: .15 To: .25 Scope: BRIDGE REPLACEMENT(P)	FUNDING PHASE GA YEAR KYTC YEAR AMOUNT FH C 2002 \$2,500,000 Total \$2,500,000 \$2,500,000 FH C 2002 \$2,500,000 Total \$2,500,000 \$2,500,000 FUNDING PHASE GA YEAR KYTC YEAR AMOUNT SP D 2004 \$700,000 SP R 2006 \$1,400,000 Total \$2,100,000 Total \$2,100,000 BRO D 2004 \$1,100,000 BRO D 2004 \$1,100,000 BRO U 2005 \$150,000 Total \$1,250,000 \$1,250,000 FUNDING PHASE GA YEAR KYTC YEAR AMOUNT BRO U 2005 \$100,000 BRX D 2005 \$100,000 BRX U 2007 \$150,000
Parent No.: 01 - 117.00 01 - 117.00 01 - 180.70 Parent No.: 01 - 180.70 Parent No.: 01 - 1015.00 Parent No.: 01 - 1015.00	US-68	1.200	IMPROVEMENTS TO US-68 TO PROVIDE LEFT TURN LANES FOR MARSHALL CO. HIGH SCHOOL AND CHRISTIAN FELLOWSHIP HIGH SCHOOL. Milepoints: From: 10.1 To: 11.3 Scope: SAFETY(P) CADIZ-AURORA; BRIDGE OVER KY, LAKE (ESTIMATED CONSTRUCTION PHASE COST IS \$72 MILLION) Milepoints: From: 0 To: .378 Scope: BRIDGE REPLACEMENT(P) REPLACE BRIDGE OVER CYPRESS CREEK (B15) 0.16MI N OF JCT. KY- 95. (SR=35.7) Milepoints: From: 15 To: .25	SP D 2004 \$700,000 SP R 2006 \$1,400,000 Total \$2,100,000 Total \$2,100,000 FUNDING PHASE GA YEAR KYTC YEAR AMOUINT BRO D 2004 \$1,100,000 BRO U 2005 \$150,000 Total \$1,250,000 Total \$1,250,000 FUNDING PHASE GA YEAR KYTC YEAR AMOUINT BRX D 2005 \$100,000 BRX R 2007 \$150,000
Parent No.: 01 . 180.70 2 01 . 1015.00 Parent No.: 01 . 1015.00			LAKE (ESTIMATED CONSTRUCTION PHASE COST IS \$72 MILLION) Milepoints: From: 27.801 To: 28.085 Milepoints: From: 0 To: .378 Scope: BRIDGE REPLACEMENT(P) REPLACE BRIDGE OVER CYPRESS CREEK (B15) 0.16MI N OF JCT. KY- 95. (SR=35.7) Milepoints: From: .15 To: .25	BRO D 2004 \$1,100,000 BRO U 2005 \$150,000 Total \$1,250,000 FUNDING PHASE GA YEAR KYTC YEAR AMOUNT BRX D 2005 \$100,000 BRX R 2007 \$150,000
Parent No.: 01 _ 1015.00	KY-282	.100	CREEK (B15) 0.16MI N OF JCT. KY- 95. (SR=35.7) Milepoints: From: .15 To: .25	BRX D 2005 \$100,000 BRX R 2007 \$150,000
				BRX C 2008 \$475,000 Total \$825,000
 01 - 1117.00 Parent No.: 01 - 1117.00 	KY-58	.100	BENTON-MAYFIELD BR & APPRS AT GIBSON CREEK .45 SW OF US- 641 (B45) Milepoints: From: 7.647 To: 7.747 Scope: BRIDGE REPLACEMENT(P)	FUNDING PHASE GA YEAR KYTC YEAR AMOUNT BRO C 2003 \$1,750,000 Total \$1,750,000
6 01 - 1121.00 Parent No.: 01 - 1121.00	US-68	.400	BENTON-EGGNERS FERRY BR & APPRS AT JONATHAN CREEK 1.2 N OF KY-1627 (B22) Milepoints: From: 22.65 To: 22.25 Scope: BRIDGE REPLACEMENT(P)	FUNDING PHASE GA YEAR KYTC YEAR AMOUNT BRO C 2002 \$2,500,000 Total \$2,500,000
0 01 - 8002.00 Parent No.: 01 - 8002.00	KY-348	1.750	WIDEN KY-348 TO 4 LANES BETWEEN PURCHASE PARKWAY AND US-641 (00CCN) Milepoints: From: 7.463 To: 8.325 Scope: MAJOR WIDENING(O)	FUNDING PHASE GA YEAR KYTC YEAR AMOUNT SP C 2004 \$5,400,000 Total \$5,400,000
2 01 . 8101.00 Parent No.: 2 01 . 8101.00	JC-9003		JULIAN M. CARROLL PKWY: RECONSTRUCT INTERCHANGE AT KY-348 IN BENTON. (02CCN) Milepoints: From: 42.5 To: 42.6 Scope: I-CHANGE RECONST(O)	FUNDING PHASE GA YEAR KYTC YEAR AMOUNT SP D 2003 \$400,000 SP R 2004 \$1,000,000 Total \$1,400,000
3 12 _ 154.02	KY-40	2.850	INEZ TO WARFIELD; PROPOSED I- CHNG OVER EXISTING KY-40 INCLUDING RAMPS AND BRIDGE (SECTION 1-2) AND FR 800 METERS E OF EXISTING KY-40, E 1.5MI ALONG LITTLE BLACKLOG FORK (SECTION 1-3). Milepoints: From: To:	FUNDING PHASE GA YEAR KYTC YEAR AMOUNT STP C 2003 \$20,000,000 Total \$20,000,000
2	Parent No.: 01 - 8101.00	Parent No.: 01 - 8101.00 12 - 154.02 KY-40 Parent No.:	01 2 5101.00 Parent No.: 01 - 8101.00 12 _ 154.02 KY-40 2.850 Parent No.: _ _ _ _ _	01 . 8101.00 JC-9003 JULIAN M. CARROLL PKWY: RECONSTRUCT INTERCHANGE AT KY-348 IN BENTON. (02CCN) 01 . 8101.00 Milepoints: Scope: I-CHANGE RECONST(O) 12 . 154.02 KY-40 2.850 INEZ TO WARFIELD; PROPOSED I- CHNG OVER EXISTING KY-40 INCLUDING RAMPS AND BRIDGE (SECTION 1-2) AND FR 800 METERS E OF EXISTING KY-40, E 1.5MI ALONG LITTLE BLACKLOG FORK (SECTION 1-3).

Page: 82 21 AUG 2002

COUNTY	IT	EM NO. & PARENT NO	ROUTE	LENGT	H DESCRIPTION	FUND-SCHEDULING INFORMATION	
MARTIN	1998 1998	12 - 154.03 Parent No.: 12 - 154.02	KY-40	2.850	INEZ TO WARFIELD; PROPOSED I- CHING OVER EXISTING KY-40 INCLUDING RAMPS AND BRIDGE (SECTION 1-2) AND FR 800 METERS E OF EXISTING KY-40, E 1.5MI ALONG LITTLE BLACKLOG FORK (SECTION 1-3). (ADDITIONAL FUNDING FOR C PHASE)	FUNDING PHASE GA YEAR KYTC YEAR AMOUNT STP C 2004 \$20,000,0 Total \$20,000,0	
					Milepoints: From: To: Scope: PREFINANCD CONVRSN(O)		
MARTIN	1998 1998	12 _ 154.04 Parent No.: 12 _ 154.02	KY-40	2.850	INEZ TO WARFIELD; PROPOSED I- CHNG OVER EXISTING KY-40 INCLUDING RAMPS AND BRIDGE (SECTION 1-2) AND FR 800 METERS E OF EXISTING KY-40, E 1.5MI ALONG LITTLE BLACKLOG FORK (SECTION 1-3). (ADDITIONAL FUNDING FOR C PHASE) Milepoints: From: To: Scope: PREFINANCD CONVRSN(O)	FUNDING PHASE GA YEAR KYTC YEAR AMOUNT STP C 2005 \$15,000,0 Total \$15,000,0	
MARTIN	2000 1998	12 . 154.05 Parent No.: 12 . 154.02	KY-40	2.850	INEZ TO WARFIELD; PROPOSED I- CHNG OVER EXISTING KY-40 INCLUDING RAMPS AND BRIDGE (SECTION 1-2) AND FR 800 METERS E OF EXISTING KY-40, E 1.5MI ALONG LITTLE BLACKLOG FORK (SECTION 1-3). (ADDITIONAL FUNDING FOR C PHASE) Milepoints: From: To:	FUNDING PHASE GA YEAR KYTC YEAR AMOUNT STP C 2006 \$6,000,0 Total \$6,000,0	
MARTIN	2002 1998	12 . 154.06 Parent No.: 12 . 154.02	KY-40	2.850	Scope: PREFINANCD CONVRSN(O) INEZ TO WARFIELD; PROPOSED I- CHING OVER EXISTING KY-40 INCLUDING RAMPS AND BRIDGE (SECTION 1-2) AND FR 800 METERS E OF EXISTING KY-40, E 1.5MI ALONG LITTLE BLACKLOG FORK (SECTION 1-3). (ADDITIONAL FUNDING FOR C PHASE) Milepoints: From: To:	FUNDING PHASE GA YEAR KYTC YEAR AMOUNT STP C 2007 \$10,000,0 Total \$10,000,0	
MARTIN	1998 1996	12 _ 154.10 Parent No.: 12 _ 154.00	KY-40	4.600	Scope: PREFINANCD CONVRSN(O) INEZ TO WARFIELD (PRIORITY SECTION II) Milepoints: From: To: Scope: RELOCATION(O)	FUNDING PHASE GA YEAR KYTC YEAR AMOUNT STP U 2002 2003 \$3,000,0 STP C 2006 \$9,000,0 Total \$12,000,0	00
MARTIN	1998 1998	12 _ 285.00 Parent No.: 12 _ 285.00	KY-40	.400	KY40; RECONSTRUCTION AT BUCK CREEK HILL (00CCR) Milepoints: From: 17.6 To: 18 Scope: RECONSTRUCTION(O)	FUNDING PHASE GA YEAR KYTC YEAR AMOUNT SP R 2002 \$300,0 SP U 2002 \$200,0 SP C 2004 \$2,500,0 Total \$3,000,0 \$3,000,0	00 00
MARTIN	1996 1996	12 _ 303.00 Parent No.: 99 _ 86.00	KY-3	1.400	PRISON ACCESS, RECONSTRUCT SEGMENTS OF OLD KY-3 AT COUNTY LINE AND RECONSTRUCT A COAL MINE ACCESS ROAD FR KY-3 TO PROPOSED FEDERAL PRISON IN MARTIN COUNTY (BIG SANDY ADD OVERSEEING DESIGN BY CONSULTANT) Milepoints: From: To:	FUNDING PHASE GA YEAR KYTC YEAR AMOUNT SP C 2002 \$1,000,0 Total \$1,000,0	
MARTIN	1996 1996	12 _ 1052.00 Parent No.: 12 _ 1052.00	CR-1221	.100	Scope: SPOT IMPROVEMENTS(O) MCGINNIS BRANCH ROAD BR & APPRS AT MIDDLE FORK 1.0 W OF KY-3 Milepoints: From: To: Scope: BRIDGE REPLACEMENT(P)	FUNDING PHASE GA YEAR KYTC YEAR AMOUNT BRZ C 2002 2003 \$450,0 Total \$450,0	

Page: 83 21 AUG 2002

COUNTY	ITEM NO. & PA	ARENT NO ROUTE	LENGT	H DESCRIPTION	FUND-SCHEDULING INFORMATION	
MASON	Parent No.	108.00 US-62X : 08.00		MAKE MAJOR SUPERSTRUCTURE AND DECK REPAIRS, POWER WASHING, AND PAINTING THE SIMON KENTON MEMORIAL BRIDGE CARRYING US-62 OVER THE OHIO RIVER BETWEEN MAYSVILLE, KENTUCKY AND ABERDEEN, OHIO (ANTICIPATED PARTICIPATION BY OHIO \$ 300,000)(B41) (98CCR)(00CCR) Milepoints: From: 3.564 To: 3.634 Scope: BRIDGE REHAB(P)	FUNDING PHASE GA YEAR KYTC YEAR STP C 2002 Total	AMOUNT \$6,000,000 \$6,000,000
MASON	Parent No.	124.01 US-68 : 24.00		PARIS-MAYSVILLE; RELOCATE US- 68 FROM 1 MILE S OF WASHINGTON TO THE AA HIGHWAY OPPOSITE NEW MAYSVILLE BRIDGE APPROACH. (02CCR) Milepoints: From: To: Scope: RELOCATION(O)	FUNDING PHASE GA YEAR KYTC YEAR NH R 2002 NH U 2003 NH C 2004 Total	AMOUNT \$4,600,000 \$7,310,000 \$10,000,000 \$21,910,000
MASON	2000 09 . 1 Parent No. 1998 09 . 1			PARIS-MAYSVILLE; RELOCATE US- 68 FROM 1 MILE S OF WASHINGTON TO THE AA HIGHWAY OPPOSITE NEW MAYSVILLE BRIDGE APPROACH (ADDITIONAL FUNDING FOR C PHASE). (02CCR) Milepoints: From: To: Scope: PREFINANCD CONVRSN(O)	FUNDING PHASE GA YEAR KYTC YEAR NH C 2005 Total	AMOUNT \$6,500,000 \$6,500,000
MASON	2002 09 1 Parent No. 1998 09 1		3.800	PARIS-MAYSVILLE; RELOCATE US- 68 FROM 1 MILE S OF WASHINGTON TO THE AA HIGHWAY OPPOSITE NEW MAYSVILLE BRIDGE APPROACH. (ADDITIONAL FUNDING FOR C PHASE) Milepoints: From: To: Scope: PREFINANCD CONVRSN(O)	FUNDING PHASE GA YEAR KYTC YEAR NH C 2007 Total	AMOUNT \$10,000,000 \$10,000,000
MASON	Parent No.	124.04 US-68 : 24.01		PARIS-MAYSVILLE; RELOCATE US- 68 FROM 1 MILE S OF WASHINGTON TO THE AA HIGHWAY OPPOSITE NEW MAYSVILLE BRIDGE APPROACH. Milepoints: From: To: Scope: PREFINANCD CONVRSN(O)	FUNDING PHASE GA YEAR KYTC YEAR NH C 2008 Total	AMOUNT \$10,000,000 \$10,000,000
MASON	Parent No.	145.00 ⁻ : 45.00		CONSTRUCT NEW CONNECTOR BETWEEN KY-10 AND THE AA HIGHWAY APPROX. 1.21 MILES EAST OF PLUMVILLE. (98CCR) Milepoints: From: To: Scope: NEW ROUTE(O)	FUNDING PHASE GA YEAR KYTC YEAR SP C 2002 Total	AMOUNT \$1,250,000 \$1,250,000
MASON	1998 09 - 1 Parent No. 1998 09 - 1	:		NEW ROUTE FROM US68 NEAR WASHINGTON EAST TO KY11 AND THE AA HIGHWAY (EXTENSION OF 9-124.00) (98CCN)(00CCR) Milepoints: From: To: Scope: NEW ROUTE(O)	FUNDING PHASE GA YEAR KYTC YEAR NH R 2004 NH U 2005 NH C 2008 Total	AMOUNT \$4,000,000 \$3,500,000 \$5,000,000 \$12,500,000
MASON	2000 09 . 1 Parent No. 2000 09 . 1	:		WIDEN THE AA HWY TO 4-LANES FROM THE NEW MAYSVILLE BRIDGE APPROACH INTERSECTION WEST TO KY-10 (FERNLEAF- GERMANTOWN RD). (00CCR) Milepoints: From: 10.256 To: 13.987 Scope: MAJOR WIDENING(O)	FUNDING PHASE GA YEAR KYTC YEAR NH R 2007 Total	AMOUNT \$1,500,000 \$1,500,000

Page: 84 21 AUG 2002

COUNTY	ITE	EM NO. & PARENT NO	ROUTE	LENGT	H DESCRIPTION	FUND-SCHEDULING INFORMATION
MASON	2000 1996	09 _ 185.00 Parent No.: 99 _ 302.01	US-62X	.100	INSTALL TRAFFIC SIGNAL SYSTEMS ON US-62 IN MAYSVILLE FROM FOREST AVE TO THE OHIO RIVER BRIDGE. (2000BOP)	FUNDING PHASE GA YEAR KYTC YEAR AMOUNT STP C 2002 \$210,000 Total \$210,000 \$210,000
					Milepoints: From: 2.847 To: 3.634 Scope: SIGNAL SYS IMPROVE(P)	
<i>I</i> ASON	2000 2000	09 _ 1009.00 Parent No.: 09 _ 1009.00	KY-3113	.100	CONSTRUCT A NEW BRIDGE OVER LEE CREEK TO REROUTE TRAFFIC FROM THE HISTORIC COVERED BRIDGE (B48).	FUNDING PHASE GA YEAR KYTC YEAR AMOUNT BRX R 2003 \$30,000 BRX U 2003 \$40,000 BRX C 2004 \$750,000
					Milepoints: From: 0 To: .1 Scope: BRIDGE REPLACEMENT(P)	Total \$820,000
<i>I</i> IASON	2000 2000	09 _ 1046.00 Parent No.: 09 _ 1046.00	CR-1230	.100	REPLACE BRIDGE & APPROACHES AT SHANNON CREEK 0.6MI SW KY- 596 (C32). Milepoints: From: To: Scope: BRIDGE REPLACEMENT(P)	FUNDING PHASE GA YEAR KYTC YEAR AMOUNT BRZ R 2003 \$30,000 BRZ U 2003 \$20,000 BRZ C 2004 \$400,000 Total \$450,000
ASON RACKEN	2002 2002	09 _ 8103.00 Parent No.: 09 _ 8103.00	KY-10		FEASIBILITY STUDY FOR RECONSTRUCTION OF KY-10 FROM GERMANTOWN TO THE AA HIGHWAY. (02CCN) Milepoints: From: 0 To: 3.846 Milepoints: From: 20.669 To: 20.804	FUNDING PHASE GA YEAR KYTC YEAR AMOUNT SP P 2003 \$100,000 Total \$100,000
			I-24	1.000	Scope: FEASIBILITY STUDY(O) I-24 BRIDGE OVER THE OHIO RIVER	
ICCRACKEN	2000 2000	01 _ 2.00 Parent No.: 01 _ 2.00	124	1.000		FUNDING PHASE GA YEAR KYTC YEAR AMOUNT IM C 2005 \$250,000 Total \$250,000
ICCRACKEN	2000 2000	01 - 4.00 Parent No.: 01 - 4.00	I-24	1.000	I-24 BRIDGE OVER THE OHIO RIVER @ PADUCAH (B100); JOINT PROJECT WITH ILLINOIS TO PAINT THIS BRIDGE. Milepoints: From: 0 To: 1.067 Scope: BRIDGE PAINTING(P)	FUNDING PHASE GA YEAR KYTC YEAR AMOUNT IM C 2005 \$1,000,000 Total \$1,000,000
ICCRACKEN	2002 2002	01 - 8.00 Parent No.: 01 - 8.00	I-24	1.000	I-24 BRIDGE OVER THE OHIO RIVER @ PADUCAH (B100); JOINT PROJECT WITH ILLINOIS TO PERFORM STEEL RETROFIT. Milepoints: From: 0 To: 1.067 Scope: BRIDGE REHAB(P)	FUNDING PHASE GA YEAR KYTC YEAR AMOUNT IM C 2003 \$750,000 Total \$750,000
ICCRACKEN	1998 1998	01 _ 115.10 Parent No.: 01 _ 115.10	US-60	1.600	PADUCAH-WICKLIFFE; 4-LANE US- 60 FROM BETHEL CHURCH ROAD TO KY-1154 (MARTIN MARIETTA) Milepoints: From: .4 To: 1.968 Scope: MAJOR WIDENING(O)	FUNDING PHASE GA YEAR KYTC YEAR AMOUNT SP R 2003 \$4,800,000 SP U 2004 \$2,500,000 SP C 2005 \$8,000,000 Total \$15,300,000 \$15,300,000
ICCRACKEN	1998 1998	01 _ 186.00 Parent No.: 01 _ 186.00	US-45	.900	POWER WASH AND PAINT THE US- 45 BRIDGE OVER THE OHIO RIVER BETWEEN PADUCAH, KENTUCKY AND BROOKPORT, ILLINOIS (THE BRIDGE IS 100% OWNED AND MAINTAINED BY KENTUCKY) Milenoints: From: 12.882 To: 13.8	FUNDING PHASE GA YEAR KYTC YEAR AMOUNT STP C 2004 \$2,500,000 Total \$2,500,000
					Milepoints: From: 12.882 To: 13.8 Scope: BRIDGE PAINTING(P)	

Page: 85 21 AUG 2002

COUNTY	п	EM NO. & PARENT NO	ROUTE	LENGT	H DESCRIPTION	FUND-SCHEDULING INFORMATION
MCCRACKEN	1996 1996	01 _ 310.01 Parent No.: 01 _ 310.01	-	6.600	PADUCAH OUTER LOOP; NEW CONNECTOR FROM US-45 TO US- 60 WEST OF I-24 Milepoints: From: To: Scope: NEW ROUTE(O)	FUNDING PHASE GA YEAR KYTC YEAR AMOUNT SP R 2003 \$9,000,000 SP U 2004 \$2,500,000 Total \$11,500,000
MCCRACKEN	2000 2000	01 _ 593.30 Parent No.: 01 _ 593.30	-		PROVIDE RAIL PROTECTION DEVICES AT HIGHWAY INTERSECTIONS WITH THE "CITY LEAD" RAILROAD LINE IN PADUCAH (MATCHING FUNDS TO BE PROVIDED BY THE RAILROAD COMPANY). (98KYDN) Milepoints: From: To: Scope: SAFETY(P)	FUNDING PHASE GA YEAR KYTC YEAR AMOUNT HPP C 2003 \$510,000 Total \$510,000
MCCRACKEN	2000 1996	01 _ 954.00 Parent No.: 99 _ 206.01	US-60	.400	CONSTRUCT LEFT-TURN LANES (EACH APPROACH US-60) AT BROWN STREET. Milepoints: From: 15 To: 15.4 Scope: SAFETY-HAZARD ELIM(P)	FUNDING PHASE GA YEAR KYTC YEAR AMOUNT HES C 2003 2004 \$700,000 Total \$700,000
MCCRACKEN	2000 1996	01 _ 966.00 Parent No.: 99 _ 206.20	US-45X	.400	CONSTRUCT LEFT-TURN LANES AT EACH APPROACH ON US45X AT 16TH STREET (2000BOP) Milepoints: From: .76 To: 1.16 Scope: SAFETY-HAZARD ELIM(P)	FUNDING PHASE GA YEAR KYTC YEAR AMOUNT HES R 2002 2003 \$250,000 HES U 2002 2003 \$175,000 HES C 2003 2004 \$500,000 Total \$925,000 \$925,000 \$200
MCCRACKEN	2000 2000	01 _ 1008.00 Parent No.: 01 _ 1008.00	KY-1565	.100	REPLACE BRIDGE & APPROACHES AT MASSACK CREEK 0.15MI SOUTH OF KY-358 (B44). Milepoints: From: 6.036 To: 6.136 Scope: BRIDGE REPLACEMENT(P)	FUNDING PHASE GA YEAR KYTC YEAR AMOUNT BRX R 2004 \$100,000 BRX U 2004 \$100,000 BRX C 2005 \$750,000 Total \$950,000
<i>ICCRACKEN</i>	2000 2000	01 _ 1013.00 Parent No.: 01 _ 1013.00	KY-1438	.100	REPLACE BRIDGE AT P&L RAILWAY 2.0 MILES WEST OF JCT. KY-786 (RR612). (02CCR) Milepoints: From: 1.75 To: 1.85 Scope: BRIDGE REPLACEMENT(P)	FUNDING PHASE GA YEAR KYTC YEAR AMOUNT BRX D 2003 \$150,000 BRX R 2004 \$125,000 BRX U 2004 \$100,000 BRX C 2005 \$750,000 Total \$1,125,000 \$1,125,000
ICCRACKEN	2002 2002	01 _ 1014.00 Parent No.: 01 _ 1014.00	KY-1014	.100	REPLACE BRIDGE OVER BLIZZARD BOTTOM DITCH (B12) 0.65MI S OF JCT. KY-999. (SR=10.2) Milepoints: From: 1.33 To: 1.43 Scope: BRIDGE REPLACEMENT(P)	FUNDING PHASE GA YEAR KYTC YEAR AMOUNT BRX D 2004 \$90,000 BRX R 2006 \$100,000 BRX U 2006 \$80,000 BRX C 2007 \$350,000 Total \$620,000 \$620,000
<i>I</i> CCRACKEN	2002 2002	01 - 1019.00 Parent No.: 01 - 1019.00	KY-1321	.100	REPLACE BRIDGE OVER BRUSHY CREEK (B143) 0.25MI S OF KY-358. (SR=38.0) Milepoints: From: 3.63 To: 3.73 Scope: BRIDGE REPLACEMENT(P)	FUNDING PHASE GA YEAR KYTC YEAR AMOUNT BRX D 2004 \$90,000 BRX R 2006 \$50,000 BRX U 2006 \$50,000 BRX C 2007 \$300,000 Total \$490,000
ICCRACKEN IVINGSTON	1996 1996	01 . 1115.00 Parent No.: 01 . 1115.00	US-60	.600	PADUCAH-SMITHLAND BR & APPRS OVER TENNESSEE RIVER AT LIVINGSTON CO. LINE Milepoints: From: To: Milepoints: From: To: Scope: BRIDGE REPLACEMENT(P)	FUNDING PHASE GA YEAR KYTC YEAR AMOUNT BRO R 2003 \$2,700,000 BRO U 2003 \$1,500,000 BRO C 2005 \$18,000,000 Total \$22,200,000

Page: 86 21 AUG 2002

COUNTY	ITI	EM NO. & PARENT NO	ROUTE	LENGT	H DESCRIPTION	FUNI	D-SCHE	DULING IN	FORMATION		
MCCRACKEN	2000	01 _ 1115.02	US-60	.600	PADUCAH-SMITHLAND BR & APPRS	FUNDING F	PHASE	GA YEAR	KYTC YEAR	AMOUNT	
IVINGSTON	1996	Parent No.: 01 _ 1115.00			OVER TENNESSEE RIVER AT LIVINGSTON CO. LINE (ADDITIONAL FUNDING FOR C PHASE)	BRO	С	2006	Total	\$7,000,000	
					Milepoints: From: To:				TOLAI	\$7,000,000	
					Milepoints: From: To:						
					Scope: PREFINANCD CONVRSN(P)						
MCCRACKEN	2000	01 _ 1115.03	US-60	.600	PADUCAH-SMITHLAND BR & APPRS	FUNDING F	PHASE	GA YEAR	KYTC YEAR	AMOUNT	
IVINGSTON	2000	Parent No.:			OVER TENNESSEE RIVER AT LIVINGSTON CO. LINE (ADDITIONAL	BRO	С	2008		\$10,000,000	
	1996	01 _ 1115.00			FUNDING FOR C PHASE)				Total	\$10,000,000	
					Milepoints: From: To:					\$10,000,000	
					Milepoints: From: To:						
					Scope: PREFINANCD CONVRSN(O)						
MCCRACKEN	2000	01 _ 1115.10	US-60	1.000	RELOCATION AND MINOR	FUNDING F	PHASE	GA YEAR	KYTC YEAR	AMOUNT	
		Parent No.:			WIDENING OF US-60 FROM CLARKS RIVER TO US-62 JCT.	STP	D	2003		\$300,000	
	1996	01 _ 1115.00			Milepoints: From: To:	STP	R	2005		\$1,200,000	
					Scope: RELOCATION(O)	STP	U	2006		\$1,500,000	
									Total	\$3,000,000	
MCCRACKEN	2002	01 4445 00	US-62	1.500	RELOCATION OF US-62 FROM US-			GA VEAD	KYTC YEAR	AMOUNT	
MCCRACKEN	2000	01 _ 1115.20 Parent No.:	00 02	1.500	60 DEPARTURE TO KY-1887 (PARK	STP	D	2006	KTIC TEAK	\$500,000	
	1996	01 _ 1115.00			ROAD).	STP	R	2008		\$5,850,000	
					Milepoints: From: To: Scope: RELOCATION(O)	STP	U	2008		\$1,500,000	
								Total	\$7,850,000		
	4000	04 4404.00	KY-998	.100	APPROACHES TO OLIVET CHURCH	FUNDING F			KYTC YEAR	AMOUNT	
Pa	01 _ 1124.00 Parent No.:	11-330	.100	ROAD BRIDGE AT P&I RAILROAD	BRX	C	2003	KTIC TEAK	\$4,400,000		
	01 _ 1124.00			.30 S OF KY-305 (RR609). (2000BOP)(SEE 1-1124.10 FOR	DIXX	C	2003	Total	\$4,400,000		
					BRIDGE STRUCTURE)				1 otul	\$4,400,000	
					Milepoints: From: 3.626 To: 3.726 Scope: BRIDGE REPLACEMENT(P)						
MCCRACKEN		01 0000 00	I-24		I-24; CONSTRUCT NEW	FUNDING F			KYTC YEAR	AMOUNT	
MCCRACKEN	2000	01 - 8003.00 Parent No.:	124		INTERCHANGE AT KY-994 (OLD	SP	R	2004	KITC TEAK	\$4,000,000	
	2000	01 - 8003.00			MAYFIELD ROAD) SE OF PADUCAH. (00CCN)	SP	U	2004		\$2,000,000	
					Milepoints: From: 8.56 To: 8.66	SP	С	2005		\$15,000,000	
					Scope: NEW INTERCHANGE(O)				Total	\$21,000,000	
MCCRACKEN	2002	01 _ 8102.00	_		SCOPING STUDY: PECAN-		PHASE	GA YEAR	KYTC YEAR	AMOUNT	
	2002	Parent No.:			BUCKNER LANE STRAWBERRY	SP	P	2003		\$300,000	
	2002	01 _ 8102.00			HILL-MCBRIDE LANE ACCESS FROM KY. OAKS MALL TO US-62.	0.	•	2000	Total	\$300,000	
					(02CCN)					4300,000	
					Milepoints: From: To:						
					Scope: SCOPING STUDY(O)						
MCCREARY	2002	08 _ 124.00	-		FEDERAL HIGHWAY FUNDS	FUNDING F	PHASE	GA YEAR	KYTC YEAR	AMOUNT	
		Parent No.:			DEDICATED TO "BIG SOUTH FORK SCENIC RAILROAD ENHANCEMENT	KYD	С	2002		\$1,875,000	
	2002	08 - 124.00			PROJECT" BY FY02 FEDERAL APPROPRIATIONS BILL. (02KYD)				Total	\$1,875,000	
					Milepoints: From: To:						
					Scope: TRANSP ENHANCEMENT(P)						
10005151			KY-1044	1 200				04.1/545			
MCCREARY	2000	08 _ 245.00 Parent No.:	rt i - 1044	1.200	PROVIDE TURN LANES AT KY-92 AND IMPLEMENT REPAIRS ALONG				KYTC YEAR	AMOUNT	
	2000	08 - 245.00			KY-1044 BETWEEN KY-92 AND THE NEW FEDERAL PRISON SITE.	SP SP	R U	2003 2003		\$500,000 \$500,000	
					NEW LEVENAL I NOUN OIL.						
					Milepoints: From: 0 To: 1.25	SP	С	2004		\$3,900,000	

Page: 87 21 AUG 2002

COUNTY	IT	EM NO. & PARENT NO	ROUTE	LENGT	TH DESCRIPTION	FUND-SCH	EDULING IN	FORMATION	
MCCREARY	2000	2000 08 _ 261.11	KY-92	4.360	US-27 TO I-75 (SECTION 1);	FUNDING PHASE	GA YEAR	KYTC YEAR	AMOUNT
		Parent No .:			RELOCATE FROM US-27 E TO KY- 592. (02KYD)	KYD D	2002		\$600,000
	1996	08 - 261.01				KYD R	2004		\$800,000
					Milepoints: From: 16.6 To: 21.512 Scope: RELOCATION(O)			Total	\$1,400,000
									• ,,
MCCREARY	1996	08 _ 261.20	KY-92	4.100	US-27 TO I-75 (SECTION 2);	FUNDING PHASE	GA YEAR	KYTC YEAR	AMOUNT
		Parent No .:			RELOCATE KY-92 FROM KY-592 TO THE WHITLEY COUNTY LINE.	KYD D	2002		\$600,000
	1996	08 - 261.01			(00CCN) (02KYD)			Total	\$600,000
					Milepoints: From: 21.512 To: 25.737				4000,000
					Scope: RELOCATION(O)				
MCCREARY	1996	08 _ 262.01	US-27	1.700	STEARNS-SOMERSET; FROM KY- 700 TO KY-478	FUNDING PHASE		KYTC YEAR	AMOUNT
	1996	Parent No.: 08 _ 262.01			Milepoints: From: 9.093 To: 10.794	SP C	2003		\$3,500,000
	1550	00 _ 202.01			Scope: MAJOR WIDENING(O)			Total	\$3,500,000
MCCREARY	1996	08 _ 1012.00	CR-5236	.100	WHITE OAK JCT BR & APPRS AT WHITE OAK CREEK 0.1 NE OF KY-	FUNDING PHASE	GA YEAR	KYTC YEAR	AMOUNT
		Parent No.:			1363 (C15)	BRZ C	2003		\$250,000
	1996	08 - 1012.00			Milepoints: From: To:			Total	\$250,000
					Scope: BRIDGE REPLACEMENT(P)				
MCLEAN	1996	02 _ 9.00	US-431	.100	CENTRAL CITY-OWENSBORO; RECONSTRUCT US-431/KY-136	FUNDING PHASE	GA YEAR	KYTC YEAR	AMOUNT
	4000	Parent No.:			INTERSECTION IN LIVERMORE	STP R	2002		\$800,000
	1996	02 _ 9.00			Milepoints: From: 5.988 To: 6.088	STP U	2002		\$495,000
					Scope: RECONSTRUCTION(O)	STP C	2003		\$1,200,000
								Total	\$2,495,000
MCLEAN		996 02 - 1049.00 Parent No.:	KY-136	.100	CALHOUN-BEACH GROVE; BRIDGE AND APPRS AT PORTER'S DITCH .5	FUNDING PHASE		KYTC YEAR	AMOUNT
	1996					L		KTIC TEAR	AMOUNT
	1996	02 - 1049.00			E OF KY-140 (B35)	BRO C	2002	-	\$622,000
					Milepoints: From: 7.956 To: 8.056			Total	\$622,000
					Scope: BRIDGE REPLACEMENT(P)				
MEADE	2000	04 _ 101.00	KY-79	.600	BRANDENBURG, KY -	FUNDING PHASE	GA YEAR	KYTC YEAR	AMOUNT
MEADE		Parent No .:			MAUCKPORT, IN. BRIDGE OVER THE OHIO RIVER (TB1); JOINT	STP C	2004		\$3,000,000
	2000	04 _ 101.00			PROJECT WITH INDIANA TO PAINT			Total	\$3,000,000
					THIS BRIDGE.				\$0,000,000
					Milepoints: From: 9.516 To: 9.912				
					Scope: BRIDGE PAINTING(P)				
MEADE	1996	04 _ 283.00	KY-448	1.200	BRANDENBURG STATION FR KY-	FUNDING PHASE	GA YFAR	KYTC YEAR	AMOUNT
	1330	Parent No.:	-		1638 EXTENDING NW TO	SP C	2002		\$5,550,075
	1996	04 - 283.00			BRANDENBURG BYPASS.		2002	Total	
					Milepoints: From: 3.161 To: 4.392 Scope: MAJOR WIDENING(O)			, Jiai	\$5,550,075
MEADE	2000	04 _ 297.60 Parent No.:	KY-313	7.000	KY-313 EXTENSION; US60 TO BRANDENBURG (SECTION II) (FORMERLY 98 SYP ITEM NO. 4-	FUNDING PHASE	GA YEAR	KYTC YEAR	AMOUNT
						SP D	2003		\$1,250,000
	1998	04 - 297.10			(FORMERET 98 317 TIEM NO. 4- 53.00)	STP R	2005		\$6,500,000
					Milepoints: From: To:	STP U	2005		\$2,100,000
					Scope: NEW ROUTE(O)			Total	\$9,850,000
MEADE	1998	998 04 _ 2006.00	US-31W	.800	US-31W FROM MP 0.0, HARDIN CO.	FUNDING PHASE	GA YEAR	KYTC YEAR	AMOUNT
	4000	Parent No.:			LINE TO MP 0.75, END PCC PAVE (TO BE LET WITH 4-2003.00)	SP C	2003		\$1,800,000
	1998	04 _ 2006.00			Milepoints: From: 0 To: .75			Total	\$1,800,000
						1			

Page: 88 21 AUG 2002

COUNTY	IT	EM NO. & PARENT NO	ROUTE	LENGT	H DESCRIPTION	FUND-SCH	EDULING IN	IFORMATION	
MEADE	1998 1998	04 _ 7000.00 Parent No.: 04 _ 7000.00	KY-933	2.100	REROUTE KY933 FROM THE INTERSECTION OF KY448 AND 1051 NORTHEAST TO THE INTERSECTIO! OF BUTTERMILK FALLS ROAD. (98CCN)(00CCR) Milepoints: From: To:	FUNDING PHASE SP R SP U	GA YEAR 2004 2004	KYTC YEAR	AMOUNT \$750,000 \$750,000 \$1,500,000
					Scope: RELOCATION(O)				
MEADE MEADE	2000 2000	04 _ 8000.00 Parent No.: 04 _ 8000.00	KY-79		WIDEN TO FIVE LANES FROM KY- 448 TO MATTHEW WELSH BRIDGE (00CCN) Milepoints: From: 8.237 To: 9.912 Milepoints: From: 0 To: 2.218 Scope: MAJOR WIDENING(O)	FUNDING PHASE SP R SP U SP C	GA YEAR 2002 2003 2004	KYTC YEAR	AMOUNT \$3,650,000 \$1,000,000 \$6,250,000 \$10,900,000
MENIFEE	1996 1996	10 _ 117.01 Parent No.: 10 _ 117.01	US-460	3.500	FRENCHBURG-WEST LIBERTY; RECONST. FR KY-3338 S OF FRENCHBURG TO 0.8MI S KY-1242 AT MARIBA Milepoints: From: 10.234 To: 13.752 Scope: RECONSTRUCTION(O)	FUNDING PHASE STP R STP U SP C	GA YEAR 2002 2002 2004	KYTC YEAR 2003 2003 Total	AMOUNT \$2,000,000 \$1,000,000 \$6,200,000 \$9,200,000
MENIFEE	2000 2000	10 - 123.00 Parent No.: 10 - 123.00	-	1.700	FDR23; RECONSTRUCT FROM THE POWELL CO LINE TO KY 77. Milepoints: From: To: Scope: FOREST HIGHWAY(P)	FUNDING PHASE	GA YEAR 2002	KYTC YEAR 2004 Total	AMOUNT \$672,955 \$672,955
MENIFEE	2000 2000	10 _ 1073.00 Parent No.: 10 _ 1073.00	CR-1215	.100	REPLACE BRIDGE & APPROACHES AT INDIAN CREEK 0.2 MILE SOUTH OF KY-713 (C11). Milepoints: From: To: Scope: BRIDGE REPLACEMENT(P)	FUNDING PHASE BRZ D BRZ R BRZ U BRZ C	GA YEAR 2003 2005 2005 2007	KYTC YEAR	AMOUNT \$75,000 \$75,000 \$50,000 \$200,000 \$400,000
MENIFEE	2000 2000	10 _ 8000.00 Parent No.: 10 _ 8000.00	KY-1274	1.500	KY 1274; IMPROVE EXISTING ALIGNMENT AND MITIGATE ROCKFALL FROM MP 6.5 TO MP 8.0 (00CCN) Milepoints: From: 6.5 To: 8 Scope: ROCKFALL MITIGTN(P)	FUNDING PHASE SP R SP U SP C	2003 2003 2005	KYTC YEAR	AMOUNT \$200,000 \$250,000 \$4,500,000 \$4,950,000
MENIFEE	2000 2000	10 - 8001.00 Parent No.: 10 - 8001.00	KY-36		KY36; IMPROVE EXISTING ALIGNMENT AND BRIDGE REPLACEMENT FROM MP 3 TO MP 5 (000CN) Milepoints: From: 3 To: 5 Scope: BRIDGE REPLACEMENT(P)	FUNDING PHASE SP D SP R SP U SP C	GA YEAR 2003 2004 2005 2006	KYTC YEAR	AMOUNT \$700,000 \$1,000,000 \$750,000 \$4,000,000 \$6,450,000
MERCER	1996 1996	07 _ 1075.00 Parent No.: 07 _ 1075.00	KY-152	.100	HARRODSBURG-LANCASTER BR & APPRS AT CANE RUN CREEK .60 E OF KY-33 Milepoints: From: 14.837 To: 14.937 Scope: BRIDGE REPLACEMENT(P)	FUNDING PHASE BRO C	GA YEAR 2002	KYTC YEAR 2003 Total	AMOUNT \$457,000 \$457,000
MERCER	1996 1996	07 _ 1089.00 Parent No.: 07 _ 1089.00	KY-1988	.100	VANARSDELL ROAD; BRIDGE AND APPROACHES AT SALT RIVER 1.55 W OF US-127 (B37) Milepoints: From: 3.53 To: 3.63 Scope: BRIDGE REPLACEMENT(P)	FUNDING PHASE BRX R BRX U BRX C	GA YEAR 2002 2002 2004	KYTC YEAR 2003 2003 Total	AMOUNT \$50,000 \$30,000 \$775,000 \$855,000
MERCER	2000 2000	07 . 1101.00 Parent No.: 07 . 1101.00	KY-1989	.100	REPLACE BRIDGE & APPROACHES AT TOWN BRANCH 0.7MI WEST OF US-127 (B25). Milepoints: From: 9.052 To: 9.152 Scope: BRIDGE REPLACEMENT(P)	FUNDING PHASE BRX U BRX C	GA YEAR 2003 2004	KYTC YEAR	AMOUNT \$125,000 \$300,000 \$425,000

Page: 89 21 AUG 2002

COUNTY	IT	EM NO. & PARENT NO	ROUTE	LENGT	H DESCRIPTION	FUND-SCH	EDULING IN	FORMATION	
MERCER	2002	07 _ 1108.00	KY-1987	.100	REPLACE BRIDGE OVER BRUSH	FUNDING PHASE	GA YEAR	KYTC YEAR	AMOUNT
		Parent No.:			CREEK (B19) 0.8MI NE JCT. KY-1160.	BRX D	2005		\$125,000
	2002	07 _ 1108.00			(SR=40.8)	BRX R	2007		\$100,000
					Milepoints: From: .92 To: 1.02	BRX U	2007		\$75,000
					Scope: BRIDGE REPLACEMENT(P)	BRX C	2008		\$400,000
							2000	Tatal	
								Total	\$700,000
METCALFE	2000	03 _ 112.00	KY-90	25.000	SPOT IMPROVEMENTS ALONG KY-	FUNDING PHASE	GA YEAR	KYTC YEAR	AMOUNT
CUMBERLAND		Parent No.:			90 BETWEEN BEAUMONT AND BURKESVILLE.	SP D	2004		\$3,500,000
	2000	03 - 112.00						Total	\$3,500,000
					Milepoints: From: 4.721 To: 11.719				ψ3,300,000
					Milepoints: From: 0 To: 14.113				
					Scope: SPOT IMPROVEMENTS(O)				
METCALFE	2000	03 _ 2008.00	LN-9008	9.300	LOUIE B. NUNN PARKWAY	FUNDING PHASE	GA YEAR	KYTC YEAR	AMOUNT
		Parent No.:			(CUMBERLAND PARKWAY) FROM	SP C	2004		\$4,600,000
	2000	03 - 2008.00			MP 24.1, KY-640 TO MP 33.36.		2007	Total	
					Milepoints: From: 24.092 To: 33.36			Total	\$4,600,000
					Scope: PAVEMENT REHAB-PRK(P)				
MONROE	1996	03 _ 276.01	KY-163	8.810	TOMPKINSVILLE - KY-90 JOE	FUNDING PHASE	GA YEAR	KYTC YEAR	AMOUNT
METCALFE		Parent No .:			CARTER SCHOOL TO KY-90	SP D	2002		\$1,250,000
	1996	03 _ 276.01			(PRIORITY SECTION). (02CCR)	STP R	2003	2004	\$4,000,000
					Milepoints: From: 12.94 To: 18.527	STP U	2000		\$3,500,000
					Milepoints: From: 0 To: 3.223	STP C	2005	2006	\$10,000,000
					Scope: RELOCATION(O)		2000	Total	
								I Utai	\$18,750,000
MONROE 2000	2000	03 _ 1056.00	KY-63	.100	REPLACE BRIDGE & APPROACHES	FUNDING PHASE	GA YEAR	KYTC YEAR	AMOUNT
200		Parent No .:			AT GULLEY CREEK 0.7MI SW KY- 1860 (B15).	BRO R	2003		\$75,000
	2000	03 _ 1056.00			. ,	BRO U	2003		\$50,000
					Milepoints: From: 5.531 To: 5.631	BRO C	2004		\$600,000
					Scope: BRIDGE REPLACEMENT(P)			Total	\$725,000
MONROE	2002	03 _ 1063.00	CR-1133	.100	REPLACE BRIDGE OVER KETTLE	FUNDING PHASE	GA YEAR	KYTC YEAR	AMOUNT
		Parent No .:			CREEK (C07) 0.1MI SE OF JCT. CR- 5131. (SR=17.5)	BRX D	2005		\$130,000
	2002	03 _ 1063.00			, ,	BRX R	2007		\$200,000
					Milepoints: From: To:	BRX U	2007		\$150,000
					Scope: BRIDGE REPLACEMENT(P)			Total	\$480,000
									\$480,000
IONROE	1998	03 _ 7020.00	-	5.000	CONSTRUCT NEW ROUTE FOR THE	FUNDING PHASE	GA YEAR	KYTC YEAR	AMOUNT
		Parent No .:			EAST TOMPKINSVILLE BYPASS .	SP D	2002		\$875,000
	1998	03 - 7020.00			(98CCN)(02CCR)	SP R	2003	2006	\$4,000,000
					Milepoints: From: To:	SP U	2004	2006	\$1,500,000
					Scope: NEW ROUTE(O)	SP C	2005	2008	\$8,000,000
								Total	\$14,375,000
			110,400	000		El NERVIO EL VI	0.1.15	10/70 1/7	
MONTGOMERY	1998	07 _ 124.00	US-460	.300	WIDEN TO 5 LANES FROM KY-686 TO NORTH OF I-64 I-CHNG IN MT.	FUNDING PHASE		KYTC YEAR	AMOUNT
	1998	Parent No.: 07 - 124.00			STERLING (CONNECTING TO 7-	SP R	2002	2003	\$500,000
	1330	- 124.00			317.00 IMPROVEMENTS)(INCLUDES RAMPS) (98CCR)(00CCR)	SP U	2002	2003	\$300,000
						SP C	2004		\$6,000,000
					Milepoints: From: 7.934 To: 8.281 Scope: MAJOR WIDENING(O)			Total	\$6,800,000
					,				
MONTGOMERY	1998	07 _ 317.00	KY-11	5.000	I-64 - FLEMINGSBURG; RECONSTRUCT US 460 & KY-11	FUNDING PHASE	GA YEAR	KYTC YEAR	AMOUNT
MONTGOMERY		Parent No.:			FROM NORTH OF INTERSTATE 64	SP R	2004		\$3,000,000
	1998	07 _ 317.00			(AT 7-124.00) TO 1.0 MILE SOUTH OF	SP U	2004		\$1,500,000
					THE BATH COUNTY LINE. (98CCR)	SP C	2006		\$10,300,000
					Milepoints: From: 10.007 To: 14.363			Total	\$14,800,000
					Milepoints: From: 7.316 To: 7.934				

Page: 90 21 AUG 2002

COUNTY	IT	EM NO. & PARENT NO	ROUTE	LENGT	H DESCRIPTION	FUND-SCHEDULING INFORMATION
MONTGOMERY	1996 1996	07 _ 320.00 Parent No.: 07 _ 320.00	US-460	2.600	FR CAMARGO TO KY-599 @ JEFFERSONVILLE. (98CCR) Milepoints: From: 15.63 To: 18.209 Scope: MAJOR WIDENING(O)	FUNDING PHASE GA YEAR KYTC YEAR AMOUNT STP C 2002 \$7,375,619 Total \$7,375,619
MONTGOMERY	1996 1996	07 _ 1079.00 Parent No.: 07 _ 1079.00	KY-599	.100	GROOMS STORE BR & APPRS AT UPPER SPRUCE CREEK 2.9 S OF US-460 Milepoints: From: 2.996 To: 3.096 Scope: BRIDGE REPLACEMENT(P)	FUNDING PHASE GA YEAR KYTC YEAR AMOUNT BRX C 2002 \$350,000 Total \$350,000
MONTGOMERY	2000 2000	07 _ 1098.00 Parent No.: 07 _ 1098.00	KY-646	.100	REPLACE BRIDGE & APPROACHES AT SPENCER CREEK.05MI WEST OF KY-713 (B48). Milepoints: From: 15.418 To: 15.518 Scope: BRIDGE REPLACEMENT(P)	FUNDING PHASE GA YEAR KYTC YEAR AMOUNT BRX R 2004 \$25,000 BRX U 2004 \$25,000 BRX C 2005 \$300,000 Total \$350,000 \$350,000
MONTGOMERY BATH	1996 1996	09 - 121.20 Parent No.: 09 - 121.20	KY-11	5.200	I-64 - FLEMINGSBURG; FR 1.0 S OF BATH-MONTGOMERY CO. LINE TO .4 M N OF JUNCTION WITH KY-36 (BALD EAGLE RD.) (PHASE II DESIGN) Milepoints: From: 14.363 To: 15.363 Milepoints: From: 0 To: 4.182 Scope: MAJOR WIDENING(O)	FUNDING PHASE GA YEAR KYTC YEAR AMOUNT STP C 2002 \$15,000,000 Total \$15,000,000
MORGAN	2000 1998	10 _ 126.60 Parent No.: 10 _ 126.01	KY-9009	3.200	WIDEN THE MOUNTAIN PARKWAY TO 4 LANES FROM 0.45MI W OF KY- 134 @ INSKO TO 0.3MI E OF THE KY 134-JOHNSON CREEK BRIDGE - SECTION 6 Milepoints: From: 59.248 To: 62.4 Scope: MAJOR WIDENING(O)	FUNDING PHASE GA YEAR KYTC YEAR AMOUNT NH D 2003 \$600,000 SP R 2004 \$3,000,000 SP U 2005 \$800,000 Total \$4,400,000 \$4,400,000
MORGAN	1996 1996	10 - 130.00 Parent No.: 10 - 130.00	US-460	1.500	RECONSTRUCT TO ELIMINATE SUBSTANDARD CURVES AND GRADES FR KY-946 TO 1.5 M E OF KY-946 Milepoints: From: 5.023 To: 6.523 Scope: RECONSTRUCTION(O)	FUNDING PHASE GA YEAR KYTC YEAR AMOUNT SP R 2003 \$650,000 SP U 2004 \$120,000 SP C 2005 \$3,000,000 Total \$3,770,000
MORGAN	1996 1996	10 _ 291.00 Parent No.: 10 _ 291.00	КҮ-7	2.900	WEST LIBERTY-SANDY HOOK; IMPROVE EXISTING KY-7 FROM THE WEST LIBERTY CITY LIMITS TO KY-519 NORTH OF TOWN. (2000BOP) Milepoints: From: 0 To: 2.855 Scope: RECONSTRUCTION(O)	FUNDING PHASE GA YEAR KYTC YEAR AMOUNT SP C 2003 \$17,800,000 Total \$17,800,000
MORGAN	2000 1996	10 . 905.00 Parent No.: 99 . 206.20	US-460		US460/KY7 INTERSECTION IN WEST LIBERTY; CONSTRUCT LEFT TURN LANES FOR ALL APPROACHES (STATE FORCES)(2000BOP) Milepoints: From: 17.7 To: 17.8 Scope: SAFETY-HAZARD ELIM(P)	FUNDING PHASE GA YEAR KYTC YEAR AMOUNT HES C 2002 \$200,000 Total \$200,000
MORGAN	1996 1996	10 . 1037.00 Parent No.: 10 . 1037.00	US-460	.100	WEST LIBERTY-FRENCHBURG, BR & APPRS AT GREASY FORK .75 NW OF KY-946 Milepoints: From: 4.338 To: 4.438 Scope: BRIDGE REPLACEMENT(P)	FUNDING PHASE GA YEAR KYTC YEAR AMOUNT BRO C 2002 \$425,000 Total \$425,000
MORGAN	2000 2000	10 _ 1072.00 Parent No.: 10 _ 1072.00	CR-1175	.100	REPLACE BRIDGE & APPROACHES AT CANEY CREEK 0.1 MILE EAST OF KY-191 (C75) Milepoints: From: To: Scope: BRIDGE REPLACEMENT(P)	FUNDING PHASE GA YEAR KYTC YEAR AMOUNT BRZ D 2003 \$100,000 BRZ R 2005 \$100,000 BRZ U 2005 \$75,000 BRZ C 2007 \$300,000 Total \$575,000

Page: 91 21 AUG 2002

COUNTY	IT	EM NO. & PARENT NO	ROUTE	LENGT	H DESCRIPTION	FUND-	SCHEDU	ING I	NFORMATION	
MORGAN	2002	10 _ 1074.00	KY-711	.100	REPLACE BRIDGE OVER DEVILS	FUNDING PH	ASE GA	YEAR	KYTC YEAR	AMOUNT
		Parent No.:			FORK (B50) 2.9MI NW OF JCT. KY-7.	BRX	D 2	2005		\$150,000
	2002	10 _ 1074.00			(SR=48.5)	BRX		2007		\$200,000
					Milepoints: From: 5.791 To: 5.891	BRX		2007		\$185,000
					Scope: BRIDGE REPLACEMENT(P)	BRX		2008		\$650,000
							0 2	.000	T-1-1	
									Total	\$1,185,000
MORGAN	2000	10 _ 8003.00	KY-172		IMPROVE ALIGNMENT ON KY 172	FUNDING PH	ASE GA	YEAR	KYTC YEAR	AMOUNT
		Parent No.:			FROM MP 2 TO MP 5 (00CCN)	SP	R 2	2003		\$1,500,000
	2000	10 _ 8003.00			Milepoints: From: 2 To: 5	SP		2004		\$650,000
					Scope: SPOT IMPROVEMENTS(O)	SP		2006		\$6,500,000
							0 1		Total	
									1 oldi	\$8,650,000
MORGAN	2000	10 _ 8004.00	-		CONSTRUCT NEW ROUTE FROM	FUNDING PH	ASE GA	YEAR	KYTC YEAR	AMOUNT
		Parent No .:			US 460 @ KY 2498 TO US 460 @ KY 172. (00CCN)	SP	R 2	2003		\$2,500,000
	2000	10 - 8004.00				SP	U 2	2004		\$500,000
					Milepoints: From: To:	SP	C 2	2006		\$12,500,000
					Scope: NEW ROUTE(O)				Total	\$15,500,000
										ψ10,000,000
MORGAN	2000	10 _ 8005.00	KY-191	.100	REPLACE BRIDGE AND APPROACHES ON KY 191 OVER	FUNDING PH	ASE GA	YEAR	KYTC YEAR	AMOUNT
		Parent No.:			CANEY CREEK (B23) 1.7 MILES SE	SP	R 2	2002		\$50,000
	2000	10 - 8005.00			OF US-460 (00CCN)	SP	U 2	2003		\$50,000
					Milepoints: From: 12.757 To: 12.857	SP	C 2	2003		\$350,000
					Scope: BRIDGE REPLACEMENT(P)				Total	\$450,000
100011			KV 170	2 000			AOF 0:			
MORGAN	2002	10 _ 8100.00	KY-172	3.000	IMPROVE ALIGNMENT ON KY-172 FROM MP 5 TO MP 8. (02CCN)	FUNDING PH			KYTC YEAR	AMOUNT
20	2002	Parent No.: 10 - 8100.00			Milepoints: From: 5 To: 8	SP	D 2	2003		\$600,000
					Scope: SPOT IMPROVEMENTS(O)				Total	\$600,000
	2000	02 424.00	WK-9001	.200	CONSTRUCT NEW INTERCHANGE	FUNDING PH	ASE CA		KYTC YEAR	AMOUNT
MUHLENBERG	2000	02 _ 134.00		.200	@ THE WESTERN KENTUCKY				KIIG TEAK	
	2000	Parent No.: 02 - 134.00			PARKWAY AND KY-175 NEAR	SP	C 2	2003		\$3,800,000
					GRAHAM. (\$500,000 OF COAL SEVERANCE TAX MONEY HAS				Total	\$3,800,000
					BEEN EARMARKED FOR THIS					
					PROJECT)(02CCR)					
					Milepoints: From: 47.9 To: 48.1					
					Scope: NEW INTERCHANGE(O)					
MUHLENBERG	2000	02 _ 138.00	US-62	1.600	RECONSTRUCT US-62 FROM KY-	FUNDING PH	ASE GA	YEAR	KYTC YEAR	AMOUNT
		Parent No.:			189 TO KY-181 @ GREENVILLE.	SP	_			
	2000	02 _ 138.00			Milepoints: From: 8.78 To: 10.398			2003		\$500,000 \$800,000
					Scope: RECONSTRUCTION(O)	SP		2005		\$800,000
						SP	U 2	2005		\$500,000
									Total	\$1,800,000
IUHLENBERG	2000	02 _ 965.00	US-62	.900	CONSTRUCT TWO WAY LEFT TURN	FUNDING PH	ASE GA	YEAR	KYTC YEAR	AMOUNT
		Parent No.:			AT THE INTERSECTION OF	HES		2002		\$75,000
	1996	99 - 206.20			US62/KY189C NCL OF GREENVILLE. (2000BOP)	HES		2002		\$255,000
					,	HES		2002		\$255,000 \$650,000
					Milepoints: From: 11.46 To: 12.386 Scope: SAFETY-HAZARD ELIM(P)		5 2		Total	
					SUDPE. SAFEIT-MAZAKU ELIM(P)				Total	\$980,000
//UHLENBERG	1998	02 _ 5006.00	US-431	.100	CORRECT ROCKFALL HAZARD @	FUNDING PH	ASE GA	YEAR	KYTC YEAR	AMOUNT
		Parent No.:			MP 13.2 TO 13.3 SB	SP	C 2	2003		\$1,000,000
	1998	02 _ 5006.00			Milepoints: From: 13.2 To: 13.3		- 1		Total	
					Scope: ROCKFALL MITIGTN(P)				ı oldı	\$1,000,000
IUHLENBERG	2002	02 _ 8101.00	WK-9001		LIGHTING ON THE WESTERN	FUNDING PH	ASE GA	YEAR	KYTC YEAR	AMOUNT
		Parent No.:			KENTUCKY PARKWAY AT THE	NH		2004		\$225,000
	2002	02 - 8101.00			GREENVILLE OFF-RAMP. (02CCN)				Total	
					Milepoints: From: 52.45 To: 52.55				Total	\$225,000
					10. JZ. 20	1				,

Page: 92 21 AUG 2002

COUNTY	IT	EM NO. & PARENT NO	ROUTE	LENGT	H DESCRIPTION	FUND-SCHEDULING INFORMATION	
MUHLENBERG	2002 2002	02 - 8106.00 Parent No.: 02 - 8106.00	US-431		SCOPING STUDY FOR SAFETY IMPROVEMENTS ON US-431 FROM THE MCLEAN/MUHLENBERG CO. LINE TO THE TENNESSEE BORDER (PHASE 1) AND SCOPING STUDY FOR SAFETY IMPROVEMENTS ON US-431 FROM THE MCLEAN/MUHLENBERG CO. LINE TO THE INDIANA BORDER (PHASE 2). (02CCN) Milepoints: From: To: Scope: SCOPING STUDY(O)	FUNDING PHASE GA YEAR KYTC YEAR AMOUNT SP P 2003 \$300, Total \$300,	
NELSON	1996 1996	04 _ 184.00 Parent No.: 04 _ 184.00	US-62	1.000	WIDEN FR STATE STREET TO AIRPORT. (98CCR) Milepoints: From: 12.622 To: 13.622 Scope: RELOCATION(O)	FUNDING PHASE GA YEAR KYTC YEAR AMOUNT STP R 2003 \$1,000, STP U 2003 \$400, STP C 2005 \$3,100, Total \$4,500, \$4,500,	000 000 000
NELSON SPENCER	2000 2000	04 _ 287.05 Parent No.: 04 _ 287.01	US-31E	14.600	BARDSTOWN-LOUISVILLE; RELOCATION FROM N OF MURRAYS RUN ROAD TO SALT RIVER. (98CCR) (2000BOP) Milepoints: From: 16.9 To: 27.588 Milepoints: From: 0 To: 2.372 Scope: RELOCATION(O)	FUNDING PHASE GA YEAR KYTC YEAR AMOUNT SP D 2003 \$1,000, SP R 2004 \$4,500, SP U 2004 \$1,950, SP C 2006 \$20,000, Total \$27,450,	000 000 000 000
NELSON	1998 1998	04 - 295.10 Parent No.: 04 - 295.10	KY-245	1.400	EXTEND KY245 WIDENING FROM KY1430 TO KY332 WEST OF BARDSTOWN. (98CCR) Milepoints: From: 5.15 To: 6.529 Scope: MAJOR WIDENING(O)	FUNDING PHASE GA YEAR KYTC YEAR AMOUNT SP U 2003 \$300, SP C 2004 \$3,580, Total \$3,880,	000
NELSON	1998 1998	04 _ 311.00 Parent No.: 04 _ 311.00	US-31E	1.500	BARDSTOWN-LOUISVILLE ROAD; RECONSTRUCT US31E FROM KY- 245 TO NORTH OF MURRAYS RUN ROAD. (98CCR) Milepoints: From: 15.4 To: 16.9 Scope: RECONSTRUCTION(O)	FUNDING PHASE GA YEAR KYTC YEAR AMOUNT SP C 2003 \$5,800, Total \$5,800, \$5,800,	000
NELSON	2000 1996	04 - 960.00 Parent No.: 99 - 206.20	US-150	.300	CONSTRUCT LEFT-TURN LANE (EB APPROACH) ON US 150 AT KY605. (2000BOP) Milepoints: From: 3.6 To: 3.9 Scope: SAFETY-HAZARD ELIM(P)	FUNDING PHASE GA YEAR KYTC YEAR AMOUNT HES R 2002 2003 \$20, HES U 2002 2003 \$10, HES C 2003 2004 \$225, Total \$255, \$205,	000 000 000
NELSON	1996 1996	04 _ 985.00 Parent No.: 99 _ 134.00	KY-55	.400	RECONSTRUCT VERTICAL AND HORIZONTAL CURVES Milepoints: From: 5.26 To: 5.7 Scope: SAFETY(P)	FUNDING PHASE GA YEAR KYTC YEAR AMOUNT HES R 2002 \$100, HES U 2002 \$100, HES C 2003 \$395, Total \$595, \$595,	000 000 000
NELSON	2000 2000	04 _ 1007.00 Parent No.: 04 _ 1007.00	KY-49	.100	REPLACE BRIDGE & APPROACHES AT ROWAN CREEK 0.65MI N BG PKWY OVERPASS SCL BARDSTOWN (B30). Milepoints: From: 7.813 To: 7.913 Scope: BRIDGE REPLACEMENT(P)	FUNDING PHASE GA YEAR KYTC YEAR AMOUNT BRO R 2003 \$50, BRO U 2003 \$50, BRO C 2004 \$1,100, Total \$1,200, \$1,200,	000 000 000
NELSON	2000 2000	04 _ 1028.00 Parent No.: 04 _ 1028.00	CR-1229	.100	REPLACE BRIDGE & APPROACHES AT ROLLING FORK OF SALT RIVER 1.1MI N KY-247 (C33). Milepoints: From: To: Scope: BRIDGE REPLACEMENT(P)	FUNDING PHASE GA YEAR KYTC YEAR AMOUNT BRZ R 2002 \$30, BRZ U 2002 \$30, BRZ C 2003 \$1,200, Total \$1,260,	000 000 000

Page: 93 21 AUG 2002

COUNTY	IT	EM NO. & PARENT NO	ROUTE	LENGT	H DESCRIPTION	FUND-SC	HEDULING II	NFORMATION	
NICHOLAS	2000	07 _ 310.30	US-68	3.800	PARIS-MAYSVILLE ROAD;	FUNDING PHAS	E GA YEAR	KYTC YEAR	AMOUNT
		Parent No .:			RECONSTRUCT FR MILLERSBURG TO KY-32 AT CARLISLE	NH R	2007		\$2,231,000
	1996	07 _ 310.01			(SECTION 3).	NH U	2008		\$4,120,000
					Milepoints: From: .4 To: 4.827			Total	\$6,351,000
					Scope: MAJOR WIDENING(O)				+- , -- ·, ---
оню	2000	02 _ 1052.00	US-231	.100	REPLACE BRIDGE & APPROACHES	FUNDING PHAS	E GA YEAR	KYTC YEAR	AMOUNT
		Parent No .:			AT SLOUGH 0.7MI N KY-69 (B02).	BRO R	2004		\$50,000
	2000	02 _ 1052.00			Milepoints: From: 13.832 To: 13.932	BRO U	2004		\$50,000
					Scope: BRIDGE REPLACEMENT(P)	BRO C	2005		\$650,000
								Total	\$750,000
OHIO	2000	02 _ 1055.00	CR-1032	.100	REPLACE BRIDGE & APPROACHES	FUNDING PHAS	E GA YEAR	KYTC YEAR	AMOUNT
		Parent No.:			AT ROUGH RIVER AT THE	BRZ R	2003		\$25,000
	2000	02 _ 1055.00			GRAYSON COUNTY LINE (C10)	BRZ U	2003		\$50,000
					Milepoints: From: To:	BRZ C	2005		\$700,000
					Scope: BRIDGE REPLACEMENT(P)		2003	Total	
								Total	\$775,000
OIHO	2000	02 _ 1056.00	CR-1012	.100	REPLACE BRIDGE & APPROACHES	FUNDING PHAS	E GA YEAR	KYTC YEAR	AMOUNT
		Parent No.:			AT ROUGH RIVER AT NARROWS, 3 MILES EAST OF KY-69 (C03).	BRZ R	2004		\$25,000
	2000	02 - 1056.00				BRZ U	2004		\$50,000
					Milepoints: From: To: Scope: BRIDGE REPLACEMENT(P)	BRZ C	2006		\$850,000
								Total	\$925,000
OHIO	2002	02 _ 1058.00	KY-54	.100	REPLACE BRIDGE OVER SOUTH	FUNDING PHAS	E GA YEAR	KYTC YEAR	AMOUNT
		Parent No.:			FORK PANTHER CREEK (B23) 0.1MI	BRO D	2003	-	\$250,000
	2002	02 _ 1058.00			W OF JCT. KY-1414. (SR=40.4)	BRO R	2005		\$50,000
					Milepoints: From: 2.47 To: 2.57	BRO U	2005		\$150,000
					Scope: BRIDGE REPLACEMENT(P)	BRO C	2005		\$750,000
							2000	Total	\$1,200,000
			CP 1067	CR-1067 .100	.100 REPLACE BRIDGE OVER ROUGH				
OHIO	2002	02 _ 1061.00	010-1007	.100	RIVER (C21) 3.0MI N JCT. KY-69.	FUNDING PHAS		KYIC YEAR	AMOUNT
	2002	Parent No.: 02 - 1061.00			(SR=13.0)	BRZ D	2005		\$325,000
	2002	02 - 1001.00			Milepoints: From: To:	BRZ R	2007		\$25,000
					Scope: BRIDGE REPLACEMENT(P)	BRZ U	2007		\$50,000
						BRZ C	2008		\$900,000
								Total	\$1,300,000
OHIO	1998	02 _ 5003.00	WN-9007	.100	EMBANKMENT FAILURE @ MP 58.2	FUNDING PHAS	E GA YEAR	KYTC YEAR	AMOUNT
		Parent No.:			TO 58.3 SB	SP C	2002		\$82,300
	1998	99 _ 5002.00			Milepoints: From: 58.2 To: 58.3 Scope: LANDSLIDE REPAIR(P)			Total	\$82,300
OLDHAM	2000	05 030.40	KY-393	1.900	KY 393 RECONSTRUCT FROM KY-	FUNDING PHAS		KYTC YEAR	AMOUNT
	2000	05 _ 230.10 Parent No.:			22 NORTH TO I-71	STP C	2004		
	1996	05 - 230.00			Milepoints: From: 2.562 To: 5.01		2004		\$6,500,000
					Scope: MAJOR WIDENING(O)			Total	\$6,500,000
OLDHAM	2000	05 _ 234.00	KY-393	1.243	KY 393 RECONSTRUCT FROM	FUNDING PHAS	E GA YEAR	KYTC YEAR	AMOUNT
OLDHAM		Parent No.:			NORTHERN RAMP OF I-71 TO NORTH OF KY 146 (STATIONS	STP R	2004		\$3,000,000
	1996	05 _ 230.00			10+100 TO 12+100) (DESIGN UNDER	STP U	2004		\$500,000
					5-230.00)	STP C	2006		\$6,500,000
					Milepoints: From: 5.188 To: 6.384			Total	\$10,000,000
					Milepoints: From: 7.419 To: 7.64				,,
					Scope: MAJOR WIDENING(O)				
	1996	05 _ 304.01	KY-22	4.000	KY 22 FR PRYOR AVE. IN	FUNDING PHAS	E GA YEAR	KYTC YEAR	AMOUNT
OLDHAM		05 _ 304.01 KY-22 Parent No.:	KY-22 4.000	CRESTWOOD EASTERLY TO KY-	00 0	2006		£14,000,000	
OLDHAM					393	SP C	2000		\$14,000,000
OLDHAM	1996	05 _ 304.01			393 Milepoints: From: 3.505 To: 7.474	SP C	2008	Total	\$14,000,000

KENTUCKY TRANSPORTATION CABINET SIX YEAR HIGHWAY PLAN FY- 2002 THRU FY- 2008

COUNTY	ITE	EM NO. & PARENT NO	ROUTE	LENGT	H DESCRIPTION	FUND-S	CHEDULING II	NFORMATION	
OLDHAM	1996	05 _ 367.00	-	5.000	CONSTRUCT NEW ROUTE FR OLD	FUNDING PHA	SE GA VEAR	KYTC YEAR	AMOUNT
JEFFERSON	1990	Parent No.:		0.000	HENRY INTERCHANGE AT I-265 TO	L	R 2004	KITO TEAK	\$7,500,000
	1996	05 - 367.00			CRESTWOOD BYPASS. (98CCR)		J 2004		\$3,000,000
					Milepoints: From: To:	STP (\$5,000,000
					Milepoints: From: To:		2007	Total	
					Scope: NEW ROUTE(O)			TULAI	\$15,500,000
OLDHAM	1996	05 _ 367.01	-	5.000	CONSTRUCT NEW ROUTE FR OLD	FUNDING PHA	SE GA YEAR	KYTC YEAR	AMOUNT
JEFFERSON		Parent No.:			HENRY INTERCHANGE AT I-265 TO	STP (-	\$10,000,000
	1996	05 - 367.00			CRESTWOOD BYPASS. (ADDITIONAL FUNDING FOR C		2000	Total	
					PHASE)			TULAI	\$10,000,000
					Milepoints: From: To:				
					Milepoints: From: To:				
					Scope: PREFINANCD CONVRSN(O)				
OLDHAM	1998	05 _ 5005.00	KY-1793	.350	CORRECT ROCKFALL HAZARD @	FUNDING PHA	SE GA YEAR	KYTC YEAR	AMOUNT
	1330	Parent No.:			MP 1.8 TO MP 2.15	SP F			\$200,000
	1998	05 _ 5005.00			Milepoints: From: 1.8 To: 2.15		. 2000	Total	
					Scope: ROCKFALL MITIGTN(P)			Total	\$200,000
	4000	00 050 00	KY-22	1.800	WIDEN KY22 BETWEEN OWENTON	FUNDING PHA			
OWEN	1996	06 _ 356.00	111-22	1.600	AND PROPOSED NEW OWEN			KYTC YEAR	AMOUNT
	1996	Parent No.: 06 - 356.00			COUNTY HIGH SCHOOL. (98CCR)	SP (2002		\$4,000,000
					Milepoints: From: 9.351 To: 11.184			Total	\$4,000,000
					Scope: MAJOR WIDENING(O)				
OWEN	2000	06 _ 2008.00	US-127	7,700	REPAIR AND DIAMOND GRIND US-	FUNDING PHA	SE GA VEAD	KYTC YEAR	AMOUNT
/ ¥ ¥ L I N	2000	06 _ 2008.00 Parent No.:			127 FROM MP 16.96, .274MI N OF	L		ALLO LEAN	
	2000	06 _ 2008.00			ROLAND AVE TO MP 24.687, KY-35	SP (2004	Tatal	\$1,200,000
2000					Milepoints: From: 16.96 To: 24.687			Total	\$1,200,000
					Scope: PAVEMENT REHAB-PRI(P)				
OWSLEY	2000	10 _ 131.00	KY-28	.200	CONSTRUCT A LEFT TURN LANE	FUNDING PHA	SE GA YEAR	KYTC YEAR	AMOUNT
		Parent No.:			ON KY-28 BY THE OWSLEY	SP (2004	\$300,000
	2000	10 _ 131.00			COUNTY HIGH SCHOOL AND ELEMENTARY SCHOOL.		2000	Total	
					Milepoints: From: 0 To: .2				\$300,000
					Scope: SAFETY(P)				
			1414 6 6					10	
OWSLEY	2000	10 _ 1067.00	KY-30	.100	REPLACE BRIDGE & APPROACHES AT LITTLE STURGEON CREEK 0.1MI	FUNDING PHA		KYTC YEAR	AMOUNT
	2000	Parent No.: 10 _ 1067.00			W KY-846 (B14).		R 2003		\$25,000
	2000				Milepoints: From: 3.365 To: 3.465		J 2003		\$25,000
					Scope: BRIDGE REPLACEMENT(P)	BRO (2004		\$190,000
								Total	\$240,000
OWSLEY	1000	10 5002.00	KY-847	.300	EMBANKMENT FAILURE @ MP 0.8	FUNDING PHA	SE GA VEAD	KYTC VEAR	AMOUNT
JVVOLE I	1998	10 _ 5003.00 Parent No.:	11-0-1	.500	TO 1.1	L		NITO TEAK	
	1998	10 - 5003.00			Milepoints: From: .8 To: 1.1	SP (2003		\$350,000
					Scope: LANDSLIDE REPAIR(P)			Total	\$350,000
			KV 00				05 04 1575	10/70 1/715	
OWSLEY	1998	10 _ 5004.00	KY-28	.530	CORRECT ROCKFALL HAZARD @ MP 2.6 TO 3.13 & EMBANKMENT	FUNDING PHA		KYTC YEAR	AMOUNT
	1998	Parent No.: 10 _ 5004.00			FAILURE @ MP 2.7 TO 2.75	SP [2006		\$180,000
	1990	10 - 3004.00			Milepoints: From: 2.6 To: 3.13			Total	\$180,000
					Scope: ROCKFALL MITIGTN(P)				
			115.07	200					
PENDLETON	2000	06 _ 150.00	US-27	.200	FILL IN HOLE AT SOUTHWEST CORNER OF US27/KY22	FUNDING PHA		KYTC YEAR	AMOUNT
	2000	Parent No.: 06 _ 150.00			INTERSECTION.		R 2002		\$50,000
	_,				Milepoints: From: 10.286 To: 10.486	SP U			\$200,000
					Scope: SAFETY(P)	SP (2003		\$400,000
						L		Total	\$650,000

21 AUG 2002

Page: 95 21 AUG 2002

COUNTY	ITI	EM NO. & PARENT NO	ROUTE	LENGT	H DESCRIPTION	FUND-SCHEDULING INFORMATION	
PENDLETON CAMPBELL	2000 2000	06 _ 189.00 Parent No.: 06 _ 189.00	US-27	13.800	OF US-27 FROM THE LICKING RIVER BRIDGE @ FALMOUTH TO KY-154 IN CAMPBELL COUNTY. (02CCR)	FUNDING PHASE GA YEAR KYTC YEAR STP D 2005 Total	AMOUNT \$1,500,000 \$1,500,000
					Milepoints: From: 8.181 To: 19.422 Milepoints: From: 0 To: 2.586 Scope: PE & ENVIRONMENTAL(O)		
PENDLETON	1996 1996	06 _ 1042.00 Parent No.: 06 _ 1042.00	CR-1117	.587	BROWNING-MCKINNEYSBURG ROAD; BRIDGE AND APPROACHES AT LICKING RIVER (C23) (98CCR) Milepoints: From: To: Scope: BRIDGE REPLACEMENT(P)	FUNDING PHASE GA YEAR KYTC YEAR BRZ C 2002 Total	AMOUNT \$2,750,000 \$2,750,000
PENDLETON	2000 2000	06 _ 1048.00 Parent No.: 06 _ 1048.00	KY-22	.100	REPLACE BRIDGE & APPROACHES AT SOUTH FORK LICKING RIVER 1.0MI E US-27 (B07). Milepoints: From: 11.35 To: 11.45 Scope: BRIDGE REPLACEMENT(P)	FUNDING PHASE GA YEAR KYTC YEAR BRO D 2003 BRO R 2005 BRO U 2005 BRO C 2007 Total	AMOUNT \$750,000 \$500,000 \$300,000 \$8,000,000 \$9,550,000
PERRY	1996 1996	10 _ 114.00 Parent No.: 10 _ 114.00	KY-7	2.500	RECONSTRUCT FROM JEFF TO VIPER Milepoints: From: 0 To: 2.494 Scope: MAJOR WIDENING(O)	FUNDING PHASE GA YEAR KYTC YEAR STP C 2004 Total	AMOUNT \$10,000,000 \$10,000,000
PERRY	1998 1996	10 _ 114.02 Parent No.: 10 _ 114.00	KY-7	2.500	RECONSTRUCT FROM JEFF TO VIPER (ADDITIONAL FUNDING FOR C PHASE) Milepoints: From: 0 To: 2.494 Scope: PREFINANCD CONVRSN(O)	FUNDING PHASE GA YEAR KYTC YEAR STP C 2005 Total	AMOUNT \$11,000,000 \$11,000,000
PERRY	2000 1996	10 _ 114.03 Parent No.: 10 _ 114.00	KY-7	2.500	RECONSTRUCT FROM JEFF TO VIPER (ADDITIONAL FUNDING FOR C PHASE) Milepoints: From: 0 To: 2.494 Scope: PREFINANCD CONVRSN(O)	FUNDING PHASE GA YEAR KYTC YEAR STP C 2006 Total	AMOUNT \$12,000,000 \$12,000,000
PERRY	1998 1998	10 . 122.00 Parent No.: 10 . 122.00	DB-9006	.400	RECONSTRUCT INTERCHANGE @ KY-451 (EXIT 56) ON THE DANIEL BOONE PARKWAY. Milepoints: From: 56.2 To: 56.6 Scope: RECONSTRUCTION(O)	FUNDING PHASE GA YEAR KYTC YEAR SP D 2003 2004 Total	AMOUNT \$500,000 \$500,000
PERRY	1996 1996	10 _ 1021.00 Parent No.: 10 _ 1021.00	-	.100	LYTTLE BLVD EXTENSION BR & APPRS OVER MEMORIAL DRIVE (KY15X) .5 E OF BROADWAY Milepoints: From: To: Scope: BRIDGE REPLACEMENT(P)	FUNDING PHASEGA YEARKYTC YEARBRZR20022005BRZU20022005BRZC20042006Total	AMOUNT \$696,000 \$250,000 \$650,000 \$1,596,000
PERRY	1996 1996	10 - 1035.00 Parent No.: 10 - 1035.00	KY-476	.100	HAZARD-DARFORK-DWARF BR & APPRS AT LOTTS CREEK .1 E OF KY 1440 Milepoints: From: 2.068 To: 2.168 Scope: BRIDGE REPLACEMENT(P)	FUNDING PHASE GA YEAR KYTC YEAR BRO C 2002 2003 Total	AMOUNT \$700,000 \$700,000
PERRY	2000 2000	10 - 1060.00 Parent No.: 10 - 1060.00	KY-451	.100	REPLACE BRIDGE & APPROACHES AT N FORK KENTUCKY RIVER IN HAZARD (B79). Milepoints: From: 3.5 To: 3.6 Scope: BRIDGE REPLACEMENT(P)	FUNDING PHASE GA YEAR KYTC YEAR BRO R 2003 BRO U 2003 BRO C 2004	AMOUNT \$750,000 \$300,000 \$1,050,000 \$2,100,000

Page: 96 21 AUG 2002

COUNTY	ITI	EM NO. & PARENT NO	ROUTE	LENGT	H DESCRIPTION	FUND-SCH	EDULING IN	FORMATION	
PERRY	2000	10 _ 1064.00	-	.100	REPLACE BRIDGE & APPROACHES	FUNDING PHASE	GA YEAR	KYTC YEAR	AMOUNT
		Parent No.:			AT WILLARD CREEK 50' W KY-2021 (C50).	BRZ R	2003		\$100,000
	2000	10 _ 1064.00				BRZ U	2003		\$25,000
					Milepoints: From: To: Scope: BRIDGE REPLACEMENT(P)	BRZ C	2004		\$140,000
					Scope. BRIDGE REFLACEMENT(F)			Total	\$265,000
PERRY	2000	10 _ 1071.00	KY-2448	.100	REPLACE BRIDGE & APPROACHES	FUNDING PHASE	GA YEAR	KYTC YEAR	AMOUNT
		Parent No.:			AT NORTH FORK KENTUCKY RIVER	BRX D	2004	-	\$75,000
	2000	10 _ 1071.00			@ WOODLAND PARK, 0.5 MILE SOUTH OF JUNCTION KY-451 (B78).	BRX R	2004		\$75,000
						BRX U	2005		\$50,000
					Milepoints: From: 0 To: .1 Scope: BRIDGE REPLACEMENT(P)	BRX C	2005		\$275,000
					Scope. BRIDGE REFLACEMENT(F)			Total	
								TOLAI	\$475,000
PERRY	2002	10 _ 1077.00	CS-1022	.100	REPLACE BRIDGE OVER LOTTS	FUNDING PHASE	GA YEAR	KYTC YEAR	AMOUNT
		Parent No.:			CREEK (C01) SW JCT. KY-1088. (SR=17.5)	BRZ D	2005		\$175,000
	2002	10 - 1077.00			. ,	BRZ R	2007		\$200,000
					Milepoints: From: To: Scope: BRIDGE REPLACEMENT(P)	BRZ U	2007		\$175,000
					Scope: DRIDGE REPLACEMENT(P)	BRZ C	2008		\$600,000
								Total	\$1,150,000
EDDV	4000	40 5000.00	KY-476	.100	EMBANKMENT FAILURE & RIGHT	FUNDING PHASE		KYTC YEAR	AMOUNT
PERRY	1998	10 _ 5000.00 Parent No.:	410	.100	OF WAY @ MP 10.5 TO 10.6		-	ALLO TEAK	
	1998	10 - 5000.00			Milepoints: From: 10.5 To: 10.6	SP C	2002	-	\$964,026
					Scope: LANDSLIDE REPAIR(P)			Total	\$964,026
PERRY	1998	10 _ 5005.00	KY-7	.200	CORRECT ROCKFALL HAZARD @	FUNDING PHASE	GA YEAR	KYTC YEAR	AMOUNT
		Parent No.:			MP 8.3 TO 8.5	SP C	2004		\$2,300,000
	1998	10 _ 5005.00			Milepoints: From: 8.3 To: 8.5			Total	
					Scope: ROCKFALL MITIGTN(P)			TOLAI	\$2,300,000
PERRY	1998	10 _ 5006.00	KY-80	.400	CORRECT ROCKFALL HAZARD @	FUNDING PHASE	GA YEAR	KYTC YEAR	AMOUNT
		Parent No.:			MP 12.2 TO 12.6 EB	SP D	2006		\$210,000
	1998	10 _ 5006.00			Milepoints: From: 12.2 To: 12.6			Total	\$210,000
					Scope: ROCKFALL MITIGTN(P)				\$210,000
PIKE	2002	12 _ 66.10	I-66	4.000	I-66 TRANSAMERICA CORRIDOR;	FUNDING PHASE	GA YEAR	KYTC YEAR	AMOUNT
		Parent No.:			FROM US-23 NEAR PIKEVILLE, NE TO PROPOSED I-73 IN WEST	KYD D	2002		\$3,125,000
	2000	12 _ 66.00			VIRGINIA. (02KYD)			Total	\$3,125,000
					Milepoints: From: To:				\$0,120,000
					Scope: NEW ROUTE(O)				
PIKE	1996	12 _ 131.01	US-23	5.100	CONGESTION RELIEF PROJECT FR	FUNDING PHASE	GA YEAR	KYTC YEAR	AMOUNT
		Parent No.:			KY-1384 TO KY-2061 N OF PIKEVILLE		2005		\$800,000
	1996	12 _ 131.01			(PHASE-II DESIGN)	NH R	2003		\$5,000,000
					Milepoints: From: 24.344 To: 29.464	NH U	2007		\$3,000,000
					Scope: MAJOR WIDENING(O)			Total	
									\$8,800,000
PIKE	1998	12 _ 263.05	US-460	.100	PIKEVILLE TO VA. STATE LINE; US 460/US23 INTERCHANGE (D, R & U	FUNDING PHASE	GA YEAR	KYTC YEAR	AMOUNT
	4000	Parent No.:			INCLUDED IN SECTION 1-ITEM NO.	APD C	2006		\$5,000,000
	1998	12 _ 263.10			263.10)			Total	\$5,000,000
					Milepoints: From: To:				
					Scope: I-CHANGE RECONST(O)				
PIKE	1998	12 _ 263.15	US-460	.900	PIKEVILLE TO VA. STATE LINE; RELOCATE US460/KY80 FROM	FUNDING PHASE		KYTC YEAR	AMOUNT
	1000	Parent No.:			STAGGER FORK TO GREASY	APD C	2002		\$5,800,000
	1996	12 - 263.20			CREEK (SECTION 2)(PRIORITY 2			Total	\$5,800,000
					FOR CONSTRUCTION SEQUENCE) GRADE & DRAIN ONLY				
					Milepoints: From: To:				
						I			

Page: 97 21 AUG 2002

COUNTY	п	EM NO. & PARENT NO	ROUTE	LENGT	H DESCRIPTION	FUND-SCHEDULING INFORMATION
ЧКЕ	2000 1998	12 _ 263.16 Parent No.: 12 _ 263.15	US-460	.900	PIKEVILLE TO VA. STATE LINE; SECTION A2: RELOCATE US 460/KY80 FROM STAGGER FORK TO GREASY CREEK (ADDITIONAL FUNDING FOR C PHASE)	FUNDING PHASE GA YEAR KYTC YEAR AMOUNT APD C 2003 \$6,000,000 Total \$6,000,000
					Milepoints: From: To: Scope: PREFINANCD CONVRSN(O)	
PIKE	2002 1998	12 _ 263.17 Parent No.: 12 _ 263.15	US-460	.900	PIKEVILLE TO VA. STATE LINE; RELOCATE US460/KY80 FROM STAGGER FORK TO GREASY CREEK (SECTION 2)(ADDITIONAL FUNDING FOR C PHASE)	FUNDING PHASE GA YEAR KYTC YEAR AMOUNT APD C 2004 \$10,000,000 Total \$10,000,000
					Milepoints: From: To: Scope: PREFINANCD CONVRSN(O)	
PIKE	2002 2000	12 _ 263.18 Parent No.: 12 _ 263.19	US-460	3.400	PIKEVILLE TO VA. STATE LINE; US 460/KY80 FROM US23 @ YEAGER TO GREASY CREEK. (SURFACING FOR SECTIONS 1 & 2)	FUNDING PHASE GA YEAR KYTC YEAR AMOUNT APD C 2004 \$5,000,000 Total \$5,000,000
					Milepoints: From: To: Scope: SURFACE(O)	
ΊΚΕ	2000 1998	12 - 263.19 Parent No.: 12 - 263.10	US-460	3.400	PIKEVILLE TO VA. STATE LINE; US 460/KY80 FROM US23 @ YEAGER TO GREASY CREEK. (ADDITIONAL FUNDING FOR C PHASE) Milepoints: From: To: Scope: PREFINANCD CONVRSN(O)	FUNDING PHASE GA YEAR KYTC YEAR AMOUNT APD C 2005 \$13,000,000 Total \$13,000,000
IKE	2000 1996	12 _ 263.31 Parent No.: 12 _ 263.20	US-460	1.300	PIKEVILLE TO VA. STATE LINE; US460/KY80 FROM GREASY CREEK TO SNAKE BRANCH. (SECTION 3) GRADE & DRAIN ONLY Milepoints: From: To:	FUNDING PHASE GA YEAR KYTC YEAR AMOUNT APD U 2002 \$1,000,000 APD C 2003 \$10,680,000 Total \$11,680,000 \$11,680,000
IKE	2000 2000	12 _ 263.32 Parent No.: 12 _ 263.31	US-460	1.300	Scope: RELOCATION(O) PIKEVILLE TO VA. STATE LINE; US460/KY80 FROM GREASY CREEK TO SNAKE BRANCH (SECTION 3) (ADDITIONAL FUNDING FOR C PHASE).	FUNDING PHASE GA YEAR KYTC YEAR AMOUNT APD C 2004 \$10,680,000 Total \$10,680,000
					Milepoints: From: To: Scope: PREFINANCD CONVRSN(O)	
IKE	2002 2000	12 _ 263.33 Parent No.: 12 _ 263.31	US-460	1.300	PIKEVILLE TO VA. STATE LINE; US460/KY80 FROM GREASY CREEK TO SNAKE BRANCH. (SECTION 3) (ADDITIONAL FUNDING FOR C PHASE)	FUNDING PHASE GA YEAR KYTC YEAR AMOUNT APD C 2005 \$5,340,000 Total \$5,340,000
					Milepoints: From: To: Scope: PREFINANCD CONVRSN(O)	
PIKE	2000 1996	12 _ 263.41 Parent No.: 12 _ 263.20	US-460	2.200	PIKEVILLE TO VA. STATE LINE; US460/KY80 FROM SNAKE BRANCH THROUGH WOLFPIT BRANCH (SECTION 4) GRADE, DRAIN & INC. SRF.	FUNDING PHASE GA YEAR KYTC YEAR AMOUNT APD U 2004 \$1,000,000 Total \$1,000,000
					Milepoints: From: To: Scope: RELOCATION(O)	
ЧКЕ	2000 1996	12 _ 263.50 Parent No.: 12 _ 263.20	US-460	1.930	PIKEVILLE TO VA. STATE LINE; US460/KY80 FROM WOLFPIT BRANCH OVER KY-195 TO LAUREL BRANCH (SECTION 5) GRADE, DRAIN & INC. SRF.	FUNDING PHASE GA YEAR KYTC YEAR AMOUNT APD U 2004 \$2,000,000 Total \$2,000,000
					Milepoints: From: To: Scope: RELOCATION(O)	

Page: 98 21 AUG 2002

COUNTY	п	EM NO. & PARENT NO	ROUTE	LENGT	H DESCRIPTION	FUND-SCH	EDULING IN	FORMATION	
РІКЕ	2000 1996	12 _ 263.60 Parent No.: 12 _ 263.20	US-460	3.000	PIKEVILLE TO VA. STATE LINE; US460/KY80 FROM LAUREL BRANCH OVER POND CREEK TO KY-80 AT BEAVER CREEK (D, R & U FOR SECTION 6). Milepoints: From: To: Scope: RELOCATION(O)	FUNDING PHASE	GA YEAR 2006	KYTC YEAR Total	AMOUNT \$1,000,000 \$1,000,000
ΊΚΕ	2000 1998	12 _ 263.70 Parent No.: 12 _ 263.22	US-460	1.600	PIKEVILLE TO VA. STATE LINE; US460/KY80 FROM KY-80 AT BEAVER CREEK TO RIGHT FORK OF BEAVER CREEK (R & U FOR SECTION 7) Milepoints: From: To:	FUNDING PHASE	GA YEAR 2003	KYTC YEAR Total	AMOUNT \$2,600,000 \$2,600,000
IKE	2000 2000	12 _ 263.71 Parent No.: 12 _ 263.70	US-460		Scope: RELOCATION(O) PIKEVILLE TO VA. STATE LINE; CONSTRUCT NEW BRIDGE AND APPROACHES OVER RUSSELL FORK FROM KY-80 AT THE KY-1373 INTERSECTION TO JOHN MOORE BRANCH ROAD. (2000BOP) Milepoints: From: To:	FUNDING PHASE	GA YEAR	KYTC YEAR Total	AMOUNT \$4,000,000 \$4,000,000
IKE	2000 2000	12 _ 263.72 Parent No.: 12 _ 263.70	US-460	.600	Scope: NEW ROUTE(O) PIKEVILLE TO VA. STATE LINE; US460/KY80 FROM KY-80 AT BEAVER CREEK TO EAST OF BEAVER CREEK (SECTION 7A) GRADE, DRAIN & INC. SRF. (2000BOP) Milepoints: From: To:	FUNDING PHASE APD C	GA YEAR 2006	KYTC YEAR Total	AMOUNT \$10,000,000 \$10,000,000
IKE	2002 2000	12 - 263.73 Parent No.: 12 - 263.72	US-460	.600	Scope: RELOCATION(O) PIKEVILLE TO VA. STATE LINE; US460/KY80 FROM KY-80 AT BEAVER CREEK TO EAST OF BEAVER CREEK (SECTION 7A). (ADDITIONAL FUNDING FOR C PHASE) Milepoints: From: To:	FUNDING PHASE	GA YEAR	KYTC YEAR	AMOUNT \$20,000,000 \$20,000,000
IKE	2002 2000	12 _ 263.74 Parent No.: 12 _ 263.72	US-460	.600	Scope: PREFINANCD CONVRSN(O) PIKEVILLE TO VA. STATE LINE; US460/KY80 FROM KY-80 AT BEAVER CREEK TO EAST OF BEAVER CREEK (SECTION 7A). (ADDITIONAL FUNDING FOR C PHASE)	FUNDING PHASE	GA YEAR	KYTC YEAR Total	AMOUNT \$10,000,000 \$10,000,000
KE	2000 2000	12 _ 263.75 Parent No.: 12 _ 263.70	US-460	1.000	Milepoints: From: To: Scope: PREFINANCD CONVRSN(O) PIKEVILLE TO VA. STATE LINE; US460/KY80 FROM EAST OF BEAVER CREEK TO RIGHT FORK OF BEAVER CREEK (SECTION 7B) GRADE, DRAIN & INC. SRF. (2000BOP)	FUNDING PHASE	GA YEAR	KYTC YEAR Total	AMOUNT \$10,000,000 \$10,000,000
IKE	2002 2000	12 - 263.76 Parent No.: 12 - 263.75	US-460	1.000	Milepoints: From: To: Scope: RELOCATION(O) PIKEVILLE TO VA. STATE LINE; US460/KY80 FROM EAST OF BEAVER CREEK TO RIGHT FORK OF BEAVER CREEK (SECTION 7B) (ADDITIONAL FUNDING FOR C PHASE)	FUNDING PHASE	GA YEAR	KYTC YEAR Total	AMOUNT \$14,000,000 \$14,000,000
					Milepoints: From: To: Scope: PREFINANCD CONVRSN(O)				

Page: 99 21 AUG 2002

COUNTY	ITEM NO. & F	PARENT NO	ROUTE	LENGT	H DESCRIPTION	FUND-SCHEDU	ULING INF	ORMATION	
РІКЕ	2002 12 . Parent N 2000 12 .	o.:	US-460	1.000	PIKEVILLE TO VA. STATE LINE; US460/KY80 FROM EAST OF BEAVER CREEK TO RIGHT FORK OF BEAVER CREEK (SECTION 7B) (ADDITIONAL FUNDING FOR C PHASE) Milepoints: From: To:	FUNDING PHASE G	2006	KYTC YEAR	AMOUNT \$10,000,000 \$10,000,000
PIKE	2000 12 - Parent N 1998 12 -	0.:	US-460	2.800	Scope: PREFINANCD CONVRSN(O) PIKEVILLE TO VA. STATE LINE; US460/KY80 FROM RIGHT FORK BEAVER CREEK TO VIRGINIA STATE LINE (R & U FOR SECTION 8) Milepoints: From: To: Scope: RELOCATION(O)	FUNDING PHASE G	2003	KYTC YEAR	AMOUNT \$1,500,000 \$1,500,000
PIKE	2000 12 - Parent N 2000 12 -	o.:	US-460	1.100	PIKEVILLE TO VA. STATE LINE; US460/KY80 FROM RIGHT FORK BEAVER CREEK TO WOLFPEN BRANCH (SECTION 8A) GRADE & DRAIN ONLY (2000BOP) Milepoints: From: To: Scope: RELOCATION(O)	FUNDING PHASE G	2005	KYTC YEAR	AMOUNT \$10,000,000 \$10,000,000
PIKE	2002 12 - Parent N 2000 12 -	o.:	US-460	1.100	PIKEVILLE TO VA. STATE LINE; US460/KY80 FROM RIGHT FORK BEAVER CREEK TO WOLFPEN BRANCH (SECTION 8A) (ADDITIONAL FUNDING FOR C PHASE) Milepoints: From: To:	FUNDING PHASE G	2006	KYTC YEAR	AMOUNT \$10,000,000 \$10,000,000
PIKE	2002 12 _ Parent N 2000 12 _	0.:	US-460	1.100	Scope: PREFINANCD CONVRSN(O) PIKEVILLE TO VA. STATE LINE; US460/KY80 FROM RIGHT FORK BEAVER CREEK TO WOLFPEN BRANCH (SECTION 8A) (ADDITIONAL FUNDING FOR C PHASE) Milepoints: From: To: Scope: PREFINANCD CONVRSN(O)	FUNDING PHASE G	2007	KYTC YEAR	AMOUNT \$8,000,000 \$8,000,000
PIKE	2000 12 - Parent N 2000 12 -	0.:	US-460	1.700	PIKEVILLE TO VA. STATE LINE; US460/KY80 FROM WOLFPEN BRANCH TO VIRGINIA STATE LINE (SECTION 8B) GRADE, DRAIN & INC. SRF. (2000BOP) Milepoints: From: To: Scope: RELOCATION(O)	FUNDING PHASE G, APD C	2006	KYTC YEAR	AMOUNT \$10,000,000 \$10,000,000
PIKE	2002 12 - Parent N 2000 12 -	o.:	US-460	1.700	PIKEVILLE TO VA. STATE LINE; US460/KY80 FROM WOLFPEN BRANCH TO VIRGINIA STATE LINE (SECTION 8B). (ADDITIONAL FUNDING FOR C PHASE) Milepoints: From: To: Scope: PREFINANCD CONVRSN(O)	FUNDING PHASE G	2007	KYTC YEAR	AMOUNT \$20,000,000 \$20,000,000
PIKE	2002 12 - Parent N 2000 12 -	0.:	US-460	1.700	PIKEVILLE TO VA. STATE LINE; US460/KY80 FROM WOLFPEN BRANCH TO VIRGINIA STATE LINE (SECTION 8B). (ADDITIONAL FUNDING FOR C PHASE) Milepoints: From: To: Scope: PREFINANCD CONVRSN(O)	FUNDING PHASE G	2008	KYTC YEAR	AMOUNT \$12,500,000 \$12,500,000
PIKE	1998 12 - Parent N 1998 12 -	o.:	US-460	.500	PIKEVILLE TO VA. STATE LINE; US460/KY80 IN VIRGINIA FROM VIRGINIA STATE LINE TO BREAKS INTERSTATE PARK (R & U FOR SECTION 9V) Milepoints: From: To: Scope: RELOCATION(O)	FUNDING PHASE G, APD R APD U	2002 2003	KYTC YEAR	AMOUNT \$1,500,000 \$500,000 \$2,000,000

Page: 100 21 AUG 2002

COUNTY	ITEM	NO. & PARENT NO	ROUTE	LENGT	H DESCRIPTION	FUND-SO	CHEDULING II	NFORMATION	
PIKE	2000 1	2 _ 276.00	-		CONSTRUCT BRIDGE AT POTTER	FUNDING PHA	SE GA YEAR	KYTC YEAR	AMOUNT
		arent No.:			FLATS NEAR ELKHORN CITY	SP D	2004		\$250,000
	2000 1	2 - 276.00			Milepoints: From: To:	SP R			\$100,000
					Scope: NEW ROUTE(O)	SP U	2006		\$50,000
								Total	\$400,000
ИКЕ	1998 1	2 _ 281.00	KY-194	.700	CURVE REVISION AND PASSING	FUNDING PHA	SE GA YEAR	KYTC YEAR	AMOUNT
		arent No.:			LANES ON KY-194 NEAR DESKINS	SP D			\$200,000
	1998 1	2 _ 281.00			BRANCH	SP R			\$640,000
					Milepoints: From: 20.8 To: 21.5	SP U			\$200,000
					Scope: SAFETY(P)			Total	\$1,040,000
IKE	1996 1	2 _ 298.00	KY-199	5.100	FR GRANT'S BRANCH IN MCVEIGH	FUNDING PHA	SE GA YEAR	KYTC YEAR	AMOUNT
		arent No.:			TO US-119 IN HUDDY (SPOT				
		2 - 298.00			IMPROVEMENTS)	SP R SP U			\$2,500,000 \$750,000
					Milepoints: From: 6.335 To: 11.484	SP C			\$10,000,000
					Scope: RECONSTRUCTION(O)			Total	\$13,250,000
PIKE		2 _ 304.02	KY-2061	1.500	RECONSTRUCTION OF KY 2061 FROM THE PIKE COUNTY AIRPORT	FUNDING PHA	SE GA YEAR	KYTC YEAR	AMOUNT
		arent No.:			ACCESS ROAD TO 0.3 MILE EAST	SP R			\$1,500,000
	2000 1	2 _ 304.02			OF THE CANEY FORK BRIDGE.	SP U			\$500,000
					Milepoints: From: 3.488 To: 5.368	SP C	2004		\$10,000,000
					Scope: RECONSTRUCTION(O)			Total	\$12,000,000
PIKE	1996 1	2 _ 308.40	US-119	1.700	PIKEVILLE-SOUTH WILLIAMSON,	FUNDING PHA	SE GA YEAR	KYTC YEAR	AMOUNT
	P	arent No.:			ZEBULON TO BENT MTN BENT MOUNTAIN (SECTION-4) (GRADE,	APD C	2003		\$10,000,000
	1996 1	2 - 308.40			DRAIN & SURFACE)			Total	\$10,000,000
					Milepoints: From: To:				••••••••
					Scope: RELOCATION(O)				
PIKE	2000 1	2 _ 308.41	US-119	1.700	PIKEVILLE-SOUTH WILLIAMSON,	FUNDING PHA	SE GA YEAR	KYTC YEAR	AMOUNT
	Р	arent No.:			ZEBULON TO BENT MTN BENT MOUNTAIN (SECTION-4)	APD C	2004		\$20,000,000
	1996 1	2 - 308.40			(ADDITIONAL FUNDING FOR C			Total	\$20,000,000
					PHASE)				,
					Milepoints: From: To:				
					Scope: PREFINANCD CONVRSN(O)				
PIKE		2 _ 308.42	US-119	1.700	PIKEVILLE-SOUTH WILLIAMSON, ZEBULON TO BENT MTN BENT	FUNDING PHA		KYTC YEAR	AMOUNT
		arent No.: 2 _ 308.41			MOUNTAIN (SECTION-4)	APD C	2005		\$10,000,000
	2000 1	∠ - JU0.41			(ADDITIONAL FUNDING FOR C PHASE)			Total	\$10,000,000
					Milepoints: From: To:				
					Scope: PREFINANCD CONVRSN(O)				
NKE	2000 1	2 _ 308.50	US-119	6.000	PIKEVILLE-SOUTH WILLIAMSON,	FUNDING PHA	SE GA YEAR	KYTC YEAR	AMOUNT
		arent No.:	-		ZEBULON TO BENT MOUNTAIN -	APD C			\$10,000,000
		2 - 308.01			SURFACING FOR BURNING FORK TO JOHNS CREEK (SECTIONS 1, 2 &		2003	Total	
					3).			ıolai	\$10,000,000
					Milepoints: From: To:				
					Scope: SURFACE(O)				
ЧКЕ	2002 1	2 _ 308.51	US-119	6.000	PIKEVILLE-SOUTH WILLIAMSON,	FUNDING PHA	SE GA YEAR	KYTC YEAR	AMOUNT
		arent No.:			ZEBULON TO BENT MOUNTAIN - SURFACING FOR BURNING FORK	APD C	2004		\$14,700,000
	2000 1	2 - 308.50			TO JOHNS CREEK (SECTIONS 1, 2 &			Total	\$14,700,000
					3). (ADDITIONAL FUNDING FOR C				ψι τ ,/00,000
					PHASE)				
					Milepoints: From: To:	1			

Page: 101 21 AUG 2002

COUNTY	ІТ	EM NO. & PARENT NO	ROUTE	LENGT	H DESCRIPTION	FUND-SCHEDULING I	NFORMATION	
PIKE	2000 1996	12 _ 901.00 Parent No.: 99 _ 206.10	KY-319	.100	RECONSTRUCT CURVE AND PROVIDE IMPROVED DRAINAGE ALONG KY319 AND NARROWS BRANCH AT HARDY. (2000BOP)	FUNDING PHASE GA YEAR HES R 2002 HES U 2002	KYTC YEAR	AMOUNT \$300,000 \$100,000
					Milepoints: From: 4.7 To: 4.8 Scope: SAFETY-HAZARD ELIM(P)	HES C 2003	Total	\$300,000 \$700,000
РІКЕ	2000 2000	12 _ 1008.00 Parent No.: 12 _ 1008.00	KY-197	.100	REPLACE BRIDGE & APPROACHES AT SYCAMORE CREEK 3.3MI W KY- 195 (B61). Milepoints: From: 6.724 To: 6.824	FUNDING PHASE GA YEAR BRO R 2003 BRO U 2003 BRO C 2004	KYTC YEAR	AMOUNT \$100,000 \$200,000 \$400,000
					Scope: BRIDGE REPLACEMENT(P)		Total	\$700,000
РІКЕ	2000 2000	12 _ 1009.00 Parent No.: 12 _ 1009.00	KY-2552	.100	REPLACE BRIDGE & APPROACHES AT SHELBY CREEK 0.05MI E KY-122 (B79). Milepoints: From: .003 To: .103 Scope: BRIDGE REPLACEMENT(P)	FUNDING PHASE GA YEAR BRX R 2003 BRX U 2003 BRX C 2004	KYTC YEAR Total	AMOUNT \$100,000 \$200,000 \$1,000,000 \$1,300,000
чкЕ	2000 2000	12 _ 1012.00 Parent No.: 12 _ 1012.00	CR-1369	.100	REPLACE BRIDGE & APPROACHES AT MOUNTAIN BRANCH OVER ELKHORN CREEK @ KY-197 (C137). Milepoints: From: To: Scope: BRIDGE REPLACEMENT(P)	FUNDING PHASE GA YEAR BRZ R 2002 BRZ U 2002 BRZ C 2003	KYTC YEAR	AMOUNT \$50,000 \$50,000 \$500,000 \$600,000
ЫКЕ	1996 1996	12 _ 1042.00 Parent No.: 12 _ 1042.00	KY-2061	.100	BR & APPRS AT COWPEN CREEK .75 NE OF US-23 Milepoints: From: .756 To: .856 Scope: BRIDGE REPLACEMENT(P)	FUNDING PHASE GA YEAR BRX C 2002	KYTC YEAR	AMOUNT \$425,000 \$425,000
PIKE	1996 1996	12 _ 1043.00 Parent No.: 12 _ 1043.00	KY-3419	.100	SMITH FORK BR & APPRS AT SMITHS FORK .25 SE OF KY-632 Milepoints: From: 4.638 To: 4.738 Scope: BRIDGE REPLACEMENT(P)	FUNDING PHASE GA YEAR BRX C 2002	KYTC YEAR Total	AMOUNT \$456,000 \$456,000
PIKE	1996 1996	12 _ 1051.00 Parent No.: 12 _ 1051.00	CR-5116	.100	RIVER BRANCH ROAD BR & APPRS AT JOHN'S CREEK .1 W OF KY-194 Milepoints: From: To: Scope: BRIDGE REPLACEMENT(P)	FUNDING PHASE GA YEAR BRZ C 2002	KYTC YEAR	AMOUNT \$600,000 \$600,000
чке	1996 1996	12 _ 1062.00 Parent No.: 12 _ 1062.00	KY-199	.100	HUDDY-MCVEIGH; BRIDGE AND APPROACHES OVER POND CREEK 1.4 SW OF JCT. KY-1056 (B35) Milepoints: From: 6.954 To: 7.054 Scope: BRIDGE REPLACEMENT(P)	FUNDING PHASE GA YEAR BRX C 2002	KYTC YEAR Total	AMOUNT \$682,000 \$682,000
чке	2000 2000	12 _ 1064.00 Parent No.: 12 _ 1064.00	CR-1224	.100	REPLACE BRIDGE & APPROACHES AT PETER CREEK 0.1MI W KY-194 (C29). Milepoints: From: To: Scope: BRIDGE REPLACEMENT(P)	FUNDING PHASE GA YEAR BRZ R 2003 BRZ U 2003 BRZ C 2004	KYTC YEAR Total	AMOUNT \$75,000 \$50,000 \$275,000 \$400,000
РІКЕ	2000 2000	12 _ 1065.00 Parent No.: 12 _ 1065.00	CR-1381	.100	REPLACE BRIDGE & APPROACHES AT MARROW BONE CREEK 0.25MI SW KY-195 (C47). Milepoints: From: To: Scope: BRIDGE REPLACEMENT(P)	FUNDING PHASE GA YEAR BRZ R 2003 BRZ U 2003 BRZ C 2004	KYTC YEAR	AMOUNT \$75,000 \$75,000 \$350,000 \$500,000

Page: 102 21 AUG 2002

COUNTY	IT	EM NO. & PARENT NO	ROUTE	LENGT	H DESCRIPTION	FUND-SCHI	EDULING IN	FORMATION			
PIKE	2000	12 _ 1066.00	CR-1221	.100	REPLACE BRIDGE & APPROACHES	FUNDING PHASE	GA YEAR	KYTC YEAR	AMOUNT		
		Parent No .:			AT BLACKBERRY CREEK @ KY-	BRZ R	2004		\$125,000		
	2000	12 - 1066.00			1056 (C145).	BRZ U	2004		\$200,000		
					Milepoints: From: To:	BRZ C	2006		\$400,000		
					Scope: BRIDGE REPLACEMENT(P)			Total	\$725,000		
ЧКЕ	2002	12 _ 1070.00	KY-80	.100	REPLACE BRIDGE OVER CSX RR &	FUNDING PHASE	GA YEAR	KYTC YEAR	AMOUNT		
	2002	Parent No.:			RUSSELL FORK (B137) 0.4MI S OF	BRO D	2003		\$750.000		
	2002	12 _ 1070.00			JCT. KY-197. (SR=23.3)	BRO R	2005		\$1,000,000		
					Milepoints: From: 3.603 To: 3.703	BRO U	2005		\$1,000,000		
					Scope: BRIDGE REPLACEMENT(P)	BRO C	2008		\$6,000,000		
								Total	\$8,750,000		
PIKE	1998	12 _ 5005.00	US-23	1.000	CORRECT ROCKFALL HAZARD @	FUNDING PHASE	GA YEAR	KYTC YEAR	AMOUNT		
	1550	Parent No.:			MP 21.87 TO 22.87.	SP R	2002		\$80,000		
	1998	12 - 5005.00			Milepoints: From: 21.87 To: 22.87	SP C	2002		\$3,500,000		
					Scope: ROCKFALL MITIGTN(P)		2000	Total			
								ιυιαι	\$3,580,000		
PIKE	2000	12 _ 8000.00	KY-319		BRIDGE REPLACEMENT OF THE HARDY BRIDGE AT THE	FUNDING PHASE	GA YEAR	KYTC YEAR	AMOUNT		
		Parent No.:			INTERSECTION OF OLD US-119 AND	SP R	2002		\$200,000		
	2000	12 _ 8000.00			KY-319 (00CCN)	SP U	2002		\$250,000		
					Milepoints: From: 6.566 To: 6.75	SP C	2003		\$850,000		
					Scope: BRIDGE REPLACEMENT(P)			Total	\$1,300,000		
ЧКЕ	2002	12 _ 8101.00	KY-3419	.100	REPLACEMENT OF THE KY-3419	FUNDING PHASE	GA YEAR	KYTC YEAR	AMOUNT		
20		Parent No .:			BRIDGE OVER SMITH FORK AT THE INTERSECTION OF KY-632.	BRX D	2003		\$100,000		
	2002	12 - 8101.00			(02CCN)	BRX R	2004		\$75,000		
					Milepoints: From: 4.638 To: 4.738	BRX U	2004		\$75,000		
					Scope: BRIDGE REPLACEMENT(P)	BRX C	2005		\$450,000		
								Total	\$700,000		
POWELL	2000	0 10 _ 118.10	KY-213	KY-213	KY-213	.240	SECTION 1; WIDEN TO 3-LANES FR	FUNDING PHASE	GA YEAR	KYTC YEAR	AMOUNT
		Parent No .:			POWELL CO INDUSTRIAL PARK TO 0.26KM S OF THE MOUNTAIN PKWY	STP C	2002		\$350,000		
	1996	10 _ 118.01			IN STANTON.			Total	\$350,000		
					Milepoints: From: 7.59 To: 7.83				4000,000		
					Scope: RECONSTRUCTION(O)						
POWELL	2000	10 _ 118.20	KY-213	.700	SECTION II; WIDEN TO 3-LANES FR	FUNDING PHASE	GA YEAR	KYTC YEAR	AMOUNT		
		Parent No.:			.26KM S OF THE MOUNTAIN PKWY TO BOONE STREET IN STANTON	STP C	2002	2004	\$2,000,000		
	1996	10 - 118.01			Milepoints: From: 7.83 To: 8.525			Total	\$2,000,000		
					Scope: RECONSTRUCTION(O)						
POWELL	1996	10 _ 1055.00	KY-1639	.100	SOUTH FORK-MOUNTAIN CHAPEL,	FUNDING PHASE	GA YEAR	KYTC YEAR	AMOUNT		
		Parent No .:			BR & APPRS AT SOUTH FORK OF RED RIVER 2.1 S OF KY-11 & KY-15	BRX C	2002		\$363,000		
	1996	10 _ 1055.00			Milepoints: From: 4.433 To: 4.533			Total	\$363,000		
					Scope: BRIDGE REPLACEMENT(P)				4000,000		
POWELL	2000	10 _ 1058.00	KY-613	.100	FH104; REPLACEMENT OF SHORT	FUNDING PHASE	GA YEAR	KYTC YEAR	AMOUNT		
		Parent No.:			CREEK BRIDGE (B59) @ MP 4.0 IN	FH R	2002		\$		
	2000	10 _ 1058.00			THE DANIEL BOONE NATIONAL FOREST.	FH U	2002	2003	ۍ \$50,000		
					Milepoints: From: 3.965 To: 4.065	FH C	2002	2003	\$100,000		
					Scope: BRIDGE REPLACEMENT(P)			Total	\$150,000		
									\$150,000		
OWELL	2000	10 - 1068.00	KY-11	.100	REPLACE BRIDGE & APPROACHES AT MIDDLE FORK RED RIVER 0.3MI	FUNDING PHASE	GA YEAR	KYTC YEAR	AMOUNT		
		Parent No.:			NW KY-77 (B38).	BRO R	2004		\$50,000		
	2000	10 _ 1068.00			Milepoints: From: 5.509 To: 5.609	BRO U	2004		\$25,000		
					Scope: BRIDGE REPLACEMENT(P)	BRO C	2005		\$350,000		
					. ,			Total	\$425,000		

Page: 103 21 AUG 2002

COUNTY	ITI	EM NO. & PARENT NO	ROUTE	LENGT	H DESCRIPTION	FUN	ID-SCHI	EDULING IN	FORMATION	
POWELL	2002	10 _ 1075.00	KY-11	.100	REPLACE BRIDGE OVER MIDDLE	FUNDING	PHASE	GA YEAR	KYTC YEAR	AMOUNT
		Parent No.:			FORK RED RIVER (B37) 0.3MI E OF JCT. KY-1639. (SR=29.5)	BRO	D	2003		\$150,000
	2002	10 - 1075.00			ι, ,	BRO	R	2005		\$250,000
					Milepoints: From: 7.028 To: 7.128 Scope: BRIDGE REPLACEMENT(P)	BRO	U	2006		\$200,000
					Scope: BRIDGE REPLACEMENT(P)	BRO	С	2007		\$900,000
									Total	\$1,500,000
			118.27	4 500			DUADE	0.0.1/5.0.5		
PULASKI	2000	08 _ 55.02	US-27	4.500	SOMERSET-LEXINGTON (SECTION 1); FROM KY-80 AT SOMERSET TO			GA YEAR	KYTC YEAR	AMOUNT
	1996	Parent No.: 08 - 55.01			THE NORWOOD ROAD (98KYD)	KYD	U	2002		\$1,475,000
	1000	00 - 00.01			(02KYD)	NH	С	2003		\$11,750,000
					Milepoints: From: 16.854 To: 21.326 Scope: MAJOR WIDENING(O)				Total	\$13,225,000
					,					
PULASKI	2000	08 _ 55.03	US-27	4.300	SOMERSET-LEXINGTON (SECTION 2); FROM THE NORWOOD ROAD TO		PHASE	GA YEAR	KYTC YEAR	AMOUNT
	4000	Parent No.:			KY-452 (98KYD)	HPP	R	2002		\$4,500,000
	1996	08 - 55.01			Milepoints: From: 21.326 To: 25.699	HPP	U	2002		\$2,900,000
					Scope: MAJOR WIDENING(O)	HPP	С	2003		\$14,100,000
									Total	\$21,500,000
PULASKI	2000	08 _ 55.04	US-27	4.000	SOMERSET-LEXINGTON (SECTION	FUNDING	PHASE	GA YEAR	KYTC YEAR	AMOUNT
		Parent No.:			3); FROM KY-452 N THROUGH KY- 70 INTERSECTION. (98KYD)	HPP	R	2003		\$4,900,000
	1996	08 - 55.01			TO INTERSECTION. (SORTD)	HPP	U	2003		\$3,500,000
					Milepoints: From: 25.699 To: 29.699	NH	С	2005		\$10,000,000
					Scope: MAJOR WIDENING(O)				Total	\$18,400,000
										÷,+00,000
PULASKI	2000	08 _ 55.05	US-27	4.500	SOMERSET-LEXINGTON (SECTION	FUNDING	PHASE	GA YEAR	KYTC YEAR	AMOUNT
		Parent No.:			1); FROM KY-80 AT SOMERSET TO THE NORWOOD ROAD.	KYD	С	2003		\$6,250,000
	2000	08 - 55.02			(SUPPLEMENTAL "KYD" FUNDING				Total	\$6,250,000
					FOR C PHASE) (02KYD)					\$0,200,000
					Milepoints: From: 16.854 To: 21.326 Scope: MAJOR WIDENING(O)					
PULASKI	2000	08 _ 55.06	US-27	4.000	SOMERSET-LEXINGTON (SECTION		PHASE	GA YEAR	KYTC YEAR	AMOUNT
	2000	Parent No.:			3); FROM KY-452 N THROUGH KY-	NH	C	2006		\$6,900,000
	2000	08 - 55.04			70 INTERSECTION. (98KYD) (ADDITIONAL 'NH' FUNDING FOR C		C	2000	Tatal	
					PHASE)				Total	\$6,900,000
					Milepoints: From: 25.699 To: 29.699					
					Scope: PREFINANCD CONVRSN(O)					
PULASKI	2000	08 _ 59.20	-	10.000	CONSTRUCT SOMERSET	FUNDING	PHASE	GA YEAR	KYTC YEAR	AMOUNT
		Parent No.:			NORTHERN BYPASS (I-66) FROM THE LOUIE B. NUNN PARKWAY	HPP	R	2003		\$8,500,000
	2000	08 _ 59.20			(CUMBERLAND PARKWAY) @	HPP	U	2003		\$3,000,000
					SOMERSET NORTH AND EAST TO KY-80 EAST OF SOMERSET.	KYD	С	2004		\$25,000,000
					(98KYDN) (01KYD)(02KYD)				Total	\$36,500,000
					Milepoints: From: To:					·
					Scope: NEW ROUTE(O)					
PULASKI	2002	08 _ 123.00	-		FEDERAL "TCSP" FUNDS	FUNDING	PHASE	GA YEAR	KYTC YEAR	AMOUNT
	2002	Parent No.:			DEDICATED TO SOMERSET	KYD	C	2002		\$2,500,000
	2002	08 - 123.00			DOWNTOWN REVITALIZATION. (02KYD)		U	2002	Total	
									Total	\$2,500,000
					Milepoints: From: To: Scope: TRANSP ENHANCEMENT(P)					
			KY-70	.100						
PULASKI	2000	08 _ 201.00	NT-7U	.100	YOSEMITE-EUBANK RD; RECONSTRUCT KY70 AT THE	L		GA YEAR	KYTC YEAR	AMOUNT
	1996	Parent No.: 99 - 86.03			CNO&TP RR AT EUBANK TO	SP	С	2003		\$2,100,000
	1000				REPLACE THE RR U-PASS WITH A BRIDGE OVER THE RR.				Total	\$2,100,000
					Milepoints: From: 2.375 To: 2.475					
					winopolitito. 11011.2.3/0 10.2.4/0					

Page: 104 21 AUG 2002

COUNTY	ITI	EM NO. & PARENT NO	ROUTE	LENGT	H DESCRIPTION	FUND-SCHE	EDULING IN	FORMATION	
PULASKI	1998 1996	08 _ 259.01 Parent No.: 08 _ 259.00		5.500	SOMERSET SW BYPASS US-27 S TO THE LOUIE B. NUNN PARKWAY (CUMBERLAND PARKWAY) W OF SOMERSET. (02KYD) Milepoints: From: To: Scope: NEW ROUTE(O)	FUNDING PHASE KYD R STP U STP C	GA YEAR 2003 2003 2004	KYTC YEAR Total	AMOUNT \$8,340,000 \$2,795,000 \$5,000,000 \$16,135,000
PULASKI	2000 1998	08 _ 259.02 Parent No.: 08 _ 259.01	-	5.500	SOMERSET SW BYPASS US-27 S TO THE LOUIE B. NUNN PARKWAY (CUMBERLAND PARKWAY) W OF SOMERSET (ADDITIONAL FUNDING FOR C PHASE) Milepoints: From: To: Scope: PREFINANCD CONVRSN(O)	FUNDING PHASE STP C	GA YEAR 2005	KYTC YEAR Total	AMOUNT \$5,000,000 \$5,000,000
PULASKI	2000 1998	08 _ 259.03 Parent No.: 08 _ 259.01	-	5.500	SOMERSET SW BYPASS US-27 S TO CUMBERLAND PARKWAY W OF SOMERSET (ADDITIONAL FUNDING FOR C PHASE) Milepoints: From: To: Scope: PREFINANCD CONVRSN(O)	FUNDING PHASE STP C	GA YEAR 2006	KYTC YEAR Total	AMOUNT \$9,250,000 \$9,250,000
PULASKI	1996 1996	08 - 270.00 Parent No.: 08 - 270.00	KY-1247	3.400	RECONSTRUCT FROM US 27/KY 90 I-SECTION TO SOMERSET SE BYPASS (CONSIDER LETTING WITH 8-270.10) Milepoints: From:0 To: 3.442 Scope: RECONSTRUCTION(O)	FUNDING PHASE SP R SP U SP C	GA YEAR 2003 2004 2006	KYTC YEAR	AMOUNT \$3,750,000 \$1,930,000 \$12,000,000 \$17,680,000
PULASKI	2000 1996	08 _ 270.10 Parent No.: 08 _ 270.00	US-27	.500	CONSTRUCT INTERCHANGE AT KY1247/US27/KY90 INTERSECTION SOUTH OF SOMERSET. Milepoints: From: 9.484 To: 9.984 Scope: NEW INTERCHANGE(O)	FUNDING PHASE SP R SP U SP C	GA YEAR 2004 2005 2006	KYTC YEAR	AMOUNT \$1,000,000 \$850,000 \$16,200,000 \$18,050,000
PULASKI	2002 2002	08 - 272.00 Parent No.: 08 - 272.00	US-27		WIDEN AND RECONSTRUCT US-27 FROM KY-90 SOUTH OF SOMERSET TO GENERAL BURNSIDE ISLAND. (02KYD) Milepoints: From: 8.136 To: 9.784 Scope: RECONSTRUCTION(O)	FUNDING PHASE	GA YEAR 2002	KYTC YEAR Total	AMOUNT \$1,000,000 \$1,000,000
PULASKI	2000 2000	08 _ 300.00 Parent No.: 08 _ 300.00	KY-1577	1.100	DESIGN A REPLACEMENT STRUCTURE USING HIGH PERFORMANCE STEEL 70W FOR THE MONTICELLO STREET UNDERPASS IN SOMERSET. (2000KYDN) (02KYD) Milepoints: From: 4.9 To: 5.076 Scope: SAFETY(P)	FUNDING PHASE STP R KYD U	GA YEAR 2002 2002	KYTC YEAR	AMOUNT \$3,350,000 \$1,000,000 \$4,350,000
PULASKI	2000 1996	08 - 906.00 Parent No.: 99 - 206.10	KY-1247	.500	ADD SHOULDER AND GUARDRAIL ON KY-1247 IN SOMERSET TO IMPROVE SAFETY. (TO BE ACCOMPLISHED BY STATE FORCES) (2000BOP) Milepoints: From: 4.6 To: 5.1 Scope: SAFETY-HAZARD ELIM(P)	FUNDING PHASE HES C	GA YEAR 2002	KYTC YEAR	AMOUNT \$73,000 \$73,000
PULASKI	1996 1996	08 - 1009.01 Parent No.: 08 - 1009.01	KY-90	1.500	BURNSIDE-MONTICELLO BR & APPRS AT CUMBERLAND RIVER .80 W OF US-27 (EXCLUDING MAIN RIVER PIER CONSTRUCTION-ITEM NO. 8-1009.10) (2000BOP) Milepoints: From: 2.7 To: 4.169 Scope: BRIDGE REPLACEMENT(P)	FUNDING PHASE BRO C	GA YEAR 2002	KYTC YEAR Total	AMOUNT \$28,000,000 \$28,000,000

Page: 105 21 AUG 2002

COUNTY	IT	EM NO. & PARENT NO	ROUTE	LENGT	H DESCRIPTION	FU	ND-SCHE	EDULING IN	FORMATION	
PULASKI	1998 1996	08 _ 1009.02 Parent No.: 08 _ 1009.01	KY-90	1.500	BURNSIDE-MONTICELLO BR & APPRS AT CUMBERLAND RIVER .80 W OF US-27. (ADDITIONAL FUNDING FOR C PHASE)	FUNDING	PHASE	GA YEAR 2004	KYTC YEAR	AMOUNT \$12,000,000 \$12,000,000
					Milepoints: From: 2.7 To: 4.169 Scope: PREFINANCD CONVRSN(P)					
PULASKI	1998 1998	08 _ 5003.00 Parent No.: 08 _ 5003.00	US-27	.400	CORRECT ROCKFALL HAZARD @ MP 4.7 TO 5.05 (BOTH SIDES OF ROADWAY)	FUNDING SP SP	PHASE R U	GA YEAR 2003 2003	KYTC YEAR	AMOUNT \$450,000 \$225,000
					Milepoints: From: 4.7 To: 5.05 Scope: ROCKFALL MITIGTN(P)	SP	С	2004	Total	\$1,800,000 \$2,475,000
PULASKI	1998	08 _ 5004.00 Parent No.:	LN-9008	9008 .200	CORRECT ROCKFALL HAZARD @ MP 84.6 TO 84.8 (BOTH SIDES OF			GA YEAR	KYTC YEAR	AMOUNT
	1998	08 _ 5004.00			ROADWAY) Milepoints: From: 84.6 To: 84.8 Scope: ROCKFALL MITIGTN(P)	SP SP	R C	2002 2005	Total	\$20,000 \$3,500,000 \$3,520,000
ROBERTSON	1998	06 _ 121.00 Parent No.:	KY-165	2.100	SPOT IMPROVEMENTS FROM KY- 617 @ PIQUA TO KY-1476.	FUNDING	PHASE U	GA YEAR	KYTC YEAR	AMOUNT
	1998	06 - 121.00			(98CCR)(00CCR) Milepoints: From: 5.171 To: 7.319 Scope: SPOT IMPROVEMENTS(O)	SP	c	2002 2004	Total	\$550,000 \$5,000,000 \$5,550,000
ROBERTSON	1998	06 _ 122.00	KY-165	1.700	SPOT IMPROVEMENTS FROM US- 68 @ BLUE LICKS TO KY-1029.	FUNDING		GA YEAR	KYTC YEAR	AMOUNT
	Parent No.: 1998 06 - 12				(98CCR)(00CCR) Milepoints: From: 0 To: 1.683 Scope: SPOT IMPROVEMENTS(O)	SP SP	U C	2002 2004	Total	\$710,000 \$4,000,000 \$4,710,000
ROCKCASTLE MADISON	2000	08 _ 6.45 Parent No.:	I-75	3.300	TENN. STATE LINE-LEXINGTON; WIDEN I-75 TO 6 LANES FROM 2.0 MILES SOUTH OF THE ROCKCASTLE		PHASE	GA YEAR 2002	KYTC YEAR	AMOUNT \$14,400,000
	1998	08 - 6.00			COUNTY NORTH TO KY21 AT BEREA. (NH SHARE) Milepoints: From: 71.516 To: 73.408				Total	\$14,400,000
					Milepoints: From: 73.408 To: 74.816 Scope: MAJOR WIDENING(O)					
ROCKCASTLE MADISON	2000 1998	08 - 6.46 Parent No.: 08 - 6.01	I-75	3.300	TENN. STATE LINE-LEXINGTON; WIDEN I-75 TO 6 LANES FROM 2.0 MILES SOUTH OF THE ROCKCASTLE COUNTY LINE NORTH TO KY21 AT		PHASE C	GA YEAR 2002	KYTC YEAR Total	AMOUNT \$9,600,000 \$9,600,000
					BEREA. (IM SHARE) Milepoints: From: 71.516 To: 73.408 Milepoints: From: 73.408 To: 74.816 Scope: MAJOR WIDENING(O)					
ROCKCASTLE	2002 2002	08 - 145.00 Parent No.: 08 - 145.00	US-25	1.000	US-25; 3-LANE FROM I-75 TO THE COUNTRY MUSIC HALL OF FAME IN RENFRO VALLEY. (01KYDN)	KYD	R	GA YEAR 2002	KYTC YEAR	AMOUNT \$500,000
	2002	00 - 140.00			(02KYD) Milepoints: From: 15.84 To: 16.84 Scope: RECONSTRUCTION(O)	KYD KYD	U C	2002 2003	Total	\$1,200,000 \$2,500,000 \$4,200,000
ROCKCASTLE	1998	08 _ 163.10 Parent No.:	US-150	6.000	STANFORD TO MT. VERNON ROAD; RECONSTRUCT US150 FROM			GA YEAR	KYTC YEAR	AMOUNT
	1998	08 - 163.10			BRODHEAD TO KY461 @ MT. VERNON (PE & ENVIR. UNDER 8- 244.50)	SP SP	R U	2004 2005	Total	\$6,500,000 \$1,800,000 \$8,300,000
					Milepoints: From: To: Scope: RECONSTRUCTION(O)					

Page: 106 21 AUG 2002

COUNTY	IT	EM NO. & PARENT NO	ROUTE	LENGT	H DESCRIPTION	FUND-SCH	EDULING INFORM	ATION
ROCKCASTLE	2000	08 _ 1022.00	KY-490	.100	REPLACE BRIDGE & APPROACHES OVER TRACE BRANCH @ LAMERO	FUNDING PHASE	GA YEAR KYT	C YEAR AMOUNT
		Parent No.:			1.5MI NW KY-89(B08).	BRO R	2003	\$95,000
	2000	08 - 1022.00			Milepoints: From: 2.2 To: 2.3	BRO U	2003	\$35,000
					Scope: BRIDGE REPLACEMENT(P)	BRO C	2004	\$550,000
							Total	\$680,000
OCKCASTLE	2000	08 _ 1027.00	KY-1786	.100	REPLACE BRIDGE & APPROACHES	FUNDING PHASE	GA YEAR KYT	C YEAR AMOUNT
COORDADTEE	2000	Parent No.:			AT CLEAR CREEK 0.4MI SE OF			
	2000	08 _ 1027.00			WILDIE (B56).	BRX R	2003	\$30,000
					Milepoints: From: 1.785 To: 1.885	BRX U	2003	\$35,000
					Scope: BRIDGE REPLACEMENT(P)	BRX C	2004	\$450,000
							Total	\$515,000
ROCKCASTLE	2000	08 _ 1032.00	CR-1090	.100	REPLACE BRIDGE & APPROACHES	FUNDING PHASE	GA YEAR KYT	C YEAR AMOUNT
		Parent No .:			AT ROUNDSTONE CREEK 2.5 MILES EAST OF US-25 (C10).(NON-	BRZ D	2003	\$150,000
	2000	08 - 1032.00			COMPLIANCE COUNTY)	BRZ R	2004	\$150,000
					Milepoints: From: To:	BRZ U	2005	\$150,000
					Scope: BRIDGE REPLACEMENT(P)	BRZ C	2006	\$600,000
							Total	\$1,050,000
ROCKCASTLE	2002	08 _ 1036.00	KY-1152	.100	REPLACE BRIDGE OVER WEST FORK SKEGG CREEK (B28) 1.1MI SV	FUNDING PHASE	GA YEAR KYT	C YEAR AMOUNT
		Parent No.:			JCT. KY-1249. (SR=32.9)	BRX D	2005	\$150,000
	2002	08 - 1036.00			Milepoints: From: 3.68 To: 3.78	BRX R	2007	\$150,000
					Scope: BRIDGE REPLACEMENT(P)	BRX U	2007	\$125,000
						BRX C	2008	\$700,000
							Total	\$1,125,000
ROCKCASTLE	2002	08 _ 1037.00	CR-1361	.100	REPLACE BRIDGE OVER COPPER	FUNDING PHASE	GA YEAR KYT	C YEAR AMOUNT
GARRARD	2002	Parent No.:			CREEK (C24) @ GARRARD	BRZ D	2005	
	2002	08 - 1037.00			COUNTY LINE. (SR=4.0)	BRZ R	2005	\$240,000 \$250,000
					Milepoints: From: To:	BRZ U	2007	\$250,000
					Milepoints: From: To:	BRZ C	2007	\$150,000
					Scope: BRIDGE REPLACEMENT(P)			
							Total	\$1,490,000
ROCKCASTLE	2002	08 _ 8100.00	US-25	.100	INSTALL CROSSWALK 0.6 MILE N	FUNDING PHASE	GA YEAR KYT	C YEAR AMOUNT
		Parent No .:			OF I-75 ON US-25. (02CCN)	SP C	2003	\$500,000
	2002	08 _ 8100.00			Milepoints: From: 16.2 To: 16.3		Total	\$500,000
					Scope: BIKE/PED FACIL(O)			\$500,000
ROWAN	1998	09 _ 142.00	KY-32	.800	MOREHEAD-FLEMINGSBURG; 5-	FUNDING PHASE	GA YEAR KYT	C YEAR AMOUNT
		Parent No.:			LANE KY-32 FROM I-64 NORTH TO APPROX. 0.3MI NORTH OF KY-377.	SP R	2002	\$3,000,000
	1998	09 - 142.00			(98CCR)	SP C	2003	\$9,100,000
					Milepoints: From: 4.293 To: 5.718		Total	\$12,100,000
					Scope: MAJOR WIDENING(O)			•,
ROWAN	1996	09 _ 156.01	KY-519	2.700	MOREHEAD-WEST LIBERTY;	FUNDING PHASE	GA YEAR KYT	C YEAR AMOUNT
	1330	Parent No.:			RECONST. FROM .5 S OF WARREN	STP C	2004	\$7,500,000
	1996	09 - 156.01			BRANCH TO US-60 BYPASS AT MOREHEAD			
					Milepoints: From: 7.4 To: 10.054		Total	\$7,500,000
					Scope: RECONSTRUCTION(O)			
ROWAN	2000	09 _ 301.10	-	3.200	NEW ROUTE FROM US-60/KY-32	FUNDING PHASE	GA YEAR KYT	C YEAR AMOUNT
	2000	Parent No.:		2.200	EAST OF MOREHEAD TO I-64	L		
	1996	09 _ 301.00			INCLUDING A NEW INTERCHANGE.	SP R	2004	\$1,250,000
					(98CCN)	SP U	2004	\$1,225,000
					Milepoints: From: To:	SP C	2006	\$18,000,000
					Scope: NEW ROUTE(O)		Total	\$20,475,000

Page: 106 21 AUG 2002

COUNTY	IT	EM NO. & PARENT NO	ROUTE	LENGT	H DESCRIPTION	FUND-SCH	EDULING INFORM	ATION
ROCKCASTLE	2000	08 _ 1022.00	KY-490	.100	REPLACE BRIDGE & APPROACHES OVER TRACE BRANCH @ LAMERO	FUNDING PHASE	GA YEAR KYT	C YEAR AMOUNT
		Parent No.:			1.5MI NW KY-89(B08).	BRO R	2003	\$95,000
	2000	08 - 1022.00			Milepoints: From: 2.2 To: 2.3	BRO U	2003	\$35,000
					Scope: BRIDGE REPLACEMENT(P)	BRO C	2004	\$550,000
							Total	\$680,000
OCKCASTLE	2000	08 _ 1027.00	KY-1786	.100	REPLACE BRIDGE & APPROACHES	FUNDING PHASE	GA YEAR KYT	C YEAR AMOUNT
COORDADTEE	2000	Parent No.:			AT CLEAR CREEK 0.4MI SE OF			
	2000	08 _ 1027.00			WILDIE (B56).	BRX R	2003	\$30,000
					Milepoints: From: 1.785 To: 1.885	BRX U	2003	\$35,000
					Scope: BRIDGE REPLACEMENT(P)	BRX C	2004	\$450,000
							Total	\$515,000
ROCKCASTLE	2000	08 _ 1032.00	CR-1090	.100	REPLACE BRIDGE & APPROACHES	FUNDING PHASE	GA YEAR KYT	C YEAR AMOUNT
		Parent No .:			AT ROUNDSTONE CREEK 2.5 MILES EAST OF US-25 (C10).(NON-	BRZ D	2003	\$150,000
	2000	08 - 1032.00			COMPLIANCE COUNTY)	BRZ R	2004	\$150,000
					Milepoints: From: To:	BRZ U	2005	\$150,000
					Scope: BRIDGE REPLACEMENT(P)	BRZ C	2006	\$600,000
							Total	\$1,050,000
ROCKCASTLE	2002	08 _ 1036.00	KY-1152	.100	REPLACE BRIDGE OVER WEST FORK SKEGG CREEK (B28) 1.1MI SV	FUNDING PHASE	GA YEAR KYT	C YEAR AMOUNT
		Parent No.:			JCT. KY-1249. (SR=32.9)	BRX D	2005	\$150,000
	2002	08 - 1036.00			Milepoints: From: 3.68 To: 3.78	BRX R	2007	\$150,000
					Scope: BRIDGE REPLACEMENT(P)	BRX U	2007	\$125,000
						BRX C	2008	\$700,000
							Total	\$1,125,000
ROCKCASTLE	2002	08 _ 1037.00	CR-1361	.100	REPLACE BRIDGE OVER COPPER	FUNDING PHASE	GA YEAR KYT	C YEAR AMOUNT
GARRARD	2002	Parent No.:			CREEK (C24) @ GARRARD	BRZ D	2005	
	2002	08 - 1037.00			COUNTY LINE. (SR=4.0)	BRZ R	2005	\$240,000 \$250,000
					Milepoints: From: To:	BRZ U	2007	\$250,000
					Milepoints: From: To:	BRZ C	2007	\$150,000
					Scope: BRIDGE REPLACEMENT(P)			
							Total	\$1,490,000
ROCKCASTLE	2002	08 _ 8100.00	US-25	.100	INSTALL CROSSWALK 0.6 MILE N	FUNDING PHASE	GA YEAR KYT	C YEAR AMOUNT
		Parent No .:			OF I-75 ON US-25. (02CCN)	SP C	2003	\$500,000
	2002	08 _ 8100.00			Milepoints: From: 16.2 To: 16.3		Total	\$500,000
					Scope: BIKE/PED FACIL(O)			\$500,000
ROWAN	1998	09 _ 142.00	KY-32	.800	MOREHEAD-FLEMINGSBURG; 5-	FUNDING PHASE	GA YEAR KYT	C YEAR AMOUNT
		Parent No.:			LANE KY-32 FROM I-64 NORTH TO APPROX. 0.3MI NORTH OF KY-377.	SP R	2002	\$3,000,000
	1998	09 - 142.00			(98CCR)	SP C	2003	\$9,100,000
					Milepoints: From: 4.293 To: 5.718		Total	\$12,100,000
					Scope: MAJOR WIDENING(O)			•,
ROWAN	1996	09 _ 156.01	KY-519	2.700	MOREHEAD-WEST LIBERTY;	FUNDING PHASE	GA YEAR KYT	C YEAR AMOUNT
	1330	Parent No.:			RECONST. FROM .5 S OF WARREN	STP C	2004	\$7,500,000
	1996	09 - 156.01			BRANCH TO US-60 BYPASS AT MOREHEAD			
					Milepoints: From: 7.4 To: 10.054		Total	\$7,500,000
					Scope: RECONSTRUCTION(O)			
ROWAN	2000	09 _ 301.10	-	3.200	NEW ROUTE FROM US-60/KY-32	FUNDING PHASE	GA YEAR KYT	C YEAR AMOUNT
	2000	Parent No.:		2.200	EAST OF MOREHEAD TO I-64	L		
	1996	09 _ 301.00			INCLUDING A NEW INTERCHANGE.	SP R	2004	\$1,250,000
					(98CCN)	SP U	2004	\$1,225,000
					Milepoints: From: To:	SP C	2006	\$18,000,000
					Scope: NEW ROUTE(O)		Total	\$20,475,000

Page: 107 21 AUG 2002

COUNTY	ITI	EM NO. & PARENT NO	ROUTE	LENGT	H DESCRIPTION	FUND-S	CHEDULING I	NFORMATION	
ROWAN	1996	09 _ 1040.00	CR-1222	.100	BULL FORK ROAD; BRIDGE AND		ASE GA YEAR	KYTC YEAR	AMOUNT
		Parent No.:			APPROACHES AT N FORK TRIPLETT CREEK 1.2 N OF US-60 (C28)	BRZ (C 2002		\$1,000,000
	1996	09 - 1040.00			(98CCR)			Total	\$1,000,000
					Milepoints: From: To:				ψ1,000,000
					Scope: BRIDGE REPLACEMENT(P)				
ROWAN	2000	09 _ 1048.00	KY-3318	.100	REPLACE BRIDGE & APPROACHES	FUNDING PHA	ASE GA YEAR	KYTC YEAR	AMOUNT
		Parent No.:			AT OPEN FORK CREEK 200' E KY-	L	R 2003		\$30,000
	2000	09 - 1048.00			174 (B74).		J 2003		\$20,000
					Milepoints: From: 4.485 To: 4.585 Scope: BRIDGE REPLACEMENT(P)	BRX (C 2004		\$300,000
					Scope. BRIDGE REFERCEMENT(F)			Total	\$350,000
ROWAN	2000	09 _ 1052.00	CR-1001	.100	REPLACE BRIDGE & APPROACHES AT TRIPLETT CREEK, 0.15 MILE	FUNDING PHA	ASE GA YEAR	KYTC YEAR	AMOUNT
	2000	Parent No.: 09 _ 1052.00			SOUTHEAST OF US-60 IN		2003		\$150,000
	2000	00 <u>1002.00</u>			MOREHEAD (C01).		R 2005		\$150,000
					Milepoints: From: To:		J 2005		\$100,000
					Scope: BRIDGE REPLACEMENT(P)	BRZ (C 2007		\$500,000
								Total	\$900,000
ROWAN	2000	09 _ 2011.00	I-64	5.800	BREAK, SEAT & THICK OVERLAY	FUNDING PHA	ASE GA YEAR	KYTC YEAR	AMOUNT
		Parent No.:			FROM BATH COUNTY LINE (MP 129.0) TO BULLFORK ROAD BRIDGE	IM [2004		\$350,000
	2000	09 - 2011.00			(MP 134.8)		2006		\$5,000,000
					Milepoints: From: 129 To: 134.8			Total	\$5,350,000
					Scope: PAVEMENT REHAB-INT(P)				
ROWAN	2002	09 _ 2011.01	I-64	5.800	BREAK, SEAT & THICK OVERLAY	FUNDING PHA	ASE GA YEAR	KYTC YEAR	AMOUNT
ROWAN		Parent No.:			FROM BATH COUNTY LINE (MP	IM 0	2007		\$7,900,000
	2000 09 - 2011.00			129.0) TO BULLFORK ROAD BRIDGE (MP 134.8). (ADDITIONAL FUNDING			Total		
					FOR C PHASE)			Total	\$7,900,000
					Milepoints: From: 129 To: 134.8				
					Scope: PREFINANCD CONVRSN(P)				
ROWAN	1998	09 _ 7030.00	KY-519	2.000	WIDEN KY-519 FROM THE	FUNDING PHA	ASE GA YEAR	KYTC YEAR	AMOUNT
		Parent No.:			INTERSECTION OF KY-801 AND EXTENDING 2.0 MILES NORTH.	SP F	R 2003		\$700,000
	1998	09 - 7030.00			(98CCN)	SP U	J 2003		\$100,000
					Milepoints: From: 2.464 To: 4.464	SP (C 2004		\$6,000,000
					Scope: MINOR WIDENING(O)			Total	\$6,800,000
					COMPLETE THE SPACE SCIENCE				
ROWAN	2002	09 _ 8104.00	-		ACCESS RD TO THE SATELLITE			KYTC YEAR	AMOUNT
	2002	Parent No.: 09 _ 8104.00			ANTENNA SYSTEM OVERLOOKING	SP (C 2003		\$250,000
	2002				MOREHEAD STATE UNIVERSITY. (02CCN)			Total	\$250,000
					Milepoints: From: To:				
					Scope: NEW ROUTE(O)				
RUSSELL	1996	08 _ 54.01	US-127	3.000	JAMESTOWN BYPASS (98KYD)	FUNDING PHA	ASE GAVEAR	KYTC YEAR	AMOUNT
NOODELL	1990	Parent No.:		2.000		L	R 2002		
	1996	08 - 54.01			Milepoints: From: To: Scope: BYPASS(O)		Z 2002 J 2002		\$1,500,000 \$500,000
					ocope. DIFAGO(O)		C 2002		\$14,200,000
								Total	\$16,200,000
RUSSELL	2000	08 _ 108.00	US-127	2.500	US127 FROM KY-55 NEAR FREEDOM TO THE JAMESTOWN	FUNDING PHA		KYTC YEAR	AMOUNT
	2000	Parent No.: 08 - 108.00			BYPASS. (00CCR)		R 2005		\$2,500,000
	2000	- 100.00			Milepoints: From: 8.129 To: 11.4	SP l	J 2005		\$1,500,000
					Scope: RECONSTRUCTION(O)			Total	\$4,000,000

Page: 108 21 AUG 2002

COUNTY	IT	EM NO. & PARENT NO	ROUTE	LENGT	H DESCRIPTION	FUND-SCHEDULING INFORMATION
RUSSELL	2000 2000	08 _ 116.00 Parent No.: 08 _ 116.00	KY-3280	2.000	RECONSTRUCT KY-3280 FROM US-127 AT RUSSELL COUNTY HIGH SCHOOL TO KY-379. Milepoints: From: 3.572 To: 5.628 Scope: RECONSTRUCTION(O)	FUNDING PHASE GA YEAR KYTC YEAR AMOUNT SP R 2003 \$1,100,000 SP U 2003 \$410,000 SP C 2004 \$3,100,000 Total \$4,610,000 \$4,610,000
RUSSELL	2000 2000	08 _ 1028.00 Parent No.: 08 _ 1028.00	KY-80	.100	REPLACE BRIDGE & APPROACHES AT GOOSE CREEK 1.0MI W CASEY COUNTY LINE (B01). Milepoints: From: 9.313 To: 9.413 Scope: BRIDGE REPLACEMENT(P)	FUNDING PHASE GA YEAR KYTC YEAR AMOUNT BRO R 2004 \$75,000 BRO U 2004 \$60,000 BRO C 2005 \$11,200,000 Total \$1,335,000
SCOTT	1996 1996	06 _ 72.20 Parent No.: 06 _ 72.20	I-75	4.500	LEXINGTON-COVINGTON; FROM SOUTH OF POKEBERRY RD TO GRANT CO LINE (SECTION-3) (IM SHARE) Milepoints: From: 138.7 To: 143.24 Scope: MAJOR WIDENING(O)	FUNDING PHASE GA YEAR KYTC YEAR AMOUNT IM C 2006 \$8,000,000 Total \$8,000,000
SCOTT	1996 1996	06 _ 72.21 Parent No.: 06 _ 72.21	I-75	4.500	LEXINGTON-COVINGTON; FROM SOUTH OF POKEBERRY RD TO GRANT CO LINE (SECTION-3) (NH SHARE) Milepoints: From: 138.7 To: 143.24 Scope: MAJOR WIDENING(O)	FUNDING PHASE GA YEAR KYTC YEAR AMOUNT NH C 2007 \$8,000,000 Total \$8,000,000
SCOTT	2002 1996	06 _ 72.22 Parent No.: 06 _ 72.20	I-75	4.500	LEXINGTON-COVINGTON; FROM SOUTH OF POKEBERRY RD TO GRANT CO LINE (SECTION-3) (IM SHARE) (ADDITIONAL 'IM' FUNDING FOR C PHASE) Milepoints: From: 138.7 To: 143.24	FUNDING PHASE GA YEAR KYTC YEAR AMOUNT IM C 2007 \$5,600,000 Total \$5,600,000
SCOTT	1996 1996	07 - 86.00 Parent No.: 07 - 86.00	US-460	.300	Scope: PREFINANCD CONVRSN(O) RECONSTRUCT FROM GEORGETOWN BYPASS TO E OF I- 75 I-CHANGE Milepoints: From: 8.583 To: 8.889 Scope: RECONSTRUCTION(O)	FUNDING PHASE GA YEAR KYTC YEAR AMOUNT STP C 2002 \$5,000,000 Total \$5,000,000
SCOTT	1996 1996	07 _ 102.01 Parent No.: 07 _ 102.01	-	4.000	GEORGETOWN NORTHWEST BYPASS FR US-460 W TO I-75 N Milepoints: From: To: Scope: BYPASS(O)	FUNDING PHASE GA YEAR KYTC YEAR AMOUNT STP R 2006 \$6,000,000 STP U 2007 \$5,000,000 Total \$11,000,000
SCOTT	1996 1996	07 . 212.00 Parent No.: 07 . 212.00	US-460	1.600	RECONSTRUCT US-460 FROM KY- 227 AT GREAT CROSSING TO US-62 WCL OF GEORGETOWN. Milepoints: From: 7.055 To: 8.583 Scope: RECONSTRUCTION(O)	FUNDING PHASE GA YEAR KYTC YEAR AMOUNT STP R 2004 \$3,700,000 STP U 2005 \$1,000,000 STP C 2007 \$4,400,000 Total \$9,100,000
SCOTT	1996 1996	07 _ 298.00 Parent No.: 07 _ 298.00	US-62	3.200	WIDEN US-62 FROM I-64 TO GEORGETOWN BYPASS Milepoints: From: 2.755 To: 6 Scope: MAJOR WIDENING(O)	FUNDING PHASE GA YEAR KYTC YEAR AMOUNT STP C 2003 2004 \$9,000,000 Total \$9,000,000
SCOTT	1996 1996	07 _ 1076.00 Parent No.: 07 _ 1076.00	KY-32	.100	US 25-SADIEVILLE BR & APPRS AT DAVIS BRANCH OF STRAIGHT FORK 3.0 E OF US-25 Milepoints: From: 24.999 To: 25.099 Scope: BRIDGE REPLACEMENT(P)	FUNDING PHASE GA YEAR KYTC YEAR AMOUNT BRO C 2002 \$400,000 Total \$400,000

Page: 109 21 AUG 2002

COUNTY	ш	EM NO. & PARENT NO	ROUTE	LENGT	H DESCRIPTION	FUND-S	CHEDULING I	NFORMATION	
SCOTT	2000	07 _ 1102.00	KY-356	.100	REPLACE BRIDGE & APPROACHES	FUNDING PHA	SE GA YEAR	KYTC YEAR	AMOUNT
		Parent No.:			AT NS (CNO&TP) SYSTEM 2.3MI	BRX [2003		\$80,000
	2000	07 _ 1102.00			EAST OF US-25 (RR602).	BRX F	2005		\$50,000
					Milepoints: From: 2.35 To: 2.45	BRX L	J 2005		\$20,000
					Scope: BRIDGE REPLACEMENT(P)	BRX (\$650,000
								Total	\$800,000
SCOTT	2000	07 _ 1105.00	CR-1020	.100	REPLACE BRIDGE & APPROACHES AT NS (CNO&TP) SYSTEM 0.2 MILE	FUNDING PHA	SE GA YEAR	KYTC YEAR	AMOUNT
		Parent No.:			NORTH OF CR5021 (RR606).	BRZ [2003		\$125,000
	2000	07 _ 1105.00			Milepoints: From: To:	BRZ F	R 2005		\$150,000
					Scope: BRIDGE REPLACEMENT(P)	BRZ U	J 2005		\$100,000
						BRZ (2007		\$450,000
								Total	\$825,000
SCOTT	2002	07 _ 1106.00	KY-32	.100	REPLACE BRIDGE OVER LYTLE	FUNDING PHA	SE GA YEAR	KYTC YEAR	AMOUNT
		Parent No.:			CREEK AT JOSEPHINE (B47) 1.4MI W OF JCT. KY-1636. (SR=43.3)	BRX [2004		\$100,000
	2002	07 - 1106.00			, , , , , , , , , , , , , , , , , , ,	BRX F	R 2006		\$150,000
					Milepoints: From: 15.4 To: 15.5 Scope: BRIDGE REPLACEMENT(P)	BRX L	J 2006		\$125,000
					Scope. DRIDGE REPLACEMENT(P)	BRX (2007		\$500,000
								Total	\$875,000
SCOTT	2002	07 _ 1107.00	US-25	.100	REPLACE BRIDGE OVER NORTH RAYS FORK (B09) 0.6MI S OF THE	FUNDING PHA	SE GA YEAR	KYTC YEAR	AMOUNT
		Parent No.:			GRANT-SCOTT COUNTY LINE.	BRO [2004		\$75,000
	2002	07 _ 1107.00			(SR=47.7)	BRO F	R 2006		\$100,000
					Milepoints: From: 24.665 To: 24.765	BRO L	J 2006		\$100,000
					Scope: BRIDGE REPLACEMENT(P)	BRO (2007		\$325,000
								Total	\$600,000
SCOTT	2000	07 _ 8000.00 Parent No.:	KY-227	.200	REALIGN CURVE ON KY 227 AND VILEY LANE INTERSECTION.	FUNDING PHA	SE GA YEAR	KYTC YEAR	AMOUNT
					(00CCN)	SP F			\$75,000
	2000	07 - 8000.00			Milepoints: From: 7.11 To: 7.32	SP U	J 2002		\$10,000
					Scope: SAFETY(P)	SP (2003		\$718,000
					,			Total	\$803,000
		05 450.00	US-60	1.500	IMPROVE EXISTING 4-LANE AND	FUNDING PHA		KYTC YEAR	AMOUNT
SHELBY	2000	05 _ 158.00	00 00	1.500	EXTEND 4-LANE ROAD FROM KY-	L		KITC TEAR	
	2000	Parent No.: 05 - 158.00			53 IN SHELBYVILLE EAST TO	SP [2004		\$800,000
	2000				SHELBY COUNTY HIGH SCHOOL.			Total	\$800,000
					Milepoints: From: 11.398 To: 12.988				
					Scope: MAJOR WIDENING(O)				
SHELBY	1996	05 _ 326.01	-	4.500	NORTHERN BYPASS OF	FUNDING PHA	SE GA YEAR	KYTC YEAR	AMOUNT
		Parent No.:			SHELBYVILLE FROM US-60W TO KY-55 N	SP L	J 2003		\$3,170,000
	1996	05 - 326.01				SP (2004		\$27,000,000
					Milepoints: From: To: Scope: NEW ROUTE(O)			Total	\$30,170,000
			10/ 15 15						
SHELBY	2000	05 _ 348.00	KY-1848	1.000	5-LANE KY-1848 FROM THE I-64 INTERCHANGE TO US-60 AT	FUNDING PHA		KYTC YEAR	AMOUNT
	2000	Parent No.: 05 - 348.00			SIMPSONVILLE. (02KYD)	KYD [\$400,000
	2000	03 - 348.00			Milepoints: From: 5.054 To: 6.025		R 2006		\$1,000,000
					Scope: MAJOR WIDENING(O)	STP U	J 2007		\$1,500,000
					,			Total	\$2,900,000
	0000	05 054 04	I-64		I-64 EASTBOUND PORT OF ENTRY	FUNDING PHA			AMOUNT
SHELBY	2000	05 _ 351.01	1-04		FOR A COMMERCIAL VEHICLE	L		KYTC YEAR	AMOUNT
	1000	Parent No.:			MONITORING STATION.		R 2002		\$300,000
	1996	05 _ 351.00				IM U	J 2002		\$500,000
					Milepoints: From: 38.2 To: 38.3				
					Milepoints: From: 38.2 To: 38.3 Scope: WEIGH STA REHAB(P)	ім с	2004		\$6,500,000

Page: 110 21 AUG 2002

COUNTY	ITEM NO. & PARENT NO	D ROUTE	LENGTH	DESCRIPTION	FUND-SCHEDULING INFORMATION	
HELBY	1996 05 . 1021.00 Parent No.: 1996 05 . 1021.00	US-60		SHELBYVILLE-LOUISVILLE; BRIDGE AND APPRS AT LITTLE BULLSKIN CREEK 1.3 E OF KY-1848. (B26) Wilepoints: From: 4.969 To: 5.069 Scope: BRIDGE REPLACEMENT(P)	FUNDING PHASE GA YEAR KYTC YEAR BRO C 2002 Total	AMOUNT \$485,000 \$485,000
SHELBY	2000 05 - 1024.00 Parent No.: 2000 05 - 1024.00	US-60	.100	REPLACE BRIDGE & APPROACHES AT CSX RAILROAD 0.35MI W KY- 1848 (B23). Vilepoints: From: 2.644 To: 2.744 Scope: BRIDGE REPLACEMENT(P)	FUNDING PHASE GA YEAR KYTC YEAR BRO R 2003 BRO U 2003 BRO C 2004 Total	AMOUNT \$500,000 \$70,000 \$1,320,000 \$1,890,000
SHELBY	2000 05 - 1032.00 Parent No.: 2000 05 - 1032.00	KY-714		REPLACE BRIDGE & APPROACHES AT WOLF RUN, SOUTH OF I-64 AT KY-2829 (B79) Wilepoints: From: 5.35 To: 5.45 Scope: BRIDGE REPLACEMENT(P)	FUNDING PHASE GA YEAR KYTC YEAR BRX D 2004 BRX R 2005 BRX U 2005 BRX C 2006 Total	AMOUNT \$75,000 \$50,000 \$50,000 \$200,000 \$375,000
SHELBY	2002 05 _ 1041.00 Parent No.: 2002 05 _ 1041.00	CR-1329		REPLACE BRIDGE OVER CLEAR CREEK (C47) 0.1MI N OF WASHINGTON STREET/US-60W. (SR=17.8) Wilepoints: From: To: Scope: BRIDGE REPLACEMENT(P)	FUNDING PHASE GA YEAR KYTC YEAR BRX D 2005 BRX R 2007 BRX U 2007 Total	AMOUNT \$130,000 \$275,000 \$200,000 \$605,000
SHELBY	1998 05 _ 2006.00 Parent No.: 2000 99 _ 301.00	I-64	5.200	I-64 FROM MP 38.18, KY 1790 TO MP 43.33, KY 395 Vilepoints: From: 38.184 To: 43.332	FUNDING PHASE GA YEAR KYTC YEAR IM C 2004 Total	AMOUNT \$6,000,000 \$6,000,000
SHELBY	2002 05 _ 2006.01 Parent No.: 1998 05 _ 2006.00	I-64	5.200	Scope: PAVEMENT REHAB-INT(P) I-64 FROM MP 38.18, KY 1790 TO MP 43.33, KY 395. (ADDITIONAL FUNDING FOR C PHASE) Milepoints: From: 38.184 To: 43.332 Scope: PREFINANCD CONVRSN(P)	FUNDING PHASE GA YEAR KYTC YEAR IM C 2005 Total	AMOUNT \$4,100,000 \$4,100,000
SHELBY	2002 05 _ 2006.02 Parent No.: 1998 05 _ 2006.00	I-64	5.200	I-64 FROM MP 38.18, KY 1790 TO MP 43.33, KY 395. (ADDITIONAL FUNDING FOR C PHASE) Vilepoints: From: 38.184 To: 43.332 Scope: PREFINANCD CONVRSN(P)	FUNDING PHASE GA YEAR KYTC YEAR IM C 2006 Total	AMOUNT \$3,900,000 \$3,900,000
SHELBY RANKLIN	2000 05 _ 2031.00 Parent No.: 2000 05 _ 2031.00	I-64	4.400	MILL & INTERMEDIATE OVERLAY FROM KY-395 (MP 43.3) TO KY-151 (MP 47.7) Vilepoints: From: 43.332 To: 46.303 Milepoints: From: 46.303 To: 47.74 Scope: PAVEMENT REHAB-INT(P)	FUNDING PHASE GA YEAR KYTC YEAR IM D 2004 IM C 2006 Total	AMOUNT \$100,000 \$5,000,000 \$5,100,000
SIMPSON	1996 03 _ 8.00 Parent No.: 1996 03 _ 8.00	US-31W	5.300	MAJOR WIDENING FROM TENNESSEE STATE LINE TO KY- 1008 AT FRANKLIN (INCLUDES I-65 INTERCHANGE RECONSTRUCTION) (NEED INTERSTATE AGREEMENT WITH TENNESSEE) (98CCR) Villepoints: From: 0 To: 5.273	FUNDING PHASE GA YEAR KYTC YEAR STP R 2003 STP U 2003 SP C 2004 Total	AMOUNT \$5,000,000 \$4,500,000 \$25,000,000 \$34,500,000

Page: 111 21 AUG 2002

COUNTY	IT	EM NO. & PARENT NO	ROUTE	LENGT	H DESCRIPTION	FUND	-SCHED	ULING IN	IFORMATION		
SIMPSON	2000	03 _ 15.00	I-65	.100	ADD RESTROOM FACILITY TO I-65	FUNDING PH	HASE G	A YEAR	KYTC YEAR	AMOUNT	
		Parent No.:			WEIGH STATION IN SIMPSON COUNTY (DESIGN AUTHORIZED	IM	С	2003		\$475,000	
	2000	03 _ 15.00			UNDER ITEM NO. 99-44.00)				Total	\$475,000	
					Milepoints: From: 4 To: 4.1						
					Scope: WEIGH STA REHAB(P)						
SIMPSON	2000	03 _ 106.00	KY-1008	2.800	FRANKLIN NORTHWEST BYPASS;	FUNDING PH	HASE G	A YEAR	KYTC YEAR	AMOUNT	
		Parent No.:			EXTEND KY-1008 FROM US-31W TO KY-100 WEST.	STP	Р	2003		\$100,000	
	2000	03 - 106.00			Milepoints: From: To:	STP	D	2004		\$400,000	
					Scope: NEW ROUTE(O)	STP	R	2006	2007	\$2,600,000	
						STP	U	2006	2007	\$1,000,000	
									Total	\$4,100,000	
SIMPSON	1996	03 _ 1052.00	KY-73	.100	FRANKLIN-SOUTH UNION; BRIDGE	FUNDING PH	HASE G	A YEAR	KYTC YEAR	AMOUNT	
		Parent No.:			AND APPRS AT SINKING CREEK 2.0 NW OF US-31W (B11)	BRO	С	2003		\$900,000	
	1996	03 - 1052.00			Milepoints: From: 11.217 To: 11.317				Total	\$900,000	
					Scope: BRIDGE REPLACEMENT(P)						
SIMPSON	2002	03 _ 8102.00	KY-100		TURNING LANE ON KY-100 IN FRONT OF THE E. INDUSTRIAL	FUNDING PH			KYTC YEAR	AMOUNT	
	2002	Parent No.: 03 - 8102.00			PARK NEAR THE INTERSECTION OF	SP	С	2003		\$500,000	
					KY-100 AND I-65. (02CCN) Milepoints: From: 13 To: 13.3				Total	\$500,000	
					Scope: SAFETY(P)						
SPENCER	1998	05 <u>347.00</u>	KY-44	2.000	MT. WASHINGTON-TAYLORSVILLE RD; CONSTRUCT CONNECTOR	FUNDING PH			KYTC YEAR	AMOUNT	
	1998	Parent No.: 98 05 _ 347.00	0			FROM KY44 WEST TO KY55 NORTH OF TAYLORSVILLE	STP STP	D R	2005 2007		\$1,000,000
					Milepoints: From: To:	STP	к U	2007		\$1,500,000 \$1,000,000	
					Scope: NEW ROUTE(O)		-		Total	\$3,500,000	
SPENCER	2000	05 _ 1022.00	KY-3192	.100	REPLACE BRIDGE & APPROACHES	FUNDING PH	HASE G	A YEAR	KYTC YEAR	AMOUNT	
	2000	Parent No.:			AT PLUM CREEK 0.9MI NW KY-1319 (B14).	BRX	R	2003		\$30,000	
	2000	05 - 1022.00			Milepoints: From: 2.776 To: 2.876	BRX	U	2003		\$15,000	
					Scope: BRIDGE REPLACEMENT(P)	BRX	С	2004	Tatal	\$309,000	
									Total	\$354,000	
SPENCER	2000	05 _ 1033.00	KY-55	.200	REPLACE SALT RIVER BRIDGE IN	FUNDING PH	HASE G	A YEAR	KYTC YEAR	AMOUNT	
		Parent No.:			TAYLORSVILLE (B04).	BRO	D	2003		\$350,000	
	2000	05 _ 1033.00			Milepoints: From: 6.234 To: 6.434	BRO	R	2005		\$800,000	
					Scope: BRIDGE REPLACEMENT(P)	BRO	U	2005		\$400,000	
						BRO	С	2007	T	\$4,000,000	
									Total	\$5,550,000	
TAYLOR	1998	04 - 114.00	KY-210	.700	WIDEN KY-210 FROM US-68 TO	FUNDING PH	HASE G	A YEAR	KYTC YEAR	AMOUNT	
-		Parent No.:			NEW CONNECTOR IN CAMPBELLSVILLE.	SP	D	2004		\$350,000	
	1998	04 - 114.00			Milepoints: From: 16.184 To: 16.884				Total	\$350,000	
					Scope: MAJOR WIDENING(O)						
			KV 70	400	CAMPBELLSVILLE-MANNSVILLE:		1405 3				
TAYLOR	1996	04 _ 1053.00 Parent No.:	KY-70	.100	BRIDGE AND APPRS AT DUTTONS				KYTC YEAR	AMOUNT	
	1996	04 _ 1053.00			CREEK 1.5 NE OF KY-1798 AT ACTON (B08)	BRO	С	2002	Total	\$500,000	
					Milepoints: From: 8.158 To: 8.258				Total	\$500,000	
					Scope: BRIDGE REPLACEMENT(P)						

Page: 112 21 AUG 2002

COUNTY	IT	EM NO. & PARENT NO	ROUTE	LENGT	H DESCRIPTION	FUND-S	CHEDULING I	NFORMATION	
TAYLOR	2000	04 _ 1056.00	KY-3211	.100	REPLACE BRIDGE AT TRACE FORK	FUNDING PHA	SE GA YEAR	KYTC YEAR	AMOUNT
	2000	Parent No.:			1.9 MILES WEST OF US68/KY55	L	2004		\$75,000
	2000	04 - 1056.00			JUNCTION (B52)		R 2005		\$100,000
					Milepoints: From: 3.39 To: 3.49		J 2005		\$100,000
					Scope: BRIDGE REPLACEMENT(P)		C 2006		\$200,000
							2000	Total	\$475,000
									
TAYLOR	2002	04 _ 1058.00	CR-1236	.100	REPLACE BRIDGE OVER GREEN RIVER (C15) 0.75MI SW OF N-JCT.	FUNDING PHA	ASE GA YEAR	KYTC YEAR	AMOUNT
		Parent No.:			KY-55. (SR=24.3)	BRZ I	2004		\$200,000
	2002	04 - 1058.00)0		Milepoints: From: To:	BRZ I	R 2006		\$50,000
					Scope: BRIDGE REPLACEMENT(P)	BRZ (2007		\$1,000,000
								Total	\$1,250,000
FODD	2000	02 4058 00	CR-1234	.100	REPLACE BRIDGE & APPROACHES	FUNDING PHA		KYTC YEAR	AMOUNT
	2000	03 _ 1058.00 Parent No.:	0111204	.100	AT BRANCH OF WEST FORK RED	L		ATTO TEAR	
	2000	03 - 1058.00			RIVER 1.8MI SW US-68 (C22)		R 2003		\$50,000
	_,				Milepoints: From: To:		J 2003		\$25,000
					Scope: BRIDGE REPLACEMENT(P)	BRZ (2004		\$300,000
								Total	\$375,000
TRIGG	1996	01 _ 180.10	US-68	1.358	CADIZ-AURORA; FR 200 METERS	FUNDING PHA	SE GA YEAR	KYTC YEAR	AMOUNT
		Parent No.:			W OF KY-1489 TO 200 METERS W		2002		\$1,000,000
	1996	01 - 180.10			OF PETE LIGHT SPRING RD.		R 2002		\$1,050,000
					Milepoints: From: 11.382 To: 12.74		J 2004		\$2,380,000
					Scope: MAJOR WIDENING(O)		C 2008		\$13,300,000
								Total	\$17,730,000
TRIGG 199 199	1996	01 _ 180.11	US-68	3.110	CADIZ-AURORA; FR 200 METERS W OF PETE LIGHT SPRING RD.TO	FUNDING PHA	SE GA YEAR	KYTC YEAR	AMOUNT
		Parent No.:			CADIZ BYPASS (GRADE, DRAIN &	NH I	R 2004		\$1,200,000
	1996	01 _ 180.11			SURFACE)	NH U	J 2005		\$2,200,000
					Milepoints: From: 12.74 To: 16.35	NH (2008		\$8,900,000
					Scope: MAJOR WIDENING(O)			Total	\$12,300,000
TRIGG	1996	01 _ 180.51	US-68	S-68 1.630 CADIZ-AURORA; FR E END OF LAKE	FUNDING PHA	SE GA YEAR	KYTC YEAR	AMOUNT	
	1990	Parent No.:			BARKLEY BRIDGE TO 200 METERS				
	1996	01 _ 180.51			W OF KY-1489	-	R 2007 J 2007		\$4,900,000
					Milepoints: From: 8.284 To: 11.382		2007 C 2008		\$2,000,000 \$8,200,000
					Scope: MAJOR WIDENING(O)		2008	T -1-1	
								Total	\$15,100,000
TRIGG	1996	01 _ 180.52	US-68	5.180	CADIZ-AURORA; FR 100 METERS W	FUNDING PHA	SE GA YEAR	KYTC YEAR	AMOUNT
		Parent No.:			OF THE TRACE TO W END OF BARKLEY BRIDGE	NH I	R 2002		\$150,000
	1996	01 - 180.52					J 2002		\$1,500,000
					Milepoints: From: 3.046 To: 8.284 Scope: MAJOR WIDENING(O)	SP (2004		\$25,600,000
					CODE. WINDON WIDENING(U)			Total	\$27,250,000
			110.00	0.055				10.000	
TRIGG	1996	01 _ 180.53	US-68	2.650	CADIZ-AURORA; FR AURORA TO 100 METERS W OF TRACE	FUNDING PHA		KYTC YEAR	AMOUNT
MARSHALL	1000	Parent No.:			(EXCLUDES BRIDGE OVER KY	SP (2004		\$13,700,000
	1996	01 - 180.53			LAKE, SEE ITEM NO. 1-180.70)			Total	\$13,700,000
					Milepoints: From: 0 To: 3.046				
					Milepoints: From: 26.621 To: 28.085				
					Scope: MAJOR WIDENING(O)				
TRIGG	1996	01 _ 180.60	US-68	.900	CADIZ-AURORA; BRIDGE OVER	FUNDING PHA	SE GA YEAR	KYTC YEAR	AMOUNT
		Parent No.:			LAKE BARKLEY (TOTAL		2003		\$1,500,000
	1996	01 _ 180.60			CONSTRUCTION COST IS \$61 MILLION)		J 2000		\$150,000
					Milepoints: From: 8.284 To: 8.872		C 2006		\$10,000,000
					Scope: BRIDGE REPLACEMENT(P)			Total	\$11,650,000
								(Ulai	

Page: 113 21 AUG 2002

COUNTY	ITI	EM NO. & PARENT NO	ROUTE	LENGT	H DESCRIPTION	FU	ND-SCH	EDULING II	NFORMATION	
TRIGG	1996	01 _ 180.61	US-68	.900	CADIZ-AURORA; BRIDGE OVER	FUNDING	PHASE	GA YEAR	KYTC YEAR	AMOUNT
		Parent No .:			LAKE BARKLEY (ADDITIONAL FUNDING FOR C PHASE)	BRO	С	2007		\$10,000,000
	1996	01 - 180.60			Milepoints: From: 8.284 To: 8.872				Total	\$10,000,000
					Scope: PREFINANCD CONVRSN(P)					
RIGG	1998	01 _ 180.62	US-68	.900	CADIZ-AURORA; BRIDGE OVER LAKE BARKLEY (ADDITIONAL	FUNDING	PHASE	GA YEAR	KYTC YEAR	AMOUNT
	1996	Parent No.: 01 - 180.60			FUNDING FOR C PHASE)	BRO	С	2008		\$15,000,000
	1990	01 - 100.00			Milepoints: From: 8.284 To: 8.872				Total	\$15,000,000
					Scope: PREFINANCD CONVRSN(P)					
RIGG	1996	01 1120.00	KY-139	.288	CADIZ-EDDYVILLE BR & APPRS AT			GA YEAR	KYTC YEAR	AMOUNT
RIGG	1990	01 _ 1120.00 Parent No.:	100	.200	MUDDY FORK BRANCH 2.5 N OF	BRO	C	2002	2003	\$2,420,000
	1996	01 _ 1120.00			KY-124 (B01)	BRU	C	2002	Total	
					Milepoints: From: 20.595 To: 20.883				TOLAI	\$2,420,000
					Scope: BRIDGE REPLACEMENT(P)					
RIGG	1996	01 _ 1131.00	KY-272	.100	CADIZ-CALEDONIA-HOPKINSVILLE;	FUNDING	PHASE	GA YEAR	KYTC YEAR	AMOUNT
		Parent No.:			BRIDGE AND APPROACHES AT LITTLE RIVER 2.3 E OF JCT. KY-139	BRX	R	2002		\$300,000
	1996	01 - 1131.00			(B11)	BRX	U	2002		\$300,000
					Milepoints: From: 5.839 To: 5.939	BRX	С	2004		\$2,500,000
					Scope: BRIDGE REPLACEMENT(P)				Total	\$3,100,000
RIMBLE	2000	05 _ 135.80	US-421	.600	NEW MILTON-MADISON BRIDGE AND APPROACHES (ALTERNATE			GA YEAR	KYTC YEAR	AMOUNT
	1996	Parent No.: 05 _ 135.70			3C)	BRO	D	2005		\$6,000,000
	1550	100.10			Milepoints: From: 18.687 To: 19.287				Total	\$6,000,000
					Scope: BRIDGE REPLACEMENT(P)					
RIMBLE	2000	05 _ 147.00	US-421	7.500	SCOPING STUDY FOR US-421			GA YEAR	KYTC YEAR	AMOUNT
ENRY	2000	Parent No.:	00 121	1.000	FROM I-71 TO BEDFORD.	SP	P	2003	KITO ILAK	\$200,000
	2000	05 - 147.00			Milepoints: From: 0 To: 6.702	55	г	2003	Total	
					Milepoints: From: 24.281 To: 25.144				lotar	\$200,000
					Scope: SCOPING STUDY DP (O)					
RIMBLE	1998	05 _ 5003.00	US-42	.300	CORRECT ROCKFALL HAZARD @	FUNDING	PHASE	GA YEAR	KYTC YEAR	AMOUNT
	1000	Parent No.:			MP 10.6 TO 10.9	SP	C	2002		\$500,000
	1998	05 - 5003.00			Milepoints: From: 10.6 To: 10.9	0.	Ū	2002	Total	\$500,000
					Scope: ROCKFALL MITIGTN(P)					\$300,000
JNION	1998	02 - 79.20	US-60	5.600	PADUCAH-HENDERSON;	FUNDING	PHASE	GA YEAR	KYTC YEAR	AMOUNT
		Parent No.:			RECONSTRUCT US60 FROM	SP	D	2004		\$1,800,000
	1996	02 - 79.00			WAVERLY TO CORYDON	SP	R	2004		\$4,000,000
					Milepoints: From: 23.8 To: 26.069 Scope: RECONSTRUCTION(O)	SP	U	2006		\$2,000,000
									Total	\$7,800,000
JNION	1998	02 _ 102.00	KY-56	.600	POWER WASH AND PAINT THE KY 56 BRIDGE OVER THE OHIO RIVER	FUNDING		GA YEAR	KYTC YEAR	AMOUNT
	1996	Parent No.: 99 - 299.00			BETWEEN UNION COUNTY,	STP	С	2002		\$2,500,000
	1330	33 - 299.00			KENTUCKY AND SHAWNEETOWN, ILLINOIS (THIS BRIDGE IS 100%				Total	\$2,500,000
					OWNED AND MAINTAINED BY					
					KENTUCKY)					
					Milepoints: From: 0 To: .606 Scope: BRIDGE PAINTING(P)					
INION	1996	02 _ 122.01	US-60	3.700	PADUCAH-HENDERSON; MORGANFIELD BYPASS TO	FUNDING	PHASE	GA YEAR	KYTC YEAR	AMOUNT
	1006	Parent No.:			WAVERLY	STP	R	2004		\$3,100,000
	1996	02 - 122.01			(M)	STP	U	2005		\$2,175,000
					Milepoints: From: 17.8 To: 21.5	STP	С	2007	-	\$8,000,000
					Scope: MAJOR WIDENING(O)				Total	\$13,275,000

Page: 114 21 AUG 2002

COUNTY	п	EM NO. & PARENT NO	ROUTE	LENGT	H DESCRIPTION	FUND-SCHEDULING INFORMATION	
UNION	2002 1996	02 _ 122.02 Parent No.: 02 _ 122.01	US-60	3.700	PADUCAH-HENDERSON; MORGANFIELD BYPASS TO WAVERLY. (ADDITIONAL FUNDING FOR C PHASE) Milepoints: From: 17.8 To: 21.5 Scope: PREFINANCD CONVRSN(O)	FUNDING PHASE GA YEAR KYTC YEAR AMOUNT STP C 2008 \$6,300,000 Total \$6,300,000	
UNION	1996 1996	02 _ 123.01 Parent No.: 02 _ 123.01	US-60	2.300	PADUCAH-HENDERSON; WAVERLY BYPASS Milepoints: From: To: Scope: BYPASS(O)	FUNDING PHASE GA YEAR KYTC YEAR AMOUNT STP R 2004 \$1,250,000 STP U 2004 \$750,000 STP C 2005 \$9,000,000 Total \$11,000,000	0 0
JNION	2000 2000	02 _ 139.00 Parent No.: 02 _ 139.00	US-60	2.100	CONSTRUCT NEW US-60 BYPASS OF SULLIVAN. Milepoints: From: 1.398 To: 1.6 Scope: NEW ROUTE(O)	FUNDING PHASE GA YEAR KYTC YEAR AMOUNT STP D 2006 \$800,000 Total \$800,000	
UNION	2000 1996	02 _ 147.00 Parent No.: 99 _ 302.01	US-60	.600	INSTALL TRAFFIC SIGNAL SYSTEMS ON US-60 IN MORGANFIELD FROM EAST MAIN STREET, NE TO EAST WAVERLY STREET. (2000BOP) Milepoints: From: 16.339 To: 16.937 Scope: SIGNAL SYS IMPROVE(P)	FUNDING PHASE GA YEAR KYTC YEAR AMOUNT STP C 2002 \$70,000 Total \$70,000	
NOIN	2000 1996	02 _ 310.01 Parent No.: 02 _ 310.00	KY-56	9.700	KY-56 FROM KY-109 AT THE ROCKS, EAST TO KY-130 WCL OF MORGANFIELD, INCLUDING A BYPASS AROUND SPRING GROVE. Milepoints: From: 2.723 To: 12.415 Scope: MINOR WIDENING(O)	FUNDING PHASE GA YEAR KYTC YEAR AMOUNT SP D 2005 \$1,500,000 Total \$1,500,000	
NOIN	2000 2000	02 _ 1034.00 Parent No.: 02 _ 1034.00	CR-1244	.100	REPLACE BRIDGE & APPROACHES AT DENNIS ONAN DITCH 1.5MI NW KY-109 (C32). Milepoints: From: To: Scope: BRIDGE REPLACEMENT(P)	FUNDING PHASE GA YEAR KYTC YEAR AMOUNT BRZ U 2002 \$50,000 BRZ C 2003 \$425,000 Total \$475,000 \$475,000	0
NOIN	2002 2002	02 _ 8102.00 Parent No.: 02 _ 8102.00	US-60	10.700	PLANNING STUDY TO CONSTRUCT 4 LANES ON US-60 FROM STURGIS TO MORGANFIELD. (02CCN) Milepoints: From: 5.671 To: 16.339 Scope: SCOPING STUDY(O)	FUNDING PHASE GA YEAR KYTC YEAR AMOUNT SP P 2003 \$250,000 Total \$250,000	
WARREN EDMONSON	2000 2000	03 _ 7.70 Parent No.: 03 _ 7.50	I-65	1.430	TENN. STATE LINE- ELIZABETHTOWN; RECONSTRUCT AND WIDEN TO 6-LANES FROM 0.34MI S OF THE BARREN COUNTY LINE TO KY1339. (IM SHARE) (2000BOP) Milepoints: From: 42.55 To: 42.89 Milepoints: From: 43.307 To: 43.979 Scope: MAJOR WIDENING(O)	FUNDING PHASE GA YEAR KYTC YEAR AMOUNT IM C 2002 \$4,000,000 Total \$4,000,000	
WARREN EDMONSON	2000 2000	03 _ 7.80 Parent No.: 03 _ 7.60	I-65	1.430	TENN. STATE LINE- ELIZABETHTOWN; RECONSTRUCT AND WIDEN TO 6-LANES FROM 0.34MI S OF THE BARREN COUNTY LINE TO KY1339. (NH SHARE) (2000BOP) Milepoints: From: 42.55 To: 42.89 Milepoints: From: 43.307 To: 43.979 Scope: MAJOR WIDENING(O)	FUNDING PHASE GA YEAR KYTC YEAR AMOUNT NH C 2002 \$6,000,000 Total \$6,000,000	

Page: 115 21 AUG 2002

COUNTY	IT	EM NO. & PARENT NO	ROUTE	LENGT	H DESCRIPTION	FUND-SCHEDULING INFORMATION
WARREN	1998 1998	03 _ 9.00 Parent No.: 03 _ 9.00	I-65	7.300	TENN. STATE LINE- ELIZABETHTOWN; WIDEN I-65 TO 6- LANES FROM SIMS RD TO SOUTH OF THE BARREN RIVER BRIDGES (NH SHARE)(2000BOP)	FUNDING PHASE GA YEAR KYTC YEAR AMOUNT NH C 2003 \$12,800,000 Total \$12,800,000
					Milepoints: From: 19.14 To: 26.456 Scope: MAJOR WIDENING(O)	
WARREN	2000 1998	03 _ 9.01 Parent No.: 03 _ 9.00	I-65	7.300	TENN. STATE LINE- ELIZABETHTOWN; WIDEN I-65 TO 6- LANES FROM SIMS RD TO SOUTH OF THE BARREN RIVER BRIDGES. (IM SHARE) Milepoints: From: 19.14 To: 26.456	FUNDING PHASE GA YEAR KYTC YEAR AMOUNT IM C 2003 \$11,000,000 Total \$11,000,000
					Scope: MAJOR WIDENING(O)	
WARREN	2002 1998	03 - 9.03 Parent No.: 03 - 9.00	I-65	7.300	TENN. STATE LINE- ELIZABETHTOWN; WIDEN I-65 TO 6- LANES FROM SIMS RD TO SOUTH OF THE BARREN RIVER BRIDGES. (ADDITIONAL 'NH' FUNDING FOR C PHASE) Milepoints: From: 19.14 To: 26.456 Scope: PREFINANCD CONVRSN(O)	FUNDING PHASE GA YEAR KYTC YEAR AMOUNT NH C 2004 \$12,000,000 Total \$12,000,000
VARREN	2002 2002	03 _ 16.00 Parent No.: 03 _ 16.00	I-65		CONSTRUCT NEW INTERCHANGE ON I-65 TO ACCOMODATE MAJOR DEVELOPMENT POSSIBILITIES NORTH OF BOWLING GREEN. Milepoints: From: To: Scope: NEW INTERCHANGE(O)	FUNDING PHASE GA YEAR KYTC YEAR AMOUNT NH D 2002 \$1,000,000 NH R 2003 2006 \$2,000,000 NH U 2003 2006 \$1,500,000 NH U 2004 2007 \$5,000,000 NH C 2004 2007 \$5,000,000 Total \$9,500,000 \$9,500,000 \$3,500,000
VARREN	2002 2002	03 _ 16.01 Parent No.: 03 _ 16.00	I-65		CONSTRUCT NEW INTERCHANGE ON I-65 TO ACCOMODATE MAJOR DEVELOPMENT POSSIBILITIES NORTH OF BOWLING GREEN. (ADDITIONAL FUNDING FOR C PHASE) Milepoints: From: To:	FUNDING PHASE GA YEAR KYTC YEAR AMOUNT NH C 2005 2008 \$10,000,000 Total \$10,000,000
VARREN	2002 2002	03 _ 16.02 Parent No.: 03 _ 16.00	I-65		Scope: PREFINANCD CONVRSN(O) CONSTRUCT NEW INTERCHANGE ON I-65 TO ACCOMODATE MAJOR DEVELOPMENT POSSIBILITIES NORTH OF BOWLING GREEN. (ADDITIONAL FUNDING FOR C PHASE) Milepoints: From: To: Scope: PREFINANCD CONVRSN(O)	FUNDING PHASE GA YEAR KYTC YEAR AMOUNT NH C 2006 2008 \$10,000,000 Total \$10,000,000
VARREN	2002 2002	03 - 17.00 Parent No.: 03 - 17.00	I-65	.500	RECONSTRUCT I-65/US-231 (SCOTTSVILLE ROAD) INTERCHANGE AT BOWLING GREEN. (02CCR) Milepoints: From: 22.088 To: 22.624 Scope: I-CHANGE RECONST(O)	FUNDING PHASE GA YEAR KYTC YEAR AMOUNT IM D 2003 \$700,000 IM R 2005 \$200,000 IM U 2005 \$300,000 IM C 2007 \$12,000,000 Total \$13,200,000 \$13,200,000
VARREN	1996 1996	03 _ 53.00 Parent No.: 03 _ 53.00	-	1.900	EXTENSION OF WILLIAM H. NATCHER PARKWAY TO US-231 AT DYE FORD RD. Milepoints: From: To: Scope: NEW ROUTE(O)	FUNDING PHASE GA YEAR KYTC YEAR AMOUNT NH R 2003 \$4,000,000 NH U 2003 \$1,000,000 NH C 2005 \$5,000,000 Total \$10,000,000 \$10,000,000
VARREN	1998 1996	03 _ 53.01 Parent No.: 03 _ 53.00	-	1.900	EXTENSION OF WILLIAM H. NATCHER PARKWAY TO US-231 AT DYE FORD RD. (ADDITIONAL FUNDING FOR C PHASE) Milepoints: From: To: Scope: PREFINANCD CONVRSN(O)	FUNDING PHASE GA YEAR KYTC YEAR AMOUNT NH C 2006 \$5,000,000 Total \$5,000,000

Page: 116 21 AUG 2002

COUNTY	ITI	EM NO. & PARENT NO	ROUTE	LENGT	H DESCRIPTION	FUND-SCHEDULING INFORMATION
WARREN	2002 1996	03 _ 53.02 Parent No.: 03 _ 53.00	-	1.900	EXTENSION OF WILLIAM H. NATCHER PARKWAY TO US-231 AT DYE FORD RD. (ADDITIONAL FUNDING FOR C PHASE)	FUNDING PHASE GA YEAR KYTC YEAR AMOUNT NH C 2007 \$11,000,000 Total \$11,000,000
					Milepoints: From: To: Scope: PREFINANCD CONVRSN(O)	
WARREN	2002 1996	03 _ 53.03 Parent No.: 03 _ 53.00	-	1.900	EXTENSION OF WILLIAM H. NATCHER PARKWAY TO US-231 AT DYE FORD RD. (ADDITIONAL FUNDING FOR C PHASE)	FUNDING PHASE GA YEAR KYTC YEAR AMOUNT NH C 2008 \$3,000,000 Total \$3,000,000
					Milepoints: From: To: Scope: PREFINANCD CONVRSN(O)	¢0,000,000
WARREN	2000 2000	03 _ 109.00 Parent No.: 03 _ 109.00	KY-101	2.700	RECONSTRUCT KY-101 FROM SMITHS GROVE NORTH TO US-31W (00CCR)	FUNDING PHASE GA YEAR KYTC YEAR AMOUNT STP R 2005 \$1,250,000 STP U 2005 \$800,000
					Milepoints: From: 8.979 To: 11.641 Scope: RECONSTRUCTION(O)	STP U 2005 \$800,000 Total \$2,050,000
WARREN	2000 2000	03 _ 110.00 Parent No.: 03 _ 110.00	KY-185	5.600	RECONSTRUCT KY-185 FROM NORTH OF THE JUNCTION WITH KY 263 NEAR RICHARDSVILLE (MP 6.6) TO THE BUTLER COUNTY LINE (MP 12.19). (02CCR)	FUNDING PHASE GA YEAR KYTC YEAR AMOUNT STP D 2005 \$1,250,000 Total \$1,250,000
					Milepoints: From: 6.6 To: 12.19 Scope: PE & ENVIRONMENTAL(O)	
WARREN	1996 1996	03 _ 146.31 Parent No.: 03 _ 146.31	US-231	3.500	SCOTTSVILLE-BOWLING GREEN FR OLD SCOTTSVILLE RD AT ALVATON TO NEAR ALLEN-WARREN CO. LINE	FUNDING PHASE GA YEAR KYTC YEAR AMOUNT STP C 2003 \$6,000,000
					(SURFACE) Milepoints: From: .3 To: 3.702 Scope: SURFACE(O)	Total \$6,000,000
WARREN	2000	03 _ 252.60 Parent No.:	KY-234		CEMETERY ROAD LANDSCAPING (2000BOP)	FUNDING PHASE GA YEAR KYTC YEAR AMOUNT STP C 2002 \$600,000
	1996	03 - 252.00			Milepoints: From: 9.747 To: 12.13 Scope: TRANSP ENHANCEMENT(P)	Total \$600,000
WARREN	1996	03 _ 290.01 Parent No.:	KY-880	XY-880 2.800	LOVERS LANE, MAJOR WIDENING FROM US-231 TO KY-234	FUNDING PHASE GA YEAR KYTC YEAR AMOUNT SP U 2003 \$2,400,000
	1996	03 - 290.01			Milepoints: From: 3.646 To: 6.426 Scope: MAJOR WIDENING(O)	SP C 2005 \$10,000,000 Total \$12,400,000
WARREN	1996	03 _ 310.00	-	.400	EXTEND BOWLING GREEN BYPASS (KY 880) FR KY-185 TO 7TH AND	FUNDING PHASE GA YEAR KYTC YEAR AMOUNT
	1996	Parent No.: 03 - 310.00			COLLEGE ST INTERSECTION. Milepoints: From: To: Scope: NEW ROUTE(O)	SP C 2004 \$5,000,000 Total \$5,000,000
WARREN	1996 1996	03 _ 312.00 Parent No.: 03 _ 312.00	US-31W	1.670	MAJOR WIDENING FROM NORTH OF CAMPBELL LANE TO 4 LANE SECTION NEAR THE NATCHER PARKWAY IN BOWLING GREEN.	FUNDING PHASE GA YEAR KYTC YEAR AMOUNT STP R 2002 \$3,600,000 STP U 2003 \$2,890,000
					Milepoints: From: 9.132 To: 10.801 Scope: MAJOR WIDENING(O)	STP C 2004 2005 \$6,500,000 Total \$12,990,000
WARREN	1998	00 2 010.00	KY-2158	3.400	WIDEN CUMBERLAND TRACE FROM US-231 TO CEMETERY	FUNDING PHASE GA YEAR KYTC YEAR AMOUNT
	1998	Parent No.: 03 - 316.00			ROAD (KY 234) "DESIGN BEING DONE UNDER 3-252.00" Milepoints: From: 0 To: 3.441	SP U 2003 \$2,000,000 SP C 2006 \$8,500,000 Total \$10,500,000

Page: 117 21 AUG 2002

COUNTY	ITI	EM NO. & PARENT NO	ROUTE	LENGT	H DESCRIPTION	FUND-SCHEDULING INFORMATION
WARREN	1998 1998	03 _ 317.00 Parent No.: 03 _ 317.00	US-31W	2.100	BOWLING GREEN-FRANKLIN ROAD; WIDEN US31W WEST OF THE NATCHER PARKWAY TO DILLARD ROAD. Milepoints: From: 6.684 To: 8.788	FUNDING PHASE GA YEAR KYTC YEAR AMOUNT STP D 2003 \$750,000 STP R 2005 \$2,000,000 STP U 2005 \$1,500,000
					Scope: MAJOR WIDENING(O)	STP C 2007 \$8,500,000 Total \$12,750,000
WARREN	2002 2002	03 _ 8103.00 Parent No.: 03 _ 8103.00	US-31W	.100	TURNING LANE AT THE INTERSECTION OF US-31W SOUTH AND ELROD ROAD. (02CCN) Milepoints: From: 8.4 To: 8.5 Scope: SAFETY(P)	FUNDING PHASE GA YEAR KYTC YEAR AMOUNT NH C 2003 \$100,000 Total \$100,000
WARREN	2002 2002	03 - 8104.00 Parent No.: 03 - 8104.00	US-231	.200	CORRECT CURVE ON US-231 AT MP 23.9 TO MP 24.1. (02CCN) Milepoints: From: 23.9 To: 24.1 Scope: SAFETY(P)	FUNDING PHASE GA YEAR KYTC YEAR AMOUNT SP D 2003 \$70,000 Total \$70,000
WASHINGTON	1996 1996	04 _ 103.05 Parent No.: 04 _ 103.05	US-150	3.500	SPRINGFIELD-DANVILLE FR KY-555 EXTENDING SE 3.5 MILES TO 1500' W OF MILL CR. ON EXISTING US-150 Milepoints: From: To: Scope: RELOCATION(O)	FUNDING PHASE GA YEAR KYTC YEAR AMOUNT STP C 2002 \$4,200,000 Total \$4,200,000
WASHINGTON ANDERSON	1996 1996	04 _ 284.01 Parent No.: 04 _ 284.01	KY-555	7.800	EXTEND KY-555 FROM BLUEGRASS PKWY NORTH TO KY-248 N OF US- 62. (02CCR) Milepoints: From: To: Milepoints: From: To: Scope: NEW ROUTE(O)	FUNDING PHASE GA YEAR KYTC YEAR AMOUNT STP C 2003 \$10,000,000 Total \$10,000,000
WASHINGTON ANDERSON	2000 1996	04 - 284.02 Parent No.: 04 - 284.01	KY-555	7.800	EXTEND KY-555 FROM BLUEGRASS PKWY NORTH TO KY-248 N OF US- 62 (ADDITIONAL FUNDING FOR C PHASE) Milepoints: From: To: Milepoints: From: To: Scope: PREFINANCD CONVRSN(O)	FUNDING PHASE GA YEAR KYTC YEAR AMOUNT STP C 2006 \$11,300,000 Total \$11,300,000
VASHINGTON	2000 1998	04 _ 307.01 Parent No.: 04 _ 307.00	US-150	3.000	BARDSTOWN-SPRINGFIELD; CONSTRUCT SPRINGFIELD NORTHWEST BYPASS. (02CCR) Milepoints: From: To: Scope: NEW ROUTE(O)	FUNDING PHASE GA YEAR KYTC YEAR AMOUNT STP D 2003 \$500,000 STP R 2004 \$2,000,000 STP U 2005 \$500,000 STP C 2006 \$5,000,000 Total \$8,000,000 \$8,000,000
VASHINGTON	2002 2000	04 _ 307.02 Parent No.: 04 _ 307.01	US-150	3.000	BARDSTOWN-SPRINGFIELD; CONSTRUCT SPRINGFIELD NORTHWEST BYPASS. (ADDITIONAL FUNDING FOR C PHASE)	FUNDING PHASE GA YEAR KYTC YEAR AMOUNT STP C 2008 \$5,000,000 Total \$5,000,000
VASHINGTON	2000 2000	04 _ 1004.00 Parent No.: 04 _ 1004.00	KY-1584	.100	Milepoints: From: To: Scope: PREFINANCD CONVRSN(O) REPLACE BRIDGE & APPROACHES AT POORHOUSE BRANCH 1.0MI S KY-555 (B42). Milepoints: From: .806 To: .906 Scope: BRIDGE REPLACEMENT(P)	FUNDING PHASE GA YEAR KYTC YEAR AMOUNT BRX R 2002 \$20,000 BRX U 2002 \$10,000 BRX C 2003 \$170,000 Total \$200,000
VASHINGTON BOYLE	1996 1996	07 _ 334.10 Parent No.: 07 _ 334.10	US-150	3.500	SPRINGFIELD-DANVILLE FR 1.0 W OF KY-442 TO 1.6 E OF WASHINGTON CO. LINE. Milepoints: From: 19.456 To: 21.359 Milepoints: From: 0 To: 1.6 Scope: MAJOR WIDENING(O)	FUNDING PHASE GA YEAR KYTC YEAR AMOUNT SP C 2002 \$10,700,000 Total \$10,700,000

Page: 118 21 AUG 2002

COUNTY	ITI	EM NO. & PARENT NO	ROUTE	LENGT	H DESCRIPTION	FUN	ID-SCHE	EDULING IN	FORMATION		
WAYNE	2000	08 _ 109.00	KY-90	18.300	RECONSTRUCT KY-90 TO ADD	FUNDING	PHASE	GA YEAR	KYTC YEAR	AMOUNT	
PULASKI		Parent No.:			PASSING LANES AT SELECTED	SP	R	2002		\$1,250,000	
	2000	08 - 109.00			LOCATIONS BETWEEN MONTICELLO AND BURNSIDE	SP	U	2003		\$500,000	
					Milepoints: From: 11.034 To: 25.235	SP	С	2004		\$2,500,000	
					Milepoints: From: 0 To: 4.16				Total	\$4,250,000	
					Scope: SAFETY(P)					ψ 1 ,230,000	
						[
NAYNE	2000	08 _ 110.00 Parent No.:	-		WIDEN WASHMAN LANE FROM COLUMBIA AVENUE TO THE	FUNDING			KYTC YEAR	AMOUNT	
	2000	08 _ 110.00			BYPASS IN MONTICELLO.	SP	D	2005		\$100,000	
					Milepoints: From: To:	SP	R	2006		\$300,000	
					Scope: MINOR WIDENING(O)	SP	U	2006		\$110,000	
									Total	\$510,000	
VAYNE	2000	08 _ 1021.00	KY-1275	.100	REPLACE BRIDGE & APPROACHES	FUNDING	PHASE	GA YEAR	KYTC YEAR	AMOUNT	
	2000	Parent No.:			AT ELK SPRING CREEK 1.1MI E KY-	BRX	R	2002		\$60,000	
	2000	08 - 1021.00			3106 (B31).	BRX	к U	2002		\$60,000	
					Milepoints: From: 2.728 To: 2.828	BRX	c	2002		\$750,000	
					Scope: BRIDGE REPLACEMENT(P)		5	2000	Total		
									Total	\$910,000	
VEBSTER	2000	02 _ 143.00	US-41A	4.000	CONSTRUCT US 41A BYPASS OF	FUNDING	PHASE	GA YEAR	KYTC YEAR	AMOUNT	
		Parent No.:			DIXON	STP	D	2007		\$1,500,000	
	2000	02 _ 143.00			Milepoints: From: 8.363 To: 12.363				Total		
					Scope: NEW ROUTE(O)				rotai	\$1,500,000	
NEBSTER	2000	02 _ 1054.00	KY-270	.100	REPLACE BRIDGE & APPROACHES	FUNDING	PHASE	GA YEAR	KYTC YEAR	AMOUNT	
	2000	Parent No.:			OVER BRANCH OF CRAB	BRX	R	2004		\$40,000	
200	2000	02 - 1054.00			ORCHARD CREEK 0.4MI SOUTHEAST OF THE JUNCTION	BRX	Ŭ	2004		\$40,000	
					WITH KY-132 (B48)	BRX	c	2004		\$650,000	
					Milepoints: From: 6.01 To: 6.11	DIX	0	2005	Total		
					Scope: BRIDGE REPLACEMENT(P)				TOLAI	\$790,000	
			10/ 0000	100		[
WEBSTER	2002	02 _ 8103.00	KY-2838	.100	BRIDGE IMPROVEMENT ON KY- 2838 AT MILEPOINT 0.957. (02CCN)	FUNDING		GA YEAR	KYTC YEAR	AMOUNT	
	2002	Parent No.: 02 _ 8103.00			Milepoints: From: .9 To: 1	BRX	С	2003		\$126,500	
	2002	02 _ 0103.00			Scope: BRIDGE REPLACEMENT(P)				Total	\$126,500	
WEBSTER	2002	02 - 8105.00	KY-2837	.100	IMPROVE BRIDGE AND APPROACHMENTS ON KY-2837 ON	FUNDING	PHASE	GA YEAR	KYTC YEAR	AMOUNT	
	2022	Parent No.:			MILEPOINT 2.550 AND EXTENDING	BRX	С	2003		\$112,000	
	2002	02 - 8105.00			NORTH OVER BISHOP DITCH.				Total	\$112,000	
					(02CCN)						
					Milepoints: From: 2.5 To: 2.6 Scope: BRIDGE REPLACEMENT(P)						
					(.)						
WHITLEY	2000	11 _ 14.80	I-75	8.650	TENN. STATE LINE-LEXINGTON; WIDEN I-75 TO 8 LANES FROM	FUNDING	PHASE	GA YEAR	KYTC YEAR	AMOUNT	
LAUREL	4000	Parent No.:			MP20.2 IN WHITLEY COUNTY TO	NH	R	2007		\$500,000	
	1998	11 _ 14.00			MP28.85, US25E NORTH OF CORBIN	NH	U	2007		\$500,000	
					(NH FUNDS)				Total	\$1,000,000	
					Milepoints: From: 20.2 To: 27.943 Milepoints: From: 27.943 To: 28.851						
					Scope: MAJOR WIDENING(O)						
VHITLEY	2002	11 _ 16.00	I-75		MINOR RECONSTRUCTION OF THE	FUNDING	PHASE	GA YEAR	KYTC YEAR	AMOUNT	
		Parent No.:			I-75 SOUTHBOUND EXIT RAMP AT EXIT 11 IN WHITLEY COUNTY.	KYD	С	2002		\$417,000	
	2002	2002 11 - 16.00			(02KYD)				Total	\$417,000	
					Milepoints: From: 10.5 To: 10.6					÷,000	
					Scope: RECONSTRUCTION(O)						

Page: 119 21 AUG 2002

COUNTY	п	EM NO. & PARENT NO	ROUTE	LENGT	H DESCRIPTION	FUND-SCHEDULIN	IG INFORMATION	
WHITLEY	1998 1998	11 _ 120.00 Parent No.: 11 _ 120.00	US-25W	5.200	WILLIAMSBURG TO GOLD BUG INTERCHANGE @ I-75; CONSTRUCT 3-LANE SECTIONS WHERE NECESSARY TO RELIEVE CONGESTION (98CCR) AND INCLUDING 11-5001.00 & 11-5002.00 WHICH ARE BEING COMBINED INTO THIS PROJECT.	FUNDING PHASE GA YE SP U 200 SP C 200)2	AMOUNT \$325,000 \$6,700,000 \$7,025,000
					Milepoints: From: 11 To: 16.19 Scope: RECONSTRUCTION(O)			
WHITLEY	2002 2002	11 _ 124.00 Parent No.: 11 _ 124.00	KY-92		RECONSTRUCT KY-92 FROM I-75 IN WHITLEY COUNTY TO THE WATERPARK. (02KYD) Milepoints: From: 10.3 To: 10.995 Scope: RECONSTRUCTION(O)	FUNDING PHASE GA YE	-	AMOUNT \$375,000 \$375,000
WHITLEY	2000 1996	11 _ 279.10 Parent No.: 08 _ 261.01	KY-92	4.070	US-27 TO I-75 (SECTION 3); FROM THE MCCREARY COUNTY LINE E TO CORNBREAD BRANCH. (PE, ENV & DE UNDER 8-261) Milepoints: From: 0 To: 4.4 Scope: RELOCATION(O)	FUNDING PHASE GA YE SP D 200 SP R 200 SP U 200 SP C 200)2)4)5	AMOUNT \$600,000 \$1,900,000 \$775,000 \$17,750,000 \$21,025,000
WHITLEY	2000 1996	11 _ 279.20 Parent No.: 08 _ 261.10	KY-92	6.600	US-27 TO I-75 (SECTION 4); FROM CORNBREAD BRANCH NEAR OLD JELLICO ROAD E TO I-75 (PRIORITY SECTION). (PE, ENV & DE UNDER 8- 261) Milepoints: From: 4.4 To: 11 Scope: RELOCATION(O)	FUNDING PHASE GA YE SP C 200		AMOUNT \$28,600,000 \$28,600,000
WHITLEY	1996 1996	11 _ 1048.00 Parent No.: 11 _ 1048.00	KY-779	.100	WILLIAMSBURG-MEADOW CREEK, BR & APPRS AT CUMBERLAND RIVER .75 W OF KY-11 (B77) Milepoints: From: 11.781 To: 11.881 Scope: BRIDGE REPLACEMENT(P)	FUNDING PHASE GA YE BRX R 200 BRX U 200 BRX C 200)2)2	AMOUNT \$40,000 \$20,000 \$1,000,000 \$1,060,000
WHITLEY KNOX	2000 2000	11 _ 1054.00 Parent No.: 11 _ 1054.00	KY-6	.100	REPLACE BRIDGE & APPROACHES AT CORN CREEK ON THE KNOX- WHITLEY COUNTY LINE (B73). Milepoints: From: 1.597 To: 1.647 Milepoints: From: 0 To: .05 Scope: BRIDGE REPLACEMENT(P)	FUNDING PHASE GA YE BRO R 200 BRO U 200 BRO C 200)4)4	AMOUNT \$85,000 \$40,000 \$465,000 \$590,000
WHITLEY	1998 1998	11 _ 5007.00 Parent No.: 11 _ 5007.00	US-25W	.100	CORRECT ROCKFALL HAZARD @ MP 2.7 TO 2.8 Milepoints: From: 2.7 To: 2.8 Scope: ROCKFALL MITIGTN(P)	FUNDING PHASE GA YE		AMOUNT \$50,000 \$50,000
WOLFE	2000 2000	10 . 1065.00 Parent No.: 10 . 1065.00	CR-1013	.100	REPLACE BRIDGE & APPROACHES AT RED RIVER .05MI S KY-191 (C04). (02CCR) Milepoints: From: To: Scope: BRIDGE REPLACEMENT(P)	FUNDING PHASE GA YE BRZ R 200 BRZ U 200 BRZ C 200 BRZ C 200)3)3	AMOUNT \$25,000 \$25,000 \$125,000 \$175,000
WOLFE	2002 2002	10 _ 8101.00 Parent No.: 10 _ 8101.00	KY-205		RECONSTRUCT KY-205 FROM THE WOLF/BREATHITT CO. LINE TO THE MOUNTAIN PARKWAY (PHASE 1). (02CCN) Milepoints: From: To: Scope: RECONSTRUCTION(O)	FUNDING PHASE GA YE		AMOUNT \$450,000 \$450,000

Page: 120 21 AUG 2002

KENTUCKY TRANSPORTATION CABINET SIX YEAR HIGHWAY PLAN FY- 2002 THRU FY- 2008

COUNTY ITEM NO. & PARENT NO DESCRIPTION FUND-SCHEDULING INFORMATION ROUTE LENGTH HILL AND CURVE CORRECTION ON WOLFE 10 _ 8102.00 KY-191 4.000 FUNDING PHASE GA YEAR KYTC YEAR AMOUNT 2002 KY-191 BETWEEN HAZEL GREEN Parent No .: SP D 2003 \$250,000 AND KY-205. (02CCN) 2002 10 _ 8102.00 Total \$250,000 Milepoints: From: 10.256 To: 14.298 Scope: SAFETY(P) WOODFORD KY-33 .200 RECONSTRUCT THE EXISTING FUNDING PHASE GA YEAR KYTC YEAR AMOUNT 2000 07 _ 911.00 KY33/KY169 INTERSECTION Parent No.: SP R 2002 \$250,000 LOCATED SOUTH OF VERSAILLES. 2000 07 _ 911.00 U 2002 \$150,000 (00CCR) SP SP С 2003 \$510,000 Milepoints: From: 10.505 To: 10.705 Scope: SAFETY(P) Total \$910,000 WOODFORD KY-1964 .480 CORRECT ROCKFALL HAZARD @ FUNDING PHASE GA YEAR KYTC YEAR AMOUNT 1998 07 _ 5005.00 MP 16.2 TO MP 16.68. (2000BOP) Parent No .: SP С 2005 \$1,500,000 07 _ 5005.00 Milepoints: From: 16.2 To: 16.68 1998 Total \$1,500,000 Scope: ROCKFALL MITIGTN(P) KY-1964 .480 FLOOD HAZARD MITIGATION ON FUNDING PHASE GA YEAR KYTC YEAR WOODFORD AMOUNT 2000 07 _ 5005.01 KY-1964 FROM MP 16.2 TO MP Parent No.: SC R 2002 \$200,000 16.68 (2000BOP) 1998 07 _ 5005.00 SC U 2002 \$100,000 Milepoints: From: 16.2 To: 16.68 Total \$300,000 Scope: SAFETY(P)

Page: 1 21 AUG 2002

COUNTY	ITI	EM NO. & PARENT NO	ROUTE	LENGTH	DESCRIPTION	FUND-SCH	EDULING IN	FORMATION	
ZVARIOUS	1998	99 _ 23.00	I-65	PC	WER WASH AND PAINT ALL	FUNDING PHASE	GA YEAR	KYTC YEAR	AMOUNT
		Parent No.:			EEL BRIDGES AND STEEL ARINGS ON I-65 FROM THE	IM C	2002		\$3,500,000
	1996	99 - 297.00		TE	NNESSEE STATE LINE NORTH TO E WATTERSON EXPRESSWAY (I-)		Total	\$3,500,000
				1F 26					
					oints: From: To:				
				Scop	e: BRIDGE PAINTING(P)				
ZVARIOUS	1998	99 _ 24.00	I-64		WER WASH AND PAINT ALL	FUNDING PHASE	GA YEAR	KYTC YEAR	AMOUNT
		Parent No.:			EEL BRIDGES AND STEEL ARINGS ON I-64 EAST OF I-65 IN	IM C	2002		\$3,500,000
	1996	99 - 299.00		JE	FERSON COUNTY AND WEST I-75 IN FAYETTE COUNTY			Total	\$3,500,000
					oints: From: To:				
					e: BRIDGE PAINTING(P)				
ZVARIOUS	1009	00 41.00	I-24	PC	WER WASH AND PAINT ALL	FUNDING PHASE	GA VEAR	KYTC YEAR	AMOUNT
	1998	99 _ 41.00 Parent No.:	-	ST	EEL BRIDGES AND STEEL	IM C	2002	KIIG ILAN	\$2,500,000
	1996	99 _ 299.00			ARINGS ON ALL I-24 BRIDGES oints: From: To:	Ŭ	2002	Total	\$2,500,000
					oints: From: To: e: BRIDGE PAINTING(P)				+_,000,000
							04.2515		
ZVARIOUS	1998	99 _ 42.00 Parent No.:	-	ST	WER WASH AND PAINT ALL EEL BRIDGES AND STEEL	FUNDING PHASE		KY IC YEAR	AMOUNT
	1998	99 - 42.00			ARINGS ON I-275	IM C	2003	Total	\$3,500,000
					oints: From: To: e: BRIDGE PAINTING(P)			i Jiai	\$3,500,000
				0.01					
ZVARIOUS	2000	99 _ 53.00	I-75		WERWASH AND PAINT ALL EEL BRIDGES AND STEEL	FUNDING PHASE	GA YEAR	KYTC YEAR	AMOUNT
	2000	Parent No.: 99 - 53.00		BE	ARINGS ON I-75 FROM I-64 IN	IM C	2005		\$3,500,000
	2000	00 - 00.00			YETTE CO TO I-275 IN BOONE CO			Total	\$3,500,000
					oints: From: To: e: BRIDGE PAINTING(P)				
ZVARIOUS 2									
ZVARIOUS	2000	99 _ 65.02 Parent No.:	-		IDGE DECK OVERLAYS ON RIOUS BRIDGES ON THE	FUNDING PHASE		KYTC YEAR	AMOUNT
	2000	99 - 65.02			ERSTATE HIGHWAY SYSTEM.	IM C	2003	Total	\$3,500,000
					oints: From: To: e: BRIDGE REHAB(P)			- Otdi	\$3,500,000
ZVARIOUS	2000	99 - 65.03 Parent No.:	-		IDGE DECK OVERLAYS ON RIOUS BRIDGES ON THE	FUNDING PHASE		KYTC YEAR	AMOUNT
	2000	99 - 65.03			ERSTATE HIGHWAY SYSTEM.	IM C	2004	Total	\$3,500,000
					oints: From: To: e: BRIDGE REHAB(P)			Total	\$3,500,000
					()				
ZVARIOUS	2000	99 _ 65.04	-		IDGE DECK OVERLAYS ON RIOUS BRIDGES ON THE	FUNDING PHASE		KYTC YEAR	AMOUNT
	2000	Parent No.: 99 _ 65.04			ERSTATE HIGHWAY SYSTEM.	IM C	2005		\$3,500,000
					oints: From: To:			Total	\$3,500,000
				Scop	e: BRIDGE REHAB(P)				
ZVARIOUS	2000	99 _ 65.05	-		IDGE DECK OVERLAYS ON	FUNDING PHASE	GA YEAR	KYTC YEAR	AMOUNT
	0000	Parent No.:			RIOUS BRIDGES ON THE ERSTATE HIGHWAY SYSTEM.	IM C	2006		\$3,500,000
	2000	99 - 65.05		Milep	oints: From: To:			Total	\$3,500,000
				Scop	e: BRIDGE REHAB(P)				
ZVARIOUS	1998	99 _ 86.07	-	СС	NTINGENCY ACCOUNT	FUNDING PHASE	GA YEAR	KYTC YEAR	AMOUNT
		Parent No.:			HWAY CONSTRUCTION CCR)	SC C	2003		\$37,000,000
	1998	99 - 86.07		,	oints: From: To:			Total	\$37,000,000
					e: CONTINGNCY ACCOUNT(O)				
	4000	00 00 00	-	<u> </u>	NTINGENCY ACCOUNT	FUNDING PHASE	GA VEAD		AMOUNT
ZVARIOUS	1998	99 _ 86.08 Parent No.:		HI	SHWAY CONSTRUCTION	SC C	2004	KIIG TEAK	\$37,700,000
	1998	99 _ 86.08		,	CCR)		2004	Total	\$37,700,000
					oints: From: To: e: CONTINGNCY ACCOUNT(O)				ψ01,100,000

Page: 2 21 AUG 2002

2000 2000 2000 2002 2002 2002 2002	99 . 86.09 Parent No.: 99 . 86.09 99 . 86.10 Parent No.: 99 . 86.10 99 . 86.11 Parent No.: 99 . 86.11 99 . 86.11 99 . 86.12 99 . 86.12 99 . 86.12	- -	CONTINGENCY ACCOUNT HIGHWAY CONSTRUCTION Milepoints: From: To: Scope: CONTINGNCY ACCOUNT(O) CONTINGENCY ACCOUNT HIGHWAY CONSTRUCTION Milepoints: From: To: Scope: CONTINGNCY ACCOUNT HIGHWAY CONSTRUCTION Milepoints: From: To: Scope: CONTINGNCY ACCOUNT(O) CONTINGENCY ACCOUNT(O)	FUNDING PHASE GA YEAR KYTC YEAR AMOUNT SC C 2005 \$38,500,000 Total \$38,500,000 FUNDING PHASE GA YEAR KYTC YEAR AMOUNT SC C 2006 \$39,300,000 Total \$39,300,000 Total \$39,300,000 FUNDING PHASE GA YEAR KYTC YEAR AMOUNT SC C 2007 \$40,000,000 Total \$40,000,000 Total \$40,000,000
2000 2000 2002 2002 2002 2002 2002	99 - 86.10 Parent No.: 99 - 86.10 99 - 86.11 Parent No.: 99 - 86.11 99 - 86.12 Parent No.:	-	Scope: CONTINGNCY ACCOUNT(O) CONTINGENCY ACCOUNT HIGHWAY CONSTRUCTION Milepoints: From: To: Scope: CONTINGNCY ACCOUNT(O) CONTINGENCY ACCOUNT HIGHWAY CONSTRUCTION Milepoints: From: To: Scope: CONTINGENCY ACCOUNT HIGHWAY CONSTRUCTION Milepoints: From: Milepoints: From: To: Scope: CONTINGNCY ACCOUNT(O) CONTINGNCY ACCOUNT(O)	FUNDING PHASE GA YEAR KYTC YEAR AMOUNT SC C 2006 \$39,300,000 Total \$39,300,000 FUNDING PHASE GA YEAR KYTC YEAR AMOUNT SC C 2007 \$40,000,000 Total \$40,000,000 \$40,000,000
2000 2002 2002 2002 2002 2002	Parent No.: 99 - 86.10 99 - 86.11 Parent No.: 99 - 86.11 99 - 86.12 Parent No.:	- -	HIGHWAY CONSTRUCTION Milepoints: From: To: Scope: CONTINGNCY ACCOUNT(O) CONTINGENCY ACCOUNT HIGHWAY CONSTRUCTION Milepoints: From: To: Scope: CONTINGNCY ACCOUNT(O) CONTINGENCY ACCOUNT	SC C 2006 \$39,300,000 Total \$39,300,000 FUNDING PHASE GA YEAR KYTC YEAR AMOUNT SC C 2007 \$40,000,000 Total \$40,000,000
2002 2002 2002	Parent No.: 99 - 86.11 99 - 86.12 Parent No.:	-	CONTINGENCY ACCOUNT HIGHWAY CONSTRUCTION Milepoints: From: To: Scope: CONTINGNCY ACCOUNT(O) CONTINGENCY ACCOUNT	SC C 2007 \$40,000,000 Total \$40,000,000
2002	Parent No.:	-	CONTINGENCY ACCOUNT	
			HIGHWAY CONSTRUCTION Milepoints: From: To: Scope: CONTINGNCY ACCOUNT(O)	FUNDING PHASE GA YEAR KYTC YEAR AMOUNT SC C 2008 \$40,900,000 Total \$40,900,000
1998 1998	99 _ 121.00 Parent No.: 99 _ 121.00	-	PAVEMENT MARKERS AND STRIPING FOR NATIONAL HIGHWAN SYSTEM ROUTES Milepoints: From: To: Scope: PAVEMENT MARKERS(P)	FUNDING PHASE GA YEAR KYTC YEAR AMOUNT NH C 2002 \$1,000,000 Total \$1,000,000
2000 2000	99 _ 152.02 Parent No.: 99 _ 152.02	-	OTHER ENVIRONMENTAL ENHANCEMENT OPPORTUNITIES ASSOCIATED WITH HIGHWAY PROJECT DEVELOPMENT. Milepoints: From: To:	FUNDING PHASE GA YEAR KYTC YEAR AMOUNT SP C 2002 \$500,000 Total \$500,000
2000 2000	99 _ 152.03 Parent No.: 99 _ 152.03	-	FUNDS SET ASIDE FOR STREAM BANKING, WETLAND BANKING AND OTHER ENVIRONMENTAL ENHANCEMENT OPPORTUNITIES ASSOCIATED WITH HIGHWAY PROJECT DEVELOPMENT. Milepoints: From: To: Scope: ENVIRO MITIGATION(P)	FUNDING PHASE GA YEAR KYTC YEAR AMOUNT SP C 2003 \$500,000 Total \$500,000
2000 2000	99 _ 152.04 Parent No.: 99 _ 152.04	-	FUNDS SET ASIDE FOR STREAM BANKING, WETLAND BANKING AND OTHER ENVIRONMENTAL ENHANCEMENT OPPORTUNITIES ASSOCIATED WITH HIGHWAY PROJECT DEVELOPMENT. Milepoints: From: To: Scope: ENVIRO MITIGATION(P)	FUNDING PHASE GA YEAR KYTC YEAR AMOUNT SP C 2004 \$500,000 Total \$500,000
2000 2000	99 . 152.05 Parent No.: 99 . 152.05	-	FUNDS SET ASIDE FOR STREAM BANKING, WETLAND BANKING AND OTHER ENVIRONMENTAL ENHANCEMENT OPPORTUNITIES ASSOCIATED WITH HIGHWAY PROJECT DEVELOPMENT. Milepoints: From: To: Scope: ENVIRO MITIGATION(P)	FUNDING PHASE GA YEAR KYTC YEAR AMOUNT SP C 2005 \$500,000 Total \$500,000
2000 2000	99 _ 152.06 Parent No.: 99 _ 152.06	-	OTHER ENVIRONMENTAL ENHANCEMENT OPPORTUNITIES ASSOCIATED WITH HIGHWAY PROJECT DEVELOPMENT.	FUNDING PHASE GA YEAR KYTC YEAR AMOUNT SP C 2006 \$500,000 Total \$500,000
	2000 2000 2000 2000 2000 2000 2000 200	1998 99 . 121.00 2000 99 . 152.02 Parent No.: 2000 99 . 2000 99 . 152.02 2000 99 . 152.03 2000 99 . 152.03 2000 99 . 152.03 2000 99 . 152.04 2000 99 . 152.04 2000 99 . 152.05 Parent No.: 2000 99 . 2000 99 . 152.05 Parent No.: 2000 99 . 2000 99 . 152.05 Parent No.: 2000 99 . 2000 99 . 152.05	1998 99 121.00 2000 99 152.02 - Parent No.: 2000 99 152.03 - 2000 99 152.03 - - 2000 99 152.03 - - 2000 99 152.03 - - 2000 99 152.04 - - 2000 99 152.04 - - 2000 99 152.05 - - 2000 99 152.05 - - 2000 99 152.05 - - 2000 99 152.05 - - 2000 99 152.05 - - 2000 99 152.05 - - 2000 99 152.05 - - 2000 99 152.05 - - 2000 99 152.06 - -	Parent No:: SYSTEM ROUTES 1998 99 121.00 Milepoints: From: To: Scope: PAVEMENT MARKERS(P) 2000 99 152.02 FUNDS SET ASIDE FOR STREAM BANKING, WETLAND BANKING AND OTHER ENVIRONMENTAL 2000 99 152.02 FUNDS SET ASIDE FOR STREAM BANKING, WETLAND BANKING AND OTHER ENVIRONMENTAL 2000 99 152.03 FUNDS SET ASIDE FOR STREAM BANKING, WETLAND BANKING AND OTHER ENVIRONMENTAL 2000 99 152.03 FUNDS SET ASIDE FOR STREAM BANKING, WETLAND BANKING AND OTHER ENVIRONMENTAL 2000 99 152.03 FUNDS SET ASIDE FOR STREAM BANKING, WETLAND BANKING AND OTHER ENVIRONMENTAL 2000 99 152.04 FUNDS SET ASIDE FOR STREAM BANKING, WETLAND BANKING AND OTHER ENVIRONMENTAL 2000 99 152.04 FUNDS SET ASIDE FOR STREAM BANKING, WETLAND BANKING AND OTHER ENVIRONMENTAL 2000 99 152.05 FUNDS SET ASIDE FOR STREAM BANKING, WETLAND BANKING AND OTHER ENVIRONMENTAL 2000 99 152.05 FUNDS SET ASIDE FOR STREAM BANKING, WETLAND BANKING AND OTHER ENVIRONMENTAL 2000 99 152.05 FUNDS SET ASIDE FOR STREAM BANKING, WETLAND BANKING AND OTHER ENVIRONMENTAL <td< td=""></td<>

Page: 3 21 AUG 2002

COUNTY	п	EM NO. & PARENT NO	ROUTE	LENGTH	DESCRIPTIC	DN	FUND-SCH	EDULING IN	FORMATION		
ZVARIOUS	1996 1996	99 _ 195.04 Parent No.: 99 _ 195.04	-	E (2 Mile	TATEWIDE TRANSPOF NHANCEMENT (98CCF 2000BOP) points: From: pe: TRANSP ENHANC	R) To:	FUNDING PHASE	GA YEAR	KYTC YEAR Total	AMOUNT \$13,955,625 \$13,955,625	
ZVARIOUS	1998 1998	99 - 195.05 Parent No.: 99 - 195.05	-	E Mile	TATEWIDE TRANSPOF NHANCEMENT (98CCF points: From: pe: TRANSP ENHANC	R) To:	FUNDING PHASE	GA YEAR	KYTC YEAR Total	AMOUNT \$14,500,000 \$14,500,000	
ZVARIOUS	1998 1998	99 _ 195.06 Parent No.: 99 _ 195.06	-	E Mile	TATEWIDE TRANSPOF NHANCEMENT (98CCF points: From: pe: TRANSP ENHANC	R) To:	FUNDING PHASE	GA YEAR	KYTC YEAR Total	AMOUNT \$14,500,000 \$14,500,000	
ZVARIOUS	2000 2000	99 _ 195.07 Parent No.: 99 _ 195.07	-	E Mile	TATEWIDE TRANSPOF NHANCEMENT (98CCF points: From: pe: TRANSP ENHANC	R) To:	FUNDING PHASE	GA YEAR	KYTC YEAR Total	AMOUNT \$14,500,000 \$14,500,000	
ZVARIOUS	2000 2000	99 _ 195.08 Parent No.: 99 _ 195.08	-	E Mile	TATEWIDE TRANSPOF NHANCEMENT (98CCF points: From: pe: TRANSP ENHANC	R) To:	FUNDING PHASE	GA YEAR	KYTC YEAR Total	AMOUNT \$14,500,000 \$14,500,000	
ZVARIOUS	2002 2002	99 _ 195.09 Parent No.: 99 _ 195.09	-	E Mile	TATEWIDE TRANSPOF NHANCEMENT (98CCF points: From: pe: TRANSP ENHANC	R) To:	FUNDING PHASE	GA YEAR	KYTC YEAR Total	AMOUNT \$14,500,000 \$14,500,000	
ZVARIOUS	2002 2002	99 _ 195.10 Parent No.: 99 _ 195.10	-	E Mile	TATEWIDE TRANSPOF NHANCEMENT (98CCF points: From: pe: TRANSP ENHANC	R) To:	FUNDING PHASE	GA YEAR	KYTC YEAR Total	AMOUNT \$14,500,000 \$14,500,000	
ZVARIOUS	1998 1998	99 . 207.00 Parent No.: 99 . 207.00	-	S S Mile	AVEMENT MARKERS A TRIPING FOR NATION YSTEM ROUTES points: From: pe: PAVEMENT MARH	AL HIGHWAY To:	FUNDING PHASE	GA YEAR	KYTC YEAR Total	AMOUNT \$2,000,000 \$2,000,000	
ZVARIOUS	1998 1998	99 - 208.00 Parent No.: 99 - 208.00	-	S S Mile	AVEMENT MARKERS A TRIPING FOR NATION YSTEM ROUTES points: From: pe: PAVEMENT MARH	AL HIGHWAY To:	FUNDING PHASE	GA YEAR	KYTC YEAR Total	AMOUNT \$1,000,000 \$1,000,000	
ZVARIOUS	1998 1998	99 - 209.00 Parent No.: 99 - 209.00	-	P (2 Mile	TATEWIDE PARKWAY: RIMARY REHABILITAT 2000BOP) points: From: pe: PAVEMENT REHA	ION To:	FUNDING PHASE	GA YEAR	KYTC YEAR Total	AMOUNT \$5,000,000 \$5,000,000	
ZVARIOUS	1998 1998	99 - 212.07 Parent No.: 99 - 212.07	I-75	S Mile	DVANTAGE I-75; OPEF UPPORT points: From: pe: IVHS(O)	ATIONS To:	FUNDING PHASE	GA YEAR	KYTC YEAR Total	AMOUNT \$200,000 \$200,000	
ZVARIOUS	1998 1998	99 _ 212.08 Parent No.: 99 _ 212.08	I-75	S Mile	DVANTAGE I-75; OPEF UPPORT points: From: pe: IVHS(O)	ATIONS To:	FUNDING PHASE	GA YEAR	KYTC YEAR Total	AMOUNT \$200,000 \$200,000	
ZVARIOUS	2000 2000	99 _ 212.09 Parent No.: 99 _ 212.09	I-75	S Mile	DVANTAGE I-75; OPER UPPORT points: From: pe: IVHS(O)	ATIONS To:	FUNDING PHASE	GA YEAR 2005	KYTC YEAR Total	AMOUNT \$200,000 \$200,000	

Page: 4 21 AUG 2002

KENTUCKY TRANSPORTATION CABINET SIX YEAR HIGHWAY PLAN FY-

FUND-SCHEDULING INFORMATION

2002 THRU FY- 2008

DESCRIPTION

COUNTY

ITEM NO. & PARENT NO

ROUTE LENGTH

COUNTY		EM NO. & PARENT NO	ROUTE	LENG	TH DESCRIPTION	FUND-SCHEDULING INFORMATION	
ZVARIOUS	2000 2000	99 _ 212.10 Parent No.: 99 _ 212.10	I-75		ADVANTAGE I-75; OPERATIONS SUPPORT Milepoints: From: To:	FUNDING PHASE GA YEAR KYTC YEAR SP C 2006 Total	AMOUNT \$200,000 \$200,000
ZVARIOUS	1998 1998	99 _ 219.03 Parent No.: 99 _ 219.03			Scope: IVHS(O) NON-ATTAINMENT AREAS STATEWIDE CMAQ FUNDED PROJECTS Milepoints: From: To: Scope: CONGESTION MITIGTN(O)	FUNDING PHASE GA YEAR KYTC YEAR CM C 2003 Total	AMOUNT \$9,700,000 \$9,700,000
ZVARIOUS	1998 1998	99 - 219.04 Parent No.: 99 - 219.04	-		NON-ATTAINMENT AREAS STATEWIDE CMAQ FUNDED PROJECTS Milepoints: From: To: Scope: CONGESTION MITIGTN(O)	FUNDING PHASE GA YEAR KYTC YEAR CM C 2004 Total	AMOUNT \$7,800,000 \$7,800,000
ZVARIOUS	2000 2000	99 - 219.05 Parent No.: 99 - 219.05	-		NON-ATTAINMENT AREAS STATEWIDE CMAQ FUNDED PROJECTS Milepoints: From: To: Scope: CONGESTION MITIGTN(O)	FUNDING PHASE GA YEAR KYTC YEAR CM C 2005 Total	AMOUNT \$10,700,000 \$10,700,000
ZVARIOUS	2000 2000	99 _ 219.06 Parent No.: 99 _ 219.06	-		NON-ATTAINMENT AREAS STATEWIDE CMAQ FUNDED PROJECTS Milepoints: From: To: Scope: CONGESTION MITIGTN(O)	FUNDING PHASE GA YEAR KYTC YEAR CM C 2006 Total	AMOUNT \$14,200,000 \$14,200,000
ZVARIOUS	2002 2002	99 _ 219.07 Parent No.: 99 _ 219.07	-		NON-ATTAINMENT AREAS STATEWIDE CMAQ FUNDED PROJECTS Milepoints: From: To: Scope: CONGESTION MITIGTN(O)	FUNDING PHASE GA YEAR KYTC YEAR CM C 2007 Total	AMOUNT \$15,800,000 \$15,800,000
ZVARIOUS	2002 2002	99 _ 219.08 Parent No.: 99 _ 219.08	-		NON-ATTAINMENT AREAS STATEWIDE CMAQ FUNDED PROJECTS Milepoints: From: To: Scope: CONGESTION MITIGTN(O)	FUNDING PHASE GA YEAR KYTC YEAR CM C 2008 Total	AMOUNT \$15,800,000 \$15,800,000
ZVARIOUS	1996 1996	99 _ 228.00 Parent No.: 99 _ 228.00	-	.000	STATEWIDE BRIDGE INSPECTION Milepoints: From: To: Scope: BRIDGE INSPECTION(P)	FUNDING PHASE GA YEAR KYTC YEAR BRZ C 2002 Total	AMOUNT \$800,000 \$800,000
ZVARIOUS	1996 1996	99 _ 235.50 Parent No.: 99 _ 235.50	-		ENVIRONMENTAL SITE INVESTIGATIONS AND CLEANUPS ALONG HIGHWAYS RIGHT OF WAY Milepoints: From: To: Scope: ENVIRO MITIGATION(P)	FUNDING PHASE GA YEAR KYTC YEAR SP C 2002 Total	AMOUNT \$200,000 \$200,000
ZVARIOUS	1998 1998	99 _ 235.60 Parent No.: 99 _ 235.60	-		ENVIRONMENTAL SITE INVESTIGATIONS AND CLEANUPS ALONG HIGHWAYS RIGHT OF WAY Milepoints: From: To: Scope: ENVIRO MITIGATION(P)	FUNDING PHASE GA YEAR KYTC YEAR SP C 2003 Total	AMOUNT \$200,000 \$200,000
ZVARIOUS	1998 1998	99 _ 235.70 Parent No.: 99 _ 235.70	-		ENVIRONMENTAL SITE INVESTIGATIONS AND CLEANUPS ALONG HIGHWAYS RIGHT OF WAY. Milepoints: From: To: Scope: ENVIRO MITIGATION(P)	FUNDING PHASE GA YEAR KYTC YEAR SP C 2004 Total	AMOUNT \$200,000 \$200,000
ZVARIOUS	2000 2000	99 - 235.71 Parent No.: 99 - 235.71	-		ENVIRONMENTAL SITE INVESTIGATIONS AND CLEANUPS ALONG HIGHWAYS RIGHT OF WAY. Milepoints: From: To: Scope: ENVIRO MITIGATION(P)	FUNDING PHASE GA YEAR KYTC YEAR SP C 2005 Total	AMOUNT \$200,000 \$200,000

Page: 5 21 AUG 2002

COUNTY	ІТ	EM NO. & PARENT NO	ROUTE	LENGTH	DESCRIPTIO	NC	FUND	-SCHED	ULING IN	NFORMATION		
ZVARIOUS	2000 2000	99 _ 235.72 Parent No.: 99 _ 235.72	-	INVE	IRONMENTAL SITE ESTIGATIONS AND (NG HIGHWAYS RIG	CLEANUPS	FUNDING PI SP	HASE C	GA YEAR 2006	KYTC YEAR	AMOUNT \$200,000]
				•	ints: From: : ENVIRO MITIGAT	To: ION(P)				Total	\$200,000	
ZVARIOUS	1998	99 _ 243.01 Parent No.:	-	PRC	TEWIDE PAVEMEN OGRAM (MARKERS /		FUNDING PI	HASE C	GA YEAR	KYTC YEAR	AMOUNT \$2,000,000]
	1998	99 - 243.01		Milepo	IPING) ints: From: : PAVEMENT MARI	To: KERS(P)				Total	\$2,000,000	
ZVARIOUS	1998	99 _ 243.02 Parent No.:	-	PRC	TEWIDE PAVEMEN OGRAM (MARKERS / IPING)		FUNDING PI	HASE C	GA YEAR 2004	KYTC YEAR	AMOUNT \$500,000]
	1998	99 _ 243.02		Milepo	ints: From: : PAVEMENT MARI	To: KERS(P)	-	_		Total	\$500,000	
ZVARIOUS	2002	99 _ 243.03	-		TEWIDE PAVEMEN OGRAM (MARKERS /					KYTC YEAR	AMOUNT]
	2002	Parent No.: 99 - 243.03		Milepo	IPING) ints: From: : PAVEMENT MARI	To: KERS(P)	STP	С	2006	Total	\$500,000 \$500,000	
VARIOUS	2002	99 _ 243.04	-		TEWIDE PAVEMEN OGRAM (MARKERS /		FUNDING P			KYTC YEAR	AMOUNT]
	2002	Parent No.: 99 - 243.04		Milepo	IPING) ` ints: From: : PAVEMENT MARI	To: KERS(P)	STP	С	2008	Total	\$500,000 \$500,000	
ZVARIOUS	2002	99 _ 246.01 Parent No.:	-	STR	EMENT MARKERS / IPING FOR NATION TEM ROUTES		FUNDING PI	HASE C	GA YEAR 2006	KYTC YEAR	AMOUNT \$1,000,000]
	2002	99 - 246.01		Milepo	ints: From: PAVEMENT MARI	To: KERS(P)		-		Total	\$1,000,000	
VARIOUS	2002	99 _ 246.02 Parent No.:	-	STR	EMENT MARKERS / IPING FOR NATION		FUNDING PI	HASE C	GA YEAR	KYTC YEAR	AMOUNT \$1,000,000]
	2002	99 - 246.02		Milepo	TEM ROUTES ints: From: : PAVEMENT MARI	To: KERS(P)		-		Total	\$1,000,000	
ZVARIOUS	1996	99 _ 253.00	-		TEWIDE ROADWAY N SUPPORT REHAB					KYTC YEAR	AMOUNT]
	1996	Parent No.: 99 _ 253.00		Milepo	0BOP) ints: From: : SIGN SUPPORTS	To: 5(P)	SP	С	2002	Total	\$690,000 \$690,000	
VARIOUS	1998	99 - 253.01	-		TEWIDE ROADWAY N SUPPORT REHAB		FUNDING PI	HASE C	GA YEAR	KYTC YEAR	AMOUNT]
	1998	Parent No.: 99 - 253.01		Milepo	ints: From: : SIGN SUPPORTS	To:	SP	С	2003	Total	\$1,000,000 \$1,000,000	
VARIOUS	1998	99 _ 253.02	-		TEWIDE ROADWAY N SUPPORT REHAB		FUNDING P			KYTC YEAR	AMOUNT]
	1998	Parent No.: 99 _ 253.02		Milepo	ints: From: : SIGN SUPPORTS	To:	SP	С	2004	Total	\$1,000,000 \$1,000,000	
VARIOUS	1998	99 - 259.01 Parent No.:	-		TEWIDE INTERCHA ITING ACTIVITY	NGE	FUNDING PI	HASE C	GA YEAR 2003	KYTC YEAR	AMOUNT \$500,000]
	1998	99 - 259.01		•	ints: From: : LIGHTING(P)	То:	54	U	2003	Total	\$500,000 \$500,000	
VARIOUS	2000	99 _ 259.02	-		TEWIDE INTERCHA ITING ACTIVITY	NGE				KYTC YEAR	AMOUNT]
	2000	Parent No.: 99 - 259.02		•	ints: From: : LIGHTING(P)	То:	SP	С	2005	Total	\$500,000 \$500,000	

Page: 6 21 AUG 2002

KENTUCKY TRANSPORTATION CABINET SIX YEAR HIGHWAY PLAN FY-

2002 THRU FY- 2008

COUNTY

ZVARIOUS

ZVARIOUS

ZVARIOUS

ZVARIOUS

ZVARIOUS

ZVARIOUS

ZVARIOUS

ITEM NO. & PARENT NO	ROUTE	LENGTH DESCRIPTION	FUND-SCHEDULING INFORMATION
1996 99 . 276.00 Parent No.: 1996 99 . 276.00	-	RAIL PROTECTION ON VARIOUS ROUTES Milepoints: From: To: Scope: SAFETY-RR PROTECTN(P)	FUNDING PHASE GA YEAR KYTC YEAR AMOUNT RRP C 2002 \$1,122,638 Total \$1,122,638
1998 99 . 278.10 Parent No.: 1998 99 . 278.10	-	STATEWIDE PARKWAYS AND PRIMARY REHABILITATION. (2000BOP)(2002BOP) Milepoints: From: To: Scope: PAVEMENT REHAB-PRK(P)	FUNDING PHASE GA YEAR KYTC YEAR AMOUNT SP C 2004 \$5,000,000 Total \$5,000,000
2000 99 278.11 Parent No.: 2000 99 278.11	-	STATEWIDE PARKWAYS AND PRIMARY REHABILITATION Milepoints: From: To: Scope: PAVEMENT REHAB-PRK(P)	FUNDING PHASE GA YEAR KYTC YEAR AMOUNT SP C 2005 \$5,000,000 Total \$5,000,000
2000 99 278.12 Parent No.: 2000 99 278.12	-	STATEWIDE PARKWAYS AND PRIMARY REHABILITATION Milepoints: From: To: Scope: PAVEMENT REHAB-PRK(P)	FUNDING PHASE GA YEAR KYTC YEAR AMOUNT SP C 2006 \$5,000,000 Total \$5,000,000
1996 99 . 288.00 Parent No.: 1996 99 . 288.00	-	URBAN TRANSPORTATION STUDIES FOR AREAS WITH 5,000 TO 50,000 POPULATION Milepoints: From: To: Scope: SMALL URB STDY UPD(O)	FUNDING PHASE GA YEAR KYTC YEAR AMOUNT SP D 2002 \$400,000 Total \$400,000
1998 99 - 302.02 Parent No.: 1998 99 - 302.02		INSTALL TRAFFIC SIGNAL SYSTEMS IN URBAN AREAS TO RELIEVE TRAFFIC CONGESTION Milepoints: From: To: Scope: SIGNAL SYS IMPROVE(P)	FUNDING PHASE GA YEAR KYTC YEAR AMOUNT STP D 2003 \$50,000 STP C 2003 \$500,000 Total \$550,000 \$550,000
2002 99 _ 302.03 Parent No.: 2002 99 _ 302.03	-	INSTALL TRAFFIC SIGNAL SYSTEMS IN URBAN AREAS TO RELIEVE TRAFFIC CONGESTION Milepoints: From: To: Scope: SIGNAL SYS IMPROVE(P)	FUNDING PHASE GA YEAR KYTC YEAR AMOUNT STP C 2006 \$500,000 Total \$500,000
2002 99 . 302.04 Parent No.: 2002 99 . 302.04	-	INSTALL TRAFFIC SIGNAL SYSTEMS IN URBAN AREAS TO RELIEVE TRAFFIC CONGESTION Milepoints: From: To:	FUNDING PHASE GA YEAR KYTC YEAR AMOUNT STP C 2008 \$500,000 Total \$500,000

ZVARIOUS	2002 2002	99 _ 302.04 Parent No.: 99 _ 302.04	-	INSTALL TRAFFIC SIGNAL SYSTEMS IN URBAN AREAS TO RELIEVE TRAFFIC CONGESTION Milepoints: From: To: Scope: SIGNAL SYS IMPROVE(P)	FUNDING PHAS	E GA YEAR 2008	KYTC YEAR	AMOUNT \$500,000 \$500,000
ZVARIOUS	1998 1998	99 - 320.00 Parent No.: 99 - 320.00	000	PHASE-II COUNTY BRIDGE REPLACEMENT PROGRAM (FD04) (2000BOP) Milepoints: From: To: Scope: BRIDGE REPLACEMENT(P)	FUNDING PHAS	E GA YEAR 2002	KYTC YEAR	AMOUNT \$2,000,000 \$2,000,000
ZVARIOUS	1998 1998	99 _ 324.00 Parent No.: 99 _ 324.00		IN DEPTH INSPECTION OF OHIO RIVER BRIDGES Milepoints: From: To: Scope: BRIDGE INSPECTION(P)	FUNDING PHAS	E GA YEAR 2003	KYTC YEAR	AMOUNT \$550,000 \$550,000
ZVARIOUS	1998 1998	99 _ 325.00 Parent No.: 99 _ 325.00	-	IN DEPTH INSPECTION OF OHIO RIVER BRIDGES Milepoints: From: To: Scope: BRIDGE INSPECTION(P)	FUNDING PHAS	E GA YEAR 2004	KYTC YEAR	AMOUNT \$500,000 \$500,000
ZVARIOUS	1998 1998	99 _ 326.00 Parent No.: 99 _ 326.00	-	STATEWIDE BRIDGE INSPECTION Milepoints: From: To: Scope: BRIDGE INSPECTION(P)	FUNDING PHAS	E GA YEAR 2003	KYTC YEAR	AMOUNT \$2,000,000 \$2,000,000

Page: 7 21 AUG 2002

COUNTY	IT	EM NO. & PARENT NO	ROUTE	LENGTH	DESCRIP	ΓΙΟΝ	FUN	ID-SCHI	EDULING II	NFORMATION	
ZVARIOUS	1998	99 _ 327.00	-	STA	TEWIDE BRIDGE	INSPECTION	FUNDING	PHASE	GA YEAR	KYTC YEAR	AMOUNT
		Parent No.:		Milepo	ints: From:	To:	BRO	С	2004		\$2,050,000
	1998	99 - 327.00		•	BRIDGE INSPE	CTION(P)				Total	\$2,050,000
				074		NORECTION					
ZVARIOUS	2000	99 _ 327.01 Parent No.:	-		TEWIDE BRIDGE					KYTC YEAR	AMOUNT
	2000	99 - 327.01		•	ints: From:	To:	BRO	С	2005		\$2,100,000
				Scope	BRIDGE INSPE	CTION(P)				Total	\$2,100,000
ZVARIOUS	2000	99 _ 327.02	-	STA	TEWIDE BRIDGE	INSPECTION	FUNDING	PHASE	GA YEAR	KYTC YEAR	AMOUNT
		Parent No.:		Milepo	ints: From:	To:	BRO	С	2006		\$2,200,000
	2000	99 - 327.02		•	BRIDGE INSPE	CTION(P)				Total	\$2,200,000
ZVARIOUS	2000	99 _ 327.03	-	SIA	TEWIDE BRIDGE	INSPECTION	FUNDING	PHASE	GA YEAR	KYTC YEAR	AMOUNT
	2000	Parent No.: 99 - 327.03		•	ints: From:	To:	BRO	С	2007		\$2,200,000
	2000	33 - 321.03		Scope	BRIDGE INSPE	CTION(P)				Total	\$2,200,000
ZVARIOUS	2000	99 _ 327.04	-	STA	TEWIDE BRIDGE	INSPECTION	FUNDING	PHASE	GA YEAR	KYTC YEAR	AMOUNT
		Parent No.:			ints: From:	To:	BRO	C	2008		\$2,200,000
	2000	99 - 327.04		•	BRIDGE INSPE			2	_,,,,	Total	\$2,200,000
						. /					φ2,200,000
ZVARIOUS	1998	99 _ 331.00	-		TEWIDE FOREST	HIGHWAY	FUNDING	PHASE	GA YEAR	KYTC YEAR	AMOUNT
		Parent No.:		FUN			FH	С	2002		\$470,000
	1998	99 _ 331.00		•	ints: From:	To:				Total	\$470,000
				Scope	: FOREST HIGH	VAY(P)					÷.,,,,,,,,,,,,,,,,,,,,,,,,,,,,,,,,,,,,
ZVARIOUS	1998	99 _ 332.00	-	STA	TEWIDE FOREST	HIGHWAY	FUNDING	PHASE	GA YEAR	KYTC YEAR	AMOUNT
		Parent No.:		FUN			FH	C	2003		\$340,000
	1998	99 - 332.00		•	ints: From:	To:				Total	\$340,000
				Scope	: FOREST HIGH	VAY(P)					\$540,000
ZVARIOUS	1998	99 _ 333.00	-	STA	TEWIDE FOREST	HIGHWAY	FUNDING	PHASE	GA YEAR	KYTC YEAR	AMOUNT
		Parent No .:		FUN	DS		FH	С	2004		\$470,000
	1998	99 - 333.00		•	ints: From:	To:				Total	\$470,000
				Scope	: FOREST HIGH	VAY(P)					
ZVARIOUS	2000	99 _ 333.01	-		TEWIDE FOREST	HIGHWAY	FUNDING	PHASE	GA YEAR	KYTC YEAR	AMOUNT
		Parent No.:		FUN	DS		FH	С	2005		\$470,000
	2000	99 - 333.01		•	ints: From:	To:				Total	\$470,000
				Scope	: FOREST HIGH	VAY(P)					÷
ZVARIOUS	2000	99 - 333.02	-	STA	TEWIDE FOREST	HIGHWAY	FUNDING	PHASE	GA YEAR	KYTC YEAR	AMOUNT
-		Parent No.:		FUN			FH	С	2006		\$470,000
	2000	99 - 333.02			ints: From:	To:		-		Total	\$470,000
				Scope	: FOREST HIGH	VAY(P)					φ <i>+1</i> 0,000
ZVARIOUS	2002	99 _ 333.03	-	STA	TEWIDE FOREST	HIGHWAY	FUNDING	PHASE	GA YEAR	KYTC YEAR	AMOUNT
-		Parent No.:		FUN	DS		FH	С	2007		\$470,000
	2002	99 _ 333.03			ints: From:	To:				Total	\$470,000
				Scope	: FOREST HIGH	VAY(P)					ψ-7 0,000
ZVARIOUS	2002	99 - 333.04	-		TEWIDE FOREST	HIGHWAY	FUNDING	PHASE	GA YEAR	KYTC YEAR	AMOUNT
		Parent No.:		FUN			FH	С	2008		\$470,000
	2002	99 - 333.04			ints: From:	To:				Total	\$470,000
				Scope	: FOREST HIGH	var(P)					
ZVARIOUS	1998	99 _ 334.00	-		TEWIDE COUNTY		FUNDING	PHASE	GA YEAR	KYTC YEAR	AMOUNT
		Parent No.:			LACEMENT PROC DGES < 150' IN LE		SP	С	2003		\$2,000,000
	1998	99 - 334.00			2020 - 100 IN LE					Total	\$2,000,000
					ints: From:	To:					

Page: 8 21 AUG 2002

COUNTY	IT	EM NO. & PARENT NO	ROUTE	LENGTH	DESCRIPTION	FUN	ID-SCHE	DULING IN	IFORMATION	
ZVARIOUS	1998	99 _ 335.00	-		TEWIDE COUNTY BRIDGE	FUNDING	PHASE	GA YEAR	KYTC YEAR	AMOUNT
		Parent No.:			PLACEMENT PROGRAM IDGES < 150' IN LENGTH)	SP	С	2005		\$2,000,000
	1998	99 - 335.00		,	bints: From: To:				Total	\$2,000,000
					e: BRIDGE REPLACEMENT(P)					
ZVARIOUS	1998	99 _ 336.00	-	STA	TEWIDE I-STATE ROUTES	FUNDING	PHASE	GA YEAR	KYTC YEAR	AMOUNT
		Parent No.:		Milepo	oints: From: To:	IM	D	2003		\$1,000,000
	1998	99 - 336.00			: PAVEMENT REHAB-INT(P)	IM	С	2003		\$6,000,000
									Total	\$7,000,000
ZVARIOUS	1998	99 _ 337.00	-	STA	TEWIDE I-STATE ROUTES	FUNDING	PHASE	GA YEAR	KYTC YEAR	AMOUNT
		Parent No .:		Milen	oints: From: To:	IM	С	2004		\$5,000,000
	1998	99 - 337.00			e: PAVEMENT REHAB-INT(P)				Total	\$5,000,000
			_	172			DUACE			
ZVARIOUS	2000	99 _ 337.01 Parent No.:	-		TEWIDE I-STATE ROUTES	FUNDING			KYTC YEAR	AMOUNT
	2000	99 - 337.01			Dints: From: To:	IM IM	D C	2005 2005		\$1,500,000 \$10,000,000
				Scope	E: PAVEMENT REHAB-INT(P)		C	2000	Tatal	\$10,000,000
									Total	\$11,500,000
ZVARIOUS	2000	99 _ 337.02	-	STA	TEWIDE I-STATE ROUTES	FUNDING	PHASE	GA YEAR	KYTC YEAR	AMOUNT
		Parent No.:		Milepo	oints: From: To:	IM	D	2006		\$2,000,000
	2000	99 - 337.02		Scope	: PAVEMENT REHAB-INT(P)	IM	С	2006		\$14,000,000
									Total	\$16,000,000
						FUNDING	DUAGE			
VARIOUS	2002	99 _ 337.03	-		TEWIDE I-STATE ROUTES	FUNDING			KYTC YEAR	AMOUNT
	2002	Parent No.: 99 - 337.03			Dints: From: To:	IM	С	2007		\$14,000,000
				Scope	PAVEMENT REHAB-INT(P)				Total	\$14,000,000
ZVARIOUS	2002	99 _ 337.04	-	STA	TEWIDE I-STATE ROUTES	FUNDING	PHASE	GA YEAR	KYTC YEAR	AMOUNT
		Parent No.:		Milepo	pints: From: To:	IM	С	2008		\$15,000,000
	2002	99 _ 337.04		Scope	: PAVEMENT REHAB-INT(P)				Total	\$15,000,000
					TEWIDE HIGHWAY PROJECT		BUAGE	04.)/54.5		
ZVARIOUS	1998	99 _ 338.00 Parent No.:	-		NNING ACTIVITIES	FUNDING			KYTC YEAR	AMOUNT
	1998	99 _ 338.00		(IN	ERMEDIATE PLANNING)	SP	D	2003		\$500,000
					pints: From: To:				Total	\$500,000
				Scope	E: STRATGIC CORR STDY(O)					
ZVARIOUS	1998	99 _ 339.00	-			FUNDING	PHASE	GA YEAR	KYTC YEAR	AMOUNT
		Parent No.:			NNING ACTIVITIES ERMEDIATE PLANNING)	SP	D	2004		\$500,000
	1998	99 - 339.00		,	bints: From: To:				Total	\$500,000
					e: STRATGIC CORR STDY(O)					
ZVARIOUS	2000	99 _ 339.01	-	STA	TEWIDE HIGHWAY PROJECT	FUNDING	PHASE	GA YEAR	KYTC YEAR	AMOUNT
	2000	Parent No.:		PLA	NNING ACTIVITIES	SP	D	2005		\$500,000
	2000	99 - 339.01		,			U	2000	Total	\$500,000
					bints: From: To: b: STRATGIC CORR STDY(O)				. 5141	φουυ,υυυ
			_	ст. ¹		FUNDING	DUAGE			
ZVARIOUS	2000	99 _ 339.02	-		TEWIDE HIGHWAY PROJECT				KYTC YEAR	AMOUNT
	2000	Parent No.: 99 _ 339.02			ERMEDIATE PLANNING)	SP	D	2006		\$500,000
					pints: From: To:				Total	\$500,000
				Scope	: STRATGIC CORR STDY(O)					
ZVARIOUS	1998	99 _ 340.00	-		BAN TRANSPORTATION	FUNDING	PHASE	GA YEAR	KYTC YEAR	AMOUNT
		Parent No.:			JDIES FOR AREAS WITH 5,000 50,000 POPULATION	SP	D	2003		\$400,000
	4000	99 _ 340.00		10	,	1				
	1998	99 - 340.00		Milon	pints: From: To:				Total	\$400,000

Page: 9 21 AUG 2002

COUNTY	п	EM NO. & PARENT NO	ROUTE	LENGTH	DESCRIPTION	FUND-SCHE	EDULING IN	IFORMATION	
ZVARIOUS	1998 1998	99 _ 341.00 Parent No.: 99 _ 341.00	-	ST TC Milep	RBAN TRANSPORTATION I'UDIES FOR AREAS WITH 5,000 D 50,000 POPULATION points: FOR: TO:	FUNDING PHASE SP D	GA YEAR 2004	KYTC YEAR Total	AMOUNT \$400,000 \$400,000
ZVARIOUS	2000 2000	99 _ 341.01 Parent No.: 99 _ 341.01	-	UF ST TC Milep	De: SMALL URB STDY UPD(O) REBAN TRANSPORTATION TUDIES FOR AREAS WITH 5,000 D 50,000 POPULATION Doints: From: To: De: SMALL URB STDY UPD(O)	FUNDING PHASE SP D	GA YEAR 2005	KYTC YEAR Total	AMOUNT \$400,000 \$400,000
ZVARIOUS	2000 2000	99 _ 341.02 Parent No.: 99 _ 341.02		UF ST TC Milep	RBAN TRANSPORTATION FUDIES FOR AREAS WITH 5,000 D 50,000 POPULATION points: From: To: poe: SMALL URB STDY UPD(O)	FUNDING PHASE SP D	GA YEAR 2006	KYTC YEAR	AMOUNT \$400,000 \$400,000
ZVARIOUS	1998 1998	99 _ 345.00 Parent No.: 99 _ 345.00	-	IN Miler	TATEWIDE OFF-SYSTEM BRIDGE SPECTION points: From: To: pe: BRIDGE INSPECTION(P)	FUNDING PHASE BRZ C	GA YEAR 2003	KYTC YEAR	AMOUNT \$800,000 \$800,000
ZVARIOUS	1998 1998	99 _ 346.00 Parent No.: 99 _ 346.00	-	IN Miler	TATEWIDE OFF-SYSTEM BRIDGE SPECTION points: From: To: pe: BRIDGE INSPECTION(P)	FUNDING PHASE BRZ C	GA YEAR 2004	KYTC YEAR Total	AMOUNT \$800,000 \$800,000
ZVARIOUS	2000 2000	99 _ 346.01 Parent No.: 99 _ 346.01	-	IN Milep	TATEWIDE OFF-SYSTEM BRIDGE SPECTION points: From: To: pe: BRIDGE INSPECTION(P)	FUNDING PHASE BRZ C	GA YEAR 2005	KYTC YEAR Total	AMOUNT \$800,000 \$800,000
ZVARIOUS	2000 2000	99 _ 346.02 Parent No.: 99 _ 346.02	-	IN Milep	TATEWIDE OFF-SYSTEM BRIDGE SPECTION points: From: To: pe: BRIDGE INSPECTION(P)	FUNDING PHASE BRZ C	GA YEAR 2006	KYTC YEAR Total	AMOUNT \$800,000 \$800,000
ZVARIOUS	2002 2002	99 - 346.03 Parent No.: 99 - 346.03	-	IN Milep	TATEWIDE OFF-SYSTEM BRIDGE SPECTION points: From: To: pe: BRIDGE INSPECTION(P)	FUNDING PHASE BRZ C	GA YEAR 2007	KYTC YEAR Total	AMOUNT \$800,000 \$800,000
ZVARIOUS	2002 2002	99 _ 346.04 Parent No.: 99 _ 346.04	-	IN Milep	TATEWIDE OFF-SYSTEM BRIDGE SPECTION points: From: To: pe: BRIDGE INSPECTION(P)	FUNDING PHASE BRZ C	GA YEAR 2008	KYTC YEAR Total	AMOUNT \$800,000 \$800,000
ZVARIOUS	1998 1998	99 _ 350.00 Parent No.: 99 _ 350.00	-	NA PF Miler	ESIGN FUNDS FOR STATEWIDE ATIONAL HIGHWAY SYSTEM ROJECTS points: From: To: po: PE & ENVIRONMENTAL(O)	FUNDING PHASE NH D	GA YEAR 2003	KYTC YEAR Total	AMOUNT \$2,000,000 \$2,000,000
ZVARIOUS	1998 1998	99 - 351.00 Parent No.: 99 - 351.00	-	RC Miler	AIL PROTECTION ON VARIOUS DUTES points: From: To: pe: SAFETY-RR PROTECTN(P)	FUNDING PHASE RRP C	GA YEAR 2003	KYTC YEAR Total	AMOUNT \$2,000,000 \$2,000,000
ZVARIOUS	1998 1998	99 _ 352.00 Parent No.: 99 _ 352.00	-	RC Milep	AIL PROTECTION ON VARIOUS DUTES points: From: To: pe: SAFETY-RR PROTECTN(P)	FUNDING PHASE	GA YEAR 2004	KYTC YEAR Total	AMOUNT \$2,000,000 \$2,000,000
ZVARIOUS	2000 2000	99 - 352.01 Parent No.: 99 - 352.01	-	RC Milep	AIL PROTECTION ON VARIOUS DUTES points: From: To: pe: SAFETY-RR PROTECTN(P)	FUNDING PHASE RRP C	GA YEAR 2005	KYTC YEAR	AMOUNT \$2,000,000 \$2,000,000

Page: 10 21 AUG 2002

COUNTY	IT	EM NO. & PARENT NO	ROUTE	LENGTH	DESCRIPTIO	ON	FUN	D-SCHI	EDULING IN	FORMATION	
ZVARIOUS	2000	99 _ 352.02	-	RAI	L PROTECTION ON	VARIOUS	FUNDING	PHASE	GA YEAR	KYTC YEAR	AMOUNT
		Parent No .:		ROU	JTES		RRP	С	2006		\$2,000,000
	2000	99 - 352.02		•	pints: From: e: SAFETY-RR PRO	To: TECTN(P)				Total	\$2,000,000
ZVARIOUS	2002	99 _ 352.03 Parent No.:	-		L PROTECTION ON	VARIOUS	FUNDING			KYTC YEAR	AMOUNT
	2002	99 - 352.03		Milepo	oints: From:	To:	RRP	С	2007	-	\$2,000,000
				Scope	: SAFETY-RR PRO	TECTN(P)				Total	\$2,000,000
ZVARIOUS	2002	99 _ 352.04	-	RAI	L PROTECTION ON	VARIOUS	FUNDING	PHASE	GA YEAR	KYTC YEAR	AMOUNT
		Parent No .:		ROU	JTES		RRP	С	2008		\$2,000,000
	2002	99 - 352.04			pints: From: e: SAFETY-RR PRO	To: TECTN(P)				Total	\$2,000,000
ZVARIOUS	1998	99 - 353.00	-	STA	TEWIDE HAZARD E	LIMINATION	FUNDING			KYTC YEAR	AMOUNT
	1998	Parent No.: 99 - 353.00			pints: From:	To:	HES	D	2003		\$500,000
				Scope	: SAFETY-HAZARD	ELIM(P)	HES	С	2003	T	\$3,880,000
										Total	\$4,380,000
ZVARIOUS	1998	99 _ 354.00	-	STA	TEWIDE HAZARD E	LIMINATION	FUNDING	PHASE	GA YEAR	KYTC YEAR	AMOUNT
		Parent No.:		Milepo	oints: From:	To:	HES	D	2004		\$500,000
	1998	99 _ 354.00		•	: SAFETY-HAZARD		HES	С	2004		\$8,200,000
										Total	\$8,700,000
ZVARIOUS	2000	00 354.01	-	STA	TEWIDE HAZARD E		FUNDING	PHASE	GA YEAR	KYTC YEAR	AMOUNT
LVARIOUS	2000	99 _ 354.01 Parent No.:								KITO TEAK	
	2000	99 - 354.01			oints: From: e: SAFETY-HAZARD	To:	HES HES	D C	2005 2005		\$500,000 \$7,800,000
				Зсоре	. SAFETT-HAZARL		TIEG	0	2003	Total	\$8,300,000
ZVARIOUS	2000	99 _ 354.02	-	SIA	TEWIDE HAZARD E	LIMINATION	FUNDING			KYTC YEAR	AMOUNT
	2000	Parent No.: 99 _ 354.02		•	pints: From:	To:	HES	D	2006		\$500,000
	2000	00 1 00 102		Scope	: SAFETY-HAZARD	D ELIM(P)	HES	С	2006	Total	\$7,800,000 \$8,300,000
											\$8,300,000
ZVARIOUS	2002	99 _ 354.03	-	STA	TEWIDE HAZARD E	LIMINATION	FUNDING	PHASE	GA YEAR	KYTC YEAR	AMOUNT
		Parent No.:		Milepo	oints: From:	To:	HES	D	2007		\$500,000
	2002	99 - 354.03		Scope	: SAFETY-HAZARD	DELIM(P)	HES	С	2007		\$7,800,000
										Total	\$8,300,000
ZVARIOUS	2002	99 _ 354.04	-	STA	TEWIDE HAZARD E		FUNDING	PHASE	GA YFAR	KYTC YEAR	AMOUNT
	2002	Parent No.:					HES	D	2008		\$500,000
	2002	99 - 354.04		•	pints: From: e: SAFETY-HAZARD	To:) FLIM(P)	HES	c	2008		\$300,000
				ocope				5	2000	Total	\$8,300,000
ZVARIOUS	1998	99 _ 355.00	-		L SEPARATION ON ' JTES	VARIOUS			GA YEAR	KYTC YEAR	AMOUNT
	1998	Parent No.: 99 - 355.00			pints: From:	To:	RRS	С	2003		\$2,000,000
	1330	<i>99 - 3</i> 00.00			e: SAFETY-RR SEP					Total	\$2,000,000
ZVARIOUS	2000	00 356.02	-	RAI	L SEPARATION ON	VARIOUS		PHACE	GA YEAP	KYTC YEAR	AMOUNT
	2000	99 _ 356.02 Parent No.:			JTES		L			KITO TEAK	
	2000	99 _ 356.02		Milepo	pints: From:	To:	RRS	С	2006	Tetal	\$4,000,000
					: SAFETY-RR SEP	ARATN(P)				Total	\$4,000,000
ZVARIOUS	2002	99 _ 356.03	-	RAI	L SEPARATION ON	VARIOUS	FUNDING	PHASE	GA YEAR	KYTC YEAR	AMOUNT
		Parent No.:			JTES		RRS	С	2007		\$4,000,000
	2002	99 - 356.03			pints: From:	To:		-		Total	\$4,000,000
				Scope	: SAFETY-RR SEP	ARATN(P)					φ 4,000,000

Page: 11 21 AUG 2002

COUNTY	ITEM NO. & PARENT NO	ROUTE	LENGTH	DESCRIPTION	FUND-SCHE	DULING IN	FORMATION	
ZVARIOUS	2002 99 . 356.04 Parent No.: 2002 99 . 356.04	-	RO Milep	IL SEPARATION ON VARIOUS UTES oints: From: To: e: SAFETY-RR SEPARATN(P)	FUNDING PHASE RRS C	2008	KYTC YEAR	AMOUNT \$4,000,000 \$4,000,000
ZVARIOUS	1998 99 . 357.04 Parent No.: 1998 99 . 357.00	-	FO OF Milep	SCOPE PROJECTS SCHEDULED R DESIGN IN THE "OUT YEARS" THE SIX YEAR PLAN pints: From: To: e: SCOPING STUDY(O)	FUNDING PHASE SP D	2003	KYTC YEAR	AMOUNT \$200,000 \$200,000
ZVARIOUS	1998 99 . 357.05 Parent No.: 1998 99 . 357.00	-	FO OF Milep	SCOPE PROJECTS SCHEDULED R DESIGN IN THE "OUT YEARS" THE SIX YEAR PLAN points: From: To: e: SCOPING STUDY(O)	FUNDING PHASE SP D	2004	KYTC YEAR	AMOUNT \$200,000 \$200,000
ZVARIOUS	2000 99 - 357.06 Parent No.: 2000 99 - 357.06	-	FO OF Milep	SCOPE PROJECTS SCHEDULED R DESIGN IN THE "OUT YEARS" THE SIX YEAR PLAN oints: From: To: e: SCOPING STUDY(O)	FUNDING PHASE SP D	2005	KYTC YEAR	AMOUNT \$200,000 \$200,000
ZVARIOUS	2000 99 . 357.07 Parent No.: 2000 99 . 357.07	-	FO OF Milep	SCOPE PROJECTS SCHEDULED R DESIGN IN THE "OUT YEARS" THE SIX YEAR PLAN oints: From: To: e: SCOPING STUDY(O)	FUNDING PHASE SP D	2006	KYTC YEAR	AMOUNT \$200,000 \$200,000
ZVARIOUS	2002 99 . 362.00 Parent No.: 2002 99 . 362.00	-	(CC WII CU HE IN :	NDING FOR KY SCENIC BYWAYS DUNTRY MUSIC HIGHWAY, DERNESS ROAD HIGHWAY, MBERLAND CULTURAL RITAGE HIGHWAY) AS OUTLINED 2002 FEDERAL PROPRIATIONS BILL. (02KYD) points: From: To:	FUNDING PHASE KYD C	2002	KYTC YEAR Total	AMOUNT \$1,106,000 \$1,106,000
ZVARIOUS	2002 99 . 363.00 Parent No.: 2002 99 . 363.00	-	Scop ST, OP BA Milep	e: MATCHED FED FUNDS(O) ATEWIDE TRANSPORTATION ERATIONS CENTER (STOC) SED IN FRANKFORT. (02KYD) points: From: To: e: ITS(P)	FUNDING PHASE KYD C	2002	KYTC YEAR Total	AMOUNT \$2,500,000 \$2,500,000
ZVARIOUS	2002 99 . 364.00 Parent No.: 2002 99 . 364.00	-	SY EA SO Milep	RAL HIGHWAY INFORMATION STEM PILOT PROGRAM IN STERN KY (511) BASED IN MERSET. (02KYD) oints: From: To: e: ITS(P)	FUNDING PHASE KYD C	2002	KYTC YEAR	AMOUNT \$2,500,000 \$2,500,000
ZVARIOUS	2002 99 . 365.00 Parent No.: 2002 99 . 365.00	-	"KE CA IMF FEI (02 Milep	DERAL "TCSP" FUNDS FOR INTUCKY TRANSPORTATION BINET REGIONAL TRAIL PROVEMENTS" FROM FY02 DERAL APPROPRIATIONS BILL. KYD) points: From: To:	FUNDING PHASE	2002	KYTC YEAR	AMOUNT \$2,937,500 \$2,937,500
ZVARIOUS	1996 99 - 1052.00 Parent No.: 1996 99 - 1052.00	-	"SF Milep	e: TRANSP ENHANCEMENT(P) PECIALIZED CONTRACTS" points: From: To: e: DESIGN ENGINEERING(O)	FUNDING PHASE SP C	2002	KYTC YEAR	AMOUNT \$950,000 \$950,000
ZVARIOUS	1998 99 - 1062.00 Parent No.: 1998 99 - 1062.00	-	BR Milep	ATEWIDE UNDERWATER IDGE INSPECTION oints: From: To: e: BRIDGE INSPECTION(P)	FUNDING PHASE BRX C	2003	KYTC YEAR Total	AMOUNT \$250,000 \$250,000

Page: 12 21 AUG 2002

COUNTY	IT	EM NO. & PARENT NO	ROUTE	LENGTH	DESCRIPTION	FUND-SCH	EDULING IN	FORMATION	
ZVARIOUS	1998 1998	99 - 1063.00 Parent No.: 99 - 1063.00	-	BRII Milepo	TEWIDE UNDERWATER OGE INSPECTION ints: From: To: : BRIDGE INSPECTION(P)	FUNDING PHASE BRX C	GA YEAR 2004	KYTC YEAR Total	AMOUNT \$250,000 \$250,000
ZVARIOUS	2000 2000	99 _ 1063.01 Parent No.: 99 _ 1063.01	-	STA BRII Milepo	TEWIDE UNDERWATER DGE INSPECTION ints: From: To: : BRIDGE INSPECTION(P)	FUNDING PHASE BRX C	GA YEAR 2005	KYTC YEAR Total	AMOUNT \$250,000 \$250,000
ZVARIOUS	2000 2000	99 _ 1063.02 Parent No.: 99 _ 1063.02	-	BRII Milepo	TEWIDE UNDERWATER DGE INSPECTION ints: From: To: : BRIDGE INSPECTION(P)	FUNDING PHASE BRX C	GA YEAR 2006	KYTC YEAR Total	AMOUNT \$250,000 \$250,000
ZVARIOUS	1998 1998	99 - 1064.00 Parent No.: 99 - 1064.00	-	Milepo	ECIALIZED CONTRACTS" ints: From: To: : DESIGN ENGINEERING(O)	FUNDING PHASE SP C	GA YEAR 2003	KYTC YEAR	AMOUNT \$450,000 \$450,000
ZVARIOUS	1998 1998	99 - 1065.00 Parent No.: 99 - 1065.00	-	Milepo	ECIALIZED CONTRACTS" ints: From: To: : DESIGN ENGINEERING(O)	FUNDING PHASE SP C	GA YEAR 2004	KYTC YEAR	AMOUNT \$950,000 \$950,000
ZVARIOUS	2000 2000	99 _ 1065.01 Parent No.: 99 _ 1065.01	-	Milepo	ECIALIZED CONTRACTS" ints: From: To: : DESIGN ENGINEERING(O)	FUNDING PHASE SP C	GA YEAR 2005	KYTC YEAR	AMOUNT \$450,000 \$450,000
ZVARIOUS	2000 2000	99 _ 1065.02 Parent No.: 99 _ 1065.02	-	Milepo	ECIALIZED CONTRACTS" ints: From: To: : DESIGN ENGINEERING(O)	FUNDING PHASE SP C	GA YEAR 2006	KYTC YEAR	AMOUNT \$950,000 \$950,000
ZVARIOUS	1998 1998	99 _ 1066.00 Parent No.: 99 _ 1066.00	-	REF Milepo	TEWIDE BRIDGE LACEMENT DESIGN FUNDS ints: From: To: : BRIDGE REPLACEMENT(P)	FUNDING PHASE BRX D	GA YEAR 2003	KYTC YEAR Total	AMOUNT \$500,000 \$500,000
ZVARIOUS	2002 2002	99 . 1068.01 Parent No.: 99 . 1068.01		REF Milepo	TEWIDE BRIDGE LACEMENT (BRX) ints: From: To: : BRIDGE REPLACEMENT(P)	FUNDING PHASE BRX D BRX R BRX U	GA YEAR 2005 2006 2006	KYTC YEAR	AMOUNT \$2,500,000 \$2,500,000 \$1,500,000 \$6,500,000
ZVARIOUS	2002 2002	99 - 1068.02 Parent No.: 99 - 1068.02	-	REF	TEWIDE BRIDGE LACEMENT (BRX) ints: From: To: : BRIDGE REPLACEMENT(P)	FUNDING PHASE BRX D BRX R	GA YEAR 2006 2008	KYTC YEAR	AMOUNT \$1,500,000 \$2,500,000 \$4,000,000
ZVARIOUS	2002 2002	99 _ 1068.03 Parent No.: 99 _ 1068.03	-	REF Milepo	TEWIDE BRIDGE LACEMENT (BRX) ints: From: To: : BRIDGE REPLACEMENT(P)	FUNDING PHASE BRX D	GA YEAR 2007	KYTC YEAR Total	AMOUNT \$1,500,000 \$1,500,000
ZVARIOUS	2002 2002	99 - 1068.04 Parent No.: 99 - 1068.04	-	REF Milepo	TEWIDE BRIDGE LACEMENT (BRX) ints: From: To: : BRIDGE REPLACEMENT(P)	FUNDING PHASE BRX D	GA YEAR 2008	KYTC YEAR Total	AMOUNT \$1,500,000 \$1,500,000
ZVARIOUS	2000 2000	99 - 1070.02 Parent No.: 99 - 1070.02		TO I COU MAI Milepo	ABLISH STATEWIDE PROGRAM FUND BRIDGE SCOUR INTER-MEASURES FOR STATE- NTAINED BRIDGES ints: From: To: : BRIDGE INSPECTION(P)	FUNDING PHASE BRO C	GA YEAR 2003	KYTC YEAR Total	AMOUNT \$2,000,000 \$2,000,000

Page: 13 21 AUG 2002

KENTUCKY TRANSPORTATION CABINET SIX YEAR HIGHWAY PLAN FY- 2002 THRU FY- 2008

COUNTY	ITEM NO. & PAREN	T NO ROUTE	LENGTH	DESCRI	PTION	FUN	ID-SCHE	EDULING IN	FORMATION		
ZVARIOUS	2000 99 . 1070.0 Parent No.: 2000 99 . 1070.0		TO CO MA Milepo	TABLISH STATEV FUND BRIDGE S UNTER-MEASUR INTAINED BRIDG points: From:	COUR ES FOR STATE- ES To:	FUNDING BRO	PHASE C	GA YEAR 2004	KYTC YEAR	AMOUNT \$1,000,000 \$1,000,000	
ZVARIOUS	2000 99 . 1071.0 Parent No.: 2000 99 . 1071.0		DE PRO BRI FOU Milepo	e: BRIDGE INSP VELOP AND EST/ OGRAM FOR EV/ IDGES WITH UNK UNDATIONS FOR oints: From: e: BRIDGE INSP	ABLISH A ALUATING KNOWN SCOUR To:	FUNDING BRO	PHASE C	GA YEAR 2004	KYTC YEAR Total	AMOUNT \$2,000,000 \$2,000,000	
ZVARIOUS	1998 99 _ 5004.0 Parent No.: 1998 99 _ 5004.0		RO	ATEWIDE LANDS CKFALL CORREC oints: From: e: LANDSLIDE R	TIONS To:	FUNDING	PHASE C	GA YEAR 2003	KYTC YEAR Total	AMOUNT \$1,000,000 \$1,000,000	
ZVARIOUS	1998 99 <u>5006.0</u> Parent No.: 1998 99 <u>5006.0</u>		RO	ATEWIDE LANDSI CKFALL CORREC oints: From: e: LANDSLIDE R	TIONS To:	FUNDING SP	PHASE C	GA YEAR 2004	KYTC YEAR	AMOUNT \$1,000,000 \$1,000,000	