MANUAL TITLE: Permits Guidance Manual	REVISION NO.:	5
DATE REQUESTED: March 28, 2024	REPRINT:	
REQUESTED BY: April Deaton	NEW:	

CHAPTER/ SECTION	EXPLANATION	OLD PAGES TO BE DELETED	NEW PAGES TO BE ADDED
	The purpose of this printing is to include the following revised policy in the <i>Permits Guidance Manual</i> . This revision also includes one index.		
PE-01	Table of Contents	PE-01	PE-01
PE-2101	Vegetation Management Overview	PE-2101	PE-2101
Produced & Distributed by Organizational Management Branch			

MANUAL TITLE: Permits Guidance Manual	REVISION NO.: 4	
DATE REQUESTED: April 18, 2023		
REQUESTED BY: April Deaton	NEW:	

CHAPTER/ SECTION	EXPLANATION	OLD PAGES TO BE DELETED	NEW PAGES TO BE ADDED
	The purpose of this printing is to include the following revised exhibits in the <i>Permits Guidance Manual</i> .		
PE-9000	Traffic Impact Study Requirements	PE-9010	PE-9010
Produced & Distributed by Organizational Management Branch			

MANUAL TITLE: Permits Guidance Manual	REVISION NO.:	3
DATE REQUESTED: January 6, 2023		
REQUESTED BY: April Deaton	NEW:	

CHAPTER/ SECTION	EXPLANATION	OLD PAGES TO BE DELETED	NEW PAGES TO BE ADDED
	The purpose of this printing is to include the following revised exhibits in the <i>Permits Guidance Manual</i> .		
PE-01	Table of Contents	PE-01	PE-01
PE-2101	Vegetation Management- Overview	PE-2101	PE-2101
Produced & Distributed by Organizational Management Branch			

MANUAL TITLE: Permits Guidance Manual	REVISION NO.:	2
DATE REQUESTED: June 10, 2022		
REQUESTED BY: April Deaton	NEW:	

CHAPTER/ SECTION	EXPLANATION	OLD PAGES TO BE DELETED	NEW PAGES TO BE ADDED
	The purpose of this printing is to include the following revised exhibits in the <i>Permits Guidance Manual</i> .		
PE-00	Table of Contents Glossary	PE-01 PE-03	PE-01 PE-03
PE-301	Overview	PE-301	PE-301
PE-302	Installations on Fully Controlled Access Highways	PE-302	PE-302
PE-303	Installations on Non-Fully Controlled Highways	PE-303	PE-303
PE-304	Natural Gas / Petroleum Fractions	PE-304	PE-304
Produced & Distributed by Organizational Management Branch			

MANUAL TITLE: Permits Guidance Manual	REVISION NO.:	1
DATE REQUESTED: October 19, 2021	REPRINT:	
REQUESTED BY: April Deaton	NEW:	

CHAPTER/ SECTION	EXPLANATION	OLD PAGES TO BE DELETED	NEW PAGES TO BE ADDED
	The purpose of this printing is to include the following revised exhibits in the <i>Permits Guidance Manual</i> .		
PE-9022	Application for Electronic Advertising Device, TC 99-222	PE-9022	PE-9022
PE-9023	Advertising Device Annual Permit Renewal Request, TC 99-223	PE-9023	PE-9023
PE-9024	Advertising Device or Exchange Credit Ownership Transfer, TC 99-224	PE-9024	PE-9024
Produced & Distributed by Organizational Management Branch			

PERMITS Manual



COMMONWEALTH OF KENTUCKY TRANSPORTATION CABINET

September 2021



Produced by Organizational Management Branch Office of Human Resource Management





COMMONWEALTH OF KENTUCKY TRANSPORTATION CABINET transportation.ky.gov

Andy Beshear GOVERNOR Jim Gray SECRETARY

OFFICE OF THE SECRETARY OFFICIAL ORDER 112620

SUBJECT: *Permits Guidance Manual*

This manual has been prepared to provide information and guidance to personnel of the Kentucky Transportation Cabinet. Its purpose is to establish uniformity in the interpretation and administration of laws, regulations, policies, and procedures applicable to the operations and services of the Permits Branch within the Division of Maintenance and its relationship with other units of the Cabinet.

The policies and procedures set forth herein are hereby approved and declared effective unless officially changed.

All previous instructions, written and oral, relative to or in conflict with this manual are hereby superseded.

Signed and approved this 17 day of September, 2021.

Jim Gray Secretary

Approved as to Legal Form

-Docusioned by: Will Fogle

Office of Legal Services

	F	Division of Maintenance	Table of Contents
01	TABL	E OF CONTENTS	
02	ABBR	EVIATIONS	
100		DOUCTION	00/21
	101 102	-	
	102	•	
	105		
200	GENERAL		
	201	Overview	
	202		Approval
	203		ures
	204	Work Zone Safety	
300	UTILI	TIES	
	301	Overview	
	302		cess Highways
	303	Installations on Non-Fully Controlle	d Access Highways 06/22
	304	Natural Gas / Petroleum Fractions	
	305	Bridge Installations	
400	FNTR	ANCES	
400	401		
500		SS CONTROL	
	501	Overview	
600	SCHO	OL SITES	
-	601		
700	AIR RIGHTS		
	701	Overview	

800	DRAINAGE				
	801	Overview			
900	GEOP	PHYSICAL SURVEYS			
	901	Overview			
1000	GRAD	-			
	1001	Overview			
1100	WELC	COME SIGNS			
	1101	Overview			
1200	FAIRS	6, PARADES, FESTIVALS, & BANNERS			
	1201	Overview			
1300	GARB	AGE CONTAINERS			
	1301	Overview			
1400	TRAFF	FIC			
	1401	Roadway Lighting			
	1402	Electrical Traffic Control Devices			
1500	UNDE	ERGROUND EXCAVATIONS, MINES, & QUARR	IES WITHIN RIGHT OF WAY		
	1501	Overview			
1600	POND	DING OF WATER ON RIGHT OF WAY			
	1601	Overview			
1700	TRAN	ISIT SHELTERS			
	1701	Overview			
1800	ROAD	OSIDE CHEMICALS			
	1801	Overview			
1900	GAS 8	& OIL WELL DRILLING ADJACENT TO RIGHT OF	WAY		
	1901	Overview			
2000	LAND	SCAPING			
	2001	Overview			
2100	VEGE	TATION MANAGEMENT			
	2101	Overview			

TABLE OF CONTENTS

2200	RECYCLERS 2201 Overview	
2300	ADVERTISING DEVICES	
	2301 Overview	
2400	ACCESS CONTROL FENCE REMOVAL / REPLACEMENT	
	2401 Overview	
2500	WAYFINDING, TODS, LOGO, & OTHER PERMITTED SIGNS	
	2501 Overview	
03	GLOSSARY	06/22
9000	EXHIBITS	



Division of Maintenance	Abbreviations
Permits Manual	

AASHTO	American Association of State Highway and Transportation Officials
ACORD	Association of Operations Research and Development
ADT	Average Daily Traffic
AWWA	American Water Works Association
BOE	Board of Education
CABINET	Kentucky Transportation Cabinet
CDE	Chief District Engineer
COMMISSIONER	Commissioner of the Department of Highways
DEPARTMENT	Department of Highways
FHWA	Federal Highway Administration
KAR	Kentucky Administrative Regulations
KDE	Kentucky Department of Education
KRS	Kentucky Revised Statutes
КҮТС	Kentucky Transportation Cabinet
MOA	Memorandum of Agreement
MS4	Municipal Separate Storm Sewer Systems
MUTCD	Manual on Uniform Traffic Control Devices

NESC	National Electric Safety Code	
PE	Polyethylene pipe	
PHMSA	United States Department of Transportation Pipeline Hazardous Materials Safety Administration	
REDA	Roadside Environment District Administrator	
SHE	State Highway Engineer	
SI	System of Units	
STANDARD SPECIFICATIONS	Kentucky Transportation Cabinet Department of Highways Standard Specifications for Road and Bridge Construction	
SYMS	Specified Minimum Yield Strength	
TEBM	Transportation Engineering Branch Manager	
TODS	Tourist-oriented Directional Signs	
ттср	Temporary Traffic Control Plan	
USGS	United States Geographical Survey	



Division of Maintenance	Chapter INTRODUCTION
Permits Manual	Subject Design of This Manual
ORGANIZATION & NUMBERING Chapters—The subject matter in the manual is divided into chapters. chapter title appears in the upper right-hand corner of the first page of subject and in the upper left-hand corner of subsequent pages.	

Subjects—Chapters are arranged by subjects.

Subject Number—Each subject is assigned a number, which appears in the upper right-hand corner of each page of the subject.

Subject Title—The title of a subject appears in the upper right-hand corner of the first page of a subject and in the upper left-hand corner of any subsequent pages.

"PE" Prefix—Preceding each subject number, this prefix stands for the manual title *Permits Manual*.

Date—The latest issuance date of a subject appears at the bottom of each page of the subject. This date agrees with the latest issuance date shown for the subject in the Table of Contents (**PE-01**).

Page Numbering—Each subject has its own page numbering, which appears at the bottom of each page.

LOCATING

INFORMATION

Two indexes appear at the front of the manual and two indexes appear at the back:

Table of Contents (PE-01) — This index at the front lists the titles of the manual's chapters and their subjects, as well as other information, in numerical order. It includes the latest issuance dates of all the subjects. As the manual matures, these dates change.

Design of This Manual

LOCATING	
INFORMATION (CONT.)	
	 Abbreviations (PE-02)—This index at the front provides a reference for many of the common abbreviations and acronyms used throughout the manual. Glossary (PE-03)—This index is at the back of the manual. Most definitions used in this manual conform to the approved definitions of highway terms adopted by the American Association of State Highway Transportation Officials (AASHTO). Table of Exhibits (PE-9000)—This index at the back provides a list of all forms, diagrams, and drawings referenced in the manual.
Cross References	Subject Numbers within Narrative—A subject number within the
IN WANDAL	narrative on a page that directs the user to more information about the subject.
QUESTIONS	For answers to questions about the contents of the manual, please contact:
	Transportation Cabinet Office Building
	Division of Maintenance - Permits Branch
	200 Mero Street
	Frankfort, KY 40622
	(502) 564-4556
	For copies of the manual, please contact: Organizational Management Branch
	Transportation Cabinet Office Building
	Transportation Cabinet Office Building 200 Mero Street Frankfort, KY 40622
	Transportation Cabinet Office Building 200 Mero Street



	on of Maintenance	Chapter INTRODUCTION Subject Purpose & Process Overview
Purpose	This manual is designed to instruct the citizens of Kentucky and employees of the Department of Highways (Department) about the laws, regulations, and policies involved in obtaining an encroachment permit from the Department. In accordance with KRS 177.106(2), a person shall not cause an encroachment or allow an encroachment to remain under, on, or over any part of the right of way of a state-maintained road unless that person has first obtained an encroachment permit from the Department of Highways.	
Obtaining a Permit	To obtain an encroachment permit, the applicant shall file a completed copy of the appropriate permit application with the district office responsible for the county where the request is being made. District information is available at the following website: https://transportation.ky.gov/DistrictPages/Pages/default.aspx To obtain encroachment permit forms or access current policies, the applicant can visit the following website: https://transportation.ky.gov/Permits/Pages/	
REQUESTS PROCESSED BY PERMITS	 The Permits Staff processes the following requests: Utility Encroachments Utilities on Bridges Entrance Permits: Private, Commercial, Breaks in Access Control, and School Air Rights 	

REQUESTS PROCESSED BY PERMITS (CONT.)

- Geophysical Surveys
- Grading on Right of Way
- Welcome Signs
- Fairs, Festivals, Parades, & Banners
- Garbage Containers
- Roadway Lighting
- Electrical Traffic Control Devices
- Ponding Encroachments
- Transit Shelters
- Use of Roadside Chemicals
- Landscaping
- Vegetation Management
- ➢ Recyclers
- Advertising Devices
- Access Control Fence Replacement or Removal
- Frontage Roads on Department Right of Way
- Roadway Grade or Alignment Changes
- Any Encroachment According to KRS 177.106



Divisio	n of Maintenance	Chapter INTRODUCTION
Perm	nits Manual	<i>Subject</i> Overview of Authority
STAFF	District permits staff in the Engineering Support Branch are responsible for reviewing and processing all permit applications and maintaining the permit database and files. This responsibility includes, but is not limited to, assigning a permit number to the application, reviewing the application and obtaining the required information from the applicant, distributing for review, and processing final permit documentation after appropriate signatures, recommendations, and comments are obtained.	
CHIEF DISTRICT ENGINEER (CDE)	The Chief District Engineer (CDE) or designated representative is responsible for reviewing permit requests, furnishing recommendations or comments, and making the final decision on approval or disapproval of the application in accordance with PE-202, "Permit Processing Responsibility and Approval."	
PERMITS REQUESTED		
ON PROJECTS IN THE DESIGN PHASE	project areas during the pre Branch shall give recommen staff for further processing. be submitted as early as po on the Department of Highy Any permit for a completely included on the Departmen estimates (PS & E) date on on non-federal aid projects,	Branch shall review permit applications within construction phase. The Project Development indations and comments to the district permits Permit applications within project areas shall assible so the proposed location can be shown ways' (Department's) plans. If new facility that is not approved in time to be t's plans prior to the plans, specifications, and federal aid projects or prior to advertisement , should be held until the project is advertised on contract has been awarded.

Overview of Authority

PERMITS REQUESTED ON PROJECTS IN THE CONSTRUCTION PHASE

The Project Delivery and Preservation Branch shall review permits submitted on active construction projects and provide comments to the district permits staff for further processing. Once a project has been awarded, the permittee shall coordinate all work with the contractor and the Section Engineer responsible for that project.



GENERAL
ect
Overview

- **REQUIRED PERMITS** In accordance with KRS 177.106(2), a person shall not cause an encroachment or allow an encroachment to remain under, on, or over any part of the right of way of a state-maintained road unless that person has first obtained an encroachment permit from the Department of Highways.
- **PERMIT DISCRETION** Encroachment permits are entirely discretionary in nature. Substandard performance, an illegal encroachment, or any other irresponsible act, as deemed by the Department of Highways (Department), by an applicant or permittee is adequate grounds for revocation of the existing permit and/or for refusal to issue future permits.

NON-PERMITTED ENCROACHMENTS

If the Department determines that an encroachment, for which an encroachment permit has not been issued, interferes with the safe, convenient, and continuous use and maintenance of a road, the Department shall issue to the responsible party a notice of violation and order to remove or relocate the encroachment within seven (7) days, at the responsible party's expense.

If the Department orders the removal or change in location of any encroachment from the right of way and the responsible party fails to remove it or change its location within seven (7) days, the Department shall:

- 1. Cause the removal of the encroachment; and
- 2. Recoup the cost of removal from the responsible party.

If the non-permitted encroachment is cause for an immediate concern, the district may remove the encroachment immediately in lieu of a seven (7) day notice.

REQUIRED DOCUMENTATION

All applicants shall give to the Department, at their own expense, drawings, documents, forms, agreements, leases, indemnities, and any other information detailed in this manual, including as-built plans, where applicable. If the permit requires engineered drawings or documents, they shall be stamped by a registered professional engineer.

When applying for an encroachment permit, the applicant shall submit a completed TC 99-1A form, *Application for Encroachment Permit* (Exhibit 9001), and include a statement that completely details the request. If the permit is approved, the Department shall issue an encroachment permit on a TC 99-1B form, *Encroachment Permit* (Exhibit 9002). Forms TC 99-1A, TC 99-1B, and all related and accompanying documents and drawings comprise the permit. Transportation Cabinet Permits forms (TC 99) are located at:

https://transportation.ky.gov/Organizational-Resources/Pages/Forms-Library-(TC-99).aspx

REQUIRED SIGNATURES

Applications shall be signed by the property owner or an authorized representative of the property owner. Governmental agencies with local jurisdiction may sign the application form for applications considered to be in the public interest. When an applicant seeks a permit to install or extend a utility that is or will be owned and maintained for public use by a utility company, an authorized representative of the utility company shall co-sign the application.

CONSTRUCTION

REQUIREMENTS Permit work that affects the traveled way shall be constructed by a contractor who is prequalified to perform work for the Department. The Division of Construction Procurement maintains the list of prequalified contractors. The permittee shall utilize contractors prequalified in the appropriate work item(s) for the type of work covered by the permit. Additional information on work items and the prequalified contractor list are located at:

https://transportation.ky.gov/Construction-Procurement/Pages/Prequalification.aspx

CONSTRUCTION REQUIREMENTS (CONT.) If the permit work involve including but not limited to, d

If the permit work involves unusual or complicated circumstances, including but not limited to, drainage, guardrail, turn lanes, or signals, the permittee may be required to supply an inspection provided by a consultant prequalified in the Construction Engineering Services category, or reimburse the Department for these services if provided by the Department. The Division of Professional Services maintains the list of prequalified consultants.

Additional information on categories and the prequalified consultant lists are located at:

https://transportation.ky.gov/ProfessionalServices/Pages/Prequalification-Application-and-Instructions.aspx

The Department may also require prequalified contractors and inspection if the permittee has performed substandard or illegal work in the past, regardless of the type of permit request, and for any reason the Department deems appropriate.

Unless otherwise directed by the permit engineer or designated representative, all methods of construction on Department right of way shall conform to the latest edition of the *Kentucky Transportation Cabinet Department of Highways Standard Specifications for Road and Bridge Construction (Standard Specifications)*.

After construction, an inspection of the completed facility shall determine if it has been constructed in accordance with the requirements of the approved permit and if all portions of the right of way have been satisfactorily restored. Any materials the Department chooses to retain shall be delivered and placed as designated by the Department.

TRAFFIC CONTROLAll traffic control by the permittee shall comply with the Manual on
Uniform Traffic Control Devices (MUTCD), Standard Specifications,
Standard Drawings, "Work Zone Safety" policy (PE-204), and other
Department policies.

_

CATEGORICAL EXCLUSION	Form TC 99-28, <i>Categorical Exclusion Checklist</i> (Exhibit 9003), shall be completed for each permit application that involves a change in access control or use of airspace on the National Highway System. This shall be coordinated through the district environmental personnel. If an indication of an environmentally sensitive situation exists on the right of way, the applicant shall be immediately advised by the district that a more in-depth review shall be completed before continuing. If this review confirms the sensitivity of the request, the proposal shall not continue until the situation has been mitigated to the satisfaction of the agencies having jurisdiction. The applicant shall reimburse the Department for these services if provided by the Department.
Archaeological Coordination	When archaeological artifacts are discovered during work, the permittee shall cease work and contact the Division of Environmental Analysis immediately. Further action may be required on a case-by-case basis by the State Highway Engineer (SHE) or designee.
CANCELLATION DATE	The cancellation date shall be no longer than one year from the date the applicant submits their application. All permits not approved or denied by the cancellation date shall be cancelled unless an extension is granted by the Chief District Engineer (CDE) or designated representative.
COMPLETION DATE	When a permit is issued, a completion date shall be set. The completion date shall allow enough time to complete the work in full without time extensions. The permittee may request a time extension, in writing, to the district permit engineer. Time extensions shall be approved at the district's discretion.
Request for Reconsideration	Any person who has had an application for a permit denied at the district office may file a request for reconsideration with the SHE. The request shall be sent to the district office with a copy of the denied application, the denial letter from the district, and information from a registered professional engineer that documents the reasons for reconsideration.
	The district office shall forward the request to the Central Office Permits Branch. Central Office Permits Branch shall coordinate the review by all applicable Central Office divisions. Central Office Permits Branch shall forward the request and the comments from the Central Office review to the SHE for review and final decision. Central Office Permits Branch shall notify the district of the SHE decision, and the district shall notify the applicant.

FRONTAGE RIGHTS Policy regarding frontage rights for private property owners and exceptions to that policy are explained below:

Private Property Owners

If an application is made to install a privately owned encroachment on the state's right of way extending in front of the property of others, the signature of said owners stating their approval, or a copy of the recorded easement, shall be on or attached to the application before a permit shall be issued.

> Exceptions

Exceptions to the frontage rights policy shall be considered on a caseby-case basis only when roadway right of way is owned in fee simple. Exceptions require SHE approval and, if applicable, FHWA approval.



Division of Maintenance	Chapter GENERAL	
Permits Manual	Subject Permit Processing Responsibility & Approval	
DISTRICT OFFICE RESPONSIBILITIES The district shall process all permit requests, except applications for		

RESPONSIBILITIES The district shall process all permit requests, except applications for advertising devices and special projects, and shall obtain signatures and information necessary to obtain a permit.

CENTRAL OFFICE RESPONSIBILITIES

The Central Office Permits Branch shall review the following permit requests:

- > Air Rights (by lease and all mine-related activities)
- Breaks in access control
- Unprecedented requests requiring policy development or interpretation
- > Advertising Devices
- Major development or development of significant size including an entrance with signal request
- > School Sites
- New median crossovers or modifications to existing median crossovers
- Permits requiring Federal Highway Administration (FHWA) approval, including:
 - All requests or applications involving the interstate, with the exception of advertising devices
 - Any action that deviates from current fair market value where right of way was acquired with federal-aid funds

Permit Processing Responsibility & Approval

SIGNATORY		
AUTHORITY	The following defines permit signature authority:	
	The Chief District Engineer (CDE)	
	The CDE makes the final decision on approval or denial of all applications, other than those designated to Central Office or FHWA. The CDE may delegate approval authority for all permits except those not meeting Department of Highways (Department) policy.	
	Central Office Permits Branch	
	The Central Office Permits Branch has permit approval authority for advertising devices and special projects.	
	FHWA (per Stewardship Agreement)	
	The FHWA has permit approval authority for the following:	
	 Requests or applications involving the interstate 	
	 Any action that deviates from current fair market value where right of way was acquired with federal aid funds 	
FINAL DECISION ON		
PERMIT REQUEST	For all permit requests, except advertising devices and special projects, the district shall notify the applicant of the final decision. For requests for advertising devices or special projects, Central Office Permits Branch shall notify the applicant of the final decision.	



Division of Maintenance	Chapter
	GENERAL
X restr	Subject
Permits Manual	Indemnity Requirements & Procedures

POLICY

The permittee, its successors and assigns, at all times from the date permitted work is commenced until such time as all permitted facilities or other encroachments are removed from the right of way and the right of way restored, shall defend, protect, indemnify and save harmless the Department of Highways (Department) from any and all liability claims and demands arising out of the work, encroachment, maintenance, or other undertaking by the permittee, its successors and assigns, related or undertaken pursuant to the granted permit, due to any claimed act or omission by the permittee, its servants, agents, employees, or contractors. This provision shall not inure to the benefit of any third party nor operate to enlarge any liability of the Department beyond that existing at common law or otherwise if this right to indemnity did not exist.

INDEMNITIES The Department shall require the applicant to obtain indemnities to defend, protect, and save harmless the Department. Indemnities shall be comprised of one or more of the following: a certificate of insurance to cover the liability to the Department, a payment bond or cashier's check to ensure payment of any penalties or required reimbursements, a performance bond to guarantee the performance of the permitted work, or a perpetual bond for companies who perform multiple projects at once. The Department will determine the appropriate types and amounts of indemnities required for each permit.

Indemnities may not be required for permits that:

- Do not affect the traveled way (all work is outside the clear zone) and do not alter or modify right of way
- Are requested by some governmental agencies and public utility companies (see "Self-Insured Status" below)
- Are for private entrances that do not have unusual or complicated requirements

Indemnity Requirements & Procedures

LIABILITY INSURANCE	A certificate of liability insurance shall be issued to the Department. The permittee is responsible for maintaining this coverage until the permitted work is inspected and accepted by the Department. The applicant/permittee shall provide an Association for Operations Research and Development (ACORD) certificate of liability insurance that meets the following requirements:	
	Minimum coverage of \$1,000,000.00 per occurrence.	
	Certificate holder listed as Kentucky Transportation Cabinet, Department of Highways, Permits. The address listed under certificate holder shall be the address of the district where the permitted work is located, or the address of Central Office for certificates covering permits statewide.	
	Endorsement indicating the Commonwealth of Kentucky and its agents as an Additional Insured.	
Payment Bonds	Payment bonds may be required for Vegetation Management permits and other permits as deemed necessary by the Department. The amount of the payment bond shall be determined by the Department.	
Performance Bonds	A performance bond shall be issued to the Department. The amount of the performance bond for any encroachment shall be equal to the estimated cost of the work, unless an engineering study is performed that justifies a different amount.	
	The performance bond shall be in full force and effective until the construction activities of the permit have been completed and the work accepted by the Department. After acceptance, the performance bond shall be released and a written notice shall be provided from the Department stating the work is accepted.	
	Bonds shall be received on a TC 99-7 form, <i>Encroachment Permit Bond</i> (Exhibit 9004), from a surety company for the use and benefit of the Department.	
	In lieu of a Performance Bond, the applicant may provide a cashier's check payable to the Kentucky State Treasurer for the full indemnity amount.	

payable to the Kentucky State Treasurer for the full indemnity amount. Once permitted work is complete and accepted by the Department, a written notice will be provided and the check amount will be refunded to the permittee. Indemnity Requirements & Procedures

Perpetual Bonds	Companies that have ongoing work or multiple permits within a district or
	multiple districts may apply for a perpetual bond. A perpetual bond is a
	performance bond that remains in effect and is greater than or equal to
	the total amount of work being performed by the company.

Self-Insured Status

Bonding requirements for governmental agencies and public utility companies shall be strictly at the discretion of the Department. The Department may allow entities to operate as self-insured or, for any reason, require an entity to obtain a surety bond for each permit request. Governmental agencies and public utility companies may request consideration for self-insured status by submitting a completed TC 99-8 form, Self-Insured Bond (Exhibit 9005), along with supporting financial documentation.



NE 304

		PE-204
Div	ision of Maintenance	Chapter GENERAL
Per	mits Manual	Subject Work Zone Safety
Ροιις	Devices (MUTCD), the De Drawings, Standard Specifi	aply with the <i>Manual on Uniform Traffic Control</i> partment of Highways (Department) <i>Standard</i> <i>ications</i> , and other required documents. fic control plan (TTCP) is required for requests
	 Parkways Work in the clear zon than one lane per direct Any other permit as de 	
Training Requirements	The Department requires t	rraining and qualification as follows: ervisor shall meet all training and qualification
	requirements.	nnician shall meet all training and qualification raining and qualification information is available

y at:

https://transportation.ky.gov/Materials/Pages/KQTL.aspx

- > All flaggers shall be trained in current MUTCD flagging procedures.
- > Proof of training shall be available for review at the Department's request. Qualifications shall be current within the last five (5) years.

Training Requirements (cont.)	If the applicant does not have qualified personnel, he or she shall either obtain the services of someone who is qualified or obtain the qualifications before a TTCP can be submitted and approved.
TTCP REQUIREMENTS	nen a certified TTCP is required per this policy, the following criteria shall met:
	A certified traffic control supervisor shall prepare and sign the TTCP on behalf of the applicant. The traffic control supervisor shall note their certification number on the TTCP.
	Qualified personnel and contact information shall be provided in the TTCP. Emergency contacts shall be provided and shall be available 24 hours a day.
	A certified traffic control supervisor on behalf of the district shall review and approve the TTCP. The traffic control supervisor shall note their certification number with their approval.
	A certified traffic control supervisor on behalf of the district shall review and approve all changes to the TTCP. The traffic control supervisor shall note their certification number with their approval.
	The applicant shall designate the supervisor or technician having primary responsibility and sufficient authority for implementing the TTCP.
	The TTCP shall include the following information:
	Work schedule
	• Exact date and time, supplied to the district up to two weeks before the event, as required by the district permit engineer
	The district may require that the applicant provide a public information plan. When a public information plan is required, the applicant shall submit it to the district for approval.
	The TTCP shall be developed using the current editions of the <i>Standard Specifications, Standard Drawings,</i> MUTCD, and other references as necessary. Information in the documents above may be noted in the TTCP and do not have to be duplicated.

Work Zone Safety

TTCP REQUIREMENTS (CONT.)

- Existing roadside safety hardware shall be maintained at an equivalent or better level than existed prior to project implementation.
- Total closures of a segment shall not be considered unless there is an approved detour available that can handle the expected increased traffic. Alternate travel routing shall not exceed 10 miles.
- Detours should only utilize state routes. At the discretion of the district, a detour may include a county, city, or private facility. Prior to issuing a permit that utilizes a non-state facility for a detour, the applicant shall submit proof of permission from the facility owner, as well as proof of an agreement between the applicant and facility owner that the applicant will restore any damages to the facility incurred as a result of the usage of the facility as a detour. The agreement shall specify that the Department is not responsible for any costs associated with the use of the non-state facility as a detour.
- The district shall approve the TTCP before any work is performed on right of way. Any work performed without an approved TTCP shall result in an immediate suspension of the permit. No additional work shall be performed until the Department is satisfied that additional measures have been taken to ensure that the applicant can execute the project within the permit's stipulations.
- For any work requiring a rolling roadblock on fully controlled access highways, a TC 99-210 form, Rolling Roadblock for Permitted Work on Fully Controlled Highways (Exhibit 9006) shall be submitted by the applicant.

STORAGE OF MATERIAL AND EQUIPMENT

In order to maintain a safe area for motorists and pedestrians, all construction materials shall be stored off of Department right of way. Construction materials shall not be placed inside the clear zone during periods of non-work.

All construction equipment shall be parked off of the right of way during non-working hours. No equipment shall be parked inside the clear zone during non-working hours. During working hours, the equipment, when not in use, shall be parked as far from the roadway as possible. In order to minimize obstacles adjacent to the roadway, all employee vehicles are to be parked off of Department right of way.

WORK AREA MAINTENANCE

During construction of the permitted work, the work area shall be clear of any debris which would create a hazard to the pedestrians and motorists using the roadway and adjacent appurtenances. This includes maintaining a debris-free roadway and shoulder (i.e., tracking of mud by trucks and cars). The permittee shall be responsible for ongoing inspections to ensure compliance with this requirement. If the work is being done in an urban area and involves sidewalk removal, a temporary walkway through the work area shall be provided for pedestrians.

Proper drainage shall be maintained at all times. All drainage structures and ditches shall be kept clear of any debris which would impede proper drainage. Proper erosion and sediment control structures shall be installed to prevent siltation of drainage structures and waters of the Commonwealth of Kentucky. Erosion and sediment control measures shall be implemented until vegetation is re-established. There shall be ongoing inspections by the permittee to ensure compliance with this requirement.

No trenches, holes, or pits shall be left open for any period of non-work (i.e., no trenches or pits left open overnight or over the weekend). Trench backfill shall be maintained in good condition by the contractor on a daily basis. The contractor shall conduct cleanup activities as construction progresses and immediately following the utility installation. All disturbed areas not designated to receive pavement shall be re-seeded a maximum of 30 days following backfill and cleanup activities.



Division of Maintenance	Chapter
	UTILITIES
X Konstr	Subject Overview
Permits Manual	

OVERVIEW

The purpose of this chapter is to prescribe the policies and conditions for accommodating utility facilities within the right-of-way limits of the roadways within the Kentucky State Highway System. Any utility company, firm, individual, or governmental agency seeking to perform any type of work or activity other than routine maintenance on the right of way of a non-fully controlled access highway within the Kentucky State Highway System shall obtain a permit from the Department of Highways (Department). Applicants may be required to submit attachment agreements or letters of acknowledgment from utility pole owners before obtaining a permit to attach a new utility.

Routine maintenance on utilities is defined as activities that consist of a short duration and do not involve excavation, traffic disruption, tree cutting or trimming, or chemical usage. Activities that involve excavation, traffic disruption, tree cutting or trimming, or chemical usage require permits pursuant to this policy manual.

The policies in this chapter apply to the facilities operating on Kentuckyowned right of way, with the exception of utility lines necessary for servicing highway facilities.

New or Relocated Utility Facilities

New or relocated utilities installed longitudinally shall be located behind the ditch and toe of slope as near to the edge of the right of way as practical or in designated utility strips. New or relocated utility facilities shall not be installed longitudinally under pavement, shoulder areas, or ditches. New pole lines installed longitudinally shall be located outside the clear zone.

UTILI	TIES
-------	------

NEW OR RELOCATED UTILITY FACILITIES

(CONT.)

Utilities, other than storm sewers, shall not be placed in medians. Policy **PE-304,** "Natural Gas/Petroleum Fractions," specifies utility companies that may be permitted to install facilities that transport natural gas or other explosive flammable substances within Department right of way. Exceptions to the requirements in this paragraph are at the discretion of the State Highway Engineer (SHE) and, when applicable, the Federal Highways Administration (FHWA).

With certain restrictions, utilities are permitted to cross any roadway. When practical, facilities shall cross perpendicular to the highway alignment and, preferably, under the highway.

EXISTING LONGITUDINAL

UTILITIES LOCATED

UNDERGROUND INSIDE

OF DITCHES Upgrades, improvements, or modifications other than routine maintenance shall be prohibited for existing longitudinal facilities located underground inside of ditches on Department right of way. The existing utility facilities shall be relocated from inside the ditches and installed in accordance with Department policy for new underground utility installations if they are to remain on Department right of way. Exceptions to this requirement are at the discretion of the SHE and, when applicable, the FHWA.

ENTRANCE

TREATMENTS Crossroads or entrances adjacent to the mainline roadway that are paved with concrete or bituminous surface shall be bored. Exceptions may be made if the district permit engineer determines that boring is not feasible. If traffic bound base is present, the open cut method may be used, provided it is maintained in a traversable condition during construction and returned to the equivalent of its original condition when the work is finished.

RESTORATION OF

RIGHT OF WAY The permittee shall be responsible for restoring any Department right of way disturbed during construction, relocation, or maintenance of a utility. This includes restoring the ground to original grade, sodding or seeding grass per the *Standard Specifications*, and restoring pavement per the permit requirements. Sidewalk facilities shall be restored to American with Disabilities Act (ADA) compliance.

FRONTAGE RIGHT REQUIREMENTS

If an application is made to install an encroachment on Department right of way extending in front of the property of others, the signature of the owners stating their approval or a copy of the recorded easement shall be attached to the application before a permit is issued.

Frontage right requirements shall be waived when the applicant/permittee is a governmental agency or public utility company installing facilities to serve the public. When a governmental agency or public utility company applies for permits to install private facilities not intended to serve the community, it is subject to property frontage rights and requires the signatures or consent of the property owners in front of whose properties the utility is placed.

When an applicant seeks a permit to install or extend a utility that is or will be owned and maintained for public use by a utility company, an authorized representative of the utility company shall co-sign the application.

Exceptions to frontage right requirements shall be evaluated on a case-bycase basis by the SHE and, when applicable, the FHWA.

Emergency Work

To expedite opening of a state route in an emergency, temporary exceptions may be granted for utility pole and appurtenances, loading standards, and splices. Once the emergency work is complete, utility owners shall begin the permitting process to remove all temporary material within Department right of way and to reconstruct the utility facility to meet this policy. The utility owner shall adhere to the timeline set by the district for correction of emergency work. The Chief District Engineer (CDE) or designee has authority to decide if a situation is an emergency. For emergencies on interstate routes, the district shall notify Central Office Permits and Central Office Permits shall notify FHWA.



Division of Maintenance	Chapter
	UTILITIES
X - Restrict	Subject
Permits Manual	Installations on Fully Controlled Access Highways

New Longitudinal

UTILITY INSTALLATIONS

Utilities shall not be permitted to be installed longitudinally within the right of way of the interstate or other fully controlled access highways, unless supported by an engineering study prepared by a registered professional engineer that shows:

- No Adverse Effects: The utility facility will not adversely affect the safety, design, construction, operation, maintenance, or stability of the highway.
- Construction/Servicing: The utility facility will not be constructed or serviced by direct access from through traffic roadways or connecting ramps.
- No Traffic Stoppages: The utility facility will not cause any stoppages to traffic during the construction, operation, or maintenance of the facility.
- No Interference: The utility facility will not interfere with or impair the present use or future expansion of the highway.
- Alternative Location Not in the Public Interest: A new longitudinal utility facility shall not be permitted if a practical alternative location is available.

EXISTING OVERHEAD UTILITY CROSSINGS

Existing, properly permitted, overhead utility lines may be serviced or upgraded. A new permit is required each time work on right of way is proposed, and the proposed installation shall meet the following design criteria:

EXISTING OVERHEAD UTILITY CROSSINGS (CONT.)

- All spans within Department of Highways (Department) right of way shall be independent of any approach spans and shall be selfsupporting.
- > Ancillary equipment shall not be installed on Department right of way.
- > No conductor splices shall be allowed within Department right of way.
- Support structures for overhead utility lines shall not be on right of way, unless authorized by the SHE and, when applicable, the Federal Highway Administration (FHWA). If allowed, they shall be outside the clear zone as designated in the current edition of the American Association of State Highway and Transportation Officials (AASHTO) publication, *Roadside Design Guide*.
- The vertical clearance of overhead utility lines shall be a minimum of 24 feet as measured from the surface of the traveled way and shoulders.
- Stamped and signed engineering drawings of the crossing showing plan view and profile view of the facility shall be submitted.
- The plans shall include a statement that the facility, as proposed, meets National Electrical Safety Code (NESC) Grade "B"- Heavy Loading standards and all Department permit requirements identified in the Kentucky Transportation Cabinet's Permits Manual policy PE-302, Utilities – "Installations on Fully Controlled Access Highways."

NEW OVERHEAD UTILITY CROSSINGS

The preferred method for new utility crossings on fully controlled access highways is underground. However, new overhead utility crossings may be allowed if the utility owner can show the proposed facility will meet the criteria outlined for existing overhead crossings in this policy; and the proposed facility, as installed, is supported by an engineering study prepared by a registered professional engineer which details:

NEW OVERHEAD UTILITY CROSSINGS (CONT.)

- No Adverse Effects: Under normal operating conditions, the utility facility will not adversely affect the safety, design, construction, operation, maintenance, or stability of the highway.
- Construction/Servicing: The utility facility will not be constructed or serviced from the through traffic roadways or connecting ramps. Access to utility poles from the interstate right of way shall be executed as part of an approved Temporary Traffic Control Plan (TTCP).
- Traffic Disruption: The construction, operation, and maintenance of the facility will be performed using both methods and times that minimize disruptions to traffic. The utility facility will not cause any stoppages or major disruption to traffic during the construction, operation, or maintenance of the facility. Any proposed impact to traffic shall be planned and executed as part of an approved TTCP and scheduled at such times to minimize impact to traffic.
- No Interference: The utility facility will not interfere with or impair the present use or future expansion of the highway.
- Alternative Location Not in the Public Interest: A new overhead crossing shall not be permitted if a practical alternative location is available.

UNDERGROUND UTILITY FACILITIES

Underground facilities shall comply with the following requirements:

- Open trenching of underground utility facilities shall not be allowed within the clear zone unless approved by the SHE and, if applicable, the FHWA.
- Longitudinal installations of underground utilities shall not be located under pavement, shoulder areas, or ditches. Exceptions to this requirement are at the discretion of the SHE and, if applicable, the FHWA.
- Valves, vents, drips, blow-offs, etc., shall be located outside the right of way.

UNDERGROUND UTILITY FACILITIES

(CONT.)

- Upgrades, improvements, or modifications other than routine maintenance shall be prohibited for existing longitudinal facilities located underground inside of ditches on Department right of way. The existing utility facilities shall be relocated from inside the ditches and installed in accordance with Department policy for new underground utility installations if they are to remain on Department right of way. Exceptions to this requirement are at the discretion of the SHE and, when applicable, the FHWA.
- Encasement Required: Encasement of utility lines under the highway right of way is required except for the following:
 - Natural Gas/Petroleum Fraction lines (PE-304, "Natural Gas and Petroleum Fractions")
 - Electrical, cable, phone, fiber optic, and other such utility lines encased in conduit
- > Depth Requirements:
 - The minimum depth for underground electrical lines is 60 inches under roadways, ramps, and ditch lines. The minimum depth for underground electrical lines in all other areas is 42 inches, unless NESC requires additional depth.
 - The minimum depth for natural gas and petroleum fraction lines can be found in policy PE-304 "Natural Gas/Petroleum Fractions.
 - The minimum depth for all other underground utilities is 42".

DESIGN CONSIDERATIONS AND CONSTRUCTION METHODS

The following design considerations and construction methods shall be met:

Casing diameter shall provide a minimum of four (4) inches between the inside of the casing pipe and the largest outside diameter of the carrier pipe (including pipe bells) to allow for deflection of the casing pipe and installation of the casing spacers.

DESIGN CONSIDERATIONS AND CONSTRUCTION METHODS (CONT.)

- > Adequate spacing shall be provided at the ends of the casing pipe to accommodate future pipe replacement.
- Both ends of the encasement pipe shall be closed with a removable, watertight boot.
- The casing pipe shall have a minimum strength of 35,000 psi. The casing pipe shall meet specifications for American Water Works Association (AWWA) C200 for steel encasement. In locations where steel is not feasible, SDR 9 or thicker HDPE may be used. Other casing pipe material will be considered on a site-by-site basis.
- Construction methods or materials shall limit voids in the roadway foundation.
- No bell or spigot pipe or other pipe that does not have a uniform outside diameter shall be permitted in bored or augured installation unless they are encased.
- The diameter of the bore shall be no more than one (1) inch larger than the outer diameter of the encasement. Larger bore diameters may be considered on a case-by-case basis, given that the proposed construction methods and materials are consistent with limiting voids in the roadway foundation.
- > When the work is complete, all facilities shall be returned to the equivalent of their original condition.



Division of Maintenance	Chapter
	UTILITIES
x	Subject Installations on Non-Fully Controlled
Permits Manual	Access Highways

REQUIREMENTS ON NON-FULLY CONTROLLED ACCESS HIGHWAYS

The requirements for non-fully controlled access highways are as follows:

- Overhead Requirements: The Department of Highways (Department) shall designate which utilities shall be permitted to be installed overhead within the right of way. The vertical clearance of an overhead utility crossing on a non-fully controlled highway shall be a minimum of 18 feet, but in no case shall the clearance be less than the requirements of the National Electrical Safety Code (NESC).
- Depth Requirements: Exception to this policy shall be made only where the terrain is such that this requirement is proved to be impractical and where a lesser depth will not interfere with the highway maintenance or safety and is subject to approval by the State Highway Engineer (SHE).
 - The minimum depth for underground electrical lines is 60 inches under roadways, ramps, and ditch lines. The minimum depth for underground electrical lines in all other areas is 42 inches, unless NESC requires additional depth.
 - The minimum depth for natural gas and petroleum fraction lines can be found in policy PE-304, Utilities - "Natural Gas/Petroleum Fractions."
 - The minimum depth for all other underground utilities is 42 inches under roadways, ramps, ditch lines, and all other areas.

REQUIREMENTS ON NON-FULLY CONTROLLED ACCESS HIGHWAYS (CONT.)

- Utility Installations: Utilities may be permitted longitudinally within, as well as across, the right of way limits, provided they do not interfere with the safe use of the roadway, median, and shoulder areas. Permitted utility installations shall not interfere with maintenance operations or aesthetics.
- New or relocated utility facilities shall not be installed longitudinally under pavement, shoulder areas, or ditches. Exceptions to this requirement are at the discretion of the SHE.
- Upgrades, improvements, or modifications other than routine maintenance shall be prohibited for existing longitudinal facilities located underground inside of ditches on Department right of way. The existing utility facilities shall be relocated from inside the ditches and installed in accordance with Department policy for new underground utility installations if they are to remain on Department right of way. Exceptions to this requirement are at the discretion of the SHE.
- Traffic Impact: The utility facility shall not cause any disruptions to traffic during the construction, operation, or maintenance of the facility without the consent of the Department.
- Open Trenching: The traveled way or shoulders shall not be excavated by the open trench method unless approved by the Department and shall be backfilled with flowable fill. In locations where flowable fill is unable to dissipate its bleed water, other methods may be used if approved by the Department.

ENCASEMENT OFUTILITIESThe requirements for the encasement of utilities are as follows:

- Encasement shall be required for any new water, sewer, or drainage pipe installation within Department right of way in which the following scenarios apply:
 - Crossing state highways

ENCASEMENT OF UTILITIES (CONT.)

- Crossing railroads, unless permitting requirements by other applicable agencies do not allow encasement
- Water crossings, unless the district deems the location impractical for encasement due to terrain or permitting requirements by other applicable agencies do not allow encasement
- Shallow depth of cover under any surface used by vehicles, such as under roadways, shoulders, local side streets, or entrances; proposed installations that do not meet minimum depth requirements in this policy are subject to approval by the SHE
- Lack of adequate clearance from existing utilities, as required by the Kentucky Public Service Commission
- > Encasement of utility lines may not be required for the following:
 - ♦ Natural Gas/Petroleum Fraction lines (PE-304)
 - Longitudinal lines outside of the ditch line
 - Pipe crossings 2 inches or less in diameter, unless the district deems it necessary
 - Electrical, cable, phone, fiber optic, and other such utility lines encased in conduit
 - Replacement of existing water, sewer, or drainage pipe inside the edge of pavement where constructability or future maintenance access may be a concern, at the discretion of the district

DESIGN CONSIDERATIONS AND CONSTRUCTION METHODS

The following design considerations and construction methods shall be met:

Casing diameter shall provide a minimum of four (4) inches between the inside of the casing pipe and the largest outside diameter of the carrier pipe (including pipe bells) to allow for deflection of the casing pipe and installation of the casing spacers

DESIGN CONSIDERATIONS AND CONSTRUCTION METHODS (CONT.)

- Casing pipe shall extend from ditch line to ditch line for roadway crossings. Exceptions may be considered at the discretion of the district, to a minimum of three (3) feet beyond edge or pavement or back of curb on each side of the roadway
- In locations where districts deem that the terrain makes it impractical to extend the casing pipe to the back of the ditch line, the casing pipe shall extend to the bottom of the slope
- Adequate spacing shall be provided at the ends of the casing pipe to accommodate future pipe replacement
- Both ends of the encasement pipe shall be closed with a removable, watertight boot
- The casing pipe shall have a minimum strength of 35,000 psi. The casing pipe shall meet specifications for American Water Works Association (AWWA) C200 for steel encasement. In locations where steel is not feasible, SDR 9 or thicker HDPE may be used. Other casing pipe material will be considered on a site-by-site basis
- Construction methods or materials shall limit voids in the roadway foundation
- No bell or spigot pipe or other pipe that does not have a uniform outside diameter shall be permitted in bored or augured installation unless they are encased
- The diameter of the bore shall be no more than one (1) inch larger than the outer diameter of the encasement. Larger bore diameters may be considered on a case-by-case basis, given that the proposed construction methods and materials are consistent with limiting voids in the roadway foundation
- When the work is complete, all facilities shall be returned to the equivalent of their original condition



Division of Maintenance		Chapter UTILITIES
	X -mot	Subject Natural Gas / Petroleum Fractions
Perm	its Manual	
VERVIEW This chapter describes the policies and conditions for accommodating		

This chapter describes the policies and conditions for accommodating natural gas and petroleum fraction utility facilities within the right-of-way limits. Natural gas and petroleum lines have safety concerns and increased hazards not associated with other facilities and shall be given additional considerations before they are allowed to be placed within the right-ofway limits.

New or Relocated

Facilities

Utility companies regulated by the Kentucky Public Service Commission may be permitted to install longitudinally on Department of Highways (Department) right of way, if all other policy requirements are met. Utility companies regulated by the Pipeline and Hazardous Materials Safety Administration (PHMSA) proposing to install a facility for transporting natural gas or other explosive or flammable substances, shall not be permitted to install such facilities longitudinally in Department right of way. Such companies may be allowed to cross right of way with proper engineering certifications as to the design and safety of the proposed facility on a case-by-case basis. Utility companies not regulated by either the Kentucky Public Service Commission or the PHMSA shall not be permitted within Department right of way.

REQUIREMENTS The following requirements shall be referenced on the permit:

- Material to be transferred
- > Type of classification (transmission or distribution) of the pipeline
- Controlling regulatory code (Kentucky Public Service Commission or PHMSA regulations)

_

Underground	
FACILITIES	The following requirements shall be met:
	New or relocated lines shall not be installed longitudinally under pavement, shoulders, or ditches. Exceptions to this requirement are at the discretion of the State Highway Engineer (SHE), and when applicable, the Federal Highway Administration (FHWA).
	Upgrades, improvements, or modifications other than routine maintenance shall be prohibited for existing longitudinal facilities located underground inside of ditches on Department right of way. The existing utility facilities shall be relocated from inside the ditches and installed in accordance with Department policy for new underground utility installations if they are to remain on Department right of way. Exceptions to this requirement are at the discretion of the SHE and, when applicable, the FHWA.
TRANSMISSION LINES	Transmission lines classified as "Natural Gas or Petroleum Fraction" lines shall:
	Be constructed of coated steel carrier pipe
	Adhere to the design factor of Class IV per Part 49 CFR 192 on fully controlled access highways
	Adhere to the design factor of Class III per Part 49 CFR 192 on non-fully controlled access highways
	All permit requests for installation of transmission-rated pipelines on Department right of way shall include engineering plans, specifications, and documentation requested by the Department for all proposed work on Department right of way.
	The proposal shall show design calculations and safety factor for the proposed installation. These plans shall be stamped by a registered professional engineer to certify that the proposal meets the requirements of either the Kentucky Public Service Commission or the PHMSA.
	Part 49 CFR 192 can be found at the website below:
	https://www.ecfr.gov

https://www.ecfr.gov

_

Natural Gas / Petroleum Fractions

DISTRIBUTION LINES	Steel distribution lines designed to operate at a hoop stress less than 20 percent of the specified minimum yield strength (SYMS) shall be cathodically protected carrier pipe as defined by Part 49 CFR 192.105. Design specifications and calculations shall be submitted with the permit and stamped by a registered professional engineer to certify that the requirements are met.
POLYETHYLENE	
Pipes	Polyethylene pipes (PE) shall be allowed for distribution lines when the proposal meets the Kentucky Public Service Commission and the PHMSA requirements. These pipes shall be:
	High-density or medium-density polyethylene
	Continuous or joined by an acceptable method
	Uniform in diameter
	Installed with a tracer wire or other reliable means of location within the right of way.
Depth Requirements	Lines located within the right of way of fully controlled access highways shall have a minimum of 60 inches cover.
	Lines located within the right of way of non-fully controlled access highways shall have a minimum of 60 inches cover when located under roadways, ramps, and ditch lines and a minimum of 42 inches cover in all other areas.
	Exceptions may be made where a lesser depth will not interfere with highway maintenance or safety. Exceptions shall include an engineering study which the applicant shall prepare and submit. Exceptions shall be approved by the SHE, and, when applicable, the FHWA.
Encasement	Encasement of lines shall be required, except when one or more of the following criteria are met:
	Lines that are cathodically protected
	Lines that are two (2) inches and less on non-fully controlled access
	\blacktriangleright Natural gas that has a cover of at least 60 inches

Natural gas that has a cover of at least 60 inches

ENCASEMENT (CONT.)

- Longitudinal pipes on non-fully controlled access highways
- Unusual circumstances where encasement is not feasible, as determined by the Department

Encasements shall have a uniform diameter (outside and inside) and shall be constructed of material of sufficient wall thickness to support anticipated loads. The casing shall not be damaged or deteriorated. All encasement pipes shall be of sufficient size to allow the carrier pipe to be installed, removed, or replaced. The diameter of the bore shall be no more than one (1) inch larger than the outer diameter of the encasement. Larger bore diameters may be considered on a case-by-case basis, given that the proposed construction methods and materials are consistent with limiting voids in the roadway foundation.

Encasement pipes, where possible, shall be sealed at each end to prevent material from entering the casing. Vent pipes shall be installed, and they shall extend outwards as close to the edge of right of way as possible. Plastic pipe installed within the right of way shall have a tracer wire or other means of location.

Longitudinal pipes located outside of the ditch lines of non-fully controlled access highways with less than a 42-inch cover may be permitted without casing on a case-by-case basis.



Division of Maintenance	Chapter
	UTILITIES
x	Subject
Permits Manual	Bridge Installations

UTILITY INSTALLATIONS

ON BRIDGES

The Department of Highways (Department) may grant approval of utility installations on bridges only when extensive engineering and economic research show that all other means of accommodating the utility are impractical. Proposed utility installations on bridges shall be reviewed by the district bridge engineer and the Central Office Division of Maintenance's Bridge Preservation Branch.

Unless an exception is granted by the State Highway Engineer (SHE) and, when applicable the Federal Highway Administration (FHWA), the Department shall not approve applications for installations of pipelines on bridges carrying combustible material such as gas, petroleum, or similar materials required to be transmitted under pressure.

REQUIREMENTS For all requests to install utilities on bridges, the following requirements shall apply:

- In no case shall the highway interest be compromised or sacrificed for the positioning of a utility that would deny or complicate access to any portion of the bridge for repairs or maintenance.
- All permanent installations shall be placed below the elevation of the bridge floor, when possible. Only where necessary for maintenance of the utility shall installations be permitted on the outside of beams or girders. In this event, the utility shall be located underneath the curb or sidewalk. Emergency temporary permits to the contrary will expire one year from the date of issuance and are not renewable.
- Utilities shall not be permitted to be installed through the back walls of abutments under approach pavements to bridges at elevations above the elevation of the bridge seat.
- > All water carrier pipes shall be properly insulated.

REQUIREMENTS (CONT.)

- Adequate provisions shall be made for expansion and contraction due to temperature by line bends, expansion couplings, or other approved means.
- No field welding, other than that approved on submitted installations drawings, shall be permitted. All field welding shall be performed by welders, qualified in accordance with the Department's current specifications.
- No utility shall be located where it will reduce the bridge's vertical clearances above stream, railroad rails, or pavement, unless approved by the Department.
- All electrical transmission lines shall be properly insulated and shielded in conformance with current existing electrical codes, which will provide all necessary protection to maintenance personnel and eliminate any chance for bridge steel grounding stray current.
- Emergency shut-off valves, emergency switches or automatic regulating devices shall be provided at or near each bridge approach to prevent build-up or excessive liquid or gaseous pressure or electrical current.

REVIEW BY CENTRAL OFFICE BRIDGE MAINTENANCE

All requests for utility installations on bridges shall be subject to review by Central Office Bridge Maintenance. At minimum, the applicant shall supply sufficient details in the submittal for evaluation of the following criteria:

- Weight: Proposed additional weight shall not cause the bridge to be posted for load restriction
- Attachment: No drilling, welding, or torch cutting on beams shall be permitted
- Corrosion: Proposed attachment components shall each provide a suitable method of corrosion inhibition, such as galvanization, epoxycoating, or stainless steel
- Access: Proposed attachment shall not significantly impede inspection or maintenance access

ANNUAL MAINTENANCE

INSPECTIONThe permittee shall annually inspect all utilities placed on the structure to
determine failures or needed maintenance. The utility company shall
submit a report of the findings to the district bridge engineer by March 1.

IMMEDIATE REPAIRS If the district discovers gas or water leaks, electrical transmission deficiencies, or any other problem that requires immediate attention, repairs shall be requested of the utility owner. If the utility company fails to act within the specified time allowed, the district shall request that district office legal counsel send the permittee a legal notice. The legal notice should advise the permittee that if necessary repairs are not made immediately, the Department shall revoke the permit and the utility shall be removed at the owner's expense.



Division of Maintenance	Chapter
	ENTRANCES
	Subject Overview
Permits Manual	

Private Entrance

A private entrance is an entrance that serves private non-commercial farm(s) or private single family residence(s).

- Application Submittal The applicant shall complete Form TC 99-1A, Application for Encroachment Permit (Exhibit 9001), and submit to the local state maintenance barn or district office for review. The applicant shall provide the following at the time of submittal:
 - A description of how the centerline of the proposed entrance is marked in the field (stake, ribbon, flag, paint, etc.).
 - A plan or marked diagram (if required) of the proposed entrance shown in relation to fixed objects or adjacent entrances with distances referenced.
 - A detail or plan sheet specifying the entrance design (width, profile, radii, pipe, etc.) at the District's discretion.
- Required Sight Distance Per the AASHTO Green Book Manual on the Geometric Design of Highway and Streets, driveways should be designed consistent with their intended use. It is desirable that they be designed and located to meet criteria for intersection sight distance and other design elements set forth in this chapter. However, where this is not practical, driveways should be located to provide the best reasonable sight distance and meet other design criteria to the extent practicable, considering such factors as functional class, speed, and traffic volume of the roadway relative to the volume and type of vehicles using the driveway, as well as accessibility requirements for sidewalks that cross driveways. See Design Intersection Sight Distance (Exhibit 9007).

Overview	PE-401
Private Entrance (cont.)	If the sight distance is not adequate:
	Districts may consider sight distances less than intersection sight distance. Sight distances less than the stopping sight distance may be considered if a traffic engineering study (Exhibit 9008) justifying the decreased sight distance is provided by a consultant prequalified in Traffic Engineering Services.
	Based on engineering judgement, some low-volume local and minor collector roads may meet the criteria of the AASHTO Guidelines for Geometric Design of Low-Volume Roads for reduced sight distance requirements. See Exhibit 9009 for guidelines.
	 If a relocation of an existing entrance is requested and the relocation is an improvement based on standard engineering practices and safety criteria, it may be granted.
	Entrance Construction — Once an approved entrance permit has been granted, the district may choose to have state maintenance forces install the entrance. The permittee shall supply an entrance pipe a minimum of 15 inches in diameter and 36 feet in length or larger as may be required at the district's discretion. State forces may provide rock and/or millings as determined in the field by the district. Installation of the entrance shall be coordinated with the district and is subject to their availability. Installation of approved entrances within existing guardrail sections shall be coordinated with the district and all cost of modifications shall be the responsibility of the permittee unless deemed otherwise by the Chief District Engineer.
	Private entrances will not require paving unless the Department of Highways (Department) deems it necessary. The permittee shall maintain a stabilized entrance for the life of the entrance.

ENTRANCE

A commercial entrance is an entrance that is used for commercial activities or any purpose other than a private entrance.

Traffic Impact Study Required — All commercial entrances shall be evaluated by the district to determine if a Traffic Impact Study (TIS) is necessary per Department TIS requirements (Exhibit 9010). The TIS requirements can also be found at the following:

https://transportation.ky.gov/Permits/Pages/Policy-Memos.aspx

COMMERCIAL ENTRANCE (CONT.)

Developments that do not connect directly to a state-maintained highway, but have significant impact on a nearby state-maintained highway shall require an encroachment permit submittal and TIS review. The district has discretion to determine if a development is significant. The applicant will be responsible for all improvements to the state-maintained highway as determined by the Department.

- Application Submittal The applicant shall complete Form TC 99-1A Application for Encroachment Permit (Exhibit 9001) and submit to the local district office for review. The applicant shall provide the following at the time of submittal:
 - One (1) paper copy of scaled plans as required by the district
 - A PDF copy of scaled plans
 - An approved development plan from the local planning and zoning authority (A preliminary development plan is acceptable with the understanding that a permit will not be issued until the approved development plan is obtained.)
- Required Sight Distance Per the AASHTO Green Book Manual on the Geometric Design of Highway and Streets, driveways should be designed consistent with their intended use. It is desirable that they be designed and located to meet criteria for intersection sight distance and other design elements set forth in this chapter. However, where this is not practical, driveways should be located to provide the best reasonable sight distance and meet other design criteria to the extent practicable, considering such factors as functional class, speed, and traffic volume of the roadway relative to the volume and type of vehicles using the driveway, as well as accessibility requirements for sidewalks that cross driveways. See Design Intersection Sight Distance (Exhibit 9007).

If the sight distance is not adequate:

Sight distances less than the intersection sight distance may be considered if a traffic engineering study (Exhibit 9008) justifying the decreased sight distance is provided from a consultant prequalified in Traffic Engineering Services.

Overview

COMMERCIAL ENTRANCE (CONT.)	
	Based on engineering judgement, some low-volume local and minor collector roads may meet the criteria of the AASHTO Guidelines for Geometric Design of Low-Volume Roads for reduced sight distance requirements. See Exhibit 9009 for guidelines.
	 If a relocation of an existing entrance is requested and the relocation is an improvement based on standard engineering practices and safety criteria, it may be granted.
ENTRANCE DESIGN	Entrance pavement and geometric design shall be at the district's discretion. At a minimum, the geometric design of the entrance should meet the latest edition of <i>Standard Drawing</i> RPM-110.
DRAINAGE CLEAN-OUT	Where long lengths of pipe are used, catch basins or clean-out boxes should be installed per <i>Standard Drawings</i> at appropriate intervals of 50 feet, based on a minimum pipe diameter of 15 inches. At the district's discretion, longer intervals may be allowed on a site-by-site basis.
Criteria for Measuring	
SIGHT DISTANCE	Sight distance shall be measured per the AASHTO Green Book Manual on the Geometric Design of Highways and Streets.
	Height of Driver's Eye - For all sight distance calculations for passenger vehicles, the height of the driver's eye is considered to be 3.50 feet above the road surface.
	Height of Object - For intersection sight distance, the height of object is considered to be 3.50 feet above the road surface. For stopping sight distance, the height of object is considered to be 2.00 feet above the road surface.
Median Crossover	
Guidelines	Median crossovers shall meet the following spacing and design requirements:
	Routes Designated as By Permit - The minimum spacing between median crossovers shall be 1,200 feet in rural areas and 600 feet in urban areas.

Median Crossover Guidelines (cont.)	
	Routes Designated as Partially Controlled — Median crossovers shall only be located at approved access points where specifically shown on the roadway plans or at the minimum spacing indicated.
	The Department may change the spacing of median crossovers if either of the following occur:
	An owner or occupant of land abutting a limited-access facility requests the Department for the change
	A local government recommends the requests for the change
	Any change in spacing of median crossovers shall be supported by a traffic engineering study or a traffic impact study from a prequalified consultant. Changes in median crossover spacings are subject to approval by the State Highway Engineer.
	Median crossover pavement design shall be equal to mainline pavement or existing crossovers, or be evaluated for adequate design based on an engineering study provided by a registered professional engineer.
TURN LANE	Turn lanes shall be evaluated in accordance with Highway Design policy HD-902. Turn lane pavement design shall be equal to mainline pavement or be evaluated for adequate design based on an engineering study provided by a registered professional engineer.
Mailboxes	Mailboxes installed on Department right of way shall meet Maintenance policy MAIN-611.
Entrances Existing Prior to State Maintenance	All entrances, which were constructed prior to the Department's accepting a road into the state-maintained system from another agent or agency, shall be considered as properly permitted entrances for all purposes.

Overview

NON-PERMITTED ENTRANCES EXISTING THREE YEARS WITHOUT NOTICE OF VIOLATION

All entrances, which have been constructed for three (3) or more years without the property owner being informed in writing that the entrance is in violation of Department rules and regulations, shall be treated as a properly permitted entrance as far as maintenance is concerned. This does not give the property owner the same rights as a properly permitted entrance, as set forth in this manual.



Division of Maintenance	Chapter
	ACCESS CONTROL
x	Subject Overview
Permits Manual	

POLICY KRS 177.315 and 603 KAR 5:120 authorize the Department of Highways (Department) to issue permits for entrances on highways where access is controlled.

 PROCESSING

 PROCEDURES
 The following steps describe the detailed processing procedures for changes in access requests where access control is full or partial.

- > Applicant submits basic documentation to the district as follows:
 - Highway plan sheet showing the location of the proposed entrance, along with all existing entrances within one-half mile of the proposed entrance location
 - If applicable, a letter of support from the city or county planning and zoning agency for the area where the entrance is proposed
 - TC 99-1A form, Application for Encroachment Permit (Exhibit 9001)
- If the Chief District Engineer (CDE) denies the request, the district shall notify the applicant in writing of the reason for disapproval, and the process stops.

Policy **PE-201**, "General," provides information on filing a request for reconsideration following a CDE denial.

- The CDE may alter an existing access point, if the proposed modified access point meets the following four criteria:
 - Remains on the same side of the highway
 - Does not go beyond another existing entrance

PROCESSING PROCEDURES (CONT.)

- Meets minimum spacing established by KRS 177.315
- Is an improvement based on standard engineering practices and safety criteria

If the CDE grants the request, the district shall issue the permit.

- If a new access point is requested and the CDE does not deny the request, the applicant shall provide the following information to be reviewed by the State Highway Engineer (SHE):
 - Registered professional engineer stamped plans
 - Traffic impact or traffic engineering study prepared by a prequalified consultant when required by the Cabinet's Traffic Impact Study Requirements policy (Exhibit 9010), KRS 177.315, or when directed by the Cabinet
 - TC 99-28 form, Categorical Exclusion Checklist (Exhibit 9003), if the request is on the National Highway System (NHS)

Note: At the district's discretion, a TC 99-28 form may also be required on non-NHS routes.

 An appraisal by the applicant to determine any increase in value to the affected property attributable to the new access based on before and after value appraisals

Note: Before the applicant performs the appraisal, the district shall notify the Central Office Division of Right of Way so that an appraisal reviewer can be assigned to work with the prequalified appraiser.

Once the district has reviewed this information, it shall forward the required documentation to Central Office Permits Branch for the SHE's consideration.

The Central Office Permits Branch shall review the documentation, distribute to appropriate divisions for comments, and forward the request to the SHE.

PROCESSING PROCEDURES (CONT.)

- The SHE shall review the request and provide a decision on allowing the process to continue. If approved to continue, an opportunity to hold a public hearing shall be provided.
- After notification from Central Office Permits Branch, the district shall provide notification to the applicant to place an advertisement in the local newspaper one time and wait at least 20 days for a response from local citizens. The applicant shall provide evidence/proof of advertisement. If a response for a hearing is received:
 - The district shall make necessary arrangements and preparations to hold the public hearing.
 - The Central Office Permits Branch shall be notified of the date and time of the meeting location so they may attend.
 - The district office shall hold the public meeting at the scheduled time and shall provide a detailed record of the meeting, such as written meeting minutes, a voice recording, or a video recording.
- After reviewing the results of the hearing or if no hearing is requested, the Commissioner shall make a final decision on the permit. The Central Office Permits Branch shall notify the district of the Commissioner's decision.
 - If the decision is to not allow the access, the district shall notify the applicant in writing of the reasons for denial and the process stops.
 - If the decision is to allow the request, the district shall notify the applicant of any changes necessary to implement the decision.
- Once the district has received and approved final plans and documentation, the district shall notify the applicant of:
 - Formal approval contingent upon payment
 - Amount of payback (enhancement value & administrative costs) according to 603 KAR 5:120
- The district shall submit applicant's payment to the Division of Accounts.

Overview

=

Processing Procedures (cont.)	When confirmation of funding is received, the district shall issue the permit and monitor the construction of the entrance to completion.
Note On	
PUBLIC HEARINGS	603 KAR 5:120 requires that public hearings be held in accordance with 600 KAR 1:030, but 600 KAR 1:030 has been repealed. This repeal does not release the Department from providing an opportunity for a public hearing on access control permits or from holding a public hearing when requested.



		FL-OUI
Di	vision of Maintenance	Chapter SCHOOL SITES
Per	rmits Manual	Subject Overview
Policy	with local public school dis highways. Subject to fun	cky Transportation Cabinet (KYTC) to cooperate tricts in school improvements that impact state ding availability, KYTC shall pay expenses for ight of way with the exception of engineering on, and utility relocation.
Requirements		YTC to confirm the roadway is adequate for a or other real property purchase.
	-	ocal public school district to consult with KYTC for the construction of a school facility.
	702 KAR 4:160 outlines the	capital construction process for public schools.
		ents shall be met when the school district is y to KYTC as part of the school site process.
SITE SELECTION	When considering site sele	ction:
	shall coordinate with the inspect new sites. The read a location map of the	ent of Education District Facilities Branch (KDE) he local board of education (BOE) and KYTC to request shall include the address of the site and prospective sites identifying the route of the with any other routes likely to be impacted by
	-	t a letter of roadway adequacy and, when ponsibility for the selected site.
	 KYTC shall provide a res 	sponse that either:
	-	 adequacy and, when applicable, funding ork on state right of way
	 States roadway is n 	ot adequate

Ξ

IMPROVEMENTS TO EXISTING SCHOOL PROPERTIES	When the BOE wishes to make an improvement that impacts state highways on an existing school property:
	The BOE shall coordinate with KYTC and KDE to inspect the existing site and review proposed improvements.
	The BOE shall request a letter of roadway adequacy and, when applicable, funding responsibility for the improvement to the existing site.
	KYTC shall provide a response that either:
	 Confirms roadway adequacy and, when applicable, funding responsibility for work on state right of way
	 States roadway is not adequate
Design, Bid, & Construction	When considering design, bid, and construction:
	The BOE is responsible for relocating utilities and providing the necessary right of way. The BOE shall transfer property deemed necessary by KYTC for the construction and maintenance of the roadway to KYTC after the construction is complete and the work is inspected and accepted by KYTC.
	The BOE shall provide a traffic impact study (Exhibit 9010) or traffic engineering study (Exhibit 9008) completed by a prequalified consultant, unless KYTC deems otherwise.
	KYTC shall provide design parameters for work to be performed on the right of way.
	The engineering design firm hired by the BOE shall provide plans stamped by a registered professional engineer. The plans shall include a detailed cost estimate on work within KYTC right of way based on KYTC bid items.

Overview

Ξ

DESIGN, BID, & CONSTRUCTION (CONT.)		
,		KYTC approval of the plans and engineer's estimate is required before the BOE can advertise for bids.
		The work on KYTC right of way shall be bid as a separate alternate from the rest of the work.
		The BOE shall submit to KYTC the winning bid documents for work on KYTC right of way and obtain approval from KYTC before awarding the bid.
		KYTC shall enter into a Memorandum of Agreement (MOA) with the BOE to reimburse the school district for the work performed on KYTC right of way.
		The encroachment permit should not be approved and issued by KYTC until the MOA is finalized. The school district shall not perform any work within KYTC right of way until KYTC approves and issues the encroachment permit.
		KYTC approval is required on all change orders before any additional work is performed. The MOA shall be modified to include funds for all approved change orders.
		All work on the traveled way of KYTC roadway, including turn lanes, shall be performed by a KYTC prequalified contractor.
Reimbursement	ins BO pa	e BOE shall inform KYTC when construction is complete. KYTC shall spect the project site. A reimbursement request shall be made by the DE to the Central Office Permits Branch and shall include proof of yment and other supporting documentation. If construction has been mpleted in accordance with the permit and the school site policy, KYTC



shall reimburse the BOE.

Division of Maintenance	Chapter	
	AIR RIGHTS	
	<i>Subject</i> Overview	
Permits Manual		

POLICY The Department of Highways (Department) allows joint usage of the right of way by utilizing air rights if the facility will not impair the full use and safety of the highway. Air rights and real property interest shall be conveyed by lease or permit. The Department may issue a permit without requiring an air rights agreement for entrances, transit shelters, landscaping, garbage containers, and certain other situations covered otherwise in this manual by permit.

LEASE Parking lots, conveyors, or other unique facilities or structures situated within described right-of-way boundaries, and determined to be in direct physical contact with Department right of way, shall be conveyed by lease, provided the ownership of the right of way was acquired in fee simple. In cases where the Department deems that it is in the best interest of the public to deviate from this requirement, an air rights permit may be issued for facilities in direct contact with Department right of way.

PERMIT Any and all structures or facilities that are not in direct physical contact within described Department right-of-way boundaries shall be administered by permit. A sample air rights by permit agreement can be found in **Exhibit 9011**.

SUBMITTAL

REQUIREMENTS All requests for air rights by permit shall include the following information:

- Vicinity map
- > TC 99-1A, Application for Encroachment Permit (Exhibit 9001)
- > TC 99-28, Categorical Exclusion Checklist (Exhibit 9003), if applicable
- Survey (plat) and legal description of the property (At the district's discretion, a drawing of the property may be allowed for air rights by permit.)
- Highway plans with the encroachment shown

ermit, ation:
mit is
dered It and
e, the KYTC ted at nch in bosed
aspx
y was from by the
ertical bosed cilities The cation <i>Parts</i> w:
de t : K'teo nclooo asy y v fr oo y v Fr oo

https://www.fhwa.dot.gov/real_estate/policy_guidance/qa710.pdf

CONDITIONS & REQUIREMENTS (CONT.)

- The applicant, except in the case of government agencies, shall own the property adjoining the right of way that is intended to be used, or provide proof of consent by the owners of the adjoining property.
- The lease or permit agreement shall specifically authorize the Department to enter the premises for maintenance, inspection, or reconstruction when necessary.
- All plans developed after the approval of a permit shall be submitted through proper channels for review and approval. Any subsequent changes in the use, design, or ownership of the facility shall be subject to Department approval.
- The proposed airspace usage shall not become a critical or integral part of the adjacent development in such a way that the success of the development is dependent upon the real property or airspace usage.
- Adequate liability insurance shall be required by the responsible party for the payment of any damages that may occur during construction and use of real property or air rights, thus holding the Department and FHWA harmless.
- Indemnities shall remain in force during the life of the air rights lease or agreement. Proof of the annual renewal of liability insurance for air rights leases shall be submitted to the central office air rights coordinator. Proof of the annual renewal of liability insurance for air rights permits shall be submitted to the district permit engineer. Policy PE-203, "Idemnity Requirements & Procedures" provides more information on liability insurance requirements.



Division of Maintenance	Chapter	
	DRAINAGE	
	Subject Overview	
Permits Manual		

POLICY

Requests to alter drainage facilities on Department of Highways (Department) right of way shall result in conditions that are equal to or better than the existing facilities.

CONDITIONS &

REQUIREMENTS When long lengths of pipe are used, catch basins or clean-out boxes should be installed at approximate intervals of 50 feet, based on a minimum pipe diameter of 15 inches. At the district's discretions, longer intervals may be allowed on a site-by-site basis. Boxes shall be constructed at all angles in pipe alignment.

Hydrologic/Hydraulic

ANALYSIS

Proposals to alter or to change in any way the performance of an existing drainage structure shall be accompanied by a complete drainage survey and hydrologic analysis (upstream and downstream). Alterations affecting the performance of existing Department drainage features include, but are not limited to, the following: changes to the contributing drainage areas, adjustments to runoff parameter, and/or proposed modifications to existing drainage structures. The hydrologic analysis shall be in accordance with the Highway Design Drainage Manual located at the following website:

https://transportation.ky.gov/Highway-Design/Drainage%20Manual/ DR%20400%20Hydrology.pdf

The hydraulic analysis shall include a comparison of existing and proposed conditions. Hydraulic analysis shall be submitted as needed to confirm performance and identify potential impacts due to the proposed conditions, along with recommendations to mitigate such impacts. If local criteria are to be included as part of the design, the analysis shall include references to those requirements, as required by the Highway Design Drainage Manual. Hydrologic and hydraulic analysis submittals, including the designer's recommendations, shall be stamped and signed by a registered professional engineer.

Overview

MS4 PROVISIONS Local Municipal Separate Storm Sewer Systems (MS4) have primacy for off right-of-way development. In areas where an MS4 exists, the district should require the applicant to submit approval of the hydraulic/hydrologic analysis by the local MS4 prior to approving the permit.

INADEQUATE

Downstream

- **DRAINAGE FACILITIES** If a development will create additional surface drainage runoff so that the existing downstream drainage facilities (such as cross-drain pipes or culverts, storm drain systems, entrance pipes, open ditches, paved ditches, special channels, or any other drainage facility) become inadequate to accommodate the increased flow or causes negative impacts, the permittee shall, to the Department's satisfaction:
 - Modify or replace the downstream drainage facility or facilities so the increased flow is adequately accommodated.
 - Provide on-site runoff mitigation, such as a detention basin, of appropriate capacity and discharge design that enables the existing downstream drainage facilities to continue to function adequately with no negative impacts.

Note: Retention of storm water is not permitted on the right of way.

DRAINAGE

- **STRUCTURES** All drainage structures and appurtenances (junction boxes, manholes, catch basins, curbing, inlet basins, etc.) on right of way shall conform to Department specifications, the Highway Design Drainage Manual, and shall be constructed in accordance with Department's *Standard Drawings*. The district has discretion to allow alternative structures and appurtenances on a site-by-site basis when the Department does not have a standard that is practical. All designs of alternative structures and appurtenances shall be signed and stamped by a registered professional engineer.
- **LIABILITY** It is specified that the permittee shall assume all responsibility for any lawsuits or damage claims resulting from alterations made in the existing highway drainage system or flow changes to the existing system.

Overview

MAINTENANCE When a drainage structure has been approved by the Department, and it becomes inadequate to function properly or when it has been damaged, the district may require the permittee to remove or replace the structure at the permittee's expense.



Division of Maintenance	Chapter	
	GEOPHYSICAL SURVEYS	
X Annali	<i>Subject</i> Overview	
Permits Manual		

POLICY

Geophysical surveys of underground natural resources may be permitted on non-fully controlled access highways if the survey is conducted in a way that will not impair the use and safety of the highway. The applicant shall provide details on proposed safety considerations during the survey and shall provide traffic control plans when deemed necessary by the Department of Highways.



Division of Maintenance	Chapter GRADING	
X Konstr	<i>Subject</i> Overview	
Permits Manual		

POLICY The Department of Highways (Department) may permit the grading of right of way.

CONDITIONS When the request does not require the removal of earthen material from the right of way, a permit may be issued if such activities are not detrimental to the safety, aesthetics, or maintenance of the highway.

When the request requires the removal of earthen material from the right of way, a permit may be issued if such activities are necessary in the construction or reconstruction of a permitted entrance or where such activities will result in an improvement of the safety or maintenance of the highway.

When the request requires removal of earthen material from the right of way, but no improvements of safety or maintenance are made, a permit may be issued with the requirement that the permittee pays fair market value for the removed material. Payment shall be in the form of a cashier's check payable to the Kentucky State Treasurer.

RESTORATION Restoration shall follow the procedures outlined in the Department's *Standard Specifications*.



Division of Maintenance	Chapter WELCOME SIGNS	
Permits Manual	Subject Overview	

- **POLICY** Welcome sign encroachments, for cities and counties, may be allowed on the right of way. Any request for installations on fully controlled access routes require approval by the State Highway Engineer (SHE) and, when applicable, the Federal Highway Administration (FHWA). Welcome signs and associated landscaping, electrical service poles, and any other structure or element associated with the welcome sign shall have a clear zone that meets the Department of Highway's (Department's) approval.
- **STATIC SIGNS** To be considered for approval from the Department for a static welcome sign encroachment within the right of way, the sign shall:
 - Not exceed 200 square feet in size
 - Be located at or near the city or county limits, or at another location at the discretion of the Department
 - > Be limited to one sign erected facing any one direction of travel per route
 - > Be submitted by the city or county government
 - Not contain advertising or sponsorship recognition
 - > Be maintained in a clean and well-kept manner

ELECTRONIC

- **SIGNS** To be considered for approval from the Department for an electronic welcome sign encroachment within the right of way, the sign shall:
 - Not exceed 200 square feet in size
 - Be located at or near the city or county limits, or at another location at the discretion of the Department

ELECTRONIC

SIGNS (CONT.)

- > Be limited to one sign erected facing any one direction of travel per route
- Be submitted by the city or county government
- Not contain advertising or sponsorship recognition
- > Only display city or county messages and events
- Not include animation, videos, rapid flashing, dissolving, exploding, scrolling or other dynamic elements
- Display each message for a minimum of eight (8) seconds
- Change from one message to another in less than two (2) seconds
- > Be programmed to freeze in a static display if a malfunction occurs
- Be equipped with a sensor or other device that automatically determines the ambient illuminations and shall be programmed to automatically dim to a luminance of 300 nits* or less if the ambient light is 1.5 foot-candles** or less

*nit is a non-International System of Units (SI) term used for luminance (1 nit = $1 \text{ candela/m}^2 \text{ SI}$) where luminance is a measure of the amount of light emitted or reflected from a relatively flat surface.

** foot-candle is a non-SI term for illuminance (1 foot-candle = 1 lumen/ ft^2 = 10.764 lux SI) where illuminance is a measure of the amount of light falling upon a surface.

- Not display any regulatory, warning, or guidance information that would traditionally be relayed to the public through traffic control devices
- Be allowed to display safety messages, emergency alerts, AMBER alerts, etc. at the Department's discretion
- > Be maintained in a clean and well-kept manner

Overview	PE-1101
Signs On Bridges	To be considered for approval from the Department for a welcome sign encroachment attachment on a bridge within the right of way, the following requirements shall be met:
	The sign shall be requested by a city or county
	The sign shall not contain advertising or sponsorship recognition
	The sign shall be located at or near the city or county limits, or at another location at the discretion of the Department
	Welcome signs on bridges located within right of way of a fully controlled access routes shall be subject to approval by the SHE and, when applicable, FHWA
	The sign shall not negatively impact operation of the roadway facility
	The sign shall not negatively impact the structural integrity of the bridge. All requests for welcome signs on bridges shall be subject to review by CO Bridge Maintenance and CO Structural Design. At minimum, the applicant shall supply sufficient details in the submittal for evaluation of the following criteria:
	 Weight: Proposed additional weight shall not cause the bridge to be posted for load restriction at the time of initial installation or anytime in the future as condition of the structure warrants
	 Attachment: No drilling, welding, or torch cutting on beams shall be permitted
	• Corrosion: Proposed attachment components shall each provide a suitable

- method of corrosion inhibition, such as galvanization, epoxy-coating, or stainless steel
- Access: Proposed attachment shall not significantly impede inspection or maintenance access
- > Any permittee granted approval to paint a welcome sign on a bridge, shall be required to sign a maintenance agreement to address repainting the bridge



Division of Maintenance	<i>Chapter</i> FAIRS, PARADES, FESTIVALS, & BANNERS	
x	Subject Overview	
Permits Manual		

POLICY

Except on fully controlled access facilities, the Department of Highways (Department) allows the temporary use of right of way on the State Highway System for fairs, parades, and festivals, including the placement of signs and banners advertising an event, if conducted by nonprofit or governmental groups. Fairs, parades, and festivals on or under a Department-owned structure shall require a permit. Fairs, parades, and festivals in other locations may require a permit at the discretion of the district. Regardless if a permit is required or not, fairs, parades, and festivals shall meet the requirements detailed below.

Sponsors who are nonprofit organizations may be required to submit proof of 501(c)(3) status. Sponsors shall give the district proof that local governing bodies and law enforcement agencies have given their approval. Sponsors shall be required to provide a certificate of liability insurance for a minimum amount of one (1) million dollars, or a larger amount at the discretion of the district. The certificate of liability insurance shall meet all requirements in **PE-203** "Indemnity Requirements & Procedures."

- BANNERS Overhead advertising across streets on the State Highway System may be permitted if advertising public or charity events and if they do not obstruct traffic signs and signals. Political campaigning and private advertising are not permitted. Sponsors shall submit proof of permission from the owner of the structure to which the banners will be attached. Banners shall not be erected sooner than 15 days prior to the event and shall be removed within one (1) week following the event. Banners shall not be visible from an interstate or installed over an interstate.
- SIGNS Signs advertising fairs, parades, and festivals shall not obstruct official signs and signals. Signs shall not be erected sooner than 15 days prior to the event and shall be removed within one (1) week following the event. Signs shall be of breakaway design or located outside of clear zone.

Overview	PE-1201
TRAFFIC CONTROL	The event sponsor shall provide safe and well-marked or directed detours continuously available for through emergency vehicles and other necessary movements as determined by local law enforcement. The event sponsor shall agree to be prepared to disperse parade participants for emergency vehicles if the parade route is the main thoroughfare. The applicant may be asked for a letter from local law enforcement who will be involved in the traffic control, acknowledging their responsibility for traffic control on the KYTC route(s) for the event, and the placement of associated signs or banners.
	All traffic control shall comply with the <i>Manual on Uniform Traffic Control Devices (MUTCD), Standard Specifications,</i> Department <i>Standard Drawings</i> , and other Department policies.



Division of Maintenance	Chapter GARBAGE CONTAINERS	
X Konstr	<i>Subject</i> Overview	
Permits Manual		

POLICY

Except for fully controlled access routes, the Department of Highways (Department) may issue permits to county and city governments for permanent garbage container locations within the right of way of statemaintained routes.

When containers are permitted on the right of way, they shall be located outside the minimum required clear zone as designated in the current edition of the AASHTO publication *Roadside Design Guide*.

The placement of temporary garbage containers may be permitted to individuals or other entities inside the clear zone within right of way of state-maintained routes at the discretion of the district.

The permittee shall, as a provision of the permit, accept the responsibility for keeping all the area clean, free of litter or garbage, and free of obnoxious odors. The permittee shall agree to provide garbage pickup often enough to prevent garbage or litter from accumulating outside the container. Failure to meet these provisions will be grounds for revocation of the permit 24 hours after receipt of written notice from the Department to the permittee. Failure of the permittee to remove a garbage container within 24 hours after the encroachment permit is revoked may result in removal of the container by the Department at the cost of the permittee.



Division of Maintenance	Chapter TRAFFIC
	Subject Roadway Lighting
Permits Manual	

POLICY

All roadway lighting requests shall be submitted and processed in accordance with the Division of Traffic Operations policy **TO-707**. This policy can be found at the following website:

http://transportation.ky.gov/Organizational-Resources/Policy%20 Manuals%20Library/Traffic%20Operations.pdf

DEVELOPMENTS All permit applications including lighting shall be submitted according to section **PE-201** of this manual. When lighting is proposed or required as part of a permit application, the permit application shall be processed by the district permits staff. The roadway lighting component of all permit applications, with the exception of certain types of intersection delineation lighting, shall be reviewed by the Division of Traffic Operations.

All roadway lighting shall be designed by a consultant prequalified in Electrical Engineering Roadway Lighting Services with the Department of Highways, unless otherwise approved by the Division of Traffic Operations. The permittee shall be responsible for the cost associated with the installation or modification of roadway lighting. Maintenance of all lighting installations that are to be maintained by the local public agency or installations involving decorative lighting shall be covered under a lighting maintenance agreement. An example of a maintenance agreement can be found in **Exhibit 9013**.



Division of Maintenance	<i>Chapter</i> TRAFFIC
Permits Manual	Subject Electrical Traffic Control Devices

POLICY

All electrical traffic control devices, including, but not limited to, traffic signals, flashing beacons, and school flashers, shall be submitted according to the Division of Traffic Operations policy, **TO-605**. This policy can be found at the following website:

http://transportation.ky.gov/Organizational-Resources/Policy%20 Manuals%20Library/Traffic%20Operations.pdf

All requests for electrical traffic control devices shall meet warrants as specified in the *Division of Traffic Operations Guidance Manual* at the website referenced above. A traffic impact study, prepared by a consultant prequalified by the Kentucky Transportation Cabinet (KYTC) in Traffic Engineering Services, shall be submitted with requests to install or modify traffic signals. All traffic signals shall be designed by a consultant prequalified in Electrical Engineering Traffic Signal Services with the Department of Highways (Department).

DEVELOPMENTS All permit applications including electrical traffic control devices shall be submitted according to section **PE-201** of this manual. All requests for electrical traffic control devices on KYTC right of way in association with a public school shall be processed according to section **PE-601**, "School Sites," of this manual. When electrical traffic control devices are proposed or required as part of a permit application, the permit application shall be processed by the district permits staff with the electrical traffic control device component of the permit being reviewed by the Division of Traffic Operations. The installation of a new traffic signal, or relocation or phasing modification of an existing traffic Signal, shall be reviewed and approved by the Division of Traffic Operations. The installation shall be reviewed and approved by the Division of Traffic Operations. The installation of new, or relocation of existing, school flashers, flashing beacons, and other electrical traffic control devices shall be reviewed and approved by the Division of Traffic Operations.

DEVELOPMENTS

(CONT.)

The permittee shall be responsible for the cost associated with the installation or modification of electrical traffic control devices. If a new traffic signal, or modification to an existing traffic signal, is not warranted prior to the construction of a permitted development, but is warranted as a result of the permitted development, the district should arrange for the cost of the traffic signal installation or modification to be the responsibility of the permittee. This can be achieved by one of the following at the discretion of the district:

- Include the installation or modification of the traffic signal as part of the permit, and hold a sufficient indemnity on that permit until the traffic signal is installed and operational.
- Utilize Form TC 99-22, Agreement for Services to be Performed (Exhibit 9014), to enter into an agreement for the permittee to reimburse the Department for the cost of a future traffic signal installation or modification.

 $\otimes \otimes \otimes$

Division of Maintenance	Chapter UNDERGROUND EXCAVATIONS, MINES, & QUARRIES WITIHN RIGHT OF WAY Subject Overview
-------------------------	--

POLICY

Underground excavation, mining and quarrying activities within right of way are limited to a minimal number of developmental entries crossing beneath the highway as near perpendicular to the centerline as possible. For commercial mining or quarrying operations, the operation must control the geologic resource rights on both sides of the right of way. Indemnities (see **PE-203**, "Indemnity Requirements & Procedures") shall be obtained and held for a period of 5 years beyond the date of completion of the permitted mining activities. The permitted activities are not considered complete until all the required documentation is supplied to and accepted as complete by the Department of Highways (Department).

The proposed minimum standard subsidence protection zone shall be based on the current edition of the Society of Mining Engineers' *SME Mining Engineering Handbook,* as detailed in Kentucky Division of Mine's permits document RAM 107. The required minimum safety factor shall be for a Category 4 Structure for all cases. Contrary to RAM 107, state and federal roads shall be considered a Category 4 instead of a Category 3. No amount of subsidence is acceptable.

RAM 107 can be found at the website below:

https://eec.ky.gov/Natural-Resources/Mining/Mine-Permits/ RAMS/RAM107.pdf

The minimum allowed design life for a crossing, without an approved abandonment plan, is 100 years.

The Department reserves the right to require compensation for personnel conducting permit review activities.

Material Extraction Limits	No materials shall be removed under the right of way except as approved by the Department of Highways and the Department for Natural Resources, Division of Mine Reclamation and Enforcement. Establish a Subsidence Protection Zone for all areas within and immediately adjacent to the right of way within the area of influence of the underground mining activity in accordance with the standards and procedures in the latest edition of the SME Mining Engineering Handbook.
LINING	If initial supports are installed early and correctly, and it can be shown that they will not deteriorate within the accepted design life of the structure and, if the opening is stable, then a structural final lining may not be required. If a structural final lining is required by the Department, the lining shall meet a minimum required design life of 100 years without an approved abandonment plan. Lining design shall be completed and stamped by a registered professional engineer with experience with the subject activity.
MEETINGS AND NOTIFICATIONS	It is highly encouraged that the applicant request a meeting to discuss the project before the complete document package is submitted to the Kentucky Transportation Cabinet (KYTC) and the Division of Mine Reclamation and Enforcement. The applicant should bring enough preliminary information to the meeting to clearly show the location and intent of the project to assist in streamlining the required data for the permit review. Additional office and site meetings may be required as part of the permit process. The permittee will notify the Kentucky Transportation Cabinet and the Division of Mine Reclamation and Enforcement a minimum of thirty (30) days prior to initiation of actual mining activity within the design Area of Influence.
Third Party Review	If an external review of a submittal is required, the applicant may be required to reimburse the Department of Highways for procurement of such services.

Overview	PE-1501
Required Documents	For permit review, the applicant shall supply the following where required (based on meeting and review results):
	Legal survey description of the area to be affected that includes:
	 Department highway plan stations, mile points, and enough coordinates (latitude and longitude) to clearly situate the site for the affected right of way
	 Specific deposit(s) to be mined
	Engineering plans showing:
	 Mapped surface features overlain by existing and proposed subsurface features, with surface and subsurface features depicted utilizing clearly differing line types, symbolism, and notations
	 Department right of way and all Department facilities
	 Department highway plan stations, mile points, and enough coordinates (latitude and longitude) to clearly situate the site
	 Available mapping of previous surface and underground works that clearly delineate between the various works with differing line types and labels.
	Supply mine or quarry map dates and catalogue numbers for previous works
	 Proposed mining or quarrying geometry that clearly defines the proposed mining or quarrying geometry
	Roadway Centerline Profile (with roadway stations and/or mile points from the plan sheet) that:
	 Supplies a profile showing the surveyed centerline elevation of the existing roadway centerline
	 Depicts the proposed works on the profile
	 Clearly labels cover depths and includes a stick diagram indicating

• Clearly labels cover depths and includes a stick diagram indicating the anticipated overburden materials

REQUIRED DOCUMENTS (CONT.)	
	Roadway Cross Sections (with roadway stations and/or mile points from the plan sheet) that:
	 Supplies roadway cross sections on 25 foot intervals
	 Depicts the proposed works on the cross sections
	 Clearly labels cover depths and include a stick diagram indicating the anticipated overburden materials
	Permit Works Centerline Profile (stationed) of each crossing extending at least 200 feet in each direction past the right of way that:
	 Clearly shows the surface right of way and Department facilities
	 Indicates separation distances from the top of the works
	Permit Works Cross Sections (with matching profile stations) that supply cross sections of each proposed crossing on 25 feet intervals
	Note: The Department reserves the right to ask for additional plan sheets.
	Plan sheets, profiles, and cross sections in digital .pdf and a .dxf formats. Supply a shape file (if required)
	Data with latitude and longitude coordinate ties
	Mining or quarrying method explanation that provides a detailed written description of the means and methods for conducting the mining or quarrying operations for any crossing and for any mining or quarrying within 500 feet of the right of way
	Depth and type of cover detailed in a written narrative, in addition to the plans, that includes:
	 Detailed geologic descriptions of the stratigraphy
	 Any applicable drilling and geologist logs within 1000 feet of the proposed right-of-way crossing. (Include all horizons of the deposit to be mined including all overburden and interburden between the

horizons to be mined.)

below:

REQUIRED DOCUMENTS (CONT.)	
	Compressive strength used in determining the Subsidence Protection Zone of the material being mined
	Mining and subsidence protection plan that is stamped and signed by a registered professional engineer and adheres to the guidelines

- Provides a design for the excavation works including any structural items (roof bolts, linings, etc.) utilized in the design. Clearly shows the factor of safety calculations relating to the possibility of subsidence in the right-of-way area and any area within the zone of influence of the potential failure plane area of influence or, at minimum, within 200 feet of the right of way. Indicates all parameters used in the calculations, including the source of the parameters. Subsidence is not acceptable and shall be prevented.
- Discusses the determination of extraction ratios calculations
- Supplies calculations for long term floor stability, roof stability, and pillar stability

Note: Any damage caused by subsidence shall be repaired, including but not limited to, surface effects and any adverse effects to the hydrologic balance or the environment

- Surface monitoring plan as discussed and approved by the Department of Highways
- Proof of ownership for any marketable mined or quarried material located under the Department right of way
- Reimbursement plan for any materials to be removed that are owned by the Department
- Detailed written plan for the life expectancy of the mining or quarrying operation that includes the following:
 - Anticipated useful life of the proposed crossings beneath the right of way
 - Anticipated operational life of the facility (mine or utility)

REQUIRED	
DOCUMENTS (CONT.)	All plans, narratives, and calculations shall be stamped by a registered professional engineer
	Note: Mining shall not be conducted until a permit for such mining is approved by the Division of Mine Reclamation and Enforcement
RELEASE OF	The state is a state of the descent of the second is a state of the state.
INDEMNITY	To obtain release of indemnity, the applicant shall:
	Supply as-built plans stamped by a registered professional engineer based on the required plans, profiles, and cross sections showing the final mining or quarrying geometry. Supply updated calculations as required for the permit application that are based on the final geometry and findings of the geology in the excavation. Clearly indicate any differences between the proposed permit geometry as compared to the final as-built geometry. Clearly indicate whether there is a need for additional structural support for the as-built operations. Any additional support or remediation will be at the cost of the permittee
	Provide to the Kentucky Transportation Cabinet (within the Subsidence Protection Zone) and the Division of Mine Reclamation and Enforcement (entire mine) updated underground mine maps clearly identifying all underground mining activity conducted within the mine, including all horizons, annually within 45 days of the end of the calendar year to continue until such time that the mine is abandoned
	Provide abandonment plans that clearly discuss the proposed abandonment plan for the operations including the anticipated service life in relation to the Department facilities. Discuss and show calculations, specifications, and plan sheets for any permanent abandonment features
	The indemnity shall be released only after the Department has received and approved all required documentation and a final mine or quarry map, certified by a registered professional engineer, along with a narrative and

certified by a registered professional engineer, along with a narrative and calculations that indicate that the final geometry satisfies all required safety factors. Clearly show that all required pillars remain intact within the subsidence protection zone and no damage has occurred as a result of the mining operation.



Division of Maintenance	Chapter PONDING OF WATER ON RIGHT OF WAY
	<i>Subject</i> Overview
Permits Manual	

POLICY

The Department of Highways (Department) shall allow temporary flooding of the highway right of way by Water Conservation Districts and other governmental agencies if the Department determines that such flooding will not affect the flow of vehicular traffic or threaten the integrity of the roadway facility.

Agencies proposing temporary flooding of the right of way shall provide, but not necessarily be limited to, the following:

- Location of dam
- > List of U.S. and Kentucky routes showing the locations affected
- Frequency of flooding of the right of way
- Duration of flooding (in hours)
- Maximum rate of draw-down (in feet per day)
- Dam design data
- United States Geographical Survey (USGS) topographical maps, roadway alignment and profile sheet, contour surveys, etc., showing maximum elevation of flooding in relation to roadway grade and original ground
- **REPAIRS** The permittee shall maintain non-highway facilities authorized by permit on the right of way such as, but not limited to, riprap and erosion control vegetation. To preserve the integrity of the highway and to ensure against failure, the permit shall provide the Department with the right, without liability for interrupted usage of water service, to lower the pool stage for temporary repairs.

Repairs (cont.)	If repairs are impossible and the continued use of the highway facility is threatened, the Department shall have the right to drain the pond permanently, without liability to the water users or to other property owners affected by the draw-down of the water in the pond. The permittee shall assume all liability for all such damages or claims for
	permittee shall assume all liability for all such damages or claims for damage resulting in such draw-downs of the water level in the pond.



Division of Maintenance	Chapter TRANSIT SHELTERS
X - restr	Subject Overview
Permits Manual	

POLICY

The Department of Highways (Department) may permit construction and maintenance of transit shelters at appropriate locations on the right of way, except on fully controlled access right of way.

CONDITIONS AND REQUIREMENTS:

Transit shelters shall be located off right of way whenever possible. Transit shelters shall be located at a safe location. Consideration should be given to existing and potential vehicular pull-offs when choosing the best location. Transit shelters shall be located such that Department maintenance operations are not impaired. Transit shelters shall not restrict sight distance, including potential sight distance restrictions caused by vehicle queues during bus stops, or interfere with vehicular or pedestrian movement. Transit shelters shall not be approved on sidewalks if the construction of the shelter would cause the sidewalk facility to not meet Americans with Disabilities Act requirements.

The construction materials and protective coatings of the transit shelter shall not be unsightly, and the proposed construction shall not impair the aesthetics of the roadside. The permittee shall perform routine vegetation management and weed removal. If the transit shelter is not maintained and becomes unsightly, the Department may remove or cause to be removed the transit shelter at the expense of the permittee and cancel the permit. A transit shelter agreement may be required, and a sample agreement can be found in **Exhibit 9015**.

Limitations to the frequency and number of transit shelters along all Kentucky Transportation Cabinet roadways shall be at the discretion of the Chief District Engineer. The applicant shall submit documentation that justifies the placement and number of transit shelters.



Division of Maintenance	Chapter ROADSIDE CHEMICALS
X	Subject Overview
Permits Manual	

POLICY

A permit to use roadside chemicals shall be issued only to applicants utilizing properly licensed and certified individuals. Applicants, including utility companies or governmental agencies, shall include the name of the certified individual who will administer the chemicals for the permitted work. Review and approval recommendation is required by the Roadside Environmental District Administrator (REDA) for all applications involving the use of roadside chemicals. The chemical treatment of stumps, to prevent regrowth of vegetation which has been removed as part of an approved vegetation management permit, is permissible by properly licensed and certified individuals.

CONDITIONS & REQUIREMENTS

The following conditions and requirements apply:

Liability

The permittee is fully responsible for any and all damages to nearby private property whether such damage is the result of negligence or other direct cause, or is caused indirectly by wind drift. The permittee is also fully responsible for damages to desirable trees, shrubs, vines, grass, and other ground covers on the highway right of way, whether such damage is the result of negligence or other direct cause, or is caused indirectly by wind drift. Desirable vegetation destroyed or seriously damaged as a result of chemical application shall be replaced or the Department of Highways (Department) shall be reimbursed by the permittee in the amount of the replacement or damage value. Furthermore, any negligence or carelessness noted may result in the cancellation of the permit.

Erosion-Controlling Vegetation

Shrubs, either native or planted, growing on back slopes and helping to control erosion, shall not be destroyed, regardless of location.

Conditions & Requirements (cont.)		
	\triangleright	Use of Chemicals on Specimen Trees
		Destroying specimen trees, either native or planted, with the use of chemicals is prohibited , regardless of location.

The list of specimen trees can be found at the following website:

https://transportation.ky.gov/Permits/Pages/Removal-and-Pruning-of-Vegetation.aspx



Division of Maintenance	<i>Chapter</i> GAS & OIL WELL DRILLING ADJACENT TO RIGHT OF WAY
Permits Manual	Subject Overview

POLICY

The Department of Highways (Department) shall not permit requests for gas and oil well drilling on rights of way.

Concurrence may be given by the Chief District Engineer (CDE) by a "letter of permission" for gas and oil well drilling on private property that is closer to the right of way than the spacing limitations set forth in KRS 353.610 to 353.620. Requests for a "letter of permission" should be made in writing to the district permit engineer. All documentation concerning the request and response from the Department shall be stored in the permit database.



Division of Maintenance	Chapter LANDSCAPING	
x	Subject Overview	
Permits Manual		

POLICY

The Department of Highways (Department) shall consider requests to place plantings upon the right of way. Applicants other than public agencies or quasi-public agencies shall not be permitted to do landscaping on fully-controlled access routes. Review and recommendation is required by the Roadside Environmental District Administrator (REDA) for all applications involving landscaping.

All permits concerning landscaping are subject to the following, based upon the mature size of the plant species:

- Plantings and other landscaping elements shall not infringe upon the frontage rights of an abutting property owner without written consent of the property owner.
- Plantings and other landscaping elements shall not be placed where they will adversely affect drainage or the maintenance of drainage facilities.
- Planting and other landscaping elements shall not be placed where they will adversely affect any Department structure or maintenance of any Department structure.
- Plantings and other landscaping elements shall not restrict sight distance.
- Plantings and other landscaping elements shall not restrict the visibility of traffic control devices.
- Plantings and other landscaping elements shall not represent a hazard within the clear zone.
- Plantings and other landscaping elements shall not restrict the visibility of an existing legal or non-conforming advertising device.

LANDSCAPING	
Overview	PE-2001
Policy (cont.)	Based on location and complexity of the proposed landscaping, the district may require landscaping plans to be certified by a registered Professional Landscape Architect. The district may also require site profiles with species shown at different times throughout the year.
	Based on location, the district may opt to utilize the Federal Highway Administration's (FHWA) <i>Barrier Guide for Low Volume and Low Speed</i> <i>Roads</i> to determine an alternative clear zone distance for state routes within urban areas in curb and gutter sections with a speed limit of 35 MPH or less. Clear zone distances from this guide are shown in Exhibit 9016 .
	The district may require permittees to sign a landscaping maintenance agreement. A sample landscaping maintenance agreement is shown in Exhibit 9017 .
ENHANCED	
MAINTENANCE	For sponsorship programs, applicants shall meet all requirements of the Kentucky Transportation Cabinet Sponsorship Policy and Federal Highways Administration Order 5160.1A, <i>Policy on Sponsorship Acknowledgment</i> <i>and Agreements within the Highway Right-of-Way</i> . The applicant shall be the local government, either city or county, of the jurisdiction in which the landscaping services are performed. Eligible sponsorship programs shall be approved by the Department's Sponsorship Oversight Committee. The Department may allow the installation of sponsorship acknowledgement signs within right of way to acknowledge the provision of landscaping related services under the sponsorship program.



Division of Maintenance	Chapter VEGETATION MANAGEMENT
X Rest	Subject Overview
Permits Manual	

POLICY 603 KAR 5:155 details the regulatory requirements regarding removal and pruning of vegetation on right of way. The regulation enables the Department of Highways (Department) to administer the vegetation management program.

PROCEDURES The Department's current Vegetation Removal Guide is available at:

https://transportation.ky.gov/Permits/Pages/Vegetation-Management.aspx

An applicant requesting a vegetation removal permit shall submit a completed TC 99-1A form, *Application for Encroachment Permit* (Exhibit 9001), and required documentation to the district office responsible for the county wherein the request is being made. District contact information is available at:

https://transportation.ky.gov/Permits/Pages/Contact-Information.aspx

Applicants shall be responsible for any cost incurred by the Department for the review of a vegetation management application. Form TC 99-22, *Agreement for Services to be Performed* (Exhibit 9014), shall be completed when an estimate of these costs has been obtained. Pre-payment of the estimated cost shall be required prior to the Department incurring costs. If the applicant opted to obtain a payment bond, all costs to the Department shall be reimbursed prior to issuing the permit. The TC 99-1A and TC 99-22 forms are available online at:

https://transportation.ky.gov/Organizational-Resources/Pages/ Forms-Library.aspx

Overview	PE-2101
MITIGATION	Mitigation is required for requests that include removal of any trees that are 5 inch or greater in diameter measured at breast height (dbh). Mitigation shall be in the form of a payment to the Kentucky Transportation Cabinet (KYTC). The funding shall be used by KYTC to re- plant native trees at KYTC Stream and Wetland Mitigation sites or KYTC Pollinator Plots. The Department shall calculate the payment amount based on the lesser amount of \$150 for each tree of 5 inch or greater dbh removed or \$2,000 per acre.
	District Permits staff shall coordinate with Central Office Permits Branch on all requests that require mitigation. Central Office Permits Branch shall calculate the required payment amount. Central Office Permits Branch shall relay the required payment amount to district office Permits staff, and district office Permits staff shall notify the applicant. Central Office Permits shall notify the Division of Environmental Analysis when a mitigation payment is submitted. District office Permits staff shall require mitigation payment prior to issuing the permit.
	The following applications are exempt from mitigation:
	Requests from government agencies to remove vegetation for purposes of installing or maintaining government facilities
	Requests from public utility companies to remove vegetation for purposes of installing or maintaining utility lines
Roadside Chemicals	The use of roadside chemicals by any vegetation management applicants shall be approved as part of the vegetation management permit prior to usage and shall comply with policy PE-1801 of this manual.



Division of Maintenance	Chapter
	RECYCLERS
X mode	Subject Overview
Permits Manual	Overview

POLICY KRS 177.905 to 177.950 and 603 KAR 3:051 detail the statutory and regulatory requirements regarding recyclers. These statutes and regulations pertaining to the operation of automobile, vehicle, machinery, or material recycling establishments enable the Kentucky Transportation Cabinet's Department of Highways (Department) to administer the recycler program.

REQUIREMENTS Recycler permittees shall meet and maintain the following conditions:

- No junked, wrecked or inoperable automobiles, vehicles, machinery or material scrap or parts shall be placed, deposited or otherwise located on the right of way of any road.
- Every recycling establishment or place of business shall be required to be *completely* hidden from view of the traveling motorists, for 1,000 feet in each direction from the outer limits of the premises or storage area, and to a depth of 1,000 feet from the right-of-way line, along all roads.
- Any recycling establishment or place of business which cannot, as a practical matter, be screened from view of the traveling motorist on all roads shall not be issued a permit and shall be removed.
- If an operator begins a recycling establishment or place of business in a new location, such location shall be screened to comply with provisions of this policy.

Measurements	Measurements shall comply with Section 3 of 603 KAR 3:051.	
	In determining the 1,000 feet control distance from the right of way, the measurements shall be taken horizontally along a line at the same elevation and at a right angle to the center line of the highway.	
	In measuring the 1,000 feet from the outer limits of the premises or storage area, in each direction, on all roads, two lines shall be drawn perpendicular to the center line of the main traveled way, so as to cause the two lines to embrace the greatest longitude along the center lines of the main traveled way.	
Screening Standards	Screening shall comply with Section 4 of 603 KAR 3:051.	
STANDANDS	Servering shareompty with Section 4 of 005 kAR 5.051.	
	Completed screening shall completely hide all junked, wrecked, or inoperable automobiles, vehicles, machinery, and materials from view of the traveling public on all roads on a year round basis.	
	Materials for screening shall present an attractive appearance. No wrinkled or bent metal shall be accepted.	
	The completed screening shall present a neat and clean appearance.	
	Piecing out of metal or wood panels or patchwork type screening shall not be acceptable.	
	Unless a continuous overall neat design is created, all metal or wood panels shall be erected vertically.	
	Fencing used for screening shall be of uniform height and alignment unless a variation is approved by the Department.	
	Completed screening shall blend with the surrounding area as much as possible.	
	In the event fencing materials are used, they shall be painted in order to blend with the surrounding area. The colors and shades of buildings and other structures in the area may be taken into account in determining the color and shade to be used on such fencing materials.	

SCREENING STANDARDS

(CONT.)

- If a building or other structure is to be used as a portion of the screening, the building or structure may be required to be painted in order to blend with the other portions of screening and surrounding area.
- If screening is to be effected by the use of plantings of trees or shrubs, the plantings to be used shall be of sufficient height and density of the time of planting to screen the recycling establishment or place of business from view of the traveling motorists on a year around basis.
- Any operator of a recycling establishment or place of business shall file an application for a permit with the Department. A plot detailing the area to be used for the storing of recycling material, automobiles, vehicles, or machinery, and the location, height, length, and kind of material to be used for screening shall accompany and be made a part of the permit application.
- Approval of a screening proposal shall be obtained from the Department prior to the erection of fencing or the planting of trees or shrubs to affect the screening required to high the storage area from view of the traveling public. Failure to obtain such approval may result in the necessity of removing and re-erecting part or all screening in order to comply with standards for screening as set forth in this section.

PERMIT PROCESS

- Application Submittal An applicant seeking to operate an automobile, vehicle, machinery, or material recycling establishment shall submit the following to the district office serving the county in which the proposed business lies:
 - Completed TC 99-56 Form, Application for Recycling Permit and Screening Plan Approval (Exhibit 9018)
 - A screening plan that includes the following:
 - Boundary limit of the premises to be used as a recycler
 - Location of the areas to be used to store material

PERMIT PROCESS (CONT.)

- Type of fence or screening to be used that complies with the standards listed herein.
- Location of all trees or shrubs along the boundary limit
- Permit Approval Once the screening plan is in place and the district deems it acceptable, the permit fee shall be requested. Once received, a permit shall be issued to the permittee using the TC 99-57 form, *Permit for Automobile, Vehicle, Machinery, or Materials Recycling Yard* (Exhibit 9019). Permits shall be issued for a two-year period, or portion thereof, beginning July 1 of even numbered years.
- Permit Fee Permit fees shall not be accepted until the recycling establishment or place of business is in full compliance with Kentucky law and regulations.
 - Any recycling establishment or place of business in operation on July 1 of even numbered years shall remit the full permit fee regardless of the date of compliance with Kentucky law and regulations. The permit fee shall be fifty dollars (\$50) for the twoyear period.
 - Any new recycling establishment or place of business which comes into existence after July 1 of even numbered years shall remit a permit fee on a prorated basis as of the beginning date of the operation regardless of the date of compliance with Kentucky law and regulations. The permit fee shall be two dollars and eight cents (\$2.08) per month for each month remaining in the two-year period, upon the beginning of a new operation.
 - Permit fee in the form of a cashier's check shall be made payable to the Kentucky State Treasurer.
- **PERMIT RENEWAL** District personnel shall review all recycler establishments prior to July 1 of even numbered years for compliance with all policies and regulations. If found to be in compliance, the permit fee shall be requested. Once the permit fee has been received and processed, an updated TC 99-57 form, *Permit for Automobile, Vehicle, Machinery, or Material Recycling Yard,* shall be issued to the recycler establishment.

REVOCATION OF

Permit

Failure to comply with Kentucky law and administrative regulations shall be cause for the revocation of a permit. If a recycling establishment or place of business is found to not be in compliance, the establishment has 30 days from the time of notification to comply with Kentucky law and administrative regulations.



Division of Maintenance	Chapter
	ADVERTISING DEVICES
X Restr	Subject Overview
Permits Manual	Gverview

- KRS 177.830 to 177.890 and 603 KAR 10:040 detail the statutory and regulatory requirements regarding advertising devices. The statutes and regulation pertaining to the advertising devices enable the Kentucky Transportation Cabinet's (KYTC's) Department of Highways to administer the advertising device program.
- PROCEDURESAn applicant requesting an advertising device permit shall submit a
completed TC 99-221 form, Application for Static Advertising Device (Exhibit
9021), or TC 99-222 form, Application for Electronic Advertising Device
(Exhibit 9022), to the KYTC Central Office Permits Branch. Approved
advertising device permits shall be issued to the permittee using the TC 99-
225 form, Advertising Device Permit (Exhibit 9025).

Annual permit renewals must be completed using Form 99-223, Advertising Device Annual Permit Renewal Request (Exhibit 9023).

For change in ownership of an advertising device or an exchange credit, Form TC 99-224, *Advertising Device or Exchange Credit Ownership Transfer* (Exhibit 9024) must be completed and acknowledged by KYTC.

The TC 99-221, TC 99-222, TC 99-223, and TC 99-224 forms are available online at:

https://transportation.ky.gov/Organizational-Resources/Pages/Forms-Library.aspx

Central Office Permits contact information along with additional guidelines and procedures are available at:

https://transportation.ky.gov/Permits/Pages/default.aspx



POLICY

Division of Maintenance	Chapter
	ACCESS CONTROL FENCE REMOVAL / REPLACEMENT
	Subject Overview
Permits Manual	

POLICY

The Department of Highways (Department) may consider permit applications to remove or replace access control fencing.

For partially controlled access roadways, the Department may allow the removal of access control fencing without replacement. Right-of-way monuments shall be installed in place of removed fencing. The Department may require the replacement of access control fencing for partially controlled access roadways to protect against unauthorized encroachments. For fully controlled access roadways, access control fencing shall be replaced and right-of-way monuments shall be installed.

All right-of-way monuments shall be installed by a licensed land surveyor and conform to current *Standard Specifications*. If any existing right-ofway monuments are removed or damaged during fence removal or replacement, the applicant is responsible to reimburse the Department for the cost of those monuments.

PROCEDURESAn applicant requesting a permit to remove or replace access control
fencing shall submit a completed TC 99-1A, Application for Encroachment
Permit (Exhibit 9001), and an exhibit describing the extent of the proposed
activity to the Department's local district office. An Access Control Fence
Removal/Replacement Agreement (Exhibit 9020) shall be entered into, by
and between, the permittee and the Department for the removal or
replacement of access control fencing.

Overview	PE-2401
Requirements	The following requirements apply when considering permit requests to remove or replace access control fencing:
	Existing access control fencing shall be removed by the permittee. Removed fencing shall be delivered to the Department's maintenance storage yard for future reuse or the Department shall be reimbursed for the cost of fencing removed from the site. Any fencing that is not returned to the Department shall be removed from Department right of way and disposed of properly.
	If district Permits and district Project Delivery and Preservation deem the existing fencing unsuitable for future use prior to the permittee removing the fencing, the permittee will not be required to reimburse the Department for the cost of that fencing.
	Access control fencing shall be at least 48 inches high and of sufficient density to protect against encroachment.
	Access control fencing shall be constructed a minimum of one foot and a maximum of two feet beyond the right-of-way line on permittee property.
	Access control fencing material and design shall meet accepted industry standards approved by the Department and be treated or paintable. Durable finish materials such as vinyl are acceptable.
	No gates are allowed in access control fencing for fully controlled access roadway.
	Right-of-way monuments shall be installed regardless of whether or not a replacement fence is to be constructed.
	Right-of-way monuments shall be installed by a licensed land surveyor and located at all changes in alignment of the affected right of way and at all corners within the permit limits. A plat, drawing, or graphic created by a licensed land surveyor shall be provided to the Department that accurately represents all monuments established or verified with the associated right-of-way boundary and that clearly shows the location of all fencing removed and replaced.
	> The permittee is required to construct and maintain the replacement

Overview REQUIREMENTS

(CONT.)

- All work on access control fencing shall be performed by access from private property. Access from the roadway is not allowed.
- Control of access shall not be diminished as a result of the replacement of access control fencing.

Form TC 99-1A is available at:

https://transportation.ky.gov/Organizational-Resources/Pages/Forms-Library-(TC-99).aspx

District contact information is available at:

https://transportation.ky.gov/Permits/Pages/Contact-Information.aspx



Image: Subject Subject Permits Manual Overview	
--	--

POLICY The Department of Highways (Department) may permit the following types of signs:

- Community wayfinding guide signs
- > Limited supplemental guide signs with a brown background
- Tourist-oriented directional signs (TODS)
- Specific service (Logo) signs
- Other special signing initiatives

Requests for community wayfinding signs shall originate from local government agencies. Requests for TODS and Logo signs shall originate from the statewide contractor. All permitted signs shall meet requirements set by the Manual of Uniform Traffic Control Devices (*MUTCD*) and Chapter 400 of the Kentucky Transportation Cabinet's Traffic Operations Guidance Manual located at the following website:

https://transportation.ky.gov/Organizational-Resources/ Policy%20Manuals%20Library/Traffic%20Operations.pdf



Division of Maintenance	Glossary
Permits Manual	

- ACCESS CONTROL Per 603 KAR 5:120, the condition where the privilege to access a highway by abutting owners, occupants, or other persons is controlled by public authority. Types of access control include:
 - Fully Controlled Access: All highways which give preference to through traffic and which shall have access only at selected public roads or streets and which shall have no highway at grade crossings or intersections. The termini for control of access shall be as shown on the Department of Highways' (Department's) plans.
 - Partially Controlled Access: All highways which give preference to through traffic. However, access to selected public roads and streets may be provided, and there may be some highway at grade intersections and private driveway connections as shown on the Department's plans. The termini for control of access shall be as shown on the Department's plans.
 - Access by Permit: All highways designated as access by permit on the Department's plans.
- ACTIVE PERMIT A permit that is in the permit review process.
- AGREEMENT A contract between the Department and another entity, which describes acceptable use of right of way.
- AIRSPACE The space located above or below the highway's established grade line lying within the approved right-of-way limits.
- AIR RIGHTS Real property interests defined by agreement and conveyed by deed, lease, or permit for the use of airspace.
- APPLICANT Any person or entity that has applied for a permit, but the permit has not been approved.

Glossary	PE-03
AUXILIARY LANE	The portion of the traveled way that is used to supplement through traffic movement.
CARRIER PIPE	Pipe directly enclosing a transmitted fluid (liquid or gas).
CATEGORICAL Exclusion	Environmental documentation required for actions that do not individually or cumulatively have a significant environmental effect.
C OMMERCIAL APPLICANT	For purposes of vegetation management permits, a business or company, including the owner of an outdoor advertising device, whose activities generate or are intended to generate revenue.
COMPLETED PERMIT	A permit that has been completed, all work inspected, and released.
Department's Plans	The Department of Highways' current plans that are based on plans at the time of contract letting together with any subsequent changes in access control in conformance with applicable laws and regulations.
ENTRANCE	An access to the highway.
	Private Entrance: An entrance that serves private non-commercial farm(s) or single-family residence(s).
	Commercial Entrance: An entrance that is used for commercial activities or any purpose other than a private entrance.
Encasement Pipe	A larger diameter pipe encasing a carrier pipe.
FOOT-CANDLE	A non-International System of Units (SI) term for illuminance (1 foot-candle = 1 lumen/ ft^2 = 10.764 lux SI) where illuminance is a measure of the amount of light falling upon a surface.
FRONTAGE RIGHTS	A general term denoting a property owner's interest alongside the road onto which a piece of property fronts.
Illegal Encroachment	Any unauthorized encroachment, specific acts, or installations on, under, or over the right of way.
Indemnity	Protection or security against damage or loss.

Interstate Highway	Per KRS 177.830, any highway, road, street, access facility, bridge, or overpass which is designated as a portion of the National System of Interstate and Defense Highways as established by law or designated by the Kentucky Department of Highways and the United States Department of Transportation.
LEGAL	
ENCROACHMENT	Authorized use (by permit, contract, or agreement) of highway right of way or easements for specific acts or installations, physical or otherwise.
Market Value	The highest price at which property can be sold in the open market by a willing seller to a willing purchaser, neither acting under compulsion but both exercising reasonable judgment; Both parties are fully aware of the best use for the property.
MATURE SIZE OF PLANT SPECIES	Ultimate growth state of a tree or plant.
NIT	A non-International System of Units (SI) term used for luminance (1 nit = 1 candela/m ² SI) where luminance is a measure of the amount of light emitted or reflected from a relatively flat surface.
Non-commercial	
APPLICANT	For purposes of vegetation management permits, a private homeowner or private farm owner.
Permitted	Encroachment that has been approved by the Department.
Permittee	Any person or entity who has received an approved permit.
PUBLIC UTILITY	A business that furnishes an everyday necessity to the public at large, such as water, electricity, natural gas, telephone, or other essentials. Utilities that are subject to oversight by the Kentucky Public Service Commission, local municipalities, or regional commissions are public utilities. All utility companies that furnish cable TV, video transmission and distribution, broadband internet access, and voice-over IP to the public are also considered public utilities. Public utilities may be publicly or privately owned.
QUASI-PUBLIC AGENCY	An agency that is supported by the government with a public mandate to provide a given service.
REAL PROPERTY	Land and any improvements thereto, including but not limited to, fee interests, easements, air or access rights, and the rights to control use, leasehold, and leased fee interests.

RECYCLERS Per KRS 177.905, recyclers include automobile, vehicle or machinery recyclers and material recyclers. Automobile, Vehicle, or Machinery Recyclers: Any place where five (5) or more junked, wrecked or nonoperative automobiles, vehicles, machines and other scrap of salvage materials, excluding inoperative farm equipment, are deposited, parked, placed or otherwise located, or any automobile dealer, body shop operator, wrecker service operator, service station operator, or other similar business where ten (10) or more junked, wrecked, or nonoperative automobiles, vehicles, machines, and other similar scrap or salvage materials are deposited, parked, placed, or otherwise located. Materials Recyclers: Any establishment or place of business, including garbage dumps and sanitary fills, maintained, operated, or used for storing, keeping, buying or selling of old or scrap copper, brass, rope, rags, batteries, paper, trash, rubber debris, waste, or motor vehicle parts, iron, steel, and other old or scrap ferrous or nonferrous material. REGISTERED PROFESSIONAL ENGINEER An engineer with a current license in Kentucky registered with the Kentucky Board of Engineers and Land Surveyors. **RIGHT OF WAY** A general term denoting land, property, or interest therein, usually in a strip acquired for or devoted to a highway. **TRAVELED WAY** The portion of a roadway for the movement of vehicles, not including the shoulders.






EXHIBIT <u>NUMBER</u>	EXHIBIT TITLEMANUALEXHIBIT TITLEREFERENCE
9001	Application for Encroachment Permit, TC 99-1A 201, 401, 501, 701, 2101, 2401
9002	Encroachment Permit, TC 99-1B 201
9003	Categorical Exclusion Checklist, TC 99-28 201, 501, 701
9004	Encroachment Permit Bond, TC 99-7 203
9005	Self-Insured Bond, TC 99-8 203
9006	Rolling Roadblock for Permitted Work on Fully Controlled Highways, TC 99-210
9007	Design Intersection Sight Distance (AASHTO Green Book) 401
9008	Traffic Engineering Study Guidelines 401, 601
9009	Design Stopping Sight Distance Guidelines for Low-Volume Roads
9010	Traffic Impact Study Requirements 401, 501, 601
9011	Air Right by Permit Standard Language 701
9012	Ownership Disclosure Statement, TC 99-27 701
9013	Sample Lighting Maintenance Agreement1401
9014	Agreement for Services to be Performed, TC 99-22 1402, 2101
9015	Transit Shelter Specifications and Conditions

EXHIBITS

Table of Exhibits

9016	Alternative Clear Zone for Low Volume and Low Speed Roads 2001, 2601
9017	Sample Landscaping Agreement 2001
9018	Application for Recycling Permit & Screening Plan Approval, TC 99-56 2201
9019	Permit for Automobile, Vehicle, Machinery, or Material Recycling Yard, TC 99-57 2201
9020	Access Control Fence Removal / Replacement Agreement
9021	Application for Static Advertising Device, TC 99-221 2301
9022	Application for Electronic Advertising Device, TC 99-222
9023	Advertising Device Annual Permit Renewal Request, TC 99-223 2301
9024	Advertising Device or Exchange Credit Ownership Transfer, TC 99-224 2301
9025	Advertising Device Permit, TC 99-225 2301



KENTUCKY TRANSPORTATION CABINET Department of Highways PERMITS BRANCH								
APPLICATION FOR ENCROACHMENT PERMIT								
		күтс	C KEPT #:					
SECTION 1: APPLICANT CONTAC		J						
APPLICANT	ADDRESS							
EMAIL	СІТҮ		STATE	ZIP				
CONTACT NAME 1	EMAIL		PHONE #					
			CELL #					
CONTACT NAME 2 (if applicable)	EMAIL		PHONE #					
			CELL #					
SECTION 2: PROPOSED WORK L	OCATION							
ADDRESS	СІТҮ		STATE Kentucky	ZIP				
COUNTY	ROUTE #	MILE POINT	LONGITUDE (X)	LATITUDE (Y)				
ADDITIONAL LOCATION INFORMAT	ION:							
	FOR	KYTC USE ONLY						
PERMIT TYPE: Air Right En	itrance 🗌 Utiliti	ies Vegetation Re	emoval 🗌 Other:					
ACCESS: Full Pa	artial 🗌 by Pe	ermit LOCATION:	Left Right	Crossing				
SECTION 3: GENERAL DESCRIPTI	ION OF WORK							
THE UNDERSIGNED APPLICANT(s UNEDITED TERMS AND CONDITION			wner(s), DO AGREE TO AL	L ORIGINAL				
SIGNA			DATE					
This is not a permit unless and u shall become void if not approve from the date the applicant subn	ed by the cancellation	n date. The cancellation						

	KENTUCKY TRANSPORTATION CABINET Department of Highways PERMITS BRANCH APPLICATION FOR ENCROACHMENT PERMIT	TC 99-1A Rev. 10/2020 Page 2 of 4
	APPLICATION FOR ENCROACHMENT PERMIT	
	APPLICATION FOR ENCROACHMENT PERMIT	
	TERMS AND CONDITIONS	
r	The permit, including this application and all related and accompanying documents and drawings making remains in effect and is binding upon the Applicant/Permittee, its successors and assigns, as long as the e exists and also until the permittee is finally relieved by the Department of Highways from all its obligations	encroachment(s)
c c	Applicant shall meet all requirements of the Clean Water Act if the project will disturb one acre or more, th obtain a KPDES KYR10 Permit from the Kentucky Division of Water. All disturbed areas shall meet the requ Department of Highway's Standard Specifications, Sections 212 and 213, as amended.	
3. 1	INDEMNITY:	
	A. PERFORMANCE BOND: The permittee shall provide to the Department a performance bond a Permits Manual, Section PE-203 as a guarantee of conformance with the Department's Encro requirements.	-
	B. PAYMENT BOND: At the discretion of the department, a payment bond shall be required of t ensure payment of liquidated damages assessed to the permittee.	-
	C. LIABILITY INSURANCE: Liability insurance shall be required of the permittee (in an amount a department) to cover all liabilities associated with the encroachment.	pproved by the
	D. It shall be the responsibility of the permittee, its successors and assigns, to maintain all indemn and effect until the permittee is authorized to release the indemnity by the Department.	ities in full force
	A copy of this application and all related documents making up the approved permit shall be given to the ap be made readily available for review at the work site at all times.	plicant and shall
	Perpetual maintenance of the encroachment is the responsibility of the permittee, its successors and a approval of the Department as required, unless otherwise stated.	ssigns, with the
a t k a	Permittee, its successors and assigns, shall comply with and agree to be bound by the requirements and application and all related documents making up the approved permit, (b) by the Department's Permits Ma the Manual on Uniform Traffic Control Devices, both manuals as revised to and in effect on the date of permit, all of which documents are made a part thereof by this reference. Compliance by the permittee, it: assigns, with subsequent revisions to applicable provisions of either manual or other policy of the Departmee a condition of allowing the encroachment to persist under the permit.	anual, and (c) by issuance of the s successors and
r e	Permittee agrees that this and any encroachment may be ordered removed by the Department at any tir reason, upon thirty days written notice to the last known address of the applicant or to the address at the encroachment. The permittee agrees that the cost of removing and of restoring the associated righ responsibility of the permittee, its successors and assigns.	e location of the
a r s	Permittee, its successors and assigns, agree that if the Department determines that motor vehicular sat develop as a result of the installation or use of the encroachment, the permittee, its successors and assig and bear the expenses to adjust, relocate, or reconstruct the facilities, add signs, auxiliary lanes, or of measures reasonably deemed necessary by the Department within a reasonable time after receipt of a v such deficiency. The period within which such adjustments, relocations, additions, modifications, or of measures must be completed will be specified in the notice.	ns, shall provide other corrective written notice of
r s a r	Where traffic signals are required as a condition of granting the requested permit or are thereafter req motor vehicular safety deficiencies, as determined by the Department, the costs for signal equipment ar shall be borne by the permittee, its successors and assigns and the Department in its reasonable discre accordance with the Department's current policy set forth in the Traffic Operations Manual and Perm modifications to the permittee's entrance necessary to accommodate signalization (including necessary private property) shall be the responsibility of the permittee, its successors and assigns, at no expense to t	nd installation(s) tion and only in its Manual. Any easement(s) on

	KENTUCKY TRANSPORTATION CABINET TC 99- Department of Highways Rev. 10/20 PERMITS BRANCH Page 3 of	20
	APPLICATION FOR ENCROACHMENT PERMIT	
10.	The requested encroachment shall not infringe on the frontage rights of an abutting owner without their written consent as hereinafter described. Each abutting owner shall express their consent, which shall be binding on their successors and assigns, by the submission of a notarized statement as follows, "I (we),, hereby consent to the granting of the permit requested by the applicant along Route, which permit does affect frontage rights along my (our) adjacent real property." By signature(s), on this date, on this date	
11.	The permit, if approved, is subject to the agreement that it shall not interfere with any similar rights or permit(s) previously granted to any other party, except as otherwise provided by law.	
12.	Permittee shall include documentation which describes the facilities to be constructed. Permittee, its successors and assigns, agree as a condition of the granting of the permit to construct and maintain any and all permitted facilities or other encroachments in strict accordance with the submitted and approved permit documentation and the policies and procedures of the Department. Permittee, its successors and assigns, shall not use facilities authorized herein in any manner contrary to that prescribed by the approved permit. Only normal usage as contemplated by the parties and by this application and routine maintenance are authorized by the permit.	
13.	Permittee, its successors and assigns, at all times from the date permitted work is commenced until such time as all permitted facilities or other encroachments are removed from the right-of-way and the right-of-way restored, shall defend, protect, indemnify and save harmless the Department from any and all liability claims and demands arising out of the work, encroachment, maintenance, or other undertaking by the permittee, its successors and assigns, related or undertaken pursuant to the granted permit, due to any claimed act or omission by the permittee, its servants, agents, employees, or contractors. This provision shall not inure to the benefit of any third party nor operate to enlarge any liability of the Department beyond that existing at common law or otherwise if this right to indemnity did not exist.	
14.	Upon a violation of any provision of the permit, or otherwise in its reasonable discretion, the Department may require additional action by the permittee, its successors and assigns, up to and including the removal of the encroachment and restoration of the right-of-way. In the event additional actions required by the Department under the permit are not undertaken as ordered and within a reasonable time, the Department may in its discretion cause those or other additional corrective actions to be undertaken and the Department shall recover the reasonable costs of those corrective actions from the permittee, its successors and assigns.	
15.	Permittee, its successors and assigns, shall use the encroachment premises in compliance with all requirements of federal law and regulation, including those imposed pursuant to Title VI of the Civil Right Act of 1964 (42 U.S.C. § 2000d et seq.) and the related regulations of the U.S. Department of Transportation in Title 49 C.F.R. Part 21, all as amended.	
16.	Permittee, its successors and assigns, agree that if the Department determines it is necessary for the facilities or other encroachment authorized by the permit to be removed, relocated or reconstructed in connection with the reconstruction, relocation or improvement of a highway, the Department may revoke permission for the encroachment to remain under the permit and may order its removal, relocation or reconstruction by the permittee, its successors and assigns, at the expense of the permittee, except where the Department is required by law to pay any or all of those costs.	

	KENTUCKY TRANSF Department PERMIT		TC 99-1A Rev. 10/2020 Page 4 of 4	
	APPLICATION FOR EN	CROACHMENT F	PERMIT	
17.	Permittee agrees that the authorized permit is personal to the permittee's rights to the adjoining real property to h relinquished, (b) until all permit obligations have been asso until a written release from permit obligations has been shall also bind the real property to have benefitted from The permit and the related encroachment become the re- the successors and assigns of each property owner benefit otherwise permissibly continue to be maintained on the the general public.)	ave benefitted from the umed by appropriate sub- granted by the Depart the requested encroad sponsibility of the succ- itting from the encroad	he requested encroachmen uccessors and assigns, and (iment. The permit and its r chment to the extent perm essors and assigns of the p uchment, or the encroachm	nt have been (c) unless and requirements itted by law. ermittee and nent may not
18.	If work authorized by the permit is within a highway corresponsibility of the permittee to make personal contact coordinate all permitted work with the Department's prime	t with the Departmen	t's Engineer on the project	
19.	This permit is not intended to, nor shall it, affect, alter or successors and assigns, by any other agency.	or alleviate any require	ement imposed upon the p	ermittee, its
20.	Permittee, its successors and assigns, agree to contain and encroachment away from the surrounding right-of-way an its obligations under the permit remain in effect.			-
21.	Before You Dig: The contractor is instructed to call 1-800- on the location of existing underground utilities. The call is business days prior to excavation. The contractor should required to be members of the KY 811 One-Call Before U- with the utility owners, including those whom do not su contact the County Clerk to determine what utility compare	s to be placed a minimu d be aware that the or Dig (BUD) service. The bscribe to KY 811. It i	um of two (2) and no more wners of underground faci contractor must coordinal may be necessary for the	than ten (10) lities are not te excavation
22.	The undersigned Utility acknowledges ownership and co extended by the Applicant/Permittee and agrees to be bo related documents making up the approved permit, by the regulations and statutes in effect on the date of issuance of to the best knowledge and belief of the undersigned Utilit	und by the requirement Department's Permits the permit. This inform	nts and terms of this applie Guidance Manual, and by	ation and all applicable
	UTILITY			
	NAME (Utility Representative)	TITLE (Utility Re	presentative)	
	SIGNATURE (Utility Representative)	DATE		
K	Entucing Know what's below. Call t	efore you dig.	To Submit a Locate Rec 24 Hours a Day, Seven Call 811 or 800-752-60	Days a Week:

- Com	Kentucky Transportation (Department of Highw Division of Maintenar Permits Branch	ays	TC 99-1 (B) 07/2018 Page 1 of 1
	ENCROACHMENT PER	MIT	
KYTC KEPT #:			
Permittee:			
Permit Type / Subtype:			
Work Completion Date:			
	INDEMNITIES		
Туре	Amount Required	Tracking Number	
Performance Bond			
Cash / Check			
Self-Insured			
Payment Bond			
Liability Insurance			
This permit has	been: APPROVED	DENIED	
SIGNATURE	TITLE	DATE	

The TC 99-1(B), including the application TC-99 1(A) and all related and accompanying documents and drawings make up the permit. It is not a permit unless both the TC 99-1(A) and TC 99-1(B) are both present.

LOCATION(S)						
Description County - Route Latitude Longit						



	KEN			ORTAT	ION CABINET		TC 99-28
Department of Highways Rev. 08/201						Rev. 08/2019	
DIVISION OF MAINTENANCE – PERMITS BRANCH Page 1 of							Page 1 of 1
CATEGORICAL EXCLUSION CHECKLIST							
For Fr	ncroachment Permits; Jo					Access Control	
			inteu (JSE RIB	incor-way, changes in	Access control	
SECTION 1: PROJEC	CT SUMMARY						
KYTC KEPT #					DACHMENT TYPE		
COUNTY	ROUTE #	AILE POI		LONG	TUDE (X)	LATITUDE (Y)	
DESCRIPTION OF WO	RK:			1			
EXISTING CONDITION	15.						
PROPOSED USE:							
SECTION 2: IMPACT	T EVALUATION						
FUNCTIONAL AREA		*SIG	MIN	N/A	<u>C(</u>	OMMENTS	
Planned Growth Chan	nges						
Land Use Changes							
Traffic/Travel Pattern	Changes						
Relocations/Displacer	ments						
Prime/Unique Farmla	ind Impacts						
Public and Resource A	Agency Controversy						
Environmental Justice	e Impacts						
Section 106: Architec	ctural Historic Impacts						
Section 106: Archaeo	ological Resource Impact	s					
Section 4 (f) Impacts							
Section 6(f) Impacts							
Noise Impacts							
Air Quality Impacts							
Hazardous Materials I	Impacts						
Section 7: T & E Speci							
Stream Impacts							
Wetland Impacts							
Permits							
Other:							
ADDITIONAL COMMENTS:							
SECTION 3: ENVIRO	ONMENTAL DOCUMEN	NT APPR	OVAL				
	obtained during the environm				included as attachments to	this form, the proje	ect is determined
-	on under 23 CFR part 771.117 ly have a significant effect on					al Policy Act. The a	ction does not
APPROVER NAME (print) APPROVER TITLE							
	ADDROVER SIGNATURE					ATE	
	APPROVER SIGNATURE DATE						
request a categorical citilitis	THE VIEW.						

Encroachment Permit Bond, TC 99-7

			Page 1 of 2				
	Permits	Branch		1 466 1 01 2			
ENCROACHMENT PERMIT BOND							
(Ai	ttach Standard Po	ower of Attorney.)					
Location:	Bond #:		KYTC KEPT #:				
KNOW ALL MEN BY THESE PRESENTS: That we	e	<u> </u>		, in the			
City of State of in the City of State the Commonwealth of Kentucky, for the use a	, c	as Principal, and	ety are held and	firmly bound unto			
the Commonwealth of Kentucky, for the use a	and benefit of the	, as Survey Transportation Cabi	net in District Of	fice No.(s)			
located at		Kentucky, Commo	onwealth of Kent	ucky, oblige, in the			
penal sum of			_ () Dollars,			
lawful money of the United States for the pay executors, administrators, and assigns, jointly		-		ves, our heirs,			
The condition of the foregoing obligation is su							
has obtained from the Commonwealth of Ken upon the State owned right-of-way, and	tucky, Transporta	ation Cabinet, a perm	nit authorizing sp	ecific facilities			
and sufficient surety, payable to the Common and conditioned upon the permitted encroac	Whereas, under the terms of said permit, a cash indemnity or bond indemnity is required of said principal and good and sufficient surety, payable to the Commonwealth of Kentucky, for the use and benefit of the Transportation Cabinet and conditioned upon the permitted encroachment being completed in accordance with the approved permit and being guaranteed that all non-conforming aspects of the encroachment can be corrected without expense to the Transportation Cabinet, by the said principal:						
with said permit, and if the encroachment for said permit is revoked by the Transportation (way and/or roadway or surfacing in accordance been completed then this obligation shall be r	Now, therefore, if the above bounden principal shall faithfully and honestly complete the encroachment in accordance with said permit, and if the encroachment for which the said permit is granted fails to meet all specification(s), or if the said permit is revoked by the Transportation Cabinet, the above bounden principal shall properly restore the right-of-way and/or roadway or surfacing in accordance with the Cabinet regulations, and if thereafter such restoration has been completed then this obligation shall be null and void; otherwise to remain in full force and effect until completion of the encroachment has been duly accepted by an authorized agent of the Transportation Cabinet.						
That this obligation shall remain in full force Allow 30 days from permit release for bond r		erminated in writing	g by the Transpo	rtation Cabinet.			
THE UNDERSIGNED [being duly authorized re; ON THE TC 99-1A.	presentative(s) or	owner(s)] DO AGRE	E TO ALL TERMS	AND CONDITIONS			
In witness thereof, we, the parties, have set o	ur hands and seal	ls on this the		, . Month) (Year)			
BONDING AGENT/CORPORATE INSIGNIA	E	MAIL		PHONE			
MAILING ADDRESS	C	ITY		STATE ZIP			
Principal			Surety				
By:	R	sy:					
Applicant Signature			ny, Attorney-in-	Fact Signature			

Encroachment Permit Bond, TC 99-7

	ΚΕΝΤΙΙΟΚΥ ΤΒΛΝ	SPORTATION CABINET	TC 99-7
	Rev. 08/2018		
		ent of Highways n its Branch	Page 2 of 2
	ENCROACHMI	ENT PERMIT BOND	
DISTRICT ONE	DISTRICT TWO	DISTRICT THREE	DISTRICT FOUR
5501 Kentucky Dam Road	1840 North Main Street	900 Morgantown Road	634 East Dixie Highway
Paducah, KY 42003	Madisonville, KY 42431	Bowling Green, KY 42101	Elizabethtown, KY 42701
(270) 898-2431	(270) 824-7080	(270) 746-7898	(270) 766-5066
Ballard	Caldwell	Allen	Breckinridge
Calloway	Christian	Barren	Grayson
Carlisle	Daviess	Butler	Green
Crittenden	Hancock	Edmonson	Hardin
Fulton	Henderson	Logan	Hart
Graves	Hopkins	Metcalfe	LaRue
Hickman	McLean	Monroe	Marion
Livingston	Muhlenberg	Simpson	Meade
Lyon	Ohio	Todd	Nelson
McCracken	Union	Warren	Taylor
Marshall	Webster		Washington
Trigg			
DISTRICT FIVE	DISTRICT SIX	DISTRICT SEVEN	DISTRICT EIGHT
8310 Westport Road	421 Buttermilk Pike	800 Newtown Court	1660 S. Highway 27
Louisville, KY 40242	Covington, KY 41017 (859) 341-2700	Lexington, KY 40511	Somerset, KY. 42502
(502) 210-5400	(839) 341-2700	(859) 246-2355	(606) 677-4017
Bullitt	Boone	Anderson	Adair
Franklin	Bracken	Bourbon	Casey
Henry	Campbell	Boyle	Clinton
Jefferson	Carroll	Clark	Cumberland
Oldham	Gallatin	Fayette	Lincoln
Shelby	Grant	Garrard	McCreary
Spencer	Harrison	Jessamine	Pulaski
Trimble	Kenton	Madison	Rockcastle
	Owen	Mercer	Russell
	Pendleton	Montgomery	Wayne
	Robertson	Scott Woodford	
DISTRICT NINE	DISTRICT TEN	DISTRICT ELEVEN	DISTRICT TWELVE
822 Elizaville Avenue	473 Highway 15 South	603 Railroad Avenue	109 Lorraine Street
Flemingsburg, KY 41041	Jackson, KY 41339	Manchester, KY 40962	Pikeville, KY 41501
(606) 845-2551	(606) 666-8841	(606) 598-2145	(606) 433-7791
Bath	Breathitt	Bell	Floyd
Boyd	Estill	Clay	Johnson
Carter	Lee	Harlan	Knott
Elliott	Magoffin	Jackson	Lawrence
Fleming	Menifee	Knox	Letcher
Greenup	Morgan	Laurel	Martin
Lewis	Owsley	Leslie	Pike
Mason Nicholas	Perry Powell	Whitley	
Rowan	Wolfe		
Kowan	wone	1	

- Comp	KENTUCKY TRAN Departme DIVISION OF MAINTER	nt of Highways		TC 99-8 Rev. 02/2020 Page 1 of 2
		ured Bond		
	(Type or	Print Legibly)		
AFFIDAVIT				
Commonwealth of Kentu	JCKY			
COUNTY OF				
(County)				
L	in n	ny capacity as		
.,(Officer N	,, JAME)	ry capacity as	(Officer Title)	
of			, a corporation or other bu	
(C	ompany or Entity)			
of the Commonwealth of K		nder oath tha		
assets in tangible property	of said	(COMPANY OR		e in excess of
\$		• 10000 00000 0000000000000000000000000	e financial information pro	wided
(Asset				waca.
I am requesting a self-insur	ed bond recognized by	the Kentuckv	Transportation Cabinet in	the amount
		,		
(REQUESTED SELF-INS	JRED BOND AMOUNT)			
	B	Y:	(OFFICER NAME)	
			(Officer Signature)	
			ind for the County and Stat	e aforesaid,
this the day of	(MONTH)	20		
(DAT)		(TEAR)		
			(Notary Public Name)	
			(NUTARY PUBLIC NAME)	
			(Notary Public Signature)	
MY COMMISSION EXPIRES:				
	(Date)			

EXHIBIT

Self-Insured Bond, TC 99-8


		том отринят ТС 99-8						
KENTUCKY TRANS		ION CABINET Rev. 02/2020						
Departmer		nways Page 2 of 2						
DIVISION OF MAINTEN	ANCE -	PERMITS BRANCH						
Self-Insured Bond								
(Type or	Print Legil	ly)						
We, the undersigned		, a corporation or entity existing under the laws						
of the Commonwealth of Kentucky, do hereby covenant to and facilities or right-of-way, subject to the jurisdiction of the Comm								
of the company upon the right-of-way of any highway of the Co								
at the expense of the company within a reasonable time to as								
work will be done in a workmanlike manner; that the compa								
company will assume all responsibility for any and all damage								
Commonwealth for use of right-of-way of any highway of the installations and restore disturbed right-of-way surfaces in acc								
of and as directed by engineers of the Kentucky Transportation								
This hand shall be and exception in full forme and offect until	- J- and b	and the based is served by the KATC						
This bond shall be and remain in full force and effect until This day of		s granted or the bond is cancelled by the KYTC.						
This day of, 20 (Day) (Month)	(YEAR)							
ATTEST:(Attester Name)	BY:	(Officer Name)						
(ATTESTER NAME)		(UFFICER NAME)						
	-							
(Attester Title)		(Officer Title)						
(Attern Signature)	-							
(Attester Signature) (Officer Signature) CERTIFICATE								
(To be comp								
The KYTC hereby certifies that								
	raged in	(COMPANY OR ENTITY)						
ofeng (Company or Entity Address)	gageum	the business of (Business Activity)						
at		being subject to the provisions of						
(LIST COUNTIES, KYTC DISTRICTS, OR STATE)								
KRS 177.103 – 106 and KRS 416.140, has made proof to the sati								
the permittee has the financial ability to pay direct the costs manner and when due as provided in said statutes, and has fi								
bond, etc.) to secure the payment of such costs of removal or r								
KYTC approves the self-insured bond in the amount of $\$$ _		(Self-Insured Bond Amount)						
This certificate shall be continuous except that it may be	immedia							
requirements of the Permits Manual or the Manual on Uniform								
Witness the KYTC. this day of		. 20						
Witness the KYTC, this day of(M	олтн)	, 20 						
ATTEST:	BY:	KENTUCKY TRANSPORTATION CABINET						
(Attester Name)								
(Attester Title)		(State Highway Engineer Name)						
(Attester Signature)	-	(State Highway Engineer Signature)						

 Bolling roadblocks shall be utilized to temporarily slow traffic on fully controlled highways when a completed closure is not warranted or allowed goverhead utilities, signs, etc.). Rolling roadblock should minimize delays and increase safety of the traveling public. SECTION 2: GUIDELINES & REQUIREMENTS Applicable sections of the "bolicy and Procedures for the Safety and Mobility of Traffic through Work Zones" must be followed. Traffic Control Plan (TCP) must be submitted and approved by the District prior to any work on right-of-way. A Public Information Plan must be submitted and approved by the District prior to any work on right-of-way. Traffic shall be paced at a safe speed to provide a gap in traffic and allow work activities to be performed. The pacing of traffic the late controlled for each lane by pilor vehicles. Law enforcement fuely marked and not fair to be performed. One notified by the traffic control supervisor to begin the rolling roadblock operation, the safety which a two more equipment with appropriate flashing lights, and move from the ramp lanes (1) to close ramp access. Once the rolling roadblock operation, the safety whice at the indicated ramp shall trun their flashing lights. Communicating devices must be utilized to provide constant communication between the location asses the closed on-mamp, the safety whice is a safety whice at the ramp lanes (1) to close ramp access. Once the rolling roadblock operation assess the closed on-mamp, the safety whice is an allow traffic to enter the mainline rolling roadblock operation. Contractor shall provide aduinal equipment on-site in case of critical equipment malfunctions or failures. Truck mounted crash oushons meeting the current MUTCD shall be provided by variable message signs shall be placed after the last. Equipment located or shoulders must be protected by safety devices meeting the current MUTCD. The Permit Taffic Control P	Anticipated time of delays to traveling public	 Anticipated time
addilocks shall be utilized to temporarily slow traffic on fully controlled r GUIDELINES & REQUIREMENTS cable sections of the " <i>Policy and Procedures for the Safety and Mobility of Traffi</i> c Control Plan (TCP) must be submitted and approved by the District prior to an lic Information Plan must be submitted and approved by the District prior to an silic Information Plan must be submitted and approved by the District prior to an lic Information Plan must be submitted and approved by the District prior to an accing of traffic shall be controlled for each lane by pilot vehicles. Law enforcem cement personnel shall be provided in at least one lane of traffic for each direct for Law Enforcement Training in accordance to 23 CFR Part 630 Subpart K. Addi priate flashing lights. notified by the traffic control supervisor to begin the rolling roadblock operation d position the vehicle across the ramp lane(s) to close ramp access. Once the least reactor shall provide additional equipment on-site in case of critical equipment m mounted crash cushions meeting the current MUTCD shall be provided by var ble entry location prior to the work area. "actor shall provide additional equipment on-site in case of critical equipment m mounted crash cushions meeting the current MUTCD shall be placed at the wo ment located on shoulders must be protected by safety devices meeting the cu iffication of the qualified work zone traffic control personnel schedules	•	 Rolling roadblock
adblocks shall be utilized to temporarily slow traffic on fully controlled h d utilities, signs, etc.). Rolling roadblocks should minimize delays and inc GUIDELINES & REQUIREMENTS cable sections of the "Policy and Procedures for the Safety and Mobility of Traffic c Control Plan (TCP) must be submitted and approved by the District prior to an olic Information Plan must be submitted and approved by the District prior to an acing of traffic shall be controlled for each lane by pilot vehicles. Law enforcement personnel shall be provided in at least one lane of traffic for each dired for Law Enforcement Training in accordance to 23 CFR Part 630 Subpart K. Addi priate flashing lights. notified by the traffic control supervisor to begin the rolling roadblock operation devices must be utilized to provide constant communication betwee need signing warning motorists of the rolling roadblock shall be provided by var ble entry location prior to the work area. actor shall provide additional equipment on-site in case of critical equipment m mounted crash cushions meeting the current MUTCD shall be placed at the wo meent located on shoulders must be protected by safety devices meeting the cu ment located on shoulders must be protected by safety devices meeting the cu ment located on shoulders must be protected by safety devices meeting the cu ment located on shoulders must be protected by safety devices meeting the cu ment located on shoulders must be protected by safety devices meeting the cu	List of critical equipment	 Work schedules
 Img roadblocks shall be utilized to temporarily slow traffic on fully controlled highways when a completed closure is not warranted or allowed refreed utilities, signs, etc.). Rolling roadblocks should minimize delays and increase safety of the traveling public. ON 2: GUDELINES & REQUIREMENTS Applicable sections of the "<i>Policy and Procedures for the Safety and Mobility of Taffic through Work Zones</i>" must be followed. Traffic Control Plan (TCP) must be submitted and approved by the District prior to any work on right-of-way. A Public Information Plan must be submitted and approved by the District prior to any work on right-of-way. The pacing of traffic shall be controlled for each lane by pilot vehicles. Law enforcement fully marked and roof bar blue lights flashing) driven by uniformed law enforcement personnel shall be provided in at least one lane of traffic for each direction. Law enforcement personnel must have completed the FIWA Work Zone for Law Enforcement Taining in accordance to 23 CFR Part 630 Subpart K. Additional lanes of traffic can be controlled by contractor equipment with appropriate flashing lights, and move from the ramp lane(s) to any work are site vehicle at the indicated ramp shall turn their flashing lights, and move from the ramp lane(s) to any work are site vehicle at the indicated ramp, the safety vehicle on the ramp shall turn off their flashing lights, and move from the ramp lane(s) to allow traffic to enter the mainline rolling roadblock operation. Communicating devices must be utilized to provide constant communication between the location of work and contractor vehicles. Advanced signing warning motorists of the current MUTCD shall be placed at the work area for any equipment in the driving lanes. Equipment located on shoulders must be protected by safety devices meeting the current MUTCD. Truck mounted crash on shoulders must be protected by safety devices meeting the current MUTCD. <l< td=""><td>•</td><td> Identification of t </td></l<>	•	 Identification of t
 Img oradblocks shall be utilized to temporarily slow traffic on fully controlled highways when a completed closure is not warranted or allowed lerehead utilities, signs, etc.). Rolling roadblocks should minimize delays and increase safety of the traveling public. ON 2: GUIDELUNES & REQUIREMENTS Applicable sections of the "<i>Policy and Procedures for the Sofety and Mability of Traffic through Work Zanes</i>" must be followed. Traffic Control Plan (TCP) must be submitted and approved by the District prior to any work on right-of-way. A Public Information Plan must be submitted and approved by the District prior to any work on right-of-way. Traffic shall be paced at a safe speed to provide a gap in traffic and allow work activities to be performed. The pacing of traffic shall be controlled for each lane by plot vehicles. Law enforcement personnel shall be provided in at least one lane of traffic for each direction. Law enforcement personnel shall be provide in at least one lane of traffic for each direction. Law enforcement personnel must have completed the FHWA Work Zone for Law Enforcement training in accordance to 23 CFR Part 630 Subpart K. Additional lanes of traffic can be controlled by contractor equipment with appropriate flashing lights. Once notified by the traffic and move from the ramp lane(s) to close ramp access. Once the rolling roadblock operation, the safety vehicle at the indicated ramp shall turn their flashing lights on and position prior to the work area. Communicating devices must be utilized to provide constant communication between the location of work and contractor vehicles. Advanced signing warning motorists of the rolling roadblock shall be provided by variable message signs. Variable message signs shall be placed after the last possible entry location prior to the work area. Contractor shall provide additional equipment on-site in case of critical equipment malfunctions or failures. <li< td=""><td>Plan (TCP) must at a minimum include the following:</td><td>The Permit Traffic Contro</td></li<>	Plan (TCP) must at a minimum include the following:	The Permit Traffic Contro
 Img roadblocks shall be utilized to temporarily slow traffic on fully controlled highways when a completed closure is not warranted or allowed verhead utilities, signs, etc.). Rolling roadblocks should minimize delays and increase safety of the traveling public. ON 2: GUIDELINES & REQUIRENTENTS Applicable sections of the "Policy and Procedures for the Safety and Mability of Traffic through Work Zones" must be followed. Traffic Control Plan (TCP) must be submitted and approved by the District prior to any work on right-of-way. Ta Public Information Plan must be submitted and approved by the District prior to any work on right-of-way. Traffic shall be provided at each lane by pilot vehicles. Law enforcement (fully marked and roof bar blue lights flashing) driven by uniformed law enforcement personnel shall be provided in at least one lane of Traffic for each direction. Law enforcement fully marked and roof bar blue lights flashing) driven by uniformed law enforcement fully marked and roof bar blue lights flashing) driven by uniformed law enforcement fully marked and roof bar blue lights flashing) driven by uniformed law for control supervisor to begin the rolling roadblock operation, the safety vehicle at the indicated ramp shall turn off their flashing lights, and nove from the ramp lane(s) to allow traffic to enter the mainline rolling roadblock operation. Communicating devices must be utilized to provide constant communication between the location of work and contractor vehicles. Advanced signing warning motorists of the uniting roadblock shall be provided by variable message signs. Variable message signs shall be placed after the last possible entry location prior to the work area. Communicating devices must be utilized to provide constant communication between the location of work and contractor vehicles. Advanced signing ring to the work area. Contractor shall provide additional equipment on-site in case of	d on shoulders must be protected by safety devices meeting the current MUTCD.	 Equipment locate
 Illing roadblocks shall be utilized to temporarily slow traffic on fully controlled highways when a completed closure is not warranted or allowed verhead utilities, signs, etc.). Rolling roadblocks should minimize delays and increase safety of the traveling public. ON 2: GUIDELINES & REQUIREMENTS Applicable sections of the "<i>Policy and Procedures for the Sofety and Mobility of Traffic through Work Zones</i>" must be followed. Traffic Control Plan (TCP) must be submitted and approved by the District prior to any work on right-of-way. Taffic shall be paced at a safe speed to provide a gap in traffic and allow work activities to be performed. The pacing of traffic shall be controlled for each lane by pilot vehicles. Law enforcement (fully marked and roof bar blue lights flashing) driven by uniformed law enforcement personnel shall be provided in at least one lane of traffic for each direction. Law enforcement personnel must have completed the FHWA Work Zone for Law Enforcement Training in accordance to 23 CFR Part 630 Subpart K. Additional lanes of traffic can be controlled by contractor equipment with appropriate flashing lights. Once notified by the traffic control supervisor to begin the rolling roadblock operation, the safety vehicle at the indicated ramp shall turn their flashing lights on the ramp lane(s) to close ramp access. Once the rolling roadblock operation must he allow don-ramp, the safety vehicle on the ramp shall turn off their flashing lights, and move from the ramp lane(s) to allow traffic to enter the mainline rolling roadblock operation between the location of work and contractor vehicles. Advanced signing warning motorists of the rolling roadblock shall be provided by variable message signs. Variable message signs shall be placed after the last possible entry location prior to the work area. Contractor shall provide additional equipment on-site in case of critical equipment malfunctions or failures. 	ash cushions meeting the current MUTCD shall be placed at the work area for any equipme	 Truck mounted c
 Illing roadblocks shall be utilized to temporarily slow traffic on fully controlled highways when a completed closure is not warranted or allowed verhead utilities, signs, etc.). Rolling roadblocks should minimize delays and increase safety of the traveling public. ON 2: GUIDELINES & REQUIREMENTS Applicable sections of the "<i>Policy and Procedures for the Safety and Mobility of Traffic through Work Zones</i>" must be followed. Traffic Control Plan (TCP) must be submitted and approved by the District prior to any work on right-of-way. A Public Information Plan must be submitted and approved by the District prior to any work on right-of-way. Traffic shall be paced at a safe speed to provide a gap in traffic and allow work activities to be performed. The pacing of traffic shall be controlled for each lane by pilot vehicles. Law enforcement (fully marked and roof bar blue lights flashing) driven by uniformed law enforcement personnel shall be provided in at least one lane of traffic for each direction. Law enforcement personnel must have completed the FHWA Work Zone to Law Enforcement Training in accordance to 22 CFR Part 630 Subpart K. Additional lanes of traffic can be controlled by contractor equipment with appropriate flashing lights. Once notified by the traffic control supervisor to begin the rolling roadblock operation, the safety vehicle at the indicated ramp shall turn their flashing lights on the vehicle across the ramp lane(s) to close ramp access. Once the rolling roadblock operation passes the closed on -ramp, the safety vehicle on the ramp shall turn of their flashing lights, and move from the ramp lane(s) to allow traffic to enter the mainline rolling roadblock operation. Communicating devices must be utilized to provide constant communication between the location of work and contractor vehicles. Advanced signing warning motorists of the rolling roadblock shall be provided by variable message signs. Variable messa	provide additional equipment on-site in case of critical equipment malfunctions or failures.	 Contractor shall µ
 Illing roadblocks shall be utilized to temporarily slow traffic on fully controlled highways when a completed closure is not warranted or allowed verhead utilities, signs, etc.). Rolling roadblocks should minimize delays and increase safety of the traveling public. ON 2: GUIDELINES & REQUIREMENTS Applicable sections of the "<i>Policy and Procedures for the Safety and Mability of Traffic through Wark Zones</i>" must be followed. Traffic Control Plan (TCP) must be submitted and approved by the District prior to any work on right-of-way. Taffic shall be paced at a safe speed to provide a gap in traffic and allow work activities to be performed. The pacing of traffic shall be controlled for each lane by pilot vehicles. Law enforcement (fully marked and roof bar blue lights flashing) driven by uniformed law enforcement personnel shall be provided in at least one lane of traffic for each direction. Law enforcement personnel must have completed the FHWA Work Zone for Law Enforcement Training in accordance to 23 CFR Part 630 Subpart K. Additional lanes of traffic can be controlled by contractor equipment with appropriate flashing lights. Once notified by the traffic control supervisor to begin the rolling roadblock operation, the safety vehicle at the indicated ramp shall turn their flashing lights on, and position the vehicle across the ramp lane(s) to close ramp access. Once the rolling roadblock operation passes the closed on -ramp, the safety vehicle on the ramp shall turn off their flashing lights, and move from the ramp lane(s) to allow traffic to enter the mainline rolling roadblock operation. Communicating devices must be utilized to provide constant communication between the location of work and contractor vehicles. 	warning motorists of the rolling roadblock shall be provided by variable message signs. Vari ation prior to the work area.	 Advanced signing possible entry loc
 Illing roadblocks shall be utilized to temporarily slow traffic on fully controlled highways when a completed closure is not warranted or allowed verhead utilities, signs, etc.). Rolling roadblocks should minimize delays and increase safety of the traveling public. ON 2: GUIDELINES & REQUIREMENTS Applicable sections of the "Policy and Procedures for the Safety and Mobility of Traffic through Work Zones" must be followed. Traffic Control Plan (TCP) must be submitted and approved by the District prior to any work on right-of-way. A Public Information Plan must be submitted and approved by the District prior to any work on right-of-way. Traffic shall be paced at a safe speed to provide a gap in traffic and allow work activities to be performed. The pacing of traffic shall be controlled for each lane by pilot vehicles. Law enforcement (fully marked and roof bar blue lights flashing) driven by uniformed law enforcement personnel shall be provided in at least one lane of traffic for each direction. Law enforcement personnel must have completed the FHWA Work Zone for Law Enforcement Training in accordance to 23 CFR Part 630 Subpart K. Additional lanes of traffic can be controlled by contractor equipment with appropriate flashing lights. Once notified by the traffic control supervisor to begin the rolling roadblock operation, the safety vehicle at the indicated ramp shall turn their flashing lights on, and position the vehicle across the ramp lane(s) to close ramp access. Once the rolling roadblock operation passes the closed on-ramp, the safety vehicle on the ramp shall turn off their flashing lights, and move from the ramp lane(s) to allow traffic to enter the mainline rolling roadblock operation. 	levices must be utilized to provide constant communication between the location of work ar	 Communicating c
 Illing roadblocks shall be utilized to temporarily slow traffic on fully controlled highways when a completed closure is not warranted or allowed verhead utilities, signs, etc.). Rolling roadblocks should minimize delays and increase safety of the traveling public. ON 2: GUIDELINES & REQUIREMENTS Applicable sections of the "<i>Policy and Procedures for the Safety and Mobility of Traffic through Work Zones</i>" must be followed. Traffic Control Plan (TCP) must be submitted and approved by the District prior to any work on right-of-way. A Public Information Plan must be submitted and approved by the District prior to any work on right-of-way. Traffic shall be paced at a safe speed to provide a gap in traffic and allow work activities to be performed. The pacing of traffic shall be controlled for each lane by pilot vehicles. Law enforcement (fully marked and roof bar blue lights flashing) driven by uniformed law enforcement personnel shall be provided in at least one lane of traffic for each direction. Law enforcement personnel must have completed the FHWA Work Zone for Law Enforcement Training in accordance to 23 CFR Part 630 Subpart K. Additional lanes of traffic can be controlled by contractor equipment with appropriate flashing lights. 	the traffic control supervisor to begin the rolling roadblock operation, the safety vehicle at the vehicle across the ramp lane(s) to close ramp access. Once the rolling roadblock operation turn off their flashing lights, and move from the ramp lane(s) to allow traffic to enter the move from transport to allow traffic to enter the move from transport to allow traffic to enter the move from transport to allow traffic to enter	 Once notified by on, and position : on the ramp shall
Addblocks shall be utilized to temporarily slow traffic on fully controlled highways when a complete d utilities, signs, etc.). Rolling roadblocks should minimize delays and increase safety of the travelin GUIDELINES & REQUIREMENTS cable sections of the " <i>Policy and Procedures for the Safety and Mobility of Traffic through Work Zones</i> " must c Control Plan (TCP) must be submitted and approved by the District prior to any work on right-of-way. lic Information Plan must be submitted and approved by the District prior to any work on right-of-way. c shall be paced at a safe speed to provide a gap in traffic and allow work activities to be performed.	Fic shall be controlled for each lane by pilot vehicles. Law enforcement (fully marked and ro- sonnel shall be provided in at least one lane of traffic for each direction. Law enforcement po prcement Training in accordance to 23 CFR Part 630 Subpart K. Additional lanes of traffic car ing lights.	 The pacing of tra enforcement per Zone for Law Enfor appropriate flash
Addblocks shall be utilized to temporarily slow traffic on fully controlled highways when a complete d utilities, signs, etc.). Rolling roadblocks should minimize delays and increase safety of the travelin GUIDELINES & REQUIREMENTS cable sections of the " <i>Policy and Procedures for the Safety and Mobility of Traffic through Work Zones</i> " must c Control Plan (TCP) must be submitted and approved by the District prior to any work on right-of-way. lic Information Plan must be submitted and approved by the District prior to any work on right-of-way.	ced at a safe speed to provide a gap in traffic and allow work activities to be performed.	 Traffic shall be pa
Addblocks shall be utilized to temporarily slow traffic on fully controlled highways when a complete d utilities, signs, etc.). Rolling roadblocks should minimize delays and increase safety of the travelin GUIDELINES & REQUIREMENTS cable sections of the " <i>Policy and Procedures for the Safety and Mobility of Traffic through Work Zones</i> " must c Control Plan (TCP) must be submitted and approved by the District prior to any work on right-of-way.	ion Plan must be submitted and approved by the District prior to any work on right-of-way.	 A Public Informat
Addblocks shall be utilized to temporarily slow traffic on fully controlled highways when a complete d utilities, signs, etc.). Rolling roadblocks should minimize delays and increase safety of the travelin GUIDELINES & REQUIREMENTS cable sections of the "Policy and Procedures for the Safety and Mobility of Traffic through Work Zones" must	an (TCP) must be submitted and approved by the District prior to any work on right-of-way.	Traffic Control Pla
adblocks shall be utilized to temporarily slow traffic on fully controlled highways when a complete d utilities, signs, etc.). Rolling roadblocks should minimize delays and increase safety of the travelin GUIDELINES & REQUIREMENTS	ns of the "Policy and Procedures for the Safety and Mobility of Traffic through Work Zones" r	 Applicable section
lling roadblocks shall be utilized to temporarily slow traffic on fully controlled highways when a completed closure is not warranted or allowed verhead utilities, signs, etc.). Rolling roadblocks should minimize delays and increase safety of the traveling public.	IES & REQUIREMENTS	SECTION 2: GUIDELIN
	hall be utilized to temporarily slow traffic on fully controlled highways when a comp igns, etc.). Rolling roadblocks should minimize delays and increase safety of the trav	Rolling roadblocks s (overhead utilities, s
ON 1: DESCRIPTION	ION	SECTION 1: DESCRIPTION
KYTC KEPT #:		
ROLLING ROADBLOCK FOR PERMITTED WORK ON FULLY CONTROLLED HIGHWAYS	ROLLING ROADBLOCK FOR PERMITTED WORK ON FULLY CONTROLLED HIGH	
KENTUCKY TRANSPORTATION CABINET TC 99-210 Department of Highways DIVISION OF MAINTENANCE – PERMITS BRANCH Page 1 of 6	KENTUCKY TRANSPORTATION CABINET Department of Highways DIVISION OF MAINTENANCE – PERMITS BRANCH	

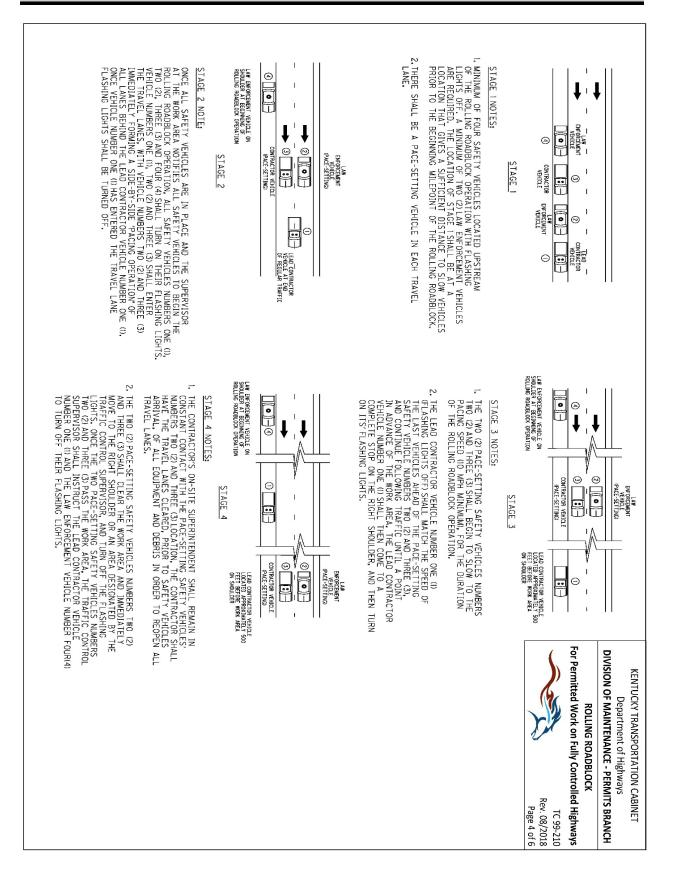
PE-9006

TC 99-210 Rev. 08/2018 Page 2 of 6	
ROLLING ROADBLOCK For Permitted Work on Fully Controlled Highways	
	14. CONTRACTOR MUST NOTIFY AND RECEIVE APPROVAL FROM THE KYTC 7 DAYS IN ADVANCE OF THE ROLLING ROADBLOCK.
KENTUCKY TRANSPORTATION CABINET	13. LIQUIDATED DAMAGES MAY ALSO BE ASSESSED IF THE APPROVED TEMPORARY TRAFFIC CONTROL PLAN IS NOT FOLLOWED.
	12. A PAYMENT BOND SHALL BE RECEIVED BY THE DEPARTMENT IN AN AMOUNT SUFFICIENT TO COVER LIQUIDATED DAMAGES THAT MAY BE APPLIED IF THE ROADWAY IS CLOSED FOR MORE THAN THE TIME ALLOTTED FOR THE ROLLING ROADBLOCK.
K X X X	II. ROLLING ROADBLOCKS REQUIRING THE CONTROL OF ON-RAMPS FROM MAJOR CROSSROADS WILL REQUIRE A MORE SPECIFIC/ DETAILED TTCP AND DETAILED DIAGRAMS.
UIRECTION OF TRAVEL	10. AFTER ROLLING ROADBLOCK OPERATIONS ARE COMPLETE, THE TRAFFIC CONTROL DEVICES THAT ARE NOT BEING UTILIZED FOR OTHER OPERATIONS SHALL BE IMMEDIATELY REMOVED.
CONTRACTOR VEHICLE WITH FLASHING LIGHTS	9. TRAFFIC CONTROL DEVICES SHALL BE PLACED AT A TIME AS CLOSE AS PRACTICAL TO THE BEGINNING OF THE ROLLING ROADBLOCK.
I(0) FLASHING BLUE LIGHTS	8. EQUIPMENT LOCATED ON SHOULDERS MUST BE PROTECTED BY CHANNELIZING DEVICES MEETING THE CURRENT MUTCD.
PORTABLE VARIABLE MESSAGE SIGN (VMS)	7. CONTRACTOR SHALL PROVIDE ADDITIONAL EQUIPMENT ON-SITE IN CASE OF CRITICAL EQUIPMENT MALFUNCTIONS OR FAILURES.
STATIC SIGN (48' X 48')	6. COMMUNICATING DEVICES MUST BE UTILIZED TO PROVIDE CONSTANT COMMUNICATION BETWEEN THE WORK LOCATION, CONTRACTOR VEHICLES AND LAW ENFORCEMENT VEHICLES.
GENERAL SYMBOLS	5. LAW ENFORCEMENT PERSONNEL MUST HAVE COMPLETED THE FHWA "WORK ZONE FOR LAW ENFORCEMENT TRAINING" IN ACCORDANCE TO 23 GFR PART 630 SUBPART K.
	4. TEMPORARY TRAFFIC CONTROL PLAN (TTCP)MUST BE SUBMITTED AND APPROVED BY THE KYTC PRIOR TO ANY WORK ON STATE R/W.
	3. "POLICY AND PROCEDURES FOR THE SAFETY AND MOBILITY OF TRAFFIC THROUGH WORK ZONES FOR PERMIT PROJECTS MUST BE FOLLOWED FOR ALL WORK. http://transportation.ky.gov/Permits
	2. WHEN MORE THAN ONE ROLLING ROADBLOCK OPERATION IS REQUIRED IN ONE WORK PERIOD, THE CONTRACTOR SHALL ALLOW SUFFICIENT TIME BETWEEN ROLLING ROADBLOCK OPERATIONS TO PERMIT TRAFFIC TO RETURN TO NORMAL SPEEDS AND FLOW.
	1. ROLLING ROADBLOCK IS A TRAFFIC CONTROL TECHNIQUE TO SLOW TRAFFIC TO FACILITATE SHORT DURATION WORK OPERATIONS WITHOUT AN ELABORATE AND DIFFICULT DETOUR. TRAFFIC CONTROL LAW ENFORCEMENT OFFICERS PACE, OR SLOW, THE TRAFFIC TO A SPEED THAT PROVIDES UP TO 15 MINUTES OF WORK TIME.
	GENERAL NOTES
KYTC KEPT #:	

Rolling Roadblock for Permitted Work on Fully Controlled Highways, TC 99-210 **PE-9006**




Rolling Roadblock for Permitted Work on Fully Controlled Highways, TC 99-210 **PE-9006**



Rolling Roadblock for Permitted Work on Fully Controlled Highways, TC 99-210

PE-9006



Rolling Roadblock for Permitted Work on Fully Controlled Highways, TC 99-210

LIST OF CRITICAL EQUIPMENT REQUIRED TO COMPLETE WORK:		PCMS POSITIONED AT MP EASTBOUND/SOUTHBOUND: BEGIN MP WESTBOUND/NORTHBOUND: PCMS POSITIONED AT MP WESTBOUND/NORTHBOUND: LIST OF ALL ON-RAMPS AND MP EACH:	MAINLINE ROLLING ROADBLOCK BEGIN MP EASTBOUND/SOUTHBOUND:	CERTIFICATION*: 24 HR PHONE*: LAW ENFORCEMENT CONTACT NAME: COMPANY/DEPARTMENT NAME: PHONE *: CELL *:	WORK STARTING TIME: AM/PM	NUMBER OF ROLLING ROADBLOCKS NEEDED (PER DIRECTION): EASTBOUND/SOUTHBOUND WESTBOUND/NORTHBOUND WORK TIME REQUIRED FOR EACH ROLLING ROADBLOCK (T _N):MINUTES PACING SPEED OF ROLLING ROADBLOCK (S _P):MPH WORK DAY OF THE WEEK:	ROUTE*:	CONTACT PHONE*:	SITE SPECIFIC ROLLING ROADBLOCK INFORMATION APPLICANT COMPANY:
KENTUCKY TRANSPORTATION CABINET Department of Highways DIVISION OF MAINTENANCE - PERMITS BRANCH ROLLING ROADBLOCK For Permitted Work on Fully Controlled Highways TC 99-210 Rev. 08/2018 Page 6 of 6	Approval Signature Date	Work Zone Traffic Control Supervisor #:	Printed Name	KYTC TRAFFIC CONTROL SUPERVISOR:	Approval Signature Date	Work Zone Traffic Control Supervisor #:	Printed Name	APPLICANT TRAFFIC CONTROL SUPERVISOR:	KYTC KEPT #:

Page 6 of 6

Design Intersection Sight Distance

Posted Speed Limit (mph)	Stopping Sight Distance (ft)	Intersection Sight Distance (ft)
15	80	170
20	115	225
25	155	280
30	200	335
35	250	390
40	305	445
45	360	500
50	425	555
55	495	610
60	570	665
65	645	720
70	730	775
75	820	830
80	910	885

Table 9-7. Design Intersection Sight Distance – Case B1, Left Turn from Stop

From A Policy on Geometric Design of Highways and Streets, 7th Edition, 2018, by the American Association of State Highway and Transportation Officials (AASHTO), Washington, D.C. Used with permission.

Please see additional guidelines from the AASHTO publication when referencing this table.

Traffic Engineering Study Guidelines

Used primarily for entrances that do not meet the threshold for a traffic impact study or other smaller, low volume requests.

The following should be considered:

- Crash Analysis
- Sight Distance Analysis
- Turning Movements
 - \circ Volumes
 - Vehicle Classifications
- Traffic Generated
 - Development Type & Size
- Turn Lane Analysis
 - o Right & Left
- Existing and Proposed Alignment

Design Stopping Sight Distance Guidelines for Low-Volume Roads

U.S. Customary										
	Minimum Sight Distance (ft) for Specified Design Traffic Volumes and Location Types									
_	0–100 veh/day	0–100 vehiday 101–250 vehiday 251–400 vehiday								
Design Speed (mph)	All Locations	"Lower Risk" Locations ¹	"Higher Risk" Locations ²	All Locations	All Locations					
15	65	65	65	65	80					
20	90	90	95	95	115					
25	115	115	125	125	155					
30	135	135	165	165	200					
35	170	170	205	205	250					
40	215	215	250	250	305					
45	260	260	300	300	360					
50	310	310	350	350	425					
55	365	365	405	405	495					
60	435	435	470	470	570					

Table 4-7. Design Stopping Sight Distance Guidelines for New Construction of Low-Volume Roads with Design Volumes of 2,000 Vehicles per Day or Less

From *Guidelines for Geometric Design of Low-Volume Roads, 2nd Edition, 2019,* by the American Association of State Highway and Transportation Officials (AASHTO), Washington, D.C. Used with permission.

Table 4-7 presents recommended design stopping sight distance criteria for new construction on roads with design volumes of 400 vehicles per day or less. These criteria may be used in design of both horizontal and crest vertical curves for new construction.

Please see additional guidelines from the AASHTO publication when referencing this table.

For new construction of roads with design volumes greater than 400 vehicles per day, the stopping sight distance criteria presented in Chapter 3 of the AASHTO Green Book should be applied.

Traffic Impact Study Requirements

The objectives of a Traffic Impact Study (TIS) are to:

- Determine the appropriate location, spacing, and design of access points necessary to mitigate the traffic and operational impacts on the highway.
- Determine the need for any improvements to the adjacent and nearby roadway system to maintain a satisfactory level of service and safety and to protect the function of the highway system while providing appropriate and necessary access to the proposed development.

A traffic impact study shall be required as a condition of access permit approval when the full build out potential of the proposed development requesting access meets any or all of the criteria identified below. The full build out potential shall be defined as the complete development of available land for which proposed or future connections are accommodated in the development plan. Future development shall be assumed to be the future land use identified by the applicable comprehensive plan of the local planning and zoning jurisdiction; in the absence of such a plan future development shall be assumed to be at a similar type and density as the proposed development.

- The proposed development is expected to generate greater than 100 vehicles per hour during its peak hour of operation based on trip generation estimates according to the most recent edition of the ITE Trip Generation Manual methodologies
- The proposed access location does not meet the spacing requirements per its functional classification.
 - The requirement for a traffic impact study based on access spacing may be waived by the district permit engineer if the applicant can provide documentation that a) the access location is necessary due to a pre-existing condition and not the results of current property owner or applicant, or b) there are no reasonable engineering or construction alternatives to provide access to the site.
- The access plan proposes a change in the traffic control on a state maintained roadway including:
 - Installation, removal, or relocation of a stop or yield signs on an existing public street.
 - Installation, removal, or relocation of a traffic signal installation.
 - Changes in the timing and/or phasing of an existing traffic signal or signal system.
 - Installation or modification to a modern roundabout or other intersection control designs.
- When a proposed development does not meet the conditions above but is deemed necessary by the district permit engineer, a TIS may be required due to known congested locations, operational and safety concerns in the area of the proposed development, and special conditions such as sensitivity to adjacent residential areas, or proximity to major planned roadway improvements in the area.

The full Traffic Impact Study requirements and additional information is available at the following address: <u>https://transportation.ky.gov/Permits/Pages/Policy-Memos.aspx</u>.

STANDARD LANGUAGE AIR RIGHT BY PERMIT

- 1. The Department does hereby authorize the Permittee to use the airspace, subject to all terms, conditions, covenants and provisions of this Permit. The airspace encompasses right-of way-owned or maintained by the Department and is more particularly described in the Permit.
- 2. The Permittee shall have the right to use the airspace for the term of one year commencing upon the date of this Permit and shall have the right and option to extend its use of the airspace for further terms of one year each, commencing on the expiration of the preceding term, subject to all the terms, conditions, covenants, and provisions of this Permit. The Permittee shall be deemed to have exercised its right and option to extend its use of the airspace for an additional one-year term unless it gives the Department written notice of its intention otherwise thirty (30) days prior to the expiration of any term.
- 3. The airspace shall be used in accordance with the provisions of this Permit, and all at the sole cost of the Permittee without any participation by the Commonwealth of Kentucky or the Department. Any change in use of the airspace or significant alteration by the Permittee shall require the prior written approval of the Department.
- 4. All plans and any subsequent modifications thereof, developed by or for the Permittee in any way related to its use of the airspace shall also be submitted to and subject to the prior written approval of the Department's Chief District Engineer in the Highway District responsible for the county where the airspace is located.
- 5. The airspace shall be properly maintained by the Permittee in good condition, both as to safety and appearance, and in a manner which shall cause no interference with any highway use.
- 6. The Permittee shall not perform any unlawful act and will be responsible for any resulting hazardous waste contamination without liability to the Department.
- 7. All construction, use, and maintenance of the airspace by the Permittee shall conform to all federal, state, local laws, ordinances, regulations, rules and orders, including but not limited to all Civil Rights and Equal Employment Opportunity laws.

Air Right by Permit Standard Language

- 8. The airspace shall not be used by the Permittee for the maintenance or storage of any flammable, toxic, explosive, or other materials constituting a hazard to the highway, highway users or the public at large or in such a manner that the use, enjoyment, safety or appearance of the abutting highway, is in anyway impaired by fumes, vapors, odors or other discharges.
- 9. Any roadway lighting or on premise signs or display devices to motorists in the airspace are subject to the approval and issuance of any required permit(s) by the Department.
- 10. If the proposed Air Rights usage is "at grade" or "beneath bridge", the proposed facility will not become a critical or integral part of the adjacent development in such a way that the success of the development is dependent on the Air Rights Permit.
- 11. No permanent structures or attachments, including but not limited to buildings, billboards, or other advertising signs or devices, except as may be authorized elsewhere in this Permit, shall be placed in the airspace by the Permittee without the prior written approval of the Department. Any approved structures or attachments shall be removed by the Permittee at its sole cost upon the termination of this Permit.
- 12. The Permittee shall protect the airspace and all property of the Department from damage and shall reimburse the Department for any damage resulting from or in any way related to the Permittee's use of the airspace. The Permittee shall not be obligated for ordinary highway maintenance or repair to the highway, unless necessitated by its use of the airspace.
- 13. In the event that the Permittee fails in its obligation to properly maintain the airspace, the permittee shall be financially responsible for any corrective action taken by the Department.
- 14. The Permittee shall indemnify and hold harmless the Department from any and all claims, causes of action, actions and demands of any kind or nature arising out of or in connection with the construction and maintenance of the facility using the airspace.
- 15. Department personnel and/or designees may at any time enter the airspace for any purpose they deem appropriate and necessary, including but not limited to monitoring for compliance with this Permit and inspection, maintenance or reconstruction of any highway and/or right-of-way.

- 16. Personnel, contractors and/or designees of any utility company or government owned utility may at any reasonable time enter the airspace for the purposes of construction, operation and maintenance of any new or existing utilities in the airspace for which there are utility easements or which have been permitted by the Department.
- 17. In the event that the Department, at its discretion, determines that it needs all or any part of the airspace for the maintenance, construction, improvement and/or reconstruction of any highway or right-of-way, or for any other public purpose, necessity or convenience, it shall, except in the case of an emergency when no notice shall be required, give the Permittee written advance notice of at least thirty (30) days, within which time the Permittee shall vacate the airspace or pertinent part thereof and shall at its sole cost restore the airspace to a condition and in the manner prescribed by the Department.
- 18. This Permit or any rights hereunder shall not be transferred, assigned, conveyed or in any other way alienated by the Permittee without the prior written approval of the Department. The Permittee shall provide to the Department a fully executed copy of any approved transfer, assignment, conveyance of other alienation within fifteen (15) days of the execution thereof. Notwithstanding any approved transfer, assignment, conveyance or other alienation, the Permittee shall not be released from any obligations under this Permit as to construction on or maintenance of the airspace unless such release is made in writing by the Department.
- 19. If the Permittee fails within a reasonable time to comply with any of the terms of this Permit and/or any of its obligations hereunder after written notice from the Department of noncompliance, this Permit may be terminated at the election of the Department. Forbearance by the Department of any violation of this Permit by the Permittee shall not operate as or be deemed a forbearance of any subsequent violation.
- 20. If the Permittee vacates, ceases to use, abandons, or is otherwise required under the terms hereof to vacate the airspace in its entirety, this Permit shall be terminated.
- 21. In the event of termination of this Permit, the Permittee shall not be entitled to or receive any relocation assistance benefits under any state or federal law, regulation or program.
- 22. In the event of termination of this Permit, the Permittee shall restore the airspace to a condition and in the manner prescribed by the Department, at the Permittee's sole cost.

23. This Permit and all documentation contained herein constitutes the entire agreement between the parties as to the air rights and shall not be modified except in writing signed by both parties.

Kentucky Transportation Cabinet Department of Highways:

Approved to form and legality:

(Name), (Title of Attorney)

(Name), (District XX, Chief District Engineer)

Permittee (Permittee's Name):

Approved to form and legality:

(Name), (Title of Attorney)

(Name), (Title – Permittee's Signature Authority)

This document prepared by:

(Name), (Title) (Address) (Phone)

09/21

Date

Date

Date

Date

Date

Ownership Disclosure Statement, TC 99-27

			TC 99-27
	KENTUCKY TRANSPORTATION CABINET	Г	Rev. 08/2018
	Department of Highways		Page 1 of 1
	PERMITS BRANCH		_
01	WNERSHIP DISCLOSURE STATEN	IENT	
	КҮТС К	EPT #:	
SECTION 1: LESSEE INFORMATION			
Sole Proprietor Partnership	Corporation 🔲 LLC 🗌 Business Trust	FEDER	AL ID #
owner is a corporation, business trust, interest in such entities to include silen Commonwealth of all persons involved	nip interest in this property leased from th or partnership, list all persons having five at or limited partners. The lessee furtherm l in any change of transfer of ownership of nee may result in termination of lease agre	percent (5%) or mo hore agrees to notify f five percent (5%) o	re ownership the r more to include
NAME	HOME ADDRESS	SSN	% OF OWNERSHIP
	r agreement listed heretofore and/or the		
	an officer or employee of any state agency		n, etc.?
Yes No (If yes, provide mor	e details. If more space is needed, attach	1	r
OWNER	FULL NAME OF RELATIVE & SSN	AGENCY, BOARD, OR COMMISSION	TITLE
SECTION 2: AUTHORIZED AGENT O			
NAME OF AUTHORIZED AGENT O		TITLE	
BUSINESS ADDRESS	PHONE (daytime)		
SECTION 3: SIGNATURE AUTHORIZ	ΔΤΙΟΝ	<u> </u>	
	s to be accurate the information submitte	d above.	
_			
AUTHORIZED AGENT OR	LESSEE	DATE	
State of	County of		
Subscribed and sworn to before me, a	notary public in and for the state and cou ,,		ne
NOTARY PUBLIC (signa	iture) MY CC	MMISSION EXPIRES	s (date)

PE-9013

(COUNTY NAME) (CITY NAME) (PROJECT DETAILS) (KYTC KEPT #)

LIGHTING MAINTENANCE AGREEMENT BETWEEN COMMONWEALTH OF KENTUCKY TRANSPORTATION CABINET DEPARTMENT OF HIGHWAYS AND (CITY NAME)

THIS AGREEMENT, entered into by and between the Commonwealth of Kentucky, Transportation Cabinet, Department of Highways, hereinafter referred to as the "**Department**", and the City of *(City Name and Address)*, hereinafter referred to as the "**City**".

WITNESSETH:

WHEREAS, roadway lighting within the limits of cities is not typically installed or maintained by the **Department**; and

WHEREAS, in certain cases the **Department** may elect to permit the **City** to install lighting within City limits on projects, regardless of warrants or need for such lighting, if funding is available and the **City** is willing to maintain the lighting and pay for associated utility costs; and

WHEREAS, in such cases, the **Department** will only permit lighting that utilizes standard materials that the Cabinet utilizes to install and maintain their own lighting systems; and

WHEREAS, the City has a design project underway at (*Project Details*) which shall hereinafter be referred to as the "**Project**"; and

WHEREAS, the **City** desires that lighting be installed at the intersection of (*Location Information*) as part of the **Project**, and the **Department** agrees that it is worthwhile to include lighting at these locations and is willing to approve an encroachment permit for the **Project**.

NOW, THEREFORE, in consideration of these premises and the mutual covenants contained herein, the parties hereby agree as follows:

- 1. The **City** shall install intersection lighting at (*Location Information*) as part of the **Project.**
- 2. The **City** will be responsible for all costs associated with design and installation of the lighting.
- 3. The **City** shall install lighting using standard lighting materials utilized by the **Department**.

PE-9013

(COUNTY NAME) (CITY NAME) (PROJECT DETAILS) (KYTC KEPT #)

- 4. The **City** will be responsible for the maintenance and utility costs associated with lighting installed as part of this Agreement throughout the life of the installation. Maintenance includes providing materials to prevent deterioration of any component, repair damage due to knock downs, and replacement of a component if one or more fail.
- 5. To the extent permitted by law, the **City** shall indemnify and hold harmless the **Department** and all of its officers, agents, and employees from all suits, actions, or claims of any character because of any injuries or damages received by any person, persons, or property resulting from the lighting installed through this Agreement.
- 6. The **Department** reserves the right to cancel this Agreement at any time deemed to be in the best interest of the **Department** by giving thirty (30) days written notice of such cancellation to the **City** and reserves the right to remove lighting at its discretion, including (but not limited to) situations where the **Department** feels lighting is not being properly maintained by the **City**.
- 7. Any work performed by the **City** within **Department** right-of-way shall be done under an approved encroachment permit. Furthermore, any work performed to install, repair, or revise lighting shall be coordinated through the **Department**.

(COUNTY NAME) (CITY NAME) (PROJECT DETAILS) (KYTC KEPT #)

IN WITNESS WHEREOF, the parties have caused these presents to be executed by their officers thereunto duly authorized.

Kentucky Transportation Cabinet Department of Highways:

Approved to form and legality:

(Name), (Title of Attorney)

(Name), (District XX, Chief District Engineer)

City of (City's Name):

Approved to form and legality:

(Name), (Title of Attorney)

(Name), (Title of City Representative)

This document prepared by:

(Name), (Title) (Address) (Phone)

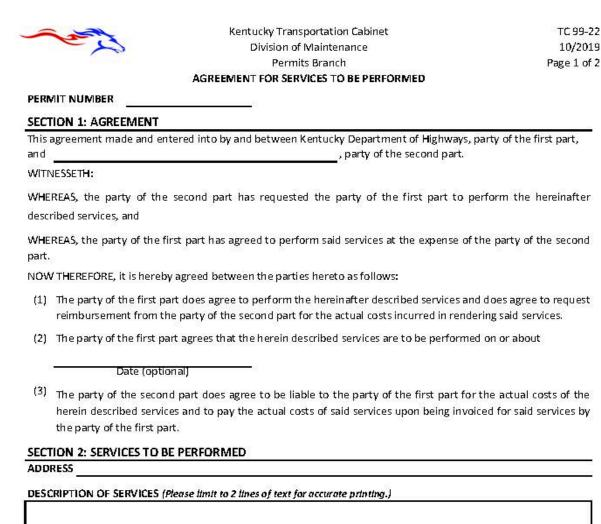
Date

Date

Date

Date

Date



CONTRACT COST	COST PER PURCHASE ORDER
LABOR COST	Note: Due to fluctuaction in costs, estimated amount is
EQUIPMENT RENTAL COST	subject to change.
TRAVEL COST	
	TOTAL
IN TESTIMONY WHEREOF, witness the duly	y authorized signatures of the parties hereto this
	- 1.4 UN
Day/Month/Year	

Party of the First Part

Title

Party of the Second Part

Title

Approved as to form and legality. KYTC Legal Services

SECTION 4: KYTC INFORMATION WTC EMPLOYEE OVERSEEING TASK PHONE NUMBER FAX NUMBER FAX NUMBER PPERSON(5) POSTING TASK ORDER CHARGES START DATE	~	1	5	AGRE	Division	ansportation 1 of Maintena rmits Branch ERVICES TO I	nce	ЛЕD	TC 99-22 10/2019 Page 2 of 2
COUNTY LOCATION OF TASK ORDER SECOND PARTY NAME					ward Pages 1	and 2 to the	Division of A		
SECOND PARTY ADDRESS (if Applicable) SECOND PARTY CONTACT PHONE SECTION 4: KYTC INFORMATION NYTC EMPLOYEE OVERSEEING TASK PHONE NUMBER FAX NUMBER					FORMATION		IN OF TASK	ORDER	
SECOND PARTY ADDRESS	SECOND I	PARTY I	NAME	-				전망 방법 방법 전 전 전 전 전 전 전 전 전 전 전 전 전 전 전 전 전	
SECTION 4: KYTC INFORMATION KYTC EMPLOYEE OVERSEEING TASK PHONE NUMBER FAX NUMBER FAX NUMBER FAX NUMBER PERSON(\$) POSTING TASK ORDER CHARGES START DATE START DATE SUBMITTED BY District Bookkeeper SECTION 5: FUNDING INFORMATION (<i>Please fill out as completely as possible.</i>) FUND DEPT UNIT LOCATION FUNCTION SUB- FUNCTION ACTIVITY OBJECT TASK ORDER ISSUED BY DATE Central Office Accounts Staff	SECOND I	PARTY A	ADDRESS				1403 8348	- 38	
KYTC EMPLOYEE OVERSEEING TASK PHONE NUMBER FAX NUMBER FAX NUMBER PERSON(5) POSTING TASK ORDER CHARGES START DATE START DATE START DATE District Bookkeeper SECTION 5: FUNDING INFORMATION (Please fill out as completely as possible.) FUND DEPT UNIT LOCATION FUNCTION SUB- FUNCTION ACTIVITY OBJECT TASK ORDER ISSUED BY	SECOND I	ΡΑΝΤΎ (ONTACT	۵ 					55 14 85
KYTC EMPLOYEE OVERSEEING TASK PHONE NUMBER FAX NUMBER FAX NUMBER FAX NUMBER PERSON(S) POSTING TASK ORDER CHARGES START DATE START DATE SUBMITTED BY District Bookkeeper SECTION 5: FUNDING INFORMATION (Please fill out as completely as possible.) FUND DEPT UNIT LOCATION FUNCTION SUB- FUNCTION ACTIVITY OBJECT TASK ORDER ISSUED BY	SECTION	4: KYT		RMATION					22
FAX NUMBER PERSON(S) POSTING TASK ORDER CHARGES START DATE START DATE SUBMITTED BY District Bookkeeper District Bookkeeper SECTION 5: FUNDING INFORMATION (Please fill out as completely as possible.)				-					
PERSON(S) POSTING TASK ORDER CHARGES	PHONE N	UMBER							
ORDER CHARGES	FAX NUM	BER							
SUBMITTED BY	1.1111.1111.101.001.00	999, S. M. 464		3					200 200
District Bookkeeper SECTION 5: FUNDING INFORMATION (Please fill out as completely as possible.) FUND DEPT UNIT LOCATION FUNCTION SUB- FUNCTION ACTIVITY OBJECT TASK ORDER 625 0 0 0 0 0 0 0 ISSUED BY	START DA	.TE		а. 2 .			ESTIMATE	D END DATE	
SECTION 5: FUNDING INFORMATION (Please fill out as completely as possible.) FUND DEPT UNIT LOCATION FUNCTION SUB- FUNCTION ACTIVITY OBJECT TASK ORDER 625 0 0 0 0 0 0 0 ISSUED BY	SUBMITT	ED BY						DATE	Î
FUND DEPT UNIT LOCATION FUNCTION SUB- FUNCTION ACTIVITY OBJECT TASK ORDER 625				District Bo	okkeeper				
FUND DEPT UNIT LOCATION FUNCTION ACTIVITY OBJECT TASK ORDER 625 625 0 0 0 0 0 0 ISSUED BY	SECTION	5: FUN	IDING II	NFORMATION	l (Please fill	out as comp	letely as p	ossible.)	
ISSUED BY DATE DATE	FUND	DEPT	UNIT	LOCATION	FUNCTION	100 No.	ΑCTIVITY	OBJECT	TASK ORDER
Central Office Accounts Staff		625							
	ISSUED B	۲ <u> </u>						DATE	1
PHONE: 502-564-7334 FAX: 502-564-56			Ce	ntral Office Ac	counts Staff				
	PHONE:	502-56	54-7334						FAX: 502-564-5621

KENTUCKY TRANSPORTATION CABINET Rev. 01/20 Department of Highways Page 1 o DIVISION OF MAINTENANCE – PERMITS BRANCH	
TRANSIT SHELTER SPECIFICATIONS AND CONDITIONS	
KTYC KEPT #	
The Permittee agrees to the following terms and conditions:	
 The permittee shall apply for and obtain a transit shelter encroachment permit. Transit shelters shall meet all terms of policy PE-1701 Transit Shelters of the Permits Manual. All costs associated with the construction, maintenance, and use of the transit shelter shall be the responsibility of the permittee. The transit shelter shall be located in a safe location, and off of Department right-of way whenever possible. Sight distance shall not be restricted by the location of the transit shelter, including potential sight distance restriction from vehicle queues during bus stops. Pedestrian safety shall not be impacted. The transit shelter shall be located at or near existing or potential vehicular pull-offs whenever possible. The construction, maintenance, and/or use of the transit shelter shall not interfere with the operation or maintenance of the roadway or sidewalk facilities. The construction, maintenance, and/or use of the transit shelter shall not impact drainage within Department right-of-way, unless an acceptable drainage plan is approved by the District. All costs associated with the construction and maintenance of the drainage modifications on Department right-of-way shall be the responsibility of the permittee. The shelter shall be maintained in a sightly manner. Landscaping shall be maintained and routine weed control shall be performed. The permittee shall remove or relocate the transit shelter to accommodate any portion of a construction project by the Department, including the location or any public utility. All costs associating with the removal or relocation shall be the responsibility of the permittee. The transit shelter shall not impact pedestrian movements. If the construction, maintenance, and/or operation of the transit shelter. The transit shelter shall not impact pedestrian facility shall be improved to meet ADA requirements with the presence of	
the discretion of the Chief District Engineer. 12. Lighting of the transit shelter shall not cause a distraction or impair the vision of traveling motorists.	
If the Department determines that the Permittee is not meeting the specifications and conditions of the approved transit shelter permit, then the Department may revoke the permit and remove the transit shelter. The Permittee will be responsible for the cost of removing the transit shelter and restoring the associated right-of-way.	

Alternative Clear Zone for Low Volume and Low Speed Roads

For facilities with both an ADT of less than 2000 vpd and speeds of less than 40 mph

BARRIER GUIDE

For Low Volume and Low Speed Roads

Publication No. FHWA-CFL/TD-05-009

November 2005

		(Continued	l) (U.S. Cu	stomary l	Jnits)		
DESIGN	DESIGN	FO	RESLOPE	S	B/	ACKSLOP	ES
SPEED	ADT	1V: 6H	1V: 5H	1V: 3H	1V: 3H	1V: 5H	1V: 6H
		or flatter	to			to	or flatter
			1V: 4H			1V: 4H	
20 mph	Under 750	2 - 6	3 – 7		2 - 6	2 - 6	3 - 7
	750 - 1500	3 - 7	5 - 8	**	2 - 6	2 - 6	3 - 7
	1500 - 6000	5 - 8	6 - 10		3 - 7	3 - 7	5 - 8
	over 6000	7 - 10	7 - 10		5 - 8	5 - 8	7 - 10
25 - 30	Under 750	3 - 7	5 – 8		2 - 6	2 - 6	3 - 7
mph	750 - 1500	5 - 8	6 - 10	**	3 - 7	3 - 7	5 - 8
	1500 - 6000	7 - 10	7 - 10		5 - 8	5 - 8	7 - 10
	over 6000	7 - 10	10 - 12		7 - 10	7 - 10	7 - 10
35 mph	Under 750	5 - 8	6 – 10		3 - 7	3 - 7	5 - 8
	750 - 1500	7 - 10	7 - 12	**	5 - 8	5 - 8	7 - 10
	1500 - 6000	10 - 12	12 - 14		7 - 10	7 - 10	10 - 12
	over 6000	12 - 14	14 - 16		10 - 12	10 - 12	12 - 14

* See the AASHTO Roadside Design Guide for design speeds 40 mph and higher.

** Foreslopes between 1V: 4H and 1V: 3H are traversable but non-recoverable. Since vehicles will not reduce speed or change direction on these slopes the needed clear zone is determined by the slopes above and below the non-recoverable slope and extended by the width of the nonrecoverable slope. See Chapter 3 of the RDG for more information on this procedure. Foreslopes steeper than 1V: 3H are considered hazards.

PE-9017

(PERMITTEE NAME) (KYTC KEPT NUMBER) (LOCATION INFORMATION)

LANDSCAPING AGREEMENT BETWEEN COMMONWEALTH OF KENTUCKY TRANSPORTATION CABINET DEPARTMENT OF HIGHWAYS AND (PERMITTEE NAME)

THIS AGREEMENT, entered into by and between the Commonwealth of Kentucky, Transportation Cabinet, Department of Highways, hereinafter referred to as the "**Department**", and *(Permittee Name and Address)*, hereinafter referred to as the "**Permittee**".

WITNESSETH:

WHEREAS, the **Department** owns certain right-of-way located in *(Location Information)*, and the **Permittee** has requested to install certain landscaping plots located in *(Location Information)*, and

WHEREAS, the **Permittee** shall assume all responsibility for the general maintenance of the landscaping plots located at *(Location Information)* on **Department** right-of-way; and

WHEREFORE, the **Department** consents to the **Permittee** taking responsibility for the general maintenance of the afore described landscaping plots located in **Department** right-of-way;

NOW THEREFORE, in consideration of the mutual covenants and agreements set forth below, the parties agree as follows:

- 1. The **Permittee** shall be responsible for the general maintenance, including but not limited to, watering, trimming, weed control, and any other services specified in the approved permit *(KYTC Kept Number)*, of the **Department**'s right-of-way subject to this agreement.
- 2. The **Permittee** shall not modify in any manner the **Department**'s right-of-way subject to this agreement without first seeking prior written approval from the **Department**.
- 3. The **Permittee** is to assume all responsibility and further agrees to indemnify and hold harmless the **Department** from any claim, action, or incident arising from the **Department** or nature of the general maintenance of the **Department**'s right-of-way subject to this agreement.
- 4. This Agreement may be cancelled by either of the parties hereto at any time upon written notice thereof. Upon cancellation, the landscaped areas which are subject of this Agreement are to be returned to their original condition or left in a condition acceptable to the **Department**, and the **Permittee** will be solely responsible for the cost of any restoration and remediation required.
- 5. The **Department** may modify the right-of-way subject to this agreement for purposes of public safety.

(PERMITTEE NAME) (KYTC KEPT NUMBER) (LOCATION INFORMATION)

IN WITNESS WHEREOF, the parties have caused these presents to be executed by their officers thereunto duly authorized.

Kentucky Transportation Cabinet Department of Highways:

Approved to form and legality:

(Name), (Title of Attorney)

(Name), (District XX, Chief District Engineer)

(Permittee):

Approved to form and legality:

(Name), (Title of Attorney)

(Name), (Title of Permittee's Representative)

This document prepared by:

(Name), (Title) (Address) (Phone) Date

Date

Date

Date

Date

09/21

	DIVISION OF	PORTATION CABINET MAINTENANCE ts Branch		TC 99-56 Rev. 06/2019 Page 1 of 2
APPLICATION FO	R RECYCLING PERI	MIT & SCREENING PI	LAN APPROV	AL
		KYTC KEPT #:		
SECTION 1: APPLICANT INFORMA				
NAME	BUSINESS NAME		BUSINESS P	HONE #
BUSINESS ADDRESS (street)	CITY		STATE	ZIP
EMAIL			CELL PHON	E #
SECTION 2: LOCATION INFORMAT	TION			
Please check one: State Highwa	y County	Road Cit	y Street	Private Road
ROAD NAME		COUNTY		
ROUTE # MILE P	DINT	LONGITUDE (X)	LATITUD	е (Y)
 If location is an automobile, vehicl (5) or more junked, wrecked, or n 		-		nbined total of five No
 If location is an automotive dealer it contain ten (10) or more junked 				
 If location is a material recycling e 	stablishment, describ	e materials:		
 Does the County or City have zoni If yes, is the location of the recycli 		_	Yes No	
 Is the recycling storage area prese Yes No If no, describe proposed screening (Attach screening plan drawing.) 		_	-	
SECTION 3: APPLICANT SIGNATUR	ES			
I certify that the above statements an		f my knowledge.		
API	PLICANT			DATE
Note: An automotive recycling dealer	r license is required by	law and available at the	address below	:
		e Commission		
		t, 3 rd Floor West		
		, KY 40622 /Pages/default.aspx		

- Contraction	DIVISION OF	PORTATION CABINET MAINTENANCE s Branch	TC 99-56 Rev. 06/2019 Page 2 of 2
APPLICATI	ON FOR RECYCLING PERM	AIT & SCREENING PLAN A	PPROVAL
DISTRICT ONE	DISTRICT TWO	DISTRICT THREE	DISTRICT FOUR
5501 Kentucky Dam Road Paducah, KY 42003 (270) 898-2431	1840 North Main Street Madisonville, KY 42431 (270) 824-7080	900 Morgantown Road Bowling Green, KY 42101 (270) 746-7898	634 East Dixie Highway Elizabethtown, KY 42701 (270) 766-5066
Ballard Calloway Carlisle Crittenden Fulton Graves Hickman Livingston Lyon McCracken	Caldwell Christian Daviess Hancock Henderson Hopkins McLean Muhlenberg Ohio Union	Allen Barren Butler Edmonson Logan Metcalfe Monroe Simpson Todd Warren	Breckinridge Grayson Green Hardin Hart LaRue Marion Meade Nelson Taylor
Marshall Trigg	Webster		Washington
DISTRICT FIVE 8310 Westport Road Louisville, KY 40242 (502) 210-5400 Bullitt Franklin Henry Jefferson Oldham Shelby Spencer Trimble	DISTRICT SIX 421 Buttermilk Pike Covington, KY 41017 (859) 341-2700 Boone Bracken Campbell Carroll Gallatin Grant Harrison Kenton Owen Pendleton Robertson	DISTRICT SEVEN 800 Newtown Court Lexington, KY 40511 (859) 246-2355 Anderson Bourbon Boyle Clark Fayette Garrard Jessamine Madison Mercer Montgomery Scott	DISTRICT EIGHT 1660 S. Highway 27 Somerset, KY. 42502 (606) 677-4017 Adair Casey Clinton Cumberland Lincoln McCreary Pulaski Rockcastle Russell Wayne
DISTRICT NINE	DISTRICT TEN	Woodford DISTRICT FLEVEN	DISTRICT TWELVE
DISTRICT NINE 822 Elizaville Avenue Flemingsburg, KY 41041 (606) 845-2551	DISTRICT TEN 473 Highway 15 South Jackson, KY 41339 (606) 666-8841	DISTRICT ELEVEN 603 Railroad Avenue Manchester, KY 40962 (606) 598-2145	DISTRICT TWELVE 109 Lorraine Street Pikeville, KY 41501 (606) 433-7791
Bath Boyd Carter Elliott Fleming Greenup Lewis Mason Nicholas Rowan	Breathitt Estill Lee Magoffin Morgan Owsley Perry Powell Wolfe	Bell Clay Harlan Jackson Knox Laurel Leslie Whitley	Floyd Johnson Knott Lawrence Letcher Martin Pike

Department of Highways	C 99-57 07/2018 je 1 of 1
PERMIT FOR AUTOMOBILE, VEHICLE, MACHINERY, OR MATERIAL RECYCLING YARD	
Pursuant to KRS 177.905 to 177.950	
KYTC KEPT #:	
Permittee:	
Address:	
Expiration Date: (Unless Revoked)	
The holder is authorized to operate a recycling yard as defined by KRS 177.905 at the address and location named above. The holder promises to comply with KRS 177.905 to 199.950 and with regulations therewith. The Cabinet and permitties agree that the issuance and continuance of said permit is in consideration of the required fee, receipt of which is hereby acknowledged. This permit is renewable before July 1 of even numbered years. It is transferable upon notice and approval by the Secretary, but relates only to the identical premises for which issued. If revoked for noncompliance, the fee charged is not refundable. CONDITIONS OF APPROVAL 1. The holder of this permit is subject to all the provisions of KRS 177.905 to 177.950 and with existing regulations or regulations which may be adopted hereafter. 2. This permit may be revoked for noncompliance with its terms, the terms of KRS 177.905 to 177.050 or to terms of the regulations now in effect or any regulations that may be adopted hereafter. 3. In any case of revocation of this permit, the holder hereof will be granted a hearing upon request to determine whether or not the permit should be restored. Any such hearing shall be in accordance with the rules and regulations adopted by the Cabinet for the conduct of such hearing. 4. Make checks payable to Treasurer, Commonwealth of Kentucky. This permit has been: APPROVED DENIED SIGNATURE TITLE DATE	e he
LOCATION	
Description County - Route Latitude Longitude	-

ACCESS CONTROL FENCE REMOVAL / REPLACEMENT AGREEMENT

KYTC KEPT #:_____

This Agreement, entered into by and between the Commonwealth of Kentucky, Transportation Cabinet, Department of Highways, hereinafter referred to as the "**Department**", and *(Permittee Name and Address)*, hereinafter referred to as the "**Permittee**". The parties are owners of adjoining parcels of real property located in the County of ______, Kentucky, being fully described as exhibit "A" attached hereto, which includes a legal deed description and a survey plat by a licensed land surveyor.

In consideration of the mutual covenants and agreements set forth below, the parties agree as follows:

- Prior to the proposed removal of existing fencing on behalf of the Permittee, the Permittee agrees to hire ______, PLS #______, a licensed land surveyor, to perform and verify pertinent boundary line survey points, as well as install all required right-of-way monuments regardless of whether or not a new fence is proposed to be installed. A plat, drawing, or graphic created by a licensed land surveyor shall be provided to the Department that accurately represents all monuments established or verified with the associated right-of-way boundary and that clearly shows the location of all fencing remove and replaced.
- 2. The existing fence shall be removed and transported by the Permittee to the designated local **Department** maintenance storage facility for future reuse by the **Department**. If not, the **Department** shall be reimbursed for the fair market value of the fence removed from the site unless the **Department** agreed prior to removal that the fence is unsuitable for future **Department** use. Any existing fencing that is not returned to the Department shall be removed from **Department** right-of-way and disposed of properly.
- 3. The replacement fence shall be a height of at least 48 inches and proposed replacement fencing material shall be approved by appropriate **Department** personnel prior to installation.
- 4. **Permittee** shall erect the replacement fence along the described right-of-way boundary line situated a minimum of one foot and a maximum of two feet outside of, or beyond the described right-of-way boundary line.
- 5. The existing access fence will be removed and, if applicable, the proposed replacement fence will be installed along the described boundary line for a distance of ______feet more or less.

- 6. The control of access shall in no way be altered and/or diminished as a result of the removal or replacement of the fence.
- 7. Any access control fencing removed from fully controlled access roadways shall be replaced with acceptable alternative fencing.
- 8. No gates will be permitted or allowed on fully controlled access roadways.
- 9. **Perpetual** maintenance of approved replacement fencing shall be the sole responsibility of the Permittee, its successors and assigns. All work on the fence shall be performed by access from private property. Access from the roadway will not be allowed.
- 10. The **Permittee** shall perpetually maintain the fence to a **Department** approved level of functionality and/or state of repair.
- 11. This agreement, and the rights and duties hereunder, shall bind and inure to the benefit of the parties, their successors, and assigns.

The undersigned Permittee(s), being duly authorized representative(s) or owner(s) do hereby agree to all terms and conditions stated herein.

The parties have caused these presents to be executed by their officers thereunto duly authorized.

Kentucky Transportation Cabinet, Department of Highways:

(Name), (District XX, Chief District Engineer)

Date

<u>(Permittee):</u>

(Name), (Title of Permittee's Representative)

Date

- Contraction		NSPORTATION CABINET ent of Highways	TC 99-221 Rev. 07/2021
\sim		ENANCE - PERMITS BRANCH	Page 1 of 1
АР	PLICATION FOR STA	ATIC ADVERTISING DEVICE	
PURSUAN	IT TO KRS 177.830 TO 177	7.890, KRS 177.576, and 603 KAR 1	10:040
		KYTC KEPT #:	
SECTION 1: APPLICANT INFOR	RMATION		
NAME OF APPLICANT		CONTACT NAME	
ADDRESS		СІТҮ	STATE ZIP
EMAIL ADDRESS		PHONE (office)	PHONE (mobile)
SECTION 2: DEVICE INFORMA	TION		
COUNTY		ROUTE	MILE POINT
LATITUDE (DD)	LONGITUDE (DD)	MAX SQ FT PER FACING	I
# OF POLES	# OF FACES	DEVICE FACING CONFIGUR	ATION
SECTION 3: DEVICE REQUIREN	MENTS	I	
 i. The Departme ii. The edge of th b. Local permit or a le c. Drawing of the pro d. Drawing showing th e. Copy of the lease a f. Documentation that g. Required applicable 2. The latitude and longitud from the "KYTC Protecte for general location purpupon the Kentucky Trans 	the traveled way (measure etter from the local govern posed sign showing sign f he location of the require greement with the prope at verifies required busine e fee de provided on this form, ad Areas for Outdoor Adve poses only. The permittee sportation Cabinet's right	d from the nearest portion of the ord ed from the nearest portion of the ord ning agency stating no permit requirances, size, and directional orientat ed businesses, industrial/commerci- erty owner ess, industrial/commercial area, an [Decimal Degrees (DD,GRS 1980,N ertising" map (<u>https://maps.kytc.ky</u> shall ensure that the permitted de	device) uired tion ial area, and municipal lines id municipal lines (AD83)], shall be obtained <u>y.gov/PAFOA/</u>). This point is
SECTION 4: SIGNATURE AUTH			· · · · · · · · · · · · · · · · · · ·
application and all related docu applicable regulations and statu application is certified to be con become a permit without KYTC f	uments making up the ap utes as to and in effect of rrect to the best knowled form TC 99-225 signed an ncellation date shall be 60	and agree to be bound by the requ oproved permit, by the Departmer on the date of issuance of the pe dge and belief of the undersigned ad present. This application shall b D days from the date the applicant	nt's permits manual, and all ermit. This information and d. This application does not ecome void if not approved submits the application.
SIGNATI	URE	DAT	·

	-	KENTU	ICKY TRA	NSPOR	TATION CA	BINET				TC 99-222
6			-		Highways				К	ev. 10/2021 Page 1 of 2
		DIVISION O	F MAINT	ENANG	CE - PERMIT	'S BRANC	H			8
	API	PLICATION FO	R ELECT	RON		RTISING	DEVI	CE		
	PURSU	ANT TO KRS 177.8	30 TO 17	7.890,	KRS 177.57	6, and 60	3 KAR 1	l0:040		
						КҮТС	C KEPT #	t:		
SECTION 1:	APPLICANT INF	ORMATION								
NAME OF AP	PLICANT				CONTACT	NAME				
ADDRESS					СІТҮ				STATE	ZIP
EMAIL ADDR	ESS				PHONE (of	fice)		PHONE	(mobile)
SECTION 2:	DEVICE INFORM									
COUNTY				ROUTE				MILE P	OINT	
LATITUDE (D	D) LC	ONGITUDE (DD)		DEVIC	E FACING C	ONFIGUR	ATION			
# OF POLES	#	OF FACES		MAX S	Q FT PER F	ACING	LOCATI			rea T no
SECTION 3:	DEVICE REQUIR								L	
		for all devices whe	re applic	able:						
a.	Location of the a	dvertising device ir	n relation	n to:						
		tment right of way								
	-	of the traveled way				-				
		letter from the loc	-							
		roposed sign show								isingl lines
		the location of the eement with the p			iesses, Indu	strial/cor	nmercia	ai area, a	na mun	icipal lines
	••• -	hat verifies require			ustrial/com	mercial a	rea. and	l munici	pal lines	
		turer's certification					rea, and		parmee	
Ŭ Ŭ	Identification of d	devices used for ex	change o	redits						
i.	Required applical	ole fee								
Required	Exchange Credits							Official Us	e Only	
	KEPT #	Credited Device (Yes or No)	Latitud	e	Longitude	Cu	rrent Sta	atus		oproved s application
1		🗌 Yes 🗌 No								
2		🗌 Yes 🗌 No								
3		Yes No								
4		Yes No								
5		Yes No								
6 (if required)		Yes No								
from for g	the "KYTC Protection p	tude provided on t cted Areas for Out urposes only. The J ansportation Cabir	door Adv permittee	ertising e shall (g" map (<u>htt</u> ensure that	ps://map	s.kytc.k	y.gov/PA	FOA/).	This point is

KENTUCKY TRANSPOR	TATION CABINET	TC 99-222
Department of		Rev. 10/2021
DIVISION OF MAINTENANO	CE - PERMITS BRANCH	Page 2 of 2
APPLICATION FOR ELECTRON	IC ADVERTISING DEVICE	
SECTION 4: SIGNATURE AUTHORIZATION		
Permittee, its successors and assigns, shall comply with and ag	ree to be bound by the requirements	s and terms of this
application and all related documents making up the approve		
applicable regulations and statutes as to and in effect on the		
application is certified to be correct to the best knowledge ar		
become a permit without KYTC form TC 99-225 signed and pre- by the cancellation date. The cancellation date shall be 60 days		
by the cancellation date. The cancellation date shall be ob days	from the date the applicant submits t	
NAME (print)	TITLE	
	IIILE	
SIGNATURE	DATE	

- mart	DIVISION OF	PORTATION CABINET MAINTENANCE RMITS			Rev	FC 99-223 . 10/2021 age 1 of 1
ADVE	RTISING DEVICE ANNUA	AL PERMIT RENE	WAL RE	QUEST		
DATE:						
SECTION 1: PERMITTEE IN	FORMATION	_				
PERMITTEE		CONTACT NAME				
MAILING ADDRESS		СІТҮ			ZIP	
EMAIL ADDRESS		PHONE NUMBER(S)			
		Office:		Mobile	:	
SECTION 2: PERMIT INFOR KEPT #	ADVERTISING DEVICE TYPE	STATUS		EXPIRATIO		
κ ε γι <i>π</i>		STATUS				
DISTRICT	COUNTY	LATITUDE		LONGITUE	DE	
SECTION 3: DEVICE INFOR	MATION	1		1		
Please confirm the following	for this device:					
The device continues to operate 1. compliant with the original perr	as permitted and is maintained in ac nit requirements/authorizations?	ccordance with 603 KAR 1	0:040 and/o	r remains	Yes	No*
2. For a static device, is lighting co	mpliant with 603 KAR 10:040, Sectior	n 2(10)?			Yes	No*
	ng and messaging compliant with 60				🗌 Yes	🗌 No*
For a nonconforming device, ha 4. subjected to routine maintenan	s the device remained unaltered with ce as established in 603 KAR 10:040,	nout change to location or Section 4(4)?	configuratio	on and only	Yes	□ No*
Has KYTC Department of Highwa 5. established in 603 KAR 10:040 S	ays been notified of all work perform ection 6(16)?	ed resulting in substantial	change to t	he device as	🗌 Yes	No*
, , , , ,	, please attach a written explanation	n and include any additio	nal informat	tion that may	help to un	derstand
the non-compliance situation. Each year, electronically submit	this documentation between the	e renewal period of Nov	/ember 1 a	nd Decembe	er 31.	
Every 2 years, additionally subn structure and all appurtenances	nit current-year dated photograp associated with the device.	hs of the front and back	c of each fa	cing, includi	ng the sup	porting
Check here []] if photographs current state of the device.	of the device provided within the	e last 2 years continue t	o accuratel	ly and comp	letely repr	esent the
SECTION 4: SIGNATURE A	UTHORIZATION					
with and currently meets all ap submitted and certified on this	e for the above permittee, I certi plicable advertising device statu form is found to be materially fa uant to 603 KAR 10:040 and KRS	tes and regulations. I f alse or misleading, the	further und	lerstand tha	t if the inf	ormation
NAME (Print.)		SIGNATURE			DATE	

- Company	Department	ORTATION CABINET			TC 99-224 Rev. 10/2021 Page 1 of 1
	ISION OF MAINTENA			RANSF	-
SECTION 1: TRANSFEROR INFORMA					
NAME		CONTACT PERSON			
ADDRESS		СІТҮ		STATE	20
ADDRESS		CITY	Ĩ		LIF
EMAIL	PHONE (office)		PHONE (mol	bile)	
SECTION 2: TRANSFEREE INFORMAT	ΓΙΟΝ				
NAME		CONTACT PERSON			
ADDRESS		СІТҮ		STATE	ZIP
EMAIL	PHONE (office)		PHONE (mol	bile)	
SECTION 3: DEVICE INFORMATION					
KEPT PERMIT #		DISTRICT	cou	NTY	
ROUTE	MILE POINT	LATITUDE (DD)	LON	GITUDE	(DD)
The latitude and longitude provided on the "KYTC Protected Areas for Outdoor					obtained from
SECTION 4: CERTIFICATION OF REPR					
The above information is certified to be The transferee acknowledges that all ap		-		-	
TRANSFEROR NAME (p	print)		TITLE		_
TRANSFEROR SIGNAT	URE		DATE		
TRANSFEREE NAME (p	rint)		TITLE		
TRANSFEREE SIGNATU	JRE		DATE		
	FOR OFFICIA	L USE ONLY			
KYTC APPROVER SIGNATURE		TITLE		DAT	E
KYTC APPROVED STATUS			ADVERTISIN		E
		Legal			
		Illegal	2		
				CREDIT	
			ransferred		other
			unsieneu		Joner

	Kentucky Transportation Cabine Department of Highways Division of Maintenance Permits Branch	et	TC 99-22: 07/202 Page 1 of
	ADVERTISING DEVICE PERMIT		
PURSUAN	NT TO KRS 177.830 TO 177.890, KRS 177.576 a	nd 603 KAR 10:040	
KEPT #:			
Permittee:			
Device Type:			
Erection Completed Date:	d By		
The TC 99-225, including the a drawings, make up the permit	application TC 99-221 or TC 99-222 and all related t.	d and accompanying	documents and
This permit is transferable up device and location for which	on approval by the Kentucky Transportation Cabi issued.	net, but only for the	identical advertising
The permittee shall ensure the right-of-way.	at the permitted device does not encroach upon	the Kentucky Transp	ortation Cabinet's
Violations for non-compliance			
revocation of this permit.	e with advertising device laws or regulations at th	is location are adequ	ate grounds for
	_	is location are adequ	ate grounds for
revocation of this permit. This permit ha	is been: APPROVED		
revocation of this permit.	_		ate grounds for
revocation of this permit. This permit ha	is been: APPROVED		
revocation of this permit. This permit ha	s been: APPROVED		
revocation of this permit. This permit ha SIGNATURE	IS been: APPROVED		ATE
revocation of this permit. This permit ha SIGNATURE	IS been: APPROVED		ATE
revocation of this permit. This permit ha SIGNATURE	IS been: APPROVED		ATE
revocation of this permit. This permit ha SIGNATURE	IS been: APPROVED		ATE
revocation of this permit. This permit ha SIGNATURE	IS been: APPROVED		ATE



Know what's below. Call before you dig

To Submit a Locate Request 24 Hours a Day, Seven Days a Week: Call 811 or 800-752-6007