
# PORT PROFILES



## TABLE OF CONTENTS

#### PORT PROFILES

Eddyville Riverport & Industrial Development Authority	3
Greenup-Boyd County Riverport Authority	5
Henderson County Riverport Authority	7
Hickman-Fulton County Riverport Authority	9
Louisville Riverport Authority	11
Maysville-Mason County Riverport Authority	13
Meade County Riverport Authority	15
Northern Kentucky Port Authority	17
Owensboro Riverport Authority	19
Paducah-McCracken County Riverport Authority	21
Western Kentucky Regional Riverport Authority	23

### EDDYVILLE RIVERPORT & INDUSTRIAL DEVELOPMENT AUTHORITY

978 Old Railroad Road Eddyville, KY 42038 270-388-9671 www.eddyvilleriverport.com

#### **KEY FEATURES:**

- Placid water environment with proximity to the Ohio River and Tennessee – Tombigbee Waterway
- Located within an established agricultural footprint supporting inbound grains and outbound fertilizers
- Only operating public riverport on the Cumberland River/ Lake Barkley
- Terminal operations area offers 2,700 ft of linear water frontage
- 5 port operations acres; 20 tenant acres; 202 acres available
- 122 additional acres in the Eddyville Industrial Park served by the P&L short line railroad, ~ 5 miles from the port
- Annual cargo movement by water: \$7 billion, 56 million tons (region total)



WATERWAY: Cumberland River mile 43 in Lyon County on the Cumberland River/Lake Barkley



RAILROAD: 20-acre industrial park served by P&L short-line railroad with direct interchange with four Class I railroads



**ROADWAY:** Located two miles from US 62, adjacent to I-24, within one mile of I-69



AVIATION: Princeton-Caldwell County Airport, 14 miles; Kentucky Dam Village Airport, 16 miles



#### **KEY FEATURES:**

1) Primary Dock 2) Crane 3) Fertilizer Operations Facility4) Grain Handling Facilities

5) Truck Scale 6) Barge Repair Facility 7) Fish Processing Facility8) Boat Storage and Repair Facility

#### 9) Riverport Office

- ) Additional Mooring
- Conveyor Belt 100822



#### PORT FACILITY INFRASTRUCTURE

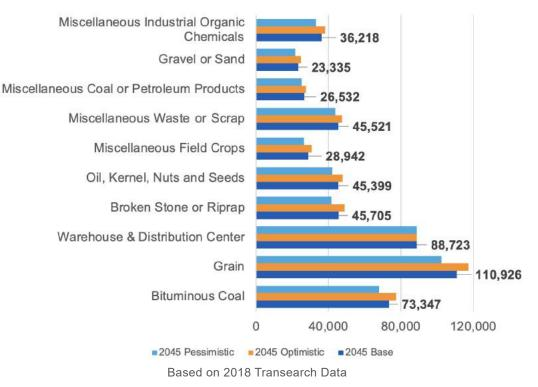
**Port Tenants:** Agri Chem, Hu-B, Ky Fish Center, Gavilon, Paducah Barge, and Rottering Marine

Industrial Park Tenants: DHL, BGB Trucking, Inc.

#### Storage and Warehouse:

The grain facility can store about 70,000 bushels and contains a truck scale, two truck dump pits, and two conveyor systems. An adjacent hardstand area is used for seasonal corn storage, averaging 630,000 bushels.

**Regional Workforce:** The largest industries are public administration (146 people), accommodation and food services (143 people), and retail trade (135 people) for a total of 885 employees. The highest paying industries are construction (\$71,458), manufacturing (\$54,750), and transportation, warehousing, and utilities (\$43,375). *Source: datausa.io* 





# GREENUP-BOYD COUNTY RIVERPORT AUTHORITY

2800 Louisa Street, PO Box 423 Catlettsburg, KY 41144 606-473-6440 www.kentuckyriverports.com/ kentucky riverports/ greenup-boyd\_county/

#### **KEY FEATURES:**

- · 29 acres; 14 developed; 15 available
- 1,120 ft of linear river frontage
- Intermodal connectivity to Columbus, Ohio via CSX and US23

· East Park, an existing developed industrial park, is located is located 14 miles away at KY-67 and I-64 allowing for multi-modal options to support future industrial needs and development



WATERWAY: Ohio River mile 332



RAILROAD: CSX Class I railroad; near the Norfolk Southern Railroad Class I railroad



**ROADWAY:** One mile from US-23 and connecting to KY-67 with access to I-64

**AVIATION:** Two miles east of Ashland Regional Airport



#### **KEY FEATURES:**

1) Primary Dock 2) Crane

#### 3) Warehouses

4) Industrial Minerals Processing 5) Molten Metal Manufacturing

#### 6) Concrete Supplier

7) Shipping Container Manufacturing

8) Modular Security System

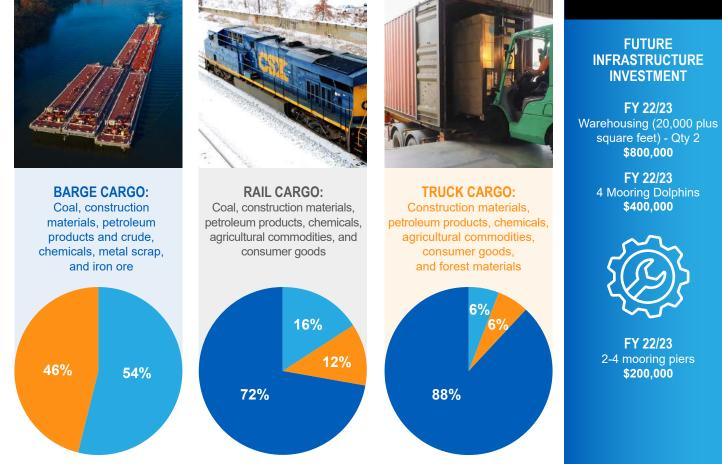
9) Industrial Cleaning Service

10) Foam and Textile Manufacturing

11) Wastewater Treatment Plant

13) Salt Dome

III) Rail



#### PORT FACILITY INFRASTRUCTURE

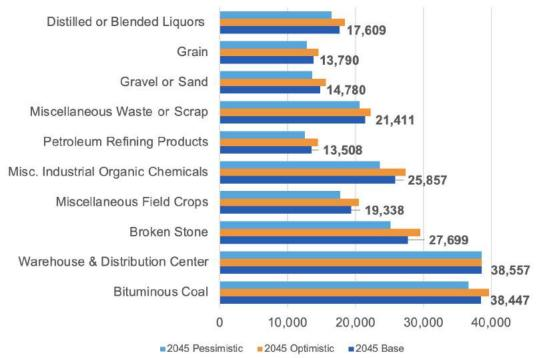
#### **Existing Buildings and**

**Equipment:** One terminal; one berth; one stationary steel ramp; one general cargo/commodity handling dock with two steel dolphins for barge tie-off; one work barge with an excavator type crane that ties to the dolphins; one 25,000 sq ft storage warehouse

**Tenants:** Vesuvias USA, Great Lakes Minerals, General Concrete, Appalachian Fuels

**Regional Workforce:** Wurtland employs 435 people with the largest industries being in health care and social assistance (88 people), construction (70 people), and manufacturing (45 people). The highest paying industries are transportation and warehousing (\$50,481), transportation, warehousing and utilities (\$50,288), and professional, scientific, and management, and administrative and waste management services (\$46,250). *Source: datausa.io* 

#### Top Regional Commodities: Forecast Scenarios (Tons)





### HENDERSON COUNTY RIVERPORT AUTHORITY

6200 Riverport Road Henderson, KY 42420 270-826-1636 www.HendersonPort.com

#### **KEY FEATURES:**

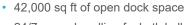
- Annual freight movement: \$8.3 billion, 47 million tons (region total)
- · 236 acres; 93.5 available for development
- · Additional 185 acres available for future industrial development



WATERWAY: Ohio River mile 808; J.T. Myers Pool



**RAILROAD:** 12,800 ft of Class I rail, 4 spurs, CSX Railroad



• 4,000 ft of linear river frontage

- 24/7 cargo handling for both bulk and packed products
- Foreign trade zone

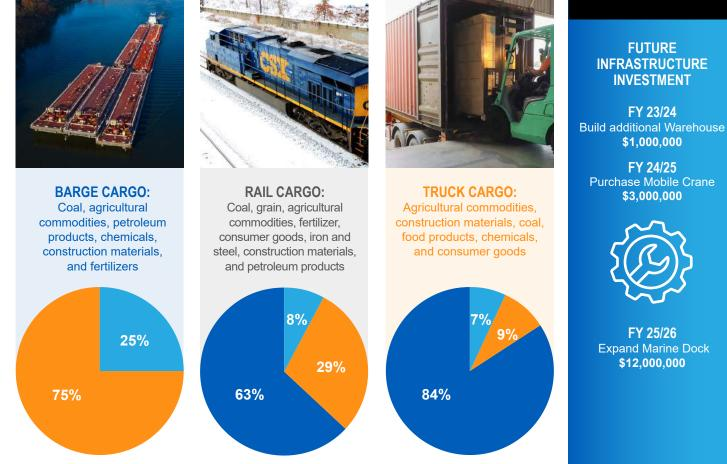


ROADWAY: KY 136 and KY 425 connect to I-69

AVIATION: Henderson City/County Airport one mile west of the riverport; 5,500 ft paved runway



030122



#### PORT FACILITY INFRASTRUCTURE

Waterside: One terminal; four docks (two with conveyor belts); switching and fleeting services available around the clock

**Equipment:** 125-ton electrical pedestal crane for loading barge, truck, or rail; 10 forklifts; three loaders; loading capacity of 800 tons per hour through system with truck scales

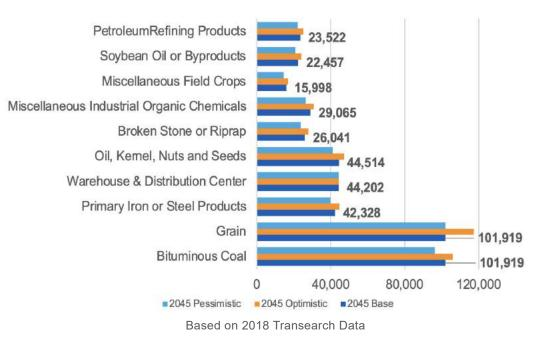
#### Storage and Warehouse:

Three 135-foot fertilizer domes with liquid or dry storage capabilities of up to 33,000 tons; four warehouses with a total of 60,000 sq ft

#### Laydown Space: Five acres

Long-Term Tenants: Eastern Alloys, Hydro Aluminum, Security Seeds

**Regional Workforce:** The most common occupations in Henderson County are production (2,430), office and administrative support (2,270), and sales (1,828). *Source: datausa.io* 





# HICKMAN-FULTON COUNTY RIVERPORT AUTHORITY

625 Catlett Street, PO Box 6 Hickman, KY 42050 270-236-2563 www.hickmanriverport.com

#### **KEY FEATURES:**

- Only Kentucky riverport operating on the Mississippi River
- Located on 10 acres of land •
- Multi-purpose general cargo dock
- American 9720 pedestal crane with 125-ton capacity (bulk)
- · Fleet of forklifts, front end loaders, trucks, and trailers
- · Primary business: fertilizer, pet coke, grain, steel wire rod, steel shapes, general cargo
- 1,400 ft linear river frontage



WATERWAY: Mississippi River mile 922; Elvis J. Stahr Harbor



RAILROAD: Class I and Class II rail with the TennKenn Railroad Company short line railroad connecting to the CN Class I railroad



ADWAY: KY 94, with access routes via KY 125, KY 166, and KY 309 and ferry service

**AVIATION:** Fulton Airport is located approximately 19 miles SE of the riverport

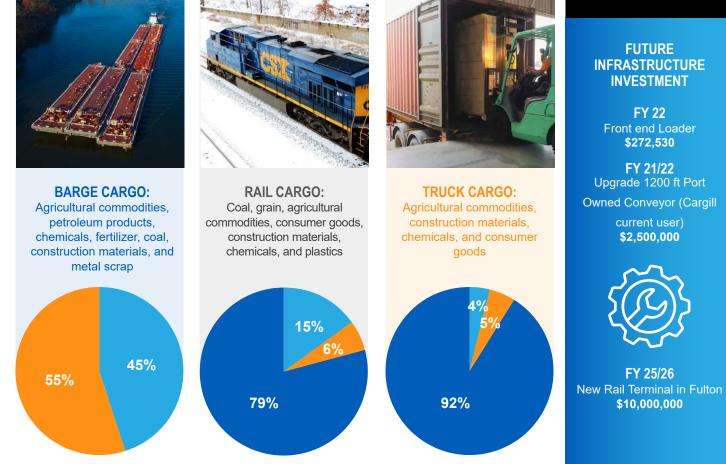


1) Primary Dock • Crane 2) Grain Elevators

3) Food Products Supplier 4) Truck Scale 5) Port Office & Storage Building 7) Aggregate Terminal

8) Ferry

9) Boat Repair Dock 10) Grain Elevator -) Conveyor Belt



#### PORT FACILITY INFRASTRUCTURE

#### **Existing Buildings and**

**Equipment:** Cargo dock with 22-ft-wide approach bridge; 3,000 sq ft staging area; and stationary conveyor system to transport granular coke from barge to warehouse, with eventual loading to truck.

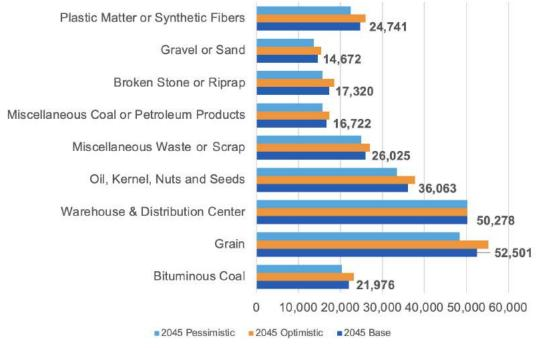
#### Tenants:

Cargill Corp

#### **Regional Workforce:**

Hickman-Fulton County has a population of 2,320 with 698 employees and the median household income is \$27,772. *Source: datausa.io* 

#### Top Regional Commodities: Forecast Scenarios (Tons)





## LOUISVILLE RIVERPORT AUTHORITY

6900 Riverport Drive, Suite A Louisville, KY 40258 502-935-6024 www.LouisvilleRiverportAuthority.com

#### **KEY FEATURES:**

- Riverport Annual freight movement: 200,000 tons waterborne
- 1.5 miles of river frontage; 300 acres of general cargo dock
- · Foreign Trade Zone #29 encompasses entire port and industrial park
- · 2,000 acres; 1,500 sold
- Laydown space for bulk and break bulk on either side of levy
- · UPS World Port operation (global hub) 13 miles via I-264 East



WATERWAY: Ohio River mile 618; McAlpine Pool



RAILROAD: 13 miles of rail on property, connecting to CSX, NS, and regional railroad PAL



**ROADWAY:** The nearest interstate facility is I-264, providing direct access to both I-64 and I-65



**AVIATION:** UPS Worldport hub carries \$41B in packaged goods, electronics, transportation and medical equipment, and textiles



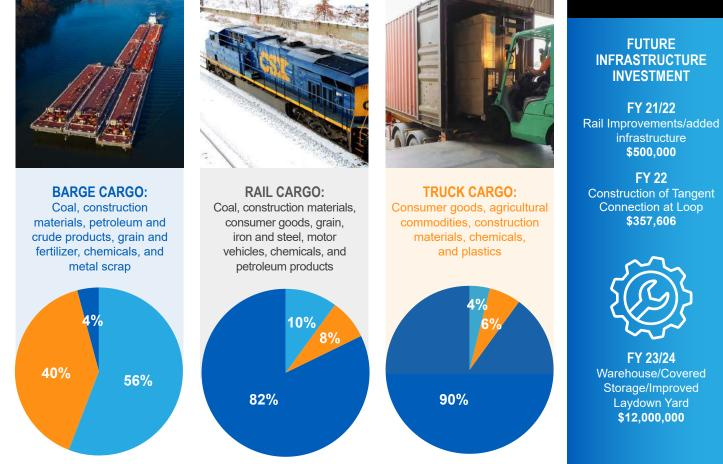
1) Primary Dock O Crane — ) Conveyor Belt 2) Fire Station

יייי) Rail

•) Mooring Cells

production facilities, as well as manufacturing, logistics, services, technology, and fulfillment companies.

030122



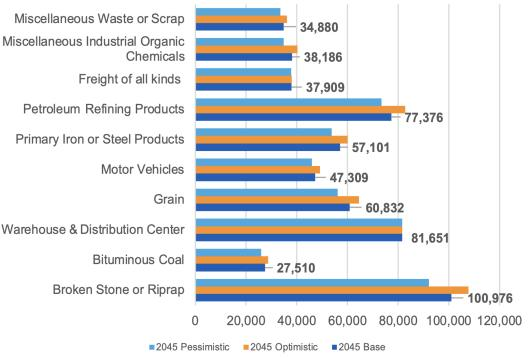
#### PORT FACILITY INFRASTRUCTURE

**Facilities:** One waterside bulk commodity transfer terminal; fleeting area for up to 60 barges; general cargo dock

**Equipment:** One 30-ton overhead crane for barge-to-truck and off-loading capabilities that is capable of handling 2,000 tons an hour; one locomotive; one loader

**Regional Workforce:** A large portion of the workforce is in trade, and transportation and utilities (152.7K) and manufacturing (81.8K). The 2020 unemployment rate was 5 percent. *Source: Bureau of Labor Statistics, Feb. 2021* 

#### Top Regional Commodities: Forecast Scenarios (Tons)





## MAYSVILLE-MASON COUNTY RIVERPORT AUTHORITY

Riverport in Development 219 Stanley Reed Court Street Maysville, KY 41056 606-654-2510 www.cityofmaysville.com/ industrial-development

#### **KEY FEATURES:**

- Recommended site: Charleston Bottom area, just north of the US 68 William Harsha Ohio River bridge
- · Easy rail and highway access with two bridges
- 140 acres to accommodate a 150-car rail track turnaround
- Facilities would be located on a high flood plain with low flood water impacts
- · Deep waterway bank access for mooring opportunities

#### **REGIONAL COMMODITY GROWTH FORECAST:**

- 1) Broken stone/riprap
- 2) Mixed consumer products
- 3) Grain
- 4) Iron or steel products
- 5) Industrial chemicals
- 6) Waste and scrap



WATERWAY: Ohio River mile 406-413 Meldahl Pool



RAILROAD: Class I – CSX and Class III – Transkentucky Transportation coal line

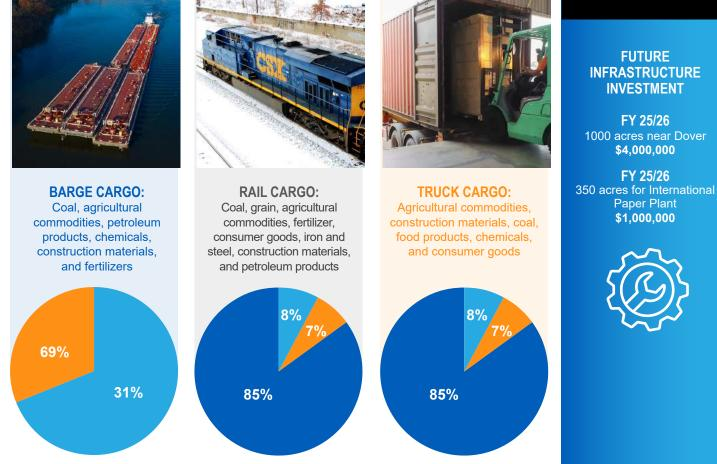


ROADWAY: North of US 68 and near US 62 with connections to I-75 and I-64



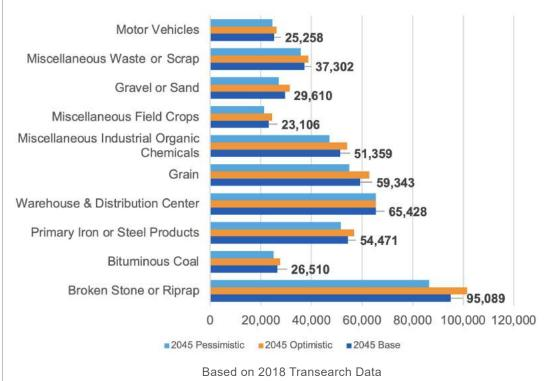
AVIATION: Fleming-Mason Airport is 10 miles south





#### PORT FACILITY INFRASTRUCTURE

**Regional Workforce:** As of 2019, the population of Maysville was 8,782 with 3,274 people employed. The median household income is \$35,102.





Riverport in Development 79 Broadway, PO Box 489 Brandenburg, KY 40108 270-422-5627 www.mcbedky.org

## MEADE COUNTY RIVERPORT AUTHORITY

#### **KEY FEATURES:**

- Consolidated Grain and Barge's facility handled about 12 million bushels per season, generating \$60 million annual economic impact in surrounding communities
- · Industries served: grain, wheat, corn, soybeans
- Supporting regional agricultural markets
- The nearest alternative ports are in Owensboro, KY, and in Clark County, IN
- · Nucor bought facility from Consolidated Grain and Barge

#### **REGIONAL COMMODITY GROWTH FORECAST:**

- 1) Broken stone/riprap
- 2) Mixed consumer products
- 3) Petroleum products
- 4) Grain
- 5) Motor vehicles
- 6) Iron or steel products



WATERWAY: Ohio River mile 646; Cannelton pool



RAILROAD: Potential re-connection to the nearby CSX Class I railroad



ROADWAY: KY 313 provides a direct route to I-65 south and I-64 north



AVIATION: Louisville International is 29 miles away



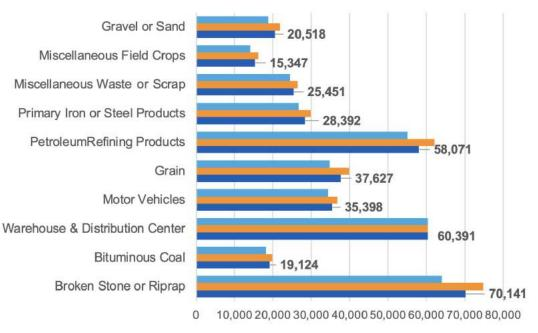


#### PORT FACILITY INFRASTRUCTURE

**Tenants:** Nucor Steel is currently building a 1.5M sq ft facility at the former Consolidated Grain and Barge port site that is planned to open in 2022. The facility has 30 employees on site as of Sept. 30, 2020.

Regional Workforce: Meade County has 28,700 community residents and a median household income: \$58,000. Source: datausa.io

#### Top Regional Commodities: Forecast Scenarios (Tons)



2045 Pessimistic 2045 Optimistic 2045 Base



## NORTHERN KENTUCKY PORT AUTHORITY

Northern Kentucky Port Authority 300 Buttermilk Pike, Suite 332 Fort Mitchell, KY 41071 859-344-0040 www.northernkentuckyusa.com

#### **KEY FEATURES:**

- Northern Kentucky Port Authority includes Boone, Campbell, and Kenton County in Northern Kentucky
- River mileage along Boone, Campbell, and Kenton County is 72 miles
- · Annual regional freight movement: \$36.6 million tons

#### **REGIONAL COMMODITY GROWTH FORECAST:**

- 1) Broken stone/riprap
- 2) Mixed consumer products
- 3) Iron or steel
- 4) Grain
- 5) Waste or scrap
- 6) Industrial chemicals



WATERWAY: Ohio River (River Mile 444 to River Mile 516), Licking River



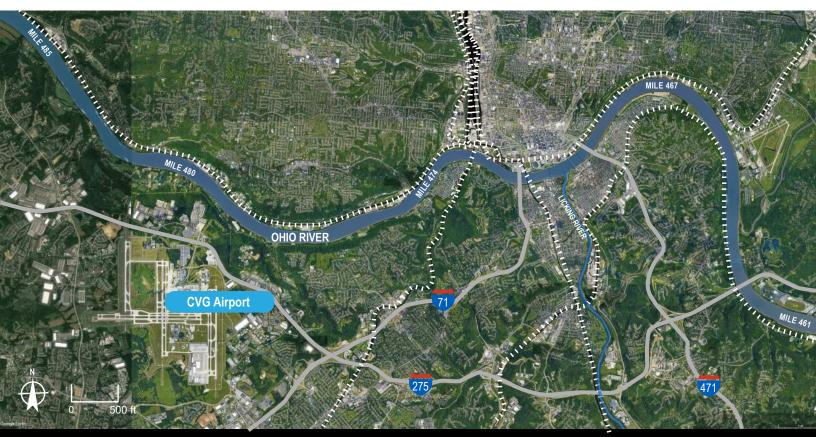
RAILROAD: CSX Railroad NS (Norfolk Southern)



**ROADWAY:** Access to I-71, I-75, I-471, and I-275



AVIATION: CVG is North America's seventh largest cargo airport; 13.75 miles from the port

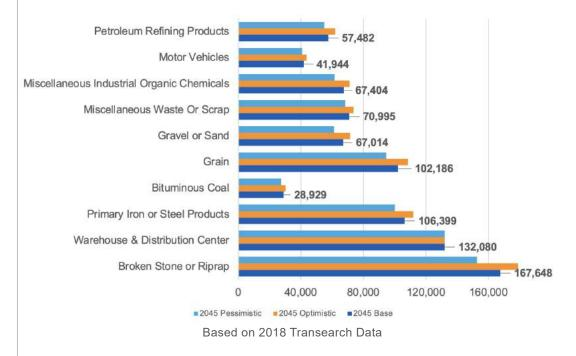




#### PORT FACILITY INFRASTRUCTURE

#### Existing Waterside

**Conditions:** 68 docks and terminals on the Ohio side, 54 docks and terminals on the Kentucky side and seven docks and terminals on the Licking River





## **OWENSBORO** RIVERPORT AUTHORITY

1771 River Road Owensboro, KY 42304 270-926-4238 www.OwensboroRiverport.com

#### **KEY FEATURES:**

- Annual freight movement: 1.2 million tons
- River frontage: 7,500 linear ft
- 340 acres; 95 available
- Approximately 181 acres of the port's 340-acre site is Foreign . Trade Zone activated
- 21,500 ft of rail track with three delivery locations
- · Designated as an aluminum delivery point for the London Metal Exchange and the Chicago Mercantile Exchange
- · A homeland security port providing 24/7 security surveillance
- · On-dock rail and transit warehouse within its gates as well as various laydown areas



WATERWAY: Ohio River mile 759L; Newburgh Pool



**RAILROAD:** 16,400 ft of Class 1 rail operated by CSX Railroad, including 5,700 ft of rail spur at Harbor Road



**ROADWAY:** KY 331 connects to I-64 and I-65, and the future I-69

1	
-	5

**AVIATION: Owensboro Airport 4.4 miles** south of the riverport; 13,000 ft of paved runway





#### 500 ft

- **KEY FEATURES:**
- 1) Primary Dock O Crane 2) Cargo Dock
- 3) Grain Elevator
- 4) Warehouse
- 5) Fertilizer Operations 6) Dry Storage

#### **OHIO RIVER**

- 7) Polymer Manufacturing
- 8) Agricultural Manufacturing
- 9) Truck Scale
- 10) Distribution Center/Port Office

#### MILE **759L**; NEWBURGH POOL

ııı) Rail

- 11) Warehouses
- 12) Main Security Gate
- 13) Bulk Milling
- 14) Liquid Tank Farm

Conveyor Belt

#### FUTURE INFRASTRUCTURE INVESTMENT

**FY 22/23** Rinaldo Road \$1,497,500

FY 25/26 Replacement Material Handler \$1,795,000

#### PORT FACILITY INFRASTRUCTURE

**Tenants:** Nutrien Ag Solutions, Consolidated Grain and Barge Company, Dyno Noble, Dart Polymer, Evansville Marine Service

**Equipment:** Two material handlers on floating spud barges; 2016 mobile harbor crane with 84-ton capacity sitting atop a 210-ft heavy lift cargo dock; five truck scales

**Open Storage Space:** 100 acres

#### Storage and Warehouse:

Eight operational berths (with seven additional positions available); eight onsite warehouses with 500,000 total sq ft; 40,000 sq ft milling facility; 100 acres of paved or rock-based limestone gravel outdoor storage yards; multiple domed and building facilities totaling 24,200 tons for bulk storage; liquid chemical fertilizer tanks storing 33,100 tons; grain handling facility with a storage capacity of 800,000 bushels of grain

#### **Regional Workforce:**

The most common occupations in Owensboro include health care and social assistance (4,224 people), manufacturing (3,717 people), and retail trade (3,360 people) with 10 percent of the population in production occupations. *Source: datausa.io* 



Coal, construction

materials, agricultural

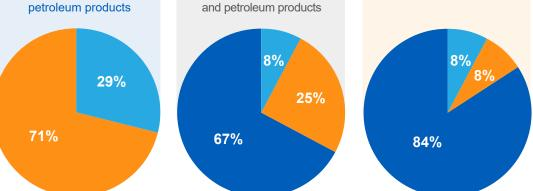
commodities, fertilizers,

aluminum, and

**RAIL CARGO:** Coal, grain, agricultural commodities, consumer goods, iron and steel, construction materials, and petroleum products

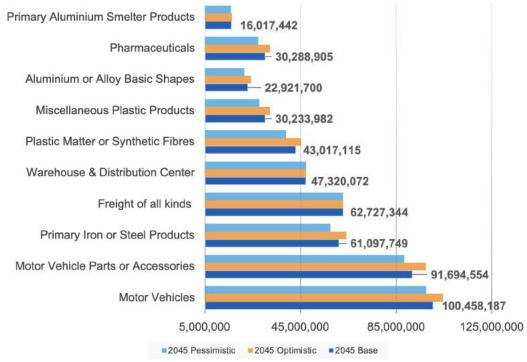


**TRUCK CARGO:** Construction materials, agricultural commodities, consumer goods, coal, and petroleum products



CARGO MOVEMENTS BY MODE, 2018 HINTERLAND = INBOUND | OUTBOUND | THROUGH

#### **Top Regional Commodities: Forecast Scenarios (Tons)**





## PADUCAH MCCRACKEN COUNTY RIVERPORT AUTHORITY

2000 Wayne Sullivan Dr., PO Box 2302 Paducah, KY 42002 270-442-9326 www.paducahriverport.org

#### **KEY FEATURES:**

- 2,300 ft in linear river frontage; 2 berths; multiple mooring facilities
- 48 acres; 38 for operations; 10 available
- 23 barge companies in the region have operating and/or corporate headquarters in the community



WATERWAY: Tennessee River mile 1.3-2.0 on the left descending bank of the Tennessee River, near its confluence with the Ohio River



**RAILROAD:** The P&L short line railroad connects the BNSF, CN, and CSX Class I railroads in the greater Paducah region

- Located at the crossroads of the inland river system offering options for both shipping and barge operators
- Selected as a site to build significant portions of the new \$63.6 million Cumberland Bridge at Smithland
- FY 21 PIDP Grant award (\$3.32 million for bulk yard upgrades)



**ROADWAY:** Four-lane route connects with US-60 and US-62 only one mile from the port; I-24 only four miles from the port



AVIATION: Barkley Regional Airport is 14 miles west of Paducah



#### FUTURE INFRASTRUCTURE INVESTMENT

FY 23/24 Riverport West Development (Land Acquisition and Facility Dev) \$50,000,000

#### PORT FACILITY INFRASTRUCTURE

Equipment: One Sennebogen Crane used to unload bulk materials; multiple 4.5 yd clam bucket for off-loading bulk aggregates; 30-inch belt conveyor; Linden Comansa 30LC1450 Flat Top Crane with lifting capacity of 53 tons; and a rolling fleet of loaders, forklifts, trucks, and portable conveyors including four rubber-tire loaders and 10 forklifts

**Terminals:** Two berthing facilities with one servicing gereral cargo and the other dedicated to bulk commodities. 80,000 sq ft hardened concrete staging/ storage area with 53 ton Comansa crane for general cargo. One bulk commodity berth with Sennebogen 870-D material handler with conveyor transfer to a 20-acre storage yard

#### **Open Storage Space:** 80,000 sq ft

#### Storage and Warehouse:

Two dock warehouses (9,600 sq ft and 2,000 sq ft) for short term storage; 20,000 sq ft storage warehouse; outside storage for sand and gravel and inside storage for fertilizer with a capacity of 14,000 net tons and two additional warehouses with a combined area of 70,000 sq ft for general cargo storage

**Regional Workforce:** Paducah has 10.6k employees with the largest industries in health care and social assistance (2,085 people), retail (1,403 people), and accommodation and food services (1,058 people). The highest paying industries are mining, quarrying, and oil and gas extraction (\$70,625), utilities (\$58,063), and construction (\$51,234). Source: datausa.io



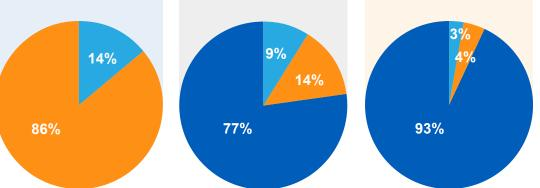
**BARGE CARGO:** Coal, petroleum products, construction materials, agricultural commodities, fertilizers, and chemicals



RAIL CARGO: Coal, grain, agricultural commodities, consumer goods, construction materials, chemicals, iron, and steel

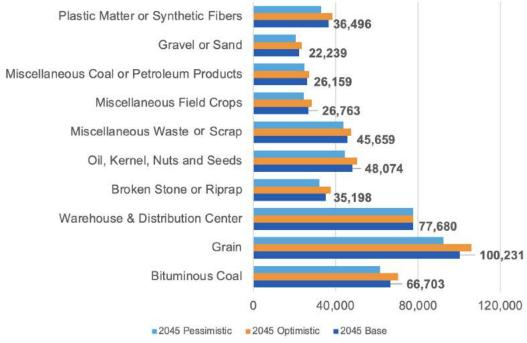


TRUCK CARGO: Break bulk commodities, granular commodities, and grain



CARGO MOVEMENTS BY MODE, 2018 HINTERLAND = INBOUND | OUTBOUND | THROUGH

#### Top Regional Commodities: Forecast Scenarios (Tons)





## WEST KENTUCKY REGIONAL RIVERPORT AUTHORITY

Riverport in Development 297 Kentucky Avenue Kevil, KY 42053 270-217-6339

#### **KEY FEATURES:**

- Being developed as a public-private-partnership model
- Annual regional freight movement: \$1.9 billion, 1.2 billion tons
- · Lock-free transit between the site and the Louisiana ports
- 69 available acres for new development at the confluence of the Mississippi and Ohio Rivers with an elevation of 340+ feet
- Regional effort via an interlocal agreement between Ballard, Carlisle, Hickman, and Fulton counties
- Over 300 acres of available land within 10 miles for manufacturing and distribution center development
- Access to high-speed internet via fiberoptic lines



WATERWAY: Located on the Mississippi River (M-55) at RM 950.1



RAILROAD: Class I – CN Railroad (BNSF, NS) for international shipments



- 1) Grain replaces coal
- 2) Mixed consumer products
- 3) Soybeans in oil, kernel, nuts, and seeds
- 4) Waste and scrap
- 5) Plastics and synthetics

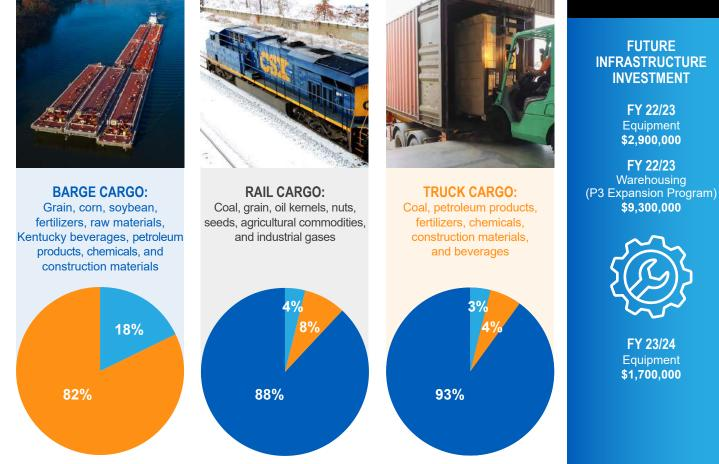


ROADWAY: Access to four highways (I-24, I-55, I-57, I-69) via US 60 and US 62



AVIATION: Barkley Regional Airport (26 miles); Cape Girardeau Airport (42 miles)





#### PORT FACILITY INFRASTRUCTURE

#### **Existing Waterside**

**Conditions:** Three in-stream Mississippi River mooring cells, located at approximately 950.1 river mile, with approximately 69 acres above historic flood levels, lock-free transit on the lower Mississippi River. Illinois is providing \$40M to establish a 450-acre riverport on the west side of the river near Cairo, upper Mississippi mile 5.7 at Eliza Point.

Regional Workforce: The Region is a Kentucky Certified Work Ready Community with our high school selected as a KDE District of Distinction. The most common jobs held by Wickliffe residents are production occupations (115 people), sales and related occupations (79 people), and food preparation and serving (29 people). The highest paid occupations include computer, engineering, science, construction, extraction, and transportation. Source: datausa.io

