

# To notify KYTC of any incident or hazardous condition see current D-3 IM Contact List.

## For SAFE Patrol roadway assistance contact TOC 24/7 502-564-2080

#### **Objective**

- 1. Designate and document, in advance, alternate routes and response plan
- 2. Implement tools to communicate plan to responders and traveling public
- 3. Identify agencies responsible for implementing plan

#### **Incident Duration & Plan Implementation**

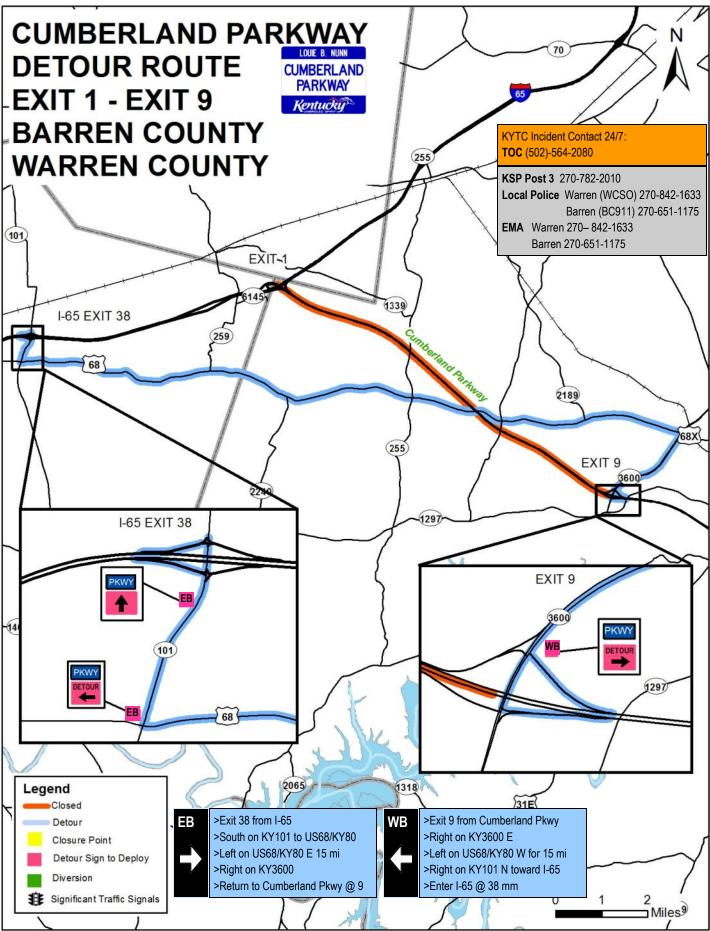
- For use only for complete closure of roadway with *anticipated duration* >2 *hrs*, OR lane closures during heavy traffic periods at discretion of KYTC and Incident Command. For incidents with anticipated duration of
  - <2 hrs: Local diversion / detour only, decision & implementation responsibility of local emergency agencies responding i.e. FD, EMA, Law Enforcement.
  - >2 hrs: Responsibility transitions to KYTC for implementation & maintenence of diversion / detour until roadway is at least partially reopened.

Detour route and termination is ultimately at the discretion of the Incident Command with input from KYTC based on particular incident conditions (hazmat evacuation zone, weather conditions, etc).

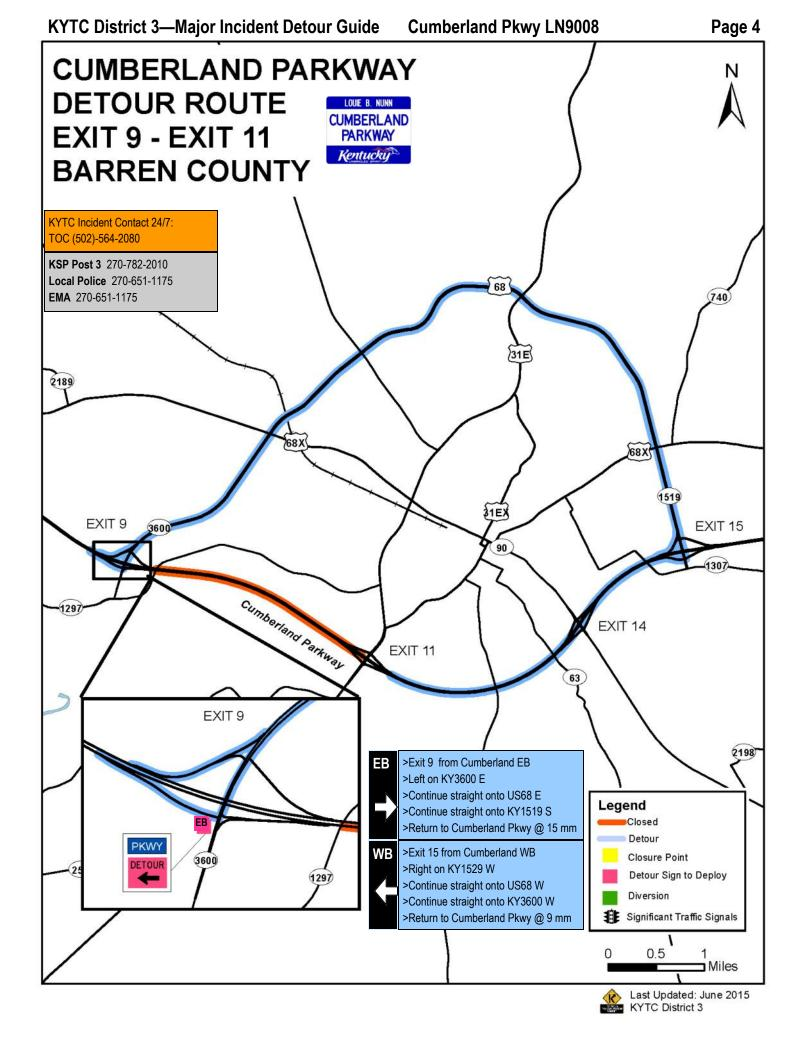
### District plan contact: Jon Lam, D-3 IM Coordinator (270)-392-8760 jon.lam@ky.gov

Segment	Page
LN9008 0 - 9 MM	3
LN9008 9-11 MM	4
LN9008 11-14 MM	5
LN9008 14-15 MM	6
LN9008 15-27 MM	7
LN9008 27-29 MM	8
LN9008 29-49 MM	9
Exit Diversion Setup - 2 lanes to Exit	10
Exit Diversion Setup - 3 lanes to Exit	11

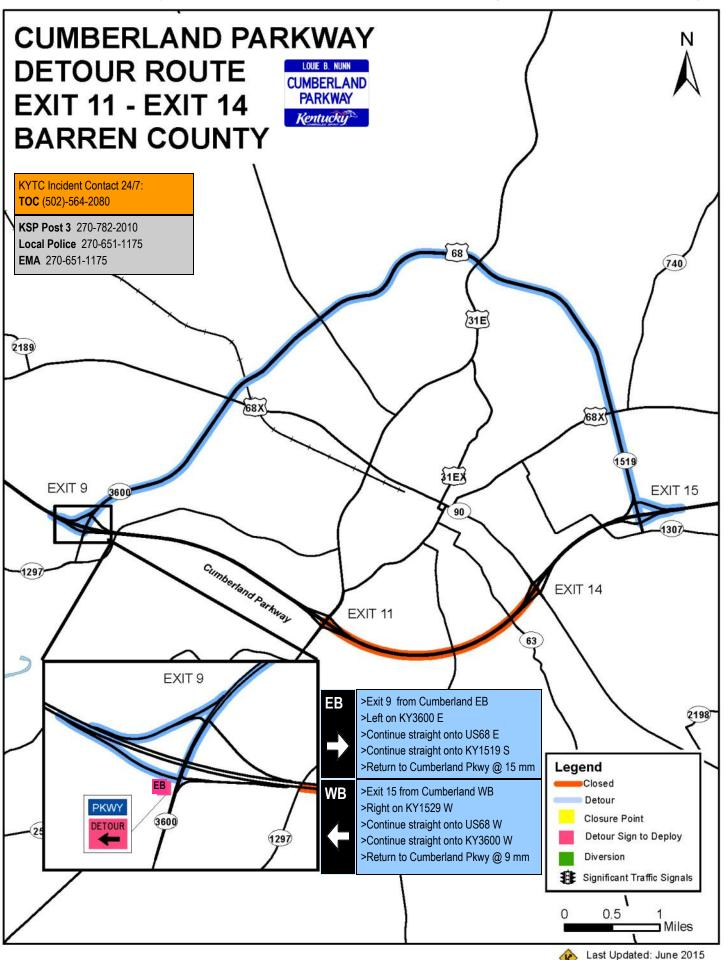
**Cumberland Pkwy LN9008** 



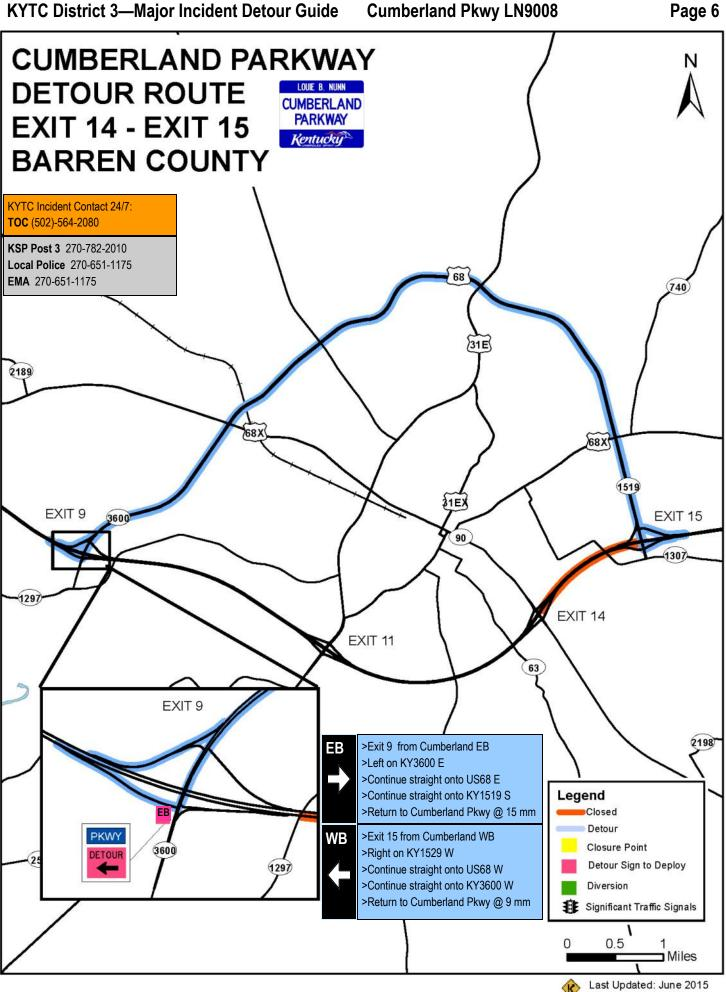




Page 5



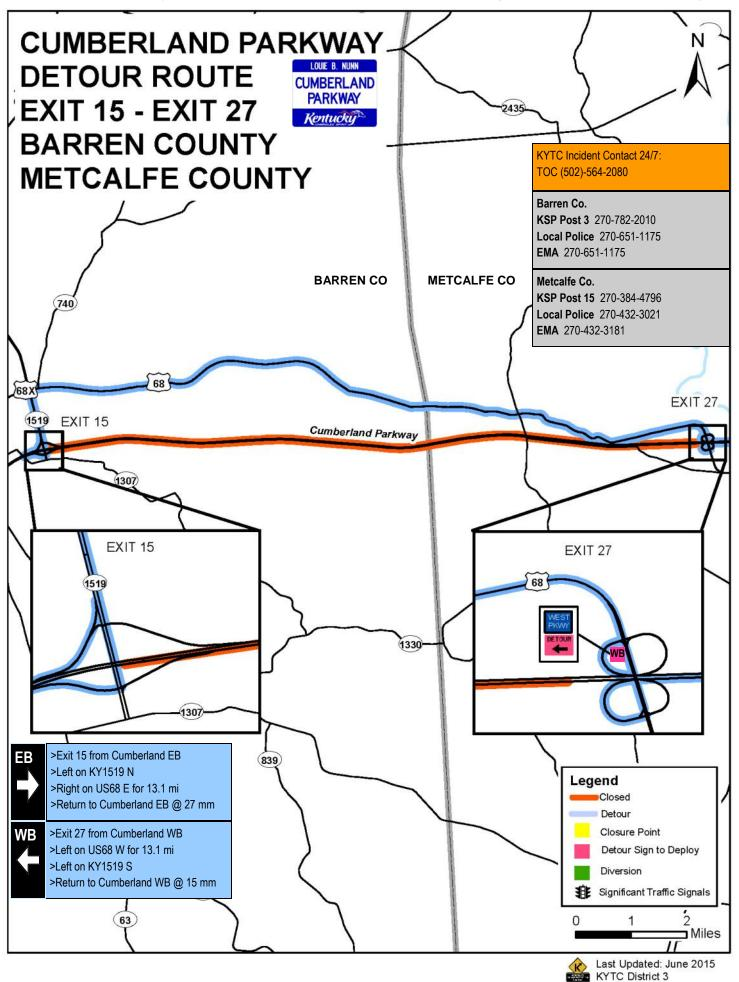
KYTC District 3

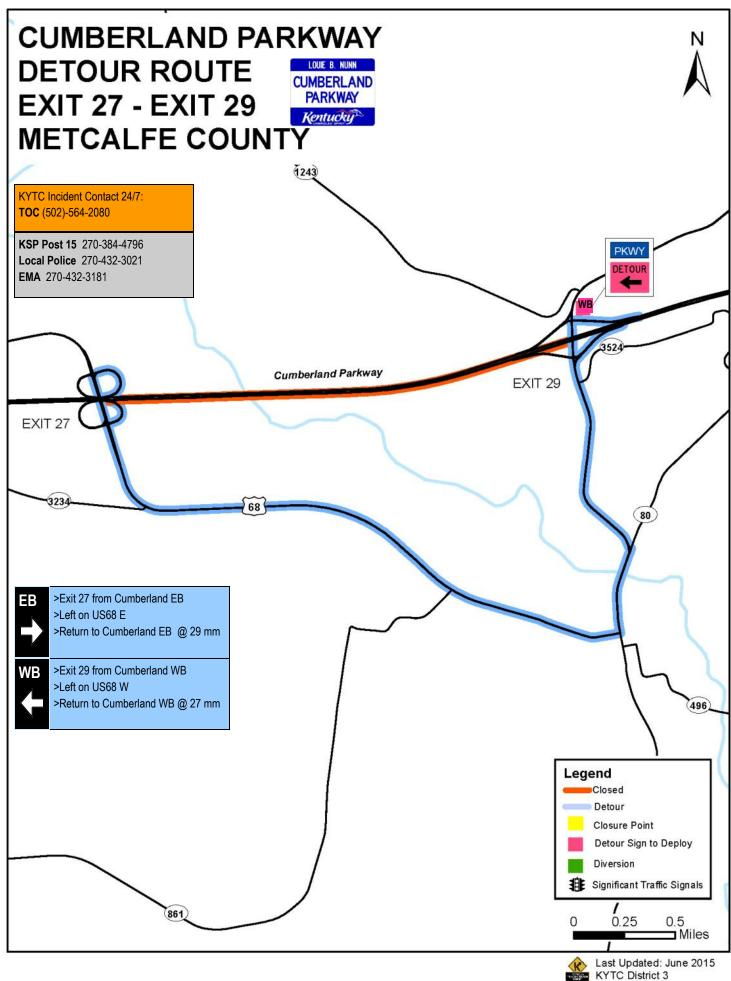


KYTC District 3

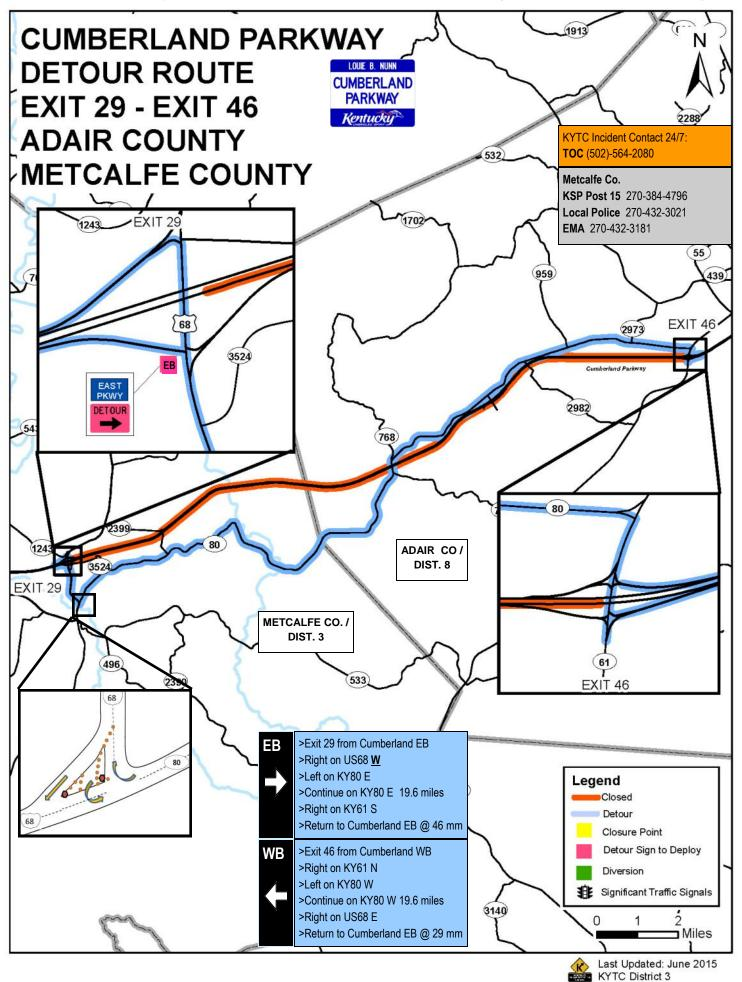
Cumberland Pkwy LN9008

Page 7





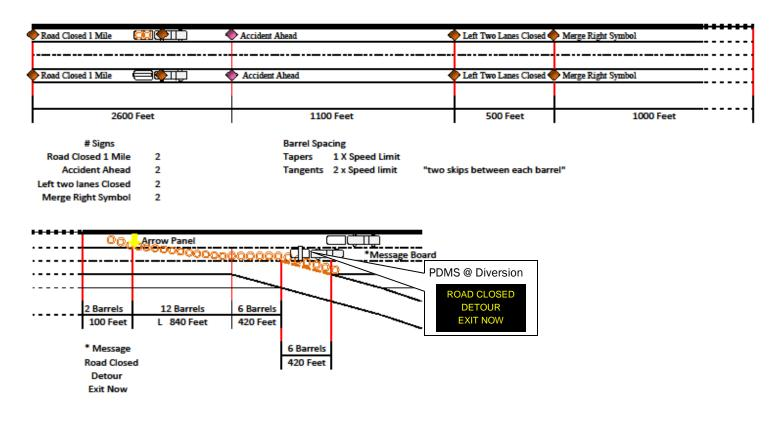
**Cumberland Pkwy LN9008** 



## **Diversion Setup - 2 Lanes to Exit**

No personnel should be posted on foot within the traveled way of this setup.

Any personnel that are assigned to assist motorists with directions or questions should be posted at the exit end of the ramp. Personnel should make any contact with motorists as brief as possible to maintain flow of traffic off ramps. Detour routes have been signed to minimize need for directions.



#### Single Lane Closure with Exit Detour

## **Entrance Ramp / Access Closure**

Type III barricades with "ROAD CLOSED" sign shall be used to close access and should be placed at the entry end of the ramp.

Any dedicated left turn lanes to the ramp should be closed with channelizers and if available a "RAMP CLOSED" sign may be placed in the closed turn lane.

## **Diversion Setup - 3 Lanes to Exit**

No personnel should be posted on foot within the traveled way of this setup.

Any personnel that are assigned to assist motorists with directions or questions should be posted at the exit end of the ramp. Personnel should make any contact with motorists as brief as possible to maintain flow of traffic off ramps. Detour routes have been signed to minimize need for directions.

		Accident Ahead	Left Two Lanes Closed	Merge Right Symbol	
l Closed 1 Mile 🗧		Accident Ahead	Left Two Lanes Closed	Merge Right Symbol	
2600 F	eet	1100 Feet	500 Feet	1000 Feet	
# Signs		Barrel Spacing			
ad Closed 1 Mile	2	Tapers 1 X Speed Limit			
Accident Ahead	2		vo skips between each barre	1"	
two lanes Closed	2	<b>U</b>			
rge Right Symbol	4				
006.46	00000 <del>00000000000000000000000000000000</del>	Merge Right Symbol	9-200860000000000000000000000000000000000		
					Message Bo
		left Merge Right Symbol			
2 Barrels	12 Barrels	12 Barrels	12 Barrels	6 Barrels	
	L 840 Feet	2L 1680 Feet	L 840 Feet	420 Feet	~
100 Feet					
100 Feet * Message				6 Barrels	
				420 Feet	6 @ Diver
* Message				420 Feet PDMs	S @ Diver

#### Two Lane Closure with Exit Detour

## **Entrance Ramp / Access Closure**

Type III barricades with "ROAD CLOSED" sign shall be used to close access and should be placed at the entry end of the ramp.

Any dedicated left turn lanes to the ramp should be closed with channelizers and if available a "RAMP CLOSED" sign may be placed in the closed turn lane.