

AREA DEVELOPMENT







District 3 Traffic Incident Management Team 2017 3rdQtr. Sept 6th - 9:00 am **KYTC District 3 Office** 900 Morgantown Road, Bowling Green KY















UNIVERSITY OF KENTUCKY Kentucky Transportation Center

Agenda – September 2017

- Welcome / Introductions
- KY446 / Exit 28 Project Wes Watt
- Eclipse review & comments
- Recent incidents
 - Chicken waste spills on Natcher & Cumberland Pkwys
 - Other incidents on I-65 or Parkways with significant impact?
- TIM Training Towing , EMS
- Conclusion / Next Meeting

KY446 / Exit 28 Project

Rehab project expected to start in early September and end November 30.

Project end

1000

KY 446 bridge over US 31-W will close for 17 days. Motorists will be put on a diversion to the current signal on US 31-W.

Diversion to Current signal Super 8 Bowling Green North

McDonald's

Signal at access road and KY 446 in front of Fruit of the Loom will be right in/right out only during the 17-day, closure.

ette City Antique Ma

0

KY446 / Exit 28 Project

- Friday 9/8 21:00 hrs KY446 flyover ramp & bridge close. Implement diversion for inbound traffic.
- Closure is 17 days
- Concrete divider walls will be utilized
- Then intersection work @ Corvette Drive is next major impact
- Exit 28 & KY446 will remain open

Eclipse 2017



KYTC – District 3

- 50 people
- 13 portable message signs
- 400+ TTC devices
- 3 TMAs or arrow trucks
- 23 maintenance vehicles
- 2 SAFE trucks

Deployed in 4 counties directly to eclipse impact.

No major incidents or blockages known

Comments from EM or other agencies? Allen, Butler, Logan, Todd, Simpson, Warren

Opportunities for improvement or sharing of successful action taken?

Chicken Parts 8/9 Cumberland Pkwy





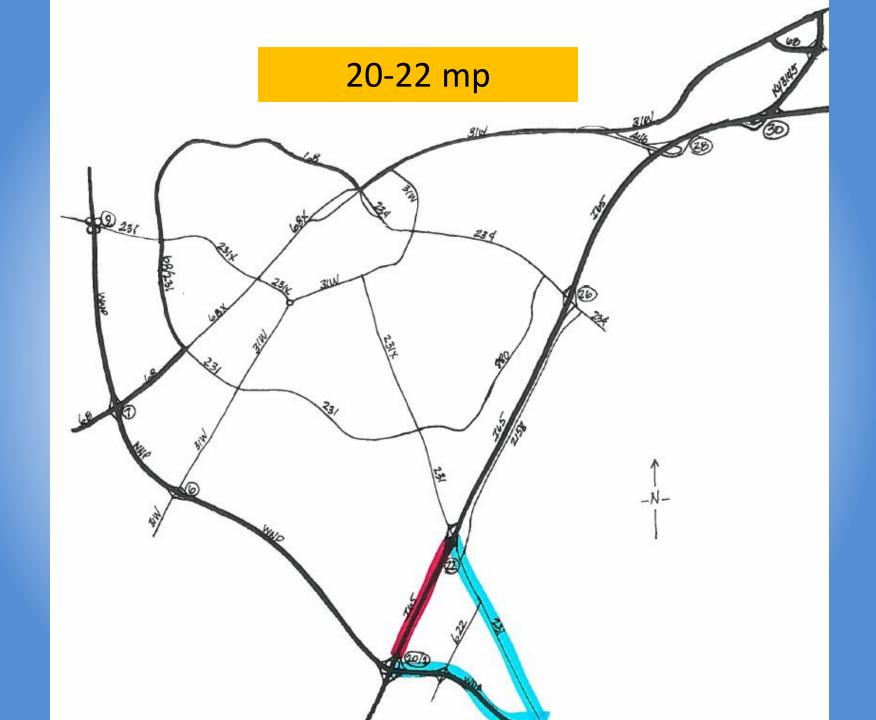
- Scraped spilled chicken parts off road, then salted path
- Cleared traffic queue using salted path
- Completed scraping parts off road after wreckage removed

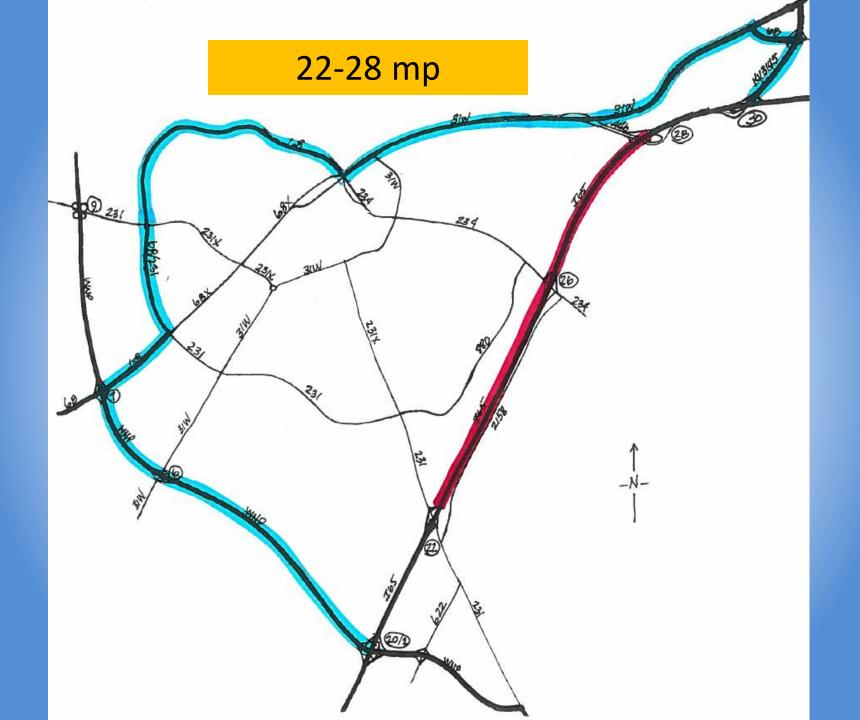


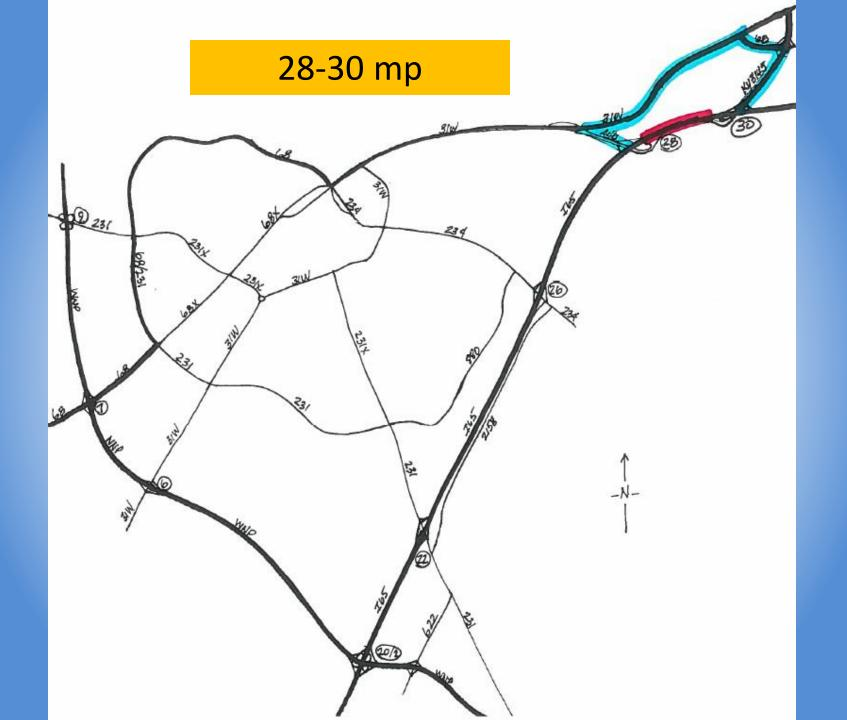
- Heavily salted roadway while waiting for cleanup crew
- Salt absorbed moisture and drew fat out of roadway surface
- Pressure washing with degreaser removed gelled fat
- Final light salting prior to opening traffic

I-65 Bowling Green Detour Plan

- Incorporate Exit 30 vs. Exit 28
- Utilize "outer loop" US68 as primary detour for through traffic
- Local exit for clearing traffic queue
- New maps in process to update plan



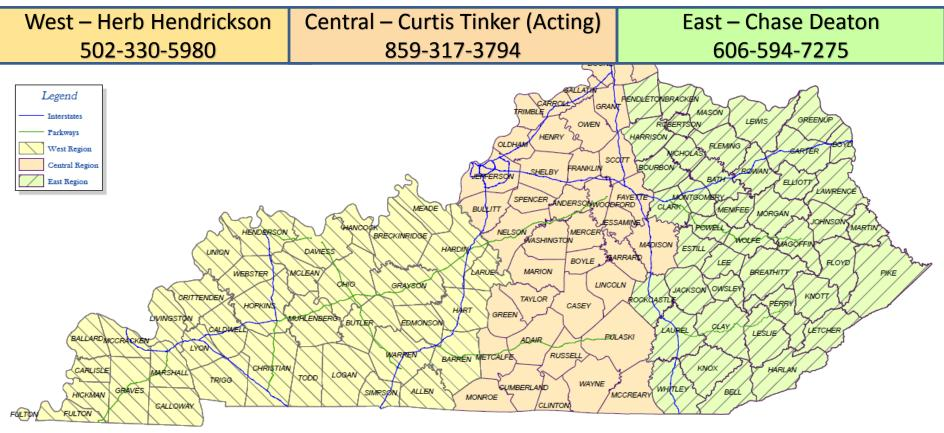




KYTC Regional IM Coordinators



KYTC Division of Incident Management IM Coordinators' Areas of Operation



Emergency Communications

Winter weather events – Dist 3

- During active snow/ice events we staff a District 3 "War Room" 24 hrs day. Contact 270-746-7898.
- Any weather-related road condition intelligence to report or information needed for local officials – direct contact.

Other disaster events – Dist 3

- For major events "War Room" will stand-up to coordinate District response and communicate up to Frankfort.
- MSAT G2 Sat phone / radio (877) 810-5116
 Radio TGs: KY1, KY2, KY3, KY4, KY5 (default)
- Dist 3 Office entire facility on standby generator including radio tower site.



Ky.gov An Official Website of the Commonwealth of Kentucky



fl







D-3 Traffic Impact Updates

Most current information is always available from PIO Wes Watt via



@KYTCDistrict3



kytcdistrict3



Presentations & other D-3 IM Team files can be found at http://transportation.ky.gov/District-3/Pages/TIM.aspx



Jon Lam District 3 IM Coordinator Office 270-746-7898 xt 225 Cell 270-392-8760 or 270-784-8570 Jon.lam@ky.gov