US 68 Corridor Improvements

Green County

Public Meeting

KYTC Item No. 4-397.10

March 29, 2016







Purpose of Tonight's Meeting



The Project Team

- Kentucky Transportation Cabinet
 - District 4, Elizabethtown
 - Central Office Highway Design,
 Frankfort



- Consultant Team
 - Palmer Engineering
 - Stantec Consulting Services





US 68 Planning Study (2014)

Recommended

Greensburg Connector

Corridor Spot Improvements



Environmental Overview

Improvements to US 68 from the Louie B. Nunn Cumberland Parkway at Edmonton in Metcalfe County to KY 3535 Northeast of Greensburg in Green County

Green and Metcalfe Counties, Kentucky

Item Number: 3-203.00

Kentucky Transportation Cabinet



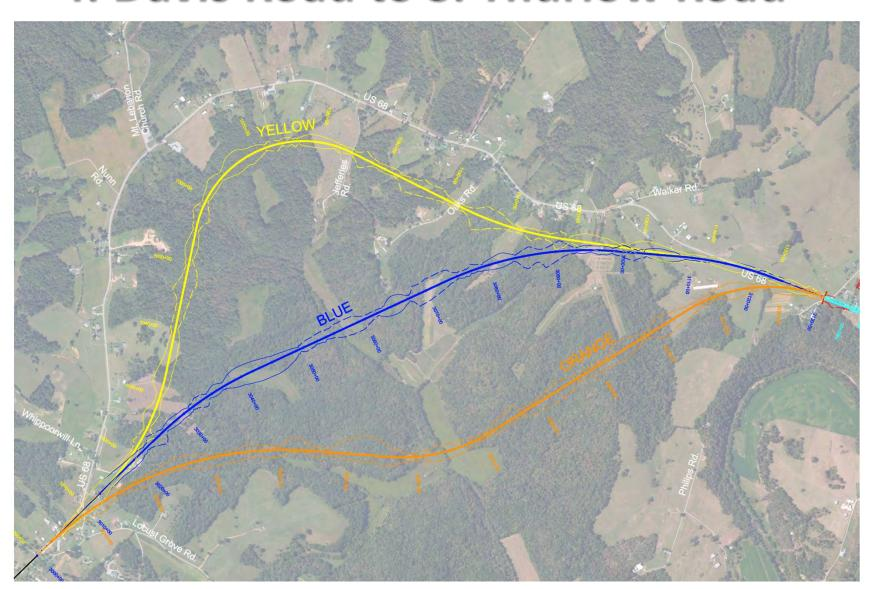


May 2014

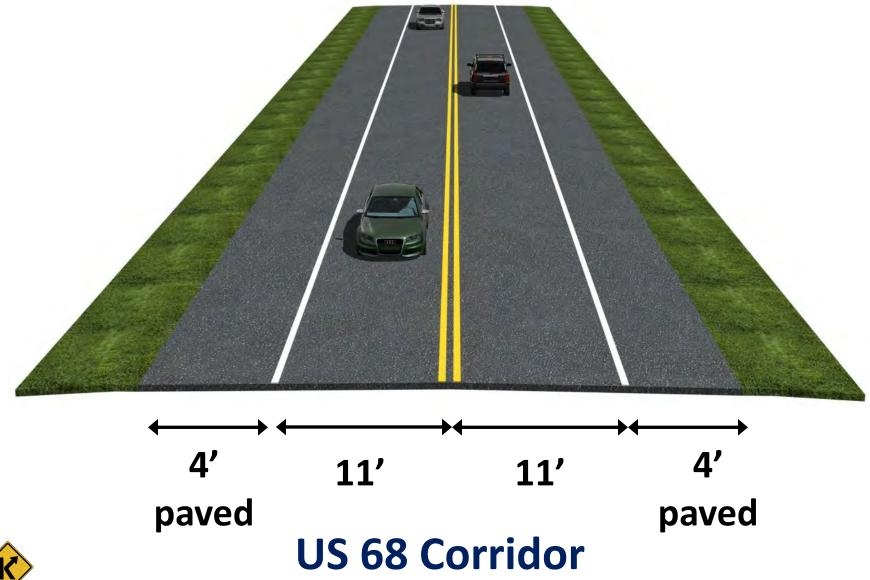




Corridor Improvement T. Davis Road to S. Thurlow Road

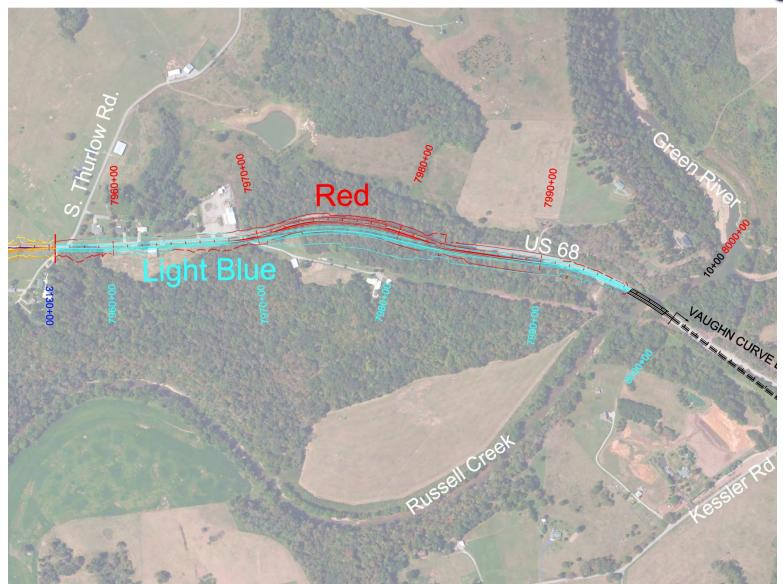


Typical Section






Corridor Improvement S. Thurlow Road to Russell Creek Bridge



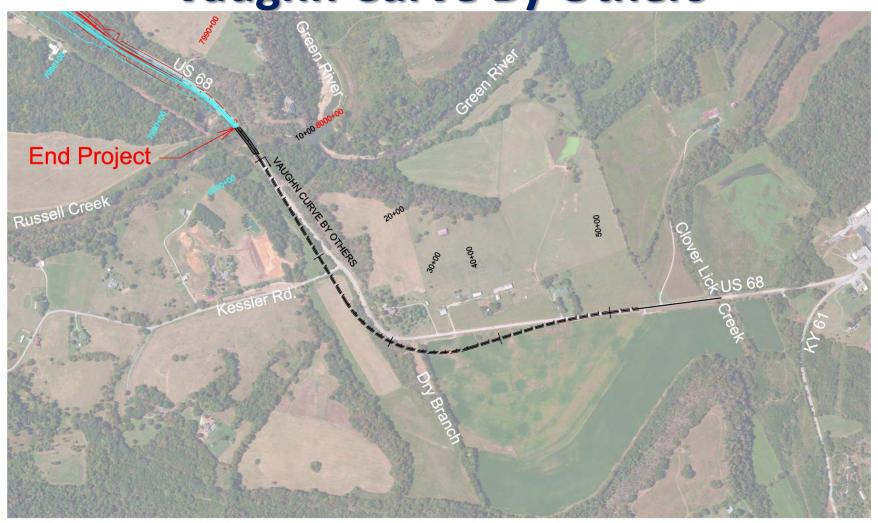
Typical Section



Two lanes with truck climbing lane



Corridor Improvement Vaughn Curve By Others






- T-Davis Road to Bridge Over Russell Creek
 - Draft Document: Fall 2016

- Vaughn Curve
 - Draft Document: Fall 2016
 - Permitting
 - Historic (Section 106)
 - Biology
 - Archaeology

Section 106 of the National Historic Preservation Act

- Eligibility
- Consulting Parties



A CULTURAL HISTORIC ELIGIBILITY REPORT OF THE US 68 SPOT IMPROVEMENTS SECTIONS 11, 12, & 13 IN GREEN COUNTY, KENTUCKY

KYTC Item No. 4-397.1

KHC Project No: FY16-2323



Prepared by Palmer Engineering 400 Shoppers Drive PO Box 747 Winchester, KY 40392-0747 (859) 744-1218 fax (859) 744-1266

Lead Federal Agency: Kentucky Transportation Cabinet

February 2016

Cost and Impacts Comparison

US 68 Green County

Item No. 04-397.1

Public Meeting, March 29, 2016

Length (ft.)

Maximum Grade %

Earthwork

Cut (cu yd.)

Fill (cu yd.)

Net (cu yd.)

Disturb Limits (acres)

Blueline Stream Crossings

Crop Land Impacts

Number of Parcels

Residential Acquisitions

Garage/Barns Acquisitions

Maintenance of Traffic

Utility Impacts

Costs

Right of Way

Utilities

Construction

Total

| Yellow | Blue | Orange |
|--------------|--------------|--------------|
| | | |
| 15,500 | 12,800 | 12,400 |
| 3.20% | 4.13% | 5.50% |
| 887,000 | 773,000 | 878,000 |
| 890,000 | 768,000 | 872,000 |
| -3,000 | 5,000 | 6,000 |
| 56.6 AC | 47.9 AC | 50.2 AC |
| 6 | 4 | 5 |
| Med | Med | Med |
| 36 | 28 | 25 |
| 4 | 3 | 2 |
| 5 | 4 | 3 |
| N/A | N/A | N/A |
| Low | Low | Low |
| \$2,300,000 | \$1,800,000 | \$1,400,000 |
| \$1,900,000 | \$1,900,000 | \$1,900,000 |
| \$11,800,000 | \$10,100,000 | \$10,800,000 |
| \$16,000,000 | \$13,800,000 | \$14,100,000 |

| Red | Lt Blue | | | |
|-------------|--------------------|--|--|--|
| | | | | |
| 4,051 | 4,022 | | | |
| 6.34% | 6.34% | | | |
| 114,390 | 231,280 | | | |
| 7,030 | 6,590 | | | |
| 107,360 | 224,690 | | | |
| 10.5 AC | 11.6 AC | | | |
| 0 | 0 Low 8 0 | | | |
| Low | | | | |
| 8 | | | | |
| 0 | | | | |
| 1 | 1 | | | |
| High | Med | | | |
| Med | Med | | | |
| \$200,000 | \$200,000 | | | |
| \$600,000 | \$600,000 | | | |
| \$2,500,000 | \$3,400,000 | | | |
| \$3,300,000 | \$4,200,000 | | | |

Handout



Step 1 Long Range Planning

Step 2: Six-Year Highway Plan - Establish Funding for Project

Step 3: Project Specific Planning

- Determine project limits Identify environmental concerns
- Coordinate with resource agencies
 Make Project recommendations ► Verify funding needs
- ► Identify public concerns
- Verify project needs
 Identify project goals



- Develop final alignments
 Develop right-of-way needs
- Identify and address public comments
 Develop construction plans



Step 7: Utility Relocation

Step 8: Construction

Step 9: Maintenance

The purpose of the US 68 Corridor Project is to provide a safer, more efficient connection between Greensburg and the The purpose of the colo of continoor rejects to all other decisions from the success of contineer contineer or the contineer contineer of the geometrics will extend previously implemented improvements along US 68 and provide a better connection between Greenaburg, southern Green County, and northern Metcalife County to the Cumberland Parkway.

Procedure for Submitting Comments

Representatives of the Kentucky Transportation Cabinet and selected engineering consultants are available to answer questions you may have regarding this project. In addition, various exhibits are on display to assist you in understanding the facets of this project. You are encouraged to make an official comment that will be incorporated into the project.

To make a written statement, complete one of the questionnaires provided and leave it tonight with one of the statives or mail it within 15 days to the address listed below

Kentucky Transportation Cabinet - District 4

634 East Dixie Highway Elizabethtown, KY 42701



PUBLIC MEETING





US 68 Corridor

from T. Davis Road to the US 68 Bridge over Green County

KYTC Item No. 4-397.1

March 2016

The Kentucky Transportation Cabinet (KYTC) is seeking your input on US 68 in Green County. The project team including the KYTC and its consultant team - has developed preliminary information and alternatives for US 68 from T. Davis Road to the US 68 Russell Creek Bridge. This is Your Opportunity to get involved. The purpose of this public meeting is to share information with you, answer your questions, listen to your concerns, and to get your input about the alternatives under consideration. After a short presentation, you will have an opportunity to talk with the project team and ask questions. Please turn in your comments today or mail to the District-4 office by April 19 at the address

Design for the portion of US 68 between the Russell Creek Bridge and KY 61 known as Vaughn Curve is going forward as part of a different project even though the environmental analysis has been done with this project. The display shown at this meeting illustrates how the proposed alternatives will meet with the new Yaughin Curve at the Russell Creek Bridge.

Gary Sharpe, PE, LS Larry Krueger PE Project Manager Project Manager KYTC District 4 Palmer Engineering

400 Shoppers Drive Winchester, KY 40391 (859) 744-1218

If you have any questions about the study, feel free to contact: 634 East Dixie Highway Elizabethtown, KY 42701 (270) 766-5066 Larry Krueger@ky gov









Questionnaire



COMMONWEALTH OF KENTUCKY
KENTUCKY TRANSPORTATION CABINET
DEPARTMENT OF HIGHWAYS
DISTRICT 4 – ELIZABETHTOWN



PUBLIC MEETING

US 68 From T. Davis Road to the Russell Creek Bridge Green County Item No. 4-397.1

| Ite | em No. 4-397.1 | |
|--------------------------------------------------------------------------------------------------------------------------------------------------------------------|-------------------------------------|--------------------------------------------------------------------------------------------------------------------------------------------------------------------------------------------------------------------------------------------------------------------------------------------------------------------------------------------------------------------------------------------------------------------------------------------------------------------------------------------------------------------------------------------------------------------------------------------------------------------------------------------------------------------------------------------------------------------------------------------------------------------------------------------------------------------------------------------------------------------------------------------------------------------------------------------------------------------------------------------------------------------------------------------------------------------------------------------------------------------------------------------------------------------------------------------------------------------------------------------------------------------------------------------------------------------------------------------------------------------------------------------------------------------------------------------------------------------------------------------------------------------------------------------------------------------------------------------------------------------------------------------------------------------------------------------------------------------------------------------------------------------------------------------------------------------------------------------------------------------------------------------------------------------------------------------------------------------------------------------------------------------------------------------------------------------------------------------------------------------------------|
| Tuesday, Mare | ch 29, 2016 - Green Cour | nty |
| The purpose of this meeting is to obtain input from US 68 from T. Davis Road to the US 68 Russell Creek during the meeting or by mail through April 19 at th | k bridge. Written comme | ents will be accepted |
| Name: | | Till Parkers |
| Address: | | |
| | | 12 01 |
| Phone (optional) | - | 100 |
| E-mail (optional) | | |
| How did you hear about this meeting - (radio, newspaper, message board, friend, other)? | | |
| Comments and views concerning the projects under | | |
| My property or interest in the project | lential Commercial/ Agricultural | The state of the s |
| 2. How often do you drive the project area portion of US 68? | y 2-3 times per week | 2-3 times Rarely per month |
| 3. Do you think this project is needed? | Yes | ☐ No ☐ I don't know |
| Are you aware of any sensitive resources within the asthis project moves forward, such as parks or recemeteries, natural areas, conservation easement Yes | ecreational areas, historic | c or archaeological sites, |
| Con | tinued on the back | |

| Comments | and views concerning this project (continued): | | | | | |
|-------------|--------------------------------------------------------------------------------------------------------------------------------------------------------------------------------------------|-------------------|-------------|------|--|--|
| | g were available to construct only a portion of the project at ion of the project do you think should take priority? | t a time, | | | | |
| | From T. Davis Road to S. Thurlow Road | | | | | |
| | From S. Thurlow Road to the Russell Creek Bridge | with Climbing L | ane | | | |
| /hy? | hv? | | | | | |
| | | | | | | |
| | | | | | | |
| - | | | | | | |
| - | | | | | | |
| | | | | | | |
| | ion from T. Davis Road to S. Thurlow Road has three alterna | | | | | |
| lease nun | ber the alternatives in order of your preference (1 being 1st | t choice, 2=2nd, | , 3=3rd). | | | |
| - | Yellow Blue | | | | | |
| - | Orange | | | | | |
| - | | | | | | |
| Again, plea | ion from S. Thurlow Road to the Russell Creek Bridge has tw se number the alternatives in order of your preference (1 be atives have a climbing lane and the same grade. The differe | eing 1st choice, | 2=2nd). | | | |
| | Red - Minimum changes from existing road to achi | ieve 55 mph de: | sign speed. | | | |
| L (| Light Blue - Flatter curves and less guardrail, but m | nore cut into the | e hill. | | | |
| | meeting provide the right kind of information about the US (ease tell us what should have been addressed. | 68 project? | | | | |
| | hare any other comments you have on the project. | | Yes | □ No | | |
| | | | | | | |
| _ | | | | | | |
| \- | | | | | | |
| 1.2 | | | | | | |
| | | | | | | |
| - | | | | | | |
| · · | | | | | | |
| | | | | | | |
| | | | | | | |
| - | | | | | | |

Thank you for taking the time to complete this questionnaire. Your input is critical to the success of this project.

Please leave your completed questionnaire with us today or send them to Larry Krueger with the Kentucky Transportation Cabinet.

Larry Krueger, P.E.
Kentucky Transportation Cabinet, District 4
634 East Dixie Highway
Elizabethtown, KY 42701
Fax: (270) 766-5069
Email: Larry.Krueger@ky.gov



Contact Information

Gary Sharpe, PE, PLS
Project Manager
Palmer Engineering
400 Shoppers Drive
Winchester, KY 40392-0747
GSharpe@palmernet.com
(859)-744-1218

Project Manager
KYTC-D04
634 East Dixie Highway
Elizabethtown, Kentucky 42701
Larry.Krueger@ky.gov
(270) 766-5066

http://transportation.ky.gov/district-4