



MAINTENANCE OF TRAFFIC PLAN						
PHASE 1 - Temporary Pavement and North English Station Road Construction						
PHASE 1A	PHASE 1B					
 No change in the normal traffic patterns required. All utility and offline drainage along the west of North English Station Road. Shared entrance on west side of North English Station Road. Temporary pavement on west side of North English Station Road, just south of Old Henry Road. Temporary pavement on the north side of Old Henry Road. 	 No change in the normal traffic patterns required. Temporary pavement on the east side of North English Station Road from West Aiken Road to East Aiken Road. Proposed North English Station Road from East Aiken Road to Avoca Road. The east portion of the proposed Chenoweth Run Culvert. 					
PHASE 2 – North English Station Road and Old Henry Road Construction						
 No change in the normal traffic patterns other than traffic between W traffic in the SB direction only. The west portion of proposed North English Station Road from W The west portion of proposed North English Station Road from ju The west portion of the proposed Chenoweth Run Culvert 	/est Aiken Road to just north of East Aiken Road.					


The south portion of Old Henry Road.

PHASE 3 – North English Station Road, East Aiken Road, and Old Henry Road Construction					
PHASE 3A	PHASE 3B				
 Normal traffic patterns will resume, except traffic along East Aiken Road will be detoured to the Bush Farm Road and East Aiken Road intersection. Proposed East Aiken Road The west portion of North English Station Road north of Old Henry Road. The north portion of Old Henry Road. 	 Normal traffic patterns will resume for all locations. The east portion of North English Station Road from West Aiken Road to East Aiken Road. Remaining curb and gutter and Shared Use Path on the east side of North English Station Road. 				

Project Status Update Widen English Station Road from West Aiken Road to Avoca Road Jefferson County







PARSONS

Item No. 5-353.00 | February 2019

Parsons PLUS envision more

INTRODUCTION

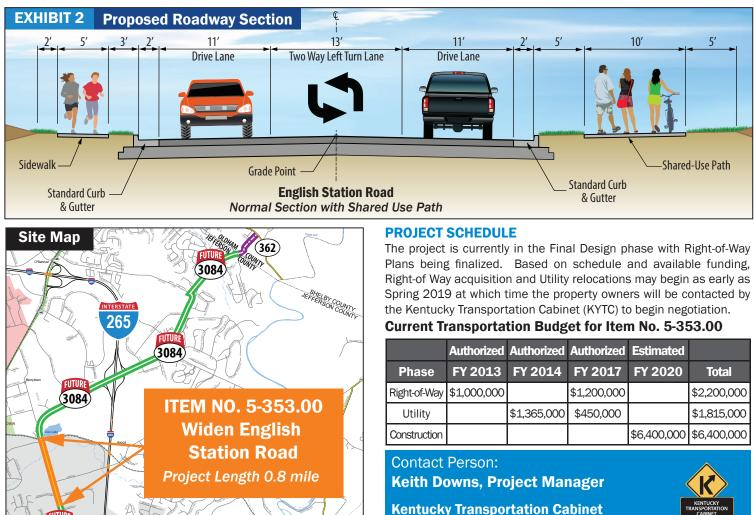
The information contained in this handout describes the current design, impacts and status for a project to improve English Station Road between West Aiken Road and Avoca Road. This informational handout depicts the design changes implemented since the project was last presented to the public in 2001. The original project proposed widening the existing 2-lane roadway to 5-lanes to increase capacity. mobility and safety. The increased roadway width along this highly developed corridor generated excessive right-of-way and utility impacts, including the potential relocation of a 60" water main running parallel to the existing roadway. The costs and impacts associated with the proposed widening were not feasible. Design changes have been implemented to reduce the overall impacts, including coordination efforts with the Louisville Water Company to avoid relocation of the 60" water main. Two significant design changes have enabled the project to move forward: 1) reduction in the proposed roadway width from the original 5-lane to a 3-lane roadway facility and 2) an alignment shift between East Aiken Road and Chenoweth Run to minimize impacts to the 60" water line. These changes and others are identified in EXHIBIT 1 at the bottom of the page.

PURPOSE AND NEED

The proposed project is to improve traffic operations and safety by providing a wider roadway configuration to increase capacity and improve the roadway's level of service. Reconstruction of English Station Road will create safer turning movements and eliminate sight distance deficiencies.

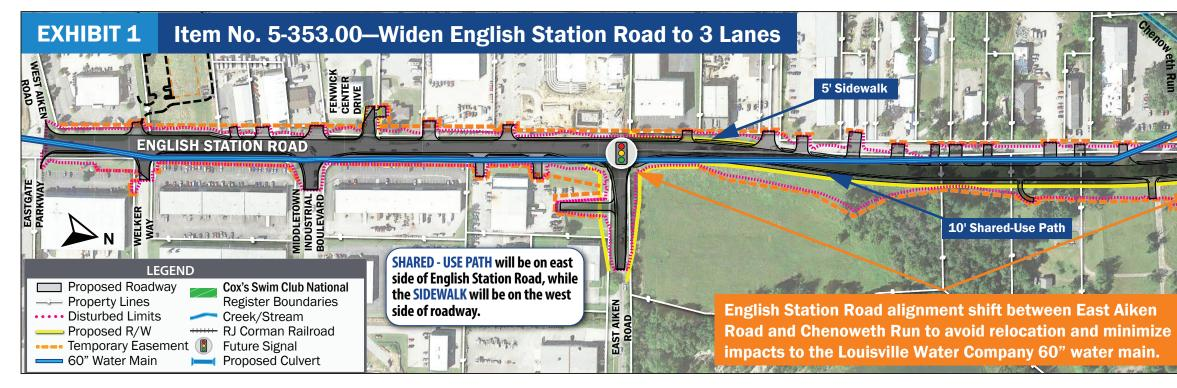
Design Elements Previous Project Current Project 45 MPH 35 MPH **Design Speed** Initial 3-lane build 3 lanes (2-11 ft. driving lanes and 13 along existing Number of Lanes alignment with 5-lane ft. two way left turn lane). ultimate R/W. **Roadway Surface** Asphalt Concrete Purchase for potential 5' Sidewalk on west, Mulitmodal 10' Shared Use Path on east. future capacity. Accommodations Alignment shift to the east from Followed existing Alignment centerline entire length East Aiken Rd for approximately 1000' then back to existing. Two new signals (at E Aiken Rd. Signals None and Old Henry Rd). Substantial acquisition Reduced impacts with a 3-lane **Right-of-Way** roadway and 35 MPH design. S&S Tool was impacted. Substantial relocations Minimized relocations, (expensive and time especially the 60" water main Utilities consuming). under the roadway. Project terminated Warning devices are not **Railroad Crossing** just south of railroad consistent with current crossing standards and will be replaced.

SUMMARY OF PROJECT CHANGES



PROJECT OVERVIEW

English Station Road between West Aiken Road and Avoca Road varies in width from 21 to 24 feet with minimal shoulders and a posted speed limit of 35 MPH. The proposed project will provide an improved link between the existing 3-lane segments immediately north and south of the project. The project includes the installation of new traffic signals at the East Aiken Road and Old Henry Road intersections and incorporates shared-use facilities for pedestrian and bicycle use. The proposed roadway section is depicted in EXHIBIT 2 at the top of the next page. After construction is completed, the roadway will be incorporated into the state highway system as KY 3084. KY 3084 will begin at the intersection with US 60 (Shelbyville Road), continuing along North English Station Road and Old Henry Road to the Oldham County Line. There is a future project to continue the route, KY 3084, with its eventual termination at KY 362 in Oldham County.



3084

(60)

	Authorized	Authorized	Authorized	Estimated	
Phase	FY 2013	FY 2014	FY 2017	FY 2020	Total
Right-of-Way	\$1,000,000		\$1,200,000		\$2,200,000
Utility		\$1,365,000	\$450,000		\$1,815,000
Construction				\$6,400,000	\$6,400,000

District 5 Office 8310 Westport Road P.O. Box 22129 Louisville, KY 40242-3042

Telephone: (502)-210-5400 (502)-210-5494 Fax: E-mail: Keith.Downs@ky.gov

COX SWIM CLUB BOUNDARY 4 CONT Shared-Use Path Crossing at Signalized Intersection WARNING SIGNALS will be updated at RJ Corman railroad crossing.

And the Market And And