

HIGHWAY PLAN 2024-2030



Andy Beshear, Governor of the Commonwealth of Kentucky



Andy Beshear GOVERNOR

Jim Gray SECRETARY

200 Mero Street Frankfort, Kentucky 40601

TO: Recipients of the 2024 Governor's Recommended Highway Plan

On behalf of Governor Andy Beshear, the Kentucky Transportation Cabinet (KYTC) is pleased to present the 2024 Governor's Recommended Highway Plan. As Required by the Kentucky Revised Statues, Chapter 176, the Governor's 2024 Recommended Highway Plan is the means by which major highway improvement projects for the next six years are recommended for consideration by the Kentucky General Assembly during the 2024 Legislative Session. The Governor's 2024 Recommended Highway Plan outlines scheduled highway project activities for FY 2024 through FY 2030.

The Kentucky Transportation Cabinet's mission is to provide a safe, efficient, environmentally sound, and fiscally responsible transportation system that delivers economic opportunity and enhances the quality of life in Kentucky. In developing Kentucky's 2024 Recommended Highway Plan, KYTC is using highway system performance data to address bridge and pavement needs determined through "asset management" scenario planning. Alongside the use of KYTC's SHIFT (Strategic Highway Investment Formula for Tomorrow) mechanism for ranking proposed highway mobility projects across the state, the 2024 Recommended Highway Plan is largely a data-driven document, seeking to balance priority existing system investments with needed safety, regional access, and economic development projects located across the Commonwealth.

The plan provides almost \$600 million/year in state and federal funding to help address the backlog of needed pavement repairs and deficient bridges. Through the SHIFT Process, KYTC worked with legislators, Area Development Districts (ADDs), and Metropolitan Planning Organizations (MPOs) to weigh the relative need of individual projects. The SHIFT prioritization tool used technical data analyses to produce relative scores for projects being considered for the Highway Plan and was augmented by those local discussions. The SHIFT input factored prominently in the determination of mobility projects to be considered for inclusion in this edition of the Highway Plan, but engineering judgement and KYTC's long-range vision and goals also contributed significantly to the ultimate prioritization of Highway Plan investments.

The 2024 Governor's Recommended Highway Plan is based on \$950 million in anticipated state revenues and \$7.7 billion in federal-aid highway program funding and required state matching funds from 2025 through 2030. Those federal dollars are based on the



Bipartisan Infrastructure Law (BIL) enacted by Congress in November 2021. The new federal law reauthorized existing federal transportation programs and provided numerous opportunities for competitive discretionary highway grant funding. It is KYTC's goal to continue to compete favorably for those grants to help fund some of our larger projects while also working closely with local governments to aggressively pursue grant funds for locally important projects.

It should also be noted that Calendar Years 2021 through 2023 have seen rapid increases in project costs across the transportation spectrum due to pandemic-related inflation and supply chain woes. Combined with the federal requirements for dedicated state matching funds for most federal projects, KYTC has also been experiencing fewer 100% state-funded project opportunities in recent years. The Highway Program is becoming increasingly federalized and those federal projects must ultimately be part of a fiscally balanced Statewide Transportation Improvement Program (STIP) for Kentucky.

Even with the fiscal and economic uncertainties associated with the production of this document, the 2024 Governor's Recommended Highway Plan provides a core group of projects designed to responsibly address infrastructure priorities across Kentucky for the next six years. The Kentucky Transportation Cabinet is proud to present this fiscally appropriate, regionally diverse, prioritized highway program.

Sincerely,

Jim Gray



KENTUCKY 2024 RECOMMENDED HIGHWAY PLAN

For a digital copy, please visit transportation.ky.gov/Program-Management

"To provide a safe, efficient, environmentally sound and fiscally responsible transportation system that delivers economic opportunity and enhances the quality of life in Kentucky."

JANUARY 2024



KENTUCKY TRANSPORTATION CABINET DEPARTMENT OF HIGHWAYS 2024 RECOMMENDED HIGHWAY PLAN

TABLE OF CONTENTS

NARRATIVE

- I. INTRODUCTION: FACTORS AFFECTING THE 2024 RECOMMENDED HIGHWAY PLAN
 - A. Asset Management and Performance: KYTC's Investment in Bridges and Pavements
 - B. Capacity Improvements: KYTC's Investment in Priority System Upgrades
 - C. "ZVARIOUS" Funding: KYTC's Investment in Ongoing Program Activities
- II. ENVIRONMENTAL UPDATE
- III. REVENUE ESTIMATES AND ASSUMPTIONS
 - A. Federal Revenue Projections
 - B. State Project Funding Projections
- IV. KYTC MEGA PROJECTS
- V. HISTORIC CONSTRUCTION AWARDS
- VI. PROGRAM CONTINUITY

PROJECT LISTING

- I. EXISTING HIGHWAY ASSET MANAGEMENT PROJECTS
- II. HIGHWAY IMPROVEMENT PROJECTS
- III. "ZVARIOUS" PROJECTS

LIST OF FIGURES

FIGURE 1: 2024 HIGHWAY PLAN FUNDING LEVELS, OVERALL STATE AND FEDERAL

FIGURE 2: 2024 HIGHWAY PLAN FUNDING LEVELS, FEDERAL PROGRAM BREAKDOWN BY YEAR

FIGURE 3: ROAD FUND AND FEDERAL DEBT SERVICE

FIGURE 4: HISTORIC CONSTRUCTION AWARDS







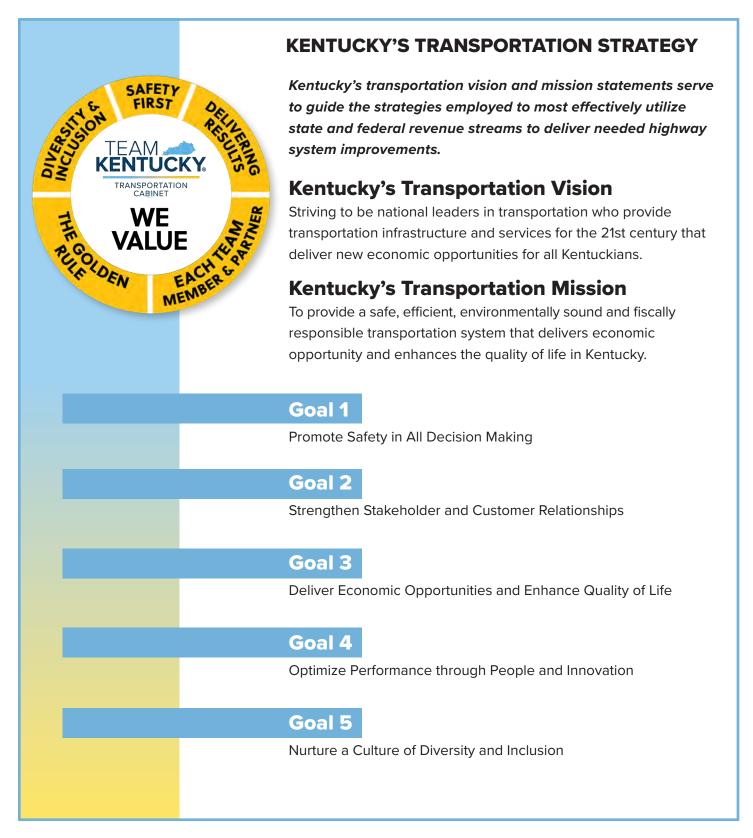
I. Introduction

Factors Affecting the 2024 Recommended Highway Plan

The development of the Biennial Highway Plan and the recommended projects for the four years beyond the upcoming biennium constitute Kentucky's six-year highway plan. Highway system asset management and performance measures are used to prioritize projects involving pavement, bridge, and guardrail needs, while safety improvements, economic growth, traffic congestion, and new connectivity projects across the Commonwealth are prioritized through other methods. The costs of these investments are weighed against the anticipated annual state and federal funding and every effort is made to fiscally balance both the recommended Biennial Highway Plan and the out-four-years of the Highway Plan. In accordance with KRS 48.110 (6) (f) and 176.430, the Governor typically submits the Recommended Highway Plan to the Kentucky General Assembly in January of each even-numbered year, and as the chart below illustrates, the General Assembly deliberates over, and ultimately enacts, a highway plan on or before April 15 with the final published version of the enacted highway plan made available by KYTC in June of each even-numbered year.



The 2024 Governor's Recommended Highway Plan is a practical action guide to support the Commonwealth's goal of building a better Kentucky through transportation. The journey is the safest when the roadmap is the clearest and this plan proposes effective ways to invest state and federal dollars to maintain and build our transportation system. With all users in mind, Kentucky's vision, mission, and goals for its highway system are as follows:



As KYTC recommends highway projects and programs that align with Kentucky's vision and mission, it is critical that KYTC makes every effort to address its existing backlog of pavement and bridge needs while pursuing highway improvement projects that provide enhanced roadway safety, improved regional access, and increased economic opportunity for each geographic region of Kentucky.

The 2024 Governor's Recommended Highway Plan is divided into three distinct focus areas to stress the commitment toward **Asset Management** (taking care of the existing roads and bridges), **Capacity Improvements** (providing new and wider roads to handle future traffic), and a "**ZVARIOUS**" category of funding necessary to honor past funding commitments and support various ongoing program activities. The following sections outline each of these focus areas.

Accordingly,
the Governor's
Recommended 2024
Highway Plan is divided
into three distinct
focus areas to enable
the Kentucky General
Assembly to appreciate
our commitment to
the following sections
outlined in each of
these focus areas.



Asset Management and Performance:

KYTC's Investment in Bridges and Pavements(taking care of Kentucky's existing roads and bridges)

B

Capacity Improvements: KYTC's Investment in Priority System Upgrades

(providing new and wider roads to handle Kentucky's future traffic)



"ZVARIOUS" Funding:

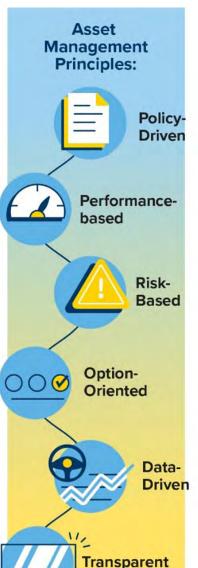
KYTC's Investment in Ongoing Program Activities

(A category of funding necessary to honor past funding commitments and support various ongoing program activities.



ASSET MANAGEMENT AND PERFORMANCE:

KYTC's Investment in Bridges and Pavements



Kentucky's transportation network provides a critical connection between people and businesses within the Commonwealth.

To maintain its assets responsibly, KYTC has made a strong commitment to ongoing investments to preserve asset conditions and system performance as cost-effectively as possible. This approach reflects the Cabinet's strong commitment to its Transportation Asset Management (TAM) framework, which:

- Links planned investments to performance expectations.
- Extends the service life of the transportation system economically using low-cost treatments early in an asset's service life
- Reduces agency risk and exposure from unplanned events such as flooding.
- Enhances system resilience.

KYTC's Performance-Based Approach

KYTC's Performance-Based Approach to managing its pavements and bridges relies on performance measures to monitor system performance, identify needs, and develop investment priorities. As part of this process, KYTC establishes goals that represent the desired state of good repair for its entire state-managed transportation system. These performance measures are also used to establish budget requirements and life cycle plans for pavement and bridge preservation. Since pavements and bridges represent the Commonwealth's largest capital investment and one of the largest components of Kentucky's public wealth, preserving these assets effectively is a top priority.



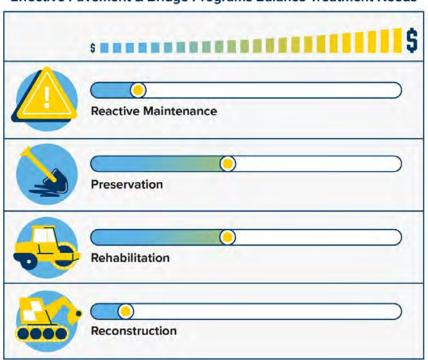


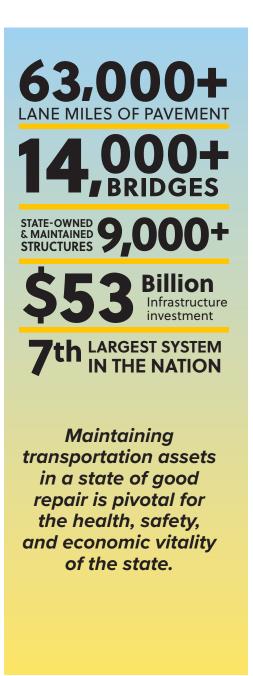
Hal Rogers Parkway between Manchester and Perry Counties Photo by Les Nicholson

Best Combination of Treatments

The Six Year Plan Presents the Best Combination of Treatments for assets to manage the transportation network. KYTC allocates available funding to programs to maintain and improve pavement and bridge conditions based on an analysis of current condition and the estimated life cycle needs. Using life cycle planning, KYTC evaluated the best combination of treatments over an analysis period to extend asset service life as cost-effectively as possible. Life cycle planning recognizes that the balanced selection of treatments slows deterioration and minimizes risk to the traveling public.

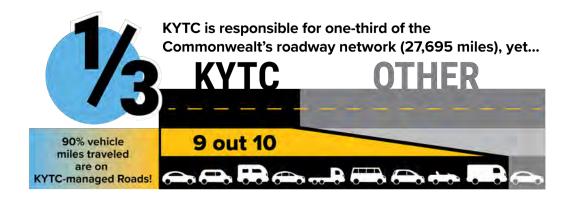
Effective Pavement & Bridge Programs Balance Treatment Needs



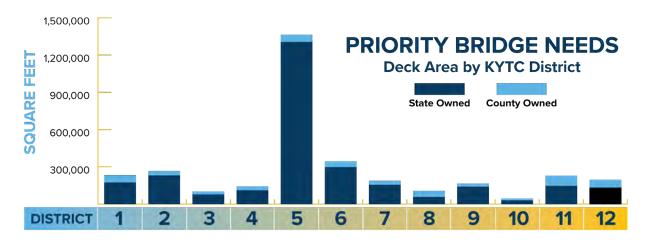



INVESTMENT STRATEGY

While KYTC's planned investment strategies make the best use of available funding, the level of funding is not adequate to achieve its desired state of good repair. Approximately 5% of the bridge inventory across the Commonwealth is currently in Poor condition. As time goes by, deterioration will continue, and that percentage will rise. KYTC has decided to be proactive on state-owned bridges by spending enough on replacements and rehabilitation to slow the rate of deterioration and to reduce the percentage of bridges in Poor condition. Improving/maintaining integrity of structures will reduce risk of weight restrictions that limit the movement of emergency response, snow-plows, freight, and other heavy vehicles. Pavement conditions are also expected to improve by implementing the life cycle strategies recommended in the TAM.



The Performance Investment Projects allow KYTC to Actively Manage Transportation Assets as conditions, economics, and events change the needs and benefits. These projects are aimed at investing available funding effectively to address short-, medium-, and long-term agency priorities to ensure that planned expenditures are aligned with the Cabinet's strategic objectives.





CAPACITY IMPROVEMENTS:

KYTC's Investment in Priority System Upgrades



Complete Streets Project - Kentucky Street in Bowling Green

To assist in the prioritization of highway capacity and improvement needs, KYTC developed a prioritization tool entitled the Strategic Highway Investment Formula for Tomorrow (SHIFT). The SHIFT process is a data-driven, objective, and collaborative approach to developing a geographically sensitive, data-informed highway plan. SHIFT was developed by KYTC through concerted interaction with the Cabinet's planning partners. During each highway plan cycle, KYTC continually seeks to improve SHIFT and its associated processes, always working to ensure that it employs the most current and effective technical methodologies.

An effective highway program must support all areas of system performance in a strategic way. Effective performance management requires an understanding of the interconnection between performance areas. Maximizing asset conditions at the expense of needed investments in the other performance areas would not lead to the best overall system performance. The SHIFT program is designed to address the connection between multiple performance areas. This system is a needs-based approach used to rank potential highway improvement projects by KYTC highway district for inclusion in the Highway Plan. The SHIFT formula is an objective process that uses data on safety, congestion, asset management, economic growth, and benefit-cost ratios to rank potential projects relative to others.

KYTC starts with a list of projects previously identified by state and local transportation leaders (ADDs, MPOs, and KYTC Districts). To move forward, projects must either be sponsored by local transportation leaders or be committed projects (those listed in the previous Highway Plan). KYTC districts coordinate with MPOs, ADDs, and state and local officials to ensure their priorities are considered.

KYTC Highway Plan projects are scored by SHIFT based on seven key attributes:





The SHIFT process evaluates potential project types including large scale safety improvements, road widening, reconstruction, construction of new routes, and interchange improvements. Projects outside the SHIFT process include pavement and bridge asset management projects, rural and secondary road projects, maintenance projects, and a variety of projects scheduled to use federally dedicated funds.

SHIFT key attributes are scored based on the following: Safety scores are calculated using the project location crash history and current roadway characteristics. Congestion scores are based on vehicle hours of delay. The economic growth score considers increased accessibility to jobs by decreasing travel times as a result of the project. The benefit-cost ratio represents the calculated benefits derived from anticipated travel-time and crash reduction savings divided by the project cost. The asset management component considers bridge and pavement needs within the project limits addressed by the proposed project. The resilience measure prioritizes critical roadways to ensure the continued flow of people and goods. The non-motorized mobility component considers proposed project improvements that include dedicated facilities for pedestrians, bicyclists and other non-motorized modes of travel.

The SHIFT prioritization process acknowledges current highway funding shortfalls, and offers a reliable, balanced approach to project prioritization, selection, and scheduling to use when applying state and federal highway funding across Kentucky's highway system. It is important to acknowledge as KYTC continues to transition to institutionalized data-driven processes, other information is necessary to consider alongside SHIFT scoring to develop a recommended highway plan. These considerations include investments-to-date and associated impacts to communities, fulfillment of previous Highway Plan commitments, the recognition of new transportation priorities designated by Congress through the Bipartisan Infrastructure Law, and completion of significant highway and transportation corridors across Kentucky.





"ZVARIOUS" FUNDING:

KYTC's Investment in Ongoing Program Activities

The "ZVARIOUS" section of the Highway Plan is a long-standing element of KYTC's biennial presentation of highway needs to the Kentucky General Assembly. In the early days of the Highway Plan, technology was limited and the way that these various program commitments were listed at the end of the alphabetical county-by-county listing of projects was to add a "Z" to the "Various County" identification for these programs. Over time, the "ZVARIOUS" heading has become accepted Highway Plan nomenclature.


Found under its own tab in this booklet, the **ZVARIOUS section** of this Highway Plan addresses programmatic needs and commitments, all designed to provide essential flexibility in implementing the upcoming biennial highway program.

Each of the these activities is a critical part of KYTC's annual highway construction program. The funds represented give KYTC the flexibility to react immediately to unanticipated bridge and pavement needs, as well as be in position to utilize federal and state funding as it becomes available for the indicated actions.

- Emergency bridge repair and replacement funding
- » Anticipated federal funding for Intelligent Transportation Systems (ITS) activities
- Anticipated annual Transportation Alternatives Program (TAP) funding
- Anticipated annual Congestion Mitigation and Air Quality (CM) funding
- Emergency pavement repair and rehabilitation funding
- Statewide federal bridge inspection funding
- Statewide federal Railroad Protective Devices (RRP) funding
- Statewide highway project design funding to support the state and federal highway programs
- Statewide replacement of bridge navigational lighting for safety purposes
- » Border State commitments to major river bridge repairs
- » Statewide rockfall and landslide mitigation and repair projects
- » Statewide rest area maintenance
- Statewide initiatives to enhance truck parking at rest areas, welcome centers, and weigh stations
- Statewide federal Highway Safety Improvement Program (HSIP) funding
- Statewide federal and state funding for HSIP projects for highway safety near schools
- Statewide funding for bridge scour mitigation activities
- Statewide funding for the Kentucky-specific Americans with Disabilities Act (ADA) transportation plan implementation activities
- Statewide funding for federal Carbon Reduction Program
- Statewide funding for federal Protect Formula Program
- Statewide funding for Electric Vehicles Charging Infrastructure Program
- Annual federal payback commitments for GARVEE Bonds used to support previously authorized and upcoming Highway Plan projects

II. Environmental Update

Kentucky's Anti-degradation Policy Implementation Methodology contained in 401 KAR 10:030 requires that all project development activities address the protection of water resources. The regulation recognizes the Kentucky General Assembly's authority for approval of projects in the highway plan. Projects are included in the highway plan only after a measured decision that the project enhances the quality of life, vitality of the Commonwealth and promotes the public good. The provisions of the amended regulation specify that inclusion of a project in the highway plan satisfies the requirements for conducting an anti-degradation socioeconomic benefit demonstration. Inclusion of a project is an indication of the General Assembly's conclusion that the reduction in water quality that may occur as a result of the project is acceptable given the socioeconomic benefits to be derived. Citizens who may be concerned about the potential of a project to affect water quality should provide information to their legislator for consideration when evaluating projects for inclusion in the highway plan.

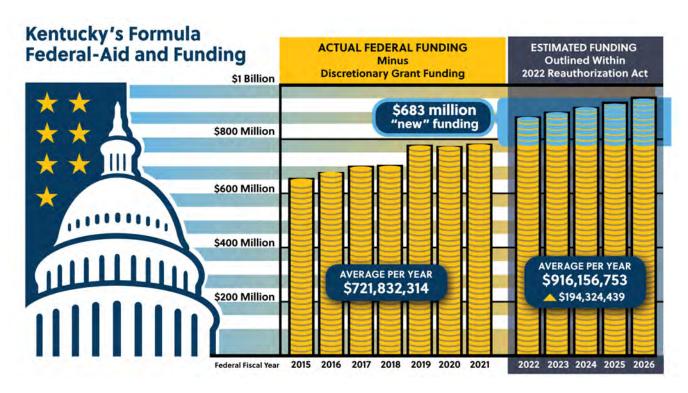


Ecologists conducted a bat survey under a KYTC bridge that was repaired in 2021. The bridge was designed to create animal habitat for the gray bat, an endangered species. (Photo by Kaitlin Keane)



III. Revenue Estimates and Assumptions

The 2024 Governor's Recommended Highway Plan is based on the most recent federal and state revenue estimates. State and Federal revenue estimates have been assumed to be "flat-lined" from FY 2026 through FY-2030. Federal highway programs received a much needed boost through the Congressional passage of a new federal transportation authorization act, the Infrastructure Investment and Jobs Act (IIJA) of 2021, now called the Bipartisan Infrastructure Law (BIL). As the chart below shows, the BIL reauthorized federal formula highway funding at amounts that exceeded the previous authorization act by approximately \$683 million over the five-year life of the new act. These additional funds are spread throughout the formula federal-aid highway programs with dollars escalating each year. The average five-year formula funding to Kentucky under the BIL is \$916.2 million compared to the previous five-year "FAST Act" average formula funding level of \$721.8 million annually. While the BIL did increase federal formula program size by \$194.4 million, or about 27%, much of this increase was offset by post-COVID transportation sector cost increases and inflation. The BIL also provided a significant infusion of Federal General Fund dollars targeted toward fixing America's deficient bridges, including about \$88 million annually expected to be allocated to Kentucky.





In January 2023, President Joe Biden came to Covington, KY to present the Brent Spence Bridge Corridor Project with federal funding grants worth more than \$1.635 billion.
Joining him were Kentucky Gov. Andy Beshear, Ohio Gov. Mike DeWine, Kentucky U.S. Senator Mitch McConnell, former Ohio Senator Rob Portman, and Ohio Senator Sherrod Brown.

While the increase in formula federal-aid highway funding is certainly welcome, it should be noted that three new formula programs were also added by Congress. The first is a carbon reduction program ("CARB") to provide funding to states for activities that reduce carbon dioxide emissions from on-road highway sources. The second is a Promoting Resilient Operations for Transformative, Efficient, and Cost-Saving Transportation ("PROTECT") program to help states improve the resiliency of transportation infrastructure. The third is a formula allocation to assist each state in developing an Electric Vehicle (EV) charging network.

The BIL also provided discretionary transportation grant programs to be administered by the United States Department of Transportation (USDOT). These grant programs require the states to formally apply for the funds with USDOT determining the grant winners. The following are some of the key grant programs through which KYTC has applied/will be applying for project assistance:

- » The Multimodal Project Discretionary Grant Program (MPDG) which includes the National Infrastructure Project Assistance grants program (Mega*), the Nationally Significant Multimodal Freight and Highways Projects grants program (INFRA*) and the Rural Surface Transportation Grant program (Rural)
- The Rebuilding American Infrastructure with Sustainability and Equity (RAISE*)
- The Bridge Investment Grant Program (BIP*)
- The Electric Vehicle Charging and Fueling Infrastructure Grant Program
- » The PROTECT Grant Program (supplements the formula PROTECT Program)
- The Safe Streets and Roads for All Grant Program*
- » The Wildlife Crossings Pilot Grant Program*
- The Reconnecting Communities and Neighborhoods Grant Program*

*Denotes grant program from which Kentucky has received funding.

While KYTC cannot predict with certainty that it will receive USDOT federal discretionary grant funding, it will actively seek federal grant funding at every opportunity. Some of the larger projects for which grant funding will play a major role are the I-71/75 Brent Spence Bridge Corridor Project in Northern Kentucky, the I-69 Ohio River Crossing at Henderson-Evansville, and the completion of the 4-lane Mountain Parkway corridor along a new alignment from Sayersville to Prestonsburg. Kentucky and Ohio received \$1.6 billion in BIP and Mega Grant funding for the Brent Spence Bridge project in 2022, and MPDG applications have been submitted this year for the I-69 Ohio River Crossing and the Mountain Parkway Extension projects. Most recently, Kentucky and Indiana also submitted a BIP Grant request for the I-69 Ohio River Crossing project.

The 2024 Governor's Recommended Highway Plan is based on using the BIL authorized formula federal-aid funding projections for Kentucky as provided by the Federal Highway Administration (FHWA). These authorized funding levels were used to develop the funding chart in Figure 1 and are subject to the annual federal appropriations process. Congressional appropriators could change these numbers slightly but, at the time of this writing, FHWA's formula funding calculations represent the best estimate of annual federal funding through Federal FY-2026. For the purposes of this highway plan, the Federal FY-2026 funding levels have been extended through Federal FY-2030 at the Federal FY-2026 level.

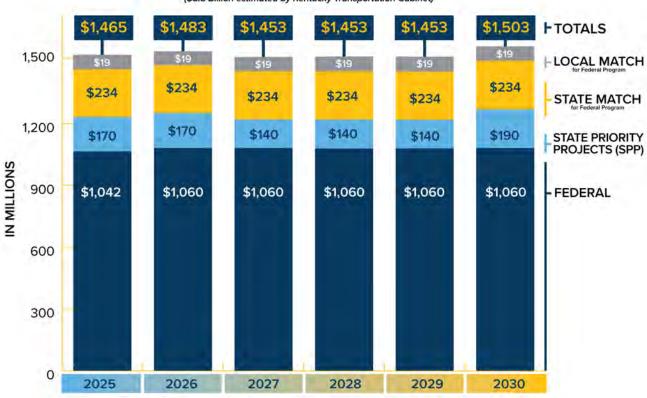
In preparing the 2024 Governor's Recommended Highway Plan, both federal and state revenue sources have been considered and the projected state and federal-aid highway funds made available to KYTC for major highway projects are displayed in Figure 1. Consistent with past trends and current forecasts, this edition of the Governor's Recommended Highway Plan is being developed on the basis of the most recent federal transportation authorization, the BIL Act, and state revenue estimates consistent with projections made by Kentucky's Consensus Forecast Group (CFG). The CFG is a committee of specially designated experts whose revenue forecasts are used by the Executive Branch and the General Assembly to craft the biennial state budget.

For this edition of the Governor's Recommended Highway Plan, FY-2025 through FY-2030 funding estimates total nearly \$8.8 billion, including \$6.4 billion in federal funds, \$1.4 billion in required state matching funds, \$114 million in local matching funds, and \$950 million in state construction funding expected to be available for state priority "SPP" projects. It is important to note that the ability of KYTC to provide the federally-required state matching funds and to undertake major state-funded projects is a function of available State Road Fund cash and requires the careful management of State Road Fund expenses. The Cabinet is committed to maintaining cash to a "floor" of \$100 million. The cash management process (as described in "Section II, Part B") currently yields daily cash balances for internal use and provides information for monthly meetings where estimated future cash outlays, including state matching funds for the federal-aid program, can be updated and project funding decisions can be refreshed. As KYTC has gained experience with this process, confidence has grown in both the methodology and the resulting cash flow decisions.

FIGURE 1

FEDERAL AND STATE HIGHWAY FUNDING LEVELS AVAILABLE FOR OBLIGATION FROM 2025 THROUGH 2030

(\$8.8 Billion estimated by Kentucky Transportation Cabinet)



A. Federal Revenue Projections

The FY 2025 - 2030 federal revenue forecasts are based on expected formula federal-aid allocations from the BIL Act through FY 2026 and straight-line projections for FY 2027 - FY 2030. The use of straight-line projections for FY 2027 through FY 2030 is a FHWA approved methodology for estimating revenue in years beyond the period covered by the current federal authorization act. Expected state-by-state levels of federal-aid highway funding under the BIL Act were calculated by FHWA and the resulting category-by-category formula funding amounts were provided through "apportionment tables" for each federal fiscal year.

Figure 2 shows the anticipated federal funding category target amounts used to fiscally balance the 2024 Governor's Recommended Highway Plan. The anticipated total formula federal-aid dollars and matching funds available to fund projects scheduled for FY 2025 through FY 2030 is expected to be about \$7.8 billion.

While the Governor's recommended 2024-2026 budget and out-year assumptions include sufficient state highway funding to match formula federal-aid dollars through FY-2030, the opportunity to apply for BIL competitive grant programs with matching requirements will be limited by state funding availability. The Brent Spence Bridge Corridor project federal competitive grant award benefitted from the devotion of \$200 million in additional state monies through the General Fund in the 2022-2024 budget. The Governor's 2024-2026 budget recommendation includes another \$300 million from the state General Fund to supplement the federal grant applications for the I-69 Ohio River Crossing at Henderson-Evansville, and the completion of the 4-lane Mountain Parkway corridor projects.

Another concern on the federal program side is the FHWA's expectation of "fiscal constraint" for the federal-aid highway element of the highway plan. The federal portion of the Highway Plan is required by federal law to be fiscally balanced. Immediately upon completion of the state legislative process, KYTC begins preparing the new Statewide Transportation Improvement Program (STIP). The new STIP will incorporate the federal projects from the 2024 Enacted Highway Plan and will be submitted to the Federal Highway Administration (FHWA) for approval. Fiscal constraint for federal-aid highway funding is an important consideration for federal agencies, and the STIP is the document through which fiscal constraint is measured. Any state legislative efforts that result in over-programming of the federal element of the highway plan cannot be accommodated by the federal rules governing the STIP process. Failure to gain FHWA approval of the STIP would result in the suspension of the annual federal-aid program and its approximate \$1.06 billion annual funding for Kentucky.

FIGURE 2

Name	BIPARTISAN INFRASTRUCTURE LAW FEDERAL-AID HIGHWAY TYPE OF FUNDING	PERCENT OF REQ. MATCHING FUNDS	FFY 2025	FFY 2026	FFY 2027	FFY 2028	FFY 2029	FFY 2030	COMBINED TOTALS
GAR	GARVEE BOND DEBT SERVICE FD53	TOLL CREDITS		70.0	70.0	12.0	0	0	222.0
NH	FEDERAL NATIONAL HIGHWAY SYSTEM FUNDS	20%	234.5	245.1	251.1	297.0	308.4	308.4	1,644.5
NHPM	FEDERAL NATIONAL HIGHWAY SYSTEM FUNDS FOR PAVEMENTS	20%	194.3	194.3	186.3	187.9	187.9	187.9	1,138.6
STP1	STP (5-200K Pop)	20%	14.0	14.6	14.6	14.6	14.6	14.6	87.0
STP2	STP (<5K Pop)	20%	28.7	29.8	32.2	43.1	43.1	43.1	220.0
STPF	STP Flex Funding	20%	51.3	67.8	67.6	56.7	56.7	56.7	356.8
STP3	STP (5-200K Pop) for Pavements	20%	6.8	6.8	6.8	6.8	6.8	6.8	40.8
STP4	STP (<5K Pop) for Pavements	20%	13.8	13.8	13.8	13.8	13.8	13.8	82.8
STP5	STP Flex Funding for Pavements	20%	24.7	10.3	10.4	21.4	21.4	21.4	109.6
BRO	BRO (BRIDGES ON SYSTEM)	20%	56.0	56.0	56.0	56.0	56.0	56.0	336.0
BRX	BRX (BRIDGES ON/OFF SYSTEM)	20%	45.3	45.3	45.3	45.3	45.3	45.3	271.8
BRZ	BRZ (BRIDGES OFF SYSTEM)	20%	13.8	13.8	13.8	13.8	13.8	13.8	82.8
FBP	FEDERAL BRIDGE PROGRAM	20%	80.0	80.0	80.0	80.0	80.0	80.0	480.0
FBP2	"FEDERAL BRIDGE PROGRAM (15% OFF SYSTEM BRIDGES)"	0%	14.0	14.0	14.0	14.0	14.0	14.0	84.0
RRP	SAFETY-RAILROAD PROTECTION	10%	1.9	1.9	1.9	1.9	1.9	1.9	11.4
RRS	SAFETY-RAILROAD SEPARATION	10%	1.9	1.9	1.9	1.9	1.9	1.9	11.4
SAH	"FEDERAL STP FUNDS DEDICATED TO HUNTINGTON/ ASHLAND (20% Local Match Required)"	20%	1.8	1.8	1.8	1.8	1.8	1.8	10.8
SHN	"FEDERAL STP FUNDS DEDICATED TO HENDERSON (CARRY FORWARD AND 20% Local Match Required)"	20%	0	0	0	0	0	0	-
SLO	"FEDERAL STP FUNDS DEDICATED TO LOUISVILLE (20% Local Match Required)"	20%	26.3	26.8	26.8	26.8	26.8	26.8	160.3
SLX	"FEDERAL STP FUNDS DEDICATED TO LEXINGTON (20% Local Match Required)"	20%	7.7	7.8	7.8	7.8	7.8	7.8	46.7
SNK	"FEDERAL STP FUNDS DEDICATED TO NORTHERN KENTUCKY (20% Local Match Required)"	20%	8.4	8.6	8.6	8.6	8.6	8.6	51.4
APD	FEDERAL APPALACHIAN DEVELOPEMENT HIGHWAYS	20%	14.0	14.0	14.0	14.0	14.0	14.0	84.0
SAF	FEDERAL HIGHWAY SAFETY IMPROVEMENT PROGRAM (HSIP)	10%	55.7	56.9	56.9	56.9	56.9	56.9	340.2
СМ	"CONGESTION MITIGATION/AIR QUALITY (20% Local Match Required)"	20%	15.8	16.2	16.2	16.2	16.2	16.2	96.8
ТАР	"FEDERAL TRANSPORTATION ALTERNATIVES PROGRAM (20% Local Match Required)"	20%	12.1	12.3	12.3	12.3	12.3	12.3	73.6
CARB	CARBON REDUCTION PROGRAM	20%	22.8	23.3	23.3	23.3	23.3	23.3	139.3
PROT	PROTECT FORMULA PROGRAM	20%	25.9	26.5	26.5	26.5	26.5	26.5	158.4
IF	INNOVATIVE FINANCING	20%	Driven By Financial Analyses						
	COMBINED TOTALS		1,042	1,060	1,060	1,060	1,060	1,060	6,341

Note:

- 1. Mandated GARVEE Bond Debt Service Payments for FFY 2025 through FFY 2030.
- 2. Previously set-aside upfront "Toll Credits" are used as state match on GARVEE Bond Debt Service Payments as outlined within agreement with GARVEE Bond Holders and with FHWA.
- 3. No remaining "Toll Credits" available for required state match on new federal funding obligations during FFY 2025 through FFY 2030.
- 4. The FBP and FBP2 "Federal Bridge Program" funding is funding through National General funds, not through Highway Trust Funds.

B. State Project Funding Projections

A forecast of \$2.35 billion in state road fund cash is expected to be available to support new state-funded highway plan project obligations between FY-2025 and FY-2030. This amount is based on the projected state road fund revenue minus the non-federal state funded fixed budgetary costs and remaining expenditures of currently authorized projects not yet completed. The projected available state road fund cash is based upon a number of assumptions about project cost payouts, revenues accruing to the Road Fund, non-Six-Year Plan costs, state bond debt service payments, unexpected cost increases, and project change orders. Actual decisions about when to obligate state project dollars and how much state project work can be afforded at any point will be made by the Secretary of Transportation and based on monthly cash management evaluations received from KYTC's Authorization Review Team (ART).

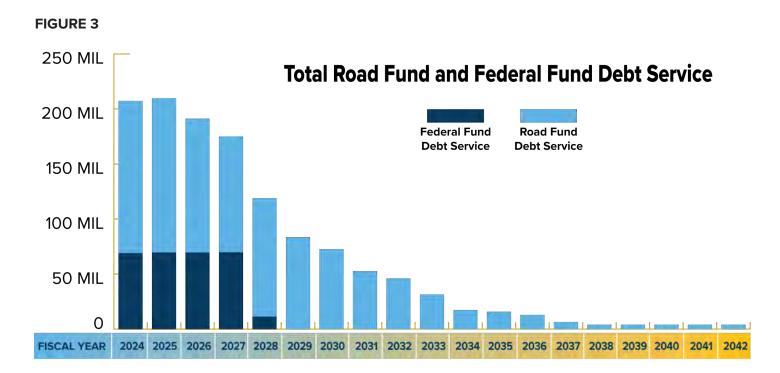
The ART consists of the Cabinet's Secretary, Deputy Secretary, the State Highway Engineer and deputies, and the KYTC Budget Director. These individuals work closely together to monitor the state funding cash balance, meeting monthly to carefully evaluate actual expenditures for the prior month and planned expenditures for upcoming months relative to future fiscal capacity calculated from ongoing project and program cost projections. Every planned, state-funded project funding decision undergoes a rigorous two-part assessment in which the following questions are asked: (1) Is the project ready to move forward from the project development standpoint? (2) Can KYTC afford to move the project forward considering the cash flow implications of doing so? Only a satisfactory response to both questions permits a project to move forward in the funding process.

The ART provides approval for authorization of state and federal funding for preconstruction phases of projects, for awards of construction phases, system preservation activities, and other highway program activities. The ART takes the necessary steps to assess all planned program outlays and manage cash flow.

In summary, KYTC's current projection of state road fund revenues available for state project obligations for the Highway Plan's "SPP" projects and state matching funds for the federal-aid highway funding program are as follows:

FISCAL YEAR	State Matching Requirement	SPP Project Dollars
FY-2025	\$234 million	\$170 million
FY-2026	FY-2026 \$234 million \$170 mill	
FY-2027	\$234 million	\$140 million
FY-2028	FY-2028 \$234 million \$140 r	
FY-2029	\$234 million	\$140 million
FY-2030	\$234 million	\$190 million
Total	\$1.4 Billion	\$950 Million

As shown in Figure 3, the current federal and state road fund debt service totals approximately \$1.3 billion over the life of the bonds (2024 through 2042).



Total Debt Service (principal and interest) is approximately \$1.3 billion over the life of the Bonds.

*Does not include Federal Fund and Road Fund debt service for about \$150 million in authorized but unissued debt for GARVEE bonds but does include Road Fund debt service for \$12.5 million in authorized but unissued debt for the KDLIS driver licensing program.

IV. Kentucky Mega Projects

Brent Spence Bridge Project

KYTC has worked alongside the Ohio Department of Transportation (ODOT) for many years to pursue funding for a project to provide relief from the traffic congestion that has been a major chokepoint for freight movement in the I-71/75 Corridor that crosses the Ohio River. With the recent passage of the BIL Act, the states were elated to see that Congress determined the Brent Spence Bridge freight chokepoint as a major infrastructure problem that the nation must solve. In 2022, KYTC and ODOT were provided \$1.6 billion in federal grant funding under the BIL Act to offset a large portion of the project's cost. The \$3.3 billion project will provide a companion bridge for the Brent Spence Bridge and rework the bridge approaches on both sides of the river to achieve the freight capacity so desperately needed at this location. Kentucky's share of the estimated cost of the Brent Spence Bridge Project is estimated at \$1.5 billion. The federal grant funding will cover \$778 million of KYTC's project costs with \$285 million in regular matched federal NH Funds, \$250 million of state General Fund money, and \$195 million of state matching funds to meet the current costs. There is \$150 million of GARVEE bonds in the 2024 Enacted Highway Plan to cover additional costs necessary to move this project toward construction using design-build techniques that have proven successful on other large Kentucky projects.





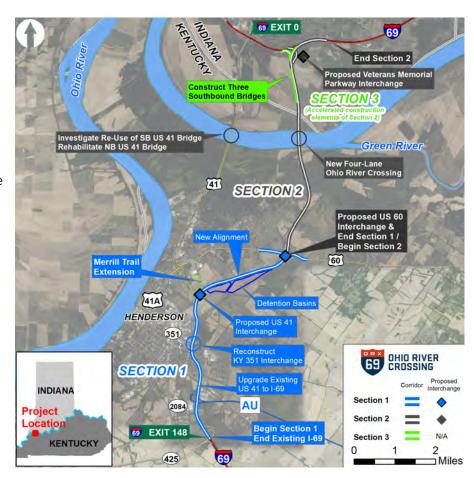


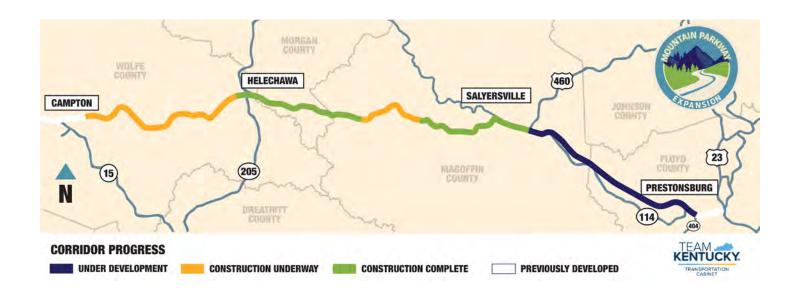


I-69 Ohio River Crossing Project

KYTC is working closely with Indiana to fund the remainder of the new I-69 bridge and approaches at the Ohio River between Henderson and Evansville. Each state is currently engaged in building approach work on its respective side of the Ohio River with KYTC having "Section 1" under construction from the Henderson Bypass to US 60, and the Indiana Department of Transportation (INDOT) having just recently let to construction "Section 3" of the project which ties into existing I-69 at Evansville. It is anticipated that the Ohio River crossing ("Section 2") will be ready to move to construction around the Year 2027, or sooner if federal grant funding is received. To that end, KYTC and INDOT have jointly applied for \$632 million in federal Multimodal Program Discretionary Grant (MPDG) and federal Bridge Investment Program (BIP) grant funding to help offset project cost requirements. The result of the federal MPDG grant selection process will not be known until until early 2024, with the BIP announcements not anticipated until spring 2024.

Kentucky's share of the funding necessary to develop the river crossing, "Section 2", component of the project is \$486 million. KYTC currently has pledged \$142 million of matched federal NH Funds and is looking to use a combination of significant federal grant funding, state General Fund monies, and GARVEE Bonds alongside Indiana's cost share to complete the 1-69 Ohio River crossing. Inflation, financing, and interest could increase these costs, but the states are committed to seeing the project through to completion. When the Ohio River crossing is complete, Kentucky and Indiana will have completed the construction of I-69 from the Tennessee Border all the way to Indianapolis.





Mountain Parkway Expansion

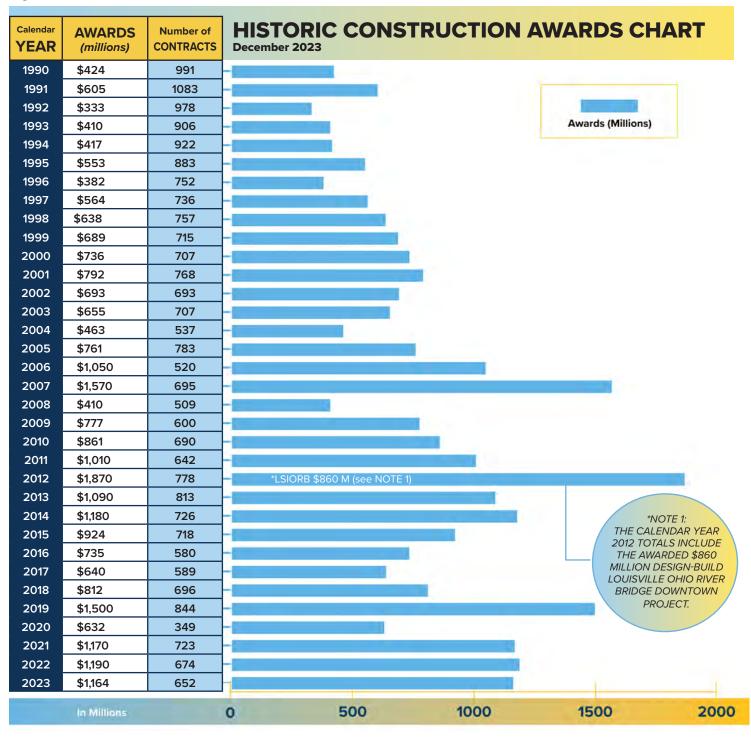
KYTC initiated work to 4-lane the Mountain Parkway from Campton through Salyersville (orange and green sections on the map below) in 2014. The final segments of that section of the parkway are currently under construction. Consideration has now shifted to extending the Mountain Parkway as a modern 4-lane facility eastward to Prestonsburg. The extension from Salyersville to Prestonsburg (see the blue line above) would complete the vision of a 4-lane highway connection all the way from I-64 at Winchester to the US 23 Corridor at Prestonsburg. The 2022 Enacted Highway Plan provided funding to initiate the Mountain Parkway Extension project, and a design-build team has been selected to develop the project. The project is to be located on new alignment north of the existing route at an estimated cost of \$403 million. KYTC has allocated \$117 million of matched federal NH Funds and expects to use a combination of a significant federal grant, state General Fund monies, and GARVEE Bonds to round out the costs for the project. KYTC has submitted an application requesting \$216 million of federal MPDG funding which would go a long way toward meeting the project's cost requirement. The result of the federal MPDG grant selection process will not be known until early 2024.



V. Historic Construction Awards

Over the past 30 years, KYTC's ability to deliver needed construction projects for the citizens of Kentucky has ebbed and flowed in accordance with available state and federal funding dedicated to that purpose. As the chart below indicates, recent years have seen the calendar-year construction awards vary from year-to-year with the highest years representative of funding for major projects, most notably the Louisville and Southern Indiana Ohio River Bridges project in 2012. KYTC works to deliver a consistent annual program of lettings, thereby ensuring its appropriate contribution to Kentucky's economy.

Figure 4



VI. Program Continuity

The 2024 Governor's Recommended Highway Plan represents a major step toward achieving Kentucky's transportation vision, mission, and goals. As we look ahead to both Congressional and state legislative expectations for our highway program, KYTC must protect past investments in the existing highway system by at least maintaining the total funding made available for roadway pavements and bridges. Using performance and data-driven pavement and bridge prioritization processes, \$3.2 billion of state and federal-aid funding is allocated in this plan for FYs 2025 through 2030 toward preserving Kentucky's existing road and bridge infrastructure. This amount represents about 40% of the total funding expected to be available through the Year 2030, an amount consistent with the 2022 Enacted Highway Plan.

The remainder of the funds allocated for use in this highway plan upgrade the existing highway system by enhancing roadway safety, relieving traffic congestion, widening existing routes for freight accommodation, or completing roadway connections that will bring economic opportunity to the Commonwealth. In addition to the regular state and federal funding made available through the federal government's recent enactment of the Bipartisan Infrastructure Law (BIL) and the state legislature's enactment of the previous highway plan, the BIL Act created many new sources of competitive federal grant funding that Kentucky has demonstrated it is prepared to pursue. The 2024 Governor's Recommended Highway Plan references pursuing those grant programs for significant funding for the construction of the I-69 Ohio River Crossing (ORX) project and the completion of the Mountain Parkway Extension in Eastern Kentucky. KYTC is using the experience gained from the successful application developed by Kentucky and Ohio through which the states were awarded a \$1.6 billion federal grant for the Brent Spence Bridge freight capacity improvement. There are many other projects across Kentucky that state and local governments are coordinating efforts to pursue federal grant funding in the months ahead as we all seek to bring those additional federal funds to Kentucky projects.

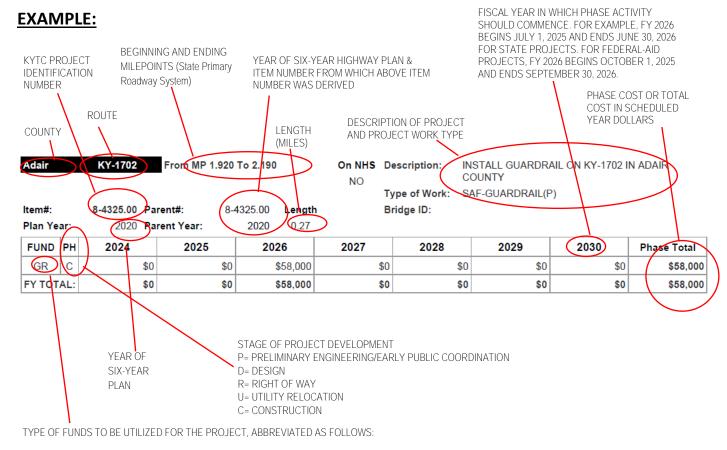
To quote Kentucky's Transportation Strategic Plan, "A good plan is like a road map - the journey is the safest when the road map is the clearest." The 2024 Governor's Recommended Highway Plan presents a clear path forward that provides both essential highway system investments and enhanced future opportunities for the economy and quality of life for Kentucky's citizens.





EXISTING HIGHWAY ASSET MANAGEMENT PROJECT LISTING

KEY TO INTERPRETING THE INFORMATION PRESENTED FOR HIGHWAY PLAN PROJECTS



Federal Appalachian Development Highways	APD	Safety - Railroad Separation	RRS
Federal Bridge Replacement - On System	BRO	Federal Safety Funds	SAF
Federal Bridge Replacement - On/Off System	BRX	Federal STP Funds Dedicated to Huntington/Ashland	SAH
Federal Bridge Replacement - Off System	BRZ	Federal STP Funds Dedicated to Henderson	SHN
Carbon Reduction Program	CARB	Federal STP Funds Dedicated to Louisville	SLO
Congestion Mitigation/Air Quality	CM	Federal STP Funds Dedicated to Lexington	SLX
Electric Vehicles Charging Infrastructure	EV	Federal STP Funds Dedicated to Northern Kentucky	SNK
Federal Bridge Program	FBP	State Construction Funds	SPP
Federal Bridge Program Second Tier	FBP2	Federal Statewide Transportation Program Funds	STP
Garvee Bond Debt Service	GAR	STP (5-200K Pop) (Not for bridge projects and not for pavement projects)	STP1
Guardrail	GR	STP (<5K Pop) (Not for bridge projects and not for pavement projects)	STP2
Innovative Financing	IF	STP (5-200K Pop) for Pavements	STP3
Federal National Highway System	NH	STP (<5k Pop) for Pavements	STP4
Federal National Highway System Funds for Pavement Management	NHPM	STP Flex Funding for Pavements	STP5
Protect Formula Program	PROT	STP Flex Funding (Not for bridge projects and not for pavement projects)	STPF
Safety - Railroad Protection	RRP	Federal Transportation Alternatives Program	TAP

Adair KY-1702 From MP 1.920 To 2.190 INSTALL GUARDRAIL ON KY-1702 IN ADAIR On NHS Description:

COUNTY NO

SAF-GUARDRAIL(P) Type of Work:

8-4325.00 Bridge ID: Item#: 8-4325.00 Parent#: Length

Plan Year: 2020 Parent Year: 2020 0.27

FUND	РН	2024	2025	2026	2027	2028	2029	2030	Phase Total
GR	С	\$0	\$0	\$58,000	\$0	\$0	\$0	\$0	\$58,000
FY TO	ΓAL:	\$0	\$0	\$58,000	\$0	\$0	\$0	\$0	\$58,000

KY-80 Adair From MP 21.384 To 21.406 BRIDGE PROJECT IN ADAIR COUNTY ON On NHS Description:

(001B00013N) KY-80 AT RUSSELL CREEK NO

Type of Work: AM-BRIDGE (P) 001B00013N Item#: 8-10047.00 Parent#: 8-10047.00 Length Bridge ID:

2022 Parent Year: Plan Year: 2022 0.02

FUND	РН	2024	2025	2026	2027	2028	2029	2030	Phase Total
BRX	D	\$0	\$0	\$0	\$0	\$0	\$0	\$187,000	\$187,000
BRX	С	\$0	\$0	\$0	\$0	\$0	\$0	\$1,870,000	\$1,870,000
FY TOT	AL:	\$0	\$0	\$0	\$0	\$0	\$0	\$2,057,000	\$2,057,000

Adair LN-9008 From MP 43.020 To 48.150 On NHS Description: ADDRESS CONDITION OF LOUIE B. NUNN CUMBERLAND PARKWAY FROM MILEPOINT YES

43.02 TO MILEPOINT 48.15

Type of Work: AM-PAVEMENT (PKY)(P)

Item#: 8-22207.00 Parent#: 8-22207.00 Length 2022 Parent Year: 2022 5.13 Plan Year:

FUND DU 0004 0005 0007 0000 ____

FUND	РН	2024	2025	2026	2027	2028	2029	2030	Phase Total
NHPM	D	\$0	\$0	\$0	\$0	\$0	\$0	\$428,868	\$428,868
NHPM	С	\$0	\$0	\$0	\$0	\$0	\$0	\$3,859,812	\$3,859,812
FY TOTA	AL:	\$0	\$0	\$0	\$0	\$0	\$0	\$4,288,680	\$4,288,680

Bridge ID:

LN-9008 Adair From MP 48.150 To 57.791 On NHS Description: ADDRESS CONDITION OF LOUIE B. NUNN CUMBERLAND PARKWAY FROM MILEPOINT YES

48.15 TO MILEPOINT 57.791

Type of Work: AM-PAVEMENT (PKY)(P)

Item#: 8-22208.00 Parent#: 8-22208.00 Length Bridge ID:

Plan Year: 2022 Parent Year: 2022 9.64

FUND	PH	2024	2025	2026	2027	2028	2029	2030	Phase Total
NHPM	D	\$0	\$0	\$0	\$0	\$0	\$0	\$805,988	\$805,988
NHPM	С	\$0	\$0	\$0	\$0	\$0	\$0	\$7,253,888	\$7,253,888
FY TOT	AL:	\$0	\$0	\$0	\$0	\$0	\$0	\$8,059,876	\$8,059,876

CR-1043 Allen From MP 4.810 To 4.818 On NHS Description: BRIDGE PROJECT IN ALLEN COUNTY ON

(002C00004N) JEFFERSON SCHOOL R AT NO DIFFICULT CREEK

Type of Work: AM-BRIDGE (P)

Item#: 3-10026.00 Parent#: 3-10026.00 Bridge ID: 002C00004N

Length 2022 Parent Year: 2022 0.01 Plan Year:

FUND	РΗ	2024	2025	2026	2027	2028	2029	2030	Phase Total
FBP2	D	\$0	\$0	\$0	\$0	\$102,465	\$0	\$0	\$102,465
FBP2	С	\$0	\$0	\$0	\$0	\$683,100	\$0	\$0	\$683,100
FY TOT	AL:	\$0	\$0	\$0	\$0	\$785,565	\$0	\$0	\$785,565

NO

Allen CR-1220

From MP 0.207 To 0.215

On NHS Description:

BRIDGE PROJECT IN ALLEN COUNTY ON

(002C00033N) PETROLEUM RD AT LITTLE

TRAMMEL CREEK

Type of Work: AM-BRIDGE (P)

Item#:

3-10028.00 Parent#:

3-10028.00 Length

Plan Year:

0.01

Bridge ID:

002C00033N

2022 Parent Year: 2022

FUND	РΗ	2024	2025	2026	2027	2028	2029	2030	Phase Total
FBP2	D	\$0	\$0	\$54,000	\$0	\$0	\$0	\$0	\$54,000
FBP2	С	\$0	\$0	\$500,000	\$0	\$0	\$0	\$0	\$500,000
FY TOT	AL:	\$0	\$0	\$554,000	\$0	\$0	\$0	\$0	\$554,000

Allen US-231 Allen US-31-E From MP 0.000 To 8.569

On NHS Description:

ADDRESS CONDITION OF US-231 FROM

MILEPOINT 0 TO MILEPOINT 8.569

From MP 0.000 To 8.607 YFS

AM-PAVEMENT (PRI)(P)

Item#: Plan Year: 3-20039.00 Parent#:

2024 Parent Year:

3-20039.00

Length

Bridge ID:

Type of Work:

Plan Ye	ar:	2024 Pa	rent Year:	2024 17.18					
FUND	РΗ	2024	2025	2026	2027	2028	2029	2030	Phase Total
NHPM	D	\$0	\$0	\$0	\$0	\$0	\$0	\$550,000	\$550,000
NHPM	С	\$0	\$0	\$0	\$0	\$0	\$0	\$10,450,000	\$10,450,000
FY TOT	AL:	\$0	\$0	\$0	\$0	\$0	\$0	\$11,000,000	\$11,000,000

Anderson KY-44 From MP 2.971 To 2.983

On NHS Description:

ADDRESS DEFICIENCIES OF BRIDGE ON KY

44 OVER TIMBER CREEK (003B00028N)

Type of Work: AM-BRIDGE (P)

Item#: Plan Year: 7-10065.00 Parent#:

2024 Parent Year:

7-10065.00 Length 2024 0.01

NO

Bridge ID: 003B00028N

FUND	РН	2024	2025	2026	2027	2028	2029	2030	Phase Total
BRX	D	\$0	\$0	\$0	\$0	\$0	\$0	\$176,261	\$176,261
FY TOT	AL:	\$0	\$0	\$0	\$0	\$0	\$0	\$176,261	\$176,261

YES

Anderson

BG-9002

From MP 51.838 To 52.315

On NHS Description:

ADDRESS CONDITION OF MARTHA LAYNE

COLLINS BLUEGRASS PARKWAY FROM MILEPOINT 51.838 TO MILEPOINT 52.315

Type of Work: AM-PAVEMENT (PKY)(P)

Item#: Plan Year: 7-22181.00 Parent#:

2022 Parent Year:

7-22181.00

Length 0.48

Bridge ID:

FUND	PH	2024	2025	2026	2027	2028	2029	2030	Phase Total
NHPM	D	\$0	\$20,000	\$0	\$0	\$0	\$0	\$0	\$20,000
NHPM	С	\$0	\$180,000	\$0	\$0	\$0	\$0	\$0	\$180,000
FY TOT	AL:	\$0	\$200,000	\$0	\$0	\$0	\$0	\$0	\$200,000

YES

Anderson

BG-9002

From MP 56.287 To 58.791

On NHS Description:

ADDRESS CONDITION OF MARTHA LAYNE COLLINS BLUEGRASS PARKWAY FROM MILEPOINT 56.287 TO MILEPOINT 58.3

Type of Work: AM-PAVEMENT (PKY)(P)

Item#: Plan Year:

7-22183.00 Parent#:

2022 Parent Year:

7-22183.00 2022

2022

Length 2.50

Bridge ID:

FUND	РН	2024	2025	2026	2027	2028	2029	2030	Phase Total
NHPM	D	\$0	\$0	\$0	\$220,352	\$0	\$0	\$0	\$220,352
NHPM	С	\$0	\$0	\$0	\$1,983,168	\$0	\$0	\$0	\$1,983,168
FY TOT	AL:	\$0	\$0	\$0	\$2,203,520	\$0	\$0	\$0	\$2,203,520

YES

US-51 **Ballard** From MP 7.327 To 8.297

On NHS Description: PE AND ENVIRONMENTAL FOR

REPLACEMENT OF CAIRO BRIDGE AT OR

BESIDE EXISTING LOCATION. (004B00021N)

(SD)(18CCR)

Type of Work: AM-BRIDGE (P)

1-1140.01 Parent#: 1-1140.00 Bridge ID: 004B00021N Item#: Length

Plan Year: 2014 Parent Year: 2014 0.97

FUND	РН	2024	2025	2026	2027	2028	2029	2030	Phase Total
BRX	D	\$0	\$19,200,000	\$0	\$0	\$0	\$0	\$0	\$19,200,000
BRO	С	\$0	\$0	\$0	\$0	\$0	\$0	\$25,000,000	\$25,000,000
FY TOT	AL:	\$0	\$19,200,000	\$0	\$0	\$0	\$0	\$25,000,000	\$44,200,000

US-31-EX From MP 1.582 To 1.586 Barren On NHS Description: ADDRESS DEFICIENCIES OF US 31EX

BRIDGE OVER WATER STREET. NO (005B00058N)

Type of Work: AM-BRIDGE (P)

Item#: 3-10001.00 Parent#: 3-10001.00 Bridge ID: 005B00058N Length

Plan Year: 2018 Parent Year: 2018 0.00

FUND	РН	2024	2025	2026	2027	2028	2029	2030	Phase Total
BRX	D	\$0	\$0	\$0	\$0	\$0	\$150,000	\$0	\$150,000
BRX	С	\$0	\$0	\$0	\$0	\$0	\$1,000,000	\$0	\$1,000,000
FY TOT	AL:	\$0	\$0	\$0	\$0	\$0	\$1,150,000	\$0	\$1,150,000

Barren KY-740 From MP 9.371 To 9.381 On NHS Description: BRIDGE PROJECT IN BARREN COUNTY ON

(005B00046N) KY-740 AT BLUE SPRINGS NO

CREEK

Type of Work: AM-BRIDGE (P) Item#: 3-10030.00 Parent#: 3-10030.00 Bridge ID: 005B00046N Length

Plan Year: 2022 Parent Year: 2022 0.01

2024 Parent Year:

\$0

Plan Year:

FY TOTAL:

FUND	РН	2024	2025	2026	2027	2028	2029	2030	Phase Total
FBP	D	\$0	\$0	\$0	\$0	\$0	\$0	\$164,565	\$164,565
FY TOT	AL:	\$0	\$0	\$0	\$0	\$0	\$0	\$164,565	\$164,565

Barren US-31-E From MP 8.052 To 12.117 ADDRESS CONDITION OF US-31E FROM On NHS Description: MILEPOINT 8.052 TO MILEPOINT 12.117 NO

AM-PAVEMENT (PRI)(P) Type of Work:

Item#: 3-20038.00 Parent#: 3-20038.00 Length Bridge ID: 4.07

\$0

FUND PH 2024 2025 2026 2027 2028 2029 2030 **Phase Total** STP4 \$0 \$0 \$0 \$0 \$0 \$93,900 D \$93,900 \$0 С \$0 \$0 \$0 STP4 \$1,784,100 \$0 \$0 \$0 \$1,784,100

\$0

I -65 From MP 48.300 To 53.200 Barren On NHS Description: ADDRESS CONDITION OF I-065 FROM

MILEPOINT 48.3 TO MILEPOINT 53.3 (53.2 YES

\$0

\$0

\$1,878,000

CARDINAL)

\$0

Type of Work: AM-PAVEMENT (INT)(P)

Item#: 3-22061.00 Parent#: 3-22061.00 Bridge ID: Length

2024

2022 Parent Year: Plan Year: 2022 4.90

\$1.878.000

FUND	РΗ	2024	2025	2026	2027	2028	2029	2030	Phase Total
NHPM	D	\$0	\$0	\$0	\$0	\$0	\$840,350	\$0	\$840,350
NHPM	С	\$0	\$0	\$0	\$0	\$0	\$7,563,150	\$0	\$7,563,150
FY TOT	AL:	\$0	\$0	\$0	\$0	\$0	\$8,403,500	\$0	\$8,403,500

YES

I -65 Barren From MP 53.000 To 53.956 On NHS Description:

ADDRESS CONDITION OF I-065 FROM

MILEPOINT 53.2 (53.3 NON-CARDINAL) TO

MILEPOINT 53.956

Type of Work: AM-PAVEMENT (INT)(P)

Item#: Plan Year: 3-22063.00 Parent#:

2022 Parent Year:

3-22063.00 Length 2022 0.96

Bridge ID:

FUND	РН	2024	2025	2026	2027	2028	2029	2030	Phase Total
NHPM	D	\$0	\$0	\$0	\$0	\$0	\$143,000	\$0	\$143,000
NHPM	С	\$0	\$0	\$0	\$0	\$0	\$1,287,000	\$0	\$1,287,000
FY TOT	AL:	\$0	\$0	\$0	\$0	\$0	\$1,430,000	\$0	\$1,430,000

US-68-X Barren

From MP 2.753 To 4.415

On NHS Description:

ADDRESS CONDITION OF US-68X FROM MILEPOINT 2.75 TO MILEPOINT 4.27

NO

Type of Work:

AM-PAVEMENT (PRI)(P)

Item#: Plan Year: 3-22300.00 Parent#:

2022 Parent Year:

3-22300.00 2022

Length

1.66

Bridge ID:

FUND	РН	2024	2025	2026	2027	2028	2029	2030	Phase Total
STP3	D	\$400,000	\$0	\$0	\$0	\$0	\$0	\$0	\$400,000
STP3	С	\$7,600,000	\$0	\$0	\$0	\$0	\$0	\$0	\$7,600,000
FY TOT	AL:	\$8,000,000	\$0	\$0	\$0	\$0	\$0	\$0	\$8,000,000

NO

US-60 Bath

From MP 15.100 To 15.310

On NHS Description:

INSTALL GUARDRAIL ON US-60 IN BATH

COUNTY

Type of Work: SAF-GUARDRAIL(P)

Item#: Plan Year:

FUND PH

FY TOTAL:

GR

9-4327.00 Parent#: 2020 Parent Year:

\$0

\$0

2024

9-4327.00

\$0

\$0

2025

Length 2020 0.21

\$46,000

\$46,000

2026

Bridge ID:

2027		2028	2029		2030	Phase Total
\$)	\$0		\$0	\$0	\$46,000

\$0

Bath **US-60**

С

From MP 15.338 To 15.360

On NHS Description:

\$0

BRIDGE PROJECT IN BATH COUNTY ON (006B00012N) US-60 AT DRAINAGE DITCH

\$0

\$46,000

Type of Work: AM-BRIDGE (P)

\$0

Item#:

9-10067.00 Parent#:

9-10067.00

Length

Bridge ID:

006B00012N

0.02 Plan Year: 2022 Parent Year: 2022

FUND	РН	2024	2025	2026	2027	2028	2029	2030	Phase Total
BRX	D	\$0	\$0	\$0	\$0	\$0	\$284,643	\$0	\$284,643
BRX	С	\$0	\$0	\$0	\$0	\$0	\$1,897,615	\$0	\$1,897,615
FY TOT	AL:	\$0	\$0	\$0	\$0	\$0	\$2,182,258	\$0	\$2,182,258

NO

Bath

US-60

From MP 15.552 To 15.574

On NHS Description:

BRIDGE PROJECT IN BATH COUNTY ON (006B00013N) US-60 AT CROOKED RUN

CREEK

AM-BRIDGE (P)

Type of Work: Bridge ID:

Item#:

9-10068.00 Parent#:

9-10068.00 Length

NO

006B00013N

Р

0.02

Plan Year:	2022	Parent Year:	2022	0

FUND	РΗ	2024	2025	2026	2027	2028	2029	2030	Phase Total
BRX	D	\$0	\$0	\$0	\$0	\$0	\$0	\$284,643	\$284,643
BRX	С	\$0	\$0	\$0	\$0	\$0	\$0	\$1,897,615	\$1,897,615
FY TOT	AL:	\$0	\$0	\$0	\$0	\$0	\$0	\$2,182,258	\$2,182,258

NO

Bath US-60 From MP 19.759 To 19.811 On NHS Description:

BRIDGE PROJECT IN BATH COUNTY ON

(006B00015N) US-60 AT LICKING RIVER

Type of Work: AM-BRIDGE (P)

Item#: 9-10069.00 Parent#: 9-10069.00

Length

Bridge ID: 006B00015N

Plan Year: 2022 Parent Year: 2022 0.05

FUND	РН	2024	2025	2026	2027	2028	2029	2030	Phase Total
BRX	D	\$0	\$0	\$0	\$0	\$0	\$607,536	\$0	\$607,536
FY TOT	AL:	\$0	\$0	\$0	\$0	\$0	\$607,536	\$0	\$607,536

US-60 **Bath** From MP 14.294 To 14.302 ADDRESS DEFICIENCIES OF BRIDGE ON US On NHS Description:

> 60 OVER COW CREEK (006B00011N) NO

Type of Work: AM-BRIDGE (P)

006B00011N Item#: 9-10095.00 Parent#: 9-10095.00 Length Bridge ID:

Plan Year: 2024 2024 Parent Year: 0.01

FUND	РН	2024	2025	2026	2027	2028	2029	2030	Phase Total
BRZ	D	\$0	\$0	\$0	\$0	\$0	\$0	\$106,191	\$106,191
BRZ	С	\$0	\$0	\$0	\$0	\$0	\$0	\$707,940	\$707,940
FY TOT	AL:	\$0	\$0	\$0	\$0	\$0	\$0	\$814,131	\$814,131

Bath I -64 From MP 115.647 To 117.830 On NHS Description: ADDRESS CONDITION OF I-064 FROM MILEPOINT 115.647 TO MILEPOINT 117.83 YES

> Type of Work: AM-PAVEMENT (INT)(P)

Item#: 9-22044.00 Parent#: 9-22044.00 Length Bridge ID:

Plan Year: 2022 Parent Year: 2022 2.18

FUND PH 2024 2025 2026 2027 2028 2029 2030 **Phase Total** NHPM \$0 \$0 \$0 \$0 \$0 \$0 \$500,000 D \$500,000 NHPM С \$0 \$0 \$0 \$4,500,000 \$0 \$0 \$0 \$4,500,000 **FY TOTAL:** \$0 \$0 \$0 \$5,000,000 \$0 \$0 \$0 \$5,000,000

I -64 From MP 117.830 To 123.600 ADDRESS CONDITION OF I-064 FROM Bath On NHS Description:

MILEPOINT 117.83 TO MILEPOINT 123.6 YES

AM-PAVEMENT (INT)(P) Type of Work:

9-22045.00 Parent#: 9-22045.00 Bridge ID: Item#: Length

Plan Year: 2022 Parent Year: 2022 5.77

FUND	РН	2024	2025	2026	2027	2028	2029	2030	Phase Total
NHPM	D	\$0	\$0	\$0	\$0	\$546,403	\$0	\$0	\$546,403
NHPM	С	\$0	\$0	\$0	\$0	\$4,917,625	\$0	\$0	\$4,917,625
FY TOT	AL:	\$0	\$0	\$0	\$0	\$5,464,028	\$0	\$0	\$5,464,028

Bath From MP 123.600 To 128.955 On NHS Description: ADDRESS CONDITION OF I-064 FROM YES

MILEPOINT 123.6 TO MILEPOINT 128.955

AM-PAVEMENT (INT)(P) Type of Work:

Bridge ID: Item#: 9-22046.00 Parent#: 9-22046.00 Length

Plan Year: 2022 Parent Year: 2022 5.36

FUND	РН	2024	2025	2026	2027	2028	2029	2030	Phase Total
NHPM	D	\$0	\$0	\$0	\$0	\$0	\$507,104	\$0	\$507,104
NHPM	С	\$0	\$0	\$0	\$0	\$0	\$4,563,932	\$0	\$4,563,932
FY TOT	AL:	\$0	\$0	\$0	\$0	\$0	\$5,071,036	\$0	\$5,071,036

Bell KY-987 From MP 5.420 To 5.980 INSTALL GUARDRAIL ON KY-987 IN BELL On NHS Description:

COUNTY NO

> SAF-GUARDRAIL(P) Type of Work:

11-4316.00 Item#: 11-4316.00 Parent#: Length Bridge ID:

Plan Year: 2020 Parent Year: 2020 0.56

FUND	РН	2024	2025	2026	2027	2028	2029	2030	Phase Total
GR	С	\$0	\$119,000	\$0	\$0	\$0	\$0	\$0	\$119,000
FY TOT	AL:	\$0	\$119,000	\$0	\$0	\$0	\$0	\$0	\$119,000

KY-987 Bell From MP 7.470 To 7.800 On NHS Description: INSTALL GUARDRAIL ON KY-987 IN BELL

> COUNTY NO

Type of Work: SAF-GUARDRAIL(P)

Item#: 11-4317.00 Parent#: 11-4317.00 Length Bridge ID:

Plan Year: 2020 Parent Year: 2020 0.33

FUND	РН	2024	2025	2026	2027	2028	2029	2030	Phase Total
GR	С	\$0	\$70,000	\$0	\$0	\$0	\$0	\$0	\$70,000
FY TOT	AL:	\$0	\$70,000	\$0	\$0	\$0	\$0	\$0	\$70,000

KY-987 From MP 8.820 To 9.140 INSTALL GUARDRAIL ON KY-987 IN BELL Bell On NHS Description:

COUNTY NO

Bridge ID:

Type of Work: SAF-GUARDRAIL(P)

Item#: 11-4318.00 Parent#: 11-4318.00 Length

Plan Year: 2020 Parent Year: 2020 0.32

FUND	РН	2024	2025	2026	2027	2028	2029	2030	Phase Total
GR	С	\$0	\$68,000	\$0	\$0	\$0	\$0	\$0	\$68,000
FY TOT	AL:	\$0	\$68,000	\$0	\$0	\$0	\$0	\$0	\$68,000

Bell KY-987 From MP 5.480 To 5.870 On NHS Description: INSTALL GUARDRAIL ON KY-987 IN BELL

COUNTY NO

Type of Work: SAF-GUARDRAIL(P)

Item#: 11-4366.00 Parent#: 11-4366.00 Bridge ID: Length

2020 Parent Year: 2020 0.39 Plan Year:

FUND	РН	2024	2025	2026	2027	2028	2029	2030	Phase Total
GR	С	\$0	\$84,000	\$0	\$0	\$0	\$0	\$0	\$84,000
FY TOT	AL:	\$0	\$84,000	\$0	\$0	\$0	\$0	\$0	\$84,000

KY-1491 From MP 0.520 To 0.600 INSTALL GUARDRAIL ON KY-1491 IN BELL Bell On NHS Description:

COUNTY NO

Type of Work: SAF-GUARDRAIL(P)

Item#: 11-4393.00 Parent#: 11-4393.00 Length Bridge ID:

Plan Year: 2020 Parent Year: 2020 0.08

FUND	РН	2024	2025	2026	2027	2028	2029	2030	Phase Total
GR	С	\$0	\$17,000	\$0	\$0	\$0	\$0	\$0	\$17,000
FY TOT	ΓAL:	\$0	\$17,000	\$0	\$0	\$0	\$0	\$0	\$17,000

Bell KY-190 From MP 4.280 To 4.470 On NHS Description: INSTALL GUARDRAIL ON KY-190 IN BELL

NO

COUNTY

Type of Work: SAF-GUARDRAIL(P)

Bridge ID: Item#: 11-4394.00 Parent#: 11-4394.00 Length

Plan Year: 2020 Parent Year: 2020 0.19

FUND PH 2024 2025 2026 2027 2028 2029 2030 **Phase Total** С \$0 \$41,000 \$0 \$0 \$0 \$0 \$0 \$41,000 GR \$0 \$0 **FY TOTAL:** \$0 \$41,000 \$0 \$0 \$0 \$41,000

Bell KY-2011 From MP 2.390 To 2.710 INSTALL GUARDRAIL ON KY-2011 IN BELL On NHS Description:

> COUNTY NO

> > SAF-GUARDRAIL(P) Type of Work:

Item#: 11-4395.00 Parent#: 11-4395.00 Length **Bridge ID:**

Plan Year: 2020 Parent Year: 2020 0.32

2024 2025 2026 2027 2028 2029 2030 **Phase Total** FUND PH С \$0 \$68,000 \$0 \$0 \$0 \$0 \$0 \$68,000 GR FY TOTAL: \$0 \$68,000 \$0 \$0 \$0 \$0 \$0 \$68,000

Bell **KY-66** From MP 6.820 To 7.210 On NHS Description: INSTALL GUARDRAIL ON KY-66 IN BELL

> COUNTY NO

Type of Work: SAF-GUARDRAIL(P)

Item#: 11-4396.00 Parent#: 11-4396.00 Length Bridge ID:

Plan Year: 2020 Parent Year: 2020 0.39

FUND	РН	2024	2025	2026	2027	2028	2029	2030	Phase Total
GR	С	\$0	\$84,000	\$0	\$0	\$0	\$0	\$0	\$84,000
FY TOT	AL:	\$0	\$84,000	\$0	\$0	\$0	\$0	\$0	\$84,000

From MP 16.230 To 16.690 INSTALL GUARDRAIL ON KY-66 IN BELL Bell **KY-66** On NHS Description: NO

COUNTY

Type of Work: SAF-GUARDRAIL(P) 11-4397.00 Parent#: Bridge ID:

Item# 11-4397.00 Length Plan Year: 2020 Parent Year: 2020 0.46

2024 2025 2026 2027 2028 2029 2030 FUND PH **Phase Total** \$0 \$98,000 \$0 \$0 \$0 \$98,000 GR C \$0 \$0 **FY TOTAL:** \$0 \$98,000 \$0 \$0 \$0 \$0 \$0 \$98,000

From MP 3.590 To 4.000 INSTALL GUARDRAIL ON KY-92 IN BELL Bell KY-92 On NHS Description:

> COUNTY NO

Type of Work: SAF-GUARDRAIL(P)

Item#: 11-4398.00 Parent#: 11-4398.00 Length Bridge ID:

2020 Parent Year: 2020 0.41 Plan Year:

2024 2030 FUND PH 2025 2026 2027 2028 2029 **Phase Total** \$86,000 GR С \$0 \$86,000 \$0 \$0 \$0 \$0 \$0 \$0 \$0 \$0 \$86,000 **FY TOTAL:** \$86,000 \$0 \$0 \$0

From MP 4.000 To 4.250 KY-92 INSTALL GUARDRAIL ON KY-92 IN BELL Bell On NHS Description:

COUNTY NO

Type of Work: SAF-GUARDRAIL(P)

Item#: 11-4399.00 Parent#: 11-4399.00 Length **Bridge ID:**

Plan Year: 2020 Parent Year: 2020 0.25

2020 Parent Year:

\$0

Plan Year:

FY TOTAL:

FUND PH 2024 2025 2026 2027 2028 2029 2030 **Phase Total** С \$0 \$53,000 GR \$53,000 \$0 \$0 \$0 \$0 \$0 FY TOTAL: \$0 \$53,000 \$0 \$0 \$0 \$0 \$0 \$53,000

Bell KY-92 From MP 4.750 To 5.000 On NHS Description: INSTALL GUARDRAIL ON KY-92 IN BELL

NO

COUNTY

\$0

\$0

\$0

\$53,000

Type of Work: SAF-GUARDRAIL(P)

0.25

\$0

11-4400.00 Bridge ID: Item#: 11-4400.00 Parent#: Length

\$53,000

2020

FUND PH 2024 2025 2026 2027 2028 2029 2030 **Phase Total** С \$0 \$53,000 \$0 \$0 \$0 \$0 \$0 \$53,000 GR

\$0

KENTUCKY TRANSPORTATION CABINET SIX YEAR HIGHWAY PLAN

FY - 2024 THRU FY - 2030

Bell KY-92 From MP 5.000 To 5.370 INSTALL GUARDRAIL ON KY-92 IN BELL On NHS Description:

COUNTY NO

SAF-GUARDRAIL(P) Type of Work: **Bridge ID:**

11-4401.00 Item#: 11-4401.00 Parent#: Length

Plan Year: 2020 Parent Year: 2020 0.37

FUND	РН	2024	2025	2026	2027	2028	2029	2030	Phase Total
GR	С	\$0	\$80,000	\$0	\$0	\$0	\$0	\$0	\$80,000
FY TOT	AL:	\$0	\$80,000	\$0	\$0	\$0	\$0	\$0	\$80,000

KY-190 From MP 9.130 To 9.290 Bell On NHS Description: INSTALL GUARDRAIL ON KY-190 IN BELL

> COUNTY NO

Type of Work: SAF-GUARDRAIL(P)

Item#: 11-4416.00 Parent#: 11-4416.00 Length Bridge ID:

Plan Year: 2020 Parent Year: 2020 0.16

FUND	РН	2024	2025	2026	2027	2028	2029	2030	Phase Total
GR	С	\$0	\$0	\$33,000	\$0	\$0	\$0	\$0	\$33,000
FY TOT	AL:	\$0	\$0	\$33,000	\$0	\$0	\$0	\$0	\$33,000

CS-2222 From MP 0.252 To 0.253 Bell On NHS Description: BRIDGE PROJECT IN BELL COUNTY ON (007C00072N) 17TH STREET AT YELLOW NO

CREEK

Type of Work: AM-BRIDGE (P) 11-10101.00 Parent#: 007C00072N Item#: 11-10101.00

Length Bridge ID: Plan Year: 2022 Parent Year: 2022 0.00

FUND PH 2024 2025 2026 2027 2028 2029 2030 **Phase Total** BRZ D \$0 \$0 \$0 \$0 \$0 \$40,000 \$0 \$40,000 \$400,000 BRZ С \$0 \$0 \$0 \$0 \$0 \$400,000 \$0 \$0 \$0 \$0 \$440,000 FY TOTAL: \$0 \$0 \$440,000 \$0

From MP 6.774 To 6.792 On NHS Description: BRIDGE PROJECT IN BELL COUNTY ON Bell **KY-66** (007B00007N) KY-66 AT SIMS FORK

NO

Type of Work: AM-BRIDGE (P) Item#: 11-10167.00 Parent#: 11-10167.00 Bridge ID: 007B00007N Length

Plan Year: 2022 Parent Year: 2022 0.02

2024 2025 2026 2027 2028 2029 2030 FUND PH **Phase Total** \$140,000 FBP2 \$0 \$0 \$0 \$0 \$0 \$140,000 \$0 FBP2 С \$0 \$0 \$0 \$0 \$0 \$1,400,000 \$0 \$1,400,000 **FY TOTAL:** \$0 \$0 \$0 \$0 \$0 \$1,540,000 \$0 \$1,540,000

US-25-E From MP 6.211 To 6.265 Bell On NHS Description: BRIDGE PROJECT IN BELL COUNTY ON

(007B00024L) US-25E-10 AT YELLOW CREEK YES

Type of Work: AM-BRIDGE (P)

11-10169.00 Parent#: 007B00024L, 007B00024R Item#: 11-10169.00 Length Bridge ID:

Plan Year: 2022 Parent Year: 2022 0.05

FUND	PH	2024	2025	2026	2027	2028	2029	2030	Phase Total
BRX	D	\$0	\$0	\$0	\$0	\$0	\$0	\$579,572	\$579,572
FY TO	ΓAL:	\$0	\$0	\$0	\$0	\$0	\$0	\$579,572	\$579,572

NO

Bell KY-1534

Item#:

BRX

FY TOTAL:

Plan Year:

D

From MP 4.106 To 4.110

\$0

\$0

On NHS Description:

BRIDGE PROJECT IN BELL COUNTY ON

(007B00051N) KY-1534 AT WILLIAMS BRANCH

Type of Work: AM-BRIDGE (P) 007B00051N 11-10170.00 Parent#: 11-10170.00 Length Bridge ID:

\$0

\$0

Plan Year: 2022 Parent Year: 2022

\$0

\$0

0.00 2024 2025 2026 FUND PH

2027 2028 2029 2030 **Phase Total** \$0 \$0 \$55,000 \$0 \$55,000 \$0 \$0 \$55,000 \$0 \$55,000

KY-66 Bell From MP 17.921 To 17.929 BRIDGE PROJECT IN BELL COUNTY ON On NHS Description:

NO

(007B00055N) KY-66 AT RED BIRD CREEK

Type of Work: AM-BRIDGE (P)

11-10171.00 Parent#: 007B00055N Item#: 11-10171.00 Length Bridge ID:

Plan Year: 2022 Parent Year: 2022 0.01

FUND	РН	2024	2025	2026	2027	2028	2029	2030	Phase Total
FBP	D	\$0	\$0	\$0	\$0	\$0	\$0	\$91,200	\$91,200
FY TOT	AL:	\$0	\$0	\$0	\$0	\$0	\$0	\$91,200	\$91,200

KY-2012 From MP 0.000 To 1.950 ADDRESS CONDITION OF KY-2012 FROM Bell On NHS Description:

MILEPOINT 0 TO MILEPOINT 1.95 NO

Type of Work: AM-PAVEMENT (PRI)(P) Bridge ID:

Item#: 11-22301.00 Parent#: 11-22301.00 Length

Plan Year: 2022 Parent Year: 2022 1.95

FUND	РН	2024	2025	2026	2027	2028	2029	2030	Phase Total
STP4	D	\$0	\$0	\$159,250	\$0	\$0	\$0	\$0	\$159,250
STP4	С	\$0	\$0	\$3,025,750	\$0	\$0	\$0	\$0	\$3,025,750
FY TOT	AL:	\$0	\$0	\$3,185,000	\$0	\$0	\$0	\$0	\$3,185,000

US-25-E On NHS Description: Bell From MP 2.864 To 6.200 ADDRESS CONDITION OF US-25E FROM MILEPOINT 2.86 TO MILEPOINT 3.5 YES

> Type of Work: AM-PAVEMENT (PRI)(P)

Item#: 11-22302.00 Parent#: 11-22302.00 Length Bridge ID:

Plan Year: 2022 Parent Year: 2022 3.34

2022 Parent Year:

FUND	РΗ	2024	2025	2026	2027	2028	2029	2030	Phase Total
NHPM	D	\$0	\$144,958	\$0	\$0	\$0	\$0	\$0	\$144,958
NHPM	С	\$0	\$2,754,208	\$0	\$0	\$0	\$0	\$0	\$2,754,208
FY TOT	AL:	\$0	\$2,899,166	\$0	\$0	\$0	\$0	\$0	\$2,899,166

US-119 From MP 13.885 To 15.880 On NHS Description: Bell ADDRESS CONDITION OF US-119 FROM MILEPOINT 13.88 TO MILEPOINT 15.88 YES

Type of Work: AM-PAVEMENT (PRI)(P)

2.00

11-22303.00 Parent#: Item#: 11-22303.00 Length Bridge ID: 2022

FUND PH 2024 2025 2026 2027 2028 2029 2030 **Phase Total** STP4 D \$0 \$0 \$0 \$198,978 \$0 \$0 \$0 \$198,978 С \$0 \$0 STP4 \$0 \$3,780,573 \$0 \$0 \$0 \$3,780,573 **FY TOTAL:** \$0 \$0 \$0 \$3,979,550 \$0 \$0 \$0 \$3,979,550

NO

KY-842 **Boone**

From MP 0.094 To 0.141

On NHS Description:

ADDRESS DEFICIENCIES OF BRIDGE OVER NS (CNO&TP)RR ON RICHARDSON ROAD (KY

842) 0.14 MI É OF US 25 NEAR

INDEPENDENCE (008B00092N) (2020CCN)

Type of Work: AM-BRIDGE (P)

6-1087.00 Parent#: 6-1087.00 Item#: Length 2016 0.05

Plan Year:

2016 Parent Year:

Bridge ID:

008B00092N

FUND	РН	2024	2025	2026	2027	2028	2029	2030	Phase Total
FBP	D	\$0	\$0	\$0	\$465,000	\$0	\$0	\$0	\$465,000
BRX	С	\$0	\$0	\$0	\$4,735,000	\$0	\$0	\$0	\$4,735,000
FY TOT	AL:	\$0	\$0	\$0	\$5,200,000	\$0	\$0	\$0	\$5,200,000

Boone KY-338

From MP 2.480 To 2.500

On NHS Description:

INSTALL GUARDRAIL ON KY-338 IN BOONE

COUNTY

Type of Work: SAF-GUARDRAIL(P)

Item#: Plan Year: 6-4318.00 Parent#:

2020 Parent Year:

6-4318.00 Length 2020 0.02

Bridge ID:

NO

FUND	РН	2024	2025	2026	2027	2028	2029	2030	Phase Total
GR	С	\$0	\$0	\$6,000	\$0	\$0	\$0	\$0	\$6,000
FY TOT	AL:	\$0	\$0	\$6,000	\$0	\$0	\$0	\$0	\$6,000

Boone I -275 From MP 13.299 To 13.858

On NHS Description:

BRIDGE PROJECT IN BOONE COUNTY ON

(008B00052N) I-275 AT OHIO RIVER

YES Type of Work:

AM-BRIDGE (P)

Item#: Plan Year:

Item#

6-10028.00 Parent#:

2022 Parent Year:

6-10028.00 Length

2022 0.56 Bridge ID:

008B00052N

2024 2025 2026 2027 2028 2029 2030 FUND PH **Phase Total FBP** D \$0 \$0 \$452,000 \$0 \$474,000 \$0 \$0 \$926,000 С \$0 \$0 \$9,200,000 \$0 \$34,200,000 **BRO** \$0 \$0 \$25,000,000 FY TOTAL: \$0 \$0 \$452,000 \$9,200,000 \$474,000 \$25,000,000 \$0 \$35,126,000

Boone **KY-14** From MP 7.238 To 7.250

On NHS Description:

ADDRESS DEFICIENCIES OF BRIDGE ON KY

14 OVER MCCOYS FORK (008B00003N)

NO

Type of Work: AM-BRIDGE (P)

Plan Year:

6-10049.00 Parent#:

2024 Parent Year:

6-10049.00

2024

Length 0.01

Bridge ID:

008B00003N

FUND	РН	2024	2025	2026	2027	2028	2029	2030	Phase Total
BRZ	D	\$0	\$0	\$0	\$0	\$0	\$0	\$155,252	\$155,252
FY TOT	AL:	\$0	\$0	\$0	\$0	\$0	\$0	\$155,252	\$155,252

YES

Boone

From MP 69.890 To 77.724

On NHS Description: ADDRESS CONDITION OF I-071 FROM

MILEPOINT 69.89 TO MILEPOINT 77.724

(77.424 NON-CARDINAL)

Type of Work: AM-PAVEMENT (INT)(P)

Item#:

6-20001.00 Parent#:

6-20001.00

Length

Bridge ID:

Plan Year: 2018 Parent Year:

2018 7.83

FUND	РН	2024	2025	2026	2027	2028	2029	2030	Phase Total
NHPM	D	\$0	\$4,022,321	\$0	\$0	\$0	\$0	\$0	\$4,022,321
STP5	С	\$0	\$36,200,889	\$0	\$0	\$0	\$0	\$0	\$36,200,889
FY TOT	AL:	\$0	\$40,223,210	\$0	\$0	\$0	\$0	\$0	\$40,223,210

Boone I -275

From MP 7.250 To 13.080

On NHS Description:

ADDRESS CONDITION OF I-275 FROM

YES

MILEPOINT 7.25 TO MILEPOINT 13.076

Type of Work: AM-PAVEMENT (INT)(P)

Item#: Plan Year:

6-20007.00 Parent#: 2018 Parent Year: 6-20007.00 Length 2018

5.83

Bridge ID:

FUND	РН	2024	2025	2026	2027	2028	2029	2030	Phase Total
STP5	D	\$0	\$0	\$0	\$0	\$0	\$0	\$1,350,909	\$1,350,909
STP5	С	\$0	\$0	\$0	\$0	\$0	\$0	\$12,158,181	\$12,158,181
FY TOT	AL:	\$0	\$0	\$0	\$0	\$0	\$0	\$13,509,090	\$13,509,090

Boone KY-18 From MP 16.065 To 16.632

On NHS Description:

ADDRESS CONDITION OF KY-18 FROM MILEPOINT 15.26 TO MILEPOINT 16.63

NO

Type of Work:

AM-PAVEMENT (PRI)(P)

Item#: Plan Year: 6-20008.00 Parent#: 2018 Parent Year: 6-20008.00 Length 2018 0.57

Bridge ID:

FUND	РН	2024	2025	2026	2027	2028	2029	2030	Phase Total
STP5	D	\$125,000	\$0	\$0	\$0	\$0	\$0	\$0	\$125,000
STP5	С	\$2,375,000	\$0	\$0	\$0	\$0	\$0	\$0	\$2,375,000
FY TOT	AL:	\$2,500,000	\$0	\$0	\$0	\$0	\$0	\$0	\$2,500,000

Boone 1-75 From MP 178.024 To 183.094

On NHS Description:

ADDRESS CONDITION OF I-075 FROM

MILEPOINT 178.024 TO MILEPOINT 183.094 (182.816 NON-CARDINAL)

Type of Work:

AM-PAVEMENT (INT)(P)

Item#: 6-20063.00 Parent#: 6-20063.00 Length

Plan Year:

2024 Parent Year:

2024

5.07

Bridge ID:

YES

FUND	РΗ	2024	2025	2026	2027	2028	2029	2030	Phase Total
NHPM	D	\$0	\$0	\$0	\$0	\$0	\$0	\$1,056,643	\$1,056,643
NHPM	С	\$0	\$0	\$0	\$0	\$0	\$0	\$9,509,789	\$9,509,789
FY TOT	AL:	\$0	\$0	\$0	\$0	\$0	\$0	\$10,566,432	\$10,566,432

YES

Boone

I -75

From MP 182.816 To 183.312

On NHS Description:

ADDRESS CONDITION OF I-075 FROM MILEPOINT 182.816 (183.094 CARDINAL) TO

MILEPOINT 183.312

Type of Work:

AM-PAVEMENT (INT)(P)

Bridge ID:

Item#: 6-22128.00 Parent#: Plan Year:

2022 Parent Year:

6-22128.00 2022

Length 0.50

FUND	РН	2024	2025	2026	2027	2028	2029	2030	Phase Total
NHPM	D	\$0	\$0	\$0	\$0	\$0	\$0	\$110,000	\$110,000
NHPM	С	\$0	\$0	\$0	\$0	\$0	\$0	\$990,000	\$990,000
FY TOT	AL:	\$0	\$0	\$0	\$0	\$0	\$0	\$1,100,000	\$1,100,000

Bourbon KY-1879 From MP 1.414 To 1.424

On NHS Description:

BRIDGE PROJECT IN BOURBON COUNTY ON (009B00055N) KY-1879 AT LAYSONS BRANCH

NO Type of Work:

AM-BRIDGE (P)

Item#: 7-10036.00 Parent#:

7-10036.00

Length

Bridge ID:

009B00055N

Plan Year: 2022 Parent Year: 2022 0.01

FUND	РН	2024	2025	2026	2027	2028	2029	2030	Phase Total
BRZ	D	\$0	\$0	\$0	\$0	\$0	\$109,800	\$0	\$109,800
BRZ	С	\$0	\$0	\$0	\$0	\$0	\$732,000	\$0	\$732,000
FY TOT	AL:	\$0	\$0	\$0	\$0	\$0	\$841,800	\$0	\$841,800

NO

Boyd KY-5 From MP 3.380 To 3.530 On NHS Description:

INSTALL GUARDRAIL ON KY-5 IN BOYD

COUNTY

Bridge ID:

SAF-GUARDRAIL(P) Type of Work:

9-4310.00 Item#: 9-4310.00 Parent#: Length

Plan Year: 2020 Parent Year: 2020 0.15

FUND	PH	2024	2025	2026	2027	2028	2029	2030	Phase Total
GR	С	\$0	\$31,000	\$0	\$0	\$0	\$0	\$0	\$31,000
FY TOT	AL:	\$0	\$31,000	\$0	\$0	\$0	\$0	\$0	\$31,000

Boyd KY-3294 From MP 4.650 To 4.900 On NHS Description: INSTALL GUARDRAIL ON KY-3294 IN BOYD

COUNTY NO

Type of Work: SAF-GUARDRAIL(P)

Item#: 9-4328.00 Parent#: 9-4328.00 Length Bridge ID:

Plan Year: 2020 Parent Year: 2020 0.25

FUND	РН	2024	2025	2026	2027	2028	2029	2030	Phase Total
GR	С	\$0	\$0	\$52,000	\$0	\$0	\$0	\$0	\$52,000
FY TOT	ΓAL:	\$0	\$0	\$52,000	\$0	\$0	\$0	\$0	\$52,000

I -64 From MP 191.404 To 191.507 Boyd On NHS Description: ADDRESS DEFICIENCIES ON PERRY

GENTRY BRIDGES OVER THE BIG SANDY YES RIVER. JOINT PROJECT WITH WEST

VIRGINIA. (010B00046L AND 010B00046R)(SD)

Type of Work: AM-BRIDGE (P)

Item#: 9-10016.00 Parent#: 9-10016.00 Length Bridge ID: 010B00046L, 010B00046R

Plan Year: 2018 Parent Year: 2018 0.10

FUND PH 2024 2025 2026 2027 2028 2029 2030 **Phase Total** С \$0 \$0 \$0 \$1,050,000 \$1,050,000 \$0 \$0 \$2,100,000 **BRO FY TOTAL:** \$0 \$0 \$0 \$1,050,000 \$1,050,000 \$0 \$0 \$2,100,000

US-60 Boyd From MP 2.575 To 2.627 On NHS Description: BRIDGE PROJECT IN BOYD COUNTY ON (010B00017N) US-60 AT CSX RAILROAD NO

Type of Work:

AM-BRIDGE (P) Item#: 9-10071.00 Parent#: 9-10071.00 Bridge ID: 010B00017N Length

Plan Year: 2022 Parent Year: 2022 0.05

2024 2025 2026 2027 2028 2029 2030 **Phase Total** FUND PH **FBP** D \$0 \$0 \$0 \$0 \$0 \$0 \$830,541 \$830,541 \$0 \$0 \$0 **FY TOTAL:** \$0 \$0 \$0 \$830,541 \$830,541

US-23 From MP 0.036 To 0.474 BRIDGE PROJECT IN BOYD COUNTY ON Boyd On NHS Description:

(010B00058N) US-23S AT OHIO YES

RIVER, CSX, STREETS

Type of Work: AM-BRIDGE (P)

Item#: 9-10074.00 Parent#: 9-10074.00 Bridge ID: Length 2022 0.44 Plan Year: 2022 Parent Year:

2024 2025 2026 2027 2028 2029 2030 FUND PH **Phase Total** С \$0 \$0 \$0 \$2,600,000 **BRO** \$0 \$2,600,000 \$0 \$0 **FY TOTAL:** \$0 \$0 \$0 \$2,600,000 \$0 \$0 \$0 \$2,600,000

NO

Boyd CR-1243

From MP 0.123 To 0.137

On NHS Description:

BRIDGE PROJECT IN BOYD COUNTY ON

(010C00018N) STRAIGHT CRK AT STRAIGHT

CREEK

Type of Work: AM-BRIDGE (P)

Item#:

9-10075.00 Parent#:

9-10075.00 Length Bridge ID:

010C00018N

Plan Year: 2022 Parent Year: 2022 0.01

FUND	РН	2024	2025	2026	2027	2028	2029	2030	Phase Total
FBP2	D	\$0	\$0	\$0	\$0	\$0	\$157,527	\$0	\$157,527
FBP2	С	\$0	\$0	\$0	\$0	\$0	\$1,050,180	\$0	\$1,050,180
FY TOT	AL:	\$0	\$0	\$0	\$0	\$0	\$1,207,707	\$0	\$1,207,707

YES

Boyd US-23 From MP 0.048 To 0.479

On NHS Description:

ADDRESS DEFICIENCIES OF BRIDGE ON US

23 OVER OHIO RIVER, CSX, STREETS

(010B00040N)

Type of Work: AM-BRIDGE (P)

Item#: Plan Year: 9-10096.00 Parent#:

2024 Parent Year:

9-10096.00 Length 2024 0.43

Bridge ID:

FUND	РН	2024	2025	2026	2027	2028	2029	2030	Phase Total
BRZ	С	\$0	\$0	\$0	\$2,000,000	\$0	\$0	\$0	\$2,000,000
FY TOT	AL:	\$0	\$0	\$0	\$2,000,000	\$0	\$0	\$0	\$2,000,000

YES

KY-180 Boyd

From MP 0.000 To 2.514

On NHS Description:

ADDRESS CONDITION OF KY-180 FROM

MILEPOINT 0 TO MILEPOINT 2.514

Type of Work:

Bridge ID:

AM-PAVEMENT (PRI)(P)

Item#: Plan Year: 9-20032.00 Parent#:

2024 Parent Year:

9-20032.00 Length

2024 2.51

FUND	РН	2024	2025	2026	2027	2028	2029	2030	Phase Total
STP3	D	\$0	\$150,000	\$0	\$0	\$0	\$0	\$0	\$150,000
STP3	С	\$0	\$2,850,000	\$0	\$0	\$0	\$0	\$0	\$2,850,000
FY TOT	AL:	\$0	\$3,000,000	\$0	\$0	\$0	\$0	\$0	\$3,000,000

US-23 Boyd

From MP 0.000 To 2.921

On NHS Description:

ADDRESS CONDITION OF US-23 FROM MILEPOINT 0 TO MILEPOINT 2.92

YES Type of Work:

AM-PAVEMENT (PRI)(P)

Item#

9-22308.00 Parent#: 2022 Parent Year:

9-22308.00

Length

Bridge ID:

Plan Year: 2022 2.92 2024 2025 2026 2027 2029 2030 FUND PH 2028 **Phase Total** NHPM D \$0 \$143,129 \$0 \$0 \$0 \$0 \$0 \$143,129 С \$0 \$0 NHPM \$0 \$2,719,451 \$0 \$0 \$0 \$2,719,451 **FY TOTAL:** \$0 \$0 \$0 \$0 \$2,862,580 \$0 \$0 \$2,862,580

KY-37 Boyle

From MP 13.730 To 13.800

On NHS Description: NO

Bridge ID:

INSTALL GUARDRAIL ON KY-37 IN BOYLE

COUNTY

Type of Work: SAF-GUARDRAIL(P)

Item#: Plan Year: 7-4309.00 Parent#:

2020 Parent Year:

7-4309.00

Length

2020 0.07

FUND	РН	2024	2025	2026	2027	2028	2029	2030	Phase Total
GR	С	\$0	\$15,000	\$0	\$0	\$0	\$0	\$0	\$15,000
FY TOT	AL:	\$0	\$15,000	\$0	\$0	\$0	\$0	\$0	\$15,000

NO

Boyle KY-2168

From MP 1.270 To 1.290

On NHS Description:

IMPROVE SAFETY BY DEMOLISHING AND REBUILDING THE BUSTER PIKE BRIDGE IN

THE SAME LOCATION (BY MOA, NORFOLK-SOUTHERN WILL PROVIDE \$200,000)

BRIDGE REPLACEMENT(P) Type of Work:

Item#: 7-80211.00 Parent#:

7-80211.00 Length Bridge ID:

Plan Year: 2022 Parent Year: 2022 0.02

FUND	РΗ	2024	2025	2026	2027	2028	2029	2030	Phase Total
FBP2	D	\$0	\$0	\$184,527	\$0	\$0	\$0	\$0	\$184,527
FBP2	С	\$0	\$0	\$1,230,178	\$0	\$0	\$0	\$0	\$1,230,178
FY TOT	AL:	\$0	\$0	\$1,414,705	\$0	\$0	\$0	\$0	\$1,414,705

Bracken KY-539 From MP 4.728 To 4.756

On NHS Description:

BRIDGE PROJECT IN BRACKEN COUNTY ON

\$0

\$2,428,000

(012B00023N) KY-539 AT WILLOW CREEK

NO Type of Work:

AM-BRIDGE (P)

6-10031.00 Parent#:

\$0

2020 Parent Year:

6-10031.00 Length Bridge ID:

012B00023N

Item#: 2022 Parent Year: Plan Year: 2022 0.03

FUND	РΗ	2024	2025	2026	2027	2028	2029	2030	Phase Total
FBP2	D	\$0	\$198,000	\$0	\$0	\$0	\$0	\$0	\$198,000
FBP2	С	\$0	\$2,230,000	\$0	\$0	\$0	\$0	\$0	\$2,230,000

NO

Breathitt

FY TOTAL:

From MP 21.600 To 21.840

\$2,428,000

On NHS Description:

\$0

INSTALL GUARDRAIL ON KY-30 IN

\$0

BREATHITT COUNTY

\$0

Type of Work: SAF-GUARDRAIL(P)

Item#: Plan Year:

10-4313.00 Parent#:

KY-30

10-4313.00 2020

Length 0.24

\$0

Bridge ID:

2024 FUND PH 2025 2026 2027 2028 2029 2030 **Phase Total** GR С \$0 \$51,000 \$0 \$0 \$0 \$0 \$0 \$51,000 FY TOTAL: \$0 \$51,000 \$0 \$0 \$0 \$0 \$0 \$51,000

Breathitt KY-30 From MP 9.450 To 9.510

On NHS Description:

INSTALL GUARDRAIL ON KY-30 IN

NO

Type of Work:

BREATHITT COUNTY SAF-GUARDRAIL(P)

Item# Plan Year: 10-4314.00 Parent#:

2020 Parent Year:

10-4314.00 Length 2020 0.06

Bridge ID:

FUND	РН	2024	2025	2026	2027	2028	2029	2030	Phase Total
GR	С	\$0	\$13,000	\$0	\$0	\$0	\$0	\$0	\$13,000
FY TOT	ΓAL:	\$0	\$13,000	\$0	\$0	\$0	\$0	\$0	\$13,000

NO

Breckinridge **KY-261** From MP 15.730 To 15.750

On NHS Description:

REPLACE LOW WATER STRUCTURE ON KY

261 AT MP 15.74. (18CCN)

Type of Work:

DRAINAGE IMPROVE(P)

4-8902.00 Parent#:

Length

Bridge ID:

Item#: 4-8902.00 Plan Year: 2016 Parent Year: 2016 0.02

FUND	РН	2024	2025	2026	2027	2028	2029	2030	Phase Total
BRX	D	\$100,000	\$0	\$0	\$0	\$0	\$0	\$0	\$100,000
BRX	R	\$25,000	\$0	\$0	\$0	\$0	\$0	\$0	\$25,000
BRX	U	\$25,000	\$0	\$0	\$0	\$0	\$0	\$0	\$25,000
BRX	С	\$0	\$400,000	\$0	\$0	\$0	\$0	\$0	\$400,000
FY TOT	AL:	\$150,000	\$400,000	\$0	\$0	\$0	\$0	\$0	\$550,000

YES

Bullitt I -65 From MP 120.880 To 123.180

On NHS Description:

IMPROVE SAFETY, REDUCE CONGESTION

AND ADDRESS CONDITION OF PCC

PAVEMENT ON I-65 FROM EXIT 121/KY 1526 TO EXIT 125/I-265 (MP 120.88 TO 124.00).

RECONSTRUCTION Type of Work:

Item#:

5-575.00 Parent#:

5-575.00 Length Bridge ID:

Plan Year:	2022	Parent Year:	2022	2.30

FUND	РΗ	2024	2025	2026	2027	2028	2029	2030	Phase Total
NHPM	D	\$3,500,000	\$0	\$0	\$0	\$0	\$0	\$0	\$3,500,000
FY TOTA	AL:	\$3,500,000	\$0	\$0	\$0	\$0	\$0	\$0	\$3,500,000

Bullitt KY-1319 From MP 2.110 To 2.240

On NHS Description:

INSTALL GUARDRAIL ON KY-1319 IN

NO

BULLITT COUNTY SAF-GUARDRAIL(P)

Item#:

5-4309.00 Parent#:

5-4309.00

Length

Type of Work:

Bridge ID:

Diam Wasse	00000 B W	0000	0.40
Plan Year:	2020 Parent Year:	2020	0.13

FUND	РН	2024	2025	2026	2027	2028	2029	2030	Phase Total
GR	С	\$0	\$27,000	\$0	\$0	\$0	\$0	\$0	\$27,000
FY TOT	AL:	\$0	\$27,000	\$0	\$0	\$0	\$0	\$0	\$27,000

Bullitt KY-1526 From MP 14.321 To 14.375

On NHS Description:

BRIDGE PROJECT IN BULLITT COUNTY ON

(015B00057N) KY 1526 AT FLOYDS FORK

NO Type of Work:

AM-BRIDGE (P)

Item#: Plan Year:

FUND

FBP

FBP

FY TOTAL:

\$366,397

\$2,442,648

\$2,809,045

2024

5-10035.00 Parent#: 2022 Parent Year:

2025

5-10035.00 Length 2022 0.05

2026

\$0

\$0

\$0

Bridge ID: 015B00057N

\$0

\$0

2030 2027 2028 2029 **Phase Total** \$0 \$0 \$0 \$0 \$366,397

\$0

\$0

Bullitt **KY-480**

PH

D

С

From MP 0.000 To 5.140

\$0

\$0

\$0

On NHS Description:

\$0

\$0

ADDRESS CONDITION OF KY-480 FROM MILEPOINT 2.831 TO MILEPOINT 5.14

\$0

\$0

\$2,442,648

\$2,809,045

Type of Work:

AM-PAVEMENT (PRI)(P)

Item#: Plan Year: 5-20036.00 Parent#:

2018 Parent Year:

5-20036.00 2018

Length 5.14

Bridge ID:

FUND PH 2024 2025 2026 2027 2028 2029 2030 **Phase Total** \$0 \$150,000 NHPM D \$0 \$0 \$0 \$0 \$0 \$150,000 NHPM С \$0 \$0 \$0 \$0 \$0 \$2,850,000 \$0 \$2,850,000 \$0 \$0 **FY TOTAL:** \$0 \$0 \$0 \$3,000,000 \$0 \$3,000,000

YES

NO

Bullitt I -65 From MP 110.700 To 118.580

On NHS Description:

ADDRESS CONDITION OF I-065 FROM

MILEPOINT 110.7 TO MILEPOINT 118.58

Type of Work:

AM-PAVEMENT (INT)(P)

Item#: Plan Year: 5-22067.00 Parent#:

2022 Parent Year:

5-22067.00 Length

2022 7.88 Bridge ID:

FUND	РН	2024	2025	2026	2027	2028	2029	2030	Phase Total
NHPM	D	\$0	\$0	\$0	\$0	\$7,801,200	\$0	\$0	\$7,801,200
NHPM	С	\$0	\$0	\$0	\$0	\$70,210,800	\$0	\$0	\$70,210,800
FY TOT	AL:	\$0	\$0	\$0	\$0	\$78,012,000	\$0	\$0	\$78,012,000

YES

Bullitt I -65

From MP 118.580 To 123.180

On NHS Description:

ADDRESS CONDITION OF I-065 FROM

MILEPOINT 118.58 TO MILEPOINT 123.18

Type of Work: AM-PAVEMENT (INT)(P)

Item#: Plan Year:

5-22068.00 Parent#: 2022 Parent Year: 5-22068.00 Length Bridge ID:

Plan Ye	ar:	2022 Pa	rent Year:	2022 4.60					
FUND	РН	2024	2025	2026	2027	2028	2029	2030	Phase Total
NHPM	D	\$0	\$0	\$0	\$0	\$0	\$5,200,000	\$0	\$5,200,000
NHPM	С	\$0	\$0	\$0	\$0	\$0	\$46,800,000	\$0	\$46,800,000
FY TOT	AL:	\$0	\$0	\$0	\$0	\$0	\$52,000,000	\$0	\$52,000,000

US-231 **Butler**

From MP 17.104 To 17.152

On NHS Description:

BRIDGE PROJECT IN BUTLER COUNTY ON (016B00002N) US-231 AT W FK INDIAN CAMP

CREEK

NO

Type of Work: AM-BRIDGE (P)

Item#:

3-10031.00 Parent#:

3-10031.00 Length Bridge ID:

016B00002N

Dlan	Year:
Pian	rear:

2022 Parent Year: 2022 0.05

FUND	РН	2024	2025	2026	2027	2028	2029	2030	Phase Total
FBP	D	\$0	\$0	\$0	\$0	\$0	\$0	\$623,738	\$623,738
FY TOT	AL:	\$0	\$0	\$0	\$0	\$0	\$0	\$623,738	\$623,738

NO

US-231 **Butler**

From MP 7.980 To 7.984

On NHS Description:

BRIDGE PROJECT IN BUTLER COUNTY ON

(016B00012N) US-231 AT RENFROW CREEK

3-10032.00 Parent#: 3-10032.00 Type of Work:

AM-BRIDGE (P)

Plan Year:

Item#:

Length

Bridge ID: 016B00012N

2022 Parent Year:

2022 0.00

FUND	РН	2024	2025	2026	2027	2028	2029	2030	Phase Total
BRX	D	\$0	\$0	\$0	\$0	\$0	\$0	\$79,200	\$79,200
BRX	С	\$0	\$0	\$0	\$0	\$0	\$0	\$528,000	\$528,000
FY TOT	AL:	\$0	\$0	\$0	\$0	\$0	\$0	\$607,200	\$607,200

Butler **KY-70** From MP 8.484 To 8.534

On NHS Description:

BRIDGE PROJECT IN BUTLER COUNTY ON

(016B00016N) KY-70 AT MUDDY CREEK

NO

AM-BRIDGE (P)

Item#:

3-10033.00 Parent#:

3-10033.00 Length

Plan Year:

Bridge ID:

Type of Work:

016B00016N

2022 Parent Year:

2022

0.05

FUND	РΗ	2024	2025	2026	2027	2028	2029	2030	Phase Total
BRZ	D	\$0	\$0	\$0	\$0	\$0	\$0	\$619,641	\$619,641
BRZ	С	\$0	\$0	\$0	\$0	\$0	\$0	\$4,130,940	\$4,130,940
FY TOT	AL:	\$0	\$0	\$0	\$0	\$0	\$0	\$4,750,581	\$4,750,581

YES

Butler I -165 From MP 32.663 To 32.811

On NHS Description:

BRIDGE PROJECT IN BUTLER COUNTY ON

(016B00061N) I-165 AT GREEN RIVER

3-10037.00

Type of Work:

AM-BRIDGE (P)

Item#:

Length

Plan Year:

2022 Parent Year:

3-10037.00 Parent#:

2022 0.15 Bridge ID: 016B00061N

FUND	РН	2024	2025	2026	2027	2028	2029	2030	Phase Total
BRO	D	\$1,588,000	\$0	\$0	\$0	\$0	\$0	\$0	\$1,588,000
FBP	С	\$15,880,000	\$0	\$0	\$0	\$0	\$0	\$0	\$15,880,000
FY TOT	AL:	\$17.468.000	\$0	\$0	\$0	\$0	\$0	\$0	\$17.468.000

NO

Butler KY-340

Item#:

From MP 7.882 To 7.888

On NHS Description:

Bridge ID:

ADDRESS DEFICIENCIES OF BRIDGE ON KY 340 OVER E PRONG INDIAN CAMP CREE

(016B00042N)

016B00042N

3-10054.00 Parent#: 3-10054.00 Length Type of Work: AM-BRIDGE (P)

Plan Year: 2024 Parent Year: 2024 0.01

FUND	РН	2024	2025	2026	2027	2028	2029	2030	Phase Total
BRZ	D	\$0	\$0	\$0	\$0	\$0	\$0	\$101,376	\$101,376
FY TOT	AL:	\$0	\$0	\$0	\$0	\$0	\$0	\$101,376	\$101,376

NO

Butler US-231 From MP 10.676 To 10.943

On NHS Description:

ADDRESS CONDITION OF US-231 FROM

MILEPOINT 10.68 TO MILEPOINT 10.94

AM-PAVEMENT (PRI)(P) Type of Work:

Item#:

3-22311.00 Parent#:

3-22311.00

Bridge ID:

Length Plan Year: 2022 Parent Year: 2022 0.27

FUND	РΗ	2024	2025	2026	2027	2028	2029	2030	Phase Total
STP4	D	\$0	\$0	\$50,000	\$0	\$0	\$0	\$0	\$50,000
STP4	С	\$0	\$0	\$950,000	\$0	\$0	\$0	\$0	\$950,000
FY TOT	AL:	\$0	\$0	\$1,000,000	\$0	\$0	\$0	\$0	\$1,000,000

Caldwell KY-139

From MP 18.200 To 18.430

On NHS Description:

INSTALL GUARDRAIL ON KY-139 IN

NO

CALDWELL COUNTY Type of Work: SAF-GUARDRAIL(P)

2-4314.00 Parent#: 2-4314.00 Length

\$50,000

\$50,000

Plan Year: FUND PH

Item#:

GR

FY TOTAL:

2020 Parent Year:

\$0

\$0

2024

2020 0.23

2026

Bridge ID:

2027	2028	2029	2030	Phase Total
\$0	\$0	\$0	\$0	\$50,000

\$0

Caldwell I -69

С

From MP 89.823 To 89.848

2025

On NHS Description:

\$0

BRIDGE PROJECT IN CALDWELL COUNTY

\$0

\$50,000

ON (017B00033L) I-69 AT TRADEWATER

RIVER

Type of Work: AM-BRIDGE (P)

Item#: 2-10062.00 Parent#:

2-10062.00 2022

Length 0.03

\$0

\$0

\$0

Plan Year:

2022 Parent Year:

Bridge ID: 017B00033L, 017B00033R

FUND	РН	2024	2025	2026	2027	2028	2029	2030	Phase Total
BRO	D	\$0	\$0	\$0	\$0	\$0	\$618,361	\$0	\$618,361
BRO	С	\$0	\$0	\$0	\$0	\$0	\$4,122,405	\$0	\$4,122,405
FY TOT	AL:	\$0	\$0	\$0	\$0	\$0	\$4,740,766	\$0	\$4,740,766

NO

YES

Caldwell KY-293

From MP 18.117 To 18.199

On NHS Description:

BRIDGE PROJECT IN CALDWELL COUNTY

ON (017B00050N) KY-293 AT DONALDSON

CREEK

AM-BRIDGE (P)

Item#: 2-10063.00 Parent#: 2-10063.00 Length Plan Year:

0.08 2022 Parent Year: 2022

Bridge ID:

Type of Work:

017B00050N

FUND	РН	2024	2025	2026	2027	2028	2029	2030	Phase Total
FBP	D	\$0	\$0	\$0	\$0	\$0	\$0	\$952,250	\$952,250
FY TOT	AL:	\$0	\$0	\$0	\$0	\$0	\$0	\$952,250	\$952,250

NO

Caldwell CR-1011

From MP 1.191 To 1.231

On NHS Description:

BRIDGE PROJECT IN CALDWELL COUNTY

ON (017B00060N) LEWISTOWN CHURCH R AT

Type of Work: AM-BRIDGE (P)

Item#:

2-10064.00 Parent#:

2-10064.00 Length

017B00060N

Plan Year:

2022 Parent Year:

2022 0.04 Bridge ID:

FUND	РН	2024	2025	2026	2027	2028	2029	2030	Phase Total
FBP	D	\$0	\$0	\$0	\$0	\$0	\$0	\$262,829	\$262,829
FY TOT	AL:	\$0	\$0	\$0	\$0	\$0	\$0	\$262,829	\$262,829

Caldwell KY-1592 From MP 2.636 To 2.642

On NHS Description:

BRIDGE PROJECT IN CALDWELL COUNTY

NO

ON (017B00076N) KY-1592 AT TOWERY

BRANCH

AM-BRIDGE (P) Type of Work:

Item#:

2-10065.00 Parent#:

2-10065.00

Length

Bridge ID:

017B00076N

Plan Year: 2022 Parent Year: 2022

0.01

FUND	РΗ	2024	2025	2026	2027	2028	2029	2030	Phase Total
BRX	D	\$0	\$0	\$50,000	\$0	\$0	\$0	\$0	\$50,000
BRX	R	\$0	\$0	\$1,500	\$0	\$0	\$0	\$0	\$1,500
BRX	С	\$0	\$0	\$923,687	\$0	\$0	\$0	\$0	\$923,687
FY TOT	AL:	\$0	\$0	\$975,187	\$0	\$0	\$0	\$0	\$975,187

Caldwell 1-24 From MP 54.842 To 55.537

On NHS Description:

YES

ADDRESS CONDITION OF I-024 NON-

CARDINAL DIRECTION FROM MILEPOINT

54.842 TO MILEPOINT 55.537

Type of Work: AM-PAVEMENT (INT)(P)

Item#:

2-20062.00 Parent#:

2-20062.00

Length 0.70

Bridge ID:

Plan Ye	Plan Year: 2024 Parent Year:			2024 0.70					
FUND	РΗ	2024	2025	2026	2027	2028	2029	2030	Phase Total
NHPM	D	\$0	\$0	\$139,000	\$0	\$0	\$0	\$0	\$139,000
NHPM	С	\$0	\$0	\$1,251,000	\$0	\$0	\$0	\$0	\$1,251,000
FY TOT	AL:	\$0	\$0	\$1,390,000	\$0	\$0	\$0	\$0	\$1,390,000

Caldwell

I -69

From MP 73.694 To 79.350

On NHS Description:

ADDRESS CONDITION OF I-069 FROM MILEPOINT 73.694 TO MILEPOINT 77.994

YES Type of Work: AM-PAVEMENT (INT)(P)

Item#: Plan Year:

2-22079.00 Parent#: 2022 Parent Year:

2-22079.00 2022

Length 5.66

Bridge ID:

FUND	РН	2024	2025	2026	2027	2028	2029	2030	Phase Total
NHPM	D	\$0	\$0	\$0	\$1,847,627	\$0	\$0	\$0	\$1,847,627
NHPM	С	\$0	\$0	\$0	\$16,628,639	\$0	\$0	\$0	\$16,628,639
FY TOT	AL:	\$0	\$0	\$0	\$18,476,266	\$0	\$0	\$0	\$18,476,266

YES

Caldwell I -69 From MP 77.994 To 79.350

On NHS Description:

ADDRESS CONDITION OF I-069 FROM MILEPOINT 77.994 TO MILEPOINT 79.35

Type of Work:

AM-PAVEMENT (INT)(P)

Item#: 2-22080.00 Parent#: 2-22080.00 Plan Year:

2022 Parent Year:

Length

2022 1.36 Bridge ID:

FUND	РН	2024	2025	2026	2027	2028	2029	2030	Phase Total
NHPM	D	\$0	\$0	\$0	\$128,409	\$0	\$0	\$0	\$128,409
NHPM	С	\$0	\$0	\$0	\$1,155,685	\$0	\$0	\$0	\$1,155,685
FY TOT	AL:	\$0	\$0	\$0	\$1,284,094	\$0	\$0	\$0	\$1,284,094

YFS

Caldwell I -69 From MP 79.350 To 82.934

On NHS Description:

ADDRESS CONDITION OF I-069 FROM MILEPOINT 79.35 TO MILEPOINT 82.934

AM-PAVEMENT (INT)(P)

Type of Work: Item#: 2-22081.00 Parent#:

Plan Year:

FY TOTAL:

2022 Parent Year:

2-22081.00 Length 2022 3.58

Bridge ID:

Bridge ID:

2024 2025 2026 2027 2028 2029 2030 FUND PH **Phase Total** \$0 \$0 \$0 \$0 \$0 \$0 \$352,122 STP3 D \$352,122 STP3 С \$0 \$0 \$0 \$0 \$0 \$0 \$3,169,099 \$3,169,099 **FY TOTAL:** \$0 \$0 \$0 \$0 \$0 \$0 \$3,521,221 \$3,521,221

I -69 Caldwell From MP 86.344 To 89.848 On NHS Description: ADDRESS CONDITION OF I-069 FROM MILEPOINT 86.344 TO MILEPOINT 89.848

YFS

AM-PAVEMENT (INT)(P) Type of Work:

Item#: 2-22082.00 Parent#: 2-22082.00 Length

2022 Parent Year: 2022 3.50 Plan Year:

FUND	РН	2024	2025	2026	2027	2028	2029	2030	Phase Total
STP4	D	\$0	\$0	\$0	\$0	\$0	\$331,819	\$0	\$331,819
STP4	С	\$0	\$0	\$0	\$0	\$0	\$2,986,371	\$0	\$2,986,371
FY TOT	AL:	\$0	\$0	\$0	\$0	\$0	\$3,318,190	\$0	\$3,318,190

Calloway **KY-121** From MP 10.834 To 10.852 On NHS Description: BRIDGE PROJECT IN CALLOWAY COUNTY ON (018B00018N) KY-121 AT CLAYTON NO

CREEK

Type of Work: AM-BRIDGE (P)

\$0

Item#: 1-10099.00 Parent#: 1-10099.00 Length Bridge ID: 018B00018N

Plan Year: 2022 Parent Year: 2022 0.02

\$2,640,000

2024 2025 2026 2027 2028 2029 2030 FUND PH **Phase Total** \$0 **FBP** D \$240,000 \$0 \$0 \$0 \$0 \$0 \$240,000 С \$2,400,000 \$0 \$0 \$0 \$0 \$0 \$0 \$2,400,000 **FBP**

\$0

KY-121 From MP 5.220 To 5.276 Calloway On NHS Description: BRIDGE PROJECT IN CALLOWAY COUNTY

ON (018B00023N) KY-121 AT BLOOD RIVER NO

\$0

\$0

\$2,640,000

Type of Work: AM-BRIDGE (P) Item#: 1-10100.00 Parent#: 1-10100.00 Length **Bridge ID:** 018B00023N

\$0

\$0

2022 Parent Year: 2022 0.06 Plan Year:

FUND PH 2024 2025 2026 2027 2028 2029 2030 **Phase Total FBP** D \$659,073 \$0 \$0 \$0 \$0 \$0 \$0 \$659,073 \$0 **FBP** С \$4,393,818 \$0 \$0 \$0 \$0 \$0 \$4,393,818 **FY TOTAL:** \$0 \$5,052,891 \$5,052,891 \$0 \$0 \$0 \$0 \$0

From MP 4.208 To 4.240 On NHS Description: BRIDGE PROJECT IN CALLOWAY COUNTY Calloway **KY-783**

> ON (018B00045N) KY-783 AT MIDDLE FORK NO

CLARKS RIVER

Type of Work: AM-BRIDGE (P)

Item#: 1-10101.00 Parent#: 1-10101.00 Length Bridge ID: 018B00045N Plan Year: 2022 Parent Year: 2022 0.03

2024 2030 FUND PH 2025 2026 2027 2028 2029 **Phase Total** \$0 **FBP** D \$200,000 \$0 \$0 \$0 \$0 \$0 \$200,000 **FBP** С \$2,000,000 \$0 \$0 \$0 \$0 \$0 \$0 \$2,000,000 **FY TOTAL:** \$2,200,000 \$0 \$0 \$0 \$0 \$0 \$0 \$2,200,000

NO

KY-1346 Calloway From MP 4.067 To 4.085 On NHS Description:

BRIDGE PROJECT IN CALLOWAY COUNTY

ON (018B00066N) KY-1346 AT BRANCH OF

JONATHAN CREEK

Type of Work: AM-BRIDGE (P)

Item#:

1-10102.00 Parent#:

1-10102.00 Length

018B00066N

Plan Year:

2022 Parent Year:

2022 0.02 Bridge ID:

FUND	PH	2024	2025	2026	2027	2028	2029	2030	Phase Total
FBP	D	\$0	\$0	\$0	\$0	\$0	\$0	\$190,000	\$190,000
FY TOT	AL:	\$0	\$0	\$0	\$0	\$0	\$0	\$190,000	\$190,000

NO

KY-893 Calloway

From MP 23.480 To 23.490

On NHS Description:

BRIDGE PROJECT IN CALLOWAY COUNTY

ON (018B00079N) KY-893 AT BRANCH OF

MCCULLOUGH CRE

Type of Work: AM-BRIDGE (P)

Item#:

1-10103.00 Parent#:

1-10103.00

Length

Bridge ID:

2022

0.01

018B00079N

Plan Year:

2022 Parent Year:

FUND	РН	2024	2025	2026	2027	2028	2029	2030	Phase Total
BRZ	D	\$0	\$0	\$0	\$0	\$0	\$139,829	\$0	\$139,829
BRZ	С	\$0	\$0	\$0	\$0	\$0	\$932,190	\$0	\$932,190
FY TOT	AL:	\$0	\$0	\$0	\$0	\$0	\$1,072,019	\$0	\$1,072,019

YES

Calloway **US-641** From MP 0.000 To 2.873

On NHS Description:

ADDRESS CONDITION OF US-641X FROM

MILEPOINT 0 TO MILEPOINT 2.87

Type of Work:

AM-PAVEMENT (PRI)(P)

Bridge ID:

Item#: Plan Year:

FUND PH STP4

D

С

1-22312.00 Parent#: 2022 Parent Year: 1-22312.00 Length

2022 2.87

2024	2025	2026	2027	2028	2029	2030	Phase Total
\$100,000	\$0	\$0	\$0	\$0	\$0	\$0	\$100,000
\$1,900,000	\$0	\$0	\$0	\$0	\$0	\$0	\$1,900,000
\$2,000,000	\$0	\$0	\$0	\$0	\$0	\$0	\$2,000,000

Campbell Kenton

Item#:

FY TOTAL:

STP4

KY-8 KY-8

From MP 0.000 To 0.190 From MP 7.600 To 7.662

On NHS Description: YES

REPLACE 4TH STREET BRIDGE OVER THE LICKING RIVER BETWEEN COVINGTON AND

NEWPORT; (PROJECT COSTS ARE STILL BEING REFINED) BRIDGE NUMBER

059B00037N

Type of Work: AM-BRIDGE (P)

6-1086.00 Parent#: 6-1086.00 Length Bridge ID: 059B00037N

Plan Year: 2018 Parent Year: 2018 Bridge ID: 0.25

FUND	РН	2024	2025	2026	2027	2028	2029	2030	Phase Total
BRO	С	\$0	\$15,000,000	\$35,000,000	\$0	\$0	\$0	\$0	\$50,000,000
FBP	С	\$0	\$14,080,000	\$0	\$0	\$0	\$0	\$0	\$14,080,000
FY TOT	AL:	\$0	\$29,080,000	\$35,000,000	\$0	\$0	\$0	\$0	\$64,080,000

Campbell

I -471

From MP 4.767 To 5.013

On NHS Description:

BRIDGE PROJECT IN CAMPBELL COUNTY

YES

ON (019B00039L) I-471 NC AT OHIO RIVER

Type of Work: AM-BRIDGE (P)

Item#:

6-10035.00 Parent#:

6-10035.00 Length Bridge ID:

2022 Parent Year: 2022 Plan Year: 0.25

FUND	РΗ	2024	2025	2026	2027	2028	2029	2030	Phase Total
BRO	С	\$1,250,000	\$0	\$0	\$0	\$0	\$0	\$15,000,000	\$16,250,000
FY TOT	AL:	\$1,250,000	\$0	\$0	\$0	\$0	\$0	\$15,000,000	\$16,250,000

Phase Total

\$16,250,000

\$16,250,000

KENTUCKY TRANSPORTATION CABINET SIX YEAR HIGHWAY PLAN FY - 2024 THRU FY - 2030

YFS

2027

YES

Campbell I -471 From MP 4.767 To 5.013

On NHS Description:

BRIDGE PROJECT IN CAMPBELL COUNTY

ON (019B00039R) I-471 AT OHIO RIVER

2030

\$15,000,000

\$15,000,000

Type of Work: AM-BRIDGE (P)

Item#:

6-10036.00 Parent#:

2024

I -275

\$1,250,000

\$1,250,000

6-10036.00 Length

2028

019B00039L, 019B00039R

2029

Plan Year: FUND PH

BRO FY TOTAL:

Campbell

2022 Parent Year:

2022 0.25

\$0

\$0

2026

Bridge ID:

С

From MP 73.061 To 73.333

\$0

\$0

2025

On NHS Description:

\$0

\$0

ADDRESS DEFICIENCIES OF BRIDGE ON I

275 OVER OHIO RIVER @ BRENT

\$0

\$0

(019B00040L)

Type of Work: AM-BRIDGE (P)

\$0

\$0

Item#

6-10051.00 Parent#:

6-10051.00

019B00040L, 019B00040R

Plan Year:

2024 Parent Year:

Length 2024 0.27

Bridge ID:

FUND	РН	2024	2025	2026	2027	2028	2029	2030	Phase Total
BRO	С	\$2,500,000	\$0	\$0	\$0	\$0	\$0	\$0	\$2,500,000
FY TOT	AL:	\$2,500,000	\$0	\$0	\$0	\$0	\$0	\$0	\$2,500,000

Campbell 1-275 From MP 73.063 To 73.335

On NHS Description:

YES

ADDRESS DEFICIENCIES OF BRIDGE ON I

275 OVER OHIO RIVER @ BRENT

(019B00040R)

Type of Work:

AM-BRIDGE (P)

Item#: Plan Year:

BRO

6-10053.00 Parent#: 2024 Parent Year: 6-10053.00 Length 2024 0.27

Bridge ID: 019B00040L, 019B00040R

FUND PH 2024 2025 2026 2027 2028 2029 2030 **Phase Total** С \$2,500,000 \$0 \$0 \$0 \$0 \$0 \$0 \$2,500,000 **FY TOTAL:** \$2,500,000 \$0 \$0 \$0 \$0 \$0 \$0 \$2,500,000

Campbell

1-275

From MP 73.061 To 77.579

On NHS Description:

ADDRESS CONDITION OF I-275 FROM

MILEPOINT 73.061 TO MILEPOINT 77.579

YES

Type of Work: AM-PAVEMENT (INT)(P)

Item#: Plan Year: 6-20010.00 Parent#:

2018 Parent Year:

6-20010.00 2018

Length 4.52

Bridge ID:

FUND	РН	2024	2025	2026	2027	2028	2029	2030	Phase Total
NHPM	D	\$0	\$0	\$0	\$0	\$0	\$0	\$1,302,349	\$1,302,349
NHPM	С	\$0	\$0	\$0	\$0	\$0	\$0	\$11,721,144	\$11,721,144
FY TOT	AL:	\$0	\$0	\$0	\$0	\$0	\$0	\$13,023,493	\$13,023,493

Campbell

KY-1892

From MP 1.470 To 2.100

On NHS Description:

ADDRESS CONDITION OF KY-1892 FROM MILEPOINT 1.47 TO MILEPOINT 2.1

NO

Type of Work:

AM-PAVEMENT (PRI)(P)

Item#:

Bridge ID:

6-20014.00 Parent#: 6-20014.00 Length Plan Year: 2018 Parent Year: 2018 0.63

FUND	РН	2024	2025	2026	2027	2028	2029	2030	Phase Total
STP5	D	\$0	\$0	\$137,500	\$0	\$0	\$0	\$0	\$137,500
STP5	С	\$0	\$0	\$2,612,500	\$0	\$0	\$0	\$0	\$2,612,500
FY TOT	AL:	\$0	\$0	\$2,750,000	\$0	\$0	\$0	\$0	\$2,750,000

NO

Campbell **US-27**

From MP 8.831 To 10.517

On NHS Description:

ADDRESS CONDITION OF US-27 FROM

MILEPOINT 8.83 TO MILEPOINT 10.52

Type of Work: AM-PAVEMENT (PRI)(P)

Item#: Plan Year:

6-20017.00 Parent#: 2018 Parent Year: 6-20017.00 Length 2018

1.69

Bridge ID:

FUND	РН	2024	2025	2026	2027	2028	2029	2030	Phase Total
STP5	D	\$0	\$0	\$0	\$0	\$0	\$0	\$40,000	\$40,000
STP5	С	\$0	\$0	\$0	\$0	\$0	\$0	\$760,000	\$760,000
FY TOT	AL:	\$0	\$0	\$0	\$0	\$0	\$0	\$800,000	\$800,000

Campbell KY-8

From MP 15.970 To 19.360

On NHS Description:

ADDRESS CONDITION OF KY-8 FROM MILEPOINT 15.97 TO MILEPOINT 19.36

NO

Type of Work:

AM-PAVEMENT (PRI)(P)

Item#: Plan Year: 6-20049.00 Parent#: 2018 Parent Year: 6-20049.00 Length 2018 3.39

Bridge ID:

FUND	РН	2024	2025	2026	2027	2028	2029	2030	Phase Total
STP5	D	\$0	\$0	\$276,850	\$0	\$0	\$0	\$0	\$276,850
STP5	С	\$0	\$0	\$5,260,150	\$0	\$0	\$0	\$0	\$5,260,150
FY TOT	AL:	\$0	\$0	\$5,537,000	\$0	\$0	\$0	\$0	\$5,537,000

Carlisle US-51 From MP 1.713 To 1.721

\$0

\$0

\$0

On NHS Description:

BRIDGE PROJECT IN CARLISLE COUNTY ON

(020B00002N) US-51 AT GADDIE CREEK

NO Type of Work:

Bridge ID:

AM-BRIDGE (P)

Item#:

FBP

FBP

FY TOTAL:

1-10104.00 Parent#:

\$122,019

\$1,220,182 \$1,342,201

2024

1-10104.00 Length

020B00002N

2022 Parent Year: Plan Year: 2022 0.01

2025

FUND PH

2026

2027 2028 2029 2030 **Phase Total** \$0 \$0 \$0 \$0 \$122,019 \$0 \$0 \$0 \$0 \$1,220,182

\$0

Carlisle

D

С

From MP 4.438 To 4.442 US-51

On NHS Description:

\$0

BRIDGE PROJECT IN CARLISLE COUNTY ON

(020B00004N) US-51 AT LITTLE MAYFIELD

\$0

\$1,342,201

CREEK

Type of Work: AM-BRIDGE (P)

\$0

Item#:

1-10105.00 Parent#:

1-10105.00

Length

Bridge ID:

020B00004N

Plan Year:

2022 Parent Year:

2022

0.00

\$0

\$0

\$0

2030 FUND PH 2024 2025 2026 2027 2028 2029 **Phase Total FBP** D \$140,000 \$0 \$0 \$0 \$0 \$0 \$0 \$140,000 \$1,400,000 \$0 \$0 \$0 \$0 \$1,400,000 **FBP** С \$0 \$0 \$0 **FY TOTAL:** \$1,540,000 \$0 \$0 \$0 \$1,540,000 \$0 \$0

NO

Carlisle **KY-80** From MP 2.478 To 2.484

On NHS Description:

BRIDGE PROJECT IN CARLISLE COUNTY ON (020B00068N) KY-80 AT LONGGEAR CREEK

NO

Type of Work: AM-BRIDGE (P)

Item#:

1-10107.00 Parent#:

1-10107.00

Length

Bridge ID: 020B00068N

Plan Year:

2022

2022 Parent Year:

0.01

FUND	РН	2024	2025	2026	2027	2028	2029	2030	Phase Total
BRX	D	\$0	\$0	\$0	\$0	\$88,704	\$0	\$0	\$88,704
BRX	С	\$0	\$0	\$0	\$0	\$591,360	\$0	\$0	\$591,360
FY TOT	AL:	\$0	\$0	\$0	\$0	\$680,064	\$0	\$0	\$680,064

From MP 5.697 To 5.947

BRIDGE PROJECT IN CARROLL COUNTY ON On NHS Description: (021B00043N) US-42 AT KENTUCKY RIVER & NO

CITY ST

Type of Work: AM-BRIDGE (P) 021B00043N Bridge ID:

Item#: 6-1084.00 Parent#: 6-1084.00 Length

Plan Year: 2016 Parent Year: 2016 0.25

US-42

Carroll

FUND	РН	2024	2025	2026	2027	2028	2029	2030	Phase Total
BRX	D	\$2,262,000	\$0	\$0	\$0	\$0	\$0	\$0	\$2,262,000
BRX	С	\$0	\$10,000,000	\$0	\$0	\$0	\$0	\$0	\$10,000,000
FBP	С	\$0	\$14,620,000	\$0	\$0	\$0	\$0	\$0	\$14,620,000
FY TOT	AL:	\$2,262,000	\$24,620,000	\$0	\$0	\$0	\$0	\$0	\$26,882,000

Carroll **KY-36** From MP 22.747 To 22.783 On NHS Description: BRIDGE PROJECT IN CARROLL COUNTY ON

(021B00009N) KY-36 AT LICK CREEK NO

Type of Work: AM-BRIDGE (P)

Item#: 6-10037.00 Parent#: 6-10037.00 Bridge ID: 021B00009N Length

2022 Parent Year: 2022 0.04 Plan Year:

FUND	РН	2024	2025	2026	2027	2028	2029	2030	Phase Total
FBP2	D	\$0	\$259,000	\$0	\$0	\$0	\$0	\$0	\$259,000
FBP2	С	\$0	\$2,590,000	\$0	\$0	\$0	\$0	\$0	\$2,590,000
FY TOT	AL:	\$0	\$2,849,000	\$0	\$0	\$0	\$0	\$0	\$2,849,000

From MP 46.120 To 53.430 On NHS Description: ADDRESS CONDITION OF I-071 FROM Carroll I -71

MILEPOINT 46.1205 TO MILEPOINT 53.433 YES

Type of Work: AM-PAVEMENT (INT)(P)

Item#: 6-20020.00 Parent#: 6-20020.00 Bridge ID: Length

Plan Year: 2018 Parent Year: 2018 7.31

2024 2030 FUND PH 2025 2026 2027 2028 2029 **Phase Total** NHPM \$0 \$2,000,000 \$0 \$0 \$0 \$0 \$0 \$2,000,000 NHPM C \$0 \$18,000,000 \$0 \$0 \$0 \$0 \$0 \$18,000,000 **FY TOTAL:** \$0 \$20,000,000 \$0 \$0 \$0 \$0 \$0 \$20,000,000

ADDRESS CONDITION OF KY-467 FROM KY-467 From MP 0.000 To 4.520 On NHS Description: Carroll MILEPOINT 0 TO MILEPOINT 4.52

NO

AM-PAVEMENT (PRI)(P) Type of Work:

Item#: 6-20050.00 Parent#: 6-20050.00 Bridge ID: Length

Plan Year: 2018 Parent Year: 2018 4.52

FUND	РН	2024	2025	2026	2027	2028	2029	2030	Phase Total
STP4	D	\$0	\$0	\$0	\$0	\$0	\$0	\$18,250	\$18,250
STP4	С	\$0	\$0	\$0	\$0	\$0	\$0	\$346,750	\$346,750
FY TOT	AL:	\$0	\$0	\$0	\$0	\$0	\$0	\$365,000	\$365,000

I -71 From MP 38.810 To 46.120 ADDRESS CONDITION OF I-071 FROM Carroll On NHS Description: MILEPOINT 38.808 TO MILEPOINT 46.1205 YES

Type of Work: AM-PAVEMENT (INT)(P)

Item#: 6-22101.00 Parent#: 6-22101.00 Length Bridge ID:

Plan Year: 2022 Parent Year: 2022 7.31

FUND PH 2024 2025 2026 2027 2028 2029 2030 **Phase Total** \$2,360,000 NHPM D \$0 \$0 \$0 \$0 \$0 \$0 \$2,360,000 NHPM C \$0 \$0 \$0 \$0 \$0 \$21,240,000 \$21,240,000 \$0 **FY TOTAL:** \$0 \$23,600,000 \$0 \$0 \$0 \$0 \$0 \$23,600,000

KENTUCKY TRANSPORTATION CABINET SIX YEAR HIGHWAY PLAN

FY - 2024 THRU FY - 2030

Carter KY-1947 From MP 2.120 To 2.250 INSTALL GUARDRAIL ON KY-1947 IN On NHS Description:

CARTER COUNTY NO

SAF-GUARDRAIL(P) Type of Work: Bridge ID:

9-4313.00 Item#: 9-4313.00 Parent#: Length Plan Year: 2020 Parent Year: 2020 0.13

2024 2025 2026 2027 2028 2029 2030 **Phase Total** FUND PH С \$0 \$28,000 \$0 \$0 \$0 \$0 \$0 \$28,000 GR FY TOTAL: \$0 \$28,000 \$0 \$0 \$0 \$0 \$0 \$28,000

KY-182 From MP 8.820 To 9.070 On NHS Description: INSTALL GUARDRAIL ON KY-182 IN CARTER Carter

> COUNTY NO

Type of Work: SAF-GUARDRAIL(P)

Item#: 9-4323.00 Parent#: 9-4323.00 Length Bridge ID:

Plan Year: 2020 Parent Year: 2020 0.25

FUND	РН	2024	2025	2026	2027	2028	2029	2030	Phase Total
GR	С	\$0	\$54,000	\$0	\$0	\$0	\$0	\$0	\$54,000
FY TOT	AL:	\$0	\$54,000	\$0	\$0	\$0	\$0	\$0	\$54,000

KY-1 From MP 2.392 To 2.420 Carter On NHS Description: BRIDGE PROJECT IN CARTER COUNTY ON

(022B00012N) KY-1 AT LIT.FK.LITTLE SANDY NO **RIVE**

Type of Work: AM-BRIDGE (P) 9-10077.00 Parent#: 022B00012N

Item#: 9-10077.00 Length Bridge ID: Plan Year: 2022 Parent Year: 2022 0.03

FUND PH 2024 2025 2026 2027 2028 2029 2030 **Phase Total** BRX D \$300,000 \$0 \$0 \$0 \$0 \$0 \$0 \$300,000 \$3,000,000 BRX С \$3,000,000 \$0 \$0 \$0 \$0 \$0 \$0 \$0 \$3,300,000 FY TOTAL: \$3,300,000 \$0 \$0 \$0 \$0 \$0

From MP 9.121 To 9.143 On NHS Description: BRIDGE PROJECT IN CARTER COUNTY ON Carter KY-174 (022B00033N) KY-174 AT TYGARTS CREEK

NO Type of Work: AM-BRIDGE (P)

Item#: 9-10079.00 Parent#: 9-10079.00 Bridge ID: 022B00033N

Length Plan Year: 2022 Parent Year: 2022 0.02

FUND	РН	2024	2025	2026	2027	2028	2029	2030	Phase Total
BRX	D	\$0	\$0	\$0	\$0	\$0	\$0	\$241,200	\$241,200
BRX	С	\$0	\$0	\$0	\$0	\$0	\$0	\$1,607,994	\$1,607,994
FY TOT	AL:	\$0	\$0	\$0	\$0	\$0	\$0	\$1,849,194	\$1,849,194

From MP 0.077 To 0.097 BRIDGE PROJECT IN CARTER COUNTY ON Carter CR-1197 On NHS Description:

(022C00030N) GOLLIHUE RD AT LITTLE FORK NO

CREEK

Type of Work: AM-BRIDGE (P) 9-10080.00 Parent#: 9-10080.00 Bridge ID: 022C00030N Item#: Length

Plan Year: 2022 Parent Year: 2022 0.02

FUND	РН	2024	2025	2026	2027	2028	2029	2030	Phase Total
BRZ	D	\$145,000	\$0	\$0	\$0	\$0	\$0	\$0	\$145,000
BRZ	С	\$1,450,000	\$0	\$0	\$0	\$0	\$0	\$0	\$1,450,000
FY TOT	AL:	\$1,595,000	\$0	\$0	\$0	\$0	\$0	\$0	\$1,595,000

NO

CR-1464 Carter From MP 0.538 To 0.544

On NHS Description: BRIDGE PROJECT IN CARTER COUNTY ON

(022C00044N) SMOKY CREEK RD OVER

SMOKEY CREEK

Type of Work: AM-BRIDGE (P) Bridge ID: 022C00044N

Item#: 9-10081.00 Parent#: 9-10081.00 Length

Plan Year: 2022 Parent Year: 2022 0.01

FUND	РΗ	2024	2025	2026	2027	2028	2029	2030	Phase Total
FBP2	D	\$0	\$0	\$0	\$0	\$81,312	\$0	\$0	\$81,312
FBP2	С	\$0	\$0	\$0	\$0	\$542,080	\$0	\$0	\$542,080
FY TOT	AL:	\$0	\$0	\$0	\$0	\$623,392	\$0	\$0	\$623,392

I -64 From MP 148.665 To 150.155 ADDRESS CONDITION OF I-064 FROM Carter On NHS Description:

MILEPOINT 148.665 TO MILEPOINT 150.16 YFS

Type of Work: AM-PAVEMENT (INT)(P)

Item#: 9-22051.00 Parent#: 9-22051.00 Length Bridge ID:

Plan Year: 2022 Parent Year: 2022 1.49

FUND	РΗ	2024	2025	2026	2027	2028	2029	2030	Phase Total
NHPM	D	\$0	\$0	\$463,301	\$0	\$0	\$0	\$0	\$463,301
NHPM	С	\$0	\$0	\$4,169,705	\$0	\$0	\$0	\$0	\$4,169,705
FY TOT	AL:	\$0	\$0	\$4,633,006	\$0	\$0	\$0	\$0	\$4,633,006

I -64 From MP 150.155 To 154.260 ADDRESS CONDITION OF I-064 FROM Carter On NHS Description: MILEPOINT 150.16 TO MILEPOINT 154.26 YES

Type of Work: AM-PAVEMENT (INT)(P) Bridge ID:

Item#: 9-22052.00 Parent#: 9-22052.00 Length

Plan Year: 2022 Parent Year: 2022 4.11

FUND	РΗ	2024	2025	2026	2027	2028	2029	2030	Phase Total
NHPM	D	\$0	\$0	\$469,338	\$0	\$0	\$0	\$0	\$469,338
NHPM	С	\$0	\$0	\$4,224,046	\$0	\$0	\$0	\$0	\$4,224,046
FY TOT	AL:	\$0	\$0	\$4,693,384	\$0	\$0	\$0	\$0	\$4,693,384

I -64 Carter From MP 171.200 To 180.812 On NHS Description: ADDRESS CONDITION OF I-064 FROM

MILEPOINT 171.72 TO MILEPOINT 180.812 YES

AM-PAVEMENT (INT)(P) Type of Work:

Item#: 9-22055.00 Parent#: 9-22055.00 Length **Bridge ID:**

Plan Year: 2022 Parent Year: 2022 9.61

FUND	РН	2024	2025	2026	2027	2028	2029	2030	Phase Total
NHPM	D	\$0	\$0	\$0	\$0	\$0	\$860,987	\$0	\$860,987
NHPM	С	\$0	\$0	\$0	\$0	\$0	\$7,748,883	\$0	\$7,748,883
FY TOT	AL:	\$0	\$0	\$0	\$0	\$0	\$8,609,870	\$0	\$8,609,870

Casey KY-910 From MP 6.732 To 6.736 On NHS Description: BRIDGE PROJECT IN CASEY COUNTY ON

(023B00084N) KY-910 AT BRANCH- DRY NO

FORK

AM-BRIDGE (P) Type of Work: Item#: 8-10048.00 Parent#: 8-10048.00 Length Bridge ID: 023B00084N

Plan Year: 2022 Parent Year: 2022 0.00

FUND PH 2024 2027 2028 2029 2030 **Phase Total** 2025 2026 \$0 BRX D \$0 \$0 \$0 \$0 \$58,080 \$0 \$58,080 **FY TOTAL:** \$0 \$0 \$0 \$0 \$0 \$58,080 \$0 \$58,080

NO

CR-1317 Casey

From MP 2.895 To 2.905

On NHS Description:

BRIDGE PROJECT IN CASEY COUNTY ON

(023C00040N) CASEY CREEK RD AT BR OF

CASEY CREEK

Type of Work: AM-BRIDGE (P)

Item#:

8-10049.00 Parent#:

8-10049.00 Length Bridge ID:

023C00122N

Plan Year: 2022 Parent Year: 2022 0.01

FUND	РН	2024	2025	2026	2027	2028	2029	2030	Phase Total
FBP	D	\$0	\$0	\$0	\$0	\$101,772	\$0	\$0	\$101,772
FY TOT	AL:	\$0	\$0	\$0	\$0	\$101,772	\$0	\$0	\$101,772

Christian US-41 From MP 0.290 To 0.320

On NHS Description:

BRIDGE PROJECT IN CHRISTIAN COUNTY

ON (024B00021N) US-41 AT CSX RAILROAD

Type of Work: AM-BRIDGE (P)

Item#:

2-10066.00 Parent#:

2-10066.00

Length

NO

024B00021N

Plan Year:

2022 Parent Year:

2022 0.03 Bridge ID:

FUND	РН	2024	2025	2026	2027	2028	2029	2030	Phase Total
FBP	D	\$0	\$0	\$0	\$0	\$0	\$0	\$457,647	\$457,647
FY TOT	AL:	\$0	\$0	\$0	\$0	\$0	\$0	\$457,647	\$457,647

NO

Christian **KY-117** From MP 16.383 To 16.437

On NHS Description:

BRIDGE PROJECT IN CHRISTIAN COUNTY ON (024B00034N) KY-117 AT SINKING FORK

CREEK

Type of Work:

AM-BRIDGE (P)

Item#: Plan Year: 2-10067.00 Parent#:

2022 Parent Year:

2-10067.00 Length 2022 0.05

Bridge ID:

024B00034N

FUND	РН	2024	2025	2026	2027	2028	2029	2030	Phase Total
FBP	D	\$0	\$0	\$0	\$0	\$0	\$0	\$588,062	\$588,062
FY TOT	AL:	\$0	\$0	\$0	\$0	\$0	\$0	\$588,062	\$588,062

NO

Christian

KY-107

From MP 0.623 To 0.639

On NHS Description:

BRIDGE PROJECT IN CHRISTIAN COUNTY

ON (024B00041N) KY-107 AT DONALDSON

CREEK

Type of Work: AM-BRIDGE (P)

Item#:

2-10068.00 Parent#:

2-10068.00 Length Bridge ID:

024B00041N

Plan Year:

2022 Parent Year:

2022 0.02

FUND	РΗ	2024	2025	2026	2027	2028	2029	2030	Phase Total
BRX	D	\$0	\$0	\$0	\$0	\$179,748	\$0	\$0	\$179,748
BRX	С	\$0	\$0	\$0	\$0	\$1,198,314	\$0	\$0	\$1,198,314
FY TOT	AL:	\$0	\$0	\$0	\$0	\$1,378,062	\$0	\$0	\$1,378,062

NO

Christian

KY-109

From MP 28.092 To 28.104

On NHS Description:

BRIDGE PROJECT IN CHRISTIAN COUNTY ON (024B00058N) KY-109 AT MCKNIGHTS

CREEK

Type of Work: AM-BRIDGE (P)

Item#:

2-10069.00 Parent#:

Length 2-10069.00

Bridge ID:

Plan Year:

2022 Parent Year:

2022 0.01

024B00058N

FUN	ND PI	1 2024		2025	2026	2027	2028	2029	2030	Phase Total
BR	X D		\$0	\$0	\$0	\$0	\$0	\$174,915	\$0	\$174,915
BR	ХС		\$0	\$0	\$0	\$0	\$0	\$1,166,100	\$0	\$1,166,100
FY T	OTAL	:	\$0	\$0	\$0	\$0	\$0	\$1,341,015	\$0	\$1,341,015

KENTUCKY TRANSPORTATION CABINET SIX YEAR HIGHWAY PLAN

FY - 2024 THRU FY - 2030 From MP 8.990 To 9.018

On NHS Description: BRIDGE PROJECT IN CHRISTIAN COUNTY NO

ON (024B00062N) KY-1453 AT MONTGOMERY

CREEK

Type of Work: AM-BRIDGE (P)

024B00062N 2-10070.00 Parent#: 2-10070.00 **Bridge ID:** Item#: Length

Plan Year: 2022 Parent Year: 2022 0.03

KY-1453

Christian

Plan Year:

FUND	РН	2024	2025	2026	2027	2028	2029	2030	Phase Total
BRX	D	\$0	\$0	\$0	\$0	\$0	\$201,194	\$0	\$201,194
BRX	С	\$0	\$0	\$0	\$0	\$0	\$1,341,288	\$0	\$1,341,288
FY TOT	AL:	\$0	\$0	\$0	\$0	\$0	\$1,542,482	\$0	\$1,542,482

Christian KY-800 From MP 7.821 To 7.859 On NHS Description: BRIDGE PROJECT IN CHRISTIAN COUNTY

ON (024B00099N) KY-800 AT PENNYRILE NO

PARKWAY

Type of Work: AM-BRIDGE (P)

2-10074.00 Parent#: 2-10074.00 Bridge ID: 024B00099N Item#: Length Plan Year: 2022 Parent Year: 2022 0.04

FUND PH 2024 2030 2025 2026 2027 2028 2029 **Phase Total FBP** D \$0 \$0 \$0 \$0 \$0 \$0 \$921,942 \$921,942 \$0 **FY TOTAL:** \$0 \$0 \$0 \$0 \$0 \$921,942 \$921,942

Christian US-41 From MP 4.000 To 12.560 On NHS Description: ADDRESS CONDITION OF US-41A FROM

MILEPOINT 4 TO MILEPOINT 12.56 NO

Type of Work: AM-PAVEMENT (PRI)(P)

Item#: 2-20061.00 Parent#: 2-20061.00 Length Bridge ID:

Plan Year: 2024 Parent Year: 2024 8.56

2022 Parent Year:

2030 FUND PH 2024 2025 2026 2027 2028 2029 **Phase Total** STP3 D \$0 \$0 \$400,000 \$0 \$0 \$0 \$0 \$400,000 STP3 С \$0 \$0 \$0 \$0 \$0 \$0 \$7,600,000 \$7,600,000 FY TOTAL: \$0 \$0 \$8,000,000 \$0 \$0 \$0 \$0 \$8,000,000

1-24 From MP 85.563 To 91.978 ADDRESS CONDITION OF I-024 NON-Christian On NHS Description: CARDINAL DIRECTION FROM MILEPOINT

YES 85.563 TO MILEPOINT 91.978

AM-PAVEMENT (INT)(P) Type of Work:

Bridge ID: Item#: 2-20063.00 Parent#: 2-20063.00 Length

Plan Year: 2024 Parent Year: 2024 6.42 2030 FUND PH 2024 2025 2026 2027 2028 2029

Phase Total NHPM D \$0 \$0 \$1,600,000 \$0 \$0 \$0 \$0 \$1,600,000 NHPM С \$0 \$0 \$14,400,000 \$0 \$0 \$0 \$0 \$14,400,000 **FY TOTAL:** \$0 \$0 \$16,000,000 \$0 \$0 \$0 \$0 \$16,000,000

Christian 1-24 From MP 69.830 To 76.142 On NHS Description: ADDRESS CONDITION OF I-024 FROM MILEPOINT 69.83 TO MILEPOINT 76.142 (75 YES

NON-CARDINAL)

Type of Work: AM-PAVEMENT (INT)(P)

Item#: 2-22012.00 Parent#: 2-22012.00 Length **Bridge ID:** 6.31

2022

FUND PH 2024 2025 2026 2027 2028 2029 2030 **Phase Total** \$0 \$0 NHPM D \$0 \$0 \$0 \$0 \$2,652,580 \$2,652,580 NHPM C \$0 \$0 \$0 \$0 \$0 \$23,873,220 \$0 \$23,873,220 **FY TOTAL:** \$0 \$0 \$0 \$0 \$0 \$26,525,800 \$0 \$26,525,800

KENTUCKY TRANSPORTATION CABINET SIX YEAR HIGHWAY PLAN

FY - 2024 THRU FY - 2030

YES

Christian 1-24 From MP 75.000 To 85.563

On NHS Description:

ADDRESS CONDITION OF I-024 NON-

CARDINAL DIRECTION FROM MILEPOINT 75

TO MILEPOINT 85.563

Type of Work: AM-PAVEMENT (INT)(P)

Item#: Plan Year: 2-22014.00 Parent#: 2022 Parent Year: 2-22014.00 2022

Length 10.56

Bridge ID:

FUND	РН	2024	2025	2026	2027	2028	2029	2030	Phase Total
NHPM	D	\$0	\$0	\$0	\$348,579	\$0	\$0	\$0	\$348,579
NHPM	С	\$0	\$0	\$0	\$3,137,211	\$0	\$0	\$0	\$3,137,211
FY TOT	AL:	\$0	\$0	\$0	\$3,485,790	\$0	\$0	\$0	\$3,485,790

Christian US-41 From MP 9.200 To 11.388

On NHS Description:

ADDRESS CONDITION OF US-41 FROM MILEPOINT 9.2 TO MILEPOINT 11.39

YFS

AM-PAVEMENT (PRI)(P)

Type of Work: Bridge ID:

Item#: 2-22320.00 Parent#: 2-22320.00 Length

Plan Year: 2022 Parent Year: 2022 2.19

FUND	РН	2024	2025	2026	2027	2028	2029	2030	Phase Total
NHPM	D	\$0	\$0	\$0	\$0	\$750,000	\$0	\$0	\$750,000
NHPM	С	\$0	\$0	\$0	\$0	\$14,250,000	\$0	\$0	\$14,250,000
FY TOT	AL:	\$0	\$0	\$0	\$0	\$15,000,000	\$0	\$0	\$15,000,000

NO

2027

Clark **KY-2888** From MP 0.700 To 0.850

On NHS Description:

INSTALL GUARDRAIL ON KY-2888 IN CLARK

\$0

\$32,000

COUNTY

Type of Work: SAF-GUARDRAIL(P)

\$0

7-4310.00 Parent#: 2020 Parent Year:

\$0

\$0

2024

I -64

2025

7-4310.00 Length 0.15 2020

2026

\$32,000

\$32,000

Bridge ID:

	2028	2029	2030	Phase Total
\$0	\$0	\$0	\$0	\$32,000

\$0

FY TOTAL:

С

From MP 101.700 To 104.260

\$0

\$0

On NHS Description:

\$0

ADDRESS CONDITION OF I-064 FROM

YES

MILEPOINT 101.7 TO MILEPOINT 104.26

Type of Work:

AM-PAVEMENT (INT)(P)

7-22041.00 Parent#: Item#: 7-22041.00 Length 2022 2.56

Plan Year:

Item#:

Plan Year:

GR

Clark

FUND PH

2022 Parent Year:

Bridge ID:

2024 2025 2026 2027 2028 2029 2030 FUND PH **Phase Total** NHPM D \$0 \$0 \$488.730 \$0 \$0 \$0 \$0 \$488,730 NHPM С \$0 \$0 \$4,398,570 \$0 \$0 \$0 \$0 \$4,398,570 **FY TOTAL:** \$0 \$0 \$0 \$0 \$0 \$0 \$4,887,300 \$4,887,300

YES

KY-9000 Clark

From MP 0.000 To 5.371

On NHS Description:

ADDRESS CONDITION OF BERT T. COMBS MOUNTAIN PARKWAY FROM MILEPOINT 0

TO MILEPOINT 5.371

Type of Work: AM-PAVEMENT (PKY)(P)

Item#: 7-22154.00 Parent#: 7-22154.00 Length

Plan Year: 2022 Parent Year: 2022

Bridge ID: 5.37

FUND	РН	2024	2025	2026	2027	2028	2029	2030	Phase Total
NHPM	D	\$0	\$0	\$0	\$508,619	\$0	\$0	\$0	\$508,619
NHPM	С	\$0	\$0	\$0	\$4,577,567	\$0	\$0	\$0	\$4,577,567
FY TOT	AL:	\$0	\$0	\$0	\$5,086,186	\$0	\$0	\$0	\$5,086,186

YES

Clark KY-9000

From MP 5.371 To 11.060

On NHS Description:

ADDRESS CONDITION OF BERT T. COMBS MOUNTAIN PARKWAY CARDINAL DIRECTION

FROM MILEPOINT 5.371 TO MILEPOINT

10.227

AM-PAVEMENT (PKY)(P) Type of Work:

Item#: 7-22155.00 Parent#: 7-22155.00 2022 5.69

Plan Year:

2022 Parent Year:

Length

Bridge ID:

FUND	РН	2024	2025	2026	2027	2028	2029	2030	Phase Total
NHPM	D	\$0	\$0	\$0	\$0	\$0	\$0	\$836,283	\$836,283
NHPM	С	\$0	\$0	\$0	\$0	\$0	\$0	\$7,526,547	\$7,526,547
FY TOT	AL:	\$0	\$0	\$0	\$0	\$0	\$0	\$8,362,830	\$8,362,830

NO

KY-11 Clay

From MP 5.470 To 5.610

On NHS Description:

INSTALL GUARDRAIL ON KY-11 IN CLAY

COUNTY

Type of Work: SAF-GUARDRAIL(P)

Item#: Plan Year: 11-4417.00 Parent#:

2020 Parent Year:

11-4417.00 Length 2020 0.14

Bridge ID:

FUND	РН	2024	2025	2026	2027	2028	2029	2030	Phase Total
GR	С	\$0	\$0	\$29,000	\$0	\$0	\$0	\$0	\$29,000
FY TOT	TAL:	\$0	\$0	\$29,000	\$0	\$0	\$0	\$0	\$29,000

NO

US-421 Clay

From MP 4.162 To 4.168

On NHS Description:

BRIDGE PROJECT IN CLAY COUNTY ON

(026B00012N) US-421 AT RICE BRANCH

11-10176.00 Parent#:

11-10176.00 Length

Bridge ID:

Type of Work:

AM-BRIDGE (P)

Item#: Plan Year:

2022 Parent Year:

2022 0.01

026B00012N

FUND	РН	2024	2025	2026	2027	2028	2029	2030	Phase Total
BRX	D	\$0	\$0	\$0	\$0	\$0	\$81,547	\$0	\$81,547
BRX	С	\$0	\$0	\$0	\$0	\$0	\$543,646	\$0	\$543,646
FY TOT	AL:	\$0	\$0	\$0	\$0	\$0	\$625.193	\$0	\$625.193

Clay **KY-66**

From MP 20.996 To 21.002

11-10178.00

On NHS Description:

BRIDGE PROJECT IN CLAY COUNTY ON

(026B00050N) KY-66 AT JACKS CREEK

Item#

11-10178.00 Parent#:

Length

NO

Type of Work: AM-BRIDGE (P)

2022 Parent Year:

2022 0.01 Bridge ID:

026B00050N

Plan Year:

FUND	РН	2024	2025	2026	2027	2028	2029	2030	Phase Total
BRX	D	\$0	\$0	\$0	\$0	\$0	\$85,043	\$0	\$85,043
BRX	С	\$0	\$0	\$0	\$0	\$0	\$566,949	\$0	\$566,949
FY TOT	AL:	\$0	\$0	\$0	\$0	\$0	\$651,992	\$0	\$651,992

NO

KY-2438 Clay

From MP 0.011 To 0.065

On NHS Description:

BRIDGE PROJECT IN CLAY COUNTY ON (026B00057N) KY-2438 AT GOOSE CREEK &

WALK PATH

Type of Work: AM-BRIDGE (P)

Item#:

11-10179.00 Parent#:

11-10179.00

Length

Bridge ID:

026B00057N

Plan Year:

2022 Parent Year:

2022

0.05

2025 2030 FUND PH 2024 2026 2027 2028 2029 **Phase Total** FBP D \$0 \$0 \$0 \$0 \$0 \$0 \$889,859 \$889,859 **FY TOTAL:** \$0 \$0 \$0 \$0 \$0 \$0 \$889,859 \$889,859

Phase Total

KENTUCKY TRANSPORTATION CABINET SIX YEAR HIGHWAY PLAN FY - 2024 THRU FY - 2030

NO

2027

YES

Clay KY-1482

From MP 8.500 To 8.506

\$0

\$0

On NHS Description:

BRIDGE PROJECT IN CLAY COUNTY ON

(026B00060N) KY-1482 AT LITTLE BULLSKIN

2030

CREEK

Type of Work: AM-BRIDGE (P)

Item#:

11-10180.00 Parent#:

\$0

\$0

11-10180.00

Length

\$0

\$0

Bridge ID:

026B00060N

Plan Year: FUND PH

FY TOTAL:

2022 Parent Year:

BRX D

2024 2025 2022 0.01 2026

2028

\$0	\$0	\$0	\$91,740	\$91,740
\$0	\$0	\$0	\$91,740	\$91,740

2029

Clay HR-9006

From MP 21.651 To 21.745

On NHS Description:

BRIDGE PROJECT IN CLAY COUNTY ON

(026B00073N) HR-9006 AT CSX RR-HAM BR

RD-GOOSE C

Type of Work: AM-BRIDGE (P)

Item#:

11-10181.00 Parent#:

2025

11-10181.00

2026

Length

Plan Year:

Bridge ID:

026B00073N

FUND PH

BRX

FY TOTAL:

2024

2022 Parent Year:

2022

0.09

\$0

\$0

2027 2028 2029 2030 **Phase Total** \$0 \$0 \$709,020 \$0 \$709,020 \$0 \$0 \$709,020 \$0 \$709,020

Clay KY-3478

D

\$0

\$0

From MP 4.100 To 4.112

\$0

\$0

On NHS Description:

Type of Work:

BRIDGE PROJECT IN CLAY COUNTY ON

(026B00102N) KY-3478 AT ROBINSON CREEK

Item#:

11-10183.00 Parent#:

11-10183.00

Length Bridge ID:

NO

AM-BRIDGE (P) 026B00102N

Plan Year:

2022 Parent Year:

2022 0.01

FUND	PH	2024	2025	2026	2027	2028	2029	2030	Phase Total
FBP2	D	\$0	\$0	\$0	\$0	\$0	\$132,273	\$0	\$132,273
FBP2	С	\$0	\$0	\$0	\$0	\$0	\$881,820	\$0	\$881,820
FY TOT	AL:	\$0	\$0	\$0	\$0	\$0	\$1,014,093	\$0	\$1,014,093

CR-1114 Clay

From MP 0.038 To 0.052

On NHS Description:

BRIDGE PROJECT IN CLAY COUNTY ON

(026C00016N) FRANK BOWLING ROAD AT

REDBIRD RIVER

Type of Work:

AM-BRIDGE (P)

Item#:

11-10184.00 Parent#:

11-10184.00

Length

NO

026C00016N Bridge ID:

Plan Year:

2022 Parent Year:

2022 0.01

FUND	РН	2024	2025	2026	2027	2028	2029	2030	Phase Total
FBP2	D	\$0	\$0	\$0	\$0	\$0	\$118,800	\$0	\$118,800
FBP2	С	\$0	\$0	\$0	\$0	\$0	\$792,000	\$0	\$792,000
FY TO	ΓAL:	\$0	\$0	\$0	\$0	\$0	\$910,800	\$0	\$910,800

Clay

CR-1155

From MP 0.004 To 0.012

On NHS Description:

BRIDGE PROJECT IN CLAY COUNTY ON (026C00072N) CR-1155 AT MILL CREEK

NO

Type of Work:

Item#:

11-10185.00 Parent#:

11-10185.00

Bridge ID:

AM-BRIDGE (P) 026C00072N

Plan Year:

2022 Parent Year:

0.01 2022

Length

FUND PH 2024 2025 2026 2027 2028 2029 2030 **Phase Total** FBP2 \$0 \$0 \$0 \$0 \$0 \$0 \$50,000 D \$50,000 FBP2 С \$0 \$0 \$0 \$0 \$0 \$500,000 \$0 \$500,000 **FY TOTAL:** \$0 \$0 \$0 \$0 \$0 \$550,000 \$0 \$550,000

KENTUCKY TRANSPORTATION CABINET SIX YEAR HIGHWAY PLAN

FY - 2024 THRU FY - 2030

NO

Clay CR-1150 From MP 0.049 To 0.073 On NHS Description:

BRIDGE PROJECT IN CLAY COUNTY ON

(026C00125N) CR-1150 AT RED BIRD

Type of Work: AM-BRIDGE (P)

Item#:

11-10186.00 Parent#:

11-10186.00 Length Bridge ID:

026C00125N

			_
Plan Year:	2022 Parent Year:	2022	0.02

FUND	РН	2024	2025	2026	2027	2028	2029	2030	Phase Total
FBP2	D	\$0	\$0	\$0	\$0	\$151,524	\$0	\$0	\$151,524
FBP2	С	\$0	\$0	\$0	\$0	\$1,010,160	\$0	\$0	\$1,010,160
FY TOT	AL:	\$0	\$0	\$0	\$0	\$1,161,684	\$0	\$0	\$1,161,684

HR-9006 Clay

From MP 22.880 To 23.310

On NHS Description:

ADDRESS CONDITION OF HAL ROGERS

YES

DANIEL BOONE PARKWAY FROM MILEPOINT

22.88 TO MILEPOINT 23.305

Type of Work:

PAVEMENT REHAB-PRK(P)

Length

Plan Year:

Item#:

11-22199.00 Parent#:

2022 Parent Year:

2022 Parent Year:

11-22199.00

2022

0.43

Bridge ID:

FUND	РН	2024	2025	2026	2027	2028	2029	2030	Phase Total
NHPM	D	\$0	\$33,000	\$0	\$0	\$0	\$0	\$0	\$33,000
NHPM	С	\$0	\$297,000	\$0	\$0	\$0	\$0	\$0	\$297,000
FY TOT	AL:	\$0	\$330,000	\$0	\$0	\$0	\$0	\$0	\$330,000

YES

Clay HR-9006 From MP 27.070 To 27.790

On NHS Description:

ADDRESS CONDITION OF HAL ROGERS

DANIEL BOONE PARKWAY FROM MILEPOINT 27.068 TO MILEPOINT 27.785

Type of Work: PAVEMENT REHAB-PRK(P)

Item#: Plan Year: 11-22200.00 Parent#:

11-22200.00

2022

Length 0.72

Bridge ID:

FUND	РН	2024	2025	2026	2027	2028	2029	2030	Phase Total
NHPM	D	\$0	\$44,000	\$0	\$0	\$0	\$0	\$0	\$44,000
NHPM	С	\$0	\$396,000	\$0	\$0	\$0	\$0	\$0	\$396,000
FY TOT	AL:	\$0	\$440.000	\$0	\$0	\$0	\$0	\$0	\$440.000

Clinton KY-1576

From MP 1.049 To 1.069

On NHS Description:

BRIDGE PROJECT IN CLINTON COUNTY ON

(027B00026N) KY-1576 AT SPRING CREEK

NO

Type of Work: AM-BRIDGE (P)

Bridge ID:

Item#: Plan Year: 8-10051.00 Parent#:

8-10051.00 Length

027B00026N

2022 Parent Year:

2022 0.02

FUND	РΗ	2024	2025	2026	2027	2028	2029	2030	Phase Total
FBP2	D	\$0	\$160,000	\$0	\$0	\$0	\$0	\$0	\$160,000
FBP2	С	\$0	\$1,600,000	\$0	\$0	\$0	\$0	\$0	\$1,600,000
FY TOT	AL:	\$0	\$1,760,000	\$0	\$0	\$0	\$0	\$0	\$1,760,000

Crittenden KY-506 From MP 0.335 To 0.353

On NHS Description:

Type of Work:

BRIDGE PROJECT IN CRITTENDEN COUNTY

ON (028B00030N) KY-506 AT PINEY CREEK

AM-BRIDGE (P)

Item#: 1-10110.00 Parent#: 1-10110.00

Length Bridge ID:

NO

028B00030N

Plan Year: 2022 Parent Year: 2022 0.02

FUND	РН	2024	2025	2026	2027	2028	2029	2030	Phase Total
FBP2	D	\$68,000	\$0	\$0	\$0	\$0	\$0	\$0	\$68,000
FBP2	С	\$680,000	\$0	\$0	\$0	\$0	\$0	\$0	\$680,000
FY TOT	AL:	\$748,000	\$0	\$0	\$0	\$0	\$0	\$0	\$748,000

Crittenden **KY-387** From MP 0.775 To 0.805

On NHS Description: BRIDGE PROJECT IN CRITTENDEN COUNTY ON (028B00051N) KY-387 AT CROOKED NO

CREEK

Type of Work: AM-BRIDGE (P) 028B00051N **Bridge ID:**

1-10112.00 Parent#: 1-10112.00 Item#: Length Plan Year: 2022 Parent Year: 2022 0.03

FUND PH 2024 2025 2026 2027 2028 2029 2030 **Phase Total FBP** D \$180,000 \$0 \$0 \$0 \$0 \$0 \$0 \$180,000 С \$0 \$0 \$0 \$0 \$0 FBP \$1,800,000 \$0 \$1,800,000 \$1,980,000 FY TOTAL: \$1,980,000 \$0 \$0 \$0 \$0 \$0 \$0

Cumberland From MP 9.481 To 9.503 BRIDGE PROJECT IN CUMBERLAND COUNTY KY-90 On NHS Description:

ON (029B00019N) KY-90 AT ALLEN CREEK NO

Type of Work: AM-BRIDGE (P) Item#: 8-10052.00 Parent#: 8-10052.00 Length Bridge ID: 029B00019N

Plan Year: 2022 Parent Year: 2022 0.02

FUND PH 2024 2025 2026 2027 2028 2029 2030 **Phase Total** FBP D \$0 \$0 \$160,000 \$0 \$0 \$0 \$0 \$160,000 **FBP** С \$0 \$0 \$1,600,000 \$0 \$0 \$0 \$0 \$1,600,000 **FY TOTAL:** \$0 \$0 \$1,760,000 \$0 \$0 \$0 \$0 \$1.760.000

KY-90 Cumberland From MP 8.228 To 8.256 On NHS Description: BRIDGE PROJECT IN CUMBERLAND COUNTY

ON (029B00020N) KY-90 AT DUTCH CREEK NO

AM-BRIDGE (P) Type of Work: Item#: 8-10053.00 Parent#: 8-10053.00 Length Bridge ID: 029B00020N

Plan Year: 2022 Parent Year: 2022 0.03

2024 2025 2026 2027 2028 2029 2030 FUND PH **Phase Total** \$0 **FBP** D \$0 \$0 \$200,000 \$0 \$0 \$0 \$200,000 **FBP** С \$0 \$0 \$0 \$0 \$0 \$0 \$2,000,000 \$2,000,000 **FY TOTAL:** \$0 \$0 \$2,200,000 \$0 \$0 \$0 \$0 \$2,200,000

CR-1257 From MP 0.703 To 0.709 **Daviess** On NHS Description: ADDRESS DEFICIENCIES OF LYDANNE

BRIDGE S BRIDGE OVER FLAT LICK CREEK. NO

(030C00069N)

RECONSTRUCTION(O) Type of Work:

Item#: 2-10004.00 Parent#: 2-10004.00 Length Bridge ID:

Plan Year: 2018 0.01 2018 Parent Year:

FUND PH 2024 2025 2026 2027 2028 2029 2030 **Phase Total** BR7 D \$35.615 \$0 \$0 \$0 \$0 \$0 \$0 \$35,615 \$0 BRZ С \$237,432 \$0 \$0 \$0 \$0 \$0 \$237,432 **FY TOTAL:** \$273.047 \$0 \$0 \$0 \$0 \$0 \$0 \$273.047

Daviess KY-2262 From MP 0.699 To 1.494 ADDRESS DEFICIENCIES WITH GLOVER On NHS Description: CARY BRIDGE OVER OHIO RIVER. JOINT YES

PROJECT WITH INDIANA. (030B00118N)

(BSBP)

Type of Work: AM-BRIDGE (P) 2-10020.00 030B00118N

2-10020.00 Parent#: Item# Bridge ID: Length Plan Year: 2018 Parent Year: 2018 0.80

FUND	PH	2024	2025	2026	2027	2028	2029	2030	Phase Total
BRO	С	\$8,900,000	\$0	\$0	\$0	\$0	\$4,800,000	\$0	\$13,700,000
FY TOT	AL:	\$8,900,000	\$0	\$0	\$0	\$0	\$4,800,000	\$0	\$13,700,000

YES

US-231 **Daviess**

From MP 13.990 To 14.844

On NHS Description:

ADDRESS DEFICIENCIES WITH NATCHER

BRIDGE OVER OHIO RIVER. JOINT PROJECT

WITH INDIANA. (030B00164N)(BSBP)

Type of Work: AM-BRIDGE (P)

Item#:

2-10021.00 Parent#:

2-10021.00

Length

030B00164N

Plan Year:

2018 Parent Year:

2018 0.85 Bridge ID:

FUND	РН	2024	2025	2026	2027	2028	2029	2030	Phase Total
BRO	С	\$7,500,000	\$0	\$0	\$0	\$0	\$0	\$0	\$7,500,000
FY TOT	AL:	\$7,500,000	\$0	\$0	\$0	\$0	\$0	\$0	\$7,500,000

NO

US-431 **Daviess**

From MP 8.549 To 8.627

On NHS Description:

BRIDGE PROJECT IN DAVIESS COUNTY ON

(030B00049N) US-431 AT PANTHER CREEK

Type of Work: AM-BRIDGE (P)

Item#:

2-10079.00 Parent#:

Length

Bridge ID:

030B00049N

Plan Year:

2022 Parent Year:

2-10079.00 2022 0.08

FUND	РН	2024	2025	2026	2027	2028	2029	2030	Phase Total
FBP	D	\$550,000	\$0	\$0	\$0	\$0	\$0	\$0	\$550,000
FBP	С	\$5,500,000	\$0	\$0	\$0	\$0	\$0	\$0	\$5,500,000
FY TOT	ΓAL:	\$6,050,000	\$0	\$0	\$0	\$0	\$0	\$0	\$6,050,000

Daviess

US-60

From MP 5.262 To 5.290

On NHS Description:

NO

BRIDGE PROJECT IN DAVIESS COUNTY ON

(030B00096N) US-60 AT KATIE MEADOW

SLOUGH

Type of Work: AM-BRIDGE (P)

Item#: Plan Year: 2-10081.00 Parent#:

2022 Parent Year:

2-10081.00 Length

0.03

2022

Bridge ID:

030B00096N

FUND	РН	2024	2025	2026	2027	2028	2029	2030	Phase Total
FBP	D	\$200,000	\$0	\$0	\$0	\$0	\$0	\$0	\$200,000
FBP	С	\$2,000,000	\$0	\$0	\$0	\$0	\$0	\$0	\$2,000,000
FY TOT	AL:	\$2,200,000	\$0	\$0	\$0	\$0	\$0	\$0	\$2,200,000

Daviess KY-662 From MP 4.303 To 4.347

On NHS Description:

BRIDGE PROJECT IN DAVIESS COUNTY ON (030B00138N) KY-662 AT BLACKFORD CREEK

Type of Work: AM-BRIDGE (P)

Item#:

2-10082.00 Parent#:

2022

2-10082.00

Length Bridge ID:

NO

030B00138N

Plan Year:

2022 Parent Year:

0.04

FUND	РΗ	2024	2025	2026	2027	2028	2029	2030	Phase Total
BRZ	D	\$0	\$0	\$0	\$0	\$0	\$0	\$487,092	\$487,092
BRZ	С	\$0	\$0	\$0	\$0	\$0	\$0	\$3,247,283	\$3,247,283
FY TOT	AL:	\$0	\$0	\$0	\$0	\$0	\$0	\$3,734,375	\$3,734,375

Daviess KY-81 From MP 11.891 To 13.320

On NHS Description: YES

ADDRESS CONDITION OF KY-81 FROM MILEPOINT 11.89 TO MILEPOINT 13.32

Type of Work: AM-PAVEMENT (PRI)(P)

Item#:

2-20017.00 Parent#:

2-20017.00

Length

Bridge ID:

Plan Year: 2018 Parent Year: 2018 1.43

FUND	РН	2024	2025	2026	2027	2028	2029	2030	Phase Total
STP3	D	\$0	\$0	\$0	\$0	\$68,640	\$0	\$0	\$68,640
STP3	С	\$0	\$0	\$0	\$0	\$1,304,160	\$0	\$0	\$1,304,160
FY TOT	AL:	\$0	\$0	\$0	\$0	\$1,372,800	\$0	\$0	\$1,372,800

YFS

Daviess KY-2155 From MP 0.000 To 1.991

On NHS Description:

ADDRESS CONDITION OF KY-2155 FROM

MILEPOINT 0 TO MILEPOINT 1.99

Type of Work: AM-PAVEMENT (PRI)(P)

2-20019.00 Parent#: 2-20019.00 Length

Plan Year:

Item#:

2018 Parent Year:

2018 1.99 Bridge ID:

FUND	РН	2024	2025	2026	2027	2028	2029	2030	Phase Total
STP3	D	\$0	\$0	\$0	\$0	\$0	\$0	\$100,000	\$100,000
STP3	С	\$0	\$0	\$0	\$0	\$0	\$0	\$1,900,000	\$1,900,000
FY TOT	AL:	\$0	\$0	\$0	\$0	\$0	\$0	\$2,000,000	\$2,000,000

Daviess I -165 From MP 59.474 To 64.001 On NHS Description: ADDRESS CONDITION OF I-165 CARDINAL YES

DIRECTION FROM MILEPOINT 59.474 TO

MILEPOINT 64.001

Type of Work: AM-PAVEMENT (INT)(P)

Bridge ID:

Item#: Plan Year:

2-20065.00 Parent#:

2-20065.00

Length

2024 Parent Year: 2024 4.53

FUND	РН	2024	2025	2026	2027	2028	2029	2030	Phase Total
NHPM	D	\$0	\$0	\$0	\$0	\$0	\$0	\$214,347	\$214,347
NHPM	С	\$0	\$0	\$0	\$0	\$0	\$0	\$1,929,124	\$1,929,124
FY TOT	AL:	\$0	\$0	\$0	\$0	\$0	\$0	\$2,143,471	\$2,143,471

Daviess I -165 From MP 64.001 To 70.185 ADDRESS CONDITION OF I-165 CARDINAL On NHS Description: DIRECTION FROM MILEPOINT 64.001 TO YES

MILEPOINT 70.185

Type of Work: AM-PAVEMENT (INT)(P)

Item#: 2-20066.00 Parent#: 2-20066.00 Bridge ID: Length

2024 Parent Year: Plan Year: 2024 6.18

2024 2025 2027 2028 2029 2030 FUND PH 2026 **Phase Total** STP3 D \$0 \$0 \$0 \$0 \$0 \$0 \$286,393 \$286,393 STP3 С \$0 \$0 \$0 \$0 \$0 \$0 \$2,577,534 \$2,577,534 **FY TOTAL:** \$0 \$0 \$0 \$0 \$0 \$0 \$2,863,927 \$2,863,927

I -165 From MP 59.474 To 64.001 On NHS Description: ADDRESS CONDITION OF I-165 NON-**Daviess** CARDINAL DIRECTION FROM MILEPOINT YES

59.474 TO MILEPOINT 64.001

Type of Work: AM-PAVEMENT (INT)(P)

Item#: 2-22137.00 Parent#: 2-22137.00 Bridge ID: Length

4.53 Plan Year: 2022 Parent Year: 2022

FUND	РН	2024	2025	2026	2027	2028	2029	2030	Phase Total
NHPM	D	\$0	\$0	\$0	\$0	\$0	\$0	\$192,500	\$192,500
NHPM	С	\$0	\$0	\$0	\$0	\$0	\$0	\$1,732,500	\$1,732,500
FY TOT	AL:	\$0	\$0	\$0	\$0	\$0	\$0	\$1,925,000	\$1,925,000

Daviess I -165 From MP 64.001 To 70.185 On NHS Description: ADDRESS CONDITION OF I-165 NON-YES

CARDINAL DIRECTION FROM MILEPOINT

64.001 TO MILEPOINT 70.185

Type of Work: AM-PAVEMENT (INT)(P)

Item#: 2-22138.00 Parent#: 2-22138.00 Bridge ID: Length

2022 Parent Year: 2022 Plan Year: 6.18

FUND	PH	2024	2025	2026	2027	2028	2029	2030	Phase Total
NHPM	D	\$0	\$0	\$0	\$0	\$0	\$0	\$264,000	\$264,000
NHPM	С	\$0	\$0	\$0	\$0	\$0	\$0	\$2,376,000	\$2,376,000
FY TOT	AL:	\$0	\$0	\$0	\$0	\$0	\$0	\$2,640,000	\$2,640,000

YES

From MP 15.883 To 23.441

On NHS Description:

Bridge ID:

ADDRESS CONDITION OF AUDUBON

PARKWAY FROM MILEPOINT 15.883 TO

MILEPOINT 23.441

Type of Work: AM-PAVEMENT (PKY)(P)

Item#: 2-22195.00 Parent#: 2-22195.00 Length

AU-9005

Daviess

Plan Year: 2022 Parent Year: 2022 7.56

FUND	РН	2024	2025	2026	2027	2028	2029	2030	Phase Total
NHPM	D	\$0	\$0	\$0	\$1,399,445	\$0	\$0	\$0	\$1,399,445
NHPM	С	\$0	\$0	\$0	\$12,595,009	\$0	\$0	\$0	\$12,595,009
FY TOT	AL:	\$0	\$0	\$0	\$13,994,454	\$0	\$0	\$0	\$13,994,454

Elliott KY-755 From MP 5.169 To 5.177 ADDRESS DEFICIENCIES OF BRIDGE ON KY On NHS Description: 755 OVER SOUTH RUIN CREEK (032B00030N) NO

Type of Work: AM-BRIDGE (P) 032B00030N Item#: 9-10098.00 Parent#: 9-10098.00 Length Bridge ID:

Plan Year: 2024 Parent Year: 2024 0.01

FUND	РН	2024	2025	2026	2027	2028	2029	2030	Phase Total
BRZ	D	\$0	\$0	\$0	\$0	\$0	\$0	\$85,140	\$85,140
BRZ	С	\$0	\$0	\$0	\$0	\$0	\$0	\$567,600	\$567,600
FY TOT	AL:	\$0	\$0	\$0	\$0	\$0	\$0	\$652,740	\$652,740

Estill KY-499 From MP 4.990 To 5.080 INSTALL GUARDRAIL ON KY-499 IN ESTILL On NHS Description:

NO

COUNTY

Type of Work: SAF-GUARDRAIL(P)

Item#: 10-4315.00 Parent#: 10-4315.00 Length Bridge ID:

Plan Year: 2020 Parent Year: 2020 0.09

FUND	PH	2024	2025	2026	2027	2028	2029	2030	Phase Total
GR	С	\$0	\$18,000	\$0	\$0	\$0	\$0	\$0	\$18,000
FY TOT	AL:	\$0	\$18,000	\$0	\$0	\$0	\$0	\$0	\$18,000

KY-52 Estill From MP 0.000 To 0.031 On NHS Description: BRIDGE PROJECT IN ESTILL COUNTY ON

NO

(033B00017N) KY-52 AT DROWNING CREEK

Type of Work: AM-BRIDGE (P) Bridge ID: 033B00017N Item#: 10-10050.00 Parent#: 10-10050.00 Length

0.03 Plan Year: 2022 Parent Year: 2022

FUND	РН	2024	2025	2026	2027	2028	2029	2030	Phase Total
FBP	D	\$0	\$350,000	\$0	\$0	\$0	\$0	\$0	\$350,000
FBP	С	\$0	\$3,500,000	\$0	\$0	\$0	\$0	\$0	\$3,500,000
FY TOT	AL:	\$0	\$3,850,000	\$0	\$0	\$0	\$0	\$0	\$3,850,000

US-60 From MP 4.654 To 4.694 On NHS Description: BRIDGE PROJECT IN FAYETTE COUNTY ON **Fayette**

(034B00022L) W NEW CIRCLE RD NC AT US YES

60 -VERSAILLES RD

Type of Work: AM-BRIDGE (P)

Item#: 7-10042.00 Parent#: 7-10042.00 Bridge ID: 034B00022L, 034B00022R Length Plan Year: 2022 Parent Year: 2022 0.04

FUND	РН	2024	2025	2026	2027	2028	2029	2030	Phase Total
FBP	D	\$0	\$0	\$0	\$0	\$0	\$0	\$360,386	\$360,386
FY TOT	AL:	\$0	\$0	\$0	\$0	\$0	\$0	\$360,386	\$360,386

KENTUCKY TRANSPORTATION CABINET SIX YEAR HIGHWAY PLAN

FY - 2024 THRU FY - 2030

YES

KY-4 **Fayette** From MP 4.607 To 4.647 On NHS Description:

BRIDGE PROJECT IN FAYETTE COUNTY ON

(034B00022R) NEW CIRCLE ROAD AT US 60 -

VERSAILLES RD AM-BRIDGE (P)

Type of Work: 7-10043.00 Parent#: Bridge ID: 034B00022R Item#: 7-10043.00 Length

Plan Year: 2022 Parent Year: 2022 0.04

FUND	РΗ	2024	2025	2026	2027	2028	2029	2030	Phase Total
FBP	D	\$0	\$0	\$0	\$0	\$0	\$0	\$481,970	\$481,970
FY TOT	AL:	\$0	\$0	\$0	\$0	\$0	\$0	\$481,970	\$481,970

KY-3367 From MP 1.330 To 1.350 **Fayette** On NHS Description: BRIDGE PROJECT IN FAYETTE COUNTY ON

(034B00139N) KY-3367 AT BR OF NO. NO

ELKHORN CREEK

Type of Work: AM-BRIDGE (P) 7-10044.00 Parent#: 7-10044.00 Length Bridge ID: 034B00139N

Plan Year: 2022 Parent Year: 2022 0.02

Item#:

FY TOTAL:

FUND	РН	2024	2025	2026	2027	2028	2029	2030	Phase Total
BRZ	D	\$0	\$0	\$0	\$0	\$0	\$0	\$275,169	\$275,169
BRZ	С	\$0	\$0	\$0	\$0	\$0	\$0	\$1,834,456	\$1,834,456
FY TOT	AL:	\$0	\$0	\$0	\$0	\$0	\$0	\$2,109,625	\$2,109,625

From MP 110.250 To 110.258 On NHS Description: **Fayette** I -75 BRIDGE PROJECT IN FAYETTE COUNTY ON

(034B00150R) I-75 AT DAVID FK-ELKHORN YES

CREEK

Type of Work: AM-BRIDGE (P) Item#: 7-10045.00 Parent#: 7-10045.00 Length Bridge ID: 034B00150R

Plan Year: 0.01 2022 Parent Year: 2022

FUND	РН	2024	2025	2026	2027	2028	2029	2030	Phase Total
FBP	D	\$0	\$130,000	\$0	\$0	\$0	\$0	\$0	\$130,000
FBP	С	\$0	\$1,300,000	\$0	\$0	\$0	\$0	\$0	\$1,300,000
FY TOT	AL:	\$0	\$1,430,000	\$0	\$0	\$0	\$0	\$0	\$1,430,000

I -64 From MP 71.000 To 74.300 ADDRESS CONDITION OF I-064 CARDINAL **Fayette** On NHS Description:

DIRECTION FROM MILEPOINT 71 TO YES

MILEPOINT 74.3

AM-PAVEMENT (INT)(P) Type of Work:

Item#: 7-20008.00 Parent#: 7-20008.00 Length Bridge ID:

Plan Year: 2018 Parent Year: 3.30 2018 FUND PH 2024 2025 2026 2027 2028 2029 2030 **Phase Total** \$0 \$161,700 \$0 \$0 \$0 \$0 \$161,700 NHPM D \$0 С \$0 \$0 \$0 NHPM \$0 \$1,455,300 \$0 \$0 \$1,455,300

\$0

I -64 From MP 71.000 To 74.729 ADDRESS CONDITION OF I-064 FROM **Fayette** On NHS Description:

MILEPOINT 71 (74.3 CARDINAL) TO YES

MILEPOINT 74.729

\$0

\$0

\$1.617.000

Type of Work: AM-PAVEMENT (INT)(P)

\$0

\$0

Item#: 7-20050.00 Parent#: 7-20050.00 Bridge ID: Length

\$1.617.000

Plan Year: 2024 2024 Parent Year: 3.73

\$0

FUND	РН	2024	2025	2026	2027	2028	2029	2030	Phase Total
STP5	D	\$0	\$0	\$0	\$0	\$0	\$200,000	\$0	\$200,000
STP5	С	\$0	\$0	\$0	\$0	\$0	\$1,800,000	\$0	\$1,800,000
FY TOT	AL:	\$0	\$0	\$0	\$0	\$0	\$2,000,000	\$0	\$2,000,000

Fleming **KY-597** From MP 5.924 To 5.932 BRIDGE PROJECT IN FLEMING COUNTY ON On NHS Description: (035B00004N) KY-597 AT INDIAN CREEK

NO

Type of Work: AM-BRIDGE (P) Length Item#: 9-10083.00 Parent#: 9-10083.00 Bridge ID: 035B00004N

Plan Year: 2022 Parent Year: 2022 0.01

FUND	РН	2024	2025	2026	2027	2028	2029	2030	Phase Total
BRZ	D	\$0	\$0	\$0	\$0	\$0	\$106,260	\$0	\$106,260
FY TOT	AL:	\$0	\$0	\$0	\$0	\$0	\$106,260	\$0	\$106,260

Fleming KY-32 From MP 13.000 To 17.452 On NHS Description: ADDRESS CONDITION OF KY-32 FROM

MILEPOINT 13 TO MILEPOINT 17.45 NO

Type of Work: AM-PAVEMENT (PRI)(P)

Item#: 9-22327.00 Parent#: 9-22327.00 Length Bridge ID:

Plan Year: 2022 Parent Year: 2022 4.45

FUND	РН	2024	2025	2026	2027	2028	2029	2030	Phase Total
STP4	D	\$0	\$0	\$0	\$200,000	\$0	\$0	\$0	\$200,000
STP4	С	\$0	\$0	\$0	\$3,800,000	\$0	\$0	\$0	\$3,800,000
FY TOT	AL:	\$0	\$0	\$0	\$4,000,000	\$0	\$0	\$0	\$4,000,000

Floyd KY-1929 From MP 4.220 To 4.310 On NHS Description: INSTALL GUARDRAIL ON KY-1929 IN FLOYD

COUNTY NO

Type of Work: SAF-GUARDRAIL(P)

Item#: 12-4336.00 Parent#: 12-4336.00 Length Bridge ID:

Plan Year: 2020 Parent Year: 2020 0.09 FUND PH 2024 2025 2026 2027 2028 2029 2030 **Phase Total** С \$0 \$18,000 \$0 \$0 \$0 \$0 \$18,000 GR \$0 FY TOTAL: \$0 \$18,000 \$0 \$0 \$0 \$0 \$0 \$18,000

KY-404 On NHS Description: From MP 0.000 To 0.540 INSTALL GUARDRAIL ON KY-404 IN FLOYD Floyd

COUNTY NO

Type of Work: SAF-GUARDRAIL(P)

Item#: 12-4355.00 Parent#: 12-4355.00 Length Bridge ID:

Plan Year: 2020 Parent Year: 2020 0.54

2024 2027 2028 2029 2030 2025 2026 FUND PH **Phase Total** GR C \$0 \$115,000 \$0 \$0 \$0 \$0 \$0 \$115.000 \$0 \$0 \$115,000 **FY TOTAL:** \$115,000 \$0 \$0 \$0 \$0

Floyd KY-404 From MP 0.550 To 0.810 On NHS Description: INSTALL GUARDRAIL ON KY-404 IN FLOYD

> COUNTY NO

SAF-GUARDRAIL(P) Type of Work:

12-4356.00 Item#: 12-4356.00 Parent#: Length Bridge ID:

Plan Year: 2020 Parent Year: 2020 0.26

2020 Parent Year:

Plan Year:

2024 2025 2026 2027 2028 2029 2030 FUND PH **Phase Total** С \$0 \$55,000 \$0 \$0 \$0 \$0 \$0 \$55,000 GR **FY TOTAL:** \$0 \$55,000 \$0 \$0 \$0 \$0 \$0 \$55,000

INSTALL GUARDRAIL ON KY-3385 IN FLOYD KY-3385 From MP 0.600 To 0.900 On NHS Description: Flovd

COUNTY NO

SAF-GUARDRAIL(P) Type of Work:

0.30

Item#:

12-4387.00 Parent#: 12-4387.00 Length Bridge ID: 2020

2024 2025 2026 2027 2029 2030 FUND PH 2028 **Phase Total** GR С \$0 \$64,000 \$0 \$0 \$0 \$0 \$0 \$64,000 \$0 \$64,000 \$0 \$0 \$0 \$64,000 **FY TOTAL:** \$0 \$0

Floyd KY-680 From MP 10.070 To 10.330 INSTALL GUARDRAIL ON KY-680 IN FLOYD On NHS Description:

COUNTY NO

SAF-GUARDRAIL(P) Type of Work: Bridge ID:

Item#: 12-4390.00 Parent#: 12-4390.00 Length

Plan Year: 2020 Parent Year: 2020 0.26

FUND	РН	2024	2025	2026	2027	2028	2029	2030	Phase Total
GR	С	\$0	\$55,000	\$0	\$0	\$0	\$0	\$0	\$55,000
FY TOT	AL:	\$0	\$55,000	\$0	\$0	\$0	\$0	\$0	\$55,000

KY-1100 Floyd From MP 0.030 To 0.360 On NHS Description: INSTALL GUARDRAIL ON KY-1100 IN FLOYD

> COUNTY NO

Type of Work: SAF-GUARDRAIL(P)

Item#: 12-4423.00 Parent#: 12-4423.00 Length Bridge ID:

Plan Year: 2020 Parent Year: 2020 0.33

FUND	РН	2024	2025	2026	2027	2028	2029	2030	Phase Total
GR	С	\$0	\$70,000	\$0	\$0	\$0	\$0	\$0	\$70,000
FY TOT	AL:	\$0	\$70,000	\$0	\$0	\$0	\$0	\$0	\$70,000

KY-1100 From MP 0.370 To 0.810 INSTALL GUARDRAIL ON KY-1100 IN FLOYD On NHS Description: Floyd NO

COUNTY

Type of Work: SAF-GUARDRAIL(P)

Item# 12-4424.00 Parent#: 12-4424.00 Length Bridge ID:

Plan Year: 2020 Parent Year: 2020 0.44

FUND	PH	2024	2025	2026	2027	2028	2029	2030	Phase Total
GR	С	\$0	\$94,000	\$0	\$0	\$0	\$0	\$0	\$94,000
FY TOT	AL:	\$0	\$94,000	\$0	\$0	\$0	\$0	\$0	\$94,000

Floyd KY-1428 From MP 9.250 To 9.360 On NHS Description: INSTALL GUARDRAIL ON KY-1428 IN FLOYD

COUNTY NO

SAF-GUARDRAIL(P) Type of Work:

Item#: 12-4425.00 Parent#: 12-4425.00 Length Bridge ID:

2020 Parent Year: 2020 0.11 Plan Year:

FUND PH 2024 2025 2026 2027 2028 2029 2030 **Phase Total** GR С \$0 \$24,000 \$0 \$0 \$0 \$0 \$0 \$24,000 \$0 **FY TOTAL:** \$24,000 \$0 \$0 \$0 \$0 \$0 \$24,000

KY-1428 From MP 9.380 To 9.420 INSTALL GUARDRAIL ON KY-1428 IN FLOYD Floyd On NHS Description:

COUNTY NO

Type of Work: SAF-GUARDRAIL(P)

Item#: 12-4426.00 Parent#: 12-4426.00 Length Bridge ID:

Plan Year: 2020 Parent Year: 2020 0.04

FUND	РН	2024	2025	2026	2027	2028	2029	2030	Phase Total
GR	С	\$0	\$0	\$9,000	\$0	\$0	\$0	\$0	\$9,000
FY TOT	ΓAL:	\$0	\$0	\$9,000	\$0	\$0	\$0	\$0	\$9,000

Floyd KY-3384 From MP 0.940 To 0.970 On NHS Description: INSTALL GUARDRAIL ON KY-3384 IN FLOYD NO

COUNTY

Type of Work: SAF-GUARDRAIL(P)

Item#: 12-4429.00 Parent#: 12-4429.00 Length Bridge ID:

Plan Year: 2020 Parent Year: 2020 0.03

FUND PH 2024 2025 2026 2027 2028 2029 2030 **Phase Total** С \$0 \$0 \$6,000 \$0 \$0 \$0 \$0 \$6,000 GR **FY TOTAL:** \$0 \$0 \$6,000 \$0 \$0 \$0 \$0 \$6,000

NO

Floyd KY-550 From MP 2.980 To 3.390 INSTALL GUARDRAIL ON KY-550 IN FLOYD On NHS Description:

COUNTY

SAF-GUARDRAIL(P) Type of Work:

Item#: 12-4430.00 Parent#: 12-4430.00 Length

Plan Year: 2020 Parent Year: 2020 0.41

FUND	РН	2024	2025	2026	2027	2028	2029	2030	Phase Total
GR	С	\$0	\$0	\$88,000	\$0	\$0	\$0	\$0	\$88,000
FY TOT	AL:	\$0	\$0	\$88,000	\$0	\$0	\$0	\$0	\$88,000

KY-777 INSTALL GUARDRAIL ON KY-777 IN FLOYD Floyd From MP 7.230 To 7.700 On NHS Description:

> COUNTY NO

Bridge ID:

Type of Work: SAF-GUARDRAIL(P)

Bridge ID: Item#: 12-4431.00 Parent#: 12-4431.00 Length

Plan Year: 2020 Parent Year: 2020 0.47

FUND	РН	2024	2025	2026	2027	2028	2029	2030	Phase Total
GR	С	\$0	\$0	\$99,000	\$0	\$0	\$0	\$0	\$99,000
FY TOT	AL:	\$0	\$0	\$99,000	\$0	\$0	\$0	\$0	\$99,000

KY-850 From MP 3.410 To 3.640 INSTALL GUARDRAIL ON KY-850 IN FLOYD Floyd On NHS Description: NO

COUNTY

Type of Work: SAF-GUARDRAIL(P) Bridge ID:

Item#: 12-4432.00 Parent#: 12-4432.00 Length 2020 Plan Year: 2020 Parent Year:

0.23

FUND	PH	2024	2025	2026	2027	2028	2029	2030	Phase Total
GR	С	\$0	\$0	\$49,000	\$0	\$0	\$0	\$0	\$49,000
FY TOT	AL:	\$0	\$0	\$49,000	\$0	\$0	\$0	\$0	\$49,000

Floyd KY-1498 From MP 3.390 To 3.450 On NHS Description: INSTALL GUARDRAIL ON KY-1498 IN FLOYD NO

COUNTY

SAF-GUARDRAIL(P) Type of Work:

Item#: 12-4472.00 Parent#: 12-4472.00 Length Bridge ID:

2020 Parent Year: 2020 0.06 Plan Year:

2024 2027 2030 FUND PH 2025 2026 2028 2029 **Phase Total** \$12,000 GR С \$0 \$12,000 \$0 \$0 \$0 \$0 \$0 \$0 \$12,000 \$0 \$0 \$12,000 **FY TOTAL:** \$0 \$0 \$0

KY-1210 From MP 7.717 To 7.735 BRIDGE PROJECT IN FLOYD COUNTY ON Floyd On NHS Description:

(036B00049N) KY-1210 AT LEFT FK MIDDLE NO

CREEK

Type of Work: AM-BRIDGE (P) 036B00049N 12-10092.00 Parent#:

Item#: 12-10092.00 Bridge ID: Length 2022 Parent Year: 2022 0.02 Plan Year:

FUND	РН	2024	2025	2026	2027	2028	2029	2030	Phase Total
FBP2	D	\$0	\$0	\$0	\$0	\$0	\$0	\$186,063	\$186,063
FY TOT	AL:	\$0	\$0	\$0	\$0	\$0	\$0	\$186,063	\$186,063

NO

Floyd KY-1091

From MP 1.179 To 1.197

On NHS Description:

BRIDGE PROJECT IN FLOYD COUNTY ON

(036B00060N) KY-1091 AT LEFT FK BEAVER

CREEK

Type of Work: AM-BRIDGE (P)

Item#:

12-10093.00 Parent#:

12-10093.00

Length

Bridge ID:

036B00060N

Plan Year: 2022 Parent Year: 2022 0.02

FUND	РН	2024	2025	2026	2027	2028	2029	2030	Phase Total
BRX	D	\$0	\$0	\$0	\$0	\$0	\$230,104	\$0	\$230,104
BRX	С	\$0	\$0	\$0	\$0	\$0	\$1,534,024	\$0	\$1,534,024
FY TOT	AL:	\$0	\$0	\$0	\$0	\$0	\$1,764,128	\$0	\$1,764,128

KY-194 Floyd

From MP 1.267 To 1.271

On NHS Description:

BRIDGE PROJECT IN FLOYD COUNTY ON

NO

(036B00087N) KY-194 AT COW CREEK

Type of Work: AM-BRIDGE (P)

Item#:

12-10094.00 Parent#:

12-10094.00

Length

036B00087N Bridge ID:

Plan Year:

2022 Parent Year:

2022 0.00

FUND	РН	2024	2025	2026	2027	2028	2029	2030	Phase Total
BRX	D	\$0	\$0	\$0	\$0	\$76,032	\$0	\$0	\$76,032
BRX	С	\$0	\$0	\$0	\$0	\$506,880	\$0	\$0	\$506,880
FY TOT	AL:	\$0	\$0	\$0	\$0	\$582,912	\$0	\$0	\$582,912

NO

KY-3 Floyd

From MP 0.840 To 0.956

On NHS Description:

BRIDGE PROJECT IN FLOYD COUNTY ON

(036B00135N) KY-3 AT CSX RR & LEVISA

FORK

Type of Work: AM-BRIDGE (P)

Item#:

12-10096.00 Parent#:

12-10096.00

Length

Bridge ID: 036B00135N

Plan Year: 2022 Parent Year: 2022 0.12

FUND	РН	2024	2025	2026	2027	2028	2029	2030	Phase Total
FBP	D	\$0	\$615,000	\$0	\$0	\$0	\$0	\$0	\$615,000
FBP	С	\$0	\$5,535,000	\$0	\$0	\$0	\$0	\$0	\$5,535,000
FY TOT	AL:	\$0	\$6,150,000	\$0	\$0	\$0	\$0	\$0	\$6,150,000

Floyd

CR-1655-A

From MP 0.022 To 0.026

On NHS Description:

BRIDGE PROJECT IN FLOYD COUNTY ON

(036C00074N) MARTHA'S VINEYARD AT BULL

CREEK

Type of Work: AM-BRIDGE (P)

Item#:

12-10098.00 Parent#:

12-10098.00

Length

Bridge ID:

2022 Parent Year: 2022 0.00

Plan Year:

NO

FUND	РН	2024	2025	2026	2027	2028	2029	2030	Phase Total
FBP2	D	\$0	\$0	\$81,497	\$0	\$0	\$0	\$0	\$81,497
FBP2	С	\$0	\$0	\$543,312	\$0	\$0	\$0	\$0	\$543,312
FY TOT	AL:	\$0	\$0	\$624,809	\$0	\$0	\$0	\$0	\$624,809

YES

Franklin

US-60

From MP 12.194 To 12.234

On NHS Description:

BRIDGE PROJECT IN FRANKLIN COUNTY ON

(037B00008N) US 60 AT RJ CORMAN

RAILROAD

Type of Work: AM-BRIDGE (P)

5-10040.00 Parent#: 5-10040.00 Item#: Length 2022 Parent Year: Plan Year:

2022 0.04 Bridge ID: 037B00008N

FUND F	Н 2024	2025	2026	2027	2028	2029	2030	Phase Total
BRO	\$0	\$0	\$0	\$0	\$0	\$0	\$1,807,116	\$1,807,116
FY TOTA	_: \$0	\$0	\$0	\$0	\$0	\$0	\$1.807.116	\$1.807.116

KENTUCKY TRANSPORTATION CABINET SIX YEAR HIGHWAY PLAN

NO

FY - 2024 THRU FY - 2030

Franklin KY-1665 From MP 3.951 To 3.967 On NHS Description:

BRIDGE PROJECT IN FRANKLIN COUNTY ON

(037B00038N) KY 1665 AT S BENSON CREEK

Type of Work: AM-BRIDGE (P)

Item#: 5-10041.00 Parent#: 5-10041.00 Length

Plan Year:

2022 Parent Year: 2022

0.02

037B00038N Bridge ID:

FUND	РН	2024	2025	2026	2027	2028	2029	2030	Phase Total
FBP	D	\$140,000	\$0	\$0	\$0	\$0	\$0	\$0	\$140,000
FBP	С	\$1,400,000	\$0	\$0	\$0	\$0	\$0	\$0	\$1,400,000
FY TOT	AL:	\$1,540,000	\$0	\$0	\$0	\$0	\$0	\$0	\$1,540,000

Franklin KY-676 From MP 1.509 To 1.669

On NHS Description:

BRIDGE PROJECT IN FRANKLIN COUNTY ON

(037B00074N) KY 676 (E-W CONN) AT YES

KENTUCKY RIVER & KY 1263

Type of Work: AM-BRIDGE (P)

Item#: 5-10045.00 Parent#: 5-10045.00 Length

Plan Year:

037B00074N Bridge ID:

2022 Parent Year: 2022 0.16

FUND	РН	2024	2025	2026	2027	2028	2029	2030	Phase Total
FBP	D	\$0	\$1,000,000	\$0	\$0	\$0	\$0	\$0	\$1,000,000
FBP	С	\$0	\$0	\$15,000,000	\$15,000,000	\$15,000,000	\$0	\$0	\$45,000,000
FY TOT	AL:	\$0	\$1,000,000	\$15,000,000	\$15,000,000	\$15,000,000	\$0	\$0	\$46,000,000

NO

Franklin **KY-12** From MP 12.439 To 12.461

On NHS Description:

BRIDGE PROJECT IN FRANKLIN COUNTY ON

(037B00080N) KY 12 AT FLAT CREEK

Type of Work: AM-BRIDGE (P)

Item#: 5-10046.00 Parent#: 5-10046.00 Length

Plan Year:

2022 Parent Year:

2022

0.02

Bridge ID:

037B00080N

FUND	РН	2024	2025	2026	2027	2028	2029	2030	Phase Total
BRX	D	\$460,000	\$0	\$0	\$0	\$0	\$0	\$0	\$460,000
BRX	С	\$4,600,000	\$0	\$0	\$0	\$0	\$0	\$0	\$4,600,000
FY TOT	AL:	\$5,060,000	\$0	\$0	\$0	\$0	\$0	\$0	\$5,060,000

YES

Franklin I -64

From MP 46.303 To 53.118

On NHS Description:

ADDRESS CONDITION OF I-064 FROM MILEPOINT 46.303 TO MILEPOINT 53.118

AM-PAVEMENT (INT)(P) Type of Work:

Item#: Plan Year: 5-22030.00 Parent#:

2022 Parent Year:

5-22030.00 2022 Length 6.82

Bridge ID:

FUND	РН	2024	2025	2026	2027	2028	2029	2030	Phase Total
NHPM	D	\$0	\$0	\$0	\$0	\$0	\$2,523,857	\$0	\$2,523,857
NHPM	С	\$0	\$0	\$0	\$0	\$0	\$22,714,709	\$0	\$22,714,709
FY TOT	AL:	\$0	\$0	\$0	\$0	\$0	\$25,238,566	\$0	\$25,238,566

YES

Franklin I-64 From MP 53.118 To 57.811

On NHS Description:

ADDRESS CONDITION OF I-064 FROM MILEPOINT 53.118 TO MILEPOINT 57.811

Type of Work: AM-PAVEMENT (INT)(P)

5-22031.00 Parent#: 5-22031.00 Length

Item#: Plan Year:

2022 Parent Year:

2022 4.69 Bridge ID:

FUND	РН	2024	2025	2026	2027	2028	2029	2030	Phase Total
NHPM	D	\$0	\$1,683,047	\$0	\$0	\$0	\$0	\$0	\$1,683,047
NHPM	С	\$0	\$15,147,419	\$0	\$0	\$0	\$0	\$0	\$15,147,419
FY TOT	AL:	\$0	\$16,830,466	\$0	\$0	\$0	\$0	\$0	\$16,830,466

Franklin I -64 From MP 57.811 To 59.431

ADDRESS CONDITION OF I-064 FROM On NHS Description: YFS

MILEPOINT 57.811 TO MILEPOINT 59.431

Type of Work: AM-PAVEMENT (INT)(P)

5-22032.00 Item#: 5-22032.00 Parent#: Length

Plan Year: 2022 Parent Year: 2022 1.62

FUND	РН	2024	2025	2026	2027	2028	2029	2030	Phase Total
NHPM	D	\$0	\$0	\$0	\$0	\$1,069,200	\$0	\$0	\$1,069,200
NHPM	С	\$0	\$0	\$0	\$0	\$9,622,800	\$0	\$0	\$9,622,800
FY TOT	AL:	\$0	\$0	\$0	\$0	\$10,692,000	\$0	\$0	\$10,692,000

Bridge ID:

Fulton KY-166 From MP 9.042 To 9.060 On NHS Description: BRIDGE PROJECT IN FULTON COUNTY ON

(038B00022N) KY-166 AT BAYOU DE CHIEN NO

Type of Work: AM-BRIDGE (P)

038B00022N Item#: 1-10115.00 Parent#: 1-10115.00 Length Bridge ID:

Plan Year: 2022 Parent Year: 2022 0.02

FUND	РН	2024	2025	2026	2027	2028	2029	2030	Phase Total
FBP2	D	\$160,000	\$0	\$0	\$0	\$0	\$0	\$0	\$160,000
FBP2	С	\$1,600,000	\$0	\$0	\$0	\$0	\$0	\$0	\$1,600,000
FY TOT	AL:	\$1,760,000	\$0	\$0	\$0	\$0	\$0	\$0	\$1,760,000

Fulton KY-1129 From MP 7.913 To 7.921 On NHS Description: BRIDGE PROJECT IN FULTON COUNTY ON

(038B00051N) KY-1129 AT SUBLETT CREEK NO

Type of Work: AM-BRIDGE (P) Item#: 1-10119.00 Parent#: 1-10119.00 Bridge ID: 038B00051N Length

Plan Year: 2022 Parent Year: 2022 0.01

2018 Parent Year:

Plan Year:

FUND PH 2024 2025 2026 2027 2028 2029 2030 **Phase Total** BRX D \$0 \$0 \$0 \$0 \$0 \$0 \$106,502 \$106,502 \$0 \$0 \$0 \$0 \$0 \$0 FY TOTAL: \$106,502 \$106,502

From MP 7.692 To 7.700 BRIDGE PROJECT IN FULTON COUNTY ON **Fulton** KY-1129 On NHS Description:

(038B00052N) KY-1129 AT BRUSH CREEK NO

AM-BRIDGE (P) Type of Work:

1-10120.00 Parent#: 1-10120.00 038B00052N Item#: Length Bridge ID: 2022 Parent Year: Plan Year: 2022 0.01

2018

2024 2025 2026 2027 2028 2029 2030 FUND PH **Phase Total** D \$0 \$0 \$102,569 \$0 \$0 \$0 \$102,569 BRX \$0 BRX С \$0 \$0 \$0 \$683,790 \$0 \$0 \$0 \$683,790 **FY TOTAL:** \$0 \$0 \$0 \$786,359 \$0 \$0 \$0 \$786,359

Fulton JC-9003 From MP 0.000 To 1.780 On NHS Description: ADDRESS CONDITION OF JULIAN M.

CARROLL PURCHASE PARKWAY FROM YES MILEPOINT 0 TO MILEPOINT 1.78

Type of Work: PAVEMENT REHAB-INT(P)

Item#: 1-20002.00 Parent#: 1-20002.00 Length Bridge ID:

1.78

FUND PH 2024 2025 2026 2027 2028 2029 2030 **Phase Total** NHPM \$220,000 \$0 \$0 \$0 \$0 \$0 \$220,000 D \$0 NHPM С \$1,980,000 \$0 \$0 \$0 \$0 \$0 \$0 \$1,980,000 **FY TOTAL:** \$2,200,000 \$0 \$0 \$0 \$0 \$0 \$0 \$2,200,000

Phase Total

KENTUCKY TRANSPORTATION CABINET SIX YEAR HIGHWAY PLAN FY - 2024 THRU FY - 2030

YES

Fulton JC-9003

From MP 1.780 To 3.434

On NHS Description:

ADDRESS CONDITION OF JULIAN M. CARROLL PURCHASE PARKWAY FROM

MILEPOINT 1.78 TO MILEPOINT 3.434

Type of Work: AM-PAVEMENT (PKY)(P)

Item#: Plan Year:

1-22186.00 Parent#:

2022 Parent Year:

1-22186.00 Length 2022 1.65

Bridge ID:

FUND	РН	2024	2025	2026	2027	2028	2029	2030	Phase Total
NHPM	D	\$0	\$0	\$60,000	\$0	\$0	\$0	\$0	\$60,000
NHPM	С	\$0	\$0	\$540,000	\$0	\$0	\$0	\$0	\$540,000
FY TOT	AL:	\$0	\$0	\$600,000	\$0	\$0	\$0	\$0	\$600,000

Gallatin I -71 From MP 56.673 To 59.673

On NHS Description:

ADDRESS CONDITION OF I-071 FROM MILEPOINT 56.673 TO MILEPOINT 59.94

YFS

AM-PAVEMENT (INT)(P)

Type of Work: Bridge ID:

Item#: 6-22104.00 Parent#: 6-22104.00 Length

Plan Year: 2022 Parent Year: 2022 3.00

FUND	РΗ	2024	2025	2026	2027	2028	2029	2030	Phase Total
STP4	D	\$0	\$0	\$393,000	\$0	\$0	\$0	\$0	\$393,000
STP4	С	\$0	\$0	\$3,537,000	\$0	\$0	\$0	\$0	\$3,537,000
FY TOT	AL:	\$0	\$0	\$3,930,000	\$0	\$0	\$0	\$0	\$3,930,000

Grant KY-491 From MP 0.000 To 0.004

On NHS Description:

BRIDGE PROJECT IN GRANT COUNTY ON (041B00017N) KY-491 AT BULLOCK CREEK

Type of Work: AM-BRIDGE (P)

6-10038.00 Parent#: 6-10038.00 Length

Bridge ID:

NO

Item#: Plan Year: 2022 Parent Year: 2022 0.00

FUND	РН	2024	2025	2026	2027	2028	2029	2030	Phase Total
FBP2	D	\$0	\$92,000	\$0	\$0	\$0	\$0	\$0	\$92,000
FBP2	С	\$0	\$600,000	\$0	\$0	\$0	\$0	\$0	\$600,000
FY TOT	AL:	\$0	\$692,000	\$0	\$0	\$0	\$0	\$0	\$692,000

YES

I -75 Grant

From MP 157.730 To 162.520

On NHS Description:

ADDRESS CONDITION OF I-075 FROM MILEPOINT 157.75 TO MILEPOINT 162.6

AM-PAVEMENT (INT)(P) Type of Work:

Item#:

6-20026.00 Parent#:

6-20026.00

Length

Bridge ID:

Plan Year: 2022 Parent Year: 2022 4.79 FUND PH 2024 2027 2030 2025 2026 2028 2029 NHPM D \$0 \$1,402,380 \$0 \$0 \$0 \$0

0.80

\$0 \$1,402,380 NHPM C \$0 \$0 \$0 \$0 \$0 \$0 \$12,621,420 \$12,621,420 **FY TOTAL:** \$0 \$0 \$0 \$0 \$14,023,800 \$14,023,800 \$0 \$0

NO

Grant **KY-22** From MP 10.748 To 11.544

On NHS Description:

ADDRESS CONDITION OF KY-22 FROM MILEPOINT 10.75 TO MILEPOINT 11.54

Type of Work:

AM-PAVEMENT (PRI)(P)

Item#:

Plan Year:

6-20029.00 Parent#:

2018 Parent Year:

6-20029.00 Length 2018

Bridge ID:

FUND	РН	2024	2025	2026	2027	2028	2029	2030	Phase Total
STP3	D	\$0	\$0	\$27,500	\$0	\$0	\$0	\$0	\$27,500
STP3	С	\$0	\$0	\$522,500	\$0	\$0	\$0	\$0	\$522,500
FY TOT	AL:	\$0	\$0	\$550,000	\$0	\$0	\$0	\$0	\$550,000

Grant I -75 From MP 162.600 To 164.400 ADDRESS CONDITION OF I-075 FROM On NHS Description: MILEPOINT 162.6 TO MILEPOINT 164.4 YFS

> Type of Work: AM-PAVEMENT (INT)(P)

6-20062.00 Parent#: Item#: 6-20062.00 Length Bridge ID:

Plan Year: 2024 Parent Year: 2024 1.80

FUND	РН	2024	2025	2026	2027	2028	2029	2030	Phase Total
NHPM	D	\$0	\$0	\$0	\$0	\$0	\$0	\$255,682	\$255,682
NHPM	С	\$0	\$0	\$0	\$0	\$0	\$0	\$2,301,142	\$2,301,142
FY TOT	AL:	\$0	\$0	\$0	\$0	\$0	\$0	\$2,556,824	\$2,556,824

Graves KY-464 From MP 1.279 To 1.323 On NHS Description: BRIDGE PROJECT IN GRAVES COUNTY ON

(042B00062N) KY-464 AT MAYFIELD CREEK NO

Type of Work: AM-BRIDGE (P)

Item#: 1-10126.00 Parent#: 1-10126.00 Length Bridge ID: 042B00062N

Plan Year: 2022 Parent Year: 2022 0.04

FUND	РΗ	2024	2025	2026	2027	2028	2029	2030	Phase Total
BRX	D	\$0	\$0	\$0	\$0	\$0	\$0	\$256,090	\$256,090
FY TOT	AL:	\$0	\$0	\$0	\$0	\$0	\$0	\$256,090	\$256,090

US-45 From MP 1.796 To 1.804 On NHS Description: BRIDGE PROJECT IN GRAVES COUNTY ON Graves (042B00090N) US-45 AT JACKSON CREEK

NO

Type of Work: AM-BRIDGE (P) Item#: 1-10128.00 Parent#: 1-10128.00 Length Bridge ID: 042B00090N

Plan Year: 2022 Parent Year: 2022 0.01

FUND PH 2024 2025 2026 2027 2028 2029 2030 **Phase Total** \$140,000 \$0 \$0 \$0 \$0 \$140,000 **FBP** D \$0 \$0 **FBP** С \$1,400,000 \$0 \$0 \$0 \$0 \$0 \$0 \$1,400,000 \$0 \$0 \$0 \$0 \$0 FY TOTAL: \$1,540,000 \$0 \$1,540,000

From MP 1.799 To 1.821 BRIDGE PROJECT IN GRAVES COUNTY ON **Graves KY-408** On NHS Description:

(042B00127N) KY-408 AT GOOSE CREEK NO

AM-BRIDGE (P) Type of Work:

1-10129.00 Parent#: 1-10129.00 Bridge ID: 042B00127N Item#: Length

2022 Parent Year: Plan Year: 2022 0.02

FUND	РН	2024	2025	2026	2027	2028	2029	2030	Phase Total
BRX	D	\$0	\$0	\$0	\$223,361	\$0	\$0	\$0	\$223,361
BRX	С	\$0	\$0	\$0	\$1,489,000	\$0	\$0	\$0	\$1,489,000
FY TOT	AL:	\$0	\$0	\$0	\$1,712,361	\$0	\$0	\$0	\$1,712,361

Graves **KY-339** From MP 26.983 To 27.071 On NHS Description: BRIDGE PROJECT IN GRAVES COUNTY ON

(042B00131N) KY-339 AT WEST MAYFIELD NO CREEK

Type of Work: AM-BRIDGE (P)

Item#: 1-10132.00 Parent#: 1-10132.00 Length Bridge ID: 042B00131N

Plan Year: 2022 Parent Year: 2022 0.09

FUND	РΗ	2024	2025	2026	2027	2028	2029	2030	Phase Total
BRX	D	\$0	\$0	\$0	\$0	\$0	\$0	\$946,361	\$946,361
FY TOT	AL:	\$0	\$0	\$0	\$0	\$0	\$0	\$946,361	\$946,361

NO

KY-1485 From MP 2.004 To 2.016 Graves

On NHS Description:

BRIDGE PROJECT IN GRAVES COUNTY ON

(042B00138N) KY-1485 AT TERRAPIN CREEK

Type of Work: AM-BRIDGE (P) 1-10135.00 Item#: 1-10135.00 Parent#: Length Bridge ID: 042B00138N

Plan Year:

Item#:

2022 Parent Year:

2022 0.01

FUND	РН	2024	2025	2026	2027	2028	2029	2030	Phase Total
BRZ	D	\$0	\$0	\$0	\$0	\$0	\$97,000	\$0	\$97,000
FY TOT	AL:	\$0	\$0	\$0	\$0	\$0	\$97,000	\$0	\$97,000

KY-1820 Graves From MP 5.004 To 5.016 BRIDGE PROJECT IN GRAVES COUNTY ON On NHS Description:

NO

(042B00271N) KY-1820 AT BRANCH OF

MAYFEILD CREEK

Type of Work: AM-BRIDGE (P) Item#: 1-10142.00 Parent#: 1-10142.00 Length

Plan Year:

2022 Parent Year: 2022 0.01 Bridge ID: 042B00271N

FUND	РН	2024	2025	2026	2027	2028	2029	2030	Phase Total
BRX	D	\$0	\$0	\$0	\$0	\$0	\$0	\$163,737	\$163,737
FY TO	TAL:	\$0	\$0	\$0	\$0	\$0	\$0	\$163,737	\$163,737

Graves I -69 From MP 25.022 To 34.487 On NHS Description: ADDRESS CONDITION OF I-069 FROM

YES

MILEPOINT 25.002 TO MILEPOINT 34.487

Type of Work: AM-PAVEMENT (INT)(P)

Item#: 1-22072.00 Parent#: 1-22072.00 Length Bridge ID:

Plan Year: 2022 Parent Year: 2022 9.47

FUND	РН	2024	2025	2026	2027	2028	2029	2030	Phase Total
NHPM	D	\$0	\$2,340,000	\$0	\$0	\$0	\$0	\$0	\$2,340,000
NHPM	С	\$0	\$23,400,000	\$0	\$0	\$0	\$0	\$0	\$23,400,000
FY TOT	AL:	\$0	\$25,740,000	\$0	\$0	\$0	\$0	\$0	\$25,740,000

JC-9003 From MP 8.352 To 20.211 On NHS Description: ADDRESS CONDITION OF JULIAN M. **Graves** CARROLL PURCHASE PARKWAY FROM YES

MILEPOINT 8.352 TO MILEPOINT 20

AM-PAVEMENT (PKY)(P) Type of Work:

Item#: 1-22188.00 Parent#: 1-22188.00 Bridge ID: Length

Plan Year: 2022 Parent Year: 2022 11.86

FUND	РН	2024	2025	2026	2027	2028	2029	2030	Phase Total
NHPM	D	\$0	\$0	\$380,000	\$0	\$0	\$0	\$0	\$380,000
NHPM	С	\$0	\$0	\$3,420,000	\$0	\$0	\$0	\$0	\$3,420,000
FY TOT	AL:	\$0	\$0	\$3,800,000	\$0	\$0	\$0	\$0	\$3,800,000

Grayson KY-259 From MP 0.000 To 0.028 On NHS Description: BRIDGE PROJECT IN GRAYSON COUNTY ON

(043B00001N) KY-259 AT ROUGH RIVER NO

Type of Work: AM-BRIDGE (P)

4-10047.00 4-10047.00 Parent#: Length Bridge ID:

Plan Year: 2022 Parent Year: 2022 0.03

FUND	РН	2024	2025	2026	2027	2028	2029	2030	Phase Total
FBP	D	\$410,000	\$0	\$0	\$0	\$0	\$0	\$0	\$410,000
FBP	С	\$4,100,000	\$0	\$0	\$0	\$0	\$0	\$0	\$4,100,000
FY TOT	AL:	\$4,510,000	\$0	\$0	\$0	\$0	\$0	\$0	\$4,510,000

\$27,030,000

\$0

KENTUCKY TRANSPORTATION CABINET SIX YEAR HIGHWAY PLAN FY - 2024 THRU FY - 2030

From MP 19.638 To 19.656 BRIDGE PROJECT IN GRAYSON COUNTY ON On NHS Description: (043B00053N) KY-79 AT ROUGH RIVER LAKE

NO

Type of Work: AM-BRIDGE (P) 043B00053N Item#: 4-10048.00 Parent#: 4-10048.00 Length Bridge ID:

Plan Year: 2022 Parent Year: 2022 0.02

KY-79

Grayson

FY TOTAL:

2024 2025 2026 2027 2028 2029 2030 **Phase Total** FUND PH **FBP** \$0 \$80,000 \$0 \$0 \$0 \$0 \$0 \$80,000 D **FBP** С \$0 \$800,000 \$0 \$0 \$0 \$0 \$0 \$800,000 \$0 \$880,000 \$0 \$0 \$0 \$0 \$0 \$880,000 **FY TOTAL:**

From MP 95.030 To 106.080 WK-9001 ADDRESS CONDITION OF WENDELL H. FORD Grayson On NHS Description:

WESTERN KY PARKWAY FROM MILEPOINT YES 95.03 TO MILEPOINT 106.08

Type of Work: AM-PAVEMENT (PKY)(P)

Item#: 4-22166.00 Parent#: 4-22166.00 Length Bridge ID:

\$0

Plan Year: 2022 Parent Year: 2022 11.05 2030 FUND PH 2024 2025 2026 2027 2028 2029 **Phase Total** NHPM \$0 \$0 \$2,703,000 D \$0 \$0 \$0 \$2,703,000 \$0 NHPM С \$0 \$0 \$0 \$24,327,000 \$0 \$0 \$0 \$24,327,000

\$27.030.000

WK-9001 From MP 106.080 To 108.000 ADDRESS CONDITION OF WENDELL H. FORD Grayson On NHS Description: YES

WESTERN KY PARKWAY FROM MILEPOINT 106.08 TO MILEPOINT 108

\$0

Type of Work: AM-PAVEMENT (PKY)(P)

\$0

\$0

Item#: 4-22167.00 Parent#: 4-22167.00 Bridge ID: Length

Plan Year: 2022 Parent Year: 2022 1.92

\$0

FUND	РН	2024	2025	2026	2027	2028	2029	2030	Phase Total
NHPM	D	\$0	\$0	\$0	\$400,000	\$0	\$0	\$0	\$400,000
NHPM	С	\$0	\$0	\$0	\$3,600,000	\$0	\$0	\$0	\$3,600,000
FY TOT	AL:	\$0	\$0	\$0	\$4,000,000	\$0	\$0	\$0	\$4,000,000

KY-61 INSTALL GUARDRAIL ON KY-61 IN GREEN From MP 20.240 To 20.610 On NHS Description: Green COUNTY

NO

Type of Work: SAF-GUARDRAIL(P)

Bridge ID: Item#: 4-4316.00 Parent#: 4-4316.00 Length

Plan Year: 2020 Parent Year: 2020 0.37

FUND	РН	2024	2025	2026	2027	2028	2029	2030	Phase Total
GR	С	\$0	\$78,000	\$0	\$0	\$0	\$0	\$0	\$78,000
FY TOT	AL:	\$0	\$78,000	\$0	\$0	\$0	\$0	\$0	\$78,000

KY-827 From MP 4.410 To 4.500 INSTALL GUARDRAIL ON KY-827 IN Greenup On NHS Description:

GREENUP COUNTY NO

Type of Work: SAF-GUARDRAIL(P)

Item#: 9-4314.00 Parent#: 9-4314.00 Bridge ID: Length

Plan Year: 2020 Parent Year: 2020 0.09

FUND	РН	2024	2025	2026	2027	2028	2029	2030	Phase Total
GR	С	\$0	\$19,000	\$0	\$0	\$0	\$0	\$0	\$19,000
FY TOT	AL:	\$0	\$19,000	\$0	\$0	\$0	\$0	\$0	\$19,000

Greenup KY-7 From MP 7.860 To 8.100 On NHS Description: INSTALL GUARDRAIL ON KY-7 IN GREENUP

NO COUNTY

Type of Work: SAF-GUARDRAIL(P)

Item#: 9-4316.00 Parent#: 9-4316.00 Length Bridge ID:

Plan Year: 2020 **Parent Year:** 2020 0.24

FUND	РН	2024	2025	2026	2027	2028	2029	2030	Phase Total
GR	С	\$0	\$53,000	\$0	\$0	\$0	\$0	\$0	\$53,000
FY TOT	AL:	\$0	\$53,000	\$0	\$0	\$0	\$0	\$0	\$53,000

Greenup KY-7 From MP 12.500 To 12.640 On NHS Description: INSTALL GUARDRAIL ON KY-7 IN GREENUP

NO COUNTY

Type of Work: SAF-GUARDRAIL(P)

Item#: 9-4317.00 Parent#: 9-4317.00 Length Bridge ID:

Plan Year: 2020 **Parent Year:** 2020 0.14

FUND	РН	2024	2025	2026	2027	2028	2029	2030	Phase Total
GR	С	\$0	\$32,000	\$0	\$0	\$0	\$0	\$0	\$32,000
FY TOT	AL:	\$0	\$32,000	\$0	\$0	\$0	\$0	\$0	\$32,000

Greenup KY-10 From MP 0.000 To 3.875 On NHS Description: ADDRESS CONDITION OF KY-10 FROM

NO MILEPOINT 0 TO MILEPOINT 3.875

Type of Work: AM-PAVEMENT (PRI)(P)

 Item#:
 9-20028.00
 Parent#:
 9-20028.00
 Length
 Bridge ID:

Plan Year: 2024 **Parent Year:** 2024 3.88

FUND	РН	2024	2025	2026	2027	2028	2029	2030	Phase Total
STP4	D	\$0	\$0	\$0	\$125,000	\$0	\$0	\$0	\$125,000
STP4	С	\$0	\$0	\$0	\$2,375,000	\$0	\$0	\$0	\$2,375,000
FY TOT	AL:	\$0	\$0	\$0	\$2,500,000	\$0	\$0	\$0	\$2,500,000

Hancock KY-261 From MP 0.160 To 0.270 On NHS Description: INSTALL GUARDRAIL ON KY-261 IN

HANCOCK COUNTY

Type of Work: SAF-GUARDRAIL(P)

Item#: 2-4305.00 Parent#: 2-4305.00 Length Bridge ID:

Plan Year: 2020 **Parent Year:** 2020 0.11

2024 2025 2027 2028 2029 2030 FUND PH 2026 **Phase Total** \$24,000 GR С \$0 \$24,000 \$0 \$0 \$0 \$0 \$0 \$0 \$24,000 \$0 \$0 \$0 \$24,000 **FY TOTAL:** \$0 \$0

Hancock KY-69 From MP 13.641 To 14.137 On NHS Description: ADDRESS DEFICIENCIES OF BRIDGE ON KY

NO 69 OVER OHIO RIVER (046B00043N)

Type of Work: AM-BRIDGE (P)

Item#: 2-10147.00 Parent#: 2-10147.00 Length Bridge ID: 046B00043N

Plan Year: 2024 Parent Year: 2024 0.50

FUND	РН	2024	2025	2026	2027	2028	2029	2030	Phase Total
FBP	D	\$0	\$0	\$0	\$125,000	\$0	\$0	\$0	\$125,000
FBP	С	\$0	\$0	\$0	\$750,000	\$0	\$0	\$0	\$750,000
FY TOT	AL:	\$0	\$0	\$0	\$875,000	\$0	\$0	\$0	\$875,000

KENTUCKY TRANSPORTATION CABINET SIX YEAR HIGHWAY PLAN

FY - 2024 THRU FY - 2030

Hardin US-62 From MP 28.037 To 28.085 BRIDGE PROJECT IN HARDIN COUNTY ON On NHS Description: (047B00022N) US-62 AT SLOUGH OFF NO

ROLLING FORK

Type of Work: AM-BRIDGE (P)

047B00022N 4-10052.00 Parent#: 4-10052.00 Bridge ID: Item#: Length Plan Year: 2022 Parent Year: 2022 0.05

FUND PH 2024 2025 2026 2027 2028 2029 2030 **Phase Total** BRX D \$402,000 \$0 \$0 \$0 \$0 \$0 \$0 \$402,000 С \$4,020,000 \$0 \$0 \$0 \$0 \$0 \$0 \$4,020,000 BRX \$4,422,000 \$0 \$0 \$4,422,000 FY TOTAL: \$0 \$0 \$0 \$0

Hardin KY-86 From MP 4.864 To 4.894 On NHS Description: BRIDGE PROJECT IN HARDIN COUNTY ON

(047B00059N) KY-86 AT ROUGH RIVER NO

Type of Work: AM-BRIDGE (P) 047B00059N Item#: 4-10053.00 Parent#: 4-10053.00 Length Bridge ID:

Plan Year: 2022 Parent Year: 2022 0.03

2030 FUND PH 2024 2025 2026 2027 2028 2029 **Phase Total** BRX D \$0 \$0 \$0 \$0 \$0 \$0 \$316,052 \$316,052 FY TOTAL: \$0 \$0 \$0 \$0 \$0 \$0 \$316,052 \$316,052

KY-86 BRIDGE PROJECT IN HARDIN COUNTY ON Hardin From MP 2.667 To 2.687 On NHS Description: NO

(047B00060N) KY-86 AT VERTRESS CREEK

Type of Work: AM-BRIDGE (P) Item#: 4-10054.00 Parent#: 4-10054.00 Length Bridge ID: 047B00060N

2022 Parent Year: 2022 0.02 Plan Year:

2018 Parent Year:

2024 Parent Year:

\$0

\$8,250,000

Plan Year:

FY TOTAL:

Plan Year:

FY TOTAL:

2024 2030 2025 2026 2027 2028 2029 FUND PH **Phase Total** BRX D \$0 \$0 \$0 \$0 \$0 \$0 \$198,269 \$198,269 \$0 \$0 \$0 \$0 \$0 FY TOTAL: \$0 \$198,269 \$198,269

From MP 27.745 To 30.263 On NHS ADDRESS CONDITION OF US-31W FROM Hardin US-31-W Description:

MILEPOINT 27.75 TO MILEPOINT 30.26 YFS

AM-PAVEMENT (PRI)(P) Type of Work:

Item#: 4-20013.00 Parent#: 4-20013.00 Length Bridge ID: 2.52

2018

2024

\$0

\$0

2024 2025 2026 2027 2028 2029 2030 FUND PH **Phase Total** NHPM D \$412.500 \$0 \$0 \$0 \$0 \$0 \$0 \$412.500 NHPM С \$7,837,500 \$0 \$0 \$0 \$0 \$0 \$0 \$7,837,500

\$0

From MP 78.661 To 82.200 I -65 On NHS Description: ADDRESS CONDITION OF I-065 FROM Hardin

MILEPOINT 78.661 TO MILEPOINT 82.2 YES

\$0

\$0

\$0

\$0

\$8,250,000

\$2,000,000

\$0

\$0

Type of Work: AM-PAVEMENT (INT)(P)

\$0

4-20046.00 Parent#: Item#: 4-20046.00 Length Bridge ID: 3.54

\$2,000,000

2024 2025 2027 2028 2029 2030 FUND PH 2026 **Phase Total** NHPM \$0 \$0 \$0 \$200,000 D \$0 \$200,000 \$0 \$0 NHPM С \$0 \$0 \$0 \$0 \$0 \$0 \$1,800,000 \$1,800,000

\$0

KENTUCKY TRANSPORTATION CABINET SIX YEAR HIGHWAY PLAN

FY - 2024 THRU FY - 2030

YFS

Hardin I -65 From MP 90.530 To 97.540 On NHS Description:

ADDRESS CONDITION OF I-065 FROM

MILEPOINT 90.53 TO MILEPOINT 97.54

Type of Work: AM-PAVEMENT (INT)(P)

Item#: 4-20047.00 Parent#: Plan Year:

4-20047.00 Length 2024 Parent Year: 2024 7.01

Bridge ID:

Bridge ID:

FUND	РН	2024	2025	2026	2027	2028	2029	2030	Phase Total
NHPM	D	\$0	\$0	\$0	\$0	\$0	\$1,004,039	\$0	\$1,004,039
NHPM	С	\$0	\$0	\$0	\$0	\$0	\$9,036,350	\$0	\$9,036,350
FY TOT	AL:	\$0	\$0	\$0	\$0	\$0	\$10,040,389	\$0	\$10,040,389

Hardin I -65 From MP 97.540 To 102.100 On NHS Description: ADDRESS CONDITION OF I-065 FROM YES

MILEPOINT 97.54 TO MILEPOINT 102.1

AM-PAVEMENT (INT)(P) Type of Work:

Item#: 4-22065.00 Parent#: 4-22065.00 Length

Plan Year: 2022 Parent Year: 2022 4.56

FUND	РН	2024	2025	2026	2027	2028	2029	2030	Phase Total
NHPM	D	\$0	\$0	\$0	\$0	\$0	\$0	\$1,329,825	\$1,329,825
NHPM	С	\$0	\$0	\$0	\$0	\$0	\$0	\$11,968,424	\$11,968,424
FY TOT	AL:	\$0	\$0	\$0	\$0	\$0	\$0	\$13,298,249	\$13,298,249

US-119 Harlan From MP 34.787 To 34.905 On NHS Description: ADDRESS DEFICIENCIES OF BRIDGE ON US

> 119 OVER KY 160/MAIN ST IN HARLAN YES

COUNTY, KY. 048B00126N (2020CCR)

AM-BRIDGE (P) Type of Work: Bridge ID: 048B00126N

Item#: 11-1101.00 Parent#: 11-1101.00 Length

Plan Year: 2016 Parent Year: 0.12 2016

FUND PH 2024 2025 2026 2027 2028 2029 2030 **Phase Total** \$800,000 \$0 \$0 \$0 \$0 \$800,000 **BRO** D \$0 \$0 BRX С \$7,500,000 \$0 \$0 \$0 \$0 \$0 \$0 \$7,500,000 **FY TOTAL:** \$8,300,000 \$0 \$0 \$0 \$0 \$0 \$0 \$8,300,000

KY-3449 Harlan From MP 0.410 To 1.910 INSTALL GUARDRAIL ON KY-3449 IN On NHS Description:

> HARLAN COUNTY NO

> > SAF-GUARDRAIL(P) Type of Work:

Item#: 11-4323.00 Parent#: 11-4323.00 Length Bridge ID:

Plan Year: 2020 Parent Year: 2020 1.50

F	UND	РН	2024	2025	2026	2027	2028	2029	2030	Phase Total
	GR	С	\$0	\$318,000	\$0	\$0	\$0	\$0	\$0	\$318,000
FY	/ TOT	AL:	\$0	\$318,000	\$0	\$0	\$0	\$0	\$0	\$318,000

From MP 1.520 To 1.840 INSTALL GUARDRAIL ON KY-1601 IN Harlan KY-1601 On NHS Description:

HARLAN COUNTY NO

> SAF-GUARDRAIL(P) Type of Work:

Item#: 11-4332.00 Parent#: 11-4332.00 Length Bridge ID:

Plan Year: 2020 Parent Year: 2020 0.32

FUND PH 2024 2025 2026 2027 2028 2029 2030 **Phase Total** С \$0 \$69,000 \$0 \$0 \$0 \$0 \$69,000 GR \$0 **FY TOTAL:** \$0 \$69,000 \$0 \$0 \$0 \$0 \$0 \$69,000

\$634,000

KENTUCKY TRANSPORTATION CABINET SIX YEAR HIGHWAY PLAN FY - 2024 THRU FY - 2030

Harlan **KY-522** From MP 6.000 To 9.000 INSTALL GUARDRAIL ON KY-522 IN HARLAN On NHS Description:

> COUNTY NO

> > Bridge ID:

SAF-GUARDRAIL(P) Type of Work:

Length Item#: 11-4343.00 Parent#: 11-4343.00 Plan Year: 2020 Parent Year: 2020 3.00

\$634,000

2024 2025 2026 2027 2028 2029 2030 **Phase Total** FUND PH С \$0 \$634,000 \$0 \$0 \$0 \$0 \$0 \$634,000 GR

\$0

KY-522 INSTALL GUARDRAIL ON KY-522 IN HARLAN Harlan From MP 9.000 To 12.000 On NHS Description:

> COUNTY NO

\$0

\$0

\$0

Type of Work: SAF-GUARDRAIL(P)

\$0

Item#: 11-4344.00 Parent#: 11-4344.00 Length Bridge ID:

Plan Year: 2020 Parent Year: 2020 3.00

\$0

FY TOTAL:

Plan Year:

FUND	РН	2024	2025	2026	2027	2028	2029	2030	Phase Total
GR	С	\$0	\$634,000	\$0	\$0	\$0	\$0	\$0	\$634,000
FY TOT	AL:	\$0	\$634,000	\$0	\$0	\$0	\$0	\$0	\$634,000

From MP 0.810 To 1.940 INSTALL GUARDRAIL ON KY-2007 IN Harlan KY-2007 On NHS Description:

HARLAN COUNTY NO

Type of Work: SAF-GUARDRAIL(P) Bridge ID:

Item# 11-4353.00 Parent#: 11-4353.00 Length

Plan Year: 2020 Parent Year: 2020 1.13

FUND	РН	2024	2025	2026	2027	2028	2029	2030	Phase Total
GR	С	\$0	\$239,000	\$0	\$0	\$0	\$0	\$0	\$239,000
FY TOT	AL:	\$0	\$239,000	\$0	\$0	\$0	\$0	\$0	\$239,000

Harlan KY-840 From MP 4.920 To 5.090 On NHS Description: INSTALL GUARDRAIL ON KY-840 IN HARLAN

COUNTY NO

SAF-GUARDRAIL(P) Type of Work:

Item#: 11-4354.00 Parent#: 11-4354.00 Length Bridge ID:

2020 Parent Year: 2020 0.17 Plan Year:

2030 FUND PH 2024 2025 2026 2027 2028 2029 **Phase Total** \$37,000 GR С \$0 \$37,000 \$0 \$0 \$0 \$0 \$0 \$37,000 **FY TOTAL:** \$0 \$37,000 \$0 \$0 \$0 \$0 \$0

From MP 17.180 To 17.580 KY-987 INSTALL GUARDRAIL ON KY-987 IN HARLAN Harlan On NHS Description:

COUNTY NO

Type of Work: SAF-GUARDRAIL(P)

Item#: 11-4370.00 Parent#: 11-4370.00 Length Bridge ID:

Plan Year: 2020 Parent Year: 2020 0.40

2020 Parent Year:

FUND PH 2024 2025 2026 2027 2028 2029 2030 **Phase Total** С \$85,000 GR \$0 \$85,000 \$0 \$0 \$0 \$0 \$0 FY TOTAL: \$0 \$85,000 \$0 \$0 \$0 \$0 \$0 \$85,000

Harlan KY-987 From MP 18.480 To 18.570 On NHS Description: INSTALL GUARDRAIL ON KY-987 IN HARLAN NO

COUNTY

Type of Work: SAF-GUARDRAIL(P)

0.09

Item#: 11-4371.00 Parent#: 11-4371.00 Length Bridge ID: 2020

FUND PH 2024 2025 2026 2027 2028 2029 2030 **Phase Total** С \$0 \$20,000 \$0 \$0 \$0 \$0 \$0 \$20,000 GR **FY TOTAL:** \$0 \$20,000 \$0 \$0 \$0 \$0 \$0 \$20,000

Harlan KY-72 From MP 0.890 To 1.000 On NHS Description: INSTALL GUARDRAIL ON KY-72 IN HARLAN

NO COUNTY

Type of Work: SAF-GUARDRAIL(P)
em#: 11-4402.00 Parent#: 11-4402.00 Length Bridge ID:

Item#: 11-4402.00 Parent#: 11-4402.00 Length

Plan Year: 2020 **Parent Year:** 2020 0.11

FUND	РН	2024	2025	2026	2027	2028	2029	2030	Phase Total
GR	С	\$0	\$0	\$24,000	\$0	\$0	\$0	\$0	\$24,000
FY TOT	ΓAL:	\$0	\$0	\$24,000	\$0	\$0	\$0	\$0	\$24,000

Harlan KY-840 From MP 2.570 To 2.810 On NHS Description: INSTALL GUARDRAIL ON KY-840 IN HARLAN

NO COUNTY

Type of Work: SAF-GUARDRAIL(P)

Item#: 11-4403.00 Parent#: 11-4403.00 Length Bridge ID:

Plan Year: 2020 **Parent Year:** 2020 0.24

FUND	РН	2024	2025	2026	2027	2028	2029	2030	Phase Total
GR	С	\$0	\$0	\$49,000	\$0	\$0	\$0	\$0	\$49,000
FY TOT	AL:	\$0	\$0	\$49,000	\$0	\$0	\$0	\$0	\$49,000

Harlan KY-2007 From MP 3.204 To 3.214 On NHS Description: BRIDGE PROJECT IN HARLAN COUNTY ON NO (048B00179N) KY-2007 AT WALLINS CREEK

Type of Work: AM-BRIDGE (P)

 Item#:
 11-10015.00
 Parent#:
 11-10015.00
 Length
 Bridge ID:
 048B00179N

Plan Year: 2018 Parent Year: 2018 0.01

2024 2025 2027 2028 2029 2030 2026 FUND PH **Phase Total** \$38,938 \$0 BRX D \$0 \$0 \$0 \$0 \$0 \$38,938 С \$0 \$0 \$0 \$0 \$0 \$0 \$259,584 BRX \$259,584 FY TOTAL: \$298,522 \$0 \$0 \$0 \$0 \$0 \$0 \$298,522

Harlan CS-1041 From MP 0.126 To 0.182 On NHS Description: BRIDGE PROJECT IN HARLAN COUNTY ON

NO

(048C00067N) KENTUCKY AV AT MARTINS FK

CUMBERLAND RV

Type of Work: AM-BRIDGE (P)

Item#: 11-10018.00 Parent#: 11-10018.00 Length Bridge ID: 048C00067N

Plan Year: 2018 Parent Year: 2018 0.06

2024 2025 2026 2027 2028 2029 2030 FUND PH **Phase Total** \$140,000 **BRZ** D \$140,000 \$0 \$0 \$0 \$0 \$0 \$0 BRZ С \$1,400,000 \$0 \$0 \$0 \$0 \$0 \$0 \$1,400,000 **FY TOTAL:** \$1,540,000 \$0 \$0 \$0 \$0 \$0 \$0 \$1,540,000

Harlan KY-2007 From MP 0.431 To 0.493 On NHS Description: BRIDGE PROJECT IN HARLAN COUNTY ON

NO (048B00075N) KY-2007 AT CUMBERLAND

RIVER

Type of Work: AM-BRIDGE (P)

11-10190.00 Parent#: 11-10190.00 Length Bridge ID: 048B00075N

Plan Year: 2022 **Parent Year:** 2022 0.06

Item#:

FUND	РН	2024	2025	2026	2027	2028	2029	2030	Phase Total
FBP	D	\$500,713	\$0	\$0	\$0	\$0	\$0	\$0	\$500,713
FBP	С	\$3,338,088	\$0	\$0	\$0	\$0	\$0	\$0	\$3,338,088
FY TOT	AL:	\$3,838,801	\$0	\$0	\$0	\$0	\$0	\$0	\$3,838,801

NO

Harlan KY-1254

From MP 0.035 To 0.077

On NHS Description:

BRIDGE PROJECT IN HARLAN COUNTY ON

(048B00091N) KY-1254 AT POOR FK

CUMBERLAND RVR

Type of Work: AM-BRIDGE (P)

Item#:

11-10191.00 Parent#:

11-10191.00 Length

048B00091N

Plan Year:

2022 Parent Year:

2022 0.04 Bridge ID:

FUND	РН	2024	2025	2026	2027	2028	2029	2030	Phase Total
FBP	D	\$331,000	\$0	\$0	\$0	\$0	\$0	\$0	\$331,000
FBP	С	\$3,310,000	\$0	\$0	\$0	\$0	\$0	\$0	\$3,310,000
FY TOT	AL:	\$3,641,000	\$0	\$0	\$0	\$0	\$0	\$0	\$3,641,000

YFS

Harlan US-119 From MP 35.566 To 35.656

On NHS Description:

BRIDGE PROJECT IN HARLAN COUNTY ON

(048B00107N) US-119 AT POOR FK

CUMBERLAND RVR

Type of Work: AM-BRIDGE (P)

Item#:

11-10194.00 Parent#:

11-10194.00 Length Bridge ID:

048B00107N

Plan Year:	2022 Pa	rent Year:	2022 0.09				
FUND PH	2024	2025	2026	2027	2028	2029	203

FUND	PH	2024	2025	2026	2027	2028	2029	2030	Phase Total
FBP	С	\$0	\$5,500,000	\$0	\$0	\$0	\$0	\$0	\$5,500,000
FY TOT	AL:	\$0	\$5,500,000	\$0	\$0	\$0	\$0	\$0	\$5,500,000

YES

Harlan **US-119** From MP 27.626 To 27.682

On NHS Description:

BRIDGE PROJECT IN HARLAN COUNTY ON

(048B00117N) US-119 AT POOR FK

CUMBERLAND RVR

Item#: 11-10195.00 Parent#: 11-10195.00 Length Bridge ID:

Type of Work:

AM-BRIDGE (P) 048B00117N

2022 Parent Year: 0.06 Plan Year: 2022

FUND PH 2024 2025 2026 2027 2028 2029 2030 **Phase Total FBP** С \$4,400,000 \$0 \$0 \$0 \$0 \$0 \$0 \$4,400,000

NO

KY-72 Harlan

From MP 13.327 To 13.365

\$0

On NHS Description:

\$0

BRIDGE PROJECT IN HARLAN COUNTY ON

\$0

\$4,400,000

(048B00138N) KY-72 AT POOR FK

\$0

CUMBERLAND RVR

\$0

Type of Work: AM-BRIDGE (P) 048B00138N

Item#

FY TOTAL:

11-10196.00 Parent#:

\$4,400,000

11-10196.00

Length

\$0

Bridge ID:

Plan Year: 2022 Parent Year: 2022 0.04

FUND	РН	2024	2025	2026	2027	2028	2029	2030	Phase Total
FBP	D	\$200,000	\$0	\$0	\$0	\$0	\$0	\$0	\$200,000
FBP	С	\$2,000,000	\$0	\$0	\$0	\$0	\$0	\$0	\$2,000,000
FY TOT	AL:	\$2,200,000	\$0	\$0	\$0	\$0	\$0	\$0	\$2,200,000

NO

KY-38 Harlan

From MP 19.846 To 19.854

On NHS Description:

ADDRESS DEFICIENCIES OF BRIDGE ON KY

38 OVER FANNY WYNN BRANCH

(048B00197N)

Type of Work: AM-BRIDGE (P)

Item#:

11-10233.00 Parent#:

11-10233.00

Length

Bridge ID:

048B00197N

Plan Year: 2024 Parent Year: 2024

0.01

FUND PH 2024 2025 2026 2027 2028 2029 2030 **Phase Total** BRX D \$0 \$0 \$0 \$0 \$116,428 \$0 \$0 \$116,428 **FY TOTAL:** \$0 \$0 \$0 \$0 \$0 \$0 \$116,428 \$116,428

\$5,108,250

\$0

KENTUCKY TRANSPORTATION CABINET SIX YEAR HIGHWAY PLAN FY - 2024 THRU FY - 2030

NO

Bridge ID:

\$0

Harlan US-421 From MP 14.200 To 15.750

ADDRESS CONDITION OF US-421 FROM On NHS Description:

MILEPOINT 14.2 TO MILEPOINT 15.75

Type of Work: AM-PAVEMENT (PRI)(P)

Item#: 11-22332.00 Parent#: 11-22332.00 Length

\$0

\$0

\$0

2024

FUND PH STP4

STP4

FY TOTAL:

Plan Year:

D

С

Plan Year: 2022 Parent Year: 2022 1.55

2025

2027 2028 2029 2030 **Phase Total** \$0 \$0 \$0 \$0 \$255,413 \$0 \$0 \$0 \$0 \$4,852,838

\$0

KY-32 From MP 4.360 To 4.560 INSTALL GUARDRAIL ON KY-32 IN Harrison On NHS Description:

HARRISON COUNTY NO

\$0

SAF-GUARDRAIL(P) Type of Work:

Item#: 6-4307.00 Parent#: 6-4307.00 Length Bridge ID:

\$0

\$0

\$0

Plan Year: 2020 Parent Year: 2020 0.20

FUND	РН	2024	2025	2026	2027	2028	2029	2030	Phase Total
GR	С	\$0	\$43,000	\$0	\$0	\$0	\$0	\$0	\$43,000
FY TOT	ΓAL:	\$0	\$43,000	\$0	\$0	\$0	\$0	\$0	\$43,000

US-27 From MP 10.470 To 10.520 On NHS Description: INSTALL GUARDRAIL ON US-27 IN Harrison HARRISON COUNTY NO

Type of Work: SAF-GUARDRAIL(P) Bridge ID:

2026

\$255,413

\$4,852,838

\$5,108,250

Item#: 6-4309.00 Parent#: 6-4309.00 Length 2020 Plan Year: 2020 Parent Year: 0.05

FUND PH 2024 2025 2026 2027 2028 2029 2030 **Phase Total** С \$0 \$11,000 \$0 \$0 \$0 \$0 \$11,000 GR \$0 FY TOTAL: \$0 \$11,000 \$0 \$0 \$0 \$0 \$0 \$11,000

On NHS Description: Harrison **US-27** From MP 10.520 To 10.570 INSTALL GUARDRAIL ON US-27 IN

HARRISON COUNTY NO

Type of Work: SAF-GUARDRAIL(P)

Item# 6-4310.00 Parent#: Bridge ID:

6-4310.00 Length Plan Year: 2020 Parent Year: 2020 0.05

2024 2027 2028 2029 2030 2025 2026 **Phase Total** FUND PH GR C \$0 \$11.000 \$0 \$0 \$0 \$0 \$0 \$11.000 \$0 \$0 \$11,000 **FY TOTAL:** \$11,000 \$0 \$0 \$0 \$0

Harrison **US-27** From MP 13.300 To 13.350 On NHS Description: INSTALL GUARDRAIL ON US-27 IN

HARRISON COUNTY NO

SAF-GUARDRAIL(P) Type of Work:

6-4311.00 Item#: 6-4311.00 Parent#: Length Bridge ID: Plan Year: 2020 Parent Year: 2020 0.05

2024 2025 2026 2027 2028 2029 2030 **Phase Total** FUND PH С \$0 \$11,000 \$0 \$0 \$0 \$0 \$0 \$11,000 GR **FY TOTAL:** \$0 \$11,000 \$0 \$0 \$0 \$0 \$0 \$11,000

US-27 Harrison From MP 13.350 To 13.400 On NHS Description: INSTALL GUARDRAIL ON US-27 IN HARRISON COUNTY NO

SAF-GUARDRAIL(P) Type of Work:

0.05

Item#: 6-4312.00 Parent#: 6-4312.00 Length Bridge ID:

2020

2020 Parent Year:

2024 2025 2026 2027 2029 2030 **FUND** PH 2028 **Phase Total** GR С \$0 \$11,000 \$0 \$0 \$0 \$0 \$0 \$11,000 \$0 \$0 \$0 \$0 \$11,000 FY TOTAL: \$11,000 \$0 \$0

Harrison KY-36 BRIDGE PROJECT IN HARRISON COUNTY ON From MP 15.304 To 15.350 On NHS Description: (049B00053N) PLEASANT STREET AT SO.FK.

NO

LICKING RIVER

Type of Work: AM-BRIDGE (P) 049B00053N 6-10040.00 Parent#: 6-10040.00 Bridge ID: Item#: Length

Plan Year: 2022 Parent Year: 2022 0.05

FUND	РН	2024	2025	2026	2027	2028	2029	2030	Phase Total
BRX	D	\$0	\$0	\$0	\$0	\$0	\$0	\$782,830	\$782,830
FY TOT	AL:	\$0	\$0	\$0	\$0	\$0	\$0	\$782,830	\$782,830

CR-1316 From MP 1.518 To 1.544 BRIDGE PROJECT IN HARRISON COUNTY ON Harrison On NHS Description:

(049R00603N) NEBO RD AT CSX RAILWAY NO

Type of Work: AM-BRIDGE (P)

6-10042.00 Parent#: 049R00603N Item# 6-10042.00 Length Bridge ID: Plan Year: 2022 Parent Year: 2022 0.03

FUND PH 2024 2025 2026 2027 2030 2028 2029 **Phase Total FBP** D \$0 \$0 \$0 \$0 \$0 \$0 \$199,337 \$199,337 \$0 \$0 \$0 \$199,337 **FY TOTAL:** \$0 \$0 \$0 \$199,337

Hart KY-1140 From MP 4.100 To 4.200 On NHS Description: INSTALL GUARDRAIL ON KY-1140 IN HART

> COUNTY NO

Type of Work: SAF-GUARDRAIL(P)

4-4317.00 Parent#: 4-4317.00 Item#: Length Bridge ID: Plan Year: 2020 Parent Year: 2020 0.10

FUND PH 2024 2025 2026 2027 2028 2029 2030 **Phase Total** GR С \$0 \$22,000 \$0 \$0 \$0 \$0 \$0 \$22,000 **FY TOTAL:** \$0 \$22,000 \$0 \$0 \$0 \$0 \$0 \$22,000

Hart I -65 From MP 65.150 To 74.622 On NHS Description: ADDRESS CONDITION OF I-065 FROM

MILEPOINT 65.15 TO MILEPOINT 74.622 YES

Type of Work: AM-PAVEMENT (INT)(P)

Item#: 4-20044.00 Parent#: 4-20044.00 Length Bridge ID:

Plan Year: 2024 Parent Year: 2024 9.47

FUND	PH	2024	2025	2026	2027	2028	2029	2030	Phase Total
NHPM	D	\$0	\$0	\$480,000	\$0	\$0	\$0	\$0	\$480,000
NHPM	С	\$0	\$0	\$4,320,000	\$0	\$0	\$0	\$0	\$4,320,000
FY TOT	AL:	\$0	\$0	\$4,800,000	\$0	\$0	\$0	\$0	\$4,800,000

Hart **KY-218** From MP 7.245 To 11.528 On NHS Description: ADDRESS CONDITION OF KY-218 FROM MILEPOINT 7.245 TO MILEPOINT 11.528 NO

Type of Work: AM-PAVEMENT (PRI)(P)

Item#: 4-20049.00 Parent#: 4-20049.00 Length Bridge ID: Plan Year: 2024 Parent Year: 2024 4.28

FUND	РΗ	2024	2025	2026	2027	2028	2029	2030	Phase Total
STP4	D	\$0	\$0	\$0	\$165,000	\$0	\$0	\$0	\$165,000
STP4	С	\$0	\$0	\$0	\$3,135,000	\$0	\$0	\$0	\$3,135,000
FY TOT	AL:	\$0	\$0	\$0	\$3,300,000	\$0	\$0	\$0	\$3,300,000

YES

Henderson US-41 From MP 19.070 To 20.104 On NHS Description:

Bridge ID:

BRIDGE PROJECT IN HENDERSON COUNTY

ON (051B00002R/051B00007L) US-41 AT

OHIO RIVER

051B00002R, 051B00007L

Type of Work: AM-BRIDGE (P)

Item#: 2-2091.10 Parent#: 2-2091.00 Length

Plan Year: 2018 Parent Year: 2018 1.03

FUND	РН	2024	2025	2026	2027	2028	2029	2030	Phase Total
FBP	С	\$0	\$3,000,000	\$0	\$0	\$0	\$1,000,000	\$0	\$4,000,000
FY TOT	AL:	\$0	\$3,000,000	\$0	\$0	\$0	\$1,000,000	\$0	\$4,000,000

NO

US-60 From MP 19.236 To 19.444 Henderson

On NHS Description:

BRIDGE PROJECT IN HENDERSON COUNTY

ON (051B00015N) US-60 AT GREEN RIVER

Type of Work: AM-BRIDGE (P) 051B00162N Bridge ID:

Item#: 2-10084.00 Parent#: 2-10084.00 Length

Plan Year: 2022 Parent Year: 2022 0.21

FUND	РΗ	2024	2025	2026	2027	2028	2029	2030	Phase Total
BRX	D	\$0	\$0	\$809,000	\$0	\$0	\$0	\$0	\$809,000
BRX	С	\$0	\$0	\$8,090,000	\$0	\$0	\$0	\$0	\$8,090,000
FY TOT	AL:	\$0	\$0	\$8,899,000	\$0	\$0	\$0	\$0	\$8,899,000

KY-145 Henderson From MP 5.564 To 5.574 On NHS Description: BRIDGE PROJECT IN HENDERSON COUNTY

NO

ON (051B00119N) KY-145 AT BEAVER DAM

CREEK

Type of Work: AM-BRIDGE (P) Bridge ID: 051B00119N

Item#: 2-10091.00 Parent#: 2-10091.00 Length

Plan Year: 2022 Parent Year: 2022 0.01

FUND	РН	2024	2025	2026	2027	2028	2029	2030	Phase Total
FBP	D	\$0	\$0	\$0	\$0	\$0	\$0	\$39,000	\$39,000
FBP2	С	\$0	\$0	\$0	\$0	\$0	\$0	\$1,111,357	\$1,111,357
FY TOT	AL:	\$0	\$0	\$0	\$0	\$0	\$0	\$1,150,357	\$1,150,357

Henderson KY-812 From MP 7.652 To 7.670 BRIDGE PROJECT IN HENDERSON COUNTY On NHS Description:

NO

ON (051B00128N) KY-812 AT NORTH FORK

CANOE CREEK

Type of Work: AM-BRIDGE (P)

Length Item#: 2-10092.00 Parent#: 2-10092.00 Bridge ID: 051B00128N

Plan Year: 2022 Parent Year: 2022 0.02

FUND	РН	2024	2025	2026	2027	2028	2029	2030	Phase Total
FBP2	D	\$170,000	\$0	\$0	\$0	\$0	\$0	\$0	\$170,000
FBP2	С	\$1,700,000	\$0	\$0	\$0	\$0	\$0	\$0	\$1,700,000
FY TOT	AL:	\$1,870,000	\$0	\$0	\$0	\$0	\$0	\$0	\$1,870,000

Henderson KY-2084 From MP 1.721 To 1.737 On NHS Description: ADDRESS DEFICIENCIES OF BRIDGE ON KY 2084 OVER BR CANOE CRK (051B00052N) NO

Type of Work: AM-BRIDGE (P) Item#: 2-10148.00 Parent#: 2-10148.00 Length Bridge ID: 051B00052N

Plan Year: 2024 Parent Year: 2024 0.02

FUND	РΗ	2024	2025	2026	2027	2028	2029	2030	Phase Total
BRX	D	\$0	\$0	\$0	\$0	\$0	\$0	\$223,702	\$223,702
FY TOT	AL:	\$0	\$0	\$0	\$0	\$0	\$0	\$223,702	\$223,702

YFS

Henderson I -69 From MP 137.141 To 142.330

On NHS Description:

ADDRESS CONDITION OF I-069 FROM

MILEPOINT 137.141 TO MILEPOINT 142.334

Type of Work: AM-PAVEMENT (INT)(P)

Item#: Plan Year: 2-22093.00 Parent#:

2-22093.00 2022 Parent Year: 2022

Length

5.19

Bridge ID:

FUND	РН	2024	2025	2026	2027	2028	2029	2030	Phase Total
NHPM	D	\$0	\$0	\$0	\$0	\$0	\$0	\$2,950,000	\$2,950,000
NHPM	С	\$0	\$0	\$0	\$0	\$0	\$0	\$26,550,000	\$26,550,000
FY TOT	AL:	\$0	\$0	\$0	\$0	\$0	\$0	\$29,500,000	\$29,500,000

YES

Henderson AU-9005

From MP 0.000 To 8.880

On NHS Description:

ADDRESS CONDITION OF AUDUBON PARKWAY FROM MILEPOINT 0 TO

MILEPOINT 8.88

Type of Work: AM-PAVEMENT (PKY)(P)

Item#: Plan Year: 2-22193.00 Parent#: 2022 Parent Year: 2-22193.00 2022

Length

8.88

Bridge ID:

FUND	РН	2024	2025	2026	2027	2028	2029	2030	Phase Total
NHPM	D	\$0	\$0	\$0	\$0	\$0	\$0	\$1,644,228	\$1,644,228
NHPM	С	\$0	\$0	\$0	\$0	\$0	\$0	\$14,798,052	\$14,798,052
FY TOT	AL:	\$0	\$0	\$0	\$0	\$0	\$0	\$16,442,280	\$16,442,280

YES

AU-9005 Henderson

From MP 8.880 To 15.883

On NHS Description:

ADDRESS CONDITION OF AUDUBON

PARKWAY FROM MILEPOINT 8.88 TO

MILEPOINT 15.883

Type of Work: AM-PAVEMENT (PKY)(P)

Item#: Plan Year: 2-22194.00 Parent#:

2022 Parent Year:

2-22194.00 2022

Length

Bridge ID:

7.00 2024 2025 2027 2028 2029 2030 FUND PH 2026 **Phase Total** NHPM \$0 \$0 \$0 \$0 \$0 \$0 \$1,296,681 \$1,296,681 D NHPM C \$0 \$0 \$0 \$0 \$0 \$0 \$11,670,129 \$11,670,129 **FY TOTAL:** \$0 \$0 \$0 \$0 \$0 \$12,966,810 \$12,966,810 \$0

KY-425 Henderson

From MP 0.000 To 4.747

On NHS Description:

ADDRESS CONDITION OF KY-425 FROM

MILEPOINT 0 TO MILEPOINT 4.75

Type of Work: AM-PAVEMENT (PRI)(P)

Bridge ID:

Item#: Plan Year: 2-22333.00 Parent#: 2022 Parent Year:

2-22333.00

2022 4.75

Length

YES

FUND	РН	2024	2025	2026	2027	2028	2029	2030	Phase Total
STP5	D	\$0	\$0	\$0	\$300,000	\$0	\$0	\$0	\$300,000
STP5	С	\$0	\$0	\$0	\$5,700,000	\$0	\$0	\$0	\$5,700,000
FY TOT	AL:	\$0	\$0	\$0	\$6,000,000	\$0	\$0	\$0	\$6,000,000

NO

Henry **KY-202**

FUND PH

FY TOTAL:

D

BRZ

From MP 5.048 To 5.056

\$0

\$0

On NHS Description:

ADDRESS DEFICIENCIES OF BRIDGE ON KY

\$0

\$118,008

202 OVER FLAG RUN (052B00011N)

Type of Work: AM-BRIDGE (P)

\$118,008

Item#: 5-10109.00 Parent#:

2024

2025

Length

\$0

\$0

Bridge ID:

\$0

052B00011N

5-10109.00 Plan Year: 2024 Parent Year:

\$0

\$0

2024 0.01 2026

2027	2028	2029	2030	Phase Total	
\$0	\$118,008	\$0	\$0	\$118,008	

\$0

YES

Henry I -71 From MP 24.727 To 29.112

On NHS Description:

ADDRESS CONDITION OF I-071 FROM

MILEPOINT 24.727 TO MILEPOINT 29.112

(28.1 CARDINAL)

Type of Work: AM-PAVEMENT (INT)(P)

Item#: Plan Year: 5-20068.00 Parent#: 2024 Parent Year: 5-20068.00 Length 2024 4.39

Bridge ID:

FUND	РΗ	2024	2025	2026	2027	2028	2029	2030	Phase Total
NHPM	D	\$0	\$0	\$0	\$0	\$0	\$499,153	\$0	\$499,153
NHPM	С	\$0	\$0	\$0	\$0	\$0	\$4,492,380	\$0	\$4,492,380
FY TOT	AL:	\$0	\$0	\$0	\$0	\$0	\$4,991,533	\$0	\$4,991,533

Hickman US-51 From MP 11.912 To 11.922

\$0

\$0

\$0

On NHS Description:

Type of Work:

BRIDGE PROJECT IN HICKMAN COUNTY ON (053B00002N) US-51 AT BRUSH CREEK

NO

AM-BRIDGE (P)

Item#:

FBP

FBP

FY TOTAL:

1-10144.00 Parent#:

\$200,000

\$2,000,000

\$2,200,000

2024

1-10144.00 Length 053B00002N

Plan Year:

Bridge ID:

FUND PH

2022 Parent Year:

2022

2026

0.01

\$0

\$0

\$0

2027 2028 2029 2030 **Phase Total** \$0 \$0 \$0 \$0 \$200,000 \$0 \$0 \$0 \$0 \$2,000,000

Hickman KY-307

D

С

From MP 5.368 To 5.390

2025

On NHS Description:

\$0

BRIDGE PROJECT IN HICKMAN COUNTY ON

\$0

\$2,200,000

(053B00017N) KY-307 AT NORTH FORK

\$0

BAYOU DE CHIE

Type of Work: AM-BRIDGE (P)

\$0

Item#:

1-10145.00 Parent#:

1-10145.00

Length

Bridge ID:

Plan Year:

2022 Parent Year:

0.02

053B00017N

2022

FUND	РН	2024	2025	2026	2027	2028	2029	2030	Phase Total
BRX	D	\$0	\$0	\$0	\$0	\$0	\$0	\$201,597	\$201,597
FY TOT	ΓAL:	\$0	\$0	\$0	\$0	\$0	\$0	\$201,597	\$201,597

NO

NO

US-51 Hickman

From MP 2.394 To 2.404

On NHS Description:

BRIDGE PROJECT IN HICKMAN COUNTY ON

(053B00029N) US-51 AT CANE CREEK

1-10146.00 Length Type of Work: AM-BRIDGE (P)

Item# Plan Year: 1-10146.00 Parent#: 2022 Parent Year:

2022 0.01 Bridge ID:

053B00029N

2024 2025 2027 2028 2029 2030 2026 FUND PH **Phase Total FBP** D \$230,000 \$0 \$0 \$0 \$0 \$0 \$0 \$230,000 С \$0 **FBP** \$2,300,000 \$0 \$0 \$0 \$0 \$0 \$2,300,000 \$0 \$0 \$0 \$2,530,000 **FY TOTAL:** \$2,530,000 \$0 \$0 \$0

Hickman

KY-58

From MP 4.890 To 4.950

On NHS Description:

BRIDGE PROJECT IN HICKMAN COUNTY ON

(053B00042N) KY-58 AT OBION CREEK

Type of Work:

AM-BRIDGE (P)

Item#:

1-10147.00 Parent#:

1-10147.00 Length

NO

053B00042N

Bridge ID:

Plan Year: 2022 Parent Year: 2022 0.06

FUND	РН	2024	2025	2026	2027	2028	2029	2030	Phase Total
BRX	D	\$0	\$0	\$0	\$0	\$0	\$532,584	\$0	\$532,584
BRX	С	\$0	\$0	\$0	\$0	\$0	\$3,550,560	\$0	\$3,550,560
FY TOT	AL:	\$0	\$0	\$0	\$0	\$0	\$4,083,144	\$0	\$4,083,144

NO

From MP 0.689 To 0.695

On NHS Description: BRIDGE PROJECT IN HICKMAN COUNTY ON (053B00078N) KY-1475 AT HURRICANE

BRANCH

Type of Work: AM-BRIDGE (P) Bridge ID: 053B00078N

Item#: 1-10149.00 Parent#: 1-10149.00 Length

Plan Year: 2022 Parent Year: 2022 0.01

KY-1475

Hickman

FUND	РН	2024	2025	2026	2027	2028	2029	2030	Phase Total
BRX	D	\$0	\$0	\$0	\$0	\$0	\$85,536	\$0	\$85,536
FY TOT	AL:	\$0	\$0	\$0	\$0	\$0	\$85,536	\$0	\$85,536

Hickman KY-3061 From MP 2.281 To 2.287 BRIDGE PROJECT IN HICKMAN COUNTY ON On NHS Description:

(053B00093N) KY-3061 AT BR OF BRUSH NO

CREEK (EAST)

Type of Work: AM-BRIDGE (P) Item#: 1-10150.00 Parent#: 1-10150.00 Length Bridge ID: 053B00093N

Plan Year: 2022 Parent Year: 2022 0.01

FUND	РН	2024	2025	2026	2027	2028	2029	2030	Phase Total
BRX	D	\$0	\$0	\$0	\$103,224	\$0	\$0	\$0	\$103,224
BRX	С	\$0	\$0	\$0	\$688,160	\$0	\$0	\$0	\$688,160
FY TOT	AL:	\$0	\$0	\$0	\$791,384	\$0	\$0	\$0	\$791,384

JC-9003 On NHS Description: Hickman From MP 3.434 To 8.352 ADDRESS CONDITION OF JULIAN M. CARROLL PURCHASE PARKWAY FROM YES

MILEPOINT 3.434 TO MILEPOINT 8.352

Type of Work: AM-PAVEMENT (PKY)(P)

Item#: 1-22187.00 Parent#: 1-22187.00 Length Bridge ID:

Plan Year: 2022 Parent Year: 4.92 2022

FUND	РН	2024	2025	2026	2027	2028	2029	2030	Phase Total
NHPM	D	\$0	\$170,000	\$0	\$0	\$0	\$0	\$0	\$170,000
NHPM	С	\$0	\$1,530,000	\$0	\$0	\$0	\$0	\$0	\$1,530,000
FY TOT	AL:	\$0	\$1,700,000	\$0	\$0	\$0	\$0	\$0	\$1,700,000

Hopkins KY-138 BRIDGE PROJECT IN HOPKINS COUNTY ON From MP 8.457 To 8.493 On NHS Description:

(054B00009N) KY-138 AT POND RIVER McLean **KY-138** From MP 0.000 To 0.028 NO

Type of Work: AM-BRIDGE (P) Item#: 2-10024.00 Parent#: Bridge ID: 054B00009N 2-10024.00 Length

Plan Year: 2018 Parent Year: 2018 0.06 Bridge ID:

FUND	РΗ	2024	2025	2026	2027	2028	2029	2030	Phase Total
FBP2	D	\$770,000	\$0	\$0	\$0	\$0	\$0	\$0	\$770,000
FBP2	С	\$7,700,000	\$0	\$0	\$0	\$0	\$0	\$0	\$7,700,000
FY TOT	AL:	\$8,470,000	\$0	\$0	\$0	\$0	\$0	\$0	\$8,470,000

Hopkins I -69 From MP 0.513 To 0.571 On NHS Description: BRIDGE PROJECT IN HOPKINS COUNTY ON (054B00016N) EDWARD T BREATHITT AT YES

PENNYRILE PARKWAY

Type of Work: AM-BRIDGE (P)

Item#: 2-10093.00 Parent#: 2-10093.00 Length Bridge ID:

Plan Year: 2022 Parent Year: 0.06 2022

FUND	PH	2024	2025	2026	2027	2028	2029	2030	Phase Total
FBP	D	\$0	\$0	\$0	\$0	\$0	\$0	\$499,590	\$499,590
FY TOT	AL:	\$0	\$0	\$0	\$0	\$0	\$0	\$499,590	\$499,590

Hopkins KY-109 From MP 14.735 To 14.803 On NHS Description: BRIDGE PROJECT IN HOPKINS COUNTY ON

(054B00076N) KY-109 AT CLEAR CREEK NO

Type of Work: AM-BRIDGE (P) Item#: 2-10098.00 Parent#: 2-10098.00 Length Bridge ID: 054B00076N

Plan Year: 2022 Parent Year: 2022 0.07

2024 2025 2026 2027 2028 2029 2030 FUND PH **Phase Total** \$0 \$0 \$0 \$0 \$0 \$0 \$845,562 BRX D \$845,562 FY TOTAL: \$0 \$0 \$0 \$0 \$0 \$0 \$845,562 \$845,562

BRIDGE PROJECT IN HOPKINS COUNTY ON From MP 11.770 To 11.798 **Hopkins** KY-70 On NHS Description:

(054B00089N) KY-70 AT RICHLAND CREEK NO

Type of Work: AM-BRIDGE (P) Item#: 2-10099.00 Parent#: 2-10099.00 Length Bridge ID: 054B00089N

Plan Year: 2022 Parent Year: 2022 0.03

FUND	РН	2024	2025	2026	2027	2028	2029	2030	Phase Total
FBP	D	\$200,000	\$0	\$0	\$0	\$0	\$0	\$0	\$200,000
FBP	С	\$2,000,000	\$0	\$0	\$0	\$0	\$0	\$0	\$2,000,000
FY TOT	AL:	\$2,200,000	\$0	\$0	\$0	\$0	\$0	\$0	\$2,200,000

Hopkins KY-1033 From MP 3.527 To 3.531 On NHS Description: BRIDGE PROJECT IN HOPKINS COUNTY ON

(054B00118N) KY-1033 AT BR OF OTTER NO **CREEK**

Type of Work: AM-BRIDGE (P)

Item#: 2-10100.00 Parent#: 2-10100.00 Bridge ID: 054B00118N Length

Plan Year: 2022 Parent Year: 2022 0.00

FUND	PH	2024	2025	2026	2027	2028	2029	2030	Phase Total
FBP	D	\$82,764	\$0	\$0	\$0	\$0	\$0	\$0	\$82,764
FBP	С	\$551,760	\$0	\$0	\$0	\$0	\$0	\$0	\$551,760
FY TOT	AL:	\$634,524	\$0	\$0	\$0	\$0	\$0	\$0	\$634,524

Hopkins KY-1033 From MP 1.470 To 1.490 On NHS Description: BRIDGE PROJECT IN HOPKINS COUNTY ON

(054B00119N) KY-1033 AT OTTER CREEK NO

Type of Work: AM-BRIDGE (P)

054B00119N Item#: 2-10101.00 Parent#: 2-10101.00 Length Bridge ID:

0.02 Plan Year: 2022 Parent Year: 2022

FUND	PH	2024	2025	2026	2027	2028	2029	2030	Phase Total
FBP	D	\$208,937	\$0	\$0	\$0	\$0	\$0	\$0	\$208,937
FBP	С	\$1,392,912	\$0	\$0	\$0	\$0	\$0	\$0	\$1,392,912
FY TOT	AL:	\$1,601,849	\$0	\$0	\$0	\$0	\$0	\$0	\$1,601,849

I -69 **Hopkins** From MP 113.810 To 118.150 ADDRESS CONDITION OF I-069 FROM On NHS Description: MILEPOINT 113.81 (114.246 CARDINAL) TO YES

MILEPOINT 118.15

Type of Work: AM-PAVEMENT (INT)(P)

2-20029.00 Parent#: 2-20029.00 Bridge ID: Item#: Length

2018 Parent Year: 2018 4.34 Plan Year:

FUND	РΗ	2024	2025	2026	2027	2028	2029	2030	Phase Total
NHPM	D	\$1,045,000	\$0	\$0	\$0	\$0	\$0	\$0	\$1,045,000
NHPM	С	\$9,405,000	\$0	\$0	\$0	\$0	\$0	\$0	\$9,405,000
FY TOT	AL:	\$10,450,000	\$0	\$0	\$0	\$0	\$0	\$0	\$10,450,000

Hopkins I -69 From MP 124.946 To 126.839 Webster I -69 From MP 126.839 To 133.677 On NHS Description: YFS

ADDRESS CONDITION OF I-069 FROM

MILEPOINT 124.946 TO MILEPOINT 133.959

Type of Work:

Item#: Plan Year: 2-20031.00 Parent#: 2018 Parent Year:

2-20031.00 2018

Length 8.73

Bridge ID:

FUND	РН	2024	2025	2026	2027	2028	2029	2030	Phase Total
NHPM	D	\$0	\$0	\$0	\$0	\$2,300,000	\$0	\$0	\$2,300,000
NHPM	С	\$0	\$0	\$0	\$0	\$23,000,000	\$0	\$0	\$23,000,000
FY TOT	AL:	\$0	\$0	\$0	\$0	\$25,300,000	\$0	\$0	\$25,300,000

Hopkins I -69 From MP 89.848 To 93.724

On NHS Description:

ADDRESS CONDITION OF I-069 FROM MILEPOINT 89.848 TO MILEPOINT 93.724

YES Type of Work:

AM-PAVEMENT (INT)(P)

AM-PAVEMENT (INT)(P)

Item#: Plan Year: 2-22083.00 Parent#: 2022 Parent Year: 2-22083.00 Length 2022 3.88

Bridge ID:

FUND	РΗ	2024	2025	2026	2027	2028	2029	2030	Phase Total
NHPM	D	\$0	\$0	\$0	\$0	\$518,527	\$0	\$0	\$518,527
NHPM	С	\$0	\$0	\$0	\$0	\$4,666,747	\$0	\$0	\$4,666,747
FY TOT	AL:	\$0	\$0	\$0	\$0	\$5,185,274	\$0	\$0	\$5,185,274

Hopkins I -69 From MP 108.994 To 114.240

On NHS Description:

ADDRESS CONDITION OF I-069 FROM

YES

MILEPOINT 108.994 TO MILEPOINT 114.246

(113.81 NON-CARDINAL)

Type of Work:

AM-PAVEMENT (INT)(P)

Item#: Plan Year:

2-22087.00 Parent#: 2022 Parent Year: 2-22087.00 2022 5.25

Length

Bridge ID:

FUND	РН	2024	2025	2026	2027	2028	2029	2030	Phase Total
NHPM	D	\$0	\$0	\$1,156,743	\$0	\$0	\$0	\$0	\$1,156,743
NHPM	С	\$0	\$0	\$10,410,687	\$0	\$0	\$0	\$0	\$10,410,687
FY TOT	AL:	\$0	\$0	\$11,567,430	\$0	\$0	\$0	\$0	\$11,567,430

YES

Hopkins

WK-9001

From MP 38.326 To 42.807

On NHS Description:

ADDRESS CONDITION OF WENDELL H. FORD WESTERN KY PARKWAY FROM MILEPOINT

38.326 TO MILEPOINT 42.807

Type of Work:

AM-PAVEMENT (PKY)(P)

Item#: Plan Year: 2-22160.00 Parent#:

2022 Parent Year:

2-22160.00 2022

Length 4.48

Bridge ID:

FUND	РН	2024	2025	2026	2027	2028	2029	2030	Phase Total
NHPM	D	\$0	\$160,000	\$0	\$0	\$0	\$0	\$0	\$160,000
NHPM	С	\$0	\$1,440,000	\$0	\$0	\$0	\$0	\$0	\$1,440,000
FY TOT	AL:	\$0	\$1,600,000	\$0	\$0	\$0	\$0	\$0	\$1,600,000

YES

Hopkins

EB-9004

From MP 29.900 To 32.861

On NHS Description:

ADDRESS CONDITION OF EDWARD T. BREATHITT PENNYRILE PARKWAY FROM MILEPOINT 29.9 TO MILEPOINT 32.861

Type of Work:

Bridge ID:

AM-PAVEMENT (PKY)(P)

Item#: 2-22192.00 Parent#: Plan Year: 2022

2022 Parent Year:

2-22192.00 Length

2.96

FUND	РΗ	2024	2025	2026	2027	2028	2029	2030	Phase Total
NHPM	D	\$0	\$0	\$0	\$1,001,115	\$0	\$0	\$0	\$1,001,115
NHPM	С	\$0	\$0	\$0	\$9,010,035	\$0	\$0	\$0	\$9,010,035
FY TOT	AL:	\$0	\$0	\$0	\$10,011,150	\$0	\$0	\$0	\$10,011,150

Hopkins US-62 From MP 15.400 To 15.800

ADDRESS CONDITION OF US-62 FROM On NHS Description: NO

MILEPOINT 15.4 TO MILEPOINT 15.8

Type of Work: AM-PAVEMENT (PRI)(P)

Length Item#: 2-22337.00 Parent#: 2-22337.00 Bridge ID:

Plan Year: 2022 Parent Year: 2022 0.40

FUND	РΗ	2024	2025	2026	2027	2028	2029	2030	Phase Total
STP3	D	\$0	\$0	\$0	\$0	\$37,500	\$0	\$0	\$37,500
STP3	С	\$0	\$0	\$0	\$0	\$712,500	\$0	\$0	\$712,500
FY TOT	AL:	\$0	\$0	\$0	\$0	\$750,000	\$0	\$0	\$750,000

Jackson KY-89 From MP 17.780 To 17.970 On NHS Description: INSTALL GUARDRAIL ON KY-89 IN JACKSON

> COUNTY NO

SAF-GUARDRAIL(P) Type of Work:

Item#: 11-4404.00 Parent#: 11-4404.00 Length Bridge ID:

Plan Year: 2020 Parent Year: 2020 0.19

FUND	PH	2024	2025	2026	2027	2028	2029	2030	Phase Total
GR	С	\$0	\$0	\$40,000	\$0	\$0	\$0	\$0	\$40,000
FY TO	TAL:	\$0	\$0	\$40,000	\$0	\$0	\$0	\$0	\$40,000

Jackson CR-1340 From MP 0.000 To 0.010 On NHS Description: REPLACE BRIDGE (063C00044N) ON MT ZION CHURCH ROAD (CR 1414). (16CCN) Laurel NO CR-1414 From MP 0.400 To 0.416

(2020CCR)

Type of Work: BRIDGE REPLACEMENT(P) Item#: 11-8953.00 Parent#: 11-8953.00 Length Bridge ID: 063C00044N

2016 Parent Year: 2016 0.03 Bridge ID: Plan Year:

2024 2025 2030 2026 2027 2028 2029 FUND PH **Phase Total** \$100,000 FBP2 R \$0 \$0 \$100,000 \$0 \$0 \$0 \$0 \$0 \$0 \$0 \$0 \$0 FBP2 U \$100,000 \$0 \$100,000 С FBP2 \$0 \$0 \$1,300,000 \$0 \$0 \$0 \$0 \$1,300,000 **FY TOTAL:** \$0 \$0 \$1,500,000 \$0 \$0 \$0 \$0 \$1,500,000

KY-89 BRIDGE PROJECT IN JACKSON COUNTY ON Jackson From MP 0.000 To 0.010 On NHS Description:

(055B00028N) KY-89 AT HORSE LICK CREEK Rockcastle **KY-89** From MP 3.194 To 3.222 NO

AM-BRIDGE (P) Type of Work: Item#: 11-10041.00 Parent#: 11-10041.00 Length Bridge ID: 055B00028N

Plan Year: 2018 Parent Year: 2018 0.04 Bridge ID:

2030 FUND PH 2024 2025 2026 2027 2028 2029 **Phase Total** BRX D \$0 \$0 \$0 \$0 \$0 \$100,000 \$0 \$100,000 **FY TOTAL:** \$0 \$0 \$0 \$0 \$0 \$100,000 \$0 \$100,000

BRIDGE PROJECT IN JACKSON COUNTY ON US-421 From MP 14.368 To 14.378 **Jackson** On NHS Description:

(055B00001N) US-421 AT INDIAN CREEK NO

Type of Work: AM-BRIDGE (P)

Item#: 11-10198.00 Parent#: 11-10198.00 Length Bridge ID: 055B00001N Plan Year: 2022 Parent Year: 2022 0.01

FUND	PH	2024	2025	2026	2027	2028	2029	2030	Phase Total
FBP	D	\$70,902	\$0	\$0	\$0	\$0	\$0	\$0	\$70,902
FBP	С	\$472,680	\$0	\$0	\$0	\$0	\$0	\$0	\$472,680
FY TOT	AL:	\$543,582	\$0	\$0	\$0	\$0	\$0	\$0	\$543,582

KENTUCKY TRANSPORTATION CABINET SIX YEAR HIGHWAY PLAN

FY - 2024 THRU FY - 2030 I -64 **Jefferson** From MP 0.024 To 0.324

On NHS Description: BRIDGE PROJECT IN JEFFERSON COUNTY ON (056B00279N) I-64 SHERMAN MINTON YES

BRIDGE OVER OHIO RIVER. (JOINT PROJECT

WITH INDIANA)

Type of Work: AM-BRIDGE (P)

5-64.00 Parent#: 5-64.00 Bridge ID: 056B00279N, 056B00281N Item#: Length

Plan Year: 2000 Parent Year: 2000 0.30

FUND	РН	2024	2025	2026	2027	2028	2029	2030	Phase Total
BRO	С	\$16,000,000	\$0	\$0	\$0	\$0	\$0	\$0	\$16,000,000
FY TOT	AL:	\$16,000,000	\$0	\$0	\$0	\$0	\$0	\$0	\$16,000,000

Jefferson 1-265 From MP 10.250 To 34.727 On NHS Description: CLEAN AND PAINT ALL (86) STEEL BRIDGES

AND STEEL BEARINGS ON THE GENE Jefferson YES KY-841 From MP 34.727 To 38.881 SNYDER FREEWAY(10CCR)(SD) Jefferson KY-841 From MP 0.000 To 10.250

Type of Work: AM-BRG PAINTING(P)

Item#: 5-136.00 Parent#: 5-136.00 Length Bridge ID: 056B00086N, 056B00087L, 056B00087R, 056B00088N, 056B00089L, 056B00089R, Plan Year: 1998 Parent Year: 38.88 1998 056B00090R, 056B00091L, 056B00091R,

FUND PH 2024 2025 2026 2027 2028 056B002029, 056B0009720366B00287Phase Total \$056B00287R, 056B00288L, 056B00288R, 056B00289L, 056B00289R, 056B00322L, С \$6,000,000 \$0 \$0 \$0 \$6,000,000 BRO \$0 \$0 \$0 **FY TOTAL:** \$6,000,000 **\$0**56B00322R, 05**\$B**00324L, 056B0**\$0**\$24R, \$6,000,000

056B00325L, 056B00325R, 056B00326N

056B00327N, 056B00329N, 056B00334L, 056B00334R, 056B00335N, 056B00336L, 056B00336R, 056B00337L, 056B00337R, 056B00339N, 056B00368L, 056B00368R, 056B00369N, 056B00370N, 056B00371N, 056B00372L, 056B00372R, 056B00373N, 056B00374N, 056B00375L, 056B00375R, 056B00376N, 056B00377N, 056B00378L, 056B00378R, 056B00379N, 056B00380L, 056B00380R, 056B00549N, 056B00550N,

056B00551N

Bridge ID: 056B00543N, 056T00941L, 056T00941R,

056T00942N, 056T00943N

Bridge ID:

CS-1017-G From MP 1.293 To 1.333 ADDRESS DEFICIENCIES OF BRIDGE ON E Jefferson On NHS Description:

NO

KENTUCKY ST (CS 1017G) OVER SOUTH FORK BEARGRASS CREEK 0.01 MILE E OF SCHILLER AVE (CS 1138G) 056C00083N

(2020CCR)

Type of Work: AM-BRIDGE (P)

Item#: 5-1070.00 Parent#: 5-1070.00 Length Bridge ID: 056C00083N

2012 Parent Year: Plan Year: 2012 0.04

FUND	РН	2024	2025	2026	2027	2028	2029	2030	Phase Total
FBP2	D	\$0	\$360,000	\$0	\$0	\$0	\$0	\$0	\$360,000
FBP2	С	\$0	\$3,600,000	\$0	\$0	\$0	\$0	\$0	\$3,600,000
FY TOT	AL:	\$0	\$3,960,000	\$0	\$0	\$0	\$0	\$0	\$3,960,000

CR-1001-B From MP 3.800 To 3.870 Jefferson On NHS Description: BRIDGE PROJECT IN JEFFERSON COUNTY

ON (056C00130N) RIVER RD AT GOOSE NO

CREEK

Type of Work: AM-BRIDGE (P) 5-1079.00 Parent#: Bridge ID: 056C00130N Item#: 5-1079.00 Length

Plan Year: 2014 Parent Year: 2014 0.07

FUND	РН	2024	2025	2026	2027	2028	2029	2030	Phase Total
BRZ	D	\$0	\$0	\$0	\$0	\$0	\$380,000	\$0	\$380,000
BRZ	С	\$0	\$0	\$0	\$0	\$0	\$3,800,000	\$0	\$3,800,000
FY TOT	AL:	\$0	\$0	\$0	\$0	\$0	\$4,180,000	\$0	\$4,180,000

KENTUCKY TRANSPORTATION CABINET SIX YEAR HIGHWAY PLAN

FY - 2024 THRU FY - 2030

NO

CR-1004-J **Jefferson** From MP 0.488 To 0.498 On NHS Description:

BRIDGE PROJECT IN JEFFERSON COUNTY

ON (056C00091N) CLARK STATION RD AT S

LONG RUN

Type of Work: AM-BRIDGE (P)

Item#: 5-10007.00 Parent#:

5-10007.00 Length

2018

0.01

Bridge ID: 056C00091N

Plan Year: 2018 Parent Year: 2018 0.01

FUND	РН	2024	2025	2026	2027	2028	2029	2030	Phase Total
BRZ	D	\$94,500	\$0	\$0	\$0	\$0	\$0	\$0	\$94,500
BRZ	С	\$945,000	\$0	\$0	\$0	\$0	\$0	\$0	\$945,000
FY TOT	AL:	\$1,039,500	\$0	\$0	\$0	\$0	\$0	\$0	\$1,039,500

NO

Jefferson CS-1079-C

From MP 0.030 To 0.038

On NHS Description:

ADDRESS DEFICIENCIES OF OLD WESTPORT RD BRIDGE OVER GOOSE

CREEK. (056C00113N) (2020CCR)

Type of Work: AM-BRIDGE (P)

5-10008.00 Parent#: 5-10008.00 Length Plan Year:

2018 Parent Year:

Bridge ID:

056C00113N

FUND	РН	2024	2025	2026	2027	2028	2029	2030	Phase Total
BRX	D	\$0	\$0	\$121,716	\$0	\$0	\$0	\$0	\$121,716
BRX	С	\$0	\$0	\$811,440	\$0	\$0	\$0	\$0	\$811,440
FY TOT	AL:	\$0	\$0	\$933,156	\$0	\$0	\$0	\$0	\$933,156

YES

Jefferson I -64

Item#:

From MP 3.320 To 5.180

On NHS Description:

BRIDGE PROJECT IN JEFFERSON COUNTY ON (056B00142N) I-64 AT KY 3077 (RIVER

RD). (BRIDGE PAINTING OF 23 I-64 RIVERSIDE EXPRESSWAY BRIDGES)

Type of Work: AM-BRIDGE (P)

Item#: 5-10016.00 Parent#: 5-10016.00 Plan Year: 2018 Parent Year:

Length 2018 1.86

Bridge ID:

056B00136N, 056B00142N, 056B00285N, 056B00292N, 056B00293N, 056B00298N,

FUND	РН	2024	2025	2026	2027	2028 05	6B00 2029 056T	00300N, 056B003 00910 ⊉036 6T009	11 R hase Total
BRX	С	\$0	\$0	\$8,500,000	\$0	\$85	6T00912N, 056T	00921N, 056T009	^{22N} \$8,500,000
FY TOT	AL:	\$0	\$0	\$8,500,000	\$0	\$0	\$0	\$0	\$8,500,000

NO

CS-1004-J Jefferson

From MP 0.006 To 0.014

On NHS Description:

ADDRESS DEFICIENCIES OF OLD CLARK STATION BRIDGE OVER BRUSH RUN.

(056C00167N) (2020CCR)

Type of Work: AM-BRIDGE (P)

Item#:

5-10022.00 Parent#:

5-10022.00 Length

2018 Parent Year:

Bridge ID: 056C00167N

Plan Year:

2018 0.01

FUND	РΗ	2024	2025	2026	2027	2028	2029	2030	Phase Total
FBP2	С	\$0	\$0	\$357,000	\$0	\$0	\$0	\$0	\$357,000
FY TOTA	AL:	\$0	\$0	\$357,000	\$0	\$0	\$0	\$0	\$357,000

YES

Jefferson I -64 From MP 17.710 To 17.740

On NHS Description:

BRIDGE PROJECT IN JEFFERSON COUNTY ON (056B00039L) I-64 WB AT TUCKER

STATION RD

Type of Work: AM-BRIDGE (P)

Item#:

5-10057.00 Parent#:

5-10057.00 Length

Bridge ID:

Plan Year: 2022 Parent Year: 2022 0.03

FUND	РН	2024	2025	2026	2027	2028	2029	2030	Phase Total
BRO	D	\$0	\$0	\$831,736	\$0	\$0	\$0	\$0	\$831,736
BRO	С	\$0	\$0	\$5,544,905	\$0	\$0	\$0	\$0	\$5,544,905
FY TOT	AL:	\$0	\$0	\$6,376,641	\$0	\$0	\$0	\$0	\$6,376,641

From MP 11.611 To 11.633

On NHS Description: YES

BRIDGE PROJECT IN JEFFERSON COUNTY

ON (056B00052L) I-64 WB AT MID FK

BEARGRASS CREEK

Type of Work: AM-BRIDGE (P)

Item#:

Jefferson

5-10058.00 Parent#:

I -64

5-10058.00 Length Bridge ID:

Plan Year: 2022 Parent Year: 2022 0.02

FUND	РН	2024	2025	2026	2027	2028	2029	2030	Phase Total
FBP	D	\$0	\$340,000	\$0	\$0	\$0	\$0	\$0	\$340,000
FBP	С	\$0	\$3,400,000	\$0	\$0	\$0	\$0	\$0	\$3,400,000
FY TOT	AL:	\$0	\$3,740,000	\$0	\$0	\$0	\$0	\$0	\$3,740,000

YES

Jefferson I -64 From MP 11.769 To 11.791

On NHS Description:

BRIDGE PROJECT IN JEFFERSON COUNTY

ON (056B00052R) I-64 EB AT MID FK

BEARGRASS CREEK

Type of Work: AM-BRIDGE (P)

Item#: Plan Year: 5-10059.00 Parent#: 2022 Parent Year: 5-10059.00 Length 2022 0.02

Bridge ID:

FUND	РН	2024	2025	2026	2027	2028	2029	2030	Phase Total
FBP	D	\$0	\$340,000	\$0	\$0	\$0	\$0	\$0	\$340,000
FBP	С	\$0	\$3,400,000	\$0	\$0	\$0	\$0	\$0	\$3,400,000
FY TOT	AL:	\$0	\$3,740,000	\$0	\$0	\$0	\$0	\$0	\$3,740,000

YES

\$4,972,000

YES

Jefferson 1-265 From MP 34.052 To 34.098

On NHS Description:

BRIDGE PROJECT IN JEFFERSON COUNTY ON (056B00087R) & (056B00087L) I-265 AT KY

22 (BROWNSBORO RD)

Type of Work: AM-BRIDGE (P)

Item#: 5-10063.00 Parent#:

2025

5-10063.00 Length Bridge ID:

056B00087L, 056B00087R

Plan Year:

BRO

BRO

FUND PH

D

С

\$0

\$0

\$0

2024

2022 Parent Year:

2022 0.05

\$0

\$0

\$0

2026

2027 2028 2029 2030 **Phase Total** \$452,000 \$0 \$0 \$0 \$452,000 \$4,520,000 \$0 \$0 \$0 \$4,520,000

Jefferson

FY TOTAL:

I -65

From MP 133.841 To 133.905

\$0

\$0

\$0

On NHS Description:

BRIDGE PROJECT IN JEFFERSON COUNTY ON (056B00179N) I-65 AT HILL, CSX RR & BURNETT (POTENTIAL CMGC DELIVERY

\$0

\$4,972,000

\$0

PROJECT)

Type of Work: AM-BRIDGE (P)

Item#:

5-10064.00 Parent#:

5-10064.00 Length Bridge ID:

Plan Year:

2022 Parent Year:

2022 0.06 056B00179N

\$0

FUND	РН	2024	2025	2026	2027	2028	2029	2030	Phase Total
FBP	D	\$0	\$2,404,216	\$2,404,216	\$0	\$0	\$0	\$0	\$4,808,432
BRO	С	\$0	\$0	\$24,042,155	\$0	\$0	\$0	\$0	\$24,042,155
FBP	С	\$0	\$0	\$24,042,155	\$0	\$0	\$0	\$0	\$24,042,155
FY TOT	AL:	\$0	\$2,404,216	\$50.488.526	\$0	\$0	\$0	\$0	\$52.892.742

YES

I -65 From MP 132.889 To 132.931 Jefferson

On NHS Description:

BRIDGE PROJECT IN JEFFERSON COUNTY ON (056B00180N) I-65 AT US 60A (EASTERN

PKWY)

Type of Work: AM-BRIDGE (P)

Item#: Plan Year: 5-10065.00 Parent#:

5-10065.00

Length

Bridge ID:

056B00180N

0.04 2022 Parent Year: 2022

FUND	РΗ	2024	2025	2026	2027	2028	2029	2030	Phase Total
BRO	D	\$0	\$0	\$0	\$2,434,000	\$0	\$0	\$0	\$2,434,000
BRO	С	\$0	\$0	\$0	\$0	\$24,340,000	\$0	\$0	\$24,340,000
FY TOT	AL:	\$0	\$0	\$0	\$2,434,000	\$24,340,000	\$0	\$0	\$26,774,000

Jefferson I -65 From MP 134.709 To 134.797

On NHS Description:

BRIDGE PROJECT IN JEFFERSON COUNTY ON (056B00183N) I-65 AT E KENTUCKY & S

YES

BROOK ST (POTENTIAL CMGC DELIVERY

PROJECT)

Type of Work: AM-BRIDGE (P)

Bridge ID: 056B00183N

Item#:

5-10066.00 Parent#:

5-10066.00

Length

Plan Year: 2022 Parent Year: 2022 0.09

FUND	РΗ	2024	2025	2026	2027	2028	2029	2030	Phase Total
BRO	D	\$0	\$3,578,064	\$0	\$0	\$0	\$0	\$0	\$3,578,064
FBP	D	\$0	\$3,578,064	\$0	\$0	\$0	\$0	\$0	\$3,578,064
BRO	С	\$0	\$35,780,634	\$0	\$0	\$0	\$0	\$0	\$35,780,634
FBP	С	\$0	\$0	\$35,780,634	\$0	\$0	\$0	\$0	\$35,780,634
FY TOT	AL:	\$0	\$42,936,762	\$35,780,634	\$0	\$0	\$0	\$0	\$78,717,396

YES

Jefferson

I -65

From MP 134.600 To 134.632

On NHS Description:

BRIDGE PROJECT IN JEFFERSON COUNTY

ON (056B00184N) I-65 AT ST CATHERINE ST

Type of Work: AM-BRIDGE (P)

Item#:

FUND PH

D

С

5-10067.00 Parent#:

\$0

\$0

\$0

5-10067.00 Length Bridge ID:

056B00184N

Plan Year:

BRO

BRO

2022 Parent Year: 2024

2025

\$1,369,000

\$1,369,000

2022 0.03

\$0

2026 2027 2028 2029 2030 **Phase Total** \$0 \$0 \$0 \$0 \$0 \$1,369,000 \$0 \$13,695,000 \$0 \$0 \$0 \$13,695,000

Jefferson

FY TOTAL:

I -65

From MP 135.159 To 135.387

\$0

On NHS Description:

\$13,695,000

YES

BRIDGE PROJECT IN JEFFERSON COUNTY

\$0

\$15,064,000

ON (056B00191N) I-65 AT JACOB,

\$0

BROADWAY, GRAY ST

Type of Work: AM-BRIDGE (P)

\$0

Item#:

5-10068.00 Parent#:

5-10068.00

Length

F

Bridge ID: 056B00191N

	1	2024	2005		
Plan Ye	ar:	2022 P	arent Year:	2022	0.23

FUND	РН	2024	2025	2026	2027	2028	2029	2030	Phase Total
BRO	D	\$0	\$0	\$0	\$10,612,000	\$0	\$0	\$0	\$10,612,000
FBP	С	\$0	\$0	\$0	\$15,000,000	\$26,000,000	\$45,130,000	\$20,000,000	\$106,130,000
FY TOT	AL:	\$0	\$0	\$0	\$25,612,000	\$26,000,000	\$45,130,000	\$20,000,000	\$116,742,000

YFS

I -65 **Jefferson** From MP 135.389 To 135.471

On NHS Description: BRIDGE PROJECT IN JEFFERSON COUNTY

ON (056B00192N) I-65 AT E CHESTNUT ST

Type of Work: AM-BRIDGE (P) Bridge ID: 056B00192N

Item#: 5-10069.00 Parent#: 5-10069.00 Length

Plan Year: 2022 Parent Year: 2022 0.08

FUND	РН	2024	2025	2026	2027	2028	2029	2030	Phase Total
BRO	D	\$0	\$0	\$0	\$0	\$1,788,000	\$0	\$0	\$1,788,000
FBP	D	\$0	\$0	\$0	\$0	\$1,788,000	\$0	\$0	\$1,788,000
BRO	С	\$0	\$0	\$0	\$0	\$17,887,000	\$0	\$0	\$17,887,000
FBP	С	\$0	\$0	\$0	\$0	\$17,887,000	\$0	\$0	\$17,887,000
FY TOT	AL:	\$0	\$0	\$0	\$0	\$39,350,000	\$0	\$0	\$39,350,000

Jefferson I -65 From MP 132.607 To 132.677 On NHS Description: BRIDGE PROJECT IN JEFFERSON COUNTY

ON (056B00205N) I-65 AT NS RAILROAD YES (POTENTIAL CMGC DELIVERY PROJECT)

Type of Work: AM-BRIDGE (P)

5-10070.00 Parent#: 5-10070.00 Bridge ID: 056B00205N Item#: Length

Plan Year: 0.07 2022 Parent Year: 2022 2030 2024 2025 2027 2029 FUND PH 2026 2028 **Phase Total BRO** D \$0 \$0 \$0 \$0 \$0 \$1.204.000 \$0 \$1,204,000 \$0 **FBP** D \$0 \$0 \$0 \$0 \$1,204,000 \$0 \$1,204,000 **BRO** С \$0 \$0 \$0 \$0 \$0 \$18,600,000 \$0 \$18,600,000 **FBP** С \$0 \$18.600.000 \$18,600,000 \$0 \$0 \$0 \$0 \$0 FY TOTAL: \$0 \$0 \$0 \$0 \$0 \$21,008,000 \$18,600,000 \$39,608,000

I -65 From MP 131.226 To 131.254 On NHS Description: BRIDGE PROJECT IN JEFFERSON COUNTY Jefferson

YES

ON (056B00209N) I-65 AT PHILLIPS LN

Type of Work: AM-BRIDGE (P) 5-10071.00 Parent#: 056B00209N Item#: 5-10071.00 Length Bridge ID:

Plan Year: 2022 Parent Year: 2022 0.03

FUND PH 2024 2025 2026 2027 2028 2029 2030 **Phase Total BRO** D \$0 \$0 \$0 \$2,462,000 \$0 \$0 \$0 \$2,462,000 С \$0 \$0 \$0 \$0 BRO \$0 \$13,952,000 \$0 \$13,952,000 **FY TOTAL:** \$0 \$0 \$0 \$16,414,000 \$0 \$0 \$16,414,000 \$0

Jefferson I -65 From MP 131.281 To 131.309 On NHS Description: BRIDGE PROJECT IN JEFFERSON COUNTY YES

ON (056B00210N) I-65 AT MANNING RD

Type of Work: AM-BRIDGE (P)

056B00210N Item#: 5-10072.00 Parent#: 5-10072.00 Length Bridge ID: Plan Year: 2022 Parent Year: 2022 0.03

FUND	РΗ	2024	2025	2026	2027	2028	2029	2030	Phase Total
FBP	D	\$0	\$0	\$0	\$0	\$1,356,000	\$0	\$0	\$1,356,000
FBP2	С	\$0	\$0	\$0	\$0	\$13,563,000	\$0	\$0	\$13,563,000
FY TOT	AL:	\$0	\$0	\$0	\$0	\$14,919,000	\$0	\$0	\$14,919,000

Phase Total

\$1,298,000

\$12,952,000

\$14,250,000

KENTUCKY TRANSPORTATION CABINET SIX YEAR HIGHWAY PLAN FY - 2024 THRU FY - 2030

YFS

2027

Jefferson I -65 From MP 131.382 To 131.410

On NHS Description:

BRIDGE PROJECT IN JEFFERSON COUNTY

ON (056B00211N) I-65 AT KFEC GATE 6 DR

2030

\$0

\$0

\$0

Type of Work: AM-BRIDGE (P)

Item#: Plan Year: 5-10073.00 Parent#:

5-10073.00

\$0

\$0

From MP 136.654 To 137.128

Length

\$0

\$0

Bridge ID:

2028

\$1,298,000

\$12,952,000

\$14,250,000

FUND PH

FY TOTAL:

Jefferson

2022 Parent Year:

2022 0.03 2026

056B00211N

2029

2024 \$0 **BRO** D С \$0 **BRO**

\$0

\$0 \$0

On NHS Description:

\$0

\$0

\$0

BRIDGE PROJECT IN JEFFERSON COUNTY

ON (056B00214L) I-65 SB AT OHIO RIVER

\$0

\$0

\$0

YES

Type of Work:

AM-BRIDGE (P)

Item#:

5-10074.00 Parent#:

Length

Bridge ID:

Plan Year:

I -65

5-10074.00 2022 Parent Year:

2025

2022 0.47

056B00526R

FUND	РН	2024	2025	2026	2027	2028	2029	2030	Phase Total
BRO	С	\$0	\$2,650,000	\$0	\$0	\$0	\$0	\$0	\$2,650,000
FY TOT	AL:	\$0	\$2,650,000	\$0	\$0	\$0	\$0	\$0	\$2,650,000

Jefferson

I -264 From MP 4.605 To 4.683

On NHS Description:

BRIDGE PROJECT IN JEFFERSON COUNTY

ON (056B00250N) I-264 AT P&L RAILWAY

YES

Type of Work: AM-BRIDGE (P)

Item#: Plan Year: 5-10075.00 Parent#:

5-10075.00 2022 Parent Year:

Length 2022 0.08

Bridge ID:

056B00250N

FUND	РН	2024	2025	2026	2027	2028	2029	2030	Phase Total
BRX	D	\$0	\$0	\$3,888,717	\$0	\$0	\$0	\$0	\$3,888,717
FBP	С	\$0	\$0	\$25,924,778	\$0	\$0	\$0	\$0	\$25,924,778
FY TOT	AL:	\$0	\$0	\$29,813,495	\$0	\$0	\$0	\$0	\$29,813,495

YES

Jefferson

I -264

From MP 7.397 To 7.423

On NHS Description:

BRIDGE PROJECT IN JEFFERSON COUNTY ON (056B00269N) I-264 EB AT I-264 WB OFF

RAMP

Type of Work: AM-BRIDGE (P)

Bridge ID:

Item#: Plan Year: 5-10076.00 Parent#:

2022 Parent Year:

2022

5-10076.00

Length 0.03

056B00269N, 056B00275N

2024 2026 2027 2029 2030 FUND PH 2025 2028 **Phase Total BRO** D \$0 \$0 \$0 \$0 \$0 \$706,000 \$0 \$706,000 **BRO** С \$0 \$0 \$0 \$0 \$0 \$0 \$7,060,000 \$7,060,000 \$7,766,000 \$0 \$0 **FY TOTAL:** \$0 \$0 \$0 \$706,000 \$7,060,000

Jefferson

I -264

From MP 0.385 To 0.441

On NHS Description:

BRIDGE PROJECT IN JEFFERSON COUNTY

ON (056B00273N) I-264 EB ON RAMP AT P&L

RAILWAY Type of Work: AM-BRIDGE (P)

Item#:

5-10077.00 Parent#:

5-10077.00

Length

Bridge ID:

YES

2022 Parent Year: 2022 0.06 Plan Year:

FUND	PH	2024	2025	2026	2027	2028	2029	2030	Phase Total
BRX	D	\$0	\$0	\$0	\$0	\$0	\$575,125	\$0	\$575,125
FBP	С	\$0	\$0	\$0	\$0	\$0	\$3,834,168	\$0	\$3,834,168
FY TO	ΓAL:	\$0	\$0	\$0	\$0	\$0	\$4,409,293	\$0	\$4,409,293

I -64 **Jefferson** From MP 0.131 To 0.171 On NHS Description: BRIDGE PROJECT IN JEFFERSON COUNTY

ON (056B00278N) I-64 WB RAMP AT I-64 EB YES

Type of Work: AM-BRIDGE (P) 056B00279N Item#: 5-10078.00 Parent#: 5-10078.00 Length Bridge ID:

Plan Year: 2022 Parent Year: 2022 0.04

FUND PH 2024 2025 2026 2027 2028 2029 2030 **Phase Total BRO** \$0 \$0 \$0 \$0 \$0 \$333,122 \$0 \$333,122 D **BRO** С \$0 \$0 \$0 \$0 \$0 \$2,220,816 \$0 \$2,220,816 \$0 \$0 \$0 \$0 \$0 \$0 **FY TOTAL:** \$2,553,938 \$2,553,938

I -65 From MP 129.765 To 129.789 Jefferson On NHS Description: BRIDGE PROJECT IN JEFFERSON COUNTY

ON (056B00389N) I-65 AT GRADE LN YES

AM-BRIDGE (P) Type of Work:

056B00389N, 056B00422N Item#: 5-10082.00 Parent#: 5-10082.00 Length Bridge ID:

Plan Year: 2022 Parent Year: 2022 0.02

FUND	РΗ	2024	2025	2026	2027	2028	2029	2030	Phase Total
BRO	D	\$0	\$0	\$0	\$0	\$0	\$474,000	\$0	\$474,000
BRO	С	\$0	\$0	\$0	\$0	\$0	\$4,740,000	\$0	\$4,740,000
FY TOT	AL:	\$0	\$0	\$0	\$0	\$0	\$5,214,000	\$0	\$5,214,000

Jefferson I -65 From MP 130.023 To 130.037 On NHS Description: BRIDGE PROJECT IN JEFFERSON COUNTY

ON (056B00390N) I-65 AT STANDIFORD LN YES

Type of Work: AM-BRIDGE (P)

Item#: 5-10083.00 Parent#: 5-10083.00 Length Bridge ID: 056B00390N

Plan Year: 2022 Parent Year: 2022 0.01

FUND	РΗ	2024	2025	2026	2027	2028	2029	2030	Phase Total
BRO	D	\$0	\$0	\$0	\$0	\$0	\$0	\$748,706	\$748,706
BRO	С	\$0	\$0	\$0	\$0	\$0	\$0	\$4,991,376	\$4,991,376
FY TOT	AL:	\$0	\$0	\$0	\$0	\$0	\$0	\$5,740,082	\$5,740,082

I -65 From MP 135.550 To 135.610 BRIDGE PROJECT IN JEFFERSON COUNTY Jefferson On NHS Description:

ON (056B00193N) I-65 AT BROOK/ YES

MUHAMMAD ALI. (POTENTIAL CMGC **DELIVERY PROJECT)**

Type of Work: AM-BRIDGE (P)

056B00193N, 056B00194N, 056T00927L Item#: 5-10099.00 Parent#: 5-10099.00 Length Bridge ID:

Plan Year: 2024 Parent Year: 0.06 2024

FUND	РН	2024	2025	2026	2027	2028	2029	2030	Phase Total
FBP	D	\$0	\$0	\$0	\$0	\$0	\$5,544,528	\$0	\$5,544,528
FBP	R	\$0	\$0	\$0	\$0	\$0	\$50,000	\$0	\$50,000
FBP	U	\$0	\$0	\$0	\$0	\$0	\$75,000	\$0	\$75,000
FBP	С	\$0	\$0	\$0	\$0	\$0	\$0	\$13,000,000	\$13,000,000
FY TOT	AL:	\$0	\$0	\$0	\$0	\$0	\$5,669,528	\$13,000,000	\$18,669,528

YES

From MP 0.090 To 0.110

On NHS Description:

BRIDGE PROJECT IN JEFFERSON COUNTY ON (056B00194N) I-65 AT MUHAMMAD ALI SB

ON-RAMP. (POTENTIAL CMGC DELIVERY

PROJECT)

Type of Work: AM-BRIDGE (P)

Bridge ID:

Item#: 5-10100.00 Parent#: 5-10100.00 Length

Plan Year: 2024 Parent Year: 2024 0.02

I -65

Jefferson

FUND	РН	2024	2025	2026	2027	2028	2029	2030	Phase Total
FBP	D	\$0	\$0	\$0	\$0	\$0	\$0	\$89,613	\$89,613
FBP	R	\$0	\$0	\$0	\$0	\$0	\$0	\$50,000	\$50,000
FBP	U	\$0	\$0	\$0	\$0	\$0	\$0	\$75,000	\$75,000
FBP	С	\$0	\$0	\$0	\$0	\$0	\$0	\$855,883	\$855,883
FY TOT	AL:	\$0	\$0	\$0	\$0	\$0	\$0	\$1,070,496	\$1,070,496

Jefferson I -65 From MP 135.740 To 135.760 On NHS Description: BRIDGE PROJECT IN JEFFERSON COUNTY ON (056B00195R) I-65 NB AT FLOYD STREET. YES

(POTENTIAL CMGC DELIVERY PROJECT)

Type of Work: AM-BRIDGE (P)

Item#: 5-10101.00 Parent#: 5-10101.00 Bridge ID: 056B00195R, 056B00196N, 056T00901L Length

Plan Year: 2024 Parent Year: 2024 0.02

FUND	РН	2024	2025	2026	2027	2028	2029	2030	Phase Total
FBP	D	\$0	\$0	\$0	\$0	\$0	\$0	\$173,829	\$173,829
FBP	R	\$0	\$0	\$0	\$0	\$0	\$0	\$50,000	\$50,000
FBP	U	\$0	\$0	\$0	\$0	\$0	\$0	\$75,000	\$75,000
FBP	С	\$0	\$0	\$0	\$0	\$0	\$0	\$1,660,220	\$1,660,220
FY TOT	AL:	\$0	\$0	\$0	\$0	\$0	\$0	\$1,959,049	\$1,959,049

Jefferson I -65 From MP 135.800 To 135.820 On NHS Description: BRIDGE PROJECT IN JEFFERSON COUNTY

YES

ON (056B00197R) I-65 NB AT E. LIBERTY STREET. (POTENTIAL CMGC DELIVERY

PROJECT)

Type of Work: AM-BRIDGE (P)

Item#: 5-10102.00 Parent#: 5-10102.00 Bridge ID: 056B00197R, 056T00902L Length

2024 Plan Year: 2024 Parent Year: 0.02

FUND	РΗ	2024	2025	2026	2027	2028	2029	2030	Phase Total
FBP	D	\$0	\$0	\$0	\$0	\$0	\$0	\$1,070,151	\$1,070,151
FBP	R	\$0	\$0	\$0	\$0	\$0	\$0	\$50,000	\$50,000
FBP	U	\$0	\$0	\$0	\$0	\$0	\$0	\$75,000	\$75,000
FBP	С	\$0	\$0	\$0	\$0	\$0	\$0	\$10,220,885	\$10,220,885
FY TOT	AL:	\$0	\$0	\$0	\$0	\$0	\$0	\$11,416,036	\$11,416,036

Jefferson I -65 From MP 134.420 To 134.450 On NHS Description: BRIDGE PROJECT IN JEFFERSON COUNTY ON (056B00186N) I-65 AT OAK STREET.

YES

(POTENTIAL CMGC DELIVERY PROJECT)

Type of Work: AM-BRIDGE (P)

Item#: 5-10103.00 Parent#: 5-10103.00 Length Bridge ID: 056B00186N

Plan Year: 2024 Parent Year: 2024 0.03

FUND	РН	2024	2025	2026	2027	2028	2029	2030	Phase Total
FBP	D	\$0	\$0	\$0	\$0	\$0	\$0	\$1,624,449	\$1,624,449
FBP	R	\$0	\$0	\$0	\$0	\$0	\$0	\$50,000	\$50,000
FBP	U	\$0	\$0	\$0	\$0	\$0	\$0	\$75,000	\$75,000
FBP	С	\$0	\$0	\$0	\$0	\$0	\$0	\$15,791,794	\$15,791,794
FY TOT	AL:	\$0	\$0	\$0	\$0	\$0	\$0	\$17,541,243	\$17,541,243

YES

From MP 133.320 To 133.340

On NHS Description:

BRIDGE PROJECT IN JEFFERSON COUNTY ON (056B00182N) I-65 AT BRANDIES AVE.

(POTENTIAL CMGC DELIVERY PROJECT)

Type of Work: AM-BRIDGE (P) 056B00182N Bridge ID:

Item#: 5-10104.00 Parent#: 5-10104.00 Length

0.02 Plan Year: 2024 Parent Year: 2024

I -65

Jefferson

FUND	РН	2024	2025	2026	2027	2028	2029	2030	Phase Total
FBP	D	\$0	\$0	\$0	\$0	\$0	\$0	\$1,131,676	\$1,131,676
FBP	R	\$0	\$0	\$0	\$0	\$0	\$0	\$50,000	\$50,000
FBP	U	\$0	\$0	\$0	\$0	\$0	\$0	\$75,000	\$75,000
FBP	С	\$0	\$0	\$0	\$0	\$0	\$0	\$11,001,389	\$11,001,389
FY TOT	AL:	\$0	\$0	\$0	\$0	\$0	\$0	\$12,258,065	\$12,258,065

Jefferson I -65 From MP 133.040 To 133.070 On NHS Description:

BRIDGE PROJECT IN JEFFERSON COUNTY

ON (056B00181N) I-65 AT UNIVERSITY BLVD. YES (POTENTIAL CMGC DELIVERY PROJECT)

> Type of Work: AM-BRIDGE (P)

Item#: 5-10105.00 Parent#: 5-10105.00 Bridge ID: 056B00181N Length

Plan Year: 2024 Parent Year: 2024 0.03

FUND	РΗ	2024	2025	2026	2027	2028	2029	2030	Phase Total
FBP	D	\$0	\$0	\$0	\$0	\$0	\$0	\$1,129,373	\$1,129,373
FBP	R	\$0	\$0	\$0	\$0	\$0	\$0	\$50,000	\$50,000
FBP	U	\$0	\$0	\$0	\$0	\$0	\$0	\$75,000	\$75,000
FBP	С	\$0	\$0	\$0	\$0	\$0	\$0	\$10,979,004	\$10,979,004
FY TOT	AL:	\$0	\$0	\$0	\$0	\$0	\$0	\$12,233,377	\$12,233,377

Jefferson I -65 From MP 132.190 To 132.220 On NHS Description: BRIDGE PROJECT IN JEFFERSON COUNTY

ON (056B00212N) I-65 AT BRADLEY AVE. YES (POTENTIAL CMGC DELIVERY PROJECT)

Type of Work: AM-BRIDGE (P)

Item#: 5-10106.00 Parent#: 5-10106.00 Bridge ID: 056B00212N Length

2024 0.03 Plan Year: 2024 Parent Year:

FUND	PH	2024	2025	2026	2027	2028	2029	2030	Phase Total
FBP	D	\$0	\$0	\$0	\$0	\$0	\$0	\$1,160,879	\$1,160,879
FBP	R	\$0	\$0	\$0	\$0	\$0	\$0	\$50,000	\$50,000
FBP	U	\$0	\$0	\$0	\$0	\$0	\$0	\$75,000	\$75,000
FBP	С	\$0	\$0	\$0	\$0	\$0	\$0	\$11,285,282	\$11,285,282
FY TOT	AL:	\$0	\$0	\$0	\$0	\$0	\$0	\$12,571,161	\$12,571,161

Jefferson KY-1703 From MP 0.004 To 0.052 On NHS Description: ADDRESS DEFICIENCIES OF BRIDGE ON CR

1002 OVER NS RAILROAD & HIKES LN NO

(056B00122L)

Type of Work: AM-BRIDGE (P)

Bridge ID: Item#: 5-10112.00 Parent#: 5-10112.00 Length

Plan Year: 2024 Parent Year: 2024 0.05

FUND	РН	2024	2025	2026	2027	2028	2029	2030	Phase Total
BRZ	D	\$0	\$0	\$0	\$0	\$0	\$827,980	\$0	\$827,980
FY TOT	AL:	\$0	\$0	\$0	\$0	\$0	\$827,980	\$0	\$827,980

KENTUCKY TRANSPORTATION CABINET SIX YEAR HIGHWAY PLAN

FY - 2024 THRU FY - 2030

Jefferson KY-1703 From MP 0.004 To 0.052 ADDRESS DEFICIENCIES OF BRIDGE ON CR On NHS Description: 1002 OVER NS RAILROAD & HIKES LN

NO

(056B00122R)

Type of Work: AM-BRIDGE (P)

5-10113.00 Parent#: 5-10113.00 Bridge ID: Item#: Length

Plan Year: 2024 Parent Year: 2024 0.05

FUND	РΗ	2024	2025	2026	2027	2028	2029	2030	Phase Total
BRZ	D	\$0	\$0	\$0	\$0	\$0	\$827,980	\$0	\$827,980
FY TOT	AL:	\$0	\$0	\$0	\$0	\$0	\$827,980	\$0	\$827,980

US-31 From MP 0.159 To 1.091 ADDRESS DEFICIENCIES OF BRIDGE ON US Jefferson On NHS Description:

> 31 OVER OHIO RIVER (056B00136N) YES

Type of Work: AM-BRIDGE (P) 056B00136N Item# 5-10115.00 Parent#: 5-10115.00 Bridge ID:

Length Plan Year: 2024 Parent Year: 2024 0.93

2024 2026 2027 2030 FUND PH 2025 2028 2029 **Phase Total BRO** \$0 \$0 \$0 \$0 \$0 \$0 \$3,861,491 \$3,861,491 D **FY TOTAL:** \$0 \$0 \$0 \$0 \$0 \$0 \$3,861,491 \$3,861,491

Jefferson I -65 From MP 132.190 To 132.220 On NHS Description: ADDRESS DEFICIENCIES OF BRIDGE ON IC

8402 OVER BRADLEY AVE (056B00212N) YES

Type of Work: AM-BRIDGE (P) 056B00212N Item#: 5-10123.00 Parent#: 5-10123.00 Length Bridge ID:

Plan Year: 2024 Parent Year: 2024 0.03

FUND PH 2024 2025 2026 2027 2028 2029 2030 **Phase Total** BRZ D \$0 \$0 \$1,377,208 \$0 \$0 \$0 \$0 \$1,377,208 FBP2 С \$0 \$0 \$9,181,384 \$0 \$0 \$0 \$0 \$9,181,384 \$0 FY TOTAL: \$0 \$10,558,592 \$0 \$0 \$0 \$0 \$10,558,592

From MP 12.700 To 18.410 On NHS Description: ADDRESS CONDITION OF I-264 FROM **Jefferson** 1-264 MILEPOINT 12.7 TO MILEPOINT 18.41 YES

> Type of Work: AM-PAVEMENT (INT)(P)

Item#: 5-20016.00 Parent#: 5-20016.00 Bridge ID: Length

Plan Year: 2018 Parent Year: 2018 5.71

2024 2025 2026 2027 2028 2029 2030 FUND PH **Phase Total** NHPM \$0 \$0 \$2,392,069 \$0 \$0 \$0 \$0 \$2,392,069 \$21,528,623 NHPM С \$0 \$0 \$0 \$0 \$0 \$0 \$21,528,623 **FY TOTAL:** \$0 \$0 \$23,920,692 \$0 \$0 \$0 \$0 \$23,920,692

From MP 0.000 To 10.250 Jefferson KY-841 On NHS Description: ADDRESS CONDITION OF KY-841 FROM

MILEPOINT 0 TO MILEPOINT 10.25 YES

Type of Work: AM-PAVEMENT (PRI)(P)

Item#: 5-20022.00 Parent#: 5-20022.00 Length Bridge ID:

Plan Year: 2018 Parent Year: 2018 10.25

FUND	РН	2024	2025	2026	2027	2028	2029	2030	Phase Total
STP5	D	\$0	\$0	\$0	\$0	\$0	\$820,000	\$0	\$820,000
STP5	С	\$0	\$0	\$0	\$0	\$0	\$15,580,000	\$0	\$15,580,000
FY TOT	AL:	\$0	\$0	\$0	\$0	\$0	\$16,400,000	\$0	\$16,400,000

YFS

Jefferson KY-913 From MP 2.384 To 3.072

ADDRESS CONDITION OF KY-913 FROM On NHS Description:

MILEPOINT 2.38 TO MILEPOINT 3.07

Type of Work: AM-PAVEMENT (PRI)(P)

Plan Year:

Item#:

5-20024.00 Parent#: 2018 Parent Year: 5-20024.00 Length Bridge ID:

Bridge ID:

2018 0.69

FUND	РΗ	2024	2025	2026	2027	2028	2029	2030	Phase Total
NHPM	D	\$0	\$0	\$0	\$0	\$37,500	\$0	\$0	\$37,500
NHPM	С	\$0	\$0	\$0	\$0	\$712,500	\$0	\$0	\$712,500
FY TOT	AL:	\$0	\$0	\$0	\$0	\$750,000	\$0	\$0	\$750,000

Jefferson KY-1020 From MP 2.669 To 3.661 On NHS Description: ADDRESS CONDITION OF KY-1020 FROM NO

MILEPOINT 2.67 TO MILEPOINT 3.66

AM-PAVEMENT (PRI)(P) Type of Work:

Item#: 5-20025.00 Parent#: 5-20025.00 Length

Plan Year: 2018 Parent Year: 2018 0.99

FUND PH 2024 2025 2027 2028 2029 2030 2026 **Phase Total** STP5 \$50,000 D \$0 \$0 \$0 \$0 \$50,000 \$0 \$0 STP5 \$0 \$0 \$0 \$950,000 \$0 \$0 \$950,000 С \$0 **FY TOTAL:** \$0 \$0 \$0 \$1,000,000 \$1,000,000 \$0 \$0 \$0

Jefferson **KY-1932** From MP 3.210 To 3.800 On NHS Description: ADDRESS CONDITION OF KY-1932 FROM

MILEPOINT 3.21 TO MILEPOINT 3.8 NO

Type of Work: AM-PAVEMENT (PRI)(P)

Item#: 5-20027.00 Parent#: 5-20027.00 Bridge ID: Length

Plan Year: 2018 Parent Year: 2018 0.59

FUND	РН	2024	2025	2026	2027	2028	2029	2030	Phase Total
STP5	D	\$0	\$0	\$0	\$0	\$27,500	\$0	\$0	\$27,500
STP5	С	\$0	\$0	\$0	\$0	\$522,500	\$0	\$0	\$522,500
FY TOT	AL:	\$0	\$0	\$0	\$0	\$550,000	\$0	\$0	\$550,000

Jefferson From MP 0.000 To 4.444 On NHS Description: ADDRESS CONDITION OF KY-1934 FROM KY-1934

MILEPOINT 0 TO MILEPOINT 4.44 YES

Type of Work: AM-PAVEMENT (PRI)(P)

Item#: 5-20028.00 Parent#: 5-20028.00 Bridge ID: Length

Plan Year: 2018 Parent Year: 2018 4.44

FUND	РН	2024	2025	2026	2027	2028	2029	2030	Phase Total
STP5	D	\$0	\$0	\$0	\$0	\$175,000	\$0	\$0	\$175,000
STP5	С	\$0	\$0	\$0	\$0	\$3,325,000	\$0	\$0	\$3,325,000
FY TOT	AL:	\$0	\$0	\$0	\$0	\$3,500,000	\$0	\$0	\$3,500,000

KY-1934 Jefferson From MP 4.444 To 9.742 ADDRESS CONDITION OF KY-1934 FROM On NHS Description: YES

MILEPOINT 4.44 TO MILEPOINT 9.74

Type of Work: AM-PAVEMENT (PRI)(P)

Item#: 5-20029.00 Parent#: 5-20029.00 Bridge ID: Length

Plan Year: 2018 Parent Year: 2018 5.30

FUND	РН	2024	2025	2026	2027	2028	2029	2030	Phase Total
STP5	D	\$0	\$0	\$0	\$0	\$265,000	\$0	\$0	\$265,000
STP5	С	\$0	\$0	\$0	\$0	\$5,035,000	\$0	\$0	\$5,035,000
FY TOT	AL:	\$0	\$0	\$0	\$0	\$5,300,000	\$0	\$0	\$5,300,000

NO

Jefferson KY-2048 From MP 0.000 To 1.130 On NHS Description:

ADDRESS CONDITION OF KY-2048 FROM

MILEPOINT 0 TO MILEPOINT 1.13

Type of Work: AM-PAVEMENT (PRI)(P)

Item#: 5-20030.00 Parent#: 5-20030.00 Length Bridge ID:

Plan Year: 2018 Parent Year: 2018 1.13

FUND	РН	2024	2025	2026	2027	2028	2029	2030	Phase Total
STP5	D	\$0	\$0	\$0	\$0	\$55,000	\$0	\$0	\$55,000
STP5	С	\$0	\$0	\$0	\$0	\$1,045,000	\$0	\$0	\$1,045,000
FY TOT	AL:	\$0	\$0	\$0	\$0	\$1,100,000	\$0	\$0	\$1,100,000

KY-2052 From MP 0.000 To 4.205 **Jefferson** On NHS Description: ADDRESS CONDITION OF KY-2052 FROM

MILEPOINT 0 TO MILEPOINT 4.21 NO

AM-PAVEMENT (PRI)(P) Type of Work:

Item#: 5-20031.00 Parent#: 5-20031.00 Length **Bridge ID:**

Plan Year: 2018 Parent Year: 2018 4.21

FUND	РН	2024	2025	2026	2027	2028	2029	2030	Phase Total
STP5	D	\$0	\$0	\$0	\$0	\$210,000	\$0	\$0	\$210,000
STP5	С	\$0	\$0	\$0	\$0	\$3,990,000	\$0	\$0	\$3,990,000
FY TOT	AL:	\$0	\$0	\$0	\$0	\$4,200,000	\$0	\$0	\$4,200,000

Jefferson I-64 From MP 0.650 To 0.828 On NHS Description: ADDRESS CONDITION OF I-064 FROM

MILEPOINT 0.65 TO MILEPOINT 0.828 (0.795 YES

NON-CARDINAL) AM-PAVEMENT (INT)(P)

Type of Work: Bridge ID:

Item#: 5-20064.00 Parent#: 5-20064.00 Length Plan Year: 2024 Parent Year: 2024 0.18

FUND PH 2024 2025 2026 2027 2028 2029 2030 **Phase Total** \$200,000 NHPM D \$0 \$0 \$200,000 \$0 \$0 \$0 \$0 NHPM С \$0 \$0 \$1,800,000 \$0 \$0 \$0 \$0 \$1,800,000 **FY TOTAL:** \$0 \$0 \$2,000,000 \$0 \$0 \$0 \$0 \$2,000,000

I -64 Jefferson From MP 0.795 To 5.217 On NHS Description: ADDRESS CONDITION OF I-064 FROM

MILEPOINT 0.795 (0.828 CARDINAL) TO YES MILEPOINT 5.217 (4.935 NON-CARDINAL)

Type of Work: AM-PAVEMENT (INT)(P)

Bridge ID: Item#: 5-20065.00 Parent#: 5-20065.00 Length

Plan Year: 2024 Parent Year: 2024 4.42

FUND	РН	2024	2025	2026	2027	2028	2029	2030	Phase Total
NHPM	D	\$0	\$0	\$0	\$0	\$0	\$0	\$600,500	\$600,500
NHPM	С	\$0	\$0	\$0	\$0	\$0	\$0	\$5,404,500	\$5,404,500
FY TOT	AL:	\$0	\$0	\$0	\$0	\$0	\$0	\$6,005,000	\$6,005,000

Jefferson I -65 From MP 127.570 To 131.240 On NHS Description: ADDRESS CONDITION OF I-065 FROM YES

MILEPOINT 127.57 TO MILEPOINT 131.24

Type of Work: AM-PAVEMENT (INT)(P)

Item#: 5-20067.00 Parent#: 5-20067.00 Length Bridge ID:

Plan Year: 2024 Parent Year: 2024 3.67

FUND	РН	2024	2025	2026	2027	2028	2029	2030	Phase Total
NHPM	D	\$0	\$0	\$0	\$0	\$738,520	\$0	\$0	\$738,520
NHPM	С	\$0	\$0	\$0	\$0	\$6,646,678	\$0	\$0	\$6,646,678
FY TOT	AL:	\$0	\$0	\$0	\$0	\$7,385,198	\$0	\$0	\$7,385,198

YES

Jefferson 1-265 From MP 18.800 To 23.364

On NHS Description:

ADDRESS CONDITION OF I-265 FROM

MILEPOINT 18.8 TO MILEPOINT 23.364

Type of Work: AM-PAVEMENT (INT)(P)

Item#: Plan Year:

5-20069.00 Parent#: 2024 Parent Year: 5-20069.00 Length 2024

Bridge ID:

FUND	РΗ	2024	2025	2026	2027	2028	2029	2030	Phase Total
NHPM	D	\$0	\$0	\$845,074	\$0	\$0	\$0	\$0	\$845,074
NHPM	С	\$0	\$0	\$7,605,664	\$0	\$0	\$0	\$0	\$7,605,664
FY TOT	AL:	\$0	\$0	\$8,450,738	\$0	\$0	\$0	\$0	\$8,450,738

YES

I -64 **Jefferson**

From MP 11.574 To 13.206

On NHS Description:

ADDRESS CONDITION OF I-064 FROM MILEPOINT 11.574 TO MILEPOINT 13.206

(13.124 CARDINAL)

Type of Work: AM-PAVEMENT (INT)(P)

Item#: Plan Year: 5-22023.00 Parent#: 2022 Parent Year: 5-22023.00 Length

4.56

Bridge ID:

Plan Ye	ar:	2022 Pa	rent Year:	2022 1.63					
FUND	РН	2024	2025	2026	2027	2028	2029	2030	Phase Total
NHPM	D	\$0	\$0	\$0	\$400,000	\$0	\$0	\$0	\$400,000
NHPM	С	\$0	\$0	\$0	\$3,600,000	\$0	\$0	\$0	\$3,600,000
FY TOT	AL:	\$0	\$0	\$0	\$4,000,000	\$0	\$0	\$0	\$4,000,000

YES

Jefferson I -64 From MP 13.124 To 19.146

On NHS Description:

ADDRESS CONDITION OF I-064 FROM MILEPOINT 13.124 (13.206 NON-CARDINAL) TO MILEPOINT 19.4 (19.146 NON-CARDINAL)

Type of Work: AM-PAVEMENT (INT)(P)

Item#: Plan Year: 5-22024.00 Parent#:

2022 Parent Year:

5-22024.00 2022

Length 6.02

Bridge ID:

FUND	РН	2024	2025	2026	2027	2028	2029	2030	Phase Total
NHPM	D	\$0	\$0	\$0	\$2,000,000	\$0	\$0	\$0	\$2,000,000
NHPM	С	\$0	\$0	\$0	\$18,000,000	\$0	\$0	\$0	\$18,000,000
FY TOT	AL:	\$0	\$0	\$0	\$20,000,000	\$0	\$0	\$0	\$20,000,000

Jefferson

I -65 From MP 123.180 To 127.570 On NHS Description:

ADDRESS CONDITION OF I-065 FROM

MILEPOINT 123.18 TO MILEPOINT 127.57

Type of Work:

AM-PAVEMENT (INT)(P)

Bridge ID:

Item#: Plan Year: 5-22069.00 Parent#: 2022 Parent Year:

5-22069.00

Length

2022 4.39

YES

FUND	РН	2024	2025	2026	2027	2028	2029	2030	Phase Total
NHPM	D	\$0	\$0	\$8,000,000	\$0	\$0	\$0	\$0	\$8,000,000
NHPM	С	\$0	\$0	\$72,000,000	\$0	\$0	\$0	\$0	\$72,000,000
FY TOT	AL:	\$0	\$0	\$80,000,000	\$0	\$0	\$0	\$0	\$80,000,000

I -65 **Jefferson**

From MP 131.240 To 136.338

On NHS Description:

ADDRESS CONDITION OF I-065 FROM MILEPOINT 131.24 TO MILEPOINT 136.338

YES Type of Work:

AM-PAVEMENT (INT)(P)

Bridge ID:

Item#:	5-22070.00	Parent#:	5-22070.00	Length	E .
Plan Year:	2022	Parent Year:	2022	5.10	

FUND	РН	2024	2025	2026	2027	2028	2029	2030	Phase Total
NHPM	D	\$0	\$0	\$758,688	\$0	\$0	\$0	\$0	\$758,688
NHPM	С	\$0	\$0	\$6,828,191	\$0	\$0	\$0	\$0	\$6,828,191
FY TOT	AL:	\$0	\$0	\$7,586,879	\$0	\$0	\$0	\$0	\$7,586,879

KENTUCKY TRANSPORTATION CABINET SIX YEAR HIGHWAY PLAN

FY - 2024 THRU FY - 2030

YFS

Jefferson I -71 From MP 0.000 To 3.706 On NHS Description:

ADDRESS CONDITION OF I-071 FROM

MILEPOINT 0 TO MILEPOINT 3.71

Type of Work: AM-PAVEMENT (INT)(P)

Item#: 5-22096.00 Parent#: 5-22096.00 Length

Plan Year:

Plan Year:

2022 Parent Year:

2022 3.71 **Bridge ID:**

Bridge ID:

FUND	РН	2024	2025	2026	2027	2028	2029	2030	Phase Total
NHPM	D	\$0	\$0	\$0	\$0	\$423,719	\$0	\$0	\$423,719
STP5	С	\$0	\$0	\$0	\$0	\$3,813,475	\$0	\$0	\$3,813,475
FY TOT	AL:	\$0	\$0	\$0	\$0	\$4,237,194	\$0	\$0	\$4,237,194

1-264 From MP 18.410 To 20.700 **Jefferson** On NHS Description: ADDRESS CONDITION OF I-264 FROM YES

MILEPOINT 18.41 TO MILEPOINT 20.7

AM-PAVEMENT (INT)(P) Type of Work:

Item#: 5-22140.00 Parent#: 5-22140.00 Length

Plan Year: 2022 Parent Year: 2022 2.29

FUND	РН	2024	2025	2026	2027	2028	2029	2030	Phase Total
NHPM	D	\$0	\$0	\$0	\$0	\$0	\$598,926	\$0	\$598,926
NHPM	С	\$0	\$0	\$0	\$0	\$0	\$5,390,331	\$0	\$5,390,331
FY TOT	AL:	\$0	\$0	\$0	\$0	\$0	\$5,989,257	\$0	\$5,989,257

Jessamine KY-169 From MP 10.807 To 10.853 On NHS Description: ADDRESS DEFICIENCIES OF RAILROAD

NO

BRIDGE ON KY 169 (NORTH 3RD STREET) BETWEEN MEADOWLARK LANE & ILHARDT AVENUE. (057R00603N)(14CCN)(16CCR)(SD)

Type of Work: AM-BRIDGE (P)

Item#: 7-8851.00 Parent#: 7-8851.00 Bridge ID: 057R00603N Length

Plan Year: 2014 Parent Year: 2014 0.05

2020 Parent Year:

FUND	РН	2024	2025	2026	2027	2028	2029	2030	Phase Total
BRX	С	\$0	\$1,060,000	\$0	\$0	\$0	\$0	\$0	\$1,060,000
FY TOT	AL:	\$0	\$1,060,000	\$0	\$0	\$0	\$0	\$0	\$1,060,000

Johnson From MP 1.500 To 2.000 INSTALL GUARDRAIL ON KY-1092 IN KY-1092 On NHS Description:

> JOHNSON COUNTY NO

Type of Work: SAF-GUARDRAIL(P)

0.50

12-4391.00 Item# 12-4391 00 Parent#: Length Bridge ID:

2020

2024 2025 2027 2029 2030 FUND PH 2026 2028 **Phase Total** С \$0 \$106,000 \$0 \$0 \$0 \$0 \$0 \$106,000 GR \$0 \$0 \$0 \$0 **FY TOTAL:** \$0 \$106,000 \$0 \$106,000

Johnson KY-201 From MP 6.350 To 6.770 On NHS Description: INSTALL GUARDRAIL ON KY-201 IN

JOHNSON COUNTY NO

Type of Work: SAF-GUARDRAIL(P)

12-4392.00 Parent#: 12-4392.00 Item#: Length Bridge ID:

Plan Year: 2020 Parent Year: 2020 0.42

FUND PH 2024 2025 2026 2027 2028 2029 2030 **Phase Total** GR С \$0 \$89,000 \$0 \$0 \$0 \$0 \$0 \$89,000 \$89,000 **FY TOTAL:** \$0 \$89,000 \$0 \$0 \$0 \$0 \$0

NO

Johnson **KY-40** From MP 3.350 To 3.840

On NHS Description:

INSTALL GUARDRAIL ON KY-40 IN

JOHNSON COUNTY

12-4393.00 12-4393.00 Parent#: Length

Plan Year:

Item#:

2020 Parent Year:

2020 0.49 Bridge ID:

SAF-GUARDRAIL(P) Type of Work:

FUND PH 2024 2025 2026 2027 2028 2029 2030 **Phase Total** С \$0 \$105,000 \$0 \$0 \$0 \$0 \$0 \$105,000 GR FY TOTAL: \$0 \$105,000 \$0 \$0 \$0 \$0 \$0 \$105,000

NO

KY-580 Johnson

From MP 6.500 To 7.000

On NHS Description:

INSTALL GUARDRAIL ON KY-580 IN

JOHNSON COUNTY

SAF-GUARDRAIL(P)

Item#: 12-4394.00 Parent#:

Plan Year:

2020 Parent Year:

12-4394.00 Length

0.50

2020

Type of Work:

Bridge ID:

FUND	РН	2024	2025	2026	2027	2028	2029	2030	Phase Total
GR	С	\$0	\$106,000	\$0	\$0	\$0	\$0	\$0	\$106,000
FY TOT	AL:	\$0	\$106,000	\$0	\$0	\$0	\$0	\$0	\$106,000

KY-3387 Johnson

From MP 0.000 To 0.300

On NHS Description:

INSTALL GUARDRAIL ON KY-3387 IN

Type of Work:

JOHNSON COUNTY SAF-GUARDRAIL(P)

Item#: 12-4433.00 Parent#: 12-4433.00 Length

Plan Year: FUND PH

C

2020 Parent Year:

2020 0.30 Bridge ID:

NO

	2025	2026	2027	2028	2029	2030	Phase Total
\$0	\$0	\$64,000	\$0	\$0	\$0	\$0	\$64,000
\$0	\$0	\$64,000	\$0	\$0	\$0	\$0	\$64,000

Johnson

FY TOTAL:

GR

KY-825

2024

From MP 9.704 To 9.718

On NHS Description:

BRIDGE PROJECT IN JOHNSON COUNTY ON

(058B00052N) KY-825 AT JENNY CREEK

AM-BRIDGE (P) Type of Work: Item#: 12-10102.00 Parent#: 12-10102.00 Length

Plan Year:

2022 Parent Year:

2022

0.01

Bridge ID:

058B00052N

2030 FUND PH 2024 2025 2026 2027 2028 2029 **Phase Total** BRX D \$0 \$0 \$0 \$0 \$0 \$160,839 \$0 \$160,839 \$0 FBP2 С \$0 \$0 \$0 \$0 \$0 \$1,072,260 \$1,072,260 **FY TOTAL:** \$0 \$0 \$0 \$0 \$0 \$1,072,260 \$1,233,099 \$160,839

NO

NO

Johnson

KY-469

From MP 1.478 To 1.482

On NHS Description:

BRIDGE PROJECT IN JOHNSON COUNTY ON

(058B00054N) KY-469 AT GILLUM.BRANCH

Type of Work: AM-BRIDGE (P) Item#: 12-10103.00 Parent#: 12-10103.00 Bridge ID: 058B00054N Length

2022 Parent Year: 2022 Plan Year: 0.00

FUND	РН	2024	2025	2026	2027	2028	2029	2030	Phase Total
FBP2	D	\$0	\$0	\$0	\$0	\$0	\$0	\$63,756	\$63,756
FBP2	С	\$0	\$0	\$0	\$0	\$0	\$0	\$425,040	\$425,040
FY TOT	AL:	\$0	\$0	\$0	\$0	\$0	\$0	\$488,796	\$488,796

NO

Kenton CS-2097

From MP 0.144 To 0.223

On NHS Description:

WEST 15TH STREET; ADDRESS

DEFICIENCIES OF BRIDGE AND APPROACHES OVER CSX RR IN COVINGTON

(FUNDS TO BE PROVIDED BY THE CITY AS PER MEMORANDUM OF AGREEMENT).

(059C00029N)(12CCR)(SD)

Type of Work: AM-BRIDGE (P)

6-1070.00 Parent#:

6-1070.00 Length Bridge ID: 059C00029N

Plan Year:

Item#:

2008 Parent Year:

2008 0.08

FUND	РН	2024	2025	2026	2027	2028	2029	2030	Phase Total
FBP2	D	\$0	\$0	\$489,397	\$0	\$0	\$0	\$0	\$489,397
FY TOT	AL:	\$0	\$0	\$489,397	\$0	\$0	\$0	\$0	\$489,397

NO

Kenton

KY-8 From MP 2.370 To 2.610 On NHS Description:

INSTALL GUARDRAIL ON KY-8 IN KENTON

COUNTY

Type of Work: SAF-GUARDRAIL(P)

\$0

Item#: Plan Year:

FY TOTAL:

6-4316.00 Parent#:

2020 Parent Year:

\$0

6-4316.00 2020

Length 0.24

\$51,000

Bridge ID:

	T 1								
FUND	PH	2024	2025	2026	2027	2028	2029	2030	Phase Total
GR	С	\$0	\$0	\$51,000	\$0	\$0	\$0	\$0	\$51,000

NO

Kenton US-25 From MP 13.587 To 13.976

\$0

On NHS Description:

\$0

JOINT REPLACEMENT AND PREVENTIVE MAINTENANCE ON CLAY WADE BAILEY BRIDGE OVER THE OHIO RIVER. JOINT

\$0

\$51,000

PROJECT WITH OHIO. (059B00049N)

\$0

Type of Work: AM-BRIDGE (P)

Item#: Plan Year: 6-10006.00 Parent#:

2018 Parent Year:

6-10006.00 Length 2018 0.39

Bridge ID:

059B00049N

FUND	РΗ	2024	2025	2026	2027	2028	2029	2030	Phase Total
BRX	С	\$3,000,000	\$0	\$0	\$0	\$0	\$0	\$0	\$3,000,000
FY TOT	AL:	\$3.000.000	\$0	\$0	\$0	\$0	\$0	\$0	\$3,000,000

Kenton 1-75 From MP 191.134 To 191.360

6-10043.00

On NHS Description:

BRIDGE PROJECT IN KENTON COUNTY ON

(059B00040N) I-75 NC AT 3RD-4TH-5TH STS COVINGTO

Type of Work: AM-BRIDGE (P)

\$41,063,000

Item#: Plan Year:

FY TOTAL:

Item#:

Plan Year:

6-10043.00 Parent#:

\$0

2022 Parent Year:

2022 0.23

\$0

Length Bridge ID:

YES

059B00039N, 059B00040N

FUND PH 2024 2025 2026 2027 2028 2029 2030 **Phase Total** \$0 \$0 \$0 \$0 \$0 \$3,733,000 FBP D \$0 \$3,733,000 С \$0 \$0 \$0 \$37,330,000 \$0 **FBP** \$0 \$0 \$37,330,000

NO

KY-17 Kenton

From MP 23.949 To 24.321

\$0

On NHS Description:

Type of Work:

Bridge ID:

\$0

BRIDGE PROJECT IN KENTON COUNTY ON

\$0

\$41,063,000

(059B00048N) KY 17 AT OHIO RIVER

AM-BRIDGE (P)

059B00048N

\$0

6-10044.00 Parent#: 6-10044.00 Length

2022 Parent Year:

2022 0.37

FUND	РН	2024	2025	2026	2027	2028	2029	2030	Phase Total
FBP	D	\$0	\$1,600,000	\$0	\$0	\$0	\$0	\$0	\$1,600,000
FBP	С	\$0	\$10,600,000	\$0	\$0	\$0	\$0	\$0	\$10,600,000
FY TOT	AL:	\$0	\$12,200,000	\$0	\$0	\$0	\$0	\$0	\$12,200,000

KENTUCKY TRANSPORTATION CABINET SIX YEAR HIGHWAY PLAN

FY - 2024 THRU FY - 2030

YES

Kenton From MP 0.117 To 0.147 I -75

On NHS Description:

BRIDGE PROJECT IN KENTON COUNTY ON

(059B00090N) I-75 RAMP AT 9TH ST-

COVINGTON

Type of Work: AM-BRIDGE (P)

Item#:

6-10045.00 Parent#:

6-10045.00

Length

Bridge ID:

Plan Year: 2022 Parent Year: 2022 0.03

FUND	РΗ	2024	2025	2026	2027	2028	2029	2030	Phase Total
BRO	D	\$0	\$0	\$0	\$0	\$0	\$338,000	\$0	\$338,000
BRO	С	\$0	\$0	\$0	\$0	\$0	\$3,380,000	\$0	\$3,380,000
FY TOT	AL:	\$0	\$0	\$0	\$0	\$0	\$3,718,000	\$0	\$3,718,000

NO

Kenton CR-1021 From MP 0.034 To 0.056

On NHS Description:

BRIDGE PROJECT IN KENTON COUNTY ON (059C00048N) ERNEST BRIDGE DR AT CSX

RAILROAD

Type of Work:

AM-BRIDGE (P)

6-10046.00 Parent#:

6-10046.00 Length Bridge ID:

059C00048N

D	lan	Voor	
М	ıan	Year:	

2022 0.02

Item	#:
Plan	Year:

2

2022	Parent	Year:

FUND	РН	2024	2025	2026	2027	2028	2029	2030	Phase Total
FBP	D	\$223,000	\$0	\$0	\$0	\$0	\$0	\$0	\$223,000
FBP	С	\$2,230,000	\$0	\$0	\$0	\$0	\$0	\$0	\$2,230,000
FY TOT	AL:	\$2,453,000	\$0	\$0	\$0	\$0	\$0	\$0	\$2,453,000

NO

Kenton **KY-236** From MP 2.131 To 2.622

On NHS Description:

ADDRESS CONDITION OF KY-236 FROM

MILEPOINT 2.13 TO MILEPOINT 2.62

AM-PAVEMENT (PRI)(P)

Type of Work:

Bridge ID:

Item#:	
116111 71 .	

Plan Year:

6-20044.00 Parent#: 2018 Parent Year: 6-20044.00 Length

2018 0.49

FUND	PH	2024	2025	2026	2027	2028	2029	2030	Phase Total
STP5	D	\$0	\$0	\$0	\$17,500	\$0	\$0	\$0	\$17,500
STP5	С	\$0	\$0	\$0	\$332,500	\$0	\$0	\$0	\$332,500
FY TO	TAL:	\$0	\$0	\$0	\$350,000	\$0	\$0	\$0	\$350,000

Kenton KY-1072

From MP 2.489 To 2.830

On NHS Description:

ADDRESS CONDITION OF KY-1072 FROM

MILEPOINT 2.49 TO MILEPOINT 2.83

NO Type of Work:

AM-PAVEMENT (PRI)(P)

Bridge ID:

Item#:

Plan Year:

6-20045.00 Parent#:

6-20045.00

Length 0.34

Plan Year: 2018 Parent Year:		ent Year:	2018 0.34						
FUND	РН	2024	2025	2026	2027	2028	2029	2030	Phase Total
STP5	D	\$0	\$0	\$0	\$0	\$0	\$0	\$11,250	\$11,250
STP5	С	\$0	\$0	\$0	\$0	\$0	\$0	\$213,750	\$213,750
FY TOT	AL:	\$0	\$0	\$0	\$0	\$0	\$0	\$225,000	\$225,000

YES

Kenton I -75 From MP 190.700 To 191.122

On NHS Description:

ADDRESS CONDITION OF I-075 NON-CARDINAL DIRECTION FROM MILEPOINT

190.7 TO MILEPOINT 191.122

Type of Work: Bridge ID:

AM-PAVEMENT (INT)(P)

Item#: 6-20064.00 Parent#: 6-20064.00 Length

Plan Year: 2024 Parent Year: 2024 0.42

FUND	PH	2024	2025	2026	2027	2028	2029	2030	Phase Total
STP5	D	\$0	\$0	\$0	\$0	\$0	\$50,000	\$0	\$50,000
STP5	С	\$0	\$0	\$0	\$0	\$0	\$450,000	\$0	\$450,000
FY TOT	AL:	\$0	\$0	\$0	\$0	\$0	\$500,000	\$0	\$500,000

Kenton I -75 From MP 183.312 To 184.708

On NHS Description:

ADDRESS CONDITION OF I-075 FROM

MILEPOINT 183.312 TO MILEPOINT 184.708

Type of Work: AM-PAVEMENT (INT)(P)

Item#: Plan Year: 6-22129.00 Parent#:

2022 Parent Year:

6-22129.00

2022

Bridge ID:

Length

1.40

YES

FUND	РН	2024	2025	2026	2027	2028	2029	2030	Phase Total
STP5	D	\$0	\$0	\$0	\$0	\$0	\$0	\$467,500	\$467,500
STP5	С	\$0	\$0	\$0	\$0	\$0	\$0	\$4,207,500	\$4,207,500
FY TOT	AL:	\$0	\$0	\$0	\$0	\$0	\$0	\$4,675,000	\$4,675,000

YES

Kenton I -75 From MP 184.708 To 186.950

On NHS Description:

ADDRESS CONDITION OF I-075 NON-CARDINAL DIRECTION FROM MILEPOINT

184.708 TO MILEPOINT 186.95

Type of Work: AM-PAVEMENT (INT)(P)

Bridge ID:

Item#: 6-22130.00 Parent#: 6-22130.00 Length

Plan Year: 2022 Parent Year: 2022 2.24

FUND	РН	2024	2025	2026	2027	2028	2029	2030	Phase Total
NHPM	D	\$0	\$0	\$0	\$1,947,000	\$0	\$0	\$0	\$1,947,000
NHPM	С	\$0	\$0	\$0	\$17,523,000	\$0	\$0	\$0	\$17,523,000
FY TOT	AL:	\$0	\$0	\$0	\$19,470,000	\$0	\$0	\$0	\$19,470,000

YES

Kenton I -75 From MP 186.950 To 190.700

On NHS Description:

ADDRESS CONDITION OF I-075 FROM

MILEPOINT 186.95 TO MILEPOINT 190.7

Type of Work: AM-PAVEMENT (INT)(P)

Item#:

Length

Bridge ID:

6-22131.00 Parent#: 6-22131.00 Plan Year: 2022 Parent Year: 2022 3.75

FUND	PH	2024	2025	2026	2027	2028	2029	2030	Phase Total
NHPM	D	\$0	\$0	\$0	\$0	\$0	\$0	\$4,331,250	\$4,331,250
NHPM	С	\$0	\$0	\$0	\$0	\$0	\$0	\$38,981,250	\$38,981,250
FY TOT	AL:	\$0	\$0	\$0	\$0	\$0	\$0	\$43,312,500	\$43,312,500

KY-1088 Knott

From MP 0.750 To 1.100

On NHS Description:

INSTALL GUARDRAIL ON KY-1088 IN KNOTT

COUNTY

SAF-GUARDRAIL(P) Type of Work:

Item#:

12-4323.00 Parent#:

12-4323.00

Length

Bridge ID:

NO

Plan Year: 2020 Parent Year: 2020 0.35

FUND	РН	2024	2025	2026	2027	2028	2029	2030	Phase Total
GR	С	\$73,000	\$0	\$0	\$0	\$0	\$0	\$0	\$73,000
FY TOT	ΓAL:	\$73,000	\$0	\$0	\$0	\$0	\$0	\$0	\$73,000

NO

Knott KY-1088 From MP 2.180 To 2.440

12-4324.00

On NHS Description:

INSTALL GUARDRAIL ON KY-1088 IN KNOTT

COUNTY

SAF-GUARDRAIL(P) Type of Work:

Item#: Plan Year:

12-4324.00 Parent#:

Bridge ID:

2020 Parent Year: 2020 0.26

Length

FUND	РН	2024	2025	2026	2027	2028	2029	2030	Phase Total
GR	С	\$55,000	\$0	\$0	\$0	\$0	\$0	\$0	\$55,000
FY TOT	AL:	\$55,000	\$0	\$0	\$0	\$0	\$0	\$0	\$55,000

Knott **KY-160** From MP 9.860 To 9.880 INSTALL GUARDRAIL ON KY-160 IN KNOTT On NHS Description:

COUNTY NO

SAF-GUARDRAIL(P) Type of Work:

Item#: 12-4357.00 Parent#: 12-4357.00 Length **Bridge ID:**

Plan Year: 2020 Parent Year: 2020 0.02

FUND	РΗ	2024	2025	2026	2027	2028	2029	2030	Phase Total
GR	С	\$0	\$5,000	\$0	\$0	\$0	\$0	\$0	\$5,000
FY TOT	AL:	\$0	\$5,000	\$0	\$0	\$0	\$0	\$0	\$5,000

KY-1088 Knott From MP 7.510 To 7.810 On NHS Description: INSTALL GUARDRAIL ON KY-1088 IN KNOTT

> COUNTY NO

Type of Work: SAF-GUARDRAIL(P)

Item#: 12-4375.00 Parent#: 12-4375.00 Length Bridge ID:

Plan Year: 2020 Parent Year: 2020 0.30

FUND	РН	2024	2025	2026	2027	2028	2029	2030	Phase Total
GR	С	\$0	\$63,000	\$0	\$0	\$0	\$0	\$0	\$63,000
FY TOT	ΓAL:	\$0	\$63,000	\$0	\$0	\$0	\$0	\$0	\$63,000

From MP 4.270 To 4.660 INSTALL GUARDRAIL ON KY-3391 IN KNOTT Knott KY-3391 On NHS Description: NO

COUNTY

Type of Work: SAF-GUARDRAIL(P)

Item# 12-4376.00 Parent#: 12-4376.00 Length Bridge ID:

Plan Year: 2020 Parent Year: 2020 0.39

FUND	РН	2024	2025	2026	2027	2028	2029	2030	Phase Total
GR	С	\$0	\$82,000	\$0	\$0	\$0	\$0	\$0	\$82,000
FY TOT	AL:	\$0	\$82,000	\$0	\$0	\$0	\$0	\$0	\$82,000

Knott KY-550 From MP 19.000 To 19.150 On NHS Description: INSTALL GUARDRAIL ON KY-550 IN KNOTT

COUNTY NO

SAF-GUARDRAIL(P) Type of Work:

Item#: 12-4377.00 Parent#: 12-4377.00 Length Bridge ID:

2020 Parent Year: 2020 0.15 Plan Year:

2030 FUND PH 2024 2025 2026 2027 2028 2029 **Phase Total** \$32,000 GR С \$0 \$32,000 \$0 \$0 \$0 \$0 \$0 \$0 \$32,000 **FY TOTAL:** \$32,000 \$0 \$0 \$0 \$0 \$0

KY-582 From MP 7.080 To 7.470 INSTALL GUARDRAIL ON KY-582 IN KNOTT Knott On NHS Description:

COUNTY NO

Type of Work: SAF-GUARDRAIL(P)

Item#: 12-4378.00 Parent#: 12-4378.00 Length **Bridge ID:**

Plan Year: 2020 Parent Year: 2020 0.39

2020 Parent Year:

Plan Year:

FUND PH 2024 2025 2026 2027 2028 2029 2030 **Phase Total** С \$82,000 GR \$0 \$82,000 \$0 \$0 \$0 \$0 \$0 FY TOTAL: \$0 \$82,000 \$0 \$0 \$0 \$0 \$0 \$82,000

Knott KY-2102 From MP 0.150 To 1.030 On NHS Description: INSTALL GUARDRAIL ON KY-2102 IN KNOTT NO

COUNTY

Type of Work: SAF-GUARDRAIL(P)

0.88

Item#: 12-4395.00 Parent#: 12-4395.00 Length Bridge ID:

2020

FUND PH 2024 2025 2026 2027 2028 2029 2030 **Phase Total** С \$0 \$186,000 \$0 \$0 \$0 \$0 \$0 \$186,000 GR **FY TOTAL:** \$0 \$186,000 \$0 \$0 \$0 \$0 \$0 \$186,000

Knott KY-2102 From MP 1.030 To 1.650 INSTALL GUARDRAIL ON KY-2102 IN KNOTT On NHS Description:

COUNTY NO

Bridge ID:

SAF-GUARDRAIL(P) Type of Work:

12-4396.00 Parent#: 12-4396.00 Item#: Length

Plan Year: 2020 Parent Year: 2020 0.62

FUND	РН	2024	2025	2026	2027	2028	2029	2030	Phase Total
GR	С	\$0	\$131,000	\$0	\$0	\$0	\$0	\$0	\$131,000
FY TOT	AL:	\$0	\$131,000	\$0	\$0	\$0	\$0	\$0	\$131,000

KY-7 INSTALL GUARDRAIL ON KY-7 IN KNOTT Knott From MP 6.130 To 6.590 On NHS Description:

> COUNTY NO

Type of Work: SAF-GUARDRAIL(P)

Item#: 12-4397.00 Parent#: 12-4397.00 Length Bridge ID:

Plan Year: 2020 Parent Year: 2020 0.46

FUND	РН	2024	2025	2026	2027	2028	2029	2030	Phase Total
GR	С	\$0	\$99,000	\$0	\$0	\$0	\$0	\$0	\$99,000
FY TOT	AL:	\$0	\$99,000	\$0	\$0	\$0	\$0	\$0	\$99,000

KY-7 From MP 6.620 To 7.050 INSTALL GUARDRAIL ON KY-7 IN KNOTT Knott On NHS Description: NO

COUNTY

Type of Work: SAF-GUARDRAIL(P)

Item#: 12-4398.00 Parent#: 12-4398.00 Length Bridge ID:

Plan Year: 2020 Parent Year: 2020 0.43

FUND	РН	2024	2025	2026	2027	2028	2029	2030	Phase Total
GR	С	\$0	\$92,000	\$0	\$0	\$0	\$0	\$0	\$92,000
FY TOT	AL:	\$0	\$92,000	\$0	\$0	\$0	\$0	\$0	\$92,000

Knott KY-3391 From MP 4.030 To 4.270 On NHS Description: INSTALL GUARDRAIL ON KY-3391 IN KNOTT

COUNTY NO

SAF-GUARDRAIL(P) Type of Work:

Item#: 12-4434.00 Parent#: 12-4434.00 Bridge ID: Length

2020 Parent Year: 2020 Plan Year: 0.24

FUND	PH	2024	2025	2026	2027	2028	2029	2030	Phase Total
GR	С	\$0	\$0	\$52,000	\$0	\$0	\$0	\$0	\$52,000
FY TOT	AL:	\$0	\$0	\$52,000	\$0	\$0	\$0	\$0	\$52,000

KY-582 From MP 4.900 To 5.000 INSTALL GUARDRAIL ON KY-582 IN KNOTT Knott On NHS Description:

> COUNTY NO

Type of Work: SAF-GUARDRAIL(P)

Item#: 12-4435.00 Parent#: 12-4435.00 Length Bridge ID:

Plan Year: 2020 Parent Year: 2020 0.10

FUND PH 2024 2025 2026 2027 2028 2029 2030 **Phase Total** \$22,000 GR С \$0 \$0 \$22,000 \$0 \$0 \$0 \$0 **FY TOTAL:** \$0 \$0 \$22,000 \$0 \$0 \$0 \$0 \$22,000

Knott **KY-1088** From MP 8.639 To 8.645 On NHS Description: BRIDGE PROJECT IN KNOTT COUNTY ON (060B00025N) KY-1088 AT YELLOW CREEK

NO

Type of Work: AM-BRIDGE (P)

060B00025N Item#: 12-10104.00 Parent#: 12-10104.00 Length Bridge ID: Plan Year: 2022 Parent Year: 2022 0.01

FUND	PH	2024	2025	2026	2027	2028	2029	2030	Phase Total
BRX	D	\$0	\$0	\$0	\$0	\$0	\$121,968	\$0	\$121,968
BRX	С	\$0	\$0	\$0	\$0	\$0	\$813,120	\$0	\$813,120
FY TOT	AL:	\$0	\$0	\$0	\$0	\$0	\$935,088	\$0	\$935,088

NO

From MP 9.590 To 9.594 On NHS Description: BRIDGE PROJECT IN KNOTT COUNTY ON

(060B00026N) KY-550 AT OGDEN CREEK

Type of Work: AM-BRIDGE (P)

060B00026N Item#: 12-10105.00 Parent#: 12-10105.00 Length Bridge ID:

Plan Year: 2022 Parent Year: 2022 0.00

KY-550

Knott

FUND	РН	2024	2025	2026	2027	2028	2029	2030	Phase Total
FBP	D	\$24,617	\$0	\$0	\$0	\$0	\$0	\$0	\$24,617
FBP	С	\$164,112	\$0	\$0	\$0	\$0	\$0	\$0	\$164,112
FY TOT	AL:	\$188,729	\$0	\$0	\$0	\$0	\$0	\$0	\$188,729

Knott KY-1091 From MP 0.014 To 0.032 On NHS Description: BRIDGE PROJECT IN KNOTT COUNTY ON

(060B00046N) KY-1091 AT RT FRK BEAVER NO CREEK

Type of Work: AM-BRIDGE (P) 060B00046N Item#: 12-10106.00 Parent#: 12-10106.00 Length Bridge ID:

Plan Year: 2022 Parent Year: 2022 0.02

FUND	РΗ	2024	2025	2026	2027	2028	2029	2030	Phase Total
FBP2	D	\$0	\$0	\$0	\$0	\$0	\$150,000	\$0	\$150,000
FBP2	С	\$0	\$0	\$0	\$0	\$0	\$1,500,000	\$0	\$1,500,000
FY TOT	AL:	\$0	\$0	\$0	\$0	\$0	\$1,650,000	\$0	\$1,650,000

Knott KY-1102 From MP 0.578 To 0.584 On NHS Description: BRIDGE PROJECT IN KNOTT COUNTY ON

(060B00059N) KY-1102 AT MONTGOMERY NO

CREEK

Type of Work: AM-BRIDGE (P) 060B00059N Item#: 12-10107.00 Parent#: 12-10107.00 Bridge ID: Length

Plan Year: 2022 Parent Year: 2022 0.01

2024 2029 2030 FUND PH 2025 2026 2027 2028 **Phase Total FBP** \$0 \$110,000 \$0 \$0 \$0 \$0 \$0 \$110,000 D FBP С \$0 \$1,100,000 \$0 \$0 \$0 \$0 \$0 \$1,100,000 \$0 \$1,210,000 \$0 \$0 \$0 \$0 \$1,210,000 **FY TOTAL:** \$0

CR-1141 BRIDGE PROJECT IN KNOTT COUNTY ON From MP 0.046 To 0.052 On NHS Description: Knott (060C00032N) BIG DOUBLES BR AT LITTLE NO

CARR FORK

Type of Work: AM-BRIDGE (P)

12-10108.00 Parent#: 12-10108.00 Bridge ID: 060C00032N Item#: Length

Plan Year: 2022 Parent Year: 2022 0.01

FUND	РΗ	2024	2025	2026	2027	2028	2029	2030	Phase Total
FBP	D	\$0	\$0	\$0	\$45,936	\$0	\$0	\$0	\$45,936
FBP	С	\$0	\$0	\$0	\$306,240	\$0	\$0	\$0	\$306,240
FY TOT	AL:	\$0	\$0	\$0	\$352,176	\$0	\$0	\$0	\$352,176

CS-1016 From MP 0.020 To 0.026 Knott On NHS Description: BRIDGE PROJECT IN KNOTT COUNTY ON (060C00088N) FIELDWOOD DR AT R FRK NO

TROUBLESOME CRK

Type of Work: AM-BRIDGE (P)

12-10110.00 12-10110.00 Parent#: Bridge ID: 060C00088N Item#: Length 2022 Plan Year: 2022 Parent Year: 0.01

FUND	РΗ	2024	2025	2026	2027	2028	2029	2030	Phase Total
BRZ	D	\$22,000	\$0	\$0	\$0	\$0	\$0	\$0	\$22,000
BRZ	С	\$220,000	\$0	\$0	\$0	\$0	\$0	\$0	\$220,000
FY TOT	AL:	\$242,000	\$0	\$0	\$0	\$0	\$0	\$0	\$242,000

YFS

Knott KY-15 From MP 5.626 To 5.746 On NHS Description:

ADDRESS DEFICIENCIES OF BRIDGE ON KY

15 OVER CARR FORK LAKE (060B00056N)

Type of Work: AM-BRIDGE (P) 060B00056N **Bridge ID:**

Item#: 12-10148.00 Parent#: 12-10148.00 Length Plan Year: 2024 Parent Year: 2024 0.12

2024 2025 2026 2027 2028 2029 2030 **Phase Total** FUND PH \$0 \$0 \$0 \$0 \$0 \$0 \$553,875 \$553,875 BRZ D С \$0 \$0 \$0 \$0 \$0 \$0 \$1,107,750 \$1,107,750 BRZ \$0 \$0 \$0 \$0 \$0 **FY TOTAL:** \$0 \$1,661,625 \$1,661,625

KY-229 From MP 5.370 To 5.650 INSTALL GUARDRAIL ON KY-229 IN KNOX Knox On NHS Description:

> COUNTY NO

> > SAF-GUARDRAIL(P) Type of Work:

Item#: 11-4309.00 Parent#: 11-4309.00 Length **Bridge ID:**

Plan Year: 2020 Parent Year: 2020 0.28

2024 2025 2027 2028 2029 2030 FUND PH 2026 **Phase Total** \$58,000 GR С \$0 \$58,000 \$0 \$0 \$0 \$0 \$0 \$0 \$58,000 \$0 \$0 \$0 \$0 \$0 \$58,000 FY TOTAL:

Knox KY-3441 From MP 0.800 To 1.060 On NHS Description: INSTALL GUARDRAIL ON KY-3441 IN KNOX NO

COUNTY

Type of Work: SAF-GUARDRAIL(P)

Item#: 11-4310.00 Parent#: 11-4310.00 Length **Bridge ID:**

2020 0.26 Plan Year: 2020 Parent Year:

FUND PH 2024 2025 2026 2027 2028 2029 2030 **Phase Total** С \$55,000 \$0 \$0 \$0 \$0 \$0 \$0 \$55,000 GR FY TOTAL: \$55,000 \$0 \$0 \$0 \$0 \$0 \$0 \$55,000

On NHS Description: INSTALL GUARDRAIL ON KY-11 IN KNOX KY-11 From MP 21.970 To 22.150 Knox

COUNTY NO

Type of Work: SAF-GUARDRAIL(P)

Bridge ID: Item#: 11-4333.00 Parent#: 11-4333.00 Length

Plan Year: 2020 Parent Year: 2020 0.18

2024 2027 2028 2029 2030 2025 2026 FUND PH **Phase Total** GR C \$39.000 \$0 \$0 \$0 \$0 \$0 \$0 \$39.000 \$39,000 \$0 **FY TOTAL:** \$0 \$0 \$0 \$0 \$0 \$39,000

Knox KY-2418 From MP 0.050 To 0.150 On NHS Description: INSTALL GUARDRAIL ON KY-2418 IN KNOX

> COUNTY NO

> > SAF-GUARDRAIL(P) Type of Work:

Item#: 11-4345.00 Parent#: 11-4345.00 Bridge ID: Length

Plan Year: 2020 Parent Year: 2020 0.10

2024 2025 2026 2027 2028 2029 2030 **Phase Total** FUND PH С \$22,000 \$0 \$0 \$0 \$0 \$0 \$0 \$22,000 GR **FY TOTAL:** \$22,000 \$0 \$0 \$0 \$0 \$0 \$0 \$22,000

From MP 9.270 To 9.350 INSTALL GUARDRAIL ON KY-11 IN KNOX Knox **KY-11** On NHS Description:

NO

COUNTY

Type of Work: SAF-GUARDRAIL(P)

Item#: 11-4355.00 Parent#: 11-4355.00 Length **Bridge ID:**

Plan Year: 2020 Parent Year: 2020 0.08

	FUND	РН	2024	2025	2026	2027	2028	2029	2030	Phase Total
	GR	С	\$0	\$17,000	\$0	\$0	\$0	\$0	\$0	\$17,000
F	Y TOT	AL:	\$0	\$17,000	\$0	\$0	\$0	\$0	\$0	\$17,000

Knox **KY-11** From MP 19.850 To 20.010 INSTALL GUARDRAIL ON KY-11 IN KNOX On NHS Description:

> COUNTY NO

> > SAF-GUARDRAIL(P) Type of Work:

Length Item#: 11-4356.00 Parent#: 11-4356.00 Bridge ID:

Plan Year: 2020 Parent Year: 2020 0.16

FUND PH 2024 2025 2026 2027 2028 2029 2030 **Phase Total** С \$33,000 \$0 \$0 \$0 \$0 \$0 \$0 \$33,000 GR FY TOTAL: \$33,000 \$0 \$0 \$0 \$0 \$0 \$0 \$33,000

KY-3438 From MP 2.250 To 2.310 Knox On NHS Description: INSTALL GUARDRAIL ON KY-3438 IN KNOX

> COUNTY NO

Type of Work: SAF-GUARDRAIL(P)

Item#: 11-4357.00 Parent#: 11-4357.00 Length Bridge ID:

Plan Year: 2020 Parent Year: 2020 0.06

FUND	РН	2024	2025	2026	2027	2028	2029	2030	Phase Total
GR	С	\$0	\$13,000	\$0	\$0	\$0	\$0	\$0	\$13,000
FY TOT	AL:	\$0	\$13,000	\$0	\$0	\$0	\$0	\$0	\$13,000

From MP 4.770 To 4.900 INSTALL GUARDRAIL ON KY-11 IN KNOX Knox **KY-11** On NHS Description: NO

COUNTY

Type of Work: SAF-GUARDRAIL(P)

Item#: 11-4373.00 Parent#: 11-4373.00 Length Bridge ID:

Plan Year: 2020 Parent Year: 2020 0.13

Item#:

FUND	PH	2024	2025	2026	2027	2028	2029	2030	Phase Total
GR	С	\$0	\$28,000	\$0	\$0	\$0	\$0	\$0	\$28,000
FY TOT	AL:	\$0	\$28,000	\$0	\$0	\$0	\$0	\$0	\$28,000

Knox **KY-11** From MP 5.350 To 5.360 On NHS Description: INSTALL GUARDRAIL ON KY-11 IN KNOX

COUNTY NO

SAF-GUARDRAIL(P) Type of Work:

11-4374.00 Parent#: 11-4374.00 Length Bridge ID:

2020 Parent Year: 2020 0.01 Plan Year:

FUND	РН	2024	2025	2026	2027	2028	2029	2030	Phase Total
GR	С	\$0	\$3,000	\$0	\$0	\$0	\$0	\$0	\$3,000
FY TOT	AL:	\$0	\$3,000	\$0	\$0	\$0	\$0	\$0	\$3,000

From MP 17.550 To 17.570 **KY-11** INSTALL GUARDRAIL ON KY-11 IN KNOX Knox On NHS Description:

COUNTY NO

Type of Work: SAF-GUARDRAIL(P)

Item#: 11-4376.00 Parent#: 11-4376.00 Length **Bridge ID:**

Plan Year: 2020 Parent Year: 2020 0.02

FUND	РН	2024	2025	2026	2027	2028	2029	2030	Phase Total
GR	С	\$0	\$5,000	\$0	\$0	\$0	\$0	\$0	\$5,000
FY TOT	AL:	\$0	\$5,000	\$0	\$0	\$0	\$0	\$0	\$5,000

Knox KY-11 From MP 21.320 To 21.350 On NHS Description: INSTALL GUARDRAIL ON KY-11 IN KNOX

COUNTY

NO Type of Work: SAF-GUARDRAIL(P)

Bridge ID: Item#: 11-4377.00 Parent#: 11-4377.00 Length

Plan Year: 2020 Parent Year: 2020 0.03

FUND PH 2024 2025 2026 2027 2028 2029 2030 **Phase Total** С \$0 \$7,000 \$0 \$0 \$0 \$0 \$0 \$7,000 GR **FY TOTAL:** \$0 \$7,000 \$0 \$0 \$0 \$0 \$0 \$7,000

KENTUCKY TRANSPORTATION CABINET SIX YEAR HIGHWAY PLAN

FY - 2024 THRU FY - 2030

Knox **KY-229** From MP 8.070 To 8.100 On NHS Description: INSTALL GUARDRAIL ON KY-229 IN KNOX

COUNTY NO

Type of Work: SAF-GUARDRAIL(P)

Item#: 11-4378.00 Parent#: 11-4378.00 Length Bridge ID: Plan Year: 2020 Parent Year: 2020 0.03

FUND PH 2024 2025 2026 2027 2028 2029 2030 **Phase Total** GR С \$0 \$7,000 \$0 \$0 \$0 \$0 \$0 \$7,000 FY TOTAL: \$0 \$7,000 \$0 \$0 \$0 \$0 \$0 \$7,000

KY-3438 Knox From MP 3.450 To 3.500 On NHS Description: INSTALL GUARDRAIL ON KY-3438 IN KNOX

> COUNTY NO

Type of Work: SAF-GUARDRAIL(P)

11-4379.00 Parent#: 11-4379.00 Bridge ID: Item#: Length

Plan Year: 2020 Parent Year: 2020 0.05

\$0

2020 Parent Year:

FY TOTAL:

Plan Year:

FUND	РН	2024	2025	2026	2027	2028	2029	2030	Phase Total
GR	С	\$0	\$11,000	\$0	\$0	\$0	\$0	\$0	\$11,000
FY TOT	AL:	\$0	\$11,000	\$0	\$0	\$0	\$0	\$0	\$11,000

KY-11 From MP 4.750 To 4.890 INSTALL GUARDRAIL ON KY-11 IN KNOX **Knox** On NHS Description: NO

COUNTY

Type of Work: SAF-GUARDRAIL(P) Bridge ID:

11-4405.00 11-4405.00 Parent#: Item# Length 2020 Plan Year: 2020 Parent Year: 0.14

\$0

2024 2025 2026 2027 2028 2029 2030 FUND PH **Phase Total** С \$0 \$0 \$29,000 \$0 \$0 \$0 \$0 \$29,000 GR

\$0

Knox **KY-11** From MP 18.860 To 19.060 On NHS Description: INSTALL GUARDRAIL ON KY-11 IN KNOX COUNTY

NO

\$0

\$0

\$0

\$29,000

SAF-GUARDRAIL(P) Type of Work:

0.20

\$29,000

Item#: 11-4406.00 Parent#: 11-4406.00 Length Bridge ID:

2020

2024 2027 2030 FUND PH 2025 2026 2028 2029 Phase Total С \$44,000 GR \$0 \$0 \$44,000 \$0 \$0 \$0 \$0 \$0 \$0 \$0 \$0 \$0 \$44,000 **FY TOTAL:** \$0 \$44.000

From MP 2.471 To 2.477 BRIDGE PROJECT IN KNOX COUNTY ON **KY-225** On NHS Description: Knox

(061B00035N) KY-225 AT BRUSH CREEK NO

Type of Work: AM-BRIDGE (P)

Item#: 11-10200.00 Parent#: 11-10200.00 Length Bridge ID: 061B00035N Plan Year: 2022 Parent Year: 2022 0.01

FUND	PH	2024	2025	2026	2027	2028	2029	2030	Phase Total
FBP	D	\$71,500	\$0	\$0	\$0	\$0	\$0	\$0	\$71,500
FBP	С	\$715,000	\$0	\$0	\$0	\$0	\$0	\$0	\$715,000
FY TOT	AL:	\$786,500	\$0	\$0	\$0	\$0	\$0	\$0	\$786,500

From MP 4.537 To 4.547

On NHS Description:

BRIDGE PROJECT IN KNOX COUNTY ON

(061B00056N) KY-223 AT ROAD FK STINKING

CREEK

Type of Work: AM-BRIDGE (P)

Item#:

Knox

11-10201.00 Parent#:

KY-223

11-10201.00 Length

NO

Bridge ID:

061B00056N

0.01 Plan Year: 2022 Parent Year: 2022

FUND	РН	2024	2025	2026	2027	2028	2029	2030	Phase Total
BRX	D	\$0	\$0	\$0	\$0	\$0	\$124,200	\$0	\$124,200
BRX	С	\$0	\$0	\$0	\$0	\$0	\$828,000	\$0	\$828,000
FY TOT	AL:	\$0	\$0	\$0	\$0	\$0	\$952,200	\$0	\$952,200

NO

Knox KY-3436

From MP 5.332 To 5.350

On NHS Description:

BRIDGE PROJECT IN KNOX COUNTY ON (061B00093N) KY-3436 AT E.FK.LYNN CAMP

Type of Work: AM-BRIDGE (P)

Item#:

11-10204.00 Parent#:

11-10204.00 Length Bridge ID:

061B00093N

Plan Year: 2022 Parent Year: 2022 0.02

FUND	РН	2024	2025	2026	2027	2028	2029	2030	Phase Total
BRZ	D	\$0	\$0	\$0	\$0	\$0	\$110,074	\$0	\$110,074
BRZ	С	\$0	\$0	\$0	\$0	\$0	\$733,824	\$0	\$733,824
FY TOT	AL:	\$0	\$0	\$0	\$0	\$0	\$843.898	\$0	\$843.898

Knox CR-1532 From MP 0.011 To 0.021

On NHS Description:

BRIDGE PROJECT IN KNOX COUNTY ON

(061C00073N) CR-1532 AT STINKING CREEK

NO Type of Work:

AM-BRIDGE (P)

Item#:

11-10205.00 Parent#:

11-10205.00

Length

Bridge ID: 061C00073N

Plan Year: 2022 Parent Year: 2022 0.01

FUND	РН	2024	2025	2026	2027	2028	2029	2030	Phase Total
FBP2	D	\$0	\$0	\$0	\$80,000	\$0	\$0	\$0	\$80,000
FBP2	С	\$0	\$0	\$0	\$800,000	\$0	\$0	\$0	\$800,000
FY TOT	AL:	\$0	\$0	\$0	\$880,000	\$0	\$0	\$0	\$880,000

Larue

KY-210

From MP 5.011 To 5.039

On NHS Description:

BRIDGE PROJECT IN LARUE COUNTY ON

(062B00034R) KY-210 AT NORTH FORK NOLIN

RIVER

Type of Work: AM-BRIDGE (P)

Item#: Plan Year: 4-10058.00 Parent#:

2022 Parent Year:

4-10058.00 Length

0.03

2022

Bridge ID:

NO

FUND	РН	2024	2025	2026	2027	2028	2029	2030	Phase Total
BRX	D	\$0	\$0	\$160,000	\$0	\$0	\$0	\$0	\$160,000
BRX	С	\$0	\$0	\$1,600,000	\$0	\$0	\$0	\$0	\$1,600,000
FY TOT	AL:	\$0	\$0	\$1,760,000	\$0	\$0	\$0	\$0	\$1,760,000

I -65 Larue

From MP 74.622 To 78.661

On NHS Description:

ADDRESS CONDITION OF I-065 FROM

YES

MILEPOINT 74.622 TO MILEPOINT 78.661

Type of Work: Bridge ID:

AM-PAVEMENT (INT)(P)

Item#: 4-20045.00 Parent#: 4-20045.00 Length Plan Year: 2024 Parent Year: 2024 4.04

FUND	РΗ	2024	2025	2026	2027	2028	2029	2030	Phase Total
NHPM	D	\$0	\$0	\$200,000	\$0	\$0	\$0	\$0	\$200,000
NHPM	С	\$0	\$0	\$1,800,000	\$0	\$0	\$0	\$0	\$1,800,000
FY TOT	AL:	\$0	\$0	\$2,000,000	\$0	\$0	\$0	\$0	\$2,000,000

Laurel KY-2041 INSTALL GUARDRAIL ON KY-2041 IN From MP 0.750 To 0.850 On NHS Description:

LAUREL COUNTY NO

SAF-GUARDRAIL(P) Type of Work: Bridge ID:

Length Item#: 11-4380.00 Parent#: 11-4380.00 Plan Year: 2020 Parent Year: 2020 0.10

FUND PH 2024 2025 2026 2027 2028 2029 2030 **Phase Total** С \$0 \$22,000 \$0 \$0 \$0 \$0 \$0 \$22,000 GR FY TOTAL: \$0 \$22,000 \$0 \$0 \$0 \$0 \$0 \$22,000

KY-312 From MP 4.620 To 4.680 Laurel On NHS Description: INSTALL GUARDRAIL ON KY-312 IN LAUREL

> COUNTY NO

Type of Work: SAF-GUARDRAIL(P)

11-4381.00 Parent#: Item#: 11-4381.00 Length Bridge ID:

Plan Year: 2020 Parent Year: 2020 0.06

\$0

2020 Parent Year:

FY TOTAL:

Plan Year:

FUND	РН	2024	2025	2026	2027	2028	2029	2030	Phase Total
GR	С	\$0	\$13,000	\$0	\$0	\$0	\$0	\$0	\$13,000
FY TOT	AL:	\$0	\$13,000	\$0	\$0	\$0	\$0	\$0	\$13,000

KY-312 From MP 6.070 To 6.150 INSTALL GUARDRAIL ON KY-312 IN LAUREL Laurel On NHS Description: NO

COUNTY

Type of Work: SAF-GUARDRAIL(P)

Item# 11-4382.00 Parent#: 11-4382.00 Length Bridge ID:

Plan Year: 2020 Parent Year: 2020 0.08 2024 2025 2027 2028 2029 2030 FUND PH 2026 **Phase Total** \$17,000 \$0 \$0 \$17,000 GR C \$0 \$0 \$0 \$0

\$0

KY-312 INSTALL GUARDRAIL ON KY-312 IN LAUREL Laurel From MP 6.180 To 6.220 On NHS Description:

> COUNTY NO

\$0

\$0

\$0

\$17,000

Type of Work: SAF-GUARDRAIL(P)

0.04

\$0

Item#: 11-4383.00 Parent#: 11-4383.00 Length Bridge ID: 2020

\$17,000

2024 2030 FUND PH 2025 2026 2027 2028 2029 **Phase Total** GR С \$0 \$8,000 \$0 \$0 \$0 \$0 \$0 \$8,000 \$0 \$0 **FY TOTAL:** \$8.000 \$0 \$0 \$0 \$0 \$8,000

INSTALL GUARDRAIL ON KY-363 IN LAUREL KY-363 From MP 2.780 To 3.450 Laurel On NHS Description:

COUNTY NO

Type of Work: SAF-GUARDRAIL(P)

Item#: 11-4407.00 Parent#: 11-4407.00 Length Bridge ID:

Plan Year: 2020 Parent Year: 2020 0.67

FUND	РН	2024	2025	2026	2027	2028	2029	2030	Phase Total
GR	С	\$0	\$0	\$142,000	\$0	\$0	\$0	\$0	\$142,000
FY TOT	AL:	\$0	\$0	\$142,000	\$0	\$0	\$0	\$0	\$142,000

Laurel KY-490 From MP 11.502 To 11.509 On NHS Description: BRIDGE PROJECT IN LAUREL COUNTY ON (063B00004N) KY-490 AT ROCKCASTLE Rockcastle KY-490 From MP 0.000 To 0.031 NO

RIVER

Type of Work: AM-BRIDGE (P) Bridge ID: 063B00004N Item# 11-10042.00 Parent#: 11-10042.00 Length

Plan Year: 2018 Parent Year: 2018 0.04 Bridge ID:

FUND	РΗ	2024	2025	2026	2027	2028	2029	2030	Phase Total
BRX	D	\$0	\$0	\$0	\$0	\$0	\$193,752	\$0	\$193,752
FY TOT	AL:	\$0	\$0	\$0	\$0	\$0	\$193,752	\$0	\$193,752

NO

Laurel KY-472

From MP 9.939 To 9.963

On NHS Description:

BRIDGE PROJECT IN LAUREL COUNTY ON

(063B00062N) KY-472 AT S.FK.ROCKCASTLE

RVR

Type of Work: AM-BRIDGE (P)

Item#:

11-10209.00 Parent#:

11-10209.00 Length

063B00062N

Plan Year:

0.02 2022

Bridge ID:

2022 Parent Year:

FUND	РН	2024	2025	2026	2027	2028	2029	2030	Phase Total
BRZ	D	\$0	\$0	\$0	\$0	\$0	\$0	\$102,000	\$102,000
BRZ	С	\$0	\$0	\$0	\$0	\$0	\$0	\$1,020,000	\$1,020,000
FY TOT	AL:	\$0	\$0	\$0	\$0	\$0	\$0	\$1,122,000	\$1,122,000

NO

2027

YES

KY-552 Laurel

From MP 4.860 To 4.872

On NHS Description:

BRIDGE PROJECT IN LAUREL COUNTY ON

(063B00101N) KY-552 AT LITTLE LAUREL

RIVER

Type of Work: AM-BRIDGE (P)

Item#:

11-10211.00 Parent#:

2025

Bridge ID:

063B00101N

11-10211.00 Length Plan Year: 2022 Parent Year: 2022 0.01

FUND PH

\$0

\$0

\$0

2024

2026

\$0

\$0

2030 2028 2029 **Phase Total** \$0 \$0 \$0 \$87,516 \$87,516

\$0

\$0

BRZ D

FY TOTAL:

Plan Year:

Laurel

С BRZ

> \$0 From MP 20.200 To 22.041

\$0

\$0

On NHS Description:

\$0

\$0

ADDRESS CONDITION OF KY-192 FROM

\$583,440

\$670,956

\$583,440

\$670,956

MILEPOINT 20.2 TO MILEPOINT 22.041 AM-PAVEMENT (PRI)(P)

Type of Work:

Item#:

11-20038.00 Parent#:

KY-192

2024 Parent Year:

11-20038.00 2024

Length 1.84

\$0

\$0

\$0

Bridge ID:

FUND	PH	2024	2025	2026	2027	2028	2029	2030	Phase Total
NHPM	D	\$0	\$0	\$275,000	\$0	\$0	\$0	\$0	\$275,000
NHPM	С	\$0	\$0	\$5,225,000	\$0	\$0	\$0	\$0	\$5,225,000
FY TOT	AL:	\$0	\$0	\$5,500,000	\$0	\$0	\$0	\$0	\$5,500,000

HR-9006 Laurel

From MP 4.170 To 8.800

On NHS Description:

ADDRESS CONDITION OF HAL ROGERS DANIEL BOONE PARKWAY FROM MILEPOINT

4.169 TO MILEPOINT 8.8

YES

Type of Work: PAVEMENT REHAB-PRK(P)

Item#: 11-22196.00 Parent#: 11-22196.00 Length

Plan Year:

2022 Parent Year:

4.63 2022

Bridge ID:

FUND	РН	2024	2025	2026	2027	2028	2029	2030	Phase Total
STP4	D	\$0	\$0	\$0	\$0	\$0	\$0	\$321,151	\$321,151
STP4	С	\$0	\$0	\$0	\$0	\$0	\$0	\$2,890,363	\$2,890,363
FY TOT	AL:	\$0	\$0	\$0	\$0	\$0	\$0	\$3,211,514	\$3,211,514

YES

Laurel HR-9006 From MP 8.800 To 10.593

11-22197.00

On NHS Description:

ADDRESS CONDITION OF HAL ROGERS DANIEL BOONE PARKWAY FROM MILEPOINT

8.8 TO MILEPOINT 10.593 AM-PAVEMENT (PKY)(P)

Type of Work:

Item#: Plan Year:

2022 Parent Year:

11-22197.00 Parent#:

Length 2022 1.79

Bridge ID:

FUND	РΗ	2024	2025	2026	2027	2028	2029	2030	Phase Total
NHPM	D	\$0	\$56,000	\$0	\$0	\$0	\$0	\$0	\$56,000
NHPM	С	\$0	\$504,000	\$0	\$0	\$0	\$0	\$0	\$504,000
FY TOT	AL:	\$0	\$560,000	\$0	\$0	\$0	\$0	\$0	\$560,000

INSTALL GUARDRAIL ON KY-644 IN Lawrence **KY-644** From MP 2.050 To 2.400 On NHS Description:

> LAWRENCE COUNTY NO

Type of Work: SAF-GUARDRAIL(P)

Bridge ID: Item#: 12-4399.00 Parent#: 12-4399.00 Length

Plan Year: 2020 Parent Year: 2020 0.35

FUND	РН	2024	2025	2026	2027	2028	2029	2030	Phase Total
GR	С	\$0	\$74,000	\$0	\$0	\$0	\$0	\$0	\$74,000
FY TOT	AL:	\$0	\$74,000	\$0	\$0	\$0	\$0	\$0	\$74,000

INSTALL GUARDRAIL ON KY-644 IN KY-644 Lawrence From MP 2.400 To 2.820 On NHS Description:

LAWRENCE COUNTY NO

Type of Work: SAF-GUARDRAIL(P)

Item#: 12-4400.00 Parent#: 12-4400.00 Length Bridge ID:

2020 Parent Year: Plan Year: 2020 0.42

FUND	РН	2024	2025	2026	2027	2028	2029	2030	Phase Total
GR	С	\$0	\$89,000	\$0	\$0	\$0	\$0	\$0	\$89,000
FY TOT	AL:	\$0	\$89,000	\$0	\$0	\$0	\$0	\$0	\$89,000

Lawrence KY-1690 From MP 5.000 To 5.350 On NHS Description: INSTALL GUARDRAIL ON KY-1690 IN

LAWRENCE COUNTY NO

Type of Work: SAF-GUARDRAIL(P)

Item#: 12-4436.00 Parent#: 12-4436.00 Length Bridge ID:

Plan Year: 2020 Parent Year: 2020 0.35

FUND	РН	2024	2025	2026	2027	2028	2029	2030	Phase Total
GR	С	\$0	\$0	\$74,000	\$0	\$0	\$0	\$0	\$74,000
FY TOT	AL:	\$0	\$0	\$74,000	\$0	\$0	\$0	\$0	\$74,000

Lawrence KY-581 From MP 9.450 To 9.550 On NHS Description: REPLACE THE GEORGES CREEK BRIDGE.

(12CCN) (2020CCN) (2022CCR) NO

AM-BRIDGE (P) Type of Work:

Item#: 12-8701.00 Parent#: 12-8701.00 Bridge ID: 064B00049N Length

2012 Parent Year: 2012 Plan Year: 0.10

F	UND	РН	2024	2025	2026	2027	2028	2029	2030	Phase Total
Е	BRX	С	\$1,950,000	\$0	\$0	\$0	\$0	\$0	\$0	\$1,950,000
F١	TOT.	AL:	\$1,950,000	\$0	\$0	\$0	\$0	\$0	\$0	\$1,950,000

KY-644 From MP 1.468 To 1.558 BRIDGE PROJECT IN LAWRENCE COUNTY Lawrence On NHS Description:

ON (064B00038N) KY-644 AT LEVISA FORK NO

Type of Work: AM-BRIDGE (P)

Item#: 12-10016.00 Parent#: 12-10016.00 Length Bridge ID: 064B00038N

Plan Year: 2018 Parent Year: 2018 0.09

FUND	РН	2024	2025	2026	2027	2028	2029	2030	Phase Total
BRX	D	\$2,028,060	\$0	\$0	\$0	\$0	\$0	\$0	\$2,028,060
BRX	С	\$771,940	\$0	\$0	\$0	\$0	\$0	\$0	\$771,940
FY TOT	AL:	\$2,800,000	\$0	\$0	\$0	\$0	\$0	\$0	\$2,800,000

From MP 10.848 To 10.870 Lawrence **KY-32** On NHS Description: BRIDGE PROJECT IN LAWRENCE COUNTY ON (064B00018N) KY-32 AT HOOD CREEK

NO Type of Work: AM-BRIDGE (P)

12-10111.00 Parent#: 12-10111.00 Length Bridge ID: 064B00018N

Item#: Plan Year: 2022 Parent Year: 2022 0.02

FUI	ND	РΗ	2024	2025	2026	2027	2028	2029	2030	Phase Total
BF	RX	D	\$0	\$0	\$0	\$0	\$299,494	\$0	\$0	\$299,494
FY 7	тот	AL:	\$0	\$0	\$0	\$0	\$299,494	\$0	\$0	\$299,494

Phase Total

\$0

\$0

\$15,000

\$285,000

\$300,000

KENTUCKY TRANSPORTATION CABINET SIX YEAR HIGHWAY PLAN

FY - 2024 THRU FY - 2030

NO

Lawrence **KY-32** From MP 10.093 To 10.135 On NHS Description:

BRIDGE PROJECT IN LAWRENCE COUNTY

ON (064B00019N) KY-32 AT BLAINE CREEK

Type of Work: AM-BRIDGE (P)

Item#:

12-10112.00 Parent#:

12-10112.00

Length

Bridge ID:

064B00019N

Plan Year: 2022 Parent Year: 2022 0.04

FUND	РН	2024	2025	2026	2027	2028	2029	2030	Phase Total
BRX	D	\$0	\$0	\$0	\$0	\$0	\$479,411	\$0	\$479,411
FBP2	С	\$0	\$0	\$0	\$0	\$0	\$3,196,073	\$0	\$3,196,073
FY TOT	AL:	\$0	\$0	\$0	\$0	\$0	\$3,675,484	\$0	\$3,675,484

KY-1 From MP 0.000 To 0.014 Lawrence

On NHS Description:

BRIDGE PROJECT IN LAWRENCE COUNTY

ON (064B00027N) KY-1 AT DRY FORK CREEK NO

AM-BRIDGE (P) Type of Work:

Item#:

12-10113.00 Parent#:

12-10113.00 Length Bridge ID:

Plan Year:	2022	Parent Year:	2022	0.01	

FUND	РН	2024	2025	2026	2027	2028	2029	2030	Phase Total
BRX	D	\$0	\$0	\$0	\$0	\$0	\$368,712	\$0	\$368,712
FBP2	С	\$0	\$0	\$0	\$0	\$0	\$2,458,080	\$0	\$2,458,080
FY TOT	AL:	\$0	\$0	\$0	\$0	\$0	\$2,826,792	\$0	\$2,826,792

NO

Lawrence KY-2037 From MP 2.367 To 2.387

On NHS Description:

BRIDGE PROJECT IN LAWRENCE COUNTY

ON (064B00069N) KY-2037 AT GRIFFITH

CREEK

AM-BRIDGE (P) Type of Work:

Item#: 12-10115.00 Parent#: 12-10115.00 Length

Plan Year:

2022 Parent Year:

2022 0.02

Bridge ID: 064B00069N

2024 2025 2026 2027 2028 2029 2030 **Phase Total** FUND PH FBP D \$0 \$0 \$0 \$0 \$83,000 \$0 \$0 \$83,000 FY TOTAL: \$0 \$0 \$0 \$0 \$83,000 \$0 \$0 \$83,000

NO

Lawrence **KY-32**

From MP 21.000 To 23.000

On NHS Description:

ADDRESS CONDITION OF KY-32 FROM

MILEPOINT 21 TO MILEPOINT 23

Type of Work: AM-PAVEMENT (PRI)(P)

\$0

\$0

Bridge ID:

Item#:

STP4

FY TOTAL:

12-22351.00 Parent#:

12-22351.00

\$0

\$0

Length

Plan Year: 2022 Parent Year: 2022 2.00 2024 2025 2026 2027 2029 2030 FUND PH 2028 STP4 D \$0 \$0 \$0 \$15,000 \$0 \$0 \$0

\$0

\$0

Lawrence

С

KY-201 From MP 5.000 To 10.900

On NHS Description:

ADDRESS CONDITION OF KY-201 FROM

MILEPOINT 5 TO MILEPOINT 10.9

\$0

\$0

Type of Work:

AM-PAVEMENT (PRI)(P)

Item#: Plan Year:

2022 Parent Year:

12-22352.00 Parent#:

\$0

\$0

12-22352.00 2022

5.90

Length

NO

\$285,000

\$300,000

Bridge ID:

FUND	РΗ	2024	2025	2026	2027	2028	2029	2030	Phase Total
NHPM	D	\$0	\$0	\$0	\$0	\$481,833	\$0	\$0	\$481,833
NHPM	С	\$0	\$0	\$0	\$0	\$9,154,833	\$0	\$0	\$9,154,833
FY TOT	AL:	\$0	\$0	\$0	\$0	\$9,636,666	\$0	\$0	\$9,636,666

\$300,000

\$0

KENTUCKY TRANSPORTATION CABINET SIX YEAR HIGHWAY PLAN FY - 2024 THRU FY - 2030

NO

Lawrence KY-201 From MP 5.000 To 10.900

On NHS Description:

REPAVE KY 201 FROM MP 5.0 TO 10.9

(2020CCN)

PAVEMENT REHAB-INT(P) Type of Work:

Item#: Plan Year: 12-80103.00 Parent#:

2020 Parent Year:

12-80103.00

2020

Length 5.90

Bridge ID:

FUND	РН	2024	2025	2026	2027	2028	2029	2030	Phase Total
STP4	С	\$0	\$0	\$675,000	\$0	\$0	\$0	\$0	\$675,000
FY TOT	AL:	\$0	\$0	\$675,000	\$0	\$0	\$0	\$0	\$675,000

NO

Lawrence KY-32 From MP 21.000 To 23.000

On NHS Description:

REPAVE KY 32 FROM MP 21.0 TO 23.0

(2020CCN)

Type of Work: PAVEMENT REHAB-INT(P)

Item#: Plan Year:

FY TOTAL:

12-80104.00 Parent#:

\$300,000

12-80104.00

Length

\$0

Bridge ID:

Plan Ye	ar:	2020 Pa	rent Year:	2020 2.00					
FUND	РΗ	2024	2025	2026	2027	2028	2029	2030	Phase Total
STP4	С	\$300,000	\$0	\$0	\$0	\$0	\$0	\$0	\$300,000

CS-1005 Lee

From MP 0.030 To 0.036

\$0

On NHS Description:

\$0

BRIDGE PROJECT IN LEE COUNTY ON

\$0

(065C00024N) SILVER CREEK RD AT SILVER

CREEK

\$0

Type of Work:

AM-BRIDGE (P)

Item#:

10-10051.00 Parent#:

10-10051.00 Length Bridge ID:

065C00024N

Plan Year:

2022 Parent Year:

2022 0.01

FUND	РН	2024	2025	2026	2027	2028	2029	2030	Phase Total
BRZ	D	\$0	\$0	\$0	\$0	\$0	\$53,724	\$0	\$53,724
BRZ	С	\$0	\$0	\$0	\$0	\$0	\$358,160	\$0	\$358,160
FY TOT	AL:	\$0	\$0	\$0	\$0	\$0	\$411,884	\$0	\$411,884

NO

NO

US-421 Leslie

From MP 18.423 To 18.437

On NHS Description:

ADDRESS DEFICIENCIES OF BRIDGE OVER MUNCY CREEK ON US 421 0.5 MILE SOUTH

OF TAYLOR MORGAN ROAD (CR 1090).

(066B00006N)

Type of Work: AM-BRIDGE (P)

Item#:

11-1095.00 Parent#:

11-1095.00

Bridge ID:

Plan Year:

2014 Parent Year:

Length 2014 0.01

066B00006N

FUND	РН	2024	2025	2026	2027	2028	2029	2030	Phase Total
BRZ	С	\$0	\$730,000	\$0	\$0	\$0	\$0	\$0	\$730,000
FY TOT	AL:	\$0	\$730,000	\$0	\$0	\$0	\$0	\$0	\$730,000

Leslie US-421 From MP 25.860 To 26.030

On NHS Description:

INSTALL GUARDRAIL ON US-421 IN LESLIE

COUNTY

Type of Work:

Bridge ID:

SAF-GUARDRAIL(P)

Item#:

11-4320.00 Parent#:

11-4320.00

Length

NO

Plan Year: 2020 Parent Year: 2020 0.17

FUND	РН	2024	2025	2026	2027	2028	2029	2030	Phase Total
GR	С	\$0	\$36,000	\$0	\$0	\$0	\$0	\$0	\$36,000
FY TOT	AL:	\$0	\$36,000	\$0	\$0	\$0	\$0	\$0	\$36,000

KENTUCKY TRANSPORTATION CABINET SIX YEAR HIGHWAY PLAN

FY - 2024 THRU FY - 2030

Leslie US-421 From MP 25.020 To 25.480 INSTALL GUARDRAIL ON US-421 IN LESLIE On NHS Description:

COUNTY NO

Type of Work: SAF-GUARDRAIL(P)

Item#: 11-4408.00 Parent#: 11-4408.00 Length Bridge ID: Plan Year: 2020 Parent Year: 2020 0.46

2024 2025 2026 2027 2028 2029 2030 **Phase Total** FUND PH С \$0 \$0 \$99,000 \$0 \$0 \$0 \$0 \$99,000 GR FY TOTAL: \$0 \$0 \$99,000 \$0 \$0 \$0 \$0 \$99,000

KY-2058 From MP 4.810 To 4.828 Leslie On NHS Description: BRIDGE PROJECT IN LESLIE COUNTY ON

(066B00028N) KY-2058 AT BEECH FORK NO

CREEK

Type of Work: AM-BRIDGE (P)

Item# 11-10212.00 Parent#: 11-10212.00 Bridge ID: 066B00028N Length Plan Year: 2022 Parent Year: 2022 0.02

FUND	РН	2024	2025	2026	2027	2028	2029	2030	Phase Total
FBP	D	\$0	\$0	\$0	\$0	\$0	\$0	\$192,550	\$192,550
FY TOT	AL:	\$0	\$0	\$0	\$0	\$0	\$0	\$192,550	\$192,550

Leslie **KY-699** From MP 1.955 To 1.979 On NHS Description: BRIDGE PROJECT IN LESLIE COUNTY ON (066B00033N) KY-699 AT CUTSHIN CREEK NO

> Type of Work: AM-BRIDGE (P)

066B00033N Item#: 11-10213.00 Parent#: 11-10213.00 Length Bridge ID:

Plan Year: 2022 Parent Year: 2022 0.02

FUND	РН	2024	2025	2026	2027	2028	2029	2030	Phase Total
BRX	D	\$0	\$0	\$0	\$0	\$0	\$139,277	\$0	\$139,277
FY TOT	AL:	\$0	\$0	\$0	\$0	\$0	\$139,277	\$0	\$139,277

Leslie KY-2057 From MP 0.009 To 0.023 On NHS Description: BRIDGE PROJECT IN LESLIE COUNTY ON (066B00055N) KY-2057 AT CUTSHIN CREEK

NO

Type of Work: AM-BRIDGE (P) Item#: 11-10214.00 Parent#: 11-10214.00 Length Bridge ID: 066B00055N

Plan Year: 2022 Parent Year: 2022 0.01

FUND PH 2024 2025 2026 2027 2028 2029 2030 **Phase Total** FBP2 \$0 \$0 D \$0 \$151,582 \$0 \$0 \$0 \$151,582 FBP2 C \$0 \$1,010,544 \$0 \$0 \$0 \$0 \$0 \$1,010,544 **FY TOTAL:** \$0 \$1,162,126 \$0 \$0 \$0 \$0 \$0 \$1,162,126

KY-1482 Leslie From MP 0.036 To 0.050 On NHS Description: BRIDGE PROJECT IN LESLIE COUNTY ON (066B00058N) KY-1482 AT HALS FORK NO

Type of Work: AM-BRIDGE (P)

Item#: 11-10215.00 Parent#: 11-10215.00 Length Bridge ID: 066B00058N

Plan Year: 2022 Parent Year: 2022 0.01

FUND	РН	2024	2025	2026	2027	2028	2029	2030	Phase Total
BRX	D	\$0	\$0	\$0	\$0	\$0	\$109,000	\$0	\$109,000
FY TOT	AL:	\$0	\$0	\$0	\$0	\$0	\$109,000	\$0	\$109,000

KENTUCKY TRANSPORTATION CABINET SIX YEAR HIGHWAY PLAN

FY - 2024 THRU FY - 2030

YES

Leslie HR-9006 From MP 35.929 To 44.040 On NHS Description:

ADDRESS CONDITION OF HAL ROGERS DANIEL BOONE PARKWAY FROM MILEPOINT

35.929 TO MILEPOINT 44.04

Type of Work:

AM-PAVEMENT (PKY)(P)

Item#: Plan Year: 11-22201.00 Parent#:

2022 Parent Year:

11-22201.00 Length

8.11

2022

Bridge ID:

FUND	РΗ	2024	2025	2026	2027	2028	2029	2030	Phase Total
NHPM	D	\$0	\$0	\$0	\$0	\$0	\$662,477	\$0	\$662,477
NHPM	С	\$0	\$0	\$0	\$0	\$0	\$5,962,291	\$0	\$5,962,291
FY TOT	AL:	\$0	\$0	\$0	\$0	\$0	\$6.624.768	\$0	\$6.624.768

YES

HR-9006 Leslie

From MP 44.040 To 51.026

On NHS Description:

ADDRESS CONDITION OF HAL ROGERS DANIEL BOONE PARKWAY FROM MILEPOINT

44.04 TO MILEPOINT 51.026

Type of Work:

AM-PAVEMENT (PKY)(P)

Item#: Plan Year: 11-22202.00 Parent#: 2022 Parent Year: 11-22202.00 Length 2022 6.99

Bridge ID:

FUND	РН	2024	2025	2026	2027	2028	2029	2030	Phase Total
NHPM	D	\$0	\$0	\$0	\$0	\$0	\$545,783	\$0	\$545,783
NHPM	С	\$0	\$0	\$0	\$0	\$0	\$4,912,043	\$0	\$4,912,043
FY TOT	AL:	\$0	\$0	\$0	\$0	\$0	\$5,457,826	\$0	\$5,457,826

NO

Leslie KY-1482 From MP 1.582 To 2.000

On NHS Description:

GUARDRAIL INSTALLATION ON BULL SKIN

RD MP 1.582-2 (2020CCN) GUARDRAIL REPLCMNT(P)

Type of Work:

Item#: 11-80108.00 Parent#: 11-80108.00 Bridge ID: Length

Plan Year:

2020 Parent Year:

2020 0.42

FUND	РН	2024	2025	2026	2027	2028	2029	2030	Phase Total
GR	С	\$0	\$50,000	\$0	\$0	\$0	\$0	\$0	\$50,000
FY TOT	AL:	\$0	\$50,000	\$0	\$0	\$0	\$0	\$0	\$50,000

Leslie KY-1807 From MP 0.089 To 3.567

On NHS Description:

GUARDRAIL INSTALLATION ON WOOTEN RD

MP 0.089-MP 3.567(2020CCN)

11-80109.00 Parent#:

11-80109.00 Length Bridge ID:

Type of Work: GUARDRAIL REPLCMNT(P)

Item#: Plan Year:

2020 Parent Year:

2020 3.48

NO

FUND	РН	2024	2025	2026	2027	2028	2029	2030	Phase Total
GR	С	\$0	\$150,000	\$0	\$0	\$0	\$0	\$0	\$150,000
FY TOT	ΓAL:	\$0	\$150,000	\$0	\$0	\$0	\$0	\$0	\$150,000

Letcher

KY-931

From MP 17.450 To 17.800

On NHS Description:

INSTALL GUARDRAIL ON KY-931 IN LETCHER COUNTY

NO

Type of Work: SAF-GUARDRAIL(P)

Bridge ID:

Item#: Plan Year: 12-4327.00 Parent#:

2020 Parent Year:

12-4327.00

Length 2020 0.35

FUND	РН	2024	2025	2026	2027	2028	2029	2030	Phase Total
GR	С	\$0	\$75,000	\$0	\$0	\$0	\$0	\$0	\$75,000
FY TOT	AL:	\$0	\$75,000	\$0	\$0	\$0	\$0	\$0	\$75,000

NO

Letcher KY-588 From MP 3.110 To 3.540

On NHS Description:

INSTALL GUARDRAIL ON KY-588 IN

LETCHER COUNTY

SAF-GUARDRAIL(P) Type of Work:

Bridge ID:

Item#: Plan Year: 12-4344.00 Parent#: 2020 Parent Year:

12-4344.00 Length 2020 0.43

FUND	РН	2024	2025	2026	2027	2028	2029	2030	Phase Total
GR	С	\$0	\$92,000	\$0	\$0	\$0	\$0	\$0	\$92,000
FY TOT	AL:	\$0	\$92,000	\$0	\$0	\$0	\$0	\$0	\$92,000

NO

KY-7 Letcher

From MP 27.350 To 27.560

On NHS Description:

INSTALL GUARDRAIL ON KY-7 IN LETCHER

\$0

\$44,000

COUNTY

Type of Work: SAF-GUARDRAIL(P)

\$0

Item#: Plan Year:

FY TOTAL:

12-4345.00 Parent#:

2020 Parent Year:

12-4345.00 Length

0.21

\$0

2020

Bridge ID:

FUND	РН	2024	2025	2026	2027	2028	2029	2030	Phase Total
GR	С	\$0	\$44,000	\$0	\$0	\$0	\$0	\$0	\$44,000

Letcher KY-931 From MP 16.430 To 16.490

\$44,000

On NHS Description:

\$0

INSTALL GUARDRAIL ON KY-931 IN

\$0

NO

Type of Work:

LETCHER COUNTY SAF-GUARDRAIL(P)

Item#: Plan Year:

Item#:

12-4346.00 Parent#:

2020 Parent Year:

\$0

12-4346.00 Length 2020 0.06

Bridge ID:

FUND	РН	2024	2025	2026	2027	2028	2029	2030	Phase Total
GR	С	\$0	\$13,000	\$0	\$0	\$0	\$0	\$0	\$13,000
FY TOT	AL:	\$0	\$13,000	\$0	\$0	\$0	\$0	\$0	\$13,000

Letcher **KY-1103** From MP 12.050 To 12.530

On NHS Description:

INSTALL GUARDRAIL ON KY-1103 IN

LETCHER COUNTY SAF-GUARDRAIL(P)

12-4358.00 Parent#: Plan Year:

2020 Parent Year:

12-4358.00 2020 0.48

Length

NO

Bridge ID:

Type of Work:

FUND	РН	2024	2025	2026	2027	2028	2029	2030	Phase Total
GR	С	\$0	\$102,000	\$0	\$0	\$0	\$0	\$0	\$102,000
FY TOT	AL:	\$0	\$102,000	\$0	\$0	\$0	\$0	\$0	\$102,000

NO

KY-1103 Letcher

From MP 12.530 To 13.010

On NHS Description:

INSTALL GUARDRAIL ON KY-1103 IN

LETCHER COUNTY

Type of Work: SAF-GUARDRAIL(P)

Bridge ID:

Item#: 12-4359.00 Parent#: 12-4359.00

Plan Year:

2020 Parent Year:

Length

2020 0.48

FUND	РН	2024	2025	2026	2027	2028	2029	2030	Phase Total
GR	С	\$0	\$102,000	\$0	\$0	\$0	\$0	\$0	\$102,000
FY TOT	AL:	\$0	\$102,000	\$0	\$0	\$0	\$0	\$0	\$102,000

NO

Letcher

KY-7

From MP 5.280 To 5.990

On NHS Description:

INSTALL GUARDRAIL ON KY-7 IN LETCHER

COUNTY

Type of Work:

SAF-GUARDRAIL(P)

Item#: Р

12-4360.00 Parent#:

Bridge ID:

12-4360.00 Length

CUND DU	2024	2025	202	6
lan Year: 2020		rent Year:	2020	0.71

FUND	РН	2024	2025	2026	2027	2028	2029	2030	Phase Total
GR	С	\$0	\$152,000	\$0	\$0	\$0	\$0	\$0	\$152,000
FY TOT	ΓAL:	\$0	\$152,000	\$0	\$0	\$0	\$0	\$0	\$152,000

Letcher KY-931 From MP 17.800 To 18.060 INSTALL GUARDRAIL ON KY-931 IN On NHS Description:

> LETCHER COUNTY NO

SAF-GUARDRAIL(P) Type of Work: Length Item#: 12-4361.00 Parent#: Bridge ID:

12-4361.00 Plan Year: 2020 Parent Year: 2020 0.26

FUND PH 2024 2025 2026 2027 2028 2029 2030 **Phase Total** GR С \$0 \$55,000 \$0 \$0 \$0 \$0 \$0 \$55,000 FY TOTAL: \$0 \$55,000 \$0 \$0 \$0 \$0 \$0 \$55,000

KY-931 Letcher From MP 18.200 To 18.250 On NHS Description: INSTALL GUARDRAIL ON KY-931 IN

> LETCHER COUNTY NO

Type of Work: SAF-GUARDRAIL(P)

Item#: 12-4362.00 Parent#: 12-4362.00 Length Bridge ID:

Plan Year: 2020 Parent Year: 2020 0.05

FUND	РН	2024	2025	2026	2027	2028	2029	2030	Phase Total
GR	С	\$0	\$11,000	\$0	\$0	\$0	\$0	\$0	\$11,000
FY TOT	AL:	\$0	\$11,000	\$0	\$0	\$0	\$0	\$0	\$11,000

From MP 1.260 To 1.660 INSTALL GUARDRAIL ON KY-588 IN Letcher **KY-588** On NHS Description:

LETCHER COUNTY NO

Type of Work: SAF-GUARDRAIL(P) Bridge ID:

Item#: 12-4380.00 Parent#: 12-4380.00 Length

Plan Year: 2020 Parent Year: 2020 0.40

FUND	РН	2024	2025	2026	2027	2028	2029	2030	Phase Total
GR	С	\$0	\$86,000	\$0	\$0	\$0	\$0	\$0	\$86,000
FY TOT	AL:	\$0	\$86,000	\$0	\$0	\$0	\$0	\$0	\$86,000

NO

KY-1103 Letcher From MP 10.480 To 10.870 On NHS Description: INSTALL GUARDRAIL ON KY-1103 IN

LETCHER COUNTY

SAF-GUARDRAIL(P) Type of Work:

Item#: 12-4402.00 Parent#: 12-4402.00 Bridge ID: Length

2020 Parent Year: 2020 0.39 Plan Year:

FUND	РН	2024	2025	2026	2027	2028	2029	2030	Phase Total
GR	С	\$0	\$82,000	\$0	\$0	\$0	\$0	\$0	\$82,000
FY TOT	AL:	\$0	\$82,000	\$0	\$0	\$0	\$0	\$0	\$82,000

KY-931 From MP 4.890 To 5.280 INSTALL GUARDRAIL ON KY-931 IN Letcher On NHS Description:

LETCHER COUNTY NO

Type of Work: SAF-GUARDRAIL(P)

Item#: 12-4403.00 Parent#: 12-4403.00 Length Bridge ID:

Plan Year: 2020 Parent Year: 2020 0.39

FUND PH 2024 2025 2026 2027 2028 2029 2030 **Phase Total** С \$82,000 GR \$0 \$82,000 \$0 \$0 \$0 \$0 \$0 **FY TOTAL:** \$0 \$82,000 \$0 \$0 \$0 \$0 \$0 \$82,000

Letcher KY-932 From MP 4.800 To 4.920 On NHS Description: INSTALL GUARDRAIL ON KY-932 IN

> LETCHER COUNTY NO

Type of Work: SAF-GUARDRAIL(P)

Bridge ID: Item#: 12-4404.00 Parent#: 12-4404.00 Length

Plan Year: 2020 Parent Year: 2020 0.12

FUND	РН	2024	2025	2026	2027	2028	2029	2030	Phase Total
GR	С	\$0	\$26,000	\$0	\$0	\$0	\$0	\$0	\$26,000
FY TOT	AL:	\$0	\$26,000	\$0	\$0	\$0	\$0	\$0	\$26,000

Letcher **KY-317** From MP 3.850 To 4.350 INSTALL GUARDRAIL ON KY-317 IN LETCHER On NHS Description:

COUNTY NO

SAF-GUARDRAIL(P) Type of Work:

Item#: 12-4437.00 Parent#: 12-4437.00 Length Bridge ID:

Plan Year: 2020 Parent Year: 2020 0.50

FUND	РΗ	2024	2025	2026	2027	2028	2029	2030	Phase Total
GR	С	\$0	\$0	\$107,000	\$0	\$0	\$0	\$0	\$107,000
FY TOT	AL:	\$0	\$0	\$107,000	\$0	\$0	\$0	\$0	\$107,000

KY-317 Letcher From MP 4.360 To 4.770 On NHS Description: INSTALL GUARDRAIL ON KY-317 IN LETCHER

> COUNTY NO

Type of Work: SAF-GUARDRAIL(P)

Item#: 12-4438.00 Parent#: 12-4438.00 Length Bridge ID:

Plan Year: 2020 Parent Year: 2020 0.41

FUND	РН	2024	2025	2026	2027	2028	2029	2030	Phase Total
GR	С	\$0	\$0	\$88,000	\$0	\$0	\$0	\$0	\$88,000
FY TOT	AL:	\$0	\$0	\$88,000	\$0	\$0	\$0	\$0	\$88,000

From MP 4.770 To 5.040 INSTALL GUARDRAIL ON KY-317 IN LETCHER Letcher **KY-317** On NHS Description:

COUNTY NO

Type of Work: SAF-GUARDRAIL(P)

Item#: 12-4439.00 Parent#: 12-4439.00 Length Bridge ID:

Plan Year: 2020 Parent Year: 2020 0.27

FUND	РН	2024	2025	2026	2027	2028	2029	2030	Phase Total
GR	С	\$0	\$0	\$57,000	\$0	\$0	\$0	\$0	\$57,000
FY TOT	AL:	\$0	\$0	\$57,000	\$0	\$0	\$0	\$0	\$57,000

Letcher KY-7 From MP 15.520 To 15.960 On NHS Description: INSTALL GUARDRAIL ON KY-7 IN LETCHER

COUNTY NO

SAF-GUARDRAIL(P) Type of Work:

Item#: 12-4440.00 Parent#: 12-4440.00 Length Bridge ID:

2020 Parent Year: 2020 0.44 Plan Year:

2024 2030 FUND PH 2025 2026 2027 2028 2029 **Phase Total** GR С \$0 \$0 \$94,000 \$0 \$0 \$0 \$0 \$94,000 \$0 \$94,000 **FY TOTAL:** \$0 \$94.000 \$0 \$0 \$0 \$0

From MP 17.700 To 18.010 INSTALL GUARDRAIL ON KY-7 IN LETCHER Letcher KY-7 On NHS Description:

COUNTY NO

Type of Work: SAF-GUARDRAIL(P)

Item#: 12-4441.00 Parent#: 12-4441.00 Length Bridge ID:

Plan Year: 2020 Parent Year: 2020 0.31

FUND	РН	2024	2025	2026	2027	2028	2029	2030	Phase Total
GR	С	\$0	\$0	\$67,000	\$0	\$0	\$0	\$0	\$67,000
FY TOT	AL:	\$0	\$0	\$67,000	\$0	\$0	\$0	\$0	\$67,000

Letcher KY-7 From MP 18.330 To 18.580 On NHS Description: INSTALL GUARDRAIL ON KY-7 IN LETCHER NO

COUNTY

Type of Work: SAF-GUARDRAIL(P)

Bridge ID: Item#: 12-4442.00 Parent#: 12-4442.00 Length

Plan Year: 2020 Parent Year: 2020 0.25

FUND PH 2024 2025 2026 2027 2028 2029 2030 **Phase Total** С \$0 \$0 \$53,000 \$0 \$0 \$0 \$0 \$53,000 GR **FY TOTAL:** \$0 \$0 \$53,000 \$0 \$0 \$0 \$0 \$53,000

KENTUCKY TRANSPORTATION CABINET SIX YEAR HIGHWAY PLAN

FY - 2024 THRU FY - 2030

Letcher KY-931 From MP 0.000 To 0.270 INSTALL GUARDRAIL ON KY-931 IN LETCHER On NHS Description:

COUNTY NO

SAF-GUARDRAIL(P) Type of Work:

Item#: 12-4443.00 Parent#: 12-4443.00 Length Bridge ID:

Plan Year: 2020 Parent Year: 2020 0.27

FUND	РН	2024	2025	2026	2027	2028	2029	2030	Phase Total
GR	С	\$0	\$0	\$59,000	\$0	\$0	\$0	\$0	\$59,000
FY TOT	AL:	\$0	\$0	\$59,000	\$0	\$0	\$0	\$0	\$59,000

KY-931 Letcher From MP 1.130 To 1.440 On NHS Description: INSTALL GUARDRAIL ON KY-931 IN LETCHER

> COUNTY NO

Type of Work: SAF-GUARDRAIL(P)

Item#: 12-4444.00 Parent#: 12-4444.00 Length Bridge ID:

Plan Year: 2020 Parent Year: 2020 0.31

FUND	РН	2024	2025	2026	2027	2028	2029	2030	Phase Total
GR	С	\$0	\$0	\$66,000	\$0	\$0	\$0	\$0	\$66,000
FY TOT	AL:	\$0	\$0	\$66,000	\$0	\$0	\$0	\$0	\$66,000

From MP 1.850 To 2.040 INSTALL GUARDRAIL ON KY-931 IN LETCHER Letcher KY-931 On NHS Description:

COUNTY NO

Type of Work: SAF-GUARDRAIL(P)

Item#: 12-4445.00 Parent#: 12-4445.00 Length Bridge ID:

Plan Year: 2020 Parent Year: 2020 0.19

FUND	РН	2024	2025	2026	2027	2028	2029	2030	Phase Total
GR	С	\$0	\$0	\$41,000	\$0	\$0	\$0	\$0	\$41,000
FY TOT	AL:	\$0	\$0	\$41,000	\$0	\$0	\$0	\$0	\$41,000

Letcher KY-931 From MP 3.620 To 3.970 On NHS Description: INSTALL GUARDRAIL ON KY-931 IN LETCHER

COUNTY NO

Type of Work: SAF-GUARDRAIL(P)

Item#: 12-4446.00 Parent#: 12-4446.00 Bridge ID: Length

2020 Parent Year: 2020 0.35 Plan Year:

FUND	РН	2024	2025	2026	2027	2028	2029	2030	Phase Total
GR	С	\$0	\$0	\$75,000	\$0	\$0	\$0	\$0	\$75,000
FY TOT	AL:	\$0	\$0	\$75,000	\$0	\$0	\$0	\$0	\$75,000

From MP 3.970 To 4.220 **KY-931** INSTALL GUARDRAIL ON KY-931 IN LETCHER Letcher On NHS Description:

COUNTY NO

Type of Work: SAF-GUARDRAIL(P)

Item#: 12-4447.00 Parent#: 12-4447.00 Length Bridge ID:

Plan Year: 2020 Parent Year: 2020 0.25

FUND	РН	2024	2025	2026	2027	2028	2029	2030	Phase Total
GR	С	\$0	\$0	\$54,000	\$0	\$0	\$0	\$0	\$54,000
FY TOT	AL:	\$0	\$0	\$54,000	\$0	\$0	\$0	\$0	\$54,000

Letcher KY-931 From MP 4.660 To 4.770 On NHS Description: INSTALL GUARDRAIL ON KY-931 IN LETCHER

COUNTY NO

Type of Work: SAF-GUARDRAIL(P)

Bridge ID: Item#: 12-4448.00 Parent#: 12-4448.00 Length

Plan Year: 2020 Parent Year: 2020 0.11

FUND	РН	2024	2025	2026	2027	2028	2029	2030	Phase Total
GR	С	\$0	\$0	\$25,000	\$0	\$0	\$0	\$0	\$25,000
FY TOT	AL:	\$0	\$0	\$25,000	\$0	\$0	\$0	\$0	\$25,000

Phase Total

\$44,133

\$294,216

\$338.349

KENTUCKY TRANSPORTATION CABINET SIX YEAR HIGHWAY PLAN FY - 2024 THRU FY - 2030

NO

Letcher KY-7

From MP 2.602 To 2.680

On NHS Description:

BRIDGE PROJECT IN LETCHER COUNTY ON (067B00038N) KY-7 AT CSX RR & N FRK KY

RIVER

Type of Work: AM-BRIDGE (P)

Item#:

12-10017.00 Parent#:

12-10017.00 Length

067B00038N

Plan Year:

2018

Bridge ID:

2018 Parent Year:

0.08

FUND	PH	2024	2025	2026	2027	2028	2029	2030	Phase Total
BRX	D	\$841,892	\$0	\$0	\$0	\$0	\$0	\$0	\$841,892
BRX	С	\$5,612,616	\$0	\$0	\$0	\$0	\$0	\$0	\$5,612,616
FY TOT	AL:	\$6,454,508	\$0	\$0	\$0	\$0	\$0	\$0	\$6,454,508

Letcher KY-805 From MP 4.186 To 4.194

2025

On NHS Description:

BRIDGE PROJECT IN LETCHER COUNTY ON

2030

\$0

\$0

\$0

(067B00023N) KY-805 AT POTTER FORK

NO

2027

NO

Type of Work: AM-BRIDGE (P)

\$0

\$0

\$0

12-10117.00 Parent#:

\$44,133

\$294,216

2024

12-10117.00 Length

2029

\$0

\$0

\$0

Item#:

2026

\$0

\$0

\$0

Bridge ID:

2028

Plan Year:

067B00023N

FUND

FBP

FBP

Letcher

2022 Parent Year:

2022 0.01

FY TOTAL:	\$338,349
------------------	-----------

PH

D

С

KY-931

From MP 8.799 To 8.819

\$0

\$0

\$0

On NHS Description:

\$0

\$0

\$0

BRIDGE PROJECT IN LETCHER COUNTY ON

(067B00053N) KY-931 AT N FORK KENTUCKY

RIVER

Type of Work:

AM-BRIDGE (P)

Item#:

12-10119.00 Parent#:

12-10119.00

Length

Bridge ID: 067B00053N

Plan Year:

2022 Parent Year:

2022 0.02

2024 2027 2029 FUND PH 2025 2026 2028 2030 **Phase Total** FBP2 \$0 \$0 \$0 \$0 \$0 \$199,037 \$0 \$199,037 D FBP2 С \$0 \$0 \$0 \$0 \$0 \$1,326,908 \$0 \$1,326,908 \$0 \$0 \$0 \$0 \$0 \$0 FY TOTAL: \$1,525,945 \$1,525,945

KY-803 Letcher

From MP 0.946 To 0.952

On NHS Description:

BRIDGE PROJECT IN LETCHER COUNTY ON (067B00091N) KY-803 AT MILLSTONE CREEK

12-10121.00 Parent#:

12-10121.00

Length

Type of Work: Bridge ID:

AM-BRIDGE (P)

Item#:

067B00091N

Plan Year:

2022 Parent Year:

2022

0.01

NO

FUND PH 2024 2025 2026 2027 2028 2029 2030 **Phase Total** \$94,248 BR7 D \$0 \$0 \$0 \$0 \$0 \$0 \$94,248 \$0 FBP2 С \$0 \$0 \$0 \$0 \$0 \$628,320 \$628,320 **FY TOTAL:** \$0 \$0 \$0 \$0 \$0 \$94.248 \$628.320 \$722.568

NO

Letcher

KY-2036

From MP 4.066 To 4.082

On NHS Description:

BRIDGE PROJECT IN LETCHER COUNTY ON (067B00094N) KY-2036 AT ROCKHOUSE

CREEK

AM-BRIDGE (P)

Item#:

12-10122.00 Parent#:

12-10122.00 Length Type of Work: Bridge ID:

Plan Year:

067B00094N

2022 Parent Year: 2022 0.02

FUND	РН	2024	2025	2026	2027	2028	2029	2030	Phase Total
BRX	D	\$0	\$0	\$0	\$0	\$0	\$173,880	\$0	\$173,880
BRX	С	\$0	\$0	\$0	\$0	\$0	\$0	\$1,159,200	\$1,159,200
FY TOT	AL:	\$0	\$0	\$0	\$0	\$0	\$173,880	\$1,159,200	\$1,333,080

Letcher KY-1862 From MP 1.294 To 1.310 BRIDGE PROJECT IN LETCHER COUNTY ON On NHS Description: NO

(067B00113N) KY-1862 AT NORTH FORK KY

RIVER

Type of Work: AM-BRIDGE (P) 067B00113N Bridge ID:

Item#: 12-10123.00 Parent#: 12-10123.00 Length 0.02 Plan Year: 2022 Parent Year: 2022

FUND	РН	2024	2025	2026	2027	2028	2029	2030	Phase Total
FBP	D	\$96,000	\$0	\$0	\$0	\$0	\$0	\$0	\$96,000
FBP	С	\$960,000	\$0	\$0	\$0	\$0	\$0	\$0	\$960,000
FY TOT	AL:	\$1,056,000	\$0	\$0	\$0	\$0	\$0	\$0	\$1,056,000

Letcher KY-1862 From MP 1.185 To 1.191 On NHS Description: BRIDGE PROJECT IN LETCHER COUNTY ON

(067B00118N) KY-1862 AT PINE CREEK NO

Type of Work: AM-BRIDGE (P) Bridge ID: 067B00118N 12-10124.00 Parent#: 12-10124.00 Length

Plan Year: 2022 Parent Year: 2022 0.01

Item#:

FUND	РН	2024	2025	2026	2027	2028	2029	2030	Phase Total
FBP	D	\$45,000	\$0	\$0	\$0	\$0	\$0	\$0	\$45,000
FBP	С	\$450,000	\$0	\$0	\$0	\$0	\$0	\$0	\$450,000
FY TOT	AL:	\$495,000	\$0	\$0	\$0	\$0	\$0	\$0	\$495,000

Letcher CR-1339 From MP 0.010 To 0.020 On NHS Description: REPLACE 067C00038N

NO Type of Work: AM-BRIDGE (P) Item#: 12-10145.00 Parent#: 99-65.22 Length Bridge ID: 067C00038N

Plan Year: 2024 Parent Year: 2024 0.01

2024 2025 2030 FUND PH 2026 2027 2028 2029 **Phase Total** BRX D \$0 \$0 \$155,000 \$0 \$0 \$0 \$0 \$155,000 BRX С \$0 \$0 \$0 \$0 \$0 \$0 \$1,450,000 \$1,450,000 \$0 **FY TOTAL:** \$0 \$1,605,000 \$0 \$0 \$0 \$0 \$1,605,000

KY-463 From MP 0.000 To 0.500 On NHS Description: INSTALL A GUARD RAIL ON KY 463 NEAR Letcher GORDON PARK (2020CCN) NO

GUARDRAIL REPLCMNT(P) Type of Work:

Item#: 12-80115.00 Parent#: 12-80115.00 Bridge ID: Length

Plan Year: 2020 Parent Year: 2020 0.50

FUI	ND	РΗ	2024	2025	2026	2027	2028	2029	2030	Phase Total
GI	R	С	\$0	\$0	\$11,000	\$0	\$0	\$0	\$0	\$11,000
FY 1	ГОТ	AL:	\$0	\$0	\$11,000	\$0	\$0	\$0	\$0	\$11,000

From MP 29.200 To 29.500 Lewis KY-8 On NHS Description: INSTALL GUARDRAIL ON KY-8 IN LEWIS COUNTY NO

Type of Work: SAF-GUARDRAIL(P)

Item#: 9-4324.00 Parent#: 9-4324.00 Length Bridge ID:

Plan Year: 2020 Parent Year: 2020 0.30

FUND	РН	2024	2025	2026	2027	2028	2029	2030	Phase Total
GR	С	\$0	\$0	\$64,000	\$0	\$0	\$0	\$0	\$64,000
FY TOT	AL:	\$0	\$0	\$64,000	\$0	\$0	\$0	\$0	\$64,000

NO

Lewis **KY-1068** From MP 0.018 To 0.024

On NHS Description:

ADDRESS DEFICIENCIES OF BRIDGE ON KY

1068 OVER LAUREL FORK (068B00058N)

Type of Work: AM-BRIDGE (P)

9-10099.00 Parent#:

9-10099.00

Length

Bridge ID:

068B00058N

Item#:

Plan Year: 2024 Parent Year: 2024 0.01

FUND	РН	2024	2025	2026	2027	2028	2029	2030	Phase Total
BRZ	D	\$0	\$0	\$0	\$0	\$0	\$0	\$102,564	\$102,564
BRZ	С	\$0	\$0	\$0	\$0	\$0	\$0	\$683,760	\$683,760
FY TOT	AL:	\$0	\$0	\$0	\$0	\$0	\$0	\$786,324	\$786,324

Lewis KY-9

From MP 0.000 To 8.048

On NHS Description:

ADDRESS CONDITION OF KY-9 FROM MILEPOINT 0 TO MILEPOINT 8.048

NO

Type of Work:

AM-PAVEMENT (PRI)(P)

Item#: Plan Year:

9-20029.00 Parent#: 2024 Parent Year: 9-20029.00 2024 8.05

Length

Bridge ID:

FUND	РН	2024	2025	2026	2027	2028	2029	2030	Phase Total
STP4	D	\$0	\$0	\$0	\$0	\$0	\$0	\$205,000	\$205,000
STP4	С	\$0	\$0	\$0	\$0	\$0	\$0	\$3,895,000	\$3,895,000
FY TOT	AL:	\$0	\$0	\$0	\$0	\$0	\$0	\$4,100,000	\$4,100,000

Lincoln **KY-78** From MP 5.760 To 5.796

On NHS Description:

BRIDGE PROJECT IN LINCOLN COUNTY ON

(069B00023N) KY-78 AT HANGING FORK

NO Type of Work:

Bridge ID:

AM-BRIDGE (P) 069B00023N

Item#: 8-10054.00 Parent#: Plan Year:

8-10054.00 Length

2022 Parent Year: 2022 0.04

FUND	РН	2024	2025	2026	2027	2028	2029	2030	Phase Total
FBP	D	\$0	\$330,000	\$0	\$0	\$0	\$0	\$0	\$330,000
FBP	С	\$0	\$3,300,000	\$0	\$0	\$0	\$0	\$0	\$3,300,000
FY TOT	AL:	\$0	\$3,630,000	\$0	\$0	\$0	\$0	\$0	\$3,630,000

Lincoln KY-3246

From MP 1.543 To 1.557

On NHS Description:

BRIDGE PROJECT IN LINCOLN COUNTY ON

(069B00068N) KY-3246 AT FALL LICK CREEK

NO Type of Work: AM-BRIDGE (P)

Item#: Plan Year: 8-10055.00 Parent#: 2022 Parent Year: 8-10055.00 2022

Length 0.01

Bridge ID:

069B00068N

FUND	РН	2024	2025	2026	2027	2028	2029	2030	Phase Total
BRX	D	\$0	\$0	\$0	\$0	\$0	\$0	\$81,994	\$81,994
BRX	С	\$0	\$0	\$0	\$0	\$0	\$0	\$546,624	\$546,624
FY TOT	AL:	\$0	\$0	\$0	\$0	\$0	\$0	\$628,618	\$628,618

Lincoln

US-27

From MP 17.526 To 18.155

On NHS Description:

ADDRESS CONDITION OF US-27 FROM MILEPOINT 17.526 TO MILEPOINT 18.155

YES Type of Work:

AM-PAVEMENT (PRI)(P)

Item#: Plan Year: 8-20016.00 Parent#:

8-20016.00 2024 Parent Year:

Length

0.63

2024

Bridge ID:

FUND	РН	2024	2025	2026	2027	2028	2029	2030	Phase Total
STP4	D	\$0	\$0	\$0	\$0	\$160,000	\$0	\$0	\$160,000
STP4	С	\$0	\$0	\$0	\$0	\$3,040,000	\$0	\$0	\$3,040,000
FY TOT	AL:	\$0	\$0	\$0	\$0	\$3,200,000	\$0	\$0	\$3,200,000

Phase Total

\$198,000

\$198,000

KENTUCKY TRANSPORTATION CABINET SIX YEAR HIGHWAY PLAN

FY - 2024 THRU FY - 2030

NO

Lincoln CR-1043 From MP 2.800 To 2.900

2020 Parent Year:

On NHS Description:

INSTALL GUARD RAIL ON GOSHEN RD AT

DIX RIVER BRIDGE (2020CCN)

Type of Work: SAF-GUARDRAIL(P)

Item#: Plan Year: 8-80110.00 Parent#:

8-80110.00

Length

2020

0.10

Bridge ID:

FUND	РН	2024	2025	2026	2027	2028	2029	2030	Phase Total
GR	С	\$0	\$25,000	\$0	\$0	\$0	\$0	\$0	\$25,000
FY TOT	AL:	\$0	\$25,000	\$0	\$0	\$0	\$0	\$0	\$25,000

KY-135 Livingston

From MP 12.055 To 12.101

On NHS Description:

BRIDGE PROJECT IN LIVINGSTON COUNTY

ON (070B00009N) KY-135 AT BUCK CREEK

Type of Work:

AM-BRIDGE (P)

NO

Item#: Plan Year:

FY TOTAL:

Livingston

1-10152.00 Parent#:

2022 Parent Year:

1-10152.00 Length

2022 0.05

070B00009N Bridge ID:

FUND PH 2024 2025 2026 2027 2028 2029 2030 **FBP** D \$0 \$0 \$0 \$0 \$0 \$0 \$198,000

\$0

1-24

From MP 29.500 To 33.664

\$0

On NHS Description:

\$0

ADDRESS CONDITION OF I-024 FROM MILEPOINT 29.543 TO MILEPOINT 33.88

\$198,000

\$0

YES

Type of Work: AM-PAVEMENT (INT)(P)

\$0

Item#: Plan Year: 1-20007.00 Parent#:

2018 Parent Year:

\$0

1-20007.00 Length 2018 4.16

Bridge ID:

FUND	РΗ	2024	2025	2026	2027	2028	2029	2030	Phase Total
NHPM	D	\$1,382,500	\$0	\$0	\$0	\$0	\$0	\$0	\$1,382,500
NHPM	С	\$12,442,500	\$0	\$0	\$0	\$0	\$0	\$0	\$12,442,500
FY TOT	AL:	\$13,825,000	\$0	\$0	\$0	\$0	\$0	\$0	\$13,825,000

YES

Logan US-68 From MP 1.308 To 1.376

On NHS Description:

BRIDGE PROJECT IN LOGAN COUNTY ON (071B00047N) US-68X AT RJC RAILROAD

Type of Work: AM-BRIDGE (P)

Item#: Plan Year: 3-10042.00 Parent#:

2022 Parent Year:

3-10042.00 2022

Length 0.07

Bridge ID:

FUND	РН	2024	2025	2026	2027	2028	2029	2030	Phase Total
FBP	D	\$0	\$0	\$0	\$0	\$0	\$0	\$925,791	\$925,791
FY TOT	AL:	\$0	\$0	\$0	\$0	\$0	\$0	\$925,791	\$925,791

NO

Logan KY-3201

From MP 0.408 To 0.422

On NHS Description:

BRIDGE PROJECT IN LOGAN COUNTY ON (071B00099N) COOPERSTOWN-QUALIT AT

MUD RIVER

Type of Work: AM-BRIDGE (P)

Item#:

3-10043.00 Parent#:

3-10043.00 Length Bridge ID:

071B00099N

Plan Year: 2022 Parent Year: 2022 0.01

FUND	РН	2024	2025	2026	2027	2028	2029	2030	Phase Total
BRX	D	\$0	\$0	\$0	\$0	\$0	\$152,692	\$0	\$152,692
FY TOT	AL:	\$0	\$0	\$0	\$0	\$0	\$152,692	\$0	\$152,692

Lyon KY-295 From MP 2.834 To 2.878 BRIDGE PROJECT IN LYON COUNTY ON On NHS Description: (072B00038N) KY-295 AT I 24 @ MP 40.720 NO

> Type of Work: AM-BRIDGE (P)

072B00038N Item#: 1-10155.00 Parent#: 1-10155.00 Length Bridge ID:

Plan Year: 2022 Parent Year: 2022 0.04

FUND	РΗ	2024	2025	2026	2027	2028	2029	2030	Phase Total
BRX	D	\$0	\$0	\$0	\$0	\$0	\$0	\$277,431	\$277,431
BRX	С	\$0	\$0	\$0	\$0	\$0	\$0	\$1,849,536	\$1,849,536
FY TOT	AL:	\$0	\$0	\$0	\$0	\$0	\$0	\$2,126,967	\$2,126,967

CS-1047 From MP 0.883 To 0.929 Lyon On NHS Description: BRIDGE PROJECT IN LYON COUNTY ON

(072B00040N) GREGORY ROAD AT I-24 @ NO MP. 042.048

Type of Work: AM-BRIDGE (P)

Item#: 1-10156.00 Parent#: 1-10156.00 Length Bridge ID: 072B00040N

Plan Year: 2022 Parent Year: 2022 0.05

FUND	РН	2024	2025	2026	2027	2028	2029	2030	Phase Total
FBP2	С	\$0	\$0	\$0	\$0	\$0	\$0	\$2,000,000	\$2,000,000
FY TOT	AL:	\$0	\$0	\$0	\$0	\$0	\$0	\$2,000,000	\$2,000,000

KY-6020 On NHS Description: Lyon From MP 0.110 To 0.138 BRIDGE PROJECT IN LYON COUNTY ON NO

(072B00046N) KY-6020 AT I-24 @ MP. 050.701

Type of Work: AM-BRIDGE (P) Item#: 1-10157.00 Parent#: 1-10157.00 Length Bridge ID: 072B00046N

2022 Parent Year: 2022 0.03 Plan Year:

2024 2025 2026 2027 2028 2029 2030 FUND PH **Phase Total** \$2,000,000 FBP2 С \$0 \$0 \$0 \$0 \$0 \$0 \$2,000,000 \$0 \$0 \$0 \$0 \$2,000,000 FY TOTAL: \$0 \$0 \$2,000,000

From MP 0.322 To 0.372 On NHS Description: BRIDGE PROJECT IN LYON COUNTY ON **KY-903** Lyon

(072B00047N) KY-903 AT I 24 @ MP. 51.718 NO

Type of Work: AM-BRIDGE (P) Bridge ID: 072B00047N

1-10158.00 Parent#: 1-10158.00 Item#: Length Plan Year: 2022 Parent Year: 2022 0.05

2024 2025 2026 2027 2028 2029 2030 FUND PH **Phase Total** FBP2 \$0 \$0 \$0 \$0 \$0 \$0 \$2,000,000 \$2,000,000 **FY TOTAL:** \$0 \$0 \$0 \$0 \$0 \$0 \$2,000,000 \$2,000,000

KY-6020 Lyon From MP 0.216 To 0.246 On NHS Description: BRIDGE PROJECT IN LYON COUNTY ON

(072B00058N) KY-6020 AT I-24 @ MP. 050.701 NO Type of Work: AM-BRIDGE (P)

1-10161.00 Parent#: 1-10161.00 Length Bridge ID: 072B00058N

Item#: Plan Year: 2022 Parent Year: 2022 0.03

FUND	РН	2024	2025	2026	2027	2028	2029	2030	Phase Total
BRX	С	\$0	\$0	\$0	\$0	\$0	\$0	\$2,000,000	\$2,000,000
FY TOT	AL:	\$0	\$0	\$0	\$0	\$0	\$0	\$2,000,000	\$2,000,000

1-24 Lyon From MP 33.990 To 45.130 On NHS Description:

ADDRESS CONDITION OF I-024 FROM

MILEPOINT 33.994 TO MILEPOINT 45

Type of Work:

Item#: Plan Year:

1-20008.00 Parent#:

2018 Parent Year:

1-20008.00 Length

2026

11.14

2018

YFS

AM-PAVEMENT (INT)(P)

Bridge ID:

FUND	РΗ	2024	2025	2026	2027	2028	2029	2030	Phase Total
NHPM	D	\$0	\$360,000	\$0	\$0	\$0	\$0	\$0	\$360,000
NHPM	С	\$0	\$3,240,000	\$0	\$0	\$0	\$0	\$0	\$3,240,000
FY TOT	AL:	\$0	\$3,600,000	\$0	\$0	\$0	\$0	\$0	\$3,600,000

1-24 Lyon

Item#:

FUND PH

From MP 45.000 To 54.842

On NHS Description:

ADDRESS CONDITION OF I-024 NON-

YES

CARDINAL DIRECTION FROM MILEPOINT 45

TO MILEPOINT 54.842

Type of Work: AM-PAVEMENT (INT)(P)

Bridge ID:

1-20010.00 Parent#: 1-20010.00 Length 9.84

Plan Year:

2018 Parent Year: 2018

2025

2027	2028	2029	2030	Phase Total	
\$0	\$0	\$0	\$0	\$2.000.00	

NHPM \$2,000,000 \$2,000,000 D \$0 \$0 NHPM C \$0 \$0 \$18,000,000 \$0 \$0 \$0 \$0 \$18,000,000 \$20,000,000 **FY TOTAL:** \$0 \$0 \$20,000,000 \$0 \$0 \$0 \$0

YES

I -69 Lyon

From MP 68.084 To 71.818

On NHS Description:

ADDRESS CONDITION OF I-069 FROM MILEPOINT 68.084 (68.116 NON-CARDINAL)

TO MILEPOINT 71.818 (71.786 CARDINAL)

Type of Work: AM-PAVEMENT (INT)(P)

Item#: Plan Year:

2024

1-22077.00 Parent#:

2022 Parent Year:

1-22077.00 2022

Length 3 73

Bridge ID:

FUND	РН	2024	2025	2026	2027	2028	2029	2030	Phase Total
NHPM	D	\$0	\$0	\$0	\$346,187	\$0	\$0	\$0	\$346,187
NHPM	С	\$0	\$0	\$0	\$3,115,682	\$0	\$0	\$0	\$3,115,682
FY TOT	AL:	\$0	\$0	\$0	\$3,461,869	\$0	\$0	\$0	\$3,461,869

YES

I -69 Lyon

From MP 71.786 To 73.694

On NHS Description:

ADDRESS CONDITION OF I-069 FROM

MILEPOINT 71.786 (71.818 NON-CARDINAL)

TO MILEPOINT 73.694

Type of Work: AM-PAVEMENT (INT)(P)

Item#:

Item#:

1-22078.00 Parent#:

1-22078.00 Length

Bridge ID:

Plan Year: 2022 Parent Year: 2022 1.91

FUND	РΗ	2024	2025	2026	2027	2028	2029	2030	Phase Total
NHPM	D	\$0	\$0	\$623,280	\$0	\$0	\$0	\$0	\$623,280
NHPM	С	\$0	\$0	\$5,609,520	\$0	\$0	\$0	\$0	\$5,609,520
FY TOT	AL:	\$0	\$0	\$6,232,800	\$0	\$0	\$0	\$0	\$6,232,800

Madison KY-1985 From MP 1.469 To 1.483

On NHS Description:

BRIDGE PROJECT IN MADISON COUNTY ON

NO

(076B00070N) KY-1985 AT TATES CREEK

7-10050.00 Parent#: 7-10050.00 Length Type of Work: Bridge ID:

AM-BRIDGE (P) 076B00070N

2022 Parent Year: Plan Year: 2022 0.01

FUND	РΗ	2024	2025	2026	2027	2028	2029	2030	Phase Total
BRX	D	\$0	\$0	\$0	\$0	\$0	\$169,079	\$0	\$169,079
BRZ	С	\$0	\$0	\$0	\$0	\$0	\$0	\$1,127,189	\$1,127,189
FY TOT	AL:	\$0	\$0	\$0	\$0	\$0	\$169,079	\$1,127,189	\$1,296,268

Madison I -75 From MP 86.250 To 97.703

2022 Parent Year:

On NHS Description:

ADDRESS CONDITION OF I-075 FROM

MILEPOINT 86.25 TO MILEPOINT 97.703

Type of Work: AM-PAVEMENT (INT)(P)

Item#: Plan Year: 7-22115.00 Parent#:

7-22115.00 Length

2022

11.45

YFS

Bridge ID:

FUND	РН	2024	2025	2026	2027	2028	2029	2030	Phase Total
NHPM	D	\$0	\$1,436,206	\$0	\$0	\$0	\$0	\$0	\$1,436,206
NHPM	С	\$0	\$12,925,856	\$0	\$0	\$0	\$0	\$0	\$12,925,856
FY TOT	AL:	\$0	\$14,362,062	\$0	\$0	\$0	\$0	\$0	\$14,362,062

KY-1081 Magoffin

From MP 8.540 To 8.670

On NHS Description:

INSTALL GUARDRAIL ON KY-1081 IN

NO

MAGOFFIN COUNTY SAF-GUARDRAIL(P) Type of Work:

Item#: 10-4316.00 Parent#: 10-4316.00 Length

Plan Year:

2020 Parent Year:

2020 0.13 Bridge ID:

FUND	РН	2024	2025	2026	2027	2028	2029	2030	Phase Total
GR	С	\$0	\$0	\$26,000	\$0	\$0	\$0	\$0	\$26,000
FY TOT	AL:	\$0	\$0	\$26,000	\$0	\$0	\$0	\$0	\$26,000

Magoffin

KY-3333

From MP 0.560 To 0.578

On NHS Description:

BRIDGE PROJECT IN MAGOFFIN COUNTY ON

(077B00071N) KY-3333 AT LICK CR.

NO

Type of Work: AM-BRIDGE (P)

Item#: Plan Year: 10-10053.00 Parent#:

2022 Parent Year:

10-10053.00 2022

Length Bridge ID: 0.02

077B00071N

FUND	РН	2024	2025	2026	2027	2028	2029	2030	Phase Total
FBP	С	\$0	\$0	\$0	\$200,000	\$0	\$0	\$0	\$200,000
FY TOT	AL:	\$0	\$0	\$0	\$200,000	\$0	\$0	\$0	\$200,000

YES

Magoffin

KY-9009

From MP 69.580 To 71.000

On NHS Description:

ADDRESS CONDITION OF BERT T. COMBS MOUNTAIN PARKWAY FROM MILEPOINT

65.277 TO MILEPOINT 71

AM-PAVEMENT (PKY)(P) Type of Work:

Item#: Plan Year:

FUND PH

С

STP4

STP4

FY TOTAL:

10-22210.00 Parent#:

2024

\$0

\$0

\$0

2022 Parent Year:

2025

10-22210.00 2022

2026

Length 1.42

\$0

\$0

\$0

Bridge ID:

2027 2028 2029 2030 **Phase Total** \$0 \$0 \$0 \$454,000 \$454,000 \$0 \$0 \$0 \$4,086,000 \$4,086,000

\$0

Magoffin

KY-9009

From MP 71.000 To 73.190

\$0

\$0

\$0

On NHS Description:

\$0

ADDRESS CONDITION OF BERT T. COMBS MOUNTAIN PARKWAY FROM MILEPOINT 71

\$4,540,000

\$4,540,000

TO MILEPOINT 73.19

Type of Work:

\$0

Bridge ID:

AM-PAVEMENT (PKY)(P)

10-22211.00 Parent#: Item#: 10-22211.00 Length 2022 2.19

Plan Year:

2022 Parent Year:

FUND PH 2024 2025 2026 2027 2028 2029 2030 **Phase Total** STP4 D \$0 \$0 \$0 \$0 \$0 \$0 \$207,387 \$207,387 STP4 С \$0 \$0 \$0 \$0 \$0 \$0 \$1,866,481 \$1,866,481 \$0 \$0 \$0 FY TOTAL: \$0 \$0 \$0 \$2,073,868 \$2,073,868

YES

NO

Marion **KY-152**

From MP 1.968 To 1.984

On NHS Description:

BRIDGE PROJECT IN MARION COUNTY ON

(078B00037N) KY-152 AT COLEMANS RUN

CREEK

Type of Work: AM-BRIDGE (P)

Item#:

4-10059.00 Parent#:

4-10059.00 Length

Bridge ID: 078B00037N

Plan Year: 2022 Parent Year: 2022 0.02

FUND	РΗ	2024	2025	2026	2027	2028	2029	2030	Phase Total
BRX	D	\$0	\$0	\$0	\$172,066	\$0	\$0	\$0	\$172,066
BRX	С	\$0	\$0	\$0	\$1,147,104	\$0	\$0	\$0	\$1,147,104
FY TOT	AL:	\$0	\$0	\$0	\$1,319,170	\$0	\$0	\$0	\$1,319,170

Marion KY-1157

From MP 2.302 To 2.314

On NHS Description:

BRIDGE PROJECT IN MARION COUNTY ON

NO

(078B00070N) KY-1157 AT ARBUCKLE CREEK

Type of Work:

AM-BRIDGE (P)

Item#:

4-10061.00 Parent#:

4-10061.00 Length

078B00070N Bridge ID:

Plan Year: 2022 Parent Year: 2022 0.01

FUND	РН	2024	2025	2026	2027	2028	2029	2030	Phase Total
FBP2	D	\$0	\$0	\$0	\$0	\$0	\$0	\$87,704	\$87,704
FBP2	С	\$0	\$0	\$0	\$0	\$0	\$0	\$584,688	\$584,688
FY TOT	AL:	\$0	\$0	\$0	\$0	\$0	\$0	\$672,392	\$672,392

NO

Marion **KY-289** From MP 2.821 To 2.849

On NHS Description:

ADDRESS DEFICIENCIES OF BRIDGE ON KY

289 OVER ROLLING FORK (078B00023N)

AM-BRIDGE (P) Type of Work:

Item#: Plan Year:

4-10077.00 Parent#: 2024 Parent Year: 4-10077.00 2024 0.03

Length

Bridge ID:

078B00023N

FUND	РН	2024	2025	2026	2027	2028	2029	2030	Phase Total
BRX	D	\$0	\$0	\$0	\$562,500	\$0	\$0	\$0	\$562,500
BRX	С	\$0	\$0	\$0	\$0	\$3,750,000	\$0	\$0	\$3,750,000
FY TOT	AL:	\$0	\$0	\$0	\$562,500	\$3,750,000	\$0	\$0	\$4,312,500

NO

Marion

CR-1119

From MP 0.090 To 0.120

On NHS Description:

REPLACE LOW WATER STRUCTURE ON SILOAM ROAD (CR 1119) OVER NORTH

ROLLING FORK NEAR KY 337 INTERSECTION

MP 0.089 TO MP 0.122 (078C00154N)

Type of Work:

BRIDGE REPLACEMENT(P)

Item#:

4-80252.00 Parent#:

4-80252.00 Length Bridge ID:

Plan Year: 2022 2022 Parent Year: 0.03

2024 2025 2027 2030 FUND PH 2026 2028 2029 **Phase Total FBP** С \$110,000 \$0 \$0 \$0 \$0 \$0 \$0 \$110,000 **FY TOTAL:** \$110,000 \$0 \$0 \$0 \$0 \$0 \$0 \$110,000

NO

Marshall

KY-795

From MP 3.039 To 3.051

On NHS Description:

BRIDGE PROJECT IN MARSHALL COUNTY

ON (079B00014N) KY-795 AT CHESTNUT

CREEK

Type of Work: AM-BRIDGE (P)

Item#:

1-10171.00 Parent#:

1-10171.00 Length

079B00014N

Bridge ID:

Plan Year:	2022 Parent Year:	2022	0.01

FUND	PH	2024	2025	2026	2027	2028	2029	2030	Phase Total
BRX	D	\$0	\$0	\$0	\$0	\$0	\$163,737	\$0	\$163,737
FY TOT	AL:	\$0	\$0	\$0	\$0	\$0	\$163,737	\$0	\$163,737

NO

Marshall KY-402

From MP 9.856 To 9.978

On NHS Description:

BRIDGE PROJECT IN MARSHALL COUNTY

ON (079B00040N) KY-402 AT EAST FORK

CLARKS RIVER

Type of Work: AM-BRIDGE (P)

Item#:

1-10176.00 Parent#:

1-10176.00 Length

079B00040N

Plan Year:

2022 Parent Year:

2022 0.12 Bridge ID:

FUND	РΗ	2024	2025	2026	2027	2028	2029	2030	Phase Total
FBP	D	\$0	\$1,000,000	\$0	\$0	\$0	\$0	\$0	\$1,000,000
FBP	С	\$0	\$10,000,000	\$0	\$0	\$0	\$0	\$0	\$10,000,000
FY TOT	AL:	\$0	\$11,000,000	\$0	\$0	\$0	\$0	\$0	\$11,000,000

NO

Marshall KY-2603 From MP 1.165 To 1.185

On NHS Description:

BRIDGE PROJECT IN MARSHALL COUNTY

ON (079B00138N) KY-2603 AT SOLDIER

CREEK

Type of Work: AM-BRIDGE (P)

Item#:

1-10180.00 Parent#:

1-10180.00 Length Bridge ID:

079B00138N

Plan Year: 2022 Parent Year: 2022 0.02

FUND	РН	2024	2025	2026	2027	2028	2029	2030	Phase Total
FBP	D	\$175,000	\$0	\$0	\$0	\$0	\$0	\$0	\$175,000
FBP	С	\$1,750,000	\$0	\$0	\$0	\$0	\$0	\$0	\$1,750,000
FY TOT	AL:	\$1,925,000	\$0	\$0	\$0	\$0	\$0	\$0	\$1,925,000

Marshall 1-24 From MP 17.320 To 29.140

On NHS Description:

YES

ADDRESS CONDITION OF I-024 FROM

MILEPOINT 17.32 TO MILEPOINT 22.06

Type of Work: AM-PAVEMENT (INT)(P)

Item#: Plan Year: 1-20013.00 Parent#:

2018 Parent Year:

1-20013.00

Length 11.82

2018

Bridge ID:

FUND	РΗ	2024	2025	2026	2027	2028	2029	2030	Phase Total
NHPM	D	\$0	\$0	\$0	\$1,350,963	\$0	\$0	\$0	\$1,350,963
NHPM	С	\$0	\$0	\$0	\$12,158,663	\$0	\$0	\$0	\$12,158,663
FY TOT	ΔΙ.	\$0	\$0	\$0	\$13 509 626	\$0	\$0	\$0	\$13 509 626

Marshall 1-24 From MP 26.558 To 29.136

On NHS Description:

ADDRESS CONDITION OF I-024 FROM

MILEPOINT 26.558 TO MILEPOINT 29.136

Type of Work:

AM-PAVEMENT (INT)(P)

Length Bridge ID:

YES

Item#: Plan Year: 1-20034.00 Parent#:

2024 Parent Year:

1-20034.00 2024

2.58

FUND	РН	2024	2025	2026	2027	2028	2029	2030	Phase Total
NHPM	D	\$0	\$0	\$244,129	\$0	\$0	\$0	\$0	\$244,129
NHPM	С	\$0	\$0	\$2,197,165	\$0	\$0	\$0	\$0	\$2,197,165
FY TOT	AL:	\$0	\$0	\$2,441,294	\$0	\$0	\$0	\$0	\$2,441,294

YES

Marshall I -69 From MP 34.487 To 40.076

On NHS Description:

ADDRESS CONDITION OF I-069 FROM MILEPOINT 34.487 TO MILEPOINT 40.088

Type of Work:

AM-PAVEMENT (INT)(P)

Item#: Plan Year: 1-22073.00 Parent#:

2022 Parent Year:

1-22073.00 Length

5.59

2022

Bridge ID:

FUND	РН	2024	2025	2026	2027	2028	2029	2030	Phase Total
NHPM	D	\$0	\$1,952,072	\$0	\$0	\$0	\$0	\$0	\$1,952,072
NHPM	С	\$0	\$17,568,646	\$0	\$0	\$0	\$0	\$0	\$17,568,646
FY TOT	AL:	\$0	\$19,520,718	\$0	\$0	\$0	\$0	\$0	\$19,520,718

\$8,753,756

KENTUCKY TRANSPORTATION CABINET SIX YEAR HIGHWAY PLAN FY - 2024 THRU FY - 2030

Marshall I -69 From MP 40.076 To 50.547 ADDRESS CONDITION OF I-069 FROM On NHS Description: YFS

MILEPOINT 40.088 TO MILEPOINT 50.547

AM-PAVEMENT (INT)(P) Type of Work:

Item#: 1-22074.00 Parent#: 1-22074.00 Length Bridge ID:

\$0

Plan Year: 2022 Parent Year: 2022 10.47

\$0

FY TOTAL:

2024 2025 2026 2027 2028 2029 2030 **Phase Total** FUND PH NHPM \$0 \$0 \$0 \$875,376 \$0 \$0 \$0 \$875,376 D NHPM С \$0 \$0 \$0 \$7,878,380 \$0 \$0 \$0 \$7,878,380

\$8,753,756

CR-1215 From MP 0.030 To 0.070 On NHS Description: SETSER BRANCH ROAD BRIDGE AND Martin APPROACHES OVER MIDDLE FORK OF NO

ROCKCASTLE CREEK (C43) (OFF NHS) (FD04) (2000BOP): (080C00043N)

\$0

\$0

Type of Work: AM-BRIDGE (P)

\$0

12-4093.00 Parent#: 99-335.00 Bridge ID: 080C00043N Item#: Length

2008 Plan Year: 2008 Parent Year: 0.04

FUND PH 2024 2025 2027 2030 2026 2028 2029 **Phase Total** \$480,000 \$0 \$0 \$480,000 BRX С \$0 \$0 \$0 \$0 \$0 \$0 \$0 \$0 **FY TOTAL:** \$480,000 \$0 \$0 \$480,000

Martin **KY-292** From MP 17.420 To 18.410 On NHS Description: INSTALL GUARDRAIL ON KY-292 IN MARTIN COUNTY (2022CCR)

NO

GUARDRAIL REPLCMNT(P) Type of Work:

Item#: 12-4332.00 Parent#: 12-4332.00 Length Bridge ID:

\$0

Plan Year: 2020 Parent Year: 2020 0.99

2024 2027 2030 FUND PH 2025 2026 2028 2029 **Phase Total** GR С \$210,000 \$0 \$0 \$0 \$0 \$0 \$0 \$210,000 **FY TOTAL:** \$210,000 \$0 \$0 \$0 \$0 \$0 \$0 \$210,000

From MP 8.000 To 8.170 INSTALL GUARDRAIL ON KY-3 IN MARTIN On NHS Description: Martin KY-3

COUNTY NO

Type of Work: SAF-GUARDRAIL(P)

Item#: 12-4333.00 Parent#: 12-4333.00 Length Bridge ID:

Plan Year: 2020 Parent Year: 2020 0.17

FUND PH 2024 2025 2026 2027 2028 2029 2030 **Phase Total** С \$0 \$38,000 GR \$0 \$38,000 \$0 \$0 \$0 \$0 FY TOTAL: \$0 \$38,000 \$0 \$0 \$0 \$0 \$0 \$38,000

KY-3 On NHS Description: INSTALL GUARDRAIL ON KY-3 IN MARTIN Martin From MP 8.170 To 8.560

COUNTY NO

Type of Work: SAF-GUARDRAIL(P)

12-4335.00 Parent#: 12-4335.00 Bridge ID: Item#: Length Plan Year: 2020 Parent Year: 2020 0.39

FUND	РН	2024	2025	2026	2027	2028	2029	2030	Phase Total
GR	С	\$0	\$83,000	\$0	\$0	\$0	\$0	\$0	\$83,000
FY TOT	AL:	\$0	\$83,000	\$0	\$0	\$0	\$0	\$0	\$83,000

Martin **KY-292** From MP 18.410 To 18.580 INSTALL GUARDRAIL ON KY-292 IN MARTIN On NHS Description:

COUNTY NO

SAF-GUARDRAIL(P) Type of Work: Bridge ID:

Item#: 12-4347.00 Parent#: 12-4347.00 Length 0.17

Plan Year: 2020 Parent Year: 2020

FUND	РН	2024	2025	2026	2027	2028	2029	2030	Phase Total
GR	С	\$0	\$37,000	\$0	\$0	\$0	\$0	\$0	\$37,000
FY TOT	AL:	\$0	\$37,000	\$0	\$0	\$0	\$0	\$0	\$37,000

KY-292 From MP 18.690 To 18.780 Martin On NHS Description: INSTALL GUARDRAIL ON KY-292 IN MARTIN

> COUNTY NO

Type of Work: SAF-GUARDRAIL(P)

Bridge ID: Item#: 12-4348.00 Parent#: 12-4348.00 Length

Plan Year: 2020 Parent Year: 2020 0.09

FUND	РН	2024	2025	2026	2027	2028	2029	2030	Phase Total
GR	С	\$0	\$20,000	\$0	\$0	\$0	\$0	\$0	\$20,000
FY TOT	AL:	\$0	\$20,000	\$0	\$0	\$0	\$0	\$0	\$20,000

From MP 18.970 To 19.000 INSTALL GUARDRAIL ON KY-292 IN MARTIN Martin **KY-292** On NHS Description: NO

COUNTY

Type of Work: SAF-GUARDRAIL(P)

Item# 12-4349.00 Parent#: 12-4349.00 Length Bridge ID: Plan Year: 2020 Parent Year: 2020 0.03

2024 2025 2027 2028 2029 2030 2026 FUND PH **Phase Total**

\$7,000 \$0 \$0 \$7,000 GR C \$0 \$0 \$0 \$0 **FY TOTAL:** \$0 \$7,000 \$0 \$0 \$0 \$0 \$0 \$7,000

Martin KY-2031 From MP 0.480 To 0.850 On NHS Description: INSTALL GUARDRAIL ON KY-2031 IN

MARTIN COUNTY NO

SAF-GUARDRAIL(P) Type of Work:

Item#: 12-4405.00 Parent#: 12-4405.00 Length Bridge ID:

2020 Parent Year: 2020 Plan Year: 0.37

2030 FUND PH 2024 2025 2026 2027 2028 2029 **Phase Total** \$78,000 GR С \$0 \$78,000 \$0 \$0 \$0 \$0 \$0 \$0 \$78,000 **FY TOTAL:** \$78,000 \$0 \$0 \$0 \$0 \$0

From MP 21.000 To 21.370 KY-292 INSTALL GUARDRAIL ON KY-292 IN MARTIN Martin On NHS Description:

COUNTY NO

Type of Work: SAF-GUARDRAIL(P)

Item#: 12-4406.00 Parent#: 12-4406.00 Length Bridge ID:

Plan Year: 2020 Parent Year: 2020 0.37

2020 Parent Year:

FUND PH 2024 2025 2026 2027 2028 2029 2030 **Phase Total** С \$79,000 GR \$0 \$79,000 \$0 \$0 \$0 \$0 \$0 FY TOTAL: \$0 \$79,000 \$0 \$0 \$0 \$0 \$0 \$79,000

Martin KY-908 From MP 3.000 To 3.410 On NHS Description: INSTALL GUARDRAIL ON KY-908 IN MARTIN

> COUNTY NO

Type of Work: SAF-GUARDRAIL(P)

0.41

12-4407.00 Bridge ID: Item#: 12-4407.00 Parent#: Length Plan Year:

2020

FUND PH 2024 2025 2026 2027 2028 2029 2030 **Phase Total** С \$0 \$87,000 \$0 \$0 \$0 \$0 \$0 \$87,000 GR **FY TOTAL:** \$0 \$87,000 \$0 \$0 \$0 \$0 \$0 \$87,000

Martin KY-908 From MP 3.410 To 3.800 INSTALL GUARDRAIL ON KY-908 IN MARTIN On NHS Description:

COUNTY NO

SAF-GUARDRAIL(P) Type of Work:

Item#: 12-4408.00 Parent#: 12-4408.00 Length **Bridge ID:**

Plan Year: 2020 Parent Year: 2020 0.39

FUND	РН	2024	2025	2026	2027	2028	2029	2030	Phase Total
GR	С	\$0	\$83,000	\$0	\$0	\$0	\$0	\$0	\$83,000
FY TOT	AL:	\$0	\$83,000	\$0	\$0	\$0	\$0	\$0	\$83,000

KY-1439 Martin From MP 2.000 To 2.300 On NHS Description: INSTALL GUARDRAIL ON KY-1439 IN MARTIN

> COUNTY NO

Type of Work: SAF-GUARDRAIL(P)

Item#: 12-4449.00 Parent#: 12-4449.00 Length Bridge ID:

Plan Year: 2020 Parent Year: 2020 0.30

FUND	РН	2024	2025	2026	2027	2028	2029	2030	Phase Total
GR	С	\$0	\$0	\$64,000	\$0	\$0	\$0	\$0	\$64,000
FY TOT	AL:	\$0	\$0	\$64,000	\$0	\$0	\$0	\$0	\$64,000

From MP 8.000 To 8.150 **INSTALL GUARDRAIL ON KY-292 IN MARTIN** Martin KY-292 On NHS Description: NO

COUNTY

Type of Work: SAF-GUARDRAIL(P) Item#: Bridge ID:

12-4450.00 Parent#: 12-4450.00 Length

Plan Year: 2020 Parent Year: 2020 0.15

FUND	РН	2024	2025	2026	2027	2028	2029	2030	Phase Total
GR	С	\$0	\$0	\$32,000	\$0	\$0	\$0	\$0	\$32,000
FY TOT	AL:	\$0	\$0	\$32,000	\$0	\$0	\$0	\$0	\$32,000

Martin KY-292 From MP 8.250 To 8.300 On NHS Description: INSTALL GUARDRAIL ON KY-292 IN MARTIN COUNTY

NO

Type of Work: SAF-GUARDRAIL(P)

12-4451.00 Parent#: 12-4451.00 Bridge ID:

Item#: Length

2020 Parent Year: 2020 0.05 Plan Year:

FUND	РН	2024	2025	2026	2027	2028	2029	2030	Phase Total
GR	С	\$0	\$0	\$12,000	\$0	\$0	\$0	\$0	\$12,000
FY TOT	AL:	\$0	\$0	\$12,000	\$0	\$0	\$0	\$0	\$12,000

KY-292 From MP 8.380 To 8.850 INSTALL GUARDRAIL ON KY-292 IN MARTIN Martin On NHS Description:

COUNTY NO

> Type of Work: SAF-GUARDRAIL(P)

Item#: 12-4452.00 Parent#: 12-4452.00 Length Bridge ID:

Plan Year: 2020 Parent Year: 2020 0.47

FUND PH 2024 2025 2026 2027 2028 2029 2030 **Phase Total** С \$0 \$98,000 GR \$0 \$98,000 \$0 \$0 \$0 \$0 FY TOTAL: \$0 \$0 \$98,000 \$0 \$0 \$0 \$0 \$98,000

Martin KY-292 From MP 8.990 To 9.000 On NHS Description: INSTALL GUARDRAIL ON KY-292 IN MARTIN NO

COUNTY

Type of Work: SAF-GUARDRAIL(P)

Item#: 12-4453.00 Parent#: 12-4453.00 Length Bridge ID:

Plan Year: 2020 Parent Year: 2020 0.01

FUND PH 2024 2025 2026 2027 2028 2029 2030 **Phase Total** С \$0 \$0 \$3,000 \$0 \$0 \$0 \$0 \$3,000 GR **FY TOTAL:** \$0 \$0 \$3,000 \$0 \$0 \$0 \$0 \$3,000

Martin **KY-292** From MP 22.050 To 22.190 INSTALL GUARDRAIL ON KY-292 IN MARTIN On NHS Description:

> COUNTY NO

SAF-GUARDRAIL(P) Type of Work:

Length Bridge ID: Item#: 12-4454.00 Parent#: 12-4454.00

Plan Year: 2020 Parent Year: 2020 0.14

2024 2025 2026 2027 2028 2029 2030 **Phase Total** FUND PH С \$0 \$0 \$31,000 \$0 \$0 \$0 \$0 \$31,000 GR FY TOTAL: \$0 \$0 \$31,000 \$0 \$0 \$0 \$0 \$31,000

KY-908 Martin From MP 5.900 To 6.310 On NHS Description: INSTALL GUARDRAIL ON KY-908 IN MARTIN

> COUNTY NO

Type of Work: SAF-GUARDRAIL(P)

Item#: 12-4480.00 Parent#: 12-4480.00 Length Bridge ID:

Plan Year: 2020 Parent Year: 2020 0.41

FUND	РН	2024	2025	2026	2027	2028	2029	2030	Phase Total
GR	С	\$0	\$89,000	\$0	\$0	\$0	\$0	\$0	\$89,000
FY TOT	AL:	\$0	\$89,000	\$0	\$0	\$0	\$0	\$0	\$89,000

BRIDGE PROJECT IN MARTIN COUNTY ON Martin **KY-40** From MP 10.136 To 10.168 On NHS Description: (080B00005N) KY-40 AT ROCKCASTLE CREEK NO

Type of Work: AM-BRIDGE (P) 12-10127.00 Parent#: 080B00005N Item# 12-10127.00 Length Bridge ID:

Plan Year: 2022 Parent Year: 2022 0.03

2024 2025 2027 2028 2030 2026 2029 FUND PH **Phase Total** \$491,787 \$0 FBP2 D \$0 \$0 \$0 \$0 \$0 \$491,787 FBP2 С \$0 \$0 \$0 \$0 \$0 \$0 \$3,278,578 \$3,278,578 FY TOTAL: \$0 \$0 \$0 \$0 \$0 \$491,787 \$3,278,578 \$3,770,365

On NHS Description: KY-1224 From MP 5.106 To 5.114 BRIDGE PROJECT IN MARTIN COUNTY ON Martin

NO

(080B00006N) KY-1224 AT ROCKHOUSE

FORK

AM-BRIDGE (P) Type of Work:

12-10128.00 Item#: 12-10128.00 Parent#: Bridge ID: Length

2022 Plan Year: 2022 Parent Year: 0.01

FUND	РН	2024	2025	2026	2027	2028	2029	2030	Phase Total
BRX	D	\$0	\$0	\$0	\$0	\$0	\$64,000	\$0	\$64,000
FBP2	С	\$0	\$0	\$0	\$0	\$0	\$0	\$640,000	\$640,000
FY TOT	AL:	\$0	\$0	\$0	\$0	\$0	\$64,000	\$640,000	\$704,000

BRIDGE PROJECT IN MARTIN COUNTY ON Martin KY-292 From MP 8.584 To 8.588 On NHS Description:

(080B00014N) KY-292 AT LONG BRANCH NO

Type of Work: AM-BRIDGE (P)

12-10129.00 Parent#: Item#: 12-10129.00 Length Bridge ID:

Plan Year: 2022 Parent Year: 2022 0.00

2024 2025 2027 2028 2029 2030 FUND PH 2026 **Phase Total** \$375,000 \$0 \$0 \$0 \$0 \$0 \$0 \$375,000 **BRO** D С \$3,750,000 \$0 \$0 \$0 \$0 \$0 \$0 \$3,750,000 BRO **FY TOTAL:** \$4,125,000 \$0 \$0 \$0 \$0 \$0 \$0 \$4,125,000

FY - 2024 THRU FY - 20

Martin CR-1317 From MP 0.025 To 0.045 On NHS Description: BRIDGE PROJECT IN MARTIN COUNTY ON

NO (080C00057N) JOHNSON BOTTOM AT

ROCKCASTLE CREEK

Type of Work: AM-BRIDGE (P)

Item#: 12-10130.00 Parent#: 12-10130.00 Length Bridge ID: 080C00057N

Plan Year: 2022 **Parent Year:** 2022 0.02

FUND	РН	2024	2025	2026	2027	2028	2029	2030	Phase Total
FBP	D	\$165,166	\$0	\$0	\$0	\$0	\$0	\$0	\$165,166
FBP	С	\$1,101,102	\$0	\$0	\$0	\$0	\$0	\$0	\$1,101,102
FY TOT	AL:	\$1,266,268	\$0	\$0	\$0	\$0	\$0	\$0	\$1,266,268

Martin KY-3407 From MP 2.306 To 2.334 On NHS Description: ADDRESS DEFICIENCIES OF BRIDGE ON KY

NO 3407 OVER WOLF CREEK (080B00028N)

 Item#:
 12-10151.00
 Parent#:
 12-10151.00
 Length
 Bridge ID:
 080B00028N

Plan Year: 2024 **Parent Year:** 2024 0.03

2024 2030 FUND PH 2025 2026 2027 2028 2029 **Phase Total** BRX \$0 \$0 D \$0 \$0 \$0 \$0 \$211,242 \$211,242 **FY TOTAL:** \$0 \$0 \$0 \$0 \$0 \$211,242 \$0 \$211,242

Mason KY-1448 From MP 5.000 To 5.420 On NHS Description: INSTALL GUARDRAIL ON KY-1448 IN MASON

NO COUNTY

Type of Work: SAF-GUARDRAIL(P)

Item#: 9-4318.00 Parent#: 9-4318.00 Length Bridge ID:

Plan Year: 2020 **Parent Year:** 2020 0.42

2024 2025 2027 2028 2029 2030 FUND PH 2026 **Phase Total** \$90,000 GR С \$90,000 \$0 \$0 \$0 \$0 \$0 \$0 \$90,000 \$0 \$0 \$0 \$0 \$0 \$0 \$90,000 FY TOTAL:

Mason US-62 From MP 0.000 To 0.400 On NHS Description: INSTALL GUARDRAIL ON US-62 IN MASON

NO COUNTY

Type of Work: SAF-GUARDRAIL(P)

Item#: 9-4322.00 Parent#: 9-4322.00 Length Bridge ID:

Plan Year: 2020 Parent Year: 2020 0.40

FUND PH 2024 2025 2026 2027 2028 2029 2030 **Phase Total** GR C \$0 \$85,000 \$0 \$0 \$0 \$0 \$0 \$85,000 **FY TOTAL:** \$0 \$85,000 \$0 \$0 \$0 \$0 \$0 \$85,000

Mason KY-10 From MP 6.900 To 7.250 On NHS Description: INSTALL GUARDRAIL ON KY-10 IN MASON COUNTY

Type of Work: SAF-GUARDRAIL(P)

Type of Work: SAF-GUARDRAIL(

 Item#:
 9-4325.00
 Parent#:
 9-4325.00
 Length
 Bridge ID:

 Plan Year:
 2020
 Parent Year:
 2020
 0.35

2024 2025 2026 2027 2028 2029 2030 FUND PH **Phase Total** С \$0 \$0 \$0 \$0 \$0 \$0 \$74,000 GR \$74,000 \$0 \$0 \$0 \$0 \$0 \$0 \$74,000 **FY TOTAL:** \$74,000

US-68 Mason From MP 18.045 To 18.457 On NHS Description: ADDRESS CABLES AND OTHER

DEFICIENCIES ON WILLIAM HARSHA BRIDGE YES

OVER THE OHIO RIVER. (JOINT PROJECT WITH OHIO 18%) (081B00069N)(BSBP)(SD)

Type of Work: AM-BRIDGE (P)

9-10013.10 Parent#: 9-10013.00 Bridge ID: 081B00069N Item#: Length

Plan Year: 2022 Parent Year: 2022 0.41

FUND	РН	2024	2025	2026	2027	2028	2029	2030	Phase Total
BRO	С	\$0	\$8,000,000	\$0	\$0	\$0	\$0	\$0	\$8,000,000
FY TOT	AL:	\$0	\$8,000,000	\$0	\$0	\$0	\$0	\$0	\$8,000,000

Mason US-62 From MP 17.527 To 18.021 On NHS Description: BRIDGE PROJECT IN MASON COUNTY ON

(081B00041N) US-62X AT OHIO RIVER-NO MYVLLE- CSX R

Type of Work: AM-BRIDGE (P)

Item#: 9-10091.00 Parent#: 9-10091.00 Length Bridge ID: 081B00041N

Plan Year: 2022 Parent Year: 2022 0.49

FUND	РН	2024	2025	2026	2027	2028	2029	2030	Phase Total
BRZ	D	\$0	\$2,126,000	\$0	\$0	\$0	\$0	\$0	\$2,126,000
BRZ	С	\$0	\$12,200,000	\$14,326,000	\$12,200,000	\$0	\$0	\$0	\$38,726,000
FY TOT	AL:	\$0	\$14,326,000	\$14,326,000	\$12,200,000	\$0	\$0	\$0	\$40,852,000

Mason KY-1234 From MP 0.234 To 0.242 On NHS Description: BRIDGE PROJECT IN MASON COUNTY ON

(081B00047N) KY-1234 AT INDIAN RUN NO

CREEK

Type of Work: AM-BRIDGE (P) Item#: 9-10092.00 Parent#: 9-10092.00 Length Bridge ID: 081B00047N

2022 Plan Year: 2022 Parent Year: 0.01

2024 2025 FUND PH 2026 2027 2028 2029 2030 **Phase Total** \$0 \$0 \$0 \$0 \$0 \$0 BRX D \$51,995 \$51,995 С \$0 \$0 \$0 \$0 \$0 BRX \$0 \$346,632 \$346,632 **FY TOTAL:** \$0 \$0 \$0 \$0 \$0 \$398,627 \$0 \$398,627

KY-3113 From MP 0.000 To 0.012 ADDRESS DEFICIENCIES OF BRIDGE ON KY Mason On NHS Description:

3113 OVER LEE CREEK (081B00048N) NO

Type of Work: AM-BRIDGE (P)

Item#: 9-10102.00 Parent#: 9-10102.00 Length Bridge ID: 081B00048N

Plan Year: 2024 Parent Year: 2024 0.01

FUN	ID P	PΗ	2024	2025	2026	2027	2028	2029	2030	Phase Total
BR	Z [D	\$0	\$0	\$0	\$0	\$103,500	\$0	\$0	\$103,500
BR	Z	С	\$0	\$0	\$0	\$0	\$690,000	\$0	\$0	\$690,000
FY T	OTAL	L:	\$0	\$0	\$0	\$0	\$793,500	\$0	\$0	\$793,500

Mason KY-9 From MP 7.147 To 10.256 On NHS Description: ADDRESS CONDITION OF KY-9 FROM MILEPOINT 7.147 TO MILEPOINT 10.256 NO

Type of Work: AM-PAVEMENT (PRI)(P)

Item#: 9-20030.00 Parent#: 9-20030.00 Length **Bridge ID:**

Plan Year: 2024 Parent Year: 2024 3.11

FUND	РН	2024	2025	2026	2027	2028	2029	2030	Phase Total
STP3	D	\$0	\$0	\$0	\$150,000	\$0	\$0	\$0	\$150,000
STP3	С	\$0	\$0	\$0	\$2,850,000	\$0	\$0	\$0	\$2,850,000
FY TOT	AL:	\$0	\$0	\$0	\$3,000,000	\$0	\$0	\$0	\$3,000,000

McCracken KY-3520 From MP 4.448 To 4.476

On NHS Description: BRIDGE PROJECT IN MCCRACKEN COUNTY

NO

ON (073B00030N) KY-3520 AT P&L RAILWAY

Type of Work: AM-BRIDGE (P)

1-10162.00 Item#: 1-10162.00 Parent#: Length

Bridge ID: 073B00030N

Plan Year: 2022 Parent Year: 2022 0.03

FUND	РΗ	2024	2025	2026	2027	2028	2029	2030	Phase Total
BRZ	D	\$400,000	\$0	\$0	\$0	\$0	\$0	\$0	\$400,000
BRZ	С	\$4,000,000	\$0	\$0	\$0	\$0	\$0	\$0	\$4,000,000
FY TOT	AL:	\$4,400,000	\$0	\$0	\$0	\$0	\$0	\$0	\$4,400,000

McCracken US-60 From MP 19.464 To 19.510 On NHS Description: BRIDGE PROJECT IN MCCRACKEN COUNTY YES

ON (073B00062N) US-62 AT P&L RAILWAY

AM-BRIDGE (P) Type of Work:

Item#: 1-10163.00 Parent#: 1-10163.00 Length Bridge ID: 073B00059N, 073B00062N

Plan Year: 2022 Parent Year: 2022 0.05

FUND	РН	2024	2025	2026	2027	2028	2029	2030	Phase Total
BRO	D	\$0	\$0	\$0	\$0	\$552,300	\$0	\$0	\$552,300
BRO	С	\$0	\$0	\$0	\$0	\$3,681,999	\$0	\$0	\$3,681,999
FY TOT	AL:	\$0	\$0	\$0	\$0	\$4,234,299	\$0	\$0	\$4,234,299

On NHS Description: McCracken 1-24 From MP 0.000 To 0.985 BRIDGE PROJECT IN MCCRACKEN COUNTY

> ON (073B00100N) I-24 AT OHIO RIVER YES

Type of Work: AM-BRIDGE (P)

Item#: 1-10166.00 Parent#: 1-10166.00 Bridge ID: 073B00100N Length

Plan Year: 2022 Parent Year: 2022 0.99

FUND	РН	2024	2025	2026	2027	2028	2029	2030	Phase Total
BRX	D	\$0	\$0	\$2,100,000	\$0	\$0	\$0	\$0	\$2,100,000
BRX	С	\$0	\$0	\$0	\$21,000,000	\$0	\$0	\$0	\$21,000,000
FY TOT	AL:	\$0	\$0	\$2,100,000	\$21,000,000	\$0	\$0	\$0	\$23,100,000

McCracken From MP 16.172 To 17.320 ADDRESS CONDITION OF I-024 FROM 1-24 On NHS Description: MILEPOINT 16.172 TO MILEPOINT 17.32

YES

Type of Work: AM-PAVEMENT (INT)(P)

Item#: 1-20017.00 Parent#: 1-20017.00 Bridge ID: Length

Plan Year: 2018 Parent Year: 2018 1.15

FUND	PH	2024	2025	2026	2027	2028	2029	2030	Phase Total
STP3	D	\$0	\$0	\$0	\$121,000	\$0	\$0	\$0	\$121,000
STP3	С	\$0	\$0	\$0	\$1,089,000	\$0	\$0	\$0	\$1,089,000
FY TOT	AL:	\$0	\$0	\$0	\$1,210,000	\$0	\$0	\$0	\$1,210,000

McCracken 1-24 From MP 0.970 To 2.975 ADDRESS CONDITION OF I-024 FROM On NHS Description: YES

MILEPOINT 0.97 TO MILEPOINT 2.975

Type of Work: AM-PAVEMENT (INT)(P)

1-22001.00 Parent#: Item#: 1-22001.00 Length Bridge ID:

Plan Year: 2022 Parent Year: 2022 2.01

FUND	РН	2024	2025	2026	2027	2028	2029	2030	Phase Total
NHPM	D	\$0	\$80,000	\$0	\$0	\$0	\$0	\$0	\$80,000
NHPM	С	\$0	\$720,000	\$0	\$0	\$0	\$0	\$0	\$720,000
FY TOT	AL:	\$0	\$800,000	\$0	\$0	\$0	\$0	\$0	\$800,000

YES

McCracken 1-24 From MP 2.975 To 9.573 On NHS Description:

ADDRESS CONDITION OF I-024 FROM

MILEPOINT 2.975 TO MILEPOINT 9.5735

Type of Work: AM-PAVEMENT (INT)(P)

Item#: Plan Year:

1-22002.00 Parent#: 2022 Parent Year: 1-22002.00 Length

6.60

2022

Bridge ID:

FUND	РН	2024	2025	2026	2027	2028	2029	2030	Phase Total
STP3	D	\$0	\$250,000	\$0	\$0	\$0	\$0	\$0	\$250,000
STP3	С	\$0	\$2,250,000	\$0	\$0	\$0	\$0	\$0	\$2,250,000
FY TOT	AL:	\$0	\$2,500,000	\$0	\$0	\$0	\$0	\$0	\$2,500,000

McCracken 1-24 From MP 9.573 To 16.172

On NHS Description:

ADDRESS CONDITION OF I-024 FROM MILEPOINT 9.5735 TO MILEPOINT 16.172

YES

AM-PAVEMENT (INT)(P)

Item#: 1-22003.00 Parent#: 1-22003.00

Plan Year:

2022 Parent Year:

Length

Type of Work: Bridge ID:

Plan Ye	ar:	2022 Pa	2022 Parent Year:						
FUND	РН	2024	2025	2026	2027	2028	2029	2030	Phase Total
STP4	D	\$0	\$250,000	\$0	\$0	\$0	\$0	\$0	\$250,000
STP4	С	\$0	\$2,250,000	\$0	\$0	\$0	\$0	\$0	\$2,250,000
FY TOT	AL:	\$0	\$2,500,000	\$0	\$0	\$0	\$0	\$0	\$2,500,000

NO

McCracken KY-305 From MP 8.348 To 8.882

On NHS Description:

ADDRESS CONDITION OF KY-305 FROM

MILEPOINT 8.35 TO MILEPOINT 8.88

Type of Work: AM-PAVEMENT (PRI)(P)

Bridge ID:

Item#: Plan Year:

2022 Parent Year:

1-22356.00 Parent#:

1-22356.00

Length 2022 0.53

FUND	РН	2024	2025	2026	2027	2028	2029	2030	Phase Total
STP3	D	\$0	\$0	\$0	\$37,500	\$0	\$0	\$0	\$37,500
STP3	С	\$0	\$0	\$0	\$712,500	\$0	\$0	\$0	\$712,500
FY TOT	AL:	\$0	\$0	\$0	\$750,000	\$0	\$0	\$0	\$750,000

McCreary

KY-700

From MP 8.480 To 8.660

On NHS Description:

INSTALL GUARDRAIL ON KY-700 IN

MCCREARY COUNTY

Type of Work: SAF-GUARDRAIL(P)

Item#: Plan Year: 8-4321.00 Parent#:

2020 Parent Year:

8-4321.00 2020

Length 0.18

Bridge ID:

FUND	РН	2024	2025	2026	2027	2028	2029	2030	Phase Total
GR	С	\$0	\$0	\$39,000	\$0	\$0	\$0	\$0	\$39,000
FY TOT	AL:	\$0	\$0	\$39,000	\$0	\$0	\$0	\$0	\$39,000

NO

NO

McCreary

KY-700

From MP 13.320 To 13.890

On NHS Description:

INSTALL GUARDRAIL ON KY-700 IN

MCCREARY COUNTY

Type of Work:

SAF-GUARDRAIL(P)

Item#:

8-4322.00 Parent#:

8-4322.00

Length

Bridge ID:

Plan Year:	2020	Parent Year:	2020	0.57

FUND	РН	2024	2025	2026	2027	2028	2029	2030	Phase Total
GR	С	\$0	\$0	\$122,000	\$0	\$0	\$0	\$0	\$122,000
FY TOT	AL:	\$0	\$0	\$122,000	\$0	\$0	\$0	\$0	\$122,000

McCreary From MP 14.680 To 15.530 KY-700 On NHS Description: NO

INSTALL GUARDRAIL ON KY-700 IN

MCCREARY COUNTY

Type of Work: SAF-GUARDRAIL(P)

8-4323.00 Parent#: 8-4323.00 Item#: Length

Plan Year: 2020 Parent Year: 2020 0.85

FUND	РН	2024	2025	2026	2027	2028	2029	2030	Phase Total
GR	С	\$0	\$0	\$180,000	\$0	\$0	\$0	\$0	\$180,000
FY TOT	AL:	\$0	\$0	\$180,000	\$0	\$0	\$0	\$0	\$180,000

Bridge ID:

KY-92 From MP 10.122 To 10.244 **McCreary** BRIDGE PROJECT IN MCCREARY COUNTY On NHS Description:

ON (074B00007N) KY-92 AT S. FORK OF NO

CUMBERLAND RI

Type of Work: AM-BRIDGE (P) 8-10057.00 Parent#: 8-10057.00 074B00007N Item# Length Bridge ID:

Plan Year: 2022 Parent Year: 2022 0.12

2024 2030 2025 2026 2027 2028 2029 FUND PH **Phase Total FBP** \$0 \$0 \$0 \$0 \$0 \$0 \$342,000 \$342,000 D \$0 \$0 \$0 \$0 \$0 \$0 \$342,000 FY TOTAL: \$342,000

McCreary KY-1470 From MP 7.513 To 7.523 On NHS Description: BRIDGE PROJECT IN MCCREARY COUNTY NO

ON (074B00020N) KY-1470 AT MARSH CREEK

Type of Work: AM-BRIDGE (P) Item#: 8-10059.00 Parent#: 8-10059.00 Length Bridge ID: 074B00020N

Plan Year: 2022 Parent Year: 2022 0.01

FUND	РΗ	2024	2025	2026	2027	2028	2029	2030	Phase Total
BRX	D	\$0	\$0	\$0	\$0	\$115,196	\$0	\$0	\$115,196
BRX	С	\$0	\$0	\$0	\$0	\$767,970	\$0	\$0	\$767,970
FY TOT	AL:	\$0	\$0	\$0	\$0	\$883,166	\$0	\$0	\$883,166

McCreary From MP 0.107 To 0.127 On NHS Description: BRIDGE PROJECT IN MCCREARY COUNTY CR-1314 ON (074C00010N) WIBORG LOOP RD AT NS NO

(CNO&TP) SYSTEM

AM-BRIDGE (P) Type of Work: Item#: 8-10061.00 Parent#: 8-10061.00 Bridge ID: 074C00010N Length

Plan Year: 2022 Parent Year: 2022 0.02

FUND PH 2024 2025 2026 2027 2028 2029 2030 **Phase Total** FBP2 D \$0 \$0 \$0 \$0 \$233,006 \$0 \$0 \$233,006 FBP2 С \$0 \$0 \$0 \$0 \$1,553,370 \$0 \$0 \$1,553,370 **FY TOTAL:** \$0 \$0 \$0 \$0 \$1,786,376 \$0 \$0 \$1,786,376

McCreary CR-1190 From MP 2.711 To 2.735 On NHS Description: BRIDGE PROJECT IN MCCREARY COUNTY

ON (074C00020N) JELLICO CREEK RD AT NO

JELLICO CREEK Type of Work: AM-BRIDGE (P)

Item#: 8-10062.00 Parent#: 8-10062.00 Length Bridge ID: 074C00020N

Plan Year: 2022 Parent Year: 2022 0.02

FUND	РΗ	2024	2025	2026	2027	2028	2029	2030	Phase Total
BRZ	D	\$170,879	\$0	\$0	\$0	\$0	\$0	\$0	\$170,879
BRZ	С	\$1,139,190	\$0	\$0	\$0	\$0	\$0	\$0	\$1,139,190
FY TOT	AL:	\$1,310,069	\$0	\$0	\$0	\$0	\$0	\$0	\$1,310,069

McLean US-431 From MP 1.040 To 1.240 INSTALL GUARDRAIL ON US-431 IN MCLEAN On NHS Description:

> COUNTY NO

SAF-GUARDRAIL(P) Type of Work:

2-4312.00 Parent#: Item#: 2-4312.00 Length Bridge ID:

Plan Year: 2020 Parent Year: 2020 0.20

FUND	PH	2024	2025	2026	2027	2028	2029	2030	Phase Total
GR	С	\$0	\$41,000	\$0	\$0	\$0	\$0	\$0	\$41,000
FY TOT	AL:	\$0	\$41,000	\$0	\$0	\$0	\$0	\$0	\$41,000

US-431 From MP 1.570 To 1.630 McLean On NHS Description: INSTALL GUARDRAIL ON US-431 IN MCLEAN

> COUNTY NO

Type of Work: SAF-GUARDRAIL(P)

Item#: 2-4313.00 Parent#: 2-4313.00 Length Bridge ID:

Plan Year: 2020 Parent Year: 2020 0.06

FUND	РН	2024	2025	2026	2027	2028	2029	2030	Phase Total
GR	С	\$0	\$13,000	\$0	\$0	\$0	\$0	\$0	\$13,000
FY TOT	ΓAL:	\$0	\$13,000	\$0	\$0	\$0	\$0	\$0	\$13,000

From MP 6.876 To 6.882 McLean KY-81 On NHS Description: BRIDGE PROJECT IN MCCLEAN COUNTY ON

(075B00025N) KY-81 AT SLOUGH NO

Type of Work: AM-BRIDGE (P)

Item#: 2-10110.00 Parent#: 2-10110.00 Length Bridge ID:

Plan Year: 2022 Parent Year: 2022 0.01

FUND	РН	2024	2025	2026	2027	2028	2029	2030	Phase Total
FBP	D	\$0	\$0	\$0	\$0	\$0	\$40,000	\$0	\$40,000
BRZ	R	\$0	\$0	\$0	\$0	\$0	\$2,000	\$0	\$2,000
FBP2	С	\$0	\$0	\$0	\$0	\$0	\$1,055,503	\$0	\$1,055,503
FY TOT	AL:	\$0	\$0	\$0	\$0	\$0	\$1,097,503	\$0	\$1,097,503

McLean **KY-81** From MP 0.000 To 0.003 BRIDGE PROJECT IN MCCLEAN COUNTY ON On NHS Description:

(075B00028N) KY-81 AT UNNAME STREAM NO

Type of Work: AM-BRIDGE (P)

Item#: 2-10111.00 Parent#: 2-10111.00 Bridge ID: 075B00028N Length

Plan Year: 2022 Parent Year: 2022 0.00

FUND	PH	2024	2025	2026	2027	2028	2029	2030	Phase Total
FBP	D	\$0	\$0	\$0	\$0	\$0	\$0	\$101,376	\$101,376
FY TOT	AL:	\$0	\$0	\$0	\$0	\$0	\$0	\$101,376	\$101,376

McLean KY-140 From MP 8.208 To 8.222 On NHS Description: BRIDGE PROJECT IN MCCLEAN COUNTY ON (075B00040N) KY-140 AT BR OF LONG FALLS

NO

CREEK

Type of Work: AM-BRIDGE (P) 075B00040N 2-10116.00 Parent#: Bridge ID: Item#: 2-10116.00 Length

Plan Year: 2022 Parent Year: 2022 0.01

FUND	РН	2024	2025	2026	2027	2028	2029	2030	Phase Total
BRX	D	\$0	\$0	\$0	\$165,393	\$0	\$0	\$0	\$165,393
BRX	С	\$0	\$0	\$0	\$0	\$1,102,620	\$0	\$0	\$1,102,620
FY TOT	AL:	\$0	\$0	\$0	\$165,393	\$1,102,620	\$0	\$0	\$1,268,013

NO

McLean **KY-140**

From MP 3.122 To 3.128

On NHS Description:

ADDRESS DEFICIENCIES OF BRIDGE ON KY

140 OVER PORTERS DITCH (075B00041N)

Type of Work: AM-BRIDGE (P)

Item#: 2-10152.00 Parent#: 2-10152.00 Length

075B00041N Bridge ID:

Plan Year: 2024 Parent Year: 2024 0.01

FUND	РН	2024	2025	2026	2027	2028	2029	2030	Phase Total
BRX	D	\$0	\$0	\$0	\$0	\$85,404	\$0	\$0	\$85,404
BRX	С	\$0	\$0	\$0	\$0	\$569,360	\$0	\$0	\$569,360
FY TOT	AL:	\$0	\$0	\$0	\$0	\$654,764	\$0	\$0	\$654,764

NO

Meade KY-313

From MP 0.000 To 0.374

On NHS Description:

ADDRESS DEFICIENCIES OF BRIDGE ON KY

313 OVER OHIO RIVER & CO ROAD

(082B00021N)

AM-BRIDGE (P) Type of Work:

Plan Year:

Item#:

4-10078.00 Parent#:

2024 Parent Year:

4-10078.00

2024

Length

0.37

Bridge ID:

FUND	РН	2024	2025	2026	2027	2028	2029	2030	Phase Total
BRX	С	\$475,000	\$0	\$0	\$0	\$0	\$0	\$3,525,000	\$4,000,000
FY TOT	AL:	\$475,000	\$0	\$0	\$0	\$0	\$0	\$3,525,000	\$4,000,000

Menifee

KY-713

From MP 12.746 To 12.754

On NHS Description:

NO

BRIDGE PROJECT IN MENIFEE COUNTY ON

(083B00024N) KY-713 AT BEAVER CR

@MENIFEE HISCH

Type of Work: AM-BRIDGE (P)

Item#:

10-10054.00 Parent#:

10-10054.00

Length

Bridge ID:

083B00024N

Plan Year: 2022 Parent Year: 2022 0.01

FUND	РН	2024	2025	2026	2027	2028	2029	2030	Phase Total
BRX	D	\$0	\$0	\$0	\$0	\$0	\$87,000	\$0	\$87,000
FBP2	С	\$0	\$0	\$0	\$0	\$0	\$0	\$870,000	\$870,000
FY TOT	AL:	\$0	\$0	\$0	\$0	\$0	\$87,000	\$870,000	\$957,000

NO

US-68 Mercer

From MP 0.000 To 0.053

On NHS Description:

BRIDGE PROJECT IN MERCER COUNTY ON (084B00003N) US-68 AT KENTUCKY RIVER

Type of Work: AM-BRIDGE (P)

Item#

7-10054.00 Parent#:

2022 Parent Year:

7-10054.00

Length

Bridge ID:

Plan Ye	ar:	2022 Pa	rent Year:	2022 0.05					
FUND	РН	2024	2025	2026	2027	2028	2029	2030	Phase Total
BRX	D	\$0	\$0	\$0	\$1,979,779	\$0	\$0	\$0	\$1,979,779
BRX	С	\$0	\$0	\$0	\$0	\$13,198,524	\$0	\$0	\$13,198,524
FY TOT	AL:	\$0	\$0	\$0	\$1,979,779	\$13,198,524	\$0	\$0	\$15,178,303

YES

Mercer

BG-9002

From MP 52.315 To 56.287

\$1,500,000

On NHS Description:

ADDRESS CONDITION OF MARTHA LAYNE COLLINS BLUEGRASS PARKWAY FROM

MILEPOINT 52.315 TO MILEPOINT 56.287

\$0

\$0

\$1,500,000

Type of Work: AM-PAVEMENT (PKY)(P)

\$0

Item#: Plan Year:

FY TOTAL:

7-22182.00 Parent#:

2022 Parent Year:

\$0

7-22182.00

Length 2022 3.97

\$0

Bridge ID:

FUND	РН	2024	2025	2026	2027	2028	2029	2030	Phase Total
NHPM	D	\$0	\$150,000	\$0	\$0	\$0	\$0	\$0	\$150,000
NHPM	С	\$0	\$1,350,000	\$0	\$0	\$0	\$0	\$0	\$1,350,000

\$0

NO

Monroe **KY-100** From MP 19.700 To 19.890

On NHS Description:

INSTALL GUARDRAIL ON KY-100 IN MONROE

COUNTY

SAF-GUARDRAIL(P) Type of Work:

Item#: Plan Year: 3-4311.00 Parent#: 2020 Parent Year: 3-4311.00 Length

0.19

2020

Bridge ID:

FUND	РΗ	2024	2025	2026	2027	2028	2029	2030	Phase Total
GR	С	\$0	\$0	\$40,000	\$0	\$0	\$0	\$0	\$40,000
FY TOT	AL:	\$0	\$0	\$40,000	\$0	\$0	\$0	\$0	\$40,000

NO

KY-678 Monroe

From MP 19.410 To 19.432

On NHS Description:

BRIDGE PROJECT IN MONROE COUNTY ON

(086B00040N) KY-678 AT SKAGGS CREEK

Type of Work: AM-BRIDGE (P)

Item#:

3-10044.00 Parent#:

3-10044.00 Length

086B00040N Bridge ID:

Plan Year: 2022 Parent Year: 2022 0.02

FUND PH 2024 2025 2026 2027 2028 2029

2030 **Phase Total** BRX D \$0 \$0 \$0 \$0 \$0 \$0 \$232,494 \$232,494 С \$0 \$0 \$0 BRX \$0 \$0 \$0 \$1,549,956 \$1,549,956 \$0 \$0 \$0 **FY TOTAL:** \$0 \$0 \$1,782,450 \$0 \$1,782,450

Monroe **KY-100**

From MP 14.700 To 14.900

On NHS Description:

REPLACE BRIDGE ON KY-100 BETWEEN MP

NO

14.7 AND 14.9. (18CCN)

Type of Work: BRIDGE REPLACEMENT(P)

Item#: Plan Year: 3-80003.00 Parent#: 2018 Parent Year: 3-80003.00

Length 2018 0.20

Bridge ID: 086B00005N

FUND	РН	2024	2025	2026	2027	2028	2029	2030	Phase Total
BRX	R	\$0	\$0	\$180,000	\$0	\$0	\$0	\$0	\$180,000
BRX	U	\$0	\$0	\$570,000	\$0	\$0	\$0	\$0	\$570,000
BRX	С	\$0	\$0	\$0	\$790,000	\$0	\$0	\$0	\$790,000
FY TOT	AL:	\$0	\$0	\$750,000	\$790,000	\$0	\$0	\$0	\$1,540,000

NO

Montgomery

From MP 2.996 To 3.006 KY-3362

On NHS Description:

BRIDGE PROJECT IN MONTGOMERY

COUNTY ON (087B00053N) KY-3362 AT

GRASSY LICK CREEK

AM-BRIDGE (P) Type of Work:

Item#:

7-10057.00 Parent#:

7-10057.00

Length

087B00053N

Plan Year:

FBP2

FBP2

FY TOTAL:

2022 Parent Year:

Bridge ID:

FUND PH

2022

0.01

2024 2027 2030 2025 2026 2028 2029 **Phase Total** \$0 \$0 \$0 \$0 \$0 \$0 \$41,325 \$41,325 \$0 \$0 \$0 \$0 \$275,496 \$0 \$0 \$275,496 \$0 \$0 \$0 \$0 \$0 \$316,821 \$316,821 \$0

Montgomery I-64

D

С

From MP 104.260 To 112.100

On NHS Description:

ADDRESS CONDITION OF I-064 FROM

YES

MILEPOINT 104.26 TO MILEPOINT 112.113

Type of Work: AM-PAVEMENT (INT)(P)

Bridge ID:

Item#:

7-20018.00 Parent#:

7-20018.00

Length

Plan Year: 2018 Parent Year: 2018 7.84

FUND	РΗ	2024	2025	2026	2027	2028	2029	2030	Phase Total
NHPM	D	\$0	\$0	\$954,069	\$0	\$0	\$0	\$0	\$954,069
NHPM	С	\$0	\$0	\$8,586,617	\$0	\$0	\$0	\$0	\$8,586,617
FY TOT	AL:	\$0	\$0	\$9,540,686	\$0	\$0	\$0	\$0	\$9,540,686

KENTUCKY TRANSPORTATION CABINET SIX YEAR HIGHWAY PLAN

FY - 2024 THRU FY - 2030

YFS

Montgomery I -64 From MP 112.113 To 115.647 On NHS Description:

ADDRESS CONDITION OF I-064 FROM

MILEPOINT 112.113 TO MILEPOINT 115.647

Type of Work: AM-PAVEMENT (INT)(P)

Item#: Plan Year: 7-22043.00 Parent#:

2022 Parent Year:

7-22043.00 Length

3.53

2022

Bridge ID:

FUND	РН	2024	2025	2026	2027	2028	2029	2030	Phase Total
NHPM	D	\$0	\$800,000	\$0	\$0	\$0	\$0	\$0	\$800,000
NHPM	С	\$0	\$7,200,000	\$0	\$0	\$0	\$0	\$0	\$7,200,000
FY TOT	AL:	\$0	\$8,000,000	\$0	\$0	\$0	\$0	\$0	\$8,000,000

KY-191 Morgan

From MP 10.910 To 11.270

On NHS Description:

INSTALL GUARDRAIL ON KY-191 IN

MORGAN COUNTY

NO

SAF-GUARDRAIL(P) Type of Work:

Item#: Plan Year: 10-4312.00 Parent#: 2020 Parent Year: 10-4312.00 Length

2020

Bridge ID:

FUND	РН	2024	2025	2026	2027	2028	2029	2030	Phase Total
GR	С	\$0	\$76,000	\$0	\$0	\$0	\$0	\$0	\$76,000
FY TOT	AL:	\$0	\$76,000	\$0	\$0	\$0	\$0	\$0	\$76,000

NO

Morgan

KY-1950

From MP 2.437 To 2.459

On NHS Description:

BRIDGE PROJECT IN MORGAN COUNTY ON

(088B00039N) KY-1950 AT BLACKWATER

CREEK

Type of Work: AM-BRIDGE (P)

\$0

Item#: Plan Year:

FY TOTAL:

10-10055.00 Parent#:

\$2,222,000

10-10055.00 2022

Length 0.02

\$0

0.36

Bridge ID:

088B00039N

2024 2025 2027 2030 2026 2028 2029 FUND PH **Phase Total** \$202,000 FBP2 D \$202,000 \$0 \$0 \$0 \$0 \$0 \$0 \$0 \$0 \$0 \$0 FBP2 С \$2,020,000 \$0 \$0 \$2,020,000

Morgan KY-882 From MP 0.000 To 2.468

\$0

On NHS Description:

\$0

ADDRESS CONDITION OF KY-882 FROM

\$0

\$2,222,000

MILEPOINT 0 TO MILEPOINT 2.468

\$0

Bridge ID:

Type of Work: AM-PAVEMENT (PRI)(P)

Item#: 10-20031.00 Parent#: 10-20031.00 Length 2024 2.47

Plan Year:

2024 Parent Year:

2022 Parent Year:

NO

FUND	РН	2024	2025	2026	2027	2028	2029	2030	Phase Total
STP4	D	\$0	\$0	\$0	\$13,750	\$0	\$0	\$0	\$13,750
STP4	С	\$0	\$0	\$0	\$261,250	\$0	\$0	\$0	\$261,250
FY TOT	AL:	\$0	\$0	\$0	\$275,000	\$0	\$0	\$0	\$275,000

Morgan KY-985 From MP 0.000 To 2.015

On NHS Description:

ADDRESS CONDITION OF KY-985 FROM

MILEPOINT 0 TO MILEPOINT 2.015

Type of Work:

AM-PAVEMENT (PRI)(P)

Item#: Plan Year: 10-20032.00 Parent#: 2024 Parent Year:

2024

10-20032.00

2.02

Length

NO

Bridge ID:

FUND	РН	2024	2025	2026	2027	2028	2029	2030	Phase Total
STP4	D	\$0	\$0	\$0	\$15,000	\$0	\$0	\$0	\$15,000
STP4	С	\$0	\$0	\$0	\$285,000	\$0	\$0	\$0	\$285,000
FY TOT	AL:	\$0	\$0	\$0	\$300,000	\$0	\$0	\$0	\$300,000

Morgan **KY-1260** From MP 0.000 To 2.800

ADDRESS CONDITION OF KY-1260 FROM On NHS Description: NO

MILEPOINT 0 TO MILEPOINT 2.8

Type of Work: AM-PAVEMENT (PRI)(P)

Item#: 10-20033.00 Parent#: 10-20033.00 Length **Bridge ID:**

Plan Year: 2024 Parent Year: 2024 2.80

FUND	РН	2024	2025	2026	2027	2028	2029	2030	Phase Total
STP4	D	\$0	\$0	\$0	\$20,000	\$0	\$0	\$0	\$20,000
STP4	С	\$0	\$0	\$0	\$380,000	\$0	\$0	\$0	\$380,000
FY TOT	AL:	\$0	\$0	\$0	\$400,000	\$0	\$0	\$0	\$400,000

Muhlenberg **KY-171** From MP 5.290 To 5.410 INSTALL GUARDRAIL ON KY-171 IN On NHS Description:

MUHLENBERG COUNTY NO

SAF-GUARDRAIL(P) Type of Work:

Item#: 2-4307.00 Parent#: 2-4307.00 Length **Bridge ID:**

Plan Year: 2020 Parent Year: 2020 0.12

FUND	РН	2024	2025	2026	2027	2028	2029	2030	Phase Total
GR	С	\$0	\$27,000	\$0	\$0	\$0	\$0	\$0	\$27,000
FY TOT	ΓAL:	\$0	\$27,000	\$0	\$0	\$0	\$0	\$0	\$27,000

Muhlenberg US-62 From MP 17.760 To 17.930 On NHS Description: INSTALL GUARDRAIL ON US-62 IN MUHLENBERG COUNTY

NO

Type of Work: SAF-GUARDRAIL(P)

Item#: 2-4308.00 Parent#: 2-4308.00 Length Plan Year: 2020 2020 Parent Year: 0.17

2022 Parent Year:

Plan Year:

FUND PH 2024 2025 2026 2027 2028 2029 2030 **Phase Total** С \$0 \$35,000 \$0 \$0 \$0 \$0 \$35,000 GR \$0 **FY TOTAL:** \$0 \$35,000 \$0 \$0 \$0 \$0 \$0 \$35,000

Bridge ID:

Muhlenberg **KY-181** From MP 4.050 To 4.060 On NHS Description: BRIDGE PROJECT IN MUHLENBERG COUNTY

NO

ON (089B00031N) KY-181 AT BAT EAST

CREEK

Type of Work: AM-BRIDGE (P)

Item#: 2-10122.00 Parent#: 2-10122.00 Bridge ID: 089B00031N Length

Plan Year: 2022 Parent Year: 2022 0.01 ELIND DU 2024 2025 2026 2027 2020 2020 2020

FUI	ND	РН	2024	2025	2026	2027	2028	2029	2030	Phase Total
FB	3P	D	\$0	\$0	\$0	\$0	\$0	\$0	\$158,562	\$158,562
FY 1	TOT	AL:	\$0	\$0	\$0	\$0	\$0	\$0	\$158,562	\$158,562

WK-9001 Muhlenberg From MP 45.950 To 52.535 On NHS Description: ADDRESS CONDITION OF WENDELL H. FORD WESTERN KY PARKWAY FROM MILEPOINT YES

45.95 TO MILEPOINT 52.535

Type of Work: AM-PAVEMENT (PKY)(P)

6.59

2-22162.00 Parent#: 2-22162.00 Item#: Length Bridge ID:

2022

2024 2025 2026 2027 2028 2029 2030 FUND PH **Phase Total** NHPM D \$0 \$0 \$0 \$0 \$1,500,000 \$0 \$0 \$1,500,000 NHPM C \$0 \$0 \$13,500,000 \$0 \$0 \$13,500,000 \$0 \$0 \$0 \$15,000,000 **FY TOTAL:** \$0 \$0 \$0 \$0 \$15,000,000 \$0

YES

Muhlenberg WK-9001 From MP 54.317 To 59.920

On NHS Description:

ADDRESS CONDITION OF WENDELL H. FORD WESTERN KY PARKWAY FROM MILEPOINT

54.317 TO MILEPOINT 59.92

Type of Work: AM-PAVEMENT (PKY)(P)

Item#: Plan Year: 2-22164.00 Parent#:

2022 Parent Year:

2-22164.00 Length 2022 5.60

Bridge ID:

FUND	PH	2024	2025	2026	2027	2028	2029	2030	Phase Total
NHPM	D	\$0	\$0	\$0	\$0	\$0	\$732,125	\$0	\$732,125
NHPM	С	\$0	\$0	\$0	\$0	\$0	\$6,589,129	\$0	\$6,589,129
FY TOT	AL:	\$0	\$0	\$0	\$0	\$0	\$7,321,254	\$0	\$7,321,254

YES

Muhlenberg WK-9001 From MP 59.920 To 65.375

On NHS Description:

ADDRESS CONDITION OF WENDELL H. FORD WESTERN KY PARKWAY FROM MILEPOINT

59.92 TO MILEPOINT 65.375

Type of Work:

AM-PAVEMENT (PKY)(P)

Item#: Plan Year: 2-22165.00 Parent#: 2022 Parent Year: 2-22165.00 Length 2022 5.46

Bridge ID:

FUND	РН	2024	2025	2026	2027	2028	2029	2030	Phase Total
NHPM	D	\$0	\$0	\$0	\$456,038	\$0	\$0	\$0	\$456,038
NHPM	С	\$0	\$0	\$0	\$4,104,342	\$0	\$0	\$0	\$4,104,342
FY TOT	AL:	\$0	\$0	\$0	\$4,560,380	\$0	\$0	\$0	\$4,560,380

Nelson **KY-458** From MP 5.500 To 6.970

On NHS Description:

INSTALL GUARDRAIL ON KY-458 IN NELSON

COUNTY

NO

Type of Work: SAF-GUARDRAIL(P)

Item#: 4-4319.00 Parent#:

Plan Year:

2020 Parent Year:

4-4319.00 Length 2020 1.47

Bridge ID:

FUND	РН	2024	2025	2026	2027	2028	2029	2030	Phase Total
GR	С	\$0	\$0	\$311,000	\$0	\$0	\$0	\$0	\$311,000
FY TOT	AL:	\$0	\$0	\$311,000	\$0	\$0	\$0	\$0	\$311,000

Nelson US-62 From MP 9.404 To 9.414

On NHS Description:

BRIDGE PROJECT IN NELSON COUNTY ON

(090B00056N) US-62 AT CEDAR CREEK

Item#: 4-10062.00 Parent#: 4-10062.00 Length Type of Work:

AM-BRIDGE (P) 090B00056N

Plan Year:

2022 Parent Year:

2022 0.01 Bridge ID:

FUND	РΗ	2024	2025	2026	2027	2028	2029	2030	Phase Total
FBP	D	\$123,476	\$0	\$0	\$0	\$0	\$0	\$0	\$123,476
FBP	С	\$823,170	\$0	\$0	\$0	\$0	\$0	\$0	\$823,170
FY TOT	AL:	\$946,646	\$0	\$0	\$0	\$0	\$0	\$0	\$946,646

NO

NO

KY-2738 Nelson

From MP 0.060 To 0.064

On NHS Description:

BRIDGE PROJECT IN NELSON COUNTY ON (090B00109N) KY-2738 AT EAST FORK

SIMPSON CREEK

Type of Work: AM-BRIDGE (P)

Item#:

4-10065.00

Bridge ID:

090B00109N

4-10065.00 Parent#: Length

Plan Year: 2022 Parent Year: 2022 0.00

FUND	PH	2024	2025	2026	2027	2028	2029	2030	Phase Total
BRX	D	\$0	\$0	\$0	\$0	\$0	\$74,184	\$0	\$74,184
FY TO	TAL:	\$0	\$0	\$0	\$0	\$0	\$74,184	\$0	\$74,184

NO

Nelson CR-1314

From MP 1.394 To 1.406

On NHS Description:

BRIDGE PROJECT IN NELSON COUNTY ON

(090C00037N) KING RD AT E FK COX CR

@SPENCER CL

Type of Work: AM-BRIDGE (P)

Item#: Plan Year: 4-10066.00 Parent#:

4-10066.00 Length Bridge ID:

090C00037N

2022 Parent Year: 2022 0.01

				_
ELINID DI	2024	2025	2020	5

FUND	РΗ	2024	2025	2026	2027	2028	2029	2030	Phase Total
BRZ	D	\$0	\$80,000	\$0	\$0	\$0	\$0	\$0	\$80,000
BRZ	С	\$0	\$800,000	\$0	\$0	\$0	\$0	\$0	\$800,000
FY TOT	AL:	\$0	\$880,000	\$0	\$0	\$0	\$0	\$0	\$880,000

YFS

Nelson BG-9002 From MP 10.172 To 17.542

On NHS Description:

ADDRESS CONDITION OF MARTHA LAYNE COLLINS BLUEGRASS PARKWAY FROM

MILEPOINT 10.172 TO MILEPOINT 17.542

(17.134 CARDINAL)

Type of Work: AM-PAVEMENT (PKY)(P)

Bridge ID:

Plan Year:

Item#:

4-22173.00 Parent#: 2022 Parent Year: 4-22173.00 2022

Length 7.37

FUND	РΗ	2024	2025	2026	2027	2028	2029	2030	Phase Total
NHPM	D	\$0	\$0	\$0	\$0	\$0	\$605,000	\$0	\$605,000
NHPM	С	\$0	\$0	\$0	\$0	\$0	\$5,445,000	\$0	\$5,445,000
FY TOT	AL:	\$0	\$0	\$0	\$0	\$0	\$6,050,000	\$0	\$6,050,000

YES

BG-9002 Nelson

From MP 17.133 To 24.095

On NHS Description:

ADDRESS CONDITION OF MARTHA LAYNE COLLINS BLUEGRASS PARKWAY FROM

MILEPOINT 17.134 (17.542 NON-CARDINAL)

TO MILEPOINT 24.095

Type of Work: AM-PAVEMENT (PKY)(P)

Item#: Plan Year:

4-22174.00 Parent#: 2022 Parent Year: 4-22174.00

Length 2022 6.96

Bridge ID:

FUND PH 2024 2025 2026 2027 2028 2029 2030 **Phase Total** NHPM D \$0 \$0 \$0 \$0 \$0 \$2,100,000 \$0 \$2,100,000 С \$0 \$0 \$0 \$0 NHPM \$0 \$21,000,000 \$0 \$21,000,000 \$0 \$0 \$0 FY TOTAL: \$0 \$0 \$23,100,000 \$0 \$23,100,000

YES

2027

Nelson

BG-9002

2024

From MP 24.095 To 35.150

On NHS Description:

\$0

ADDRESS CONDITION OF MARTHA LAYNE **COLLINS BLUEGRASS PARKWAY FROM**

MILEPOINT 24.095 TO MILEPOINT 35.15

Type of Work:

AM-PAVEMENT (PKY)(P)

Item#: 4-22175.00 Parent#: 4-22175.00 Length

2025

\$2.790.000

\$27,900,000

\$30,690,000

Plan Year:

NHPM

NHPM

FY TOTAL:

FUND PH

D

С

2022 Parent Year:

\$0

\$0

\$0

2026

2022 11.06

\$0

\$0

\$0

Bridge ID:

\$0

	2028	2029	2030	Phase Total	
\$0	\$0	\$0	\$0	\$2,790,000	
\$0	\$0	\$0	\$0	\$27,900,000	

\$0

\$0

\$30,690,000

YES

Nelson BG-9002

From MP 35.150 To 39.267

On NHS Description:

ADDRESS CONDITION OF MARTHA LAYNE COLLINS BLUEGRASS PARKWAY FROM

MILEPOINT 35.15 TO MILEPOINT 39.267

Type of Work: AM-PAVEMENT (PKY)(P)

Item#: Plan Year:

4-22176.00 Parent#: 2022 Parent Year: 4-22176.00 2022

Length 4.12

Bridge ID:

FUND	РΗ	2024	2025	2026	2027	2028	2029	2030	Phase Total
NHPM	D	\$0	\$0	\$0	\$800,000	\$0	\$0	\$0	\$800,000
NHPM	С	\$0	\$0	\$0	\$7,200,000	\$0	\$0	\$0	\$7,200,000
FY TOT	AL:	\$0	\$0	\$0	\$8,000,000	\$0	\$0	\$0	\$8,000,000

Nicholas KY-32 From MP 18.251 To 18.275

On NHS Description:

BRIDGE PROJECT IN NICHOLAS COUNTY ON

(091B00012N) KY-32 AT FLEMING CREEK

NO

Type of Work: AM-BRIDGE (P)

Item#:

9-10094.00 Parent#:

9-10094.00

Length

091B00012N Bridge ID:

Plan Year:

2022 Parent Year:

2022 0.02

FUND	РΗ	2024	2025	2026	2027	2028	2029	2030	Phase Total
FBP2	D	\$0	\$267,000	\$0	\$0	\$0	\$0	\$0	\$267,000
FBP2	С	\$0	\$2,670,000	\$0	\$0	\$0	\$0	\$0	\$2,670,000
FY TOT	AL:	\$0	\$2,937,000	\$0	\$0	\$0	\$0	\$0	\$2,937,000

NO

KY-32 **Nicholas**

From MP 1.354 To 1.358

On NHS Description:

ADDRESS DEFICIENCIES OF BRIDGE ON KY

32 OVER TRIB-HOOKTOWN BRANCH

(091B00031N)

Type of Work: AM-BRIDGE (P)

Item#:

9-10103.00 Parent#:

9-10103.00

Length

Bridge ID: 091B00031N

Plan Year:

2024 Parent Year:

2024

0.00

FUND	РН	2024	2025	2026	2027	2028	2029	2030	Phase Total
BRZ	D	\$0	\$0	\$0	\$0	\$44,564	\$0	\$0	\$44,564
BRZ	С	\$0	\$0	\$0	\$0	\$297,088	\$0	\$0	\$297,088
FY TOT	AL:	\$0	\$0	\$0	\$0	\$341,652	\$0	\$0	\$341,652

Nicholas US-68

From MP 10.732 To 12.132

On NHS Description:

ADDRESS CONDITION OF US-68 FROM

MILEPOINT 10.73 TO MILEPOINT 12.13

Type of Work:

AM-PAVEMENT (PRI)(P)

Bridge ID:

Item#: Plan Year: 9-22360.00 Parent#:

2022 Parent Year:

9-22360.00 2022

1.40

Length

YES

FUND PH 2024 2025 2026 2027 2028 2029 2030 **Phase Total** STP4 \$30,000 \$0 D \$0 \$0 \$0 \$0 \$0 \$30,000 С \$0 \$0 \$0 \$0 \$570,000 \$0 \$570,000 STP4 \$0 **FY TOTAL:** \$0 \$0 \$0 \$0 \$600,000 \$0 \$0 \$600,000

Ohio

KY-69

From MP 28.510 To 28.660

On NHS Description:

INSTALL GUARDRAIL ON KY-69 IN OHIO

COUNTY

Type of Work:

SAF-GUARDRAIL(P)

Item#: Plan Year: 2-4302.00 Parent#:

2020 Parent Year:

2-4302.00 2020 Length 0.15

Bridge ID:

NO

FUND	РΗ	2024	2025	2026	2027	2028	2029	2030	Phase Total
GR	С	\$0	\$32,000	\$0	\$0	\$0	\$0	\$0	\$32,000
FY TOT	AL:	\$0	\$32,000	\$0	\$0	\$0	\$0	\$0	\$32,000

KENTUCKY TRANSPORTATION CABINET SIX YEAR HIGHWAY PLAN

FY - 2024 THRU FY - 2030

Ohio **KY-69** From MP 15.700 To 15.900 INSTALL GUARDRAIL ON KY-69 IN OHIO On NHS Description:

COUNTY NO

SAF-GUARDRAIL(P) Type of Work: Bridge ID:

Item#: 2-4303.00 Parent#: 2-4303.00 Length Plan Year: 2020 Parent Year: 2020 0.20

FUND PH 2024 2025 2026 2027 2028 2029 2030 **Phase Total** С \$0 \$43,000 \$0 \$0 \$0 \$0 \$0 \$43,000 GR FY TOTAL: \$0 \$43,000 \$0 \$0 \$0 \$0 \$0 \$43,000

From MP 18.360 To 18.400 US-62 Ohio On NHS Description: INSTALL GUARDRAIL ON US-62 IN OHIO

COUNTY NO

Type of Work: SAF-GUARDRAIL(P)

Item#: 2-4315.00 Parent#: 2-4315.00 Length Bridge ID:

Plan Year: 2020 Parent Year: 2020 0.04

FUND	РН	2024	2025	2026	2027	2028	2029	2030	Phase Total
GR	С	\$0	\$8,000	\$0	\$0	\$0	\$0	\$0	\$8,000
FY TOT	AL:	\$0	\$8,000	\$0	\$0	\$0	\$0	\$0	\$8,000

CR-1510 From MP 0.256 To 0.269 Ohio On NHS Description: ADDRESS DEFICIENCIES OF

NO

QUARTERHORSE LN BRIDGE OVER N FK

PANTHER CREEK. (092C00133N)

Type of Work: AM-BRIDGE (P) 2-10016.00 Parent#: 2-10016.00 092C00133N Item#: Length Bridge ID:

Plan Year: 2018 Parent Year: 2018 0.01

FUND	РН	2024	2025	2026	2027	2028	2029	2030	Phase Total
BRZ	D	\$0	\$0	\$0	\$0	\$80,000	\$0	\$0	\$80,000
FBP2	С	\$0	\$0	\$0	\$0	\$800,000	\$0	\$0	\$800,000
FY TOT	AL:	\$0	\$0	\$0	\$0	\$880,000	\$0	\$0	\$880,000

From MP 28.576 To 28.600 On NHS Description: BRIDGE PROJECT IN OHIO COUNTY ON Ohio **KY-69** (092B00015N) KY-69 AT SMITH CREEK

NO

Type of Work: AM-BRIDGE (P) Item#: 2-10123.00 Parent#: 2-10123.00 Bridge ID: 092B00015N Length

Plan Year: 2022 Parent Year: 2022 0.02

FUND	РΗ	2024	2025	2026	2027	2028	2029	2030	Phase Total
FBP2	D	\$0	\$0	\$0	\$0	\$0	\$0	\$255,026	\$255,026
FBP2	С	\$0	\$0	\$0	\$0	\$0	\$0	\$1,700,172	\$1,700,172
FY TOT	AL:	\$0	\$0	\$0	\$0	\$0	\$0	\$1,955,198	\$1,955,198

From MP 1.957 To 1.965 BRIDGE PROJECT IN OHIO COUNTY ON Ohio KY-505 On NHS Description:

(092B00159N) KY-505 AT BR-INDIAN CAMP NO

CREEK

Type of Work: AM-BRIDGE (P) 2-10131.00 Parent#: 2-10131.00 092B00159N Item#: Length Bridge ID:

Plan Year: 2022 Parent Year: 2022 0.01

FUND	РН	2024	2025	2026	2027	2028	2029	2030	Phase Total
BRX	D	\$0	\$0	\$0	\$0	\$0	\$109,296	\$0	\$109,296
FY TOT	AL:	\$0	\$0	\$0	\$0	\$0	\$109,296	\$0	\$109,296

YFS

From MP 35.064 To 41.504

On NHS Description:

ADDRESS CONDITION OF I-165 FROM

MILEPOINT 35.064 TO MILEPOINT 41.504

Type of Work: AM-PAVEMENT (INT)(P)

2-22134.00 Parent#: 2-22134.00 Length

Plan Year:

Ohio

Item#:

2022 Parent Year:

I -165

2022 6.44

Bridge ID:

FUND	РН	2024	2025	2026	2027	2028	2029	2030	Phase Total
NHPM	D	\$0	\$0	\$0	\$0	\$0	\$0	\$2,557,500	\$2,557,500
NHPM	С	\$0	\$0	\$0	\$0	\$0	\$0	\$23,017,500	\$23,017,500
FY TOT	AL:	\$0	\$0	\$0	\$0	\$0	\$0	\$25,575,000	\$25,575,000

Ohio I -165 From MP 57.776 To 59.474 On NHS Description: ADDRESS CONDITION OF I-165 FROM MILEPOINT 57.776 TO MILEPOINT 59.474 YES

AM-PAVEMENT (INT)(P)

Type of Work: **Bridge ID:**

Item#: 2-22136.00 Parent#: 2-22136.00 Length Plan Year: 2022 Parent Year: 2022 1.70

2024 2025 2027 2028 2029 2030 FUND PH 2026 **Phase Total** NHPM D \$0 \$0 \$0 \$0 \$0 \$0 \$141,953 \$141,953 \$0 \$0 \$0 NHPM C \$0 \$0 \$0 \$1,277,575 \$1,277,575 **FY TOTAL:** \$0 \$0 \$0 \$0 \$0 \$0 \$1,419,528 \$1,419,528

Oldham KY-1694 From MP 4.590 To 4.920 On NHS Description: INSTALL GUARDRAIL ON KY-1694 IN

> **OLDHAM COUNTY** NO

> > Type of Work: SAF-GUARDRAIL(P)

Item#: 5-4310.00 Parent#: 5-4310.00 Length Bridge ID:

2020 Parent Year: 2020 Plan Year: 0.33

FUND PH 2024 2025 2026 2027 2028 2029 2030 **Phase Total** GR С \$0 \$0 \$71,000 \$0 \$0 \$0 \$0 \$71,000 **FY TOTAL:** \$0 \$0 \$0 \$0 \$0 \$0 \$71,000 \$71,000

KY-1694 From MP 4.967 To 5.007 ADDRESS DEFICIENCIES OF BRIDGE ON KY Oldham On NHS Description: 1694 OVER HARRODS CREEK (093B00025N)

NO AM-BRIDGE (P) Type of Work:

Item#: 5-10126.00 Parent#: 5-10126.00 Bridge ID: 093B00025N Length

Plan Year: 2024 Parent Year: 2024 0.04

FUND PH 2024 2025 2026 2027 2028 2029 2030 **Phase Total** \$546,411 BRZ D \$0 \$0 \$0 \$0 \$0 \$546,411 \$0 FY TOTAL: \$0 \$0 \$0 \$0 \$0 \$546,411 \$0 \$546,411

On NHS Description: Oldham I -71 From MP 14.490 To 22.300 ADDRESS CONDITION OF I-071 FROM MILEPOINT 17.883 (18.07 CARDINAL) TO

YES

MILEPOINT 22.133

Type of Work: AM-PAVEMENT (INT)(P)

5-22098.00 Parent#: Bridge ID: Item#: 5-22098.00 Length

Plan Year: 2022 Parent Year: 2022 7.81

FUND	РН	2024	2025	2026	2027	2028	2029	2030	Phase Total
NHPM	D	\$1,000,000	\$0	\$0	\$0	\$0	\$0	\$0	\$1,000,000
NHPM	С	\$9,000,000	\$0	\$0	\$0	\$0	\$0	\$0	\$9,000,000
FY TOT	AL:	\$10,000,000	\$0	\$0	\$0	\$0	\$0	\$0	\$10,000,000

NO

From MP 6.560 To 18.923 On NHS Description: ADDRESS CONDITION OF KY-355 FROM

MILEPOINT 6.56 TO MILEPOINT 18.92

AM-PAVEMENT (PRI)(P) Type of Work:

Bridge ID: Item#: 6-22362.00 Parent#: 6-22362.00 Length

Plan Year: 2022 Parent Year: 2022 12.36

KY-355

Owen

FUND	РН	2024	2025	2026	2027	2028	2029	2030	Phase Total
STP4	D	\$0	\$0	\$155,000	\$0	\$0	\$0	\$0	\$155,000
STP4	С	\$0	\$0	\$2,945,000	\$0	\$0	\$0	\$0	\$2,945,000
FY TOT	AL:	\$0	\$0	\$3,100,000	\$0	\$0	\$0	\$0	\$3,100,000

Pendleton KY-159 From MP 0.180 To 0.250 INSTALL GUARDRAIL ON KY-159 IN On NHS Description:

PENDLETON COUNTY NO

SAF-GUARDRAIL(P) Type of Work:

6-4317.00 Parent#: Item#: 6-4317.00 Length Bridge ID:

Plan Year: 2020 Parent Year: 2020 0.07

FUND	РН	2024	2025	2026	2027	2028	2029	2030	Phase Total
GR	С	\$0	\$0	\$16,000	\$0	\$0	\$0	\$0	\$16,000
FY TOT	AL:	\$0	\$0	\$16,000	\$0	\$0	\$0	\$0	\$16,000

Pendleton US-27 From MP 16.870 To 16.984 On NHS Description: ADDRESS DEFICIENCIES OF BRIDGE ON US

27 OVER SO.FK. LICKING RIVER NO (096B00021N)

Type of Work: AM-BRIDGE (P) Item#: 6-10059.00 Parent#: 6-10059.00 Length Bridge ID: 096B00021N

Plan Year: 2024 Parent Year: 2024 0.11

2024 2025 2027 2030 FUND PH 2026 2028 2029 **Phase Total** BRZ D \$0 \$0 \$0 \$0 \$0 \$1,732,690 \$0 \$1,732,690 \$0 \$0 \$0 \$0 \$0 FY TOTAL: \$1,732,690 \$0 \$1,732,690

From MP 9.700 To 10.000 On NHS Description: INSTALL GUARDRAIL ON KY-7 IN PERRY Perry KY-7

NO

COUNTY

SAF-GUARDRAIL(P) Type of Work:

Item#: 10-4317.00 Parent#: 10-4317.00 Bridge ID: Length

2020 0.30 Plan Year: 2020 Parent Year:

FUND PH 2024 2025 2026 2027 2028 2029 2030 **Phase Total** GR C \$0 \$0 \$64,000 \$0 \$0 \$0 \$0 \$64,000 **FY TOTAL:** \$0 \$0 \$64,000 \$0 \$0 \$0 \$0 \$64,000

KY-476 Perry From MP 3.648 To 3.656 On NHS Description: BRIDGE PROJECT IN PERRY COUNTY ON (097B00005N) KY-476 AT JAKES CREEK NO

Type of Work: AM-BRIDGE (P)

Item#: 10-10056.00 Parent#: 10-10056.00 Length Bridge ID: 097B00005N Plan Year: 2022 Parent Year: 2022 0.01

FUND	РН	2024	2025	2026	2027	2028	2029	2030	Phase Total
BRX	D	\$0	\$0	\$0	\$0	\$0	\$0	\$123,786	\$123,786
BRX	С	\$0	\$0	\$0	\$0	\$0	\$0	\$825,240	\$825,240
FY TOT	AL:	\$0	\$0	\$0	\$0	\$0	\$0	\$949,026	\$949,026

Perry KY-7 From MP 2.830 To 13.550

On NHS Description:

ADDRESS CONDITION OF KY-7 FROM

NO

MILEPOINT 2.83 TO MILEPOINT 13.55

Type of Work: AM-PAVEMENT (PRI)(P)

Item#: Plan Year: 10-20034.00 Parent#:

10-20034.00 2024 Parent Year:

Length 2024 10.72

Bridge ID:

FUND	РН	2024	2025	2026	2027	2028	2029	2030	Phase Total
STP4	D	\$0	\$0	\$0	\$0	\$0	\$0	\$75,000	\$75,000
STP4	С	\$0	\$0	\$0	\$0	\$0	\$0	\$1,425,000	\$1,425,000
FY TOT	AL:	\$0	\$0	\$0	\$0	\$0	\$0	\$1,500,000	\$1,500,000

YES

Perry HR-9006 From MP 51.026 To 55.970

On NHS Description:

ADDRESS CONDITION OF HAL ROGERS DANIEL BOONE PARKWAY FROM MILEPOINT

51.026 TO MILEPOINT 56.1

Type of Work: AM-PAVEMENT (PKY)(P)

Item#:

10-22203.00 Parent#:

10-22203.00

Length

Bridge ID:

Plan Ye	ar:	2022 Pa	rent Year:	2022 4.94					
FUND	РН	2024	2025	2026	2027	2028	2029	2030	Phase Total
STP4	D	\$0	\$0	\$0	\$0	\$0	\$450,463	\$0	\$450,463
STP4	С	\$0	\$0	\$0	\$0	\$0	\$4,054,164	\$0	\$4,054,164
FY TOT	AL:	\$0	\$0	\$0	\$0	\$0	\$4,504,627	\$0	\$4,504,627

YES

HR-9006 Perry

From MP 57.300 To 59.088

On NHS Description:

ADDRESS CONDITION OF HAL ROGERS

DANIEL BOONE PARKWAY FROM MILEPOINT 57.185 TO MILEPOINT 59.088

Type of Work: AM-PAVEMENT (PKY)(P)

Bridge ID:

Item#: Plan Year: 10-22204.00 Parent#:

2022 Parent Year:

10-22204.00

Length

2022 1.79

FUND	РН	2024	2025	2026	2027	2028	2029	2030	Phase Total
NHPM	D	\$0	\$0	\$0	\$900,000	\$0	\$0	\$0	\$900,000
NHPM	С	\$0	\$0	\$0	\$8,100,000	\$0	\$0	\$0	\$8,100,000
FY TOT	AL:	\$0	\$0	\$0	\$9,000,000	\$0	\$0	\$0	\$9,000,000

NO

Pike KY-194

From MP 71.650 To 72.000

On NHS Description:

INSTALL GUARDRAIL ON KY-194 IN PIKE

COUNTY

Type of Work: SAF-GUARDRAIL(P)

Bridge ID:

Item#: 12-4319.00 Parent#: 12-4319.00 Length

Plan Year: 2020 Parent Year:

2020 0.35

FUND	РН	2024	2025	2026	2027	2028	2029	2030	Phase Total
GR	С	\$0	\$74,000	\$0	\$0	\$0	\$0	\$0	\$74,000
FY TOT	AL:	\$0	\$74,000	\$0	\$0	\$0	\$0	\$0	\$74,000

NO

Pike KY-194 From MP 51.000 To 51.190

On NHS Description:

Bridge ID:

INSTALL GUARDRAIL ON KY-194 IN PIKE

COUNTY

Type of Work: SAF-GUARDRAIL(P)

Item#: 12-4350.00 Parent#: 12-4350.00 Length

Plan Year: 2020 Parent Year:

2020

0.19

FUND PH 2024 2025 2026 2027 2028 2029 2030 **Phase Total** \$41,000 GR С \$0 \$41,000 \$0 \$0 \$0 \$0 \$0 \$0 \$41,000 \$0 \$0 \$0 \$0 \$0 \$41,000 FY TOTAL:

Pike KY-194 From MP 56.510 To 56.900 INSTALL GUARDRAIL ON KY-194 IN PIKE On NHS Description:

COUNTY NO

Bridge ID:

SAF-GUARDRAIL(P) Type of Work:

Item#: 12-4351.00 Parent#: 12-4351.00 Length Plan Year: 2020 Parent Year: 2020 0.39

2024 2025 2026 2027 2028 2029 2030 **Phase Total** FUND PH С \$0 \$83,000 \$0 \$0 \$0 \$0 \$0 \$83,000 GR FY TOTAL: \$0 \$83,000 \$0 \$0 \$0 \$0 \$0 \$83,000

KY-194 Pike From MP 69.000 To 69.200 On NHS Description: INSTALL GUARDRAIL ON KY-194 IN PIKE

> COUNTY NO

Type of Work: SAF-GUARDRAIL(P)

Item#: 12-4352.00 Parent#: 12-4352.00 Length Bridge ID:

Plan Year: 2020 Parent Year: 2020 0.20

FUND	РН	2024	2025	2026	2027	2028	2029	2030	Phase Total
GR	С	\$0	\$44,000	\$0	\$0	\$0	\$0	\$0	\$44,000
FY TOT	AL:	\$0	\$44,000	\$0	\$0	\$0	\$0	\$0	\$44,000

KY-194 From MP 69.660 To 70.000 INSTALL GUARDRAIL ON KY-194 IN PIKE Pike On NHS Description: NO

COUNTY

Type of Work: SAF-GUARDRAIL(P)

Item# 12-4353.00 Parent#: 12-4353.00 Length Bridge ID: Plan Year: 2020 Parent Year: 2020 0.34

\$72,000

2024 2025 2026 2027 2028 2029 2030 FUND PH **Phase Total** \$72,000 \$0 \$0 \$72,000 GR C \$0 \$0 \$0 \$0

\$0

INSTALL GUARDRAIL ON KY-122 IN PIKE Pike **KY-122** From MP 8.000 To 8.150 On NHS Description:

COUNTY

\$0

\$0

\$72,000

\$0

Type of Work: SAF-GUARDRAIL(P)

\$0

Item#: 12-4363.00 Parent#: 12-4363.00 Length Bridge ID:

2020 Parent Year: 2020 0.15 Plan Year:

\$0

FY TOTAL:

2024 2030 FUND PH 2025 2026 2027 2028 2029 **Phase Total** GR С \$0 \$34,000 \$0 \$0 \$0 \$0 \$0 \$34,000 \$0 \$34,000 **FY TOTAL:** \$34,000 \$0 \$0 \$0 \$0 \$0

From MP 62.430 To 62.650 INSTALL GUARDRAIL ON KY-194 IN PIKE KY-194 Pike On NHS Description:

COUNTY NO

Type of Work: SAF-GUARDRAIL(P)

Item#: 12-4364.00 Parent#: 12-4364.00 Length **Bridge ID:**

Plan Year: 2020 Parent Year: 2020 0.22

FUND PH 2024 2025 2026 2027 2028 2029 2030 **Phase Total** С \$45,000 GR \$0 \$45,000 \$0 \$0 \$0 \$0 \$0 FY TOTAL: \$0 \$45,000 \$0 \$0 \$0 \$0 \$0 \$45,000

Pike KY-194 From MP 70.800 To 71.000 On NHS Description: INSTALL GUARDRAIL ON KY-194 IN PIKE

NO

COUNTY

Type of Work: SAF-GUARDRAIL(P)

12-4365.00 Parent#: 12-4365.00 Bridge ID: Item#: Length

Plan Year: 2020 2020 Parent Year: 0.20

FUND PH 2024 2025 2026 2027 2028 2029 2030 **Phase Total** С \$0 \$43,000 \$0 \$0 \$0 \$0 \$0 \$43,000 GR **FY TOTAL:** \$0 \$43,000 \$0 \$0 \$0 \$0 \$0 \$43,000

Pike KY-194 From MP 72.000 To 72.170 INSTALL GUARDRAIL ON KY-194 IN PIKE On NHS Description:

COUNTY NO

Bridge ID:

SAF-GUARDRAIL(P) Type of Work:

Item#: 12-4366.00 Parent#: 12-4366.00 Length

Plan Year: 2020 Parent Year: 2020 0.17

FUND	РН	2024	2025	2026	2027	2028	2029	2030	Phase Total
GR	С	\$0	\$36,000	\$0	\$0	\$0	\$0	\$0	\$36,000
FY TOT	ΓAL:	\$0	\$36,000	\$0	\$0	\$0	\$0	\$0	\$36,000

Pike KY-194 INSTALL GUARDRAIL ON KY-194 IN PIKE From MP 72.170 To 72.500 On NHS Description:

> COUNTY NO

Type of Work: SAF-GUARDRAIL(P)

Item#: 12-4367.00 Parent#: 12-4367.00 Length Bridge ID:

Plan Year: 2020 Parent Year: 2020 0.33

FUND	РН	2024	2025	2026	2027	2028	2029	2030	Phase Total
GR	С	\$0	\$70,000	\$0	\$0	\$0	\$0	\$0	\$70,000
FY TOT	AL:	\$0	\$70,000	\$0	\$0	\$0	\$0	\$0	\$70,000

From MP 72.500 To 72.810 INSTALL GUARDRAIL ON KY-194 IN PIKE Pike KY-194 On NHS Description:

NO

COUNTY

Type of Work: SAF-GUARDRAIL(P)

Item#: 12-4368.00 Parent#: 12-4368.00 Length Bridge ID:

Plan Year: 2020 Parent Year: 2020 0.31

FUND	РΗ	2024	2025	2026	2027	2028	2029	2030	Phase Total
GR	С	\$0	\$68,000	\$0	\$0	\$0	\$0	\$0	\$68,000
FY TOT	AL:	\$0	\$68,000	\$0	\$0	\$0	\$0	\$0	\$68,000

Pike KY-611 From MP 2.620 To 3.190 On NHS Description: INSTALL GUARDRAIL ON KY-611 IN PIKE COUNTY

NO

Type of Work: SAF-GUARDRAIL(P)

Item#: 12-4369.00 Parent#: 12-4369.00 Bridge ID:

Length

2020 Parent Year: 2020 Plan Year: 0.57

FUND	РН	2024	2025	2026	2027	2028	2029	2030	Phase Total
GR	С	\$0	\$121,000	\$0	\$0	\$0	\$0	\$0	\$121,000
FY TOT	AL:	\$0	\$121,000	\$0	\$0	\$0	\$0	\$0	\$121,000

From MP 3.200 To 3.630 Pike **KY-611** INSTALL GUARDRAIL ON KY-611 IN PIKE On NHS Description:

COUNTY NO

Type of Work: SAF-GUARDRAIL(P)

Item#: 12-4370.00 Parent#: 12-4370.00 Length Bridge ID:

Plan Year: 2020 Parent Year: 2020 0.43

FUND PH 2024 2025 2026 2027 2028 2029 2030 **Phase Total** С \$0 \$90,000 GR \$90,000 \$0 \$0 \$0 \$0 \$0 FY TOTAL: \$0 \$90,000 \$0 \$0 \$0 \$0 \$0 \$90,000

Pike **KY-122** From MP 10.480 To 10.590 On NHS Description: INSTALL GUARDRAIL ON KY-122 IN PIKE

NO

COUNTY

Type of Work: SAF-GUARDRAIL(P)

12-4383.00 Parent#: Bridge ID: Item#: 12-4383.00 Length

Plan Year: 2020 Parent Year: 2020 0.11

FUND PH 2024 2025 2026 2027 2028 2029 2030 **Phase Total** С \$0 \$24,000 \$0 \$0 \$0 \$0 \$0 \$24,000 GR **FY TOTAL:** \$0 \$24,000 \$0 \$0 \$0 \$0 \$0 \$24,000

Pike KY-1441 From MP 10.600 To 11.220 On NHS Description: INSTALL GUARDRAIL ON KY-1441 IN PIKE

NO COUNTY

Type of Work: SAF-GUARDRAIL(P)

Item#: 12-4384.00 Parent#: 12-4384.00 Length Bridge ID:

Plan Year: 2020 **Parent Year:** 2020 0.62

FUND	РН	2024	2025	2026	2027	2028	2029	2030	Phase Total
GR	С	\$0	\$131,000	\$0	\$0	\$0	\$0	\$0	\$131,000
FY TOT	ΓAL:	\$0	\$131,000	\$0	\$0	\$0	\$0	\$0	\$131,000

Pike KY-1056 From MP 9.130 To 9.420 On NHS Description: INSTALL GUARDRAIL ON KY-1056 IN PIKE

NO COUNTY

Type of Work: SAF-GUARDRAIL(P)

Item#: 12-4410.00 Parent#: 12-4410.00 Length Bridge ID:

Plan Year: 2020 **Parent Year:** 2020 0.29

FUND	РН	2024	2025	2026	2027	2028	2029	2030	Phase Total
GR	С	\$0	\$62,000	\$0	\$0	\$0	\$0	\$0	\$62,000
FY TOT	ΓAL:	\$0	\$62,000	\$0	\$0	\$0	\$0	\$0	\$62,000

Pike KY-1469 From MP 6.430 To 6.650 On NHS Description: INSTALL GUARDRAIL ON KY-1469 IN PIKE

NO COUNTY

Type of Work: SAF-GUARDRAIL(P)

Item#: 12-4411.00 Parent#: 12-4411.00 Length Bridge ID:

Plan Year: 2020 **Parent Year:** 2020 0.22

FUND	РН	2024	2025	2026	2027	2028	2029	2030	Phase Total
GR	С	\$0	\$48,000	\$0	\$0	\$0	\$0	\$0	\$48,000
FY TOT	AL:	\$0	\$48,000	\$0	\$0	\$0	\$0	\$0	\$48,000

Pike KY-1469 From MP 6.700 To 6.970 On NHS Description: INSTALL GUARDRAIL ON KY-1469 IN PIKE

NO Co

Type of Work: SAF-GUARDRAIL(P)

Item#: 12-4412.00 Parent#: 12-4412.00 Length Bridge ID:

Plan Year: 2020 Parent Year: 2020 0.27

2024 2030 FUND PH 2025 2026 2027 2028 2029 **Phase Total** \$58,000 GR С \$0 \$58,000 \$0 \$0 \$0 \$0 \$0 \$0 \$58,000 **FY TOTAL:** \$58,000 \$0 \$0 \$0 \$0 \$0

Pike KY-1499 From MP 4.000 To 4.680 On NHS Description: INSTALL GUARDRAIL ON KY-1499 IN PIKE

NO COUNTY

Type of Work: SAF-GUARDRAIL(P)

Item#: 12-4413.00 Parent#: 12-4413.00 Length Bridge ID:

Plan Year: 2020 **Parent Year:** 2020 0.68

\$0

FY TOTAL:

FUND PH 2024 2025 2026 2027 2028 2029 2030 **Phase Total** С \$144,000 GR \$0 \$144,000 \$0 \$0 \$0 \$0 \$0 FY TOTAL: \$0 \$144,000 \$0 \$0 \$0 \$0 \$0 \$144,000

Pike KY-194 From MP 57.000 To 57.500 On NHS Description: INSTALL GUARDRAIL ON KY-194 IN PIKE

NO

COUNTY

Type of Work: SAF-GUARDRAIL(P)

\$0

\$0

\$0

\$106,000

Item#: 12-4414.00 Parent#: 12-4414.00 Length Bridge ID:

\$0

Plan Year: 2020 Parent Year: 2020 0.50

\$106,000

FUND PH 2024 2025 2026 2027 2028 2029 2030 **Phase Total** С \$0 \$106,000 \$0 \$0 \$0 \$0 \$0 \$106,000 GR

\$0

Pike From MP 1.030 To 1.480 **KY-197** INSTALL GUARDRAIL ON KY-197 IN PIKE On NHS Description:

COUNTY NO

Bridge ID:

Type of Work: SAF-GUARDRAIL(P)

Item#: 12-4415.00 Parent#: 12-4415.00 Length

Plan Year: 2020 Parent Year: 2020 0.45

FUND	РН	2024	2025	2026	2027	2028	2029	2030	Phase Total
GR	С	\$0	\$96,000	\$0	\$0	\$0	\$0	\$0	\$96,000
FY TOT	AL:	\$0	\$96,000	\$0	\$0	\$0	\$0	\$0	\$96,000

Pike KY-197 From MP 1.510 To 1.750 On NHS Description: INSTALL GUARDRAIL ON KY-197 IN PIKE

> COUNTY NO

Type of Work: SAF-GUARDRAIL(P)

Item#: 12-4416.00 Parent#: 12-4416.00 Length Bridge ID:

Plan Year: 2020 Parent Year: 2020 0.24

FUND	РН	2024	2025	2026	2027	2028	2029	2030	Phase Total
GR	С	\$0	\$51,000	\$0	\$0	\$0	\$0	\$0	\$51,000
FY TOT	ΓAL:	\$0	\$51,000	\$0	\$0	\$0	\$0	\$0	\$51,000

KY-197 From MP 2.040 To 2.290 INSTALL GUARDRAIL ON KY-197 IN PIKE Pike On NHS Description:

NO

COUNTY

Type of Work: SAF-GUARDRAIL(P)

Bridge ID: Item#: 12-4417.00 Parent#: 12-4417.00 Length

2020 Plan Year: 2020 Parent Year: 0.25

FUND	РН	2024	2025	2026	2027	2028	2029	2030	Phase Total
GR	С	\$0	\$53,000	\$0	\$0	\$0	\$0	\$0	\$53,000
FY TOT	AL:	\$0	\$53,000	\$0	\$0	\$0	\$0	\$0	\$53,000

Pike **KY-197** From MP 2.340 To 2.720 On NHS Description: INSTALL GUARDRAIL ON KY-197 IN PIKE COUNTY

NO

SAF-GUARDRAIL(P) Type of Work:

Item#: 12-4418.00 Parent#: 12-4418.00 Length Bridge ID:

Plan Year: 2020 Parent Year: 2020 0.38

FUND	РН	2024	2025	2026	2027	2028	2029	2030	Phase Total
GR	С	\$0	\$80,000	\$0	\$0	\$0	\$0	\$0	\$80,000
FY TOT	AL:	\$0	\$80,000	\$0	\$0	\$0	\$0	\$0	\$80,000

From MP 2.720 To 2.790 Pike **KY-197** INSTALL GUARDRAIL ON KY-197 IN PIKE On NHS Description:

COUNTY NO

> Type of Work: SAF-GUARDRAIL(P)

Item#: 12-4419.00 Parent#: 12-4419.00 Length Bridge ID:

Plan Year: 2020 Parent Year: 2020 0.07

FUND	РН	2024	2025	2026	2027	2028	2029	2030	Phase Total
GR	С	\$0	\$16,000	\$0	\$0	\$0	\$0	\$0	\$16,000
FY TOT	AL:	\$0	\$16,000	\$0	\$0	\$0	\$0	\$0	\$16,000

Pike **KY-197** From MP 4.070 To 4.250 On NHS Description: INSTALL GUARDRAIL ON KY-197 IN PIKE NO

COUNTY

Type of Work: SAF-GUARDRAIL(P)

Bridge ID: Item#: 12-4421.00 Parent#: 12-4421.00 Length

Plan Year: 2020 Parent Year: 2020 0.18

FUND	РН	2024	2025	2026	2027	2028	2029	2030	Phase Total
GR	С	\$0	\$38,000	\$0	\$0	\$0	\$0	\$0	\$38,000
FY TOT	AL:	\$0	\$38,000	\$0	\$0	\$0	\$0	\$0	\$38,000

Pike KY-122 From MP 14.270 To 14.420 On NHS Description: INSTALL GUARDRAIL ON KY-122 IN PIKE

NO COUNTY

Type of Work: SAF-GUARDRAIL(P)
tem#: 12-4455.00 Parent#: 12-4455.00 Length Bridge ID:

 Item#:
 12-4455.00
 Parent#:
 12-4455.00
 Length

 Plan Year:
 2020
 Parent Year:
 2020
 0.15

FUND PH 2024 2025 2026 2027 2028 2029 2030 **Phase Total** С \$0 \$0 \$32,000 \$0 \$0 \$0 \$0 \$32,000 GR FY TOTAL: \$0 \$0 \$32,000 \$0 \$0 \$0 \$0 \$32,000

Pike KY-122 From MP 14.490 To 14.930 On NHS Description: INSTALL GUARDRAIL ON KY-122 IN PIKE

NO COUNTY

Type of Work: SAF-GUARDRAIL(P)

Item#: 12-4456.00 Parent#: 12-4456.00 Length Bridge ID:

Plan Year: 2020 **Parent Year:** 2020 0.44

FUND	РН	2024	2025	2026	2027	2028	2029	2030	Phase Total
GR	С	\$0	\$0	\$93,000	\$0	\$0	\$0	\$0	\$93,000
FY TOT	AL:	\$0	\$0	\$93,000	\$0	\$0	\$0	\$0	\$93,000

Pike KY-1469 From MP 7.140 To 7.310 On NHS Description: INSTALL GUARDRAIL ON KY-1469 IN PIKE

NO COUNTY

Type of Work: SAF-GUARDRAIL(P)
em#: 12-4457.00 Parent#: 12-4457.00 Length Bridge ID:

 Item#:
 12-4457.00
 Parent#:
 12-4457.00
 Length
 Br

 Plan Year:
 2020
 Parent Year:
 2020
 0.17

2024 2025 2026 2027 2028 2029 2030 FUND PH **Phase Total** С \$0 \$36,000 \$0 \$0 \$0 \$36,000 GR \$0 \$0 **FY TOTAL:** \$0 \$0 \$36,000 \$0 \$0 \$0 \$0 \$36,000

Pike KY-1469 From MP 7.440 To 7.550 On NHS Description: INSTALL GUARDRAIL ON KY-1469 IN PIKE

NO COUNTY

Type of Work: SAF-GUARDRAIL(P)

Item#: 12-4458.00 Parent#: 12-4458.00 Length Bridge ID:

Plan Year: 2020 **Parent Year:** 2020 0.11

2024 2030 FUND PH 2025 2026 2027 2028 2029 **Phase Total** \$22,000 GR С \$0 \$0 \$22,000 \$0 \$0 \$0 \$0 \$0 \$0 **FY TOTAL:** \$0 \$22,000 \$0 \$0 \$0 \$22,000

Pike KY-1499 From MP 2.140 To 2.350 On NHS Description: INSTALL GUARDRAIL ON KY-1499 IN PIKE

NO COUNTY

Type of Work: SAF-GUARDRAIL(P)

Item#: 12-4459.00 Parent#: 12-4459.00 Length Bridge ID:

Plan Year: 2020 **Parent Year:** 2020 0.21

FUND	РН	2024	2025	2026	2027	2028	2029	2030	Phase Total
GR	С	\$0	\$0	\$45,000	\$0	\$0	\$0	\$0	\$45,000
FY TOT	AL:	\$0	\$0	\$45,000	\$0	\$0	\$0	\$0	\$45,000

Pike KY-194 From MP 9.110 To 9.290 On NHS Description: INSTALL GUARDRAIL ON KY-194 IN PIKE

NO COUNTY

Type of Work: SAF-GUARDRAIL(P)

Item#: 12-4460.00 Parent#: 12-4460.00 Length Bridge ID:

Plan Year: 2020 **Parent Year:** 2020 0.18

FUND	РН	2024	2025	2026	2027	2028	2029	2030	Phase Total
GR	С	\$0	\$0	\$39,000	\$0	\$0	\$0	\$0	\$39,000
FY TOT	AL:	\$0	\$0	\$39,000	\$0	\$0	\$0	\$0	\$39,000

Pike KY-194 From MP 9.950 To 10.000 INSTALL GUARDRAIL ON KY-194 IN PIKE On NHS Description:

> COUNTY NO

SAF-GUARDRAIL(P) Type of Work:

12-4461.00 Item#: 12-4461.00 Parent#: Length Bridge ID:

Plan Year: 2020 Parent Year: 2020 0.05

FUND	РН	2024	2025	2026	2027	2028	2029	2030	Phase Total
GR	С	\$0	\$0	\$11,000	\$0	\$0	\$0	\$0	\$11,000
FY TOT	AL:	\$0	\$0	\$11,000	\$0	\$0	\$0	\$0	\$11,000

Pike KY-194 From MP 52.635 To 52.715 On NHS Description: INSTALL GUARDRAIL ON KY-194 IN PIKE

> COUNTY NO

Type of Work: SAF-GUARDRAIL(P)

Item#: 12-4462.00 Parent#: 12-4462.00 Length Bridge ID:

Plan Year: 2020 Parent Year: 2020 0.08

FUND	РН	2024	2025	2026	2027	2028	2029	2030	Phase Total
GR	С	\$0	\$0	\$17,000	\$0	\$0	\$0	\$0	\$17,000
FY TOT	AL:	\$0	\$0	\$17,000	\$0	\$0	\$0	\$0	\$17,000

KY-610 From MP 4.000 To 4.280 INSTALL GUARDRAIL ON KY-610 IN PIKE Pike On NHS Description: NO

COUNTY

Type of Work: SAF-GUARDRAIL(P)

Bridge ID: Item#: 12-4463.00 Parent#: 12-4463.00 Length

Plan Year: 2020 Parent Year: 2020 0.28

FU	JND	РΗ	2024	2025	2026	2027	2028	2029	2030	Phase Total
	GR.	С	\$0	\$0	\$60,000	\$0	\$0	\$0	\$0	\$60,000
FY	TOT	AL:	\$0	\$0	\$60,000	\$0	\$0	\$0	\$0	\$60,000

Pike **KY-308** From MP 0.778 To 0.784 On NHS Description: BRIDGE PROJECT IN PIKE COUNTY ON (098B00009N) KY-308 AT ROAD FK.ROAD NO

CREEK

Type of Work: AM-BRIDGE (P) Item#: 12-10131.00 Parent#: 12-10131.00 Length Bridge ID: 098B00009N

Plan Year: 0.01 2022 Parent Year: 2022

FUND	РΗ	2024	2025	2026	2027	2028	2029	2030	Phase Total
BRX	D	\$0	\$0	\$0	\$0	\$0	\$77,616	\$0	\$77,616
BRX	С	\$0	\$0	\$0	\$0	\$0	\$517,440	\$0	\$517,440
FY TOT	AL:	\$0	\$0	\$0	\$0	\$0	\$595,056	\$0	\$595,056

Pike **KY-1426** From MP 17.065 To 17.077 On NHS Description: BRIDGE PROJECT IN PIKE COUNTY ON

(098B00013N) KY-1426 AT BENT BRANCH NO

Type of Work: AM-BRIDGE (P)

Item#: 12-10132.00 Parent#: 12-10132.00 Length Bridge ID: 098B00013N Plan Year: 2022 Parent Year: 2022 0.01

2024 2025 2026 2027 2028 2029 2030 FUND PH **Phase Total** \$0 \$0 \$0 \$0 \$0 \$151,938 BRX D \$151,938 \$0 С \$0 \$0 \$0 \$0 \$0 \$1,012,920 BRX \$0 \$1,012,920 \$0 \$0 \$0 \$0 \$0 **FY TOTAL:** \$151,938 \$1,012,920 \$1,164,858

NO

Pike KY-1441 From MP 6.524 To 6.528

BRIDGE PROJECT IN PIKE COUNTY ON On NHS Description:

(098B00135N) KY-1441 AT RACCOON CREEK

Type of Work: AM-BRIDGE (P) Bridge ID: 098B00135N

Item#: 12-10137.00 Parent#: 12-10137.00 Length

Plan Year: 2022 Parent Year: 2022 0.00

FUND	РН	2024	2025	2026	2027	2028	2029	2030	Phase Total
FBP	D	\$0	\$75,000	\$0	\$0	\$0	\$0	\$0	\$75,000
FBP	С	\$0	\$750,000	\$0	\$0	\$0	\$0	\$0	\$750,000
FY TOT	AL:	\$0	\$825,000	\$0	\$0	\$0	\$0	\$0	\$825,000

Pike KY-1441 From MP 9.698 To 9.714 On NHS Description: BRIDGE PROJECT IN PIKE COUNTY ON

> (098B00235N) KY-1441 AT RACCOON CREEK NO

Type of Work: AM-BRIDGE (P)

Item#: 12-10139.00 Parent#: 12-10139.00 Length **Bridge ID:** 098B00235N

Plan Year: 2022 Parent Year: 2022 0.02

2024 2025 2027 2028 2029 2030 FUND PH 2026 **Phase Total FBP** D \$0 \$0 \$0 \$0 \$0 \$0 \$125,000 \$125,000 \$0 \$0 \$0 \$0 \$0 \$125,000 \$125,000 **FY TOTAL:** \$0

Pike **US-119** From MP 0.027 To 0.056 ADDRESS DEFICIENCIES OF BRIDGE ON US On NHS Description:

119 OVER TUG FORK (098B00001N) YES

Type of Work: AM-BRIDGE (P)

Item#: 12-10152.00 Parent#: 12-10152.00 Length Bridge ID:

2024 Plan Year: 2024 Parent Year: 0.03

FUND PH 2024 2025 2026 2027 2028 2029 2030 **Phase Total** \$0 \$0 \$1,000,000 \$0 \$0 \$0 \$1,320,000 BRX С \$320,000 FY TOTAL: \$0 \$0 \$320,000 \$1,000,000 \$0 \$0 \$0 \$1,320,000

Pike KY-610 From MP 6.996 To 7.020 On NHS Description: ADDRESS DEFICIENCIES OF BRIDGE ON KY

NO

610 OVER SHELBY CREEK (098B00071N)

Type of Work: AM-BRIDGE (P)

Item#: 12-10154.00 Parent#: 12-10154.00 Length Bridge ID: 098B00071N

Plan Year: 2024 Parent Year: 2024 0.02

2024 2027 2028 2029 2030 FUND PH 2025 2026 **Phase Total** BRX D \$0 \$0 \$0 \$0 \$0 \$0 \$257,160 \$257,160 \$0 \$257,160 FY TOTAL: \$0 \$0 \$0 \$0 \$0 \$257,160

Pike CR-1338 From MP 0.063 To 0.073 On NHS Description: ADDRESS DEFICIENCIES OF BRIDGE ON CR

1338 OVER JOHNS CREEK (098C00127N) NO

AM-BRIDGE (P) Type of Work:

12-10155.00 Item#: 12-10155.00 Parent#: Bridge ID: Length

Plan Year: 2024 Parent Year: 2024 0.01

2024 2025 2026 2027 2028 2029 2030 FUND PH **Phase Total** \$0 \$0 \$0 \$0 \$0 \$105,336 \$0 \$105,336 BRX D **FY TOTAL:** \$0 \$0 \$0 \$0 \$0 \$105,336 \$0 \$105,336

YES

Pike US-119

From MP 10.480 To 16.853

On NHS Description:

ADDRESS CONDITION OF US-119 FROM

MILEPOINT 12.23 TO MILEPOINT 16.85

Type of Work:

Plan Year:

Item#:

12-20003.00 Parent#:

2018 Parent Year:

12-20003.00 Length

2018 6.37 Bridge ID:

AM-PAVEMENT (PRI)(P)

FUND	РΗ	2024	2025	2026	2027	2028	2029	2030	Phase Total
STP3	D	\$0	\$115,500	\$0	\$0	\$0	\$0	\$0	\$115,500
STP3	С	\$0	\$2,194,500	\$0	\$0	\$0	\$0	\$0	\$2,194,500
FY TOT	AL:	\$0	\$2,310,000	\$0	\$0	\$0	\$0	\$0	\$2,310,000

NO

Powell

KY-82

From MP 1.000 To 1.150

On NHS Description:

INSTALL GUARDRAIL ON KY-82 IN POWELL

COUNTY

Type of Work:

SAF-GUARDRAIL(P)

Item#: Plan Year: 10-4318.00 Parent#:

2020 Parent Year:

10-4318.00 Length 2020 0.15

Bridge ID:

FUND	РН	2024	2025	2026	2027	2028	2029	2030	Phase Total
GR	С	\$0	\$0	\$32,000	\$0	\$0	\$0	\$0	\$32,000
FY TOT	AL:	\$0	\$0	\$32,000	\$0	\$0	\$0	\$0	\$32,000

KY-1184 Powell

From MP 0.200 To 0.234

On NHS Description:

BRIDGE PROJECT IN POWELL COUNTY ON

(099B00043N) KY-1184 AT RED RIVER

NO

Type of Work: AM-BRIDGE (P)

Item#: Plan Year: 10-10058.00 Parent#:

2022 Parent Year:

10-10058.00

2022 0.03

Length

Bridge ID: 099B00043N

FUND	РН	2024	2025	2026	2027	2028	2029	2030	Phase Total
BRX	D	\$0	\$0	\$0	\$0	\$0	\$454,000	\$0	\$454,000
BRX	С	\$0	\$0	\$0	\$0	\$0	\$4,540,000	\$0	\$4,540,000
FY TOT	AL:	\$0	\$0	\$0	\$0	\$0	\$4,994,000	\$0	\$4,994,000

YES

KY-9000 Powell

From MP 11.913 To 19.150

On NHS Description:

ADDRESS CONDITION OF BERT T. COMBS MOUNTAIN PARKWAY FROM MILEPOINT

11.913 TO MILEPOINT 19.228

Type of Work: AM-PAVEMENT (PKY)(P)

Bridge ID:

Item#: Plan Year: 10-20004.00 Parent#:

2018 Parent Year:

10-20004.00

Length 2018 7.24

FUND	РН	2024	2025	2026	2027	2028	2029	2030	Phase Total
STP4	D	\$0	\$0	\$0	\$0	\$0	\$692,710	\$0	\$692,710
STP4	С	\$0	\$0	\$0	\$0	\$0	\$6,234,390	\$0	\$6,234,390
FY TOT	AL:	\$0	\$0	\$0	\$0	\$0	\$6,927,100	\$0	\$6,927,100

Powell KY-9000 From MP 19.150 To 22.307

On NHS Description: YES

ADDRESS CONDITION OF BERT T. COMBS MOUNTAIN PARKWAY FROM MILEPOINT

19.228 TO MILEPOINT 22.307

Type of Work: AM-PAVEMENT (PKY)(P)

Item#:

10-20005.00 Parent#:

10-20005.00

Length

Bridge ID:

Plan Year: 2018 Parent Year: 2018 3.16

FUND	РН	2024	2025	2026	2027	2028	2029	2030	Phase Total
STP4	D	\$0	\$0	\$0	\$0	\$0	\$291,573	\$0	\$291,573
STP4	С	\$0	\$0	\$0	\$0	\$0	\$2,624,153	\$0	\$2,624,153
FY TOT	AL:	\$0	\$0	\$0	\$0	\$0	\$2,915,726	\$0	\$2,915,726

YES

From MP 32.787 To 36.000

On NHS Description:

ADDRESS CONDITION OF BERT T. COMBS

MOUNTAIN PARKWAY FROM MILEPOINT

32.787 TO MILEPOINT 36

Type of Work: PAVEMENT REHAB-PRK(P)

Item#:

Item#:

Powell

10-20008.00 Parent#:

KY-9000

10-20008.00 Length Bridge ID:

Plan Ye	ar:	2018 Pa	rent Year:	2018 3.	21			
FUND	РН	2024	2025	2026		2027	2028	
NILIDIA	Ъ	¢240.000	CO		ተባ	¢Ω	Φſ	`

FUND	PH	2024	2025	2026	2027	2028	2029	2030	Phase Total
NHPM	D	\$310,000	\$0	\$0	\$0	\$0	\$0	\$0	\$310,000
NHPM	С	\$2,790,000	\$0	\$0	\$0	\$0	\$0	\$0	\$2,790,000
FY TOT	AL:	\$3,100,000	\$0	\$0	\$0	\$0	\$0	\$0	\$3,100,000

NO

Powell KY-213 From MP 1.691 To 2.244

On NHS Description:

ADDRESS CONDITION OF KY-213 FROM

MILEPOINT 1.691 TO MILEPOINT 2.244

Type of Work: AM-PAVEMENT (PRI)(P)

Bridge ID:

10-20035.00 Parent#: 10-20035.00 Length Plan Year: 2024 Parent Year: 2024 0.55

FUND	РΗ	2024	2025	2026	2027	2028	2029	2030	Phase Total
STP4	D	\$0	\$0	\$0	\$17,500	\$0	\$0	\$0	\$17,500
STP4	С	\$0	\$0	\$0	\$332,500	\$0	\$0	\$0	\$332,500
FY TOT	AL:	\$0	\$0	\$0	\$350,000	\$0	\$0	\$0	\$350,000

YES

Powell KY-9000 From MP 27.376 To 32.787

On NHS Description:

ADDRESS CONDITION OF BERT T. COMBS

MOUNTAIN PARKWAY FROM MILEPOINT 27.376 TO MILEPOINT 32.787

Type of Work: AM-PAVEMENT (PKY)(P)

Item#: Plan Year: 10-22158.00 Parent#:

2022 Parent Year:

10-22158.00 2022

Length 5.41

Bridge ID:

FUND	РН	2024	2025	2026	2027	2028	2029	2030	Phase Total
NHPM	D	\$0	\$0	\$0	\$0	\$452,360	\$0	\$0	\$452,360
NHPM	С	\$0	\$0	\$0	\$0	\$4,071,236	\$0	\$0	\$4,071,236
FY TOT	AL:	\$0	\$0	\$0	\$0	\$4,523,596	\$0	\$0	\$4,523,596

NO

Pulaski KY-1247

From MP 5.980 To 6.040

On NHS Description:

INSTALL GUARDRAIL ON KY-1247 IN

PULASKI COUNTY

Type of Work:

SAF-GUARDRAIL(P)

Bridge ID:

Item#: Plan Year: 8-4316.00 Parent#: 2020 Parent Year: 8-4316.00 2020

Length 0.06

FUND	РΗ	2024	2025	2026	2027	2028	2029	2030	Phase Total
GR	С	\$0	\$15,000	\$0	\$0	\$0	\$0	\$0	\$15,000
FY TOT	AL:	\$0	\$15,000	\$0	\$0	\$0	\$0	\$0	\$15,000

NO

Pulaski

KY-1956

From MP 0.986 To 1.002

On NHS Description:

BRIDGE PROJECT IN PULASKI COUNTY ON (100B00015N) KY-1956 AT LINE CREEK

Type of Work: AM-BRIDGE (P)

Item#:

8-10063.00 Parent#:

8-10063.00

Length

Bridge ID: 100B00015N

Plan Year: 2022 Parent Year: 2022 0.02

FUND	РН	2024	2025	2026	2027	2028	2029	2030	Phase Total
BRX	D	\$0	\$0	\$0	\$0	\$0	\$230,189	\$0	\$230,189
BRX	С	\$0	\$0	\$0	\$0	\$0	\$0	\$1,534,593	\$1,534,593
FY TOT	AL:	\$0	\$0	\$0	\$0	\$0	\$230,189	\$1,534,593	\$1,764,782

NO

Pulaski **KY-80** From MP 13.698 To 13.926

On NHS Description:

BRIDGE PROJECT IN PULASKI COUNTY ON

(100B00029N) KY-80 AT FISHING CREEK

Type of Work: AM-BRIDGE (P)

Item#: Plan Year: 8-10064.00 Parent#: 2022 Parent Year: 8-10064.00 Length

0.23

2022

Bridge ID:

100B00029N

FUND	РН	2024	2025	2026	2027	2028	2029	2030	Phase Total
BRO	D	\$657,000	\$0	\$0	\$0	\$0	\$0	\$0	\$657,000
BRO	С	\$8,071,647	\$0	\$0	\$0	\$0	\$0	\$0	\$8,071,647
FY TOT	AL:	\$8,728,647	\$0	\$0	\$0	\$0	\$0	\$0	\$8,728,647

Pulaski KY-934

From MP 4.997 To 5.025

On NHS Description:

BRIDGE PROJECT IN PULASKI COUNTY ON

(100B00048N) KY-934 AT BRUSHY CREEK

NO

Type of Work: AM-BRIDGE (P)

FBP

FY TOTAL:

8-10065.00 Parent#:

\$0

\$0

2022 Parent Year:

8-10065.00 Length Bridge ID:

100B00048N

Item#: 0.03

Plan Year: 2022 Parent Year: 2022 2024 FUND PH 2025 2026

2030 2027 2028 2029 **Phase Total** \$0 \$0 \$0 \$231,000 \$231,000 \$0 \$0 \$0 \$231,000 \$231,000

Pulaski

D

KY-751 From MP 2.254 To 2.274 On NHS Description:

BRIDGE PROJECT IN PULASKI COUNTY ON

(100B00066N) KENO RD (KY-751) AT NS

(CNO&TP) SYSTEM

Type of Work: AM-BRIDGE (P)

Item#: Plan Year: 8-10066.00 Parent#:

8-10066.00

2022

\$0

\$0

Length 0.02

\$0

\$0

Bridge ID:

FUND	РН	2024	2025	2026	2027	2028	2029	2030	Phase Total
BRX	D	\$0	\$0	\$0	\$0	\$0	\$470,449	\$0	\$470,449
BRX	С	\$0	\$0	\$0	\$0	\$0	\$3,136,328	\$0	\$3,136,328
FY TOT	AL:	\$0	\$0	\$0	\$0	\$0	\$3,606,777	\$0	\$3,606,777

NO

Pulaski KY-3260 From MP 0.847 To 0.859

On NHS Description:

BRIDGE PROJECT IN PULASKI COUNTY ON

(100B00093N) KY-3260 AT PITTMAN CREEK

NO

Type of Work: AM-BRIDGE (P)

8-10067.00 Parent#: 8-10067.00 Length 2022 0.01

Plan Year:

Item#:

2022 Parent Year:

Bridge ID:

100B00093N

2024 2026 2027 2029 2030 FUND PH 2025 2028 **Phase Total** \$220,000 **FBP** D \$0 \$0 \$0 \$0 \$0 \$0 \$220,000 **FBP** С \$2,200,000 \$0 \$0 \$0 \$0 \$0 \$0 \$2,200,000 \$2,420,000 \$0 **FY TOTAL:** \$2,420,000 \$0 \$0 \$0 \$0 \$0

NO

Pulaski **KY-196** From MP 8.889 To 8.893

On NHS Description:

\$0

BRIDGE PROJECT IN PULASKI COUNTY ON (100B00102N) KY-196 AT LITTLE WHITE OAK

\$0

\$400,752

Phase Total

\$52,272

\$348,480

\$400,752

Type of Work: AM-BRIDGE (P)

\$0

8-10069.00 Parent#: 8-10069.00 Bridge ID: Item#: Length

\$0

Plan Year:

FY TOTAL:

2022 Parent Year:

\$0

2022

0.00

100B00102N

CREEK

FUND	PH	2024	2025	2026	2027	2028	2029	2030
BRZ	D	\$0	\$0	\$0	\$0	\$0	\$0	\$52,272
BRZ	С	\$0	\$0	\$0	\$0	\$0	\$0	\$348,480

\$0

NO

Pulaski **KY-39** From MP 2.810 To 12.809

On NHS Description:

ADDRESS CONDITION OF KY-39 FROM MILEPOINT 6.47 TO MILEPOINT 10.673

Type of Work: AM-PAVEMENT (PRI)(P)

Plan Year:

Item#:

8-22366.00 Parent#: 2022 Parent Year: 8-22366.00 Length 2022 10.00

Bridge ID:

FUND	РН	2024	2025	2026	2027	2028	2029	2030	Phase Total
NHPM	D	\$0	\$0	\$87,500	\$0	\$0	\$0	\$0	\$87,500
NHPM	С	\$0	\$0	\$1,662,500	\$0	\$0	\$0	\$0	\$1,662,500
FY TOT	AL:	\$0	\$0	\$1,750,000	\$0	\$0	\$0	\$0	\$1,750,000

Rockcastle KY-1787 From MP 2.230 To 2.244

On NHS Description:

BRIDGE PROJECT IN ROCKCASTLE COUNTY ON (102B00034N) KY-1787 AT CLEAR CREEK

NO

Type of Work: AM-BRIDGE (P)

Item#:

8-10070.00 Parent#:

8-10070.00 Length Bridge ID:

102B00034N

Plan Year: 2022 Parent Year: 2022 0.01

FUND	РН	2024	2025	2026	2027	2028	2029	2030	Phase Total
FBP2	D	\$160,000	\$0	\$0	\$0	\$0	\$0	\$0	\$160,000
FBP2	С	\$1,600,000	\$0	\$0	\$0	\$0	\$0	\$0	\$1,600,000
FY TOT	AL:	\$1,760,000	\$0	\$0	\$0	\$0	\$0	\$0	\$1,760,000

Rockcastle CR-1086 From MP 0.271 To 0.279

On NHS Description:

BRIDGE PROJECT IN ROCKCASTLE COUNTY

NO

ON (102C00067N) MARET CEMETERY RD AT

ROUND STONE CREEK

AM-BRIDGE (P) Type of Work:

Item#: Plan Year:

FUND PH

D

С

FBP2

FBP2

2024

8-10071.00 Parent#: 2022 Parent Year:

\$0

\$0

\$0

2025

8-10071.00 0.01 2022

2026

Length

\$0

Bridge ID: 102C00067N

2027 2028 2029 2030 **Phase Total** \$0 \$0 \$103,224 \$0 \$0 \$103,224 \$0 \$0 \$688,160 \$0 \$0 \$688,160

Rockcastle

FY TOTAL:

I -75

From MP 60.100 To 65.220

\$0

\$0

\$0

On NHS Description:

\$0

ADDRESS CONDITION OF I-075 FROM MILEPOINT 60.1 TO MILEPOINT 65.22 (64.5

\$0

\$791,384

\$0

CARDINAL)

Type of Work:

\$791,384

Bridge ID:

AM-PAVEMENT (INT)(P)

Item#: Plan Year: 8-20018.00 Parent#:

2024 Parent Year:

8-20018.00 2024

Length 5.12

FUND	РН	2024	2025	2026	2027	2028	2029	2030	Phase Total
NHPM	D	\$0	\$0	\$0	\$0	\$0	\$696,971	\$0	\$696,971
NHPM	С	\$0	\$0	\$0	\$0	\$0	\$6,272,742	\$0	\$6,272,742
FY TOT	AL:	\$0	\$0	\$0	\$0	\$0	\$6,969,713	\$0	\$6,969,713

YES

YES

Rockcastle I -75 From MP 50.767 To 52.050

On NHS Description:

ADDRESS CONDITION OF I-075 FROM MILEPOINT 50.767 TO MILEPOINT 52.05

Type of Work: AM-PAVEMENT (INT)(P)

Item#:

8-22110.00 Parent#:

8-22110.00 Length

Bridge ID:

Plan Year: 2022 Parent Year: 2022 1.28

FUND	РН	2024	2025	2026	2027	2028	2029	2030	Phase Total
NHPM	D	\$0	\$220,000	\$0	\$0	\$0	\$0	\$0	\$220,000
NHPM	С	\$0	\$1,980,000	\$0	\$0	\$0	\$0	\$0	\$1,980,000
FY TOT	AL:	\$0	\$2,200,000	\$0	\$0	\$0	\$0	\$0	\$2,200,000

On NHS Description: YES

ADDRESS CONDITION OF I-075 FROM MILEPOINT 64.5 (65.22 NON-CARDINAL) TO

MILEPOINT 68.78

Type of Work: AM-PAVEMENT (INT)(P)

Item#: 8-22111.00 Parent#: 8-22111.00 Length

Plan Year: 2022 Parent Year:

I -75

Rockcastle

Item#:

2022 4.28 Bridge ID:

FUND	РН	2024	2025	2026	2027	2028	2029	2030	Phase Total
NHPM	D	\$0	\$0	\$0	\$0	\$583,808	\$0	\$0	\$583,808
NHPM	С	\$0	\$0	\$0	\$0	\$5,254,274	\$0	\$0	\$5,254,274
FY TOT	AL:	\$0	\$0	\$0	\$0	\$5,838,082	\$0	\$0	\$5,838,082

Rockcastle US-150 From MP 8.403 To 10.205 On NHS Description: ADDRESS CONDITION OF US-150 FROM MILEPOINT 8.4 TO MILEPOINT 10.21

NO

AM-PAVEMENT (PRI)(P)

Type of Work:

Bridge ID: 8-22370.00 Parent#: 8-22370.00 Length

From MP 64.500 To 68.780

Plan Year: 2022 Parent Year: 2022 1.80

FUND	РΗ	2024	2025	2026	2027	2028	2029	2030	Phase Total
STP4	D	\$0	\$0	\$50,274	\$0	\$0	\$0	\$0	\$50,274
STP4	С	\$0	\$0	\$955,206	\$0	\$0	\$0	\$0	\$955,206
FY TOT	AL:	\$0	\$0	\$1,005,480	\$0	\$0	\$0	\$0	\$1,005,480

US-60 On NHS Description: Rowan From MP 10.100 To 10.110 INSTALL GUARDRAIL ON US-60 IN ROWAN

NO

COUNTY

Type of Work: SAF-GUARDRAIL(P)

Item#: 9-4312.00 Parent#: 9-4312.00 Length Bridge ID:

Plan Year: 2020 Parent Year: 2020 0.01

FUND PH 2024 2025 2026 2027 2028 2029 2030 **Phase Total** \$0 \$0 \$0 \$0 \$0 \$0 \$3,000 GR С \$3,000 **FY TOTAL:** \$0 \$3,000 \$0 \$0 \$0 \$0 \$0 \$3,000

US-60 Rowan From MP 12.030 To 12.390 On NHS Description: INSTALL GUARDRAIL ON US-60 IN ROWAN COUNTY

NO

Type of Work: SAF-GUARDRAIL(P)

9-4315.00 Parent#: Bridge ID: Item#: 9-4315.00 Length

Plan Year: 2020 Parent Year: 2020 0.36

2024 2025 2026 2027 2028 2029 2030 **Phase Total** FUND PH GR С \$0 \$76,000 \$0 \$0 \$0 \$0 \$0 \$76,000 **FY TOTAL:** \$0 \$76,000 \$0 \$0 \$0 \$0 \$0 \$76,000

From MP 1.310 To 1.550 INSTALL GUARDRAIL ON KY-3319 IN Rowan KY-3319 On NHS Description:

> **ROWAN COUNTY** NO

> > SAF-GUARDRAIL(P) Type of Work:

9-4319.00 Parent#: 9-4319.00 Bridge ID: Item#: Length

Plan Year: 2020 Parent Year: 2020 0.24

FUND	РН	2024	2025	2026	2027	2028	2029	2030	Phase Total
GR	С	\$0	\$50,000	\$0	\$0	\$0	\$0	\$0	\$50,000
FY TOT	AL:	\$0	\$50,000	\$0	\$0	\$0	\$0	\$0	\$50,000

KENTUCKY TRANSPORTATION CABINET SIX YEAR HIGHWAY PLAN

NO

FY - 2024 THRU FY - 2030

US-60 Rowan From MP 10.070 To 10.080 On NHS Description:

INSTALL GUARDRAIL ON US-60 IN ROWAN

COUNTY

Type of Work: SAF-GUARDRAIL(P)

Item#: Plan Year: 9-4320.00 Parent#:

2020 Parent Year:

9-4320.00 Length

2020

0.01

Bridge ID:

FUND	РН	2024	2025	2026	2027	2028	2029	2030	Phase Total
GR	С	\$0	\$3,000	\$0	\$0	\$0	\$0	\$0	\$3,000
FY TOT	AL:	\$0	\$3,000	\$0	\$0	\$0	\$0	\$0	\$3,000

NO

US-60 Rowan

From MP 11.470 To 11.620

On NHS Description:

INSTALL GUARDRAIL ON US-60 IN ROWAN

COUNTY

Type of Work: SAF-GUARDRAIL(P)

Item#: Plan Year: 9-4321.00 Parent#:

9-4321.00

Length

Bridge ID:

Plan Ye	ar:	2020 Pa	rent Year:	2020 0.15					
FUND	РН	2024	2025	2026	2027	2028	2029	2030	Phase Total
GR	С	\$0	\$32,000	\$0	\$0	\$0	\$0	\$0	\$32,000
FY TOT	AL:	\$0	\$32,000	\$0	\$0	\$0	\$0	\$0	\$32,000

I -64 Rowan

From MP 134.750 To 138.300

On NHS Description:

ADDRESS CONDITION OF I-064 FROM

YES Type of Work: MILEPOINT 134.75 TO MILEPOINT 138.3

AM-PAVEMENT (INT)(P)

Item#: Plan Year: 9-22048.00 Parent#: 2022 Parent Year:

9-22048.00 2022 3.55

Length Bridge ID:

FUND	РΗ	2024	2025	2026	2027	2028	2029	2030	Phase Total
NHPM	D	\$0	\$0	\$0	\$910,000	\$0	\$0	\$0	\$910,000
NHPM	С	\$0	\$0	\$0	\$9,100,000	\$0	\$0	\$0	\$9,100,000
FY TOT	AL:	\$0	\$0	\$0	\$10,010,000	\$0	\$0	\$0	\$10,010,000

Rowan I -64 From MP 147.940 To 148.665

On NHS Description:

YES

ADDRESS CONDITION OF I-064 FROM MILEPOINT 147.94 TO MILEPOINT 148.665

Type of Work:

AM-PAVEMENT (INT)(P)

Item#: Plan Year: 9-22050.00 Parent#:

2022 Parent Year:

9-22050.00 2022

Length 0.73

Bridge ID:

FUND	РН	2024	2025	2026	2027	2028	2029	2030	Phase Total
NHPM	D	\$0	\$0	\$0	\$0	\$249,115	\$0	\$0	\$249,115
NHPM	С	\$0	\$0	\$0	\$0	\$2,242,033	\$0	\$0	\$2,242,033
FY TOT	AL:	\$0	\$0	\$0	\$0	\$2,491,148	\$0	\$0	\$2,491,148

NO

Russell KY-379 From MP 9.241 To 9.245

On NHS Description:

BRIDGE PROJECT IN RUSSELL COUNTY ON

(104B00003N) KY-379 AT CROCUS CREEK

Type of Work: AM-BRIDGE (P)

Item#:

8-10072.00 Parent#:

8-10072.00

Length

Bridge ID:

104B00003N

2022 Parent Year:

Plan Year:

2022

0.00

FUND	РН	2024	2025	2026	2027	2028	2029	2030	Phase Total
FBP	D	\$0	\$0	\$0	\$0	\$0	\$0	\$58,371	\$58,371
FY TOT	AL:	\$0	\$0	\$0	\$0	\$0	\$0	\$58,371	\$58,371

YES

Russell LN-9008

From MP 57.791 To 62.620

On NHS Description:

ADDRESS CONDITION OF LOUIE B. NUNN

CUMBERLAND PARKWAY FROM MILEPOINT

57.791 TO MILEPOINT 62.176

Type of Work: AM-PAVEMENT (PKY)(P)

Item#: Plan Year: 8-22209.00 Parent#:

2022 Parent Year:

8-22209.00 Length 2022

4.83

Bridge ID:

FUND	РΗ	2024	2025	2026	2027	2028	2029	2030	Phase Total
NHPM	D	\$0	\$0	\$0	\$0	\$0	\$0	\$403,704	\$403,704
NHPM	С	\$0	\$0	\$0	\$0	\$0	\$0	\$3,633,340	\$3,633,340
EV TOT	۸۱ ۰	0.2	¢n.	90	\$0	0.2	0.2	\$4.037.044	\$4.037.044

NO

Scott CS-1010 From MP 0.025 To 0.045

On NHS Description:

BRIDGE PROJECT IN SCOTT COUNTY ON

(105C00112N) LEMONS MILL RD AT NS

(CNO&TP) SYSTEM

Type of Work:

AM-BRIDGE (P)

Item#:

7-10006.00 Parent#:

7-10006.00 Length Bridge ID:

105C00112N

Plan	Year.	

2018 Parent Year:

2018 0.02

FUND	РН	2024	2025	2026	2027	2028	2029	2030	Phase Total
BRZ	D	\$151,400	\$0	\$0	\$0	\$0	\$0	\$0	\$151,400
BRZ	С	\$1,514,000	\$0	\$0	\$0	\$0	\$0	\$0	\$1,514,000
FY TOT	AL:	\$1,665,400	\$0	\$0	\$0	\$0	\$0	\$0	\$1,665,400

Scott CR-1020 From MP 0.000 To 0.021

On NHS Description:

NO

BRIDGE PROJECT IN SCOTT COUNTY ON

(105R00605N) HINTON RD AT NS (CNO&TP)

SYSTEM

Type of Work: AM-BRIDGE (P)

Item#: Plan Year: 7-10013.00 Parent#:

2018 Parent Year:

7-10013.00 Length

0.02

2018

Bridge ID:

105R00605N

FUND	РН	2024	2025	2026	2027	2028	2029	2030	Phase Total
BRZ	D	\$0	\$0	\$0	\$0	\$0	\$160,000	\$0	\$160,000
BRZ	С	\$0	\$0	\$0	\$0	\$0	\$1,600,000	\$0	\$1,600,000
FY TOT	AL:	\$0	\$0	\$0	\$0	\$0	\$1,760,000	\$0	\$1,760,000

CR-1206 Scott

From MP 3.811 To 3.877

On NHS Description:

BRIDGE PROJECT IN SCOTT COUNTY ON

(105B00082N) CANE RUN RD AT I 64

Type of Work: AM-BRIDGE (P)

Item#:

7-10059.00 Parent#:

7-10059.00 Length

Plan Year:

2022 Parent Year:

Bridge ID: 105B00082N

\$0

2022 0.07

FUND	РΗ	2024	2025	2026	2027	2028	2029	2030	Phase Total
FBP	С	\$0	\$0	\$0	\$3,000,000	\$0	\$0	\$0	\$3,000,000
FY TOT	AL:	\$0	\$0	\$0	\$3,000,000	\$0	\$0	\$0	\$3,000,000

NO

I-64 Scott

From MP 67.106 To 71.000

On NHS Description:

\$0

ADDRESS CONDITION OF I-064 FROM

\$0

\$0

\$8,566,800

YES Type of Work: MILEPOINT 67.106 TO MILEPOINT 71

7-20049.00 Parent#: 7-20049.00

\$8,566,800

AM-PAVEMENT (INT)(P)

Item#: Plan Year:

FY TOTAL:

2024 Parent Year:

\$0

Length

2024

3.89

\$0

Bridge ID:

-									
FUND	PH	2024	2025	2026	2027	2028	2029	2030	Phase Total
NHPM	D	\$0	\$856,680	\$0	\$0	\$0	\$0	\$0	\$856,680
NHPM	С	\$0	\$7,710,120	\$0	\$0	\$0	\$0	\$0	\$7,710,120

\$3,265,360

\$3,080,000

\$0

KENTUCKY TRANSPORTATION CABINET SIX YEAR HIGHWAY PLAN FY - 2024 THRU FY - 2030

YFS

Scott I -75 From MP 134.386 To 136.758

On NHS Description:

ADDRESS CONDITION OF I-075 FROM

MILEPOINT 134.386 TO MILEPOINT 136.758

Type of Work: AM-PAVEMENT (INT)(P)

Item#: Plan Year: 7-20051.00 Parent#: 2024 Parent Year: 7-20051.00 Length Bridge ID:

Plan Ye	Plan Year: 2024 Parent Year:			2024 2.37					
FUND	РН	2024	2025	2026	2027	2028	2029	2030	Phase Total
NHPM	D	\$0	\$0	\$0	\$0	\$0	\$336,933	\$0	\$336,933
NHPM	С	\$0	\$0	\$0	\$0	\$0	\$3,032,393	\$0	\$3,032,393
FY TOT	AL:	\$0	\$0	\$0	\$0	\$0	\$3,369,326	\$0	\$3,369,326

YES

I -75 Scott

From MP 136.758 To 138.424

On NHS Description:

ADDRESS CONDITION OF I-075 FROM

MILEPOINT 136.758 TO MILEPOINT 138.424

AM-PAVEMENT (INT)(P)

Type of Work:

Bridge ID:

Item#: 7-22119.00 Parent#: 7-22119.00 Length Plan Year: 2022 Parent Year: 2022 1.67

FUND	РН	2024	2025	2026	2027	2028	2029	2030	Phase Total
NHPM	D	\$0	\$0	\$0	\$326,536	\$0	\$0	\$0	\$326,536
NHPM	С	\$0	\$0	\$0	\$2,938,824	\$0	\$0	\$0	\$2,938,824

\$3,265,360

Shelby CR-1009 From MP 2.738 To 2.750

\$0

On NHS Description:

BRIDGE PROJECT IN SHELBY COUNTY ON

(106C00007N) CLORE JACKSON RD AT FOX

\$0

NO RUN

Item#:

FY TOTAL:

5-10025.00 Parent#: 2018 Parent Year:

\$0

5-10025.00 Length 2018 0.01

\$0

Type of Work: Bridge ID:

AM-BRIDGE (P) 106C00007N

Plan Ye	ar:	2018 Pa	rent Year:	2018 0.01					
FUND	РН	2024	2025	2026	2027	2028	2029	2030	Phase Total
BRZ	D	\$0	\$0	\$0	\$0	\$0	\$114,678	\$0	\$114,678
BRZ	С	\$0	\$0	\$0	\$0	\$0	\$764,520	\$0	\$764,520
FY TOT	AL:	\$0	\$0	\$0	\$0	\$0	\$879,198	\$0	\$879,198

NO

US-60 Shelby

From MP 11.160 To 11.180

2025

On NHS Description:

BRIDGE PROJECT IN SHELBY COUNTY ON (106B00007R) US 60 EB AT CLEAR CREEK

AM-BRIDGE (P)

Item#:

5-10086.00 Parent#:

5-10086.00

Length

\$0

\$0

\$0

Type of Work: Bridge ID:

106B00007R

Plan Year:

FBP

FBP

FY TOTAL:

FUND PH

D

С

2022 Parent Year:

\$280,000

\$2,800,000

\$3,080,000

2024

2022

\$0

\$0

\$0

0.02

2026

2030 2027 2028 2029 **Phase Total** \$0 \$0 \$0 \$0 \$280,000 \$0 \$0 \$2,800,000 \$0 \$0

\$0

KY-148 Shelby

From MP 10.948 To 10.980

On NHS Description:

\$0

BRIDGE PROJECT IN SHELBY COUNTY ON (106B00017N) KY 148 AT GUIST CREEK

Type of Work: AM-BRIDGE (P)

\$0

Item#:

5-10089.00 Parent#:

5-10089.00 Length Bridge ID:

106B00017N

Plan Year:

2022 Parent Year: 2022 0.03

FUND	РН	2024	2025	2026	2027	2028	2029	2030	Phase Total
BRZ	D	\$0	\$0	\$0	\$0	\$0	\$413,948	\$0	\$413,948
FY TO	ΓAL:	\$0	\$0	\$0	\$0	\$0	\$413,948	\$0	\$413,948

NO

YFS

Shelby I -64 From MP 32.214 To 38.546

On NHS Description:

ADDRESS CONDITION OF I-064 FROM

MILEPOINT 32.214 TO MILEPOINT 38.546

AM-PAVEMENT (INT)(P) Type of Work:

Item#: Plan Year:

5-20066.00 Parent#: 5-20066.00 2024 Parent Year: 2024

Length 6.33

Bridge ID:

FUND	РΗ	2024	2025	2026	2027	2028	2029	2030	Phase Total
STP3	D	\$0	\$0	\$0	\$0	\$0	\$860,771	\$0	\$860,771
STP3	С	\$0	\$0	\$0	\$0	\$0	\$7,746,935	\$0	\$7,746,935
FY TOT	AL:	\$0	\$0	\$0	\$0	\$0	\$8,607,706	\$0	\$8,607,706

Shelby I -64 From MP 27.910 To 32.214

On NHS Description:

ADDRESS CONDITION OF I-064 FROM MILEPOINT 27.91 TO MILEPOINT 32.214

YES

AM-PAVEMENT (INT)(P) Type of Work:

Item#: Plan Year: 5-22028.00 Parent#: 2022 Parent Year: 5-22028.00 Length Bridge ID:

Plan Ye	Plan Year: 2022 Parent Year:		2022 4.30						
FUND	РН	2024	2025	2026	2027	2028	2029	2030	Phase Total
NHPM	D	\$0	\$2,003,000	\$0	\$0	\$0	\$0	\$0	\$2,003,000
NHPM	С	\$0	\$20,034,000	\$0	\$0	\$0	\$0	\$0	\$20,034,000
FY TOT	AL:	\$0	\$22,037,000	\$0	\$0	\$0	\$0	\$0	\$22,037,000

YES

Shelby I-64 From MP 43.892 To 46.303

On NHS Description:

ADDRESS CONDITION OF I-064 FROM

MILEPOINT 43.77 TO MILEPOINT 46.303

Type of Work:

AM-PAVEMENT (INT)(P)

Item#: Plan Year: 5-22029.00 Parent#: 2022 Parent Year:

5-22029.00

Length 2022 2.41

Bridge ID:

FUND	РΗ	2024	2025	2026	2027	2028	2029	2030	Phase Total
NHPM	D	\$0	\$0	\$0	\$0	\$437,856	\$0	\$0	\$437,856
NHPM	С	\$0	\$0	\$0	\$0	\$3,940,708	\$0	\$0	\$3,940,708
FY TOTA	AL:	\$0	\$0	\$0	\$0	\$4.378.564	\$0	\$0	\$4.378.564

NO

Shelby KY-12

From MP 5.810 To 5.822

On NHS Description:

BRIDGE PROJECT IN SHELBY COUNTY ON

(106B00069N) KY 12 AT RJ CORMAN

RAILROAD

AM-BRIDGE (P) Type of Work:

Item#:

5-80104.00 Parent#:

5-80104.00

Length

106B00069N

Plan Year:

2020 Parent Year:

2020 0.01 Bridge ID:

FUND	PH	2024	2025	2026	2027	2028	2029	2030	Phase Total
BRX	D	\$60,000	\$0	\$0	\$0	\$0	\$0	\$0	\$60,000
BRX	С	\$600,000	\$0	\$0	\$0	\$0	\$0	\$0	\$600,000
FY TOTAL:		\$660,000	\$0	\$0	\$0	\$0	\$0	\$0	\$660,000

NO

Simpson **KY-664** From MP 6.103 To 6.111

On NHS Description:

BRIDGE PROJECT IN SIMPSON COUNTY ON (107B00033N) KY-664 AT NEELEY BRANCH

Type of Work:

AM-BRIDGE (P)

Item#: 3-10046.00 Parent#:

3-10046.00 Length Bridge ID: 107B00033N

Plan Year: 2022 Parent Year: 2022 0.01

FUND	РН	2024	2025	2026	2027	2028	2029	2030	Phase Total
FBP	D	\$0	\$0	\$0	\$0	\$0	\$0	\$127,248	\$127,248
FY TOTAL:		\$0	\$0	\$0	\$0	\$0	\$0	\$127,248	\$127,248

Spencer **KY-44** From MP 3.542 To 3.566 BRIDGE PROJECT IN SPENCER COUNTY ON On NHS Description:

(108B00008N) KY 44 AT PLUM CREEK NO

Type of Work: AM-BRIDGE (P) Item#: 5-10094.00 Parent#: 5-10094.00 Length **Bridge ID:** 108B00008N

Plan Year: 2022 Parent Year: 2022 0.02

2024 2025 2026 2027 2028 2029 2030 FUND PH **Phase Total** \$0 \$0 \$0 \$0 \$0 \$0 \$242,224 **BRX** D \$242,224 С \$0 \$0 \$0 \$0 \$0 \$0 \$1,614,822 \$1,614,822 BRX \$0 \$0 **FY TOTAL:** \$0 \$0 \$0 \$0 \$1,857,046 \$1,857,046

KY-1060 From MP 1.634 To 1.660 BRIDGE PROJECT IN SPENCER COUNTY ON Spencer On NHS Description:

(108B00015N) KY 1060 AT PLUM CREEK NO

Type of Work: AM-BRIDGE (P)

Item#: 5-10095.00 Parent#: 5-10095.00 Length **Bridge ID:** 108B00015N 0.03 Plan Year: 2022 Parent Year: 2022

2024 2025 2027 2030 FUND PH 2026 2028 2029 **Phase Total** BRX D \$200,000 \$0 \$0 \$0 \$0 \$0 \$0 \$200,000 \$0 \$2,000,000 BRX С \$2,000,000 \$0 \$0 \$0 \$0 \$0 FY TOTAL: \$2,200,000 \$0 \$2,200,000 \$0 \$0 \$0 \$0 \$0

Taylor CS-1343 From MP 1.516 To 1.522 On NHS Description: BRIDGE PROJECT IN TAYLOR COUNTY ON

(109C00042N) SOUTH COLUMBIA AVE AT NO **BUCKHORN CREEK**

AM-BRIDGE (P) Type of Work:

Item#: 4-10067.00 Parent#: 4-10067.00 Length **Bridge ID:** 109C00042N

Plan Year: 2022 Parent Year: 2022 0.01

2024 2025 2026 2027 2028 2029 2030 FUND PH **Phase Total** \$0 BRX D \$65,000 \$0 \$0 \$0 \$0 \$0 \$65,000 С \$650,000 \$0 \$0 \$0 \$0 \$0 \$0 \$650,000 BRX **FY TOTAL:** \$715,000 \$0 \$0 \$0 \$0 \$0 \$0 \$715,000

KY-848 From MP 2.957 To 2.963 BRIDGE PROJECT IN TODD COUNTY ON Todd On NHS Description:

(110B00031N) KY-848 AT SPRING CREEK NO

AM-BRIDGE (P) Type of Work: Item#: 3-10048.00 Parent#: 3-10048.00 Length **Bridge ID:** 110B00031N

2022 0.01 Plan Year: 2022 Parent Year:

FUND PH 2024 2025 2026 2027 2028 2029 2030 **Phase Total** BRX D \$0 \$0 \$0 \$0 \$98,736 \$0 \$0 \$98,736 \$0 BRX С \$0 \$0 \$0 \$0 \$658,240 \$0 \$658,240 **FY TOTAL:** \$0 \$0 \$0 \$756,976 \$0 \$756,976 \$0 \$0

KY-272 From MP 4.439 To 4.457 On NHS Description: BRIDGE PROJECT IN TRIGG COUNTY ON Trigg (111B00009N) KY-272 AT BURGE CREEK

NO

Type of Work: AM-BRIDGE (P)

Item#: 1-10182.00 Parent#: 1-10182.00 Bridge ID: 111B00009N Length Plan Year: 2022 Parent Year: 2022 0.02

2024 2026 2029 2030 FUND PH 2025 2027 2028 **Phase Total FBP** D \$0 \$0 \$0 \$0 \$0 \$0 \$196,476 \$196,476 \$196,476 **FY TOTAL:** \$0 \$0 \$0 \$0 \$0 \$0 \$196,476

\$10,263,825

KENTUCKY TRANSPORTATION CABINET SIX YEAR HIGHWAY PLAN

FY - 2024 THRU FY - 2030

YES

Trigg 1-24 From MP 63.609 To 69.830 On NHS Description:

ADDRESS CONDITION OF I-024 CARDINAL

DIRECTION FROM MILEPOINT 64.472 TO

MILEPOINT 69.83

Type of Work: AM-PAVEMENT (INT)(P)

\$0

Item#: Plan Year:

FY TOTAL:

1-22010.00 Parent#: 2022 Parent Year: 1-22010.00 Length Bridge ID:

Plan Ye	ar:	2022 Pa	rent Year:	2022 6.22					
FUND	РН	2024	2025	2026	2027	2028	2029	2030	Phase Total
NHPM	D	\$0	\$0	\$0	\$0	\$0	\$1,026,383	\$0	\$1,026,383
NHPM	С	\$0	\$0	\$0	\$0	\$0	\$9,237,443	\$0	\$9,237,443

\$0

I -24 Trigg

From MP 64.500 To 69.830

\$0

On NHS Description:

\$0

ADDRESS CONDITION OF I-024 NON-

CARDINAL DIRECTION FROM MILEPOINT

\$0

64.472 TO MILEPOINT 69.83

Type of Work:

AM-PAVEMENT (INT)(P)

\$10,263,825

Item#: Plan Year: 1-22011.00 Parent#: 2022 Parent Year:

\$0

1-22011.00 Length 2022 5.33

Bridge ID:

FUND	РН	2024	2025	2026	2027	2028	2029	2030	Phase Total
NHPM	D	\$0	\$0	\$0	\$0	\$0	\$496,046	\$0	\$496,046
NHPM	С	\$0	\$0	\$0	\$0	\$0	\$4,464,412	\$0	\$4,464,412
FY TOT	AL:	\$0	\$0	\$0	\$0	\$0	\$4,960,458	\$0	\$4,960,458

YES

Trimble US-421 From MP 18.780 To 19.198

On NHS Description:

ADDRESS DEFICIENCIES OF BRIDGE ON CS

2009 OVER OHIO RIVER (112B00040N)

NO Type of Work:

AM-BRIDGE (P)

Item#:

Item#:

5-10107.00 Parent#:

99-65.22

Length

Bridge ID: 112B00040N

Plan Year: 2024 Parent Year: 2024 0.42

FUND	РН	2024	2025	2026	2027	2028	2029	2030	Phase Total
BRZ	D	\$1,013,520	\$0	\$0	\$0	\$0	\$0	\$0	\$1,013,520
FBP	С	\$0	\$6,756,800	\$0	\$0	\$0	\$0	\$0	\$6,756,800
FY TOT	AL:	\$1,013,520	\$6,756,800	\$0	\$0	\$0	\$0	\$0	\$7,770,320

YES

Trimble I -71

From MP 38.086 To 38.808

On NHS Description:

ADDRESS CONDITION OF I-071 FROM

MILEPOINT 38.086 TO MILEPOINT 38.808

Type of Work: AM-PAVEMENT (INT)(P)

Bridge ID:

5-22100.00 Length

Plan Year: 2022 Parent Year:

5-22100.00 Parent#:

2022 0.72

FUND	РН	2024	2025	2026	2027	2028	2029	2030	Phase Total
NHPM	D	\$0	\$400,000	\$0	\$0	\$0	\$0	\$0	\$400,000
NHPM	С	\$0	\$3,600,000	\$0	\$0	\$0	\$0	\$0	\$3,600,000
FY TOT	AL:	\$0	\$4,000,000	\$0	\$0	\$0	\$0	\$0	\$4,000,000

Warren KY-185 From MP 1.915 To 2.025

On NHS Description:

BRIDGE PROJECT IN WARREN COUNTY ON (114B00003N) KY-185 AT BARREN RIVER

NO

Type of Work: AM-BRIDGE (P)

Item#: 3-10049.00 Parent#: 3-10049.00 Length Plan Year: 2022 Parent Year: 2022 0.11

Bridge ID: 114B00003N

FUND	РΗ	2024	2025	2026	2027	2028	2029	2030	Phase Total
BRX	D	\$0	\$0	\$0	\$0	\$0	\$1,042,142	\$0	\$1,042,142
BRX	С	\$0	\$0	\$0	\$0	\$0	\$0	\$6,947,616	\$6,947,616
FY TOT	AL:	\$0	\$0	\$0	\$0	\$0	\$1,042,142	\$6,947,616	\$7,989,758

US-68 Warren From MP 12.734 To 12.772 On NHS Description: BRIDGE PROJECT IN WARREN COUNTY ON

(114B00076N) KY-880 AT JENNINGS CREEK YFS

Type of Work: AM-BRIDGE (P)

3-10051.00 Item#: 3-10051.00 Parent#: Length Bridge ID: 114B00076N

Plan Year: 2022 Parent Year: 2022 0.04

FUND	РΗ	2024	2025	2026	2027	2028	2029	2030	Phase Total
BRO	D	\$0	\$0	\$0	\$0	\$0	\$0	\$583,814	\$583,814
BRX	С	\$0	\$0	\$0	\$0	\$0	\$0	\$3,892,096	\$3,892,096
FY TOT	AL:	\$0	\$0	\$0	\$0	\$0	\$0	\$4,475,910	\$4,475,910

I -65 From MP 26.486 To 26.604 Warren On NHS Description: BRIDGE PROJECT IN WARREN COUNTY ON

(114B00095N) I-65 AT BARREN RIVER YES

Type of Work: AM-BRIDGE (P)

Item#: 3-10052.00 Parent#: 3-10052.00 Length Bridge ID: 114B00095N

Plan Year: 2022 Parent Year: 2022 0.12

FUND	РН	2024	2025	2026	2027	2028	2029	2030	Phase Total
BRO	D	\$0	\$0	\$0	\$0	\$0	\$1,651,000	\$0	\$1,651,000
BRO	С	\$0	\$0	\$0	\$0	\$0	\$0	\$16,509,584	\$16,509,584
FY TOT	AL:	\$0	\$0	\$0	\$0	\$0	\$1,651,000	\$16,509,584	\$18,160,584

Warren CR-1388 From MP 1.908 To 1.922 On NHS Description: BRIDGE PROJECT IN WARREN COUNTY ON

(114C00016N) GREENCASTLE RD AT TAYLOR NO **BRANCH**

AM-BRIDGE (P) Type of Work:

Item#: 3-10053.00 Parent#: 3-10053.00 Length Bridge ID: 114C00016N

Plan Year: 2022 Parent Year: 2022 0.01

2024 2025 2026 2027 2028 2029 2030 FUND PH **Phase Total** \$0 FBP D \$0 \$0 \$0 \$0 \$0 \$115,920 \$115,920 FY TOTAL: \$0 \$0 \$0 \$0 \$0 \$0 \$115,920 \$115,920

Warren I -165 From MP 0.521 To 7.121 On NHS Description: ADDRESS CONDITION OF I-165 FROM

YES

MILEPOINT 0.521 TO MILEPOINT 7.121

Type of Work: AM-PAVEMENT (INT)(P)

Item#: 3-22132.00 Parent#: 3-22132.00 Length Bridge ID:

6.60 Plan Year: 2022 Parent Year: 2022

FUND	РН	2024	2025	2026	2027	2028	2029	2030	Phase Total
NHPM	D	\$0	\$0	\$0	\$0	\$0	\$0	\$551,760	\$551,760
NHPM	С	\$0	\$0	\$0	\$0	\$0	\$0	\$4,965,840	\$4,965,840
FY TOT	AL:	\$0	\$0	\$0	\$0	\$0	\$0	\$5,517,600	\$5,517,600

Washington KY-53 From MP 8.058 To 8.118 On NHS Description: BRIDGE PROJECT IN WASHINGTON COUNTY

ON (115B00004N) KY-53 AT CHAPLIN RIVER NO

Type of Work: AM-BRIDGE (P) 115B00004N

Item#: 4-10068.00 Parent#: 4-10068.00 Length Bridge ID: Plan Year: 2022 Parent Year: 2022 0.06

FUND	РΗ	2024	2025	2026	2027	2028	2029	2030	Phase Total
BRX	D	\$410,000	\$0	\$0	\$0	\$0	\$0	\$0	\$410,000
BRX	С	\$4,100,000	\$0	\$0	\$0	\$0	\$0	\$0	\$4,100,000
FY TOT	AL:	\$4,510,000	\$0	\$0	\$0	\$0	\$0	\$0	\$4,510,000

KENTUCKY TRANSPORTATION CABINET SIX YEAR HIGHWAY PLAN

NO

FY - 2024 THRU FY - 2030

Washington KY-152 From MP 7.353 To 7.385 On NHS Description:

BRIDGE PROJECT IN WASHINGTON COUNTY

ON (115B00019N) KY-152 AT CARTWRIGHT

CREEK

Type of Work: AM-BRIDGE (P)

Item#:

4-10070.00 Parent#:

4-10070.00 Length Bridge ID:

115B00019N

Plan Year: 2022 Parent Year: 2022 0.03

FUND	РН	2024	2025	2026	2027	2028	2029	2030	Phase Total
BRX	D	\$175,000	\$0	\$0	\$0	\$0	\$0	\$0	\$175,000
BRZ	С	\$1,295,000	\$0	\$0	\$0	\$0	\$0	\$0	\$1,295,000
FY TOT	AL:	\$1,470,000	\$0	\$0	\$0	\$0	\$0	\$0	\$1,470,000

NO

Washington KY-458 From MP 2.450 To 2.500

On NHS Description:

BRIDGE PROJECT IN WASHINGTON COUNTY

ON (115B00045N) KY-458 AT BEECH FORK OF

SALT RIVER

Type of Work: AM-BRIDGE (P)

Item#: Plan Year: 4-10072.00 Parent#: 2022 Parent Year: 4-10072.00 Length 2022 0.05

Bridge ID:

115B00045N

FUND P	Ή	2024	2025	2026	2027	2028	2029	2030	Phase Total
FBP2	D	\$0	\$0	\$211,000	\$0	\$0	\$0	\$0	\$211,000
FY TOTA	L:	\$0	\$0	\$211,000	\$0	\$0	\$0	\$0	\$211,000

NO

Washington

CS-1041 From MP 0.086 To 0.094

2025

On NHS Description:

BRIDGE PROJECT IN WASHINGTON COUNTY

ON (115C00065N) ARMORY HILL AT ROAD

RUN CREEK

Type of Work: AM-BRIDGE (P)

Item#:

FUND PH

4-10074.00 Parent#:

4-10074.00 Length Bridge ID:

115C00065N

2022 Parent Year: 0.01

Plan Year: 2024 2022 2026

2027 2028 2029 2030 **Phase Total** \$0 \$0 \$0 \$0 \$70,000

BRZ D \$70,000 \$0 \$0 BRZ С \$700,000 \$0 \$0 \$0 \$0 \$0 \$0 \$700,000 **FY TOTAL:** \$770,000 \$0 \$0 \$0 \$0 \$0 \$0 \$770,000

NO

Washington **KY-528** From MP 1.400 To 1.800

On NHS Description:

ADDRESS CONDITION OF KY-528 FROM

MILEPOINT 1.4 TO MILEPOINT 1.8

Type of Work:

AM-PAVEMENT (PRI)(P)

4-20042.00 **Bridge ID:** Item#: 4-20042.00 Parent#: Length

Plan Year:

2024 Parent Year:

2024 0.40

FUND	РН	2024	2025	2026	2027	2028	2029	2030	Phase Total
STP4	D	\$0	\$0	\$16,250	\$0	\$0	\$0	\$0	\$16,250
STP4	С	\$0	\$0	\$308,750	\$0	\$0	\$0	\$0	\$308,750
FY TOT	AL:	\$0	\$0	\$325,000	\$0	\$0	\$0	\$0	\$325,000

NO

Washington US-150 From MP 7.600 To 7.900

On NHS Description:

ADDRESS CONDITION OF US-150 FROM

MILEPOINT 7.6 TO MILEPOINT 7.9

AM-PAVEMENT (PRI)(P) Type of Work:

Item#: Plan Year:

4-20043.00 Parent#:

2024 Parent Year:

4-20043.00 2024

Length

0.30

FUND	РΗ	2024	2025	2026	2027	2028	2029	2030	Phase Total
STP4	D	\$0	\$0	\$0	\$0	\$0	\$0	\$37,500	\$37,500
STP4	С	\$0	\$0	\$0	\$0	\$0	\$0	\$712,500	\$712,500
FY TOT	AL:	\$0	\$0	\$0	\$0	\$0	\$0	\$750,000	\$750,000

YES

Washington BG-9002

From MP 39.270 To 42.000

On NHS Description:

ADDRESS CONDITION OF MARTHA LAYNE

COLLINS BLUEGRASS PARKWAY FROM

MILEPOINT 39.267 TO MILEPOINT 42

Type of Work: PAVEMENT REHAB-PRK(P)

Item#:

4-22177.00 Parent#:

4-22177.00 Length Bridge ID:

Ρ

Plan Year:	2022 Parent Year:	2022	2.73

FUND	РН	2024	2025	2026	2027	2028	2029	2030	Phase Total
NHPM	D	\$325,000	\$0	\$0	\$0	\$0	\$0	\$0	\$325,000
NHPM	С	\$2,925,000	\$0	\$0	\$0	\$0	\$0	\$0	\$2,925,000
FY TOT	AL:	\$3,250,000	\$0	\$0	\$0	\$0	\$0	\$0	\$3,250,000

NO

Wayne CR-1006 From MP 1.083 To 1.093

On NHS Description:

BRIDGE PROJECT IN WAYNE COUNTY ON

(116C00042N) EAST RALEIGH CREEK AT

RALEIGH CREEK

Type of Work: AM-BRIDGE (P)

Item#:

8-10073.00 Parent#:

8-10073.00 Length Bridge ID:

116C00042N

Plan Year:	2022 Par	ent Year:	2022 0.01				
FUND PH	2024	2025	2026	2027	2028	2029	

FUND	PH	2024	2025	2026	2027	2028	2029	2030	Phase Total
BRZ	D	\$0	\$35,000	\$0	\$0	\$0	\$0	\$0	\$35,000
BRZ	С	\$0	\$700,000	\$0	\$0	\$0	\$0	\$0	\$700,000
FY TOT	AL:	\$0	\$735,000	\$0	\$0	\$0	\$0	\$0	\$735,000

NO

Wayne **KY-90** From MP 0.000 To 1.955

On NHS Description:

ADDRESS CONDITION OF KY-90 FROM

MILEPOINT 0 TO MILEPOINT 1.955

Type of Work: AM-PAVEMENT (PRI)(P)

Item#: 8-20017.00 Parent#: 8-20017.00 Length

Plan Year:

2024 Parent Year:

1.96

2024

Bridge ID:

FUND	РΗ	2024	2025	2026	2027	2028	2029	2030	Phase Total
STP4	D	\$0	\$90,000	\$0	\$0	\$0	\$0	\$0	\$90,000
STP4	С	\$0	\$1,710,000	\$0	\$0	\$0	\$0	\$0	\$1,710,000
FY TOT	AL:	\$0	\$1.800.000	\$0	\$0	\$0	\$0	\$0	\$1.800.000

KY-90 Wayne

From MP 12.900 To 17.700

On NHS Description:

ADDRESS CONDITION OF KY-90 FROM MILEPOINT 12.9 TO MILEPOINT 17.7

NO

Type of Work: AM-PAVEMENT (PRI)(P)

Bridge ID:

Item#: 8-22374.00 Parent#: 8-22374.00 Plan Year:

2022 Parent Year:

Length

2022 4.80

FUND	РН	2024	2025	2026	2027	2028	2029	2030	Phase Total
STP4	D	\$0	\$0	\$0	\$0	\$0	\$0	\$108,675	\$108,675
STP4	С	\$0	\$0	\$0	\$0	\$0	\$0	\$2,064,825	\$2,064,825
FY TOT	AL:	\$0	\$0	\$0	\$0	\$0	\$0	\$2,173,500	\$2,173,500

NO

Webster KY-56 From MP 0.000 To 0.099

On NHS Description:

BRIDGE PROJECT IN WEBSTER COUNTY ON (117B00012N) KY-56 AT GREEN RIVER

Type of Work: AM-BRIDGE (P)

Item#:

2-10135.00 Parent#:

2-10135.00 Length Bridge ID:

Plan Year: 2022 Parent Year: 2022 0.10

FUND	РН	2024	2025	2026	2027	2028	2029	2030	Phase Total
FBP	D	\$890,000	\$0	\$0	\$0	\$0	\$0	\$0	\$890,000
FBP	С	\$8,900,000	\$0	\$0	\$0	\$0	\$0	\$0	\$8,900,000
FY TOT	AL:	\$9,790,000	\$0	\$0	\$0	\$0	\$0	\$0	\$9,790,000

NO

Webster **KY-132** From MP 5.386 To 5.404 On NHS Description:

BRIDGE PROJECT IN WEBSTER COUNTY ON

(117B00038N) KY-132 AT UNNAMED STREAM

Type of Work: AM-BRIDGE (P) Bridge ID: 117B00038N

2-10138.00 Item#: 2-10138.00 Parent#: Length

Plan Year: 2022 Parent Year: 2022 0.02

FUND	РН	2024	2025	2026	2027	2028	2029	2030	Phase Total
BRX	D	\$0	\$0	\$0	\$0	\$0	\$165,067	\$0	\$165,067
FY TOT	AL:	\$0	\$0	\$0	\$0	\$0	\$165,067	\$0	\$165,067

KY-143 From MP 4.388 To 4.408 BRIDGE PROJECT IN WEBSTER COUNTY ON Webster On NHS Description:

(117B00042N) KY-143 AT CRAB ORCHARD NO

CREEK

Type of Work: AM-BRIDGE (P) Item# 2-10139.00 Parent#: 2-10139.00 Bridge ID: 117B00042N Length

Plan Year: 2022 Parent Year: 2022 0.02

FUND	РΗ	2024	2025	2026	2027	2028	2029	2030	Phase Total
BRX	D	\$0	\$0	\$0	\$0	\$138,000	\$0	\$0	\$138,000
BRX	С	\$0	\$0	\$0	\$0	\$1,380,000	\$0	\$0	\$1,380,000
FY TOT	AL:	\$0	\$0	\$0	\$0	\$1,518,000	\$0	\$0	\$1,518,000

On NHS Description: Webster I -69 From MP 134.982 To 136.500 ADDRESS CONDITION OF I-069 FROM

MILEPOINT 134.982 TO MILEPOINT 136.5 YES

Type of Work: AM-PAVEMENT (INT)(P)

Item#: 2-20064.00 Parent#: 2-20064.00 Length Plan Year: 2024 Parent Year: 2024 1.52

FUND	РН	2024	2025	2026	2027	2028	2029	2030	Phase Total
NHPM	D	\$0	\$0	\$0	\$0	\$0	\$0	\$143,750	\$143,750
NHPM	С	\$0	\$0	\$0	\$0	\$0	\$0	\$1,293,754	\$1,293,754
FY TOT	AL:	\$0	\$0	\$0	\$0	\$0	\$0	\$1,437,504	\$1,437,504

Webster I -69 From MP 133.667 To 134.982 On NHS Description: ADDRESS CONDITION OF I-069 FROM

MILEPOINT 133.686 (133.959 NON-CARDINAL) YES

TO MILEPOINT 134.982

Type of Work: AM-PAVEMENT (INT)(P)

Bridge ID:

Bridge ID:

Item# 2-22091.00 Parent#: 2-22091.00 Length Bridge ID:

Plan Year: 2022 Parent Year: 2022 1.32

FUND	РН	2024	2025	2026	2027	2028	2029	2030	Phase Total
NHPM	D	\$0	\$0	\$0	\$0	\$171,827	\$0	\$0	\$171,827
NHPM	С	\$0	\$0	\$0	\$0	\$1,546,439	\$0	\$0	\$1,546,439
FY TOT	AL:	\$0	\$0	\$0	\$0	\$1,718,266	\$0	\$0	\$1,718,266

Webster I -69 From MP 136.500 To 137.141 On NHS Description: ADDRESS CONDITION OF I-069 FROM MILEPOINT 136.5 TO MILEPOINT 137.141 YES

Type of Work: AM-PAVEMENT (INT)(P)

Item#: 2-22092.00 Parent#: 2-22092.00 Length

2022 Parent Year: 2022 0.64 Plan Year:

FUND PH 2024 2025 2026 2027 2028 2029 2030 **Phase Total** \$60,500 NHPM D \$0 \$0 \$0 \$0 \$60,500 \$0 \$0 \$0 \$0 \$0 \$0 NHPM С \$0 \$0 \$544,500 \$544,500 **FY TOTAL:** \$0 \$0 \$0 \$0 \$605,000 \$0 \$0 \$605,000

Whitley KY-779 From MP 2.030 To 2.360 INSTALL GUARDRAIL ON KY-779 IN On NHS Description:

WHITLEY COUNTY NO

SAF-GUARDRAIL(P) Type of Work:

Item#: 11-4313.00 Parent#: 11-4313.00 Length Bridge ID: Plan Year: 2020 Parent Year: 2020 0.33

FUND PH 2024 2025 2026 2027 2028 2029 2030 **Phase Total** С \$71,000 \$0 \$0 \$0 \$0 \$0 \$0 \$71,000 GR FY TOTAL: \$71,000 \$0 \$0 \$0 \$0 \$0 \$0 \$71,000

Whitley KY-727 From MP 2.810 To 2.880 On NHS Description: INSTALL GUARDRAIL ON KY-727 IN

> WHITLEY COUNTY NO

Type of Work: SAF-GUARDRAIL(P)

Item#: 11-4327.00 Parent#: 11-4327.00 Length Bridge ID:

Plan Year: 2020 Parent Year: 2020 0.07

FUND	РΗ	2024	2025	2026	2027	2028	2029	2030	Phase Total
GR	С	\$15,000	\$0	\$0	\$0	\$0	\$0	\$0	\$15,000
FY TOT	AL:	\$15,000	\$0	\$0	\$0	\$0	\$0	\$0	\$15,000

Whitley From MP 1.140 To 1.160 INSTALL GUARDRAIL ON KY-312 IN KY-312 On NHS Description:

WHITLEY COUNTY NO

Type of Work: SAF-GUARDRAIL(P)

Item#: 11-4328.00 Parent#: 11-4328.00 Length Bridge ID:

Plan Year: 2020 Parent Year: 2020 0.02

F	UND	PH	2024	2025	2026	2027	2028	2029	2030	Phase Total
	GR	С	\$0	\$6,000	\$0	\$0	\$0	\$0	\$0	\$6,000
FY	TOT	AL:	\$0	\$6,000	\$0	\$0	\$0	\$0	\$0	\$6,000

Whitley KY-312 From MP 1.210 To 1.240 On NHS Description: INSTALL GUARDRAIL ON KY-312 IN

WHITLEY COUNTY NO

SAF-GUARDRAIL(P) Type of Work:

Item#: 11-4329.00 Parent#: 11-4329.00 Bridge ID: Length

2020 Parent Year: 2020 Plan Year: 0.03

FUND	РН	2024	2025	2026	2027	2028	2029	2030	Phase Total
GR	С	\$0	\$5,000	\$0	\$0	\$0	\$0	\$0	\$5,000
FY TOT	AL:	\$0	\$5,000	\$0	\$0	\$0	\$0	\$0	\$5,000

From MP 0.990 To 1.030 INSTALL GUARDRAIL ON KY-727 IN Whitley **KY-727** On NHS Description:

> WHITLEY COUNTY NO

Type of Work: SAF-GUARDRAIL(P)

Item#: 11-4336.00 Parent#: 11-4336.00 Length Bridge ID:

Plan Year: 2020 Parent Year: 2020 0.04

2020 Parent Year:

FUND	РН	2024	2025	2026	2027	2028	2029	2030	Phase Total
GR	С	\$9,000	\$0	\$0	\$0	\$0	\$0	\$0	\$9,000
FY TOT	AL:	\$9,000	\$0	\$0	\$0	\$0	\$0	\$0	\$9,000

Whitley **KY-727** From MP 0.700 To 0.760 On NHS Description: INSTALL GUARDRAIL ON KY-727 IN

WHITLEY COUNTY NO

Type of Work: SAF-GUARDRAIL(P)

0.06

11-4337.00 Parent#: Bridge ID: Item#: 11-4337.00 Length Plan Year:

2020

FUND PH 2024 2025 2026 2027 2028 2029 2030 **Phase Total** С \$0 \$13,000 \$0 \$0 \$0 \$0 \$0 \$13,000 GR **FY TOTAL:** \$0 \$13,000 \$0 \$0 \$0 \$0 \$0 \$13,000

NO

Whitley KY-779 From MP 4.060 To 4.300

INSTALL GUARDRAIL ON KY-779 IN On NHS Description:

WHITLEY COUNTY

SAF-GUARDRAIL(P) Type of Work:

Item#: 11-4338.00 Parent#: 11-4338.00 Length

Plan Year: 2020 Parent Year: 2020 0.24

FUND	РΗ	2024	2025	2026	2027	2028	2029	2030	Phase Total
GR	С	\$51,000	\$0	\$0	\$0	\$0	\$0	\$0	\$51,000
FY TOT	AL:	\$51,000	\$0	\$0	\$0	\$0	\$0	\$0	\$51,000

KY-779 Whitley From MP 3.490 To 3.580 INSTALL GUARDRAIL ON KY-779 IN On NHS Description:

NO

Bridge ID:

Type of Work: SAF-GUARDRAIL(P)

WHITLEY COUNTY

Item#: 11-4339.00 Parent#: 11-4339.00 Length Bridge ID:

Plan Year: 2020 Parent Year: 2020 0.09

FUND	РΗ	2024	2025	2026	2027	2028	2029	2030	Phase Total
GR	С	\$19,000	\$0	\$0	\$0	\$0	\$0	\$0	\$19,000
FY TOT	AL:	\$19,000	\$0	\$0	\$0	\$0	\$0	\$0	\$19,000

KY-312 From MP 0.250 To 0.270 INSTALL GUARDRAIL ON KY-312 IN Whitley On NHS Description:

WHITLEY COUNTY NO

Type of Work: SAF-GUARDRAIL(P)

11-4361.00 Item#: 11-4361.00 Parent#: Length Bridge ID:

Plan Year: 2020 Parent Year: 2020 0.02

FUND	PH	2024	2025	2026	2027	2028	2029	2030	Phase Total
GR	С	\$0	\$5,000	\$0	\$0	\$0	\$0	\$0	\$5,000
FY TOT	AL:	\$0	\$5,000	\$0	\$0	\$0	\$0	\$0	\$5,000

Whitley **KY-836** From MP 1.290 To 1.330 On NHS Description: INSTALL GUARDRAIL ON KY-836 IN WHITLEY COUNTY

NO

SAF-GUARDRAIL(P) Type of Work:

Item#: 11-4363.00 Parent#: 11-4363.00 Bridge ID: Length

2020 Parent Year: 2020 0.04 Plan Year:

FUND	РН	2024	2025	2026	2027	2028	2029	2030	Phase Total
GR	С	\$0	\$10,000	\$0	\$0	\$0	\$0	\$0	\$10,000
FY TO	ΓAL:	\$0	\$10,000	\$0	\$0	\$0	\$0	\$0	\$10,000

Whitley **KY-11** From MP 2.340 To 2.410 INSTALL GUARDRAIL ON KY-11 IN WHITLEY On NHS Description:

COUNTY NO

> Type of Work: SAF-GUARDRAIL(P)

Item#: 11-4384.00 Parent#: 11-4384.00 Length Bridge ID:

Plan Year: 0.07

2020 Parent Year: 2020

FUND	РН	2024	2025	2026	2027	2028	2029	2030	Phase Total
GR	С	\$0	\$15,000	\$0	\$0	\$0	\$0	\$0	\$15,000
FY TOT	AL:	\$0	\$15,000	\$0	\$0	\$0	\$0	\$0	\$15,000

Whitley **KY-204** From MP 0.780 To 0.850 On NHS Description: INSTALL GUARDRAIL ON KY-204 IN

WHITLEY COUNTY NO

> Type of Work: SAF-GUARDRAIL(P)

Bridge ID:

Item#: 11-4385.00 Parent#: 11-4385.00 Length Plan Year: 2020 Parent Year: 2020 0.07

FUND	PH	2024	2025	2026	2027	2028	2029	2030	Phase Total
GR	С	\$0	\$15,000	\$0	\$0	\$0	\$0	\$0	\$15,000
FY TO	TAL:	\$0	\$15,000	\$0	\$0	\$0	\$0	\$0	\$15,000

Whitley **KY-204** From MP 1.240 To 1.320

INSTALL GUARDRAIL ON KY-204 IN On NHS Description: NO

WHITLEY COUNTY

SAF-GUARDRAIL(P) Type of Work:

Item#: 11-4386.00 Parent#: 11-4386.00 Length Bridge ID:

Plan Year: 2020 Parent Year: 2020 0.08

FUND PH 2024 2025 2026 2027 2028 2029 2030 **Phase Total** С \$0 \$17,000 \$0 \$0 \$0 \$0 \$0 \$17,000 GR FY TOTAL: \$0 \$17,000 \$0 \$0 \$0 \$0 \$0 \$17,000

KY-204 Whitley From MP 5.430 To 5.500 On NHS Description: INSTALL GUARDRAIL ON KY-204 IN

> WHITLEY COUNTY NO

Type of Work: SAF-GUARDRAIL(P)

Item#: 11-4387.00 Parent#: 11-4387.00 Length Bridge ID:

Plan Year: 2020 Parent Year: 2020 0.07

FUND	РН	2024	2025	2026	2027	2028	2029	2030	Phase Total
GR	С	\$0	\$15,000	\$0	\$0	\$0	\$0	\$0	\$15,000
FY TOT	AL:	\$0	\$15,000	\$0	\$0	\$0	\$0	\$0	\$15,000

Whitley KY-204 From MP 6.030 To 6.190 INSTALL GUARDRAIL ON KY-204 IN On NHS Description:

WHITLEY COUNTY NO

Type of Work: SAF-GUARDRAIL(P)

Item#: 11-4388.00 Parent#: 11-4388.00 Length Bridge ID:

Plan Year: 2020 Parent Year: 2020 0.16

FUND	РН	2024	2025	2026	2027	2028	2029	2030	Phase Total
GR	С	\$0	\$35,000	\$0	\$0	\$0	\$0	\$0	\$35,000
FY TO	ΓAL:	\$0	\$35,000	\$0	\$0	\$0	\$0	\$0	\$35,000

Whitley KY-204 From MP 9.240 To 9.280 On NHS Description: INSTALL GUARDRAIL ON KY-204 IN WHITLEY COUNTY

NO

SAF-GUARDRAIL(P) Type of Work:

Item#: 11-4389.00 Parent#: 11-4389.00 Length Bridge ID:

2020 Parent Year: 2020 0.04 Plan Year:

2024 2030 FUND PH 2025 2026 2027 2028 2029 **Phase Total** GR С \$0 \$9,000 \$0 \$0 \$0 \$0 \$0 \$9,000 \$0 \$9.000 \$0 \$9,000 **FY TOTAL:** \$0 \$0 \$0 \$0

KY-26 From MP 1.770 To 1.790 INSTALL GUARDRAIL ON KY-26 IN WHITLEY Whitley On NHS Description:

COUNTY NO

> Type of Work: SAF-GUARDRAIL(P)

Item#: 11-4390.00 Parent#: 11-4390.00 Length Bridge ID:

Plan Year: 2020 Parent Year: 2020 0.02

FUNI	PH	2024	2025	2026	2027	2028	2029	2030	Phase Total
GR	С	\$0	\$4,000	\$0	\$0	\$0	\$0	\$0	\$4,000
FY TO	TAL:	\$0	\$4,000	\$0	\$0	\$0	\$0	\$0	\$4,000

On NHS Description: Whitley KY-478 From MP 2.840 To 3.070 INSTALL GUARDRAIL ON KY-478 IN

WHITLEY COUNTY NO

> Type of Work: SAF-GUARDRAIL(P)

Bridge ID: Item#: 11-4391.00 Parent#: 11-4391.00 Length

Plan Year: 2020 Parent Year: 2020 0.23

FUND	РН	2024	2025	2026	2027	2028	2029	2030	Phase Total
GR	С	\$0	\$49,000	\$0	\$0	\$0	\$0	\$0	\$49,000
FY TOT	AL:	\$0	\$49,000	\$0	\$0	\$0	\$0	\$0	\$49,000

Whitley KY-856 From MP 0.100 To 0.150 INSTALL GUARDRAIL ON KY-856 IN On NHS Description:

> WHITLEY COUNTY NO

SAF-GUARDRAIL(P) Type of Work: Bridge ID:

11-4392.00 Item#: 11-4392.00 Parent#: Length

Plan Year: 2020 Parent Year: 2020 0.05

FUND	РН	2024	2025	2026	2027	2028	2029	2030	Phase Total
GR	С	\$0	\$12,000	\$0	\$0	\$0	\$0	\$0	\$12,000
FY TOT	AL:	\$0	\$12,000	\$0	\$0	\$0	\$0	\$0	\$12,000

KY-204 Whitley From MP 0.670 To 0.710 On NHS Description: INSTALL GUARDRAIL ON KY-204 IN

> WHITLEY COUNTY NO

Type of Work: SAF-GUARDRAIL(P)

Bridge ID: Item#: 11-4409.00 Parent#: 11-4409.00 Length

Plan Year: 2020 Parent Year: 2020 0.04

FUND	РН	2024	2025	2026	2027	2028	2029	2030	Phase Total
GR	С	\$0	\$0	\$9,000	\$0	\$0	\$0	\$0	\$9,000
FY TOT	AL:	\$0	\$0	\$9,000	\$0	\$0	\$0	\$0	\$9,000

Whitley KY-204 From MP 3.400 To 3.440 INSTALL GUARDRAIL ON KY-204 IN On NHS Description:

WHITLEY COUNTY NO

Type of Work: SAF-GUARDRAIL(P) Bridge ID:

Item#: 11-4410.00 Parent#: 11-4410.00 Length

Plan Year: 2020 Parent Year: 2020 0.04

FUND	РΗ	2024	2025	2026	2027	2028	2029	2030	Phase Total
GR	С	\$0	\$0	\$9,000	\$0	\$0	\$0	\$0	\$9,000
FY TOT	AL:	\$0	\$0	\$9,000	\$0	\$0	\$0	\$0	\$9,000

Whitley KY-904 From MP 0.660 To 0.720 On NHS Description: INSTALL GUARDRAIL ON KY-904 IN WHITLEY COUNTY

NO

Type of Work: SAF-GUARDRAIL(P)

Item#: 11-4411.00 Parent#: 11-4411.00 Bridge ID: Length

2020 Parent Year: 2020 0.06 Plan Year:

FUND	РН	2024	2025	2026	2027	2028	2029	2030	Phase Total
GR	С	\$0	\$0	\$14,000	\$0	\$0	\$0	\$0	\$14,000
FY TO	ΓAL:	\$0	\$0	\$14,000	\$0	\$0	\$0	\$0	\$14,000

Whitley KY-904 From MP 3.100 To 3.160 INSTALL GUARDRAIL ON KY-904 IN On NHS Description:

WHITLEY COUNTY NO

Type of Work: SAF-GUARDRAIL(P)

Item#: 11-4412.00 Parent#: 11-4412.00 Length Bridge ID:

Plan Year: 2020 Parent Year: 2020 0.06

FUND PH 2024 2025 2026 2027 2028 2029 2030 **Phase Total** С \$0 \$14,000 GR \$0 \$14,000 \$0 \$0 \$0 \$0 **FY TOTAL:** \$0 \$0 \$14,000 \$0 \$0 \$0 \$0 \$14,000

Whitley KY-904 From MP 3.190 To 3.370 On NHS Description: INSTALL GUARDRAIL ON KY-904 IN

> WHITLEY COUNTY NO

> > Type of Work: SAF-GUARDRAIL(P)

Bridge ID: Item#: 11-4413.00 Parent#: 11-4413.00 Length

Plan Year: 2020 Parent Year: 2020 0.18

FUND	PH	2024	2025	2026	2027	2028	2029	2030	Phase Total
GR	С	\$0	\$0	\$39,000	\$0	\$0	\$0	\$0	\$39,000
FY TOT	AL:	\$0	\$0	\$39,000	\$0	\$0	\$0	\$0	\$39,000

KENTUCKY TRANSPORTATION CABINET SIX YEAR HIGHWAY PLAN

NO

FY - 2024 THRU FY - 2030

Whitley KY-904 From MP 3.390 To 3.530 On NHS Description:

INSTALL GUARDRAIL ON KY-904 IN

WHITLEY COUNTY

Type of Work:

SAF-GUARDRAIL(P)

Item#: Plan Year: 11-4414.00 Parent#:

11-4414.00 Length 2020 Parent Year: 2020 0.14

Bridge ID:

FUND	РН	2024	2025	2026	2027	2028	2029	2030	Phase Total
GR	С	\$0	\$0	\$32,000	\$0	\$0	\$0	\$0	\$32,000
FY TOT	AL:	\$0	\$0	\$32,000	\$0	\$0	\$0	\$0	\$32,000

Whitley KY-904 From MP 4.740 To 4.790

On NHS Description:

INSTALL GUARDRAIL ON KY-904 IN

WHITLEY COUNTY

Type of Work: SAF-GUARDRAIL(P)

Item#:

GR

11-4415.00 Parent#:

2024

11-4415.00 Length

\$11,000

\$11,000

NO

Bridge ID:

Plan Year: 2020 Parent Year: 2020 0.05

FUND PH

FY TOTAL:

\$0

\$0

2026 2025

11-10219.00

\$0

\$0

	2027	2028	2029	2030	Phase Total
\$0	\$0	\$0	\$0	\$0	\$11,000
	\$0	\$0	\$0	\$0	\$11,000

Whitley KY-92

С

From MP 0.201 To 0.213

On NHS Description:

BRIDGE PROJECT IN WHITLEY COUNTY ON

(118B00024N) KY-92 AT PLEASANT RUN

NO

Type of Work: AM-BRIDGE (P)

Item#: Plan Year:

11-10219.00 Parent#: 2022 Parent Year:

Length 2022 0.01

Bridge ID:

118B00128N

FUND	РН	2024	2025	2026	2027	2028	2029	2030	Phase Total
FBP2	D	\$0	\$0	\$0	\$89,000	\$0	\$0	\$0	\$89,000
FBP2	С	\$0	\$0	\$0	\$0	\$890,000	\$0	\$0	\$890,000
FY TOT	AL:	\$0	\$0	\$0	\$89,000	\$890,000	\$0	\$0	\$979,000

YES

Whitley 1-75 From MP 11.270 To 20.101

On NHS Description:

ADDRESS CONDITION OF I-075 FROM

MILEPOINT 11.27 TO MILEPOINT 20.045

Type of Work:

AM-PAVEMENT (INT)(P)

Item#: Plan Year:

11-22107.00 Parent#: 2022 Parent Year: 11-22107.00 2022

Length 8.83

Bridge ID:

FUND	РΗ	2024	2025	2026	2027	2028	2029	2030	Phase Total
STP3	D	\$0	\$0	\$0	\$2,700,000	\$0	\$0	\$0	\$2,700,000
NHPM	С	\$0	\$0	\$0	\$27,000,000	\$0	\$0	\$0	\$27,000,000
FY TOT	AL:	\$0	\$0	\$0	\$29,700,000	\$0	\$0	\$0	\$29,700,000

Wolfe KY-191 From MP 10.780 To 10.850

On NHS Description:

INSTALL GUARDRAIL ON KY-191 IN WOLFE

NO

COUNTY

Type of Work:

SAF-GUARDRAIL(P)

Item#: Plan Year: 10-4319.00 Parent#:

2020 Parent Year:

10-4319.00 Length

> 2020 0.07

FUND	РН	2024	2025	2026	2027	2028	2029	2030	Phase Total
GR	С	\$0	\$0	\$15,000	\$0	\$0	\$0	\$0	\$15,000
FY TOT	ΓAL:	\$0	\$0	\$15,000	\$0	\$0	\$0	\$0	\$15,000

KENTUCKY TRANSPORTATION CABINET SIX YEAR HIGHWAY PLAN

FY - 2024 THRU FY - 2030

Wolfe KY-746 From MP 1.400 To 1.700 INSTALL GUARDRAIL ON KY-746 IN WOLFE On NHS Description:

COUNTY NO

SAF-GUARDRAIL(P) Type of Work:

10-4320.00 Parent#: Item#: 10-4320.00 Length Bridge ID: Plan Year: 2020 Parent Year: 2020 0.30

FUND PH 2024 2025 2026 2027 2028 2029 2030 **Phase Total** GR С \$0 \$0 \$65,000 \$0 \$0 \$0 \$0 \$65,000 **FY TOTAL:** \$0 \$0 \$65,000 \$0 \$0 \$0 \$0 \$65,000

CR-1135 Wolfe From MP 0.062 To 0.072 On NHS Description: BRIDGE PROJECT IN WOLFE COUNTY ON

(119C00014N) CAVE BRANCH RD AT HOLLY NO

CREEK

Type of Work: AM-BRIDGE (P)

10-10059.00 Parent#: 10-10059.00 119C00014N Item#: Bridge ID: Length Plan Year: 2022 Parent Year: 2022 0.01

FUND	РН	2024	2025	2026	2027	2028	2029	2030	Phase Total
FBP2	D	\$0	\$0	\$0	\$114,180	\$0	\$0	\$0	\$114,180
FBP2	С	\$0	\$0	\$0	\$761,200	\$0	\$0	\$0	\$761,200
FY TOT	AL:	\$0	\$0	\$0	\$875,380	\$0	\$0	\$0	\$875,380

Woodford I -64 From MP 64.856 To 67.106 On NHS Description: ADDRESS CONDITION OF I-064 FROM

MILEPOINT 64.856 TO MILEPOINT 67.106 YES

Type of Work: AM-PAVEMENT (INT)(P)

Item#: 7-20048.00 Parent#: 7-20048.00 Length Bridge ID:

Plan Year: 2024 Parent Year: 2024 2.25

FUND	РН	2024	2025	2026	2027	2028	2029	2030	Phase Total
NHPM	D	\$0	\$0	\$495,000	\$0	\$0	\$0	\$0	\$495,000
NHPM	С	\$0	\$0	\$4,455,000	\$0	\$0	\$0	\$0	\$4,455,000
FY TOT	AL:	\$0	\$0	\$4,950,000	\$0	\$0	\$0	\$0	\$4,950,000

Woodford I -64 From MP 59.431 To 64.856 On NHS Description: ADDRESS CONDITION OF I-064 FROM MILEPOINT 59.431 TO MILEPOINT 64.856

YES Type of Work: AM-PAVEMENT (INT)(P)

Bridge ID: Item#: 7-22033.00 Parent#: 7-22033.00 Length

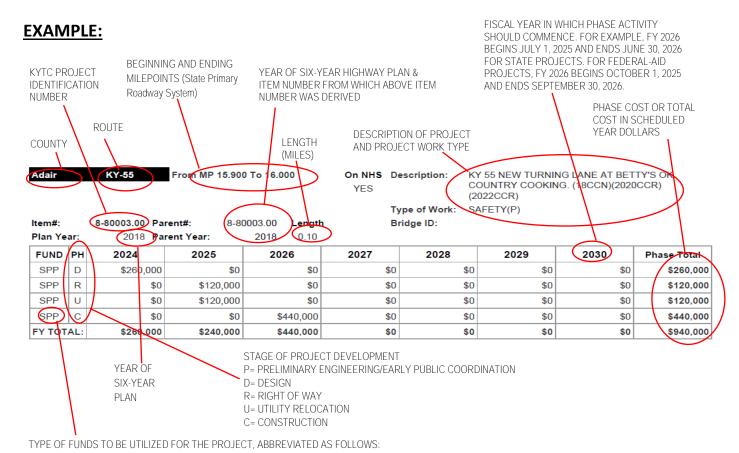
Plan Year: 2022 2022 Parent Year: 5.43

FUND	РН	2024	2025	2026	2027	2028	2029	2030	Phase Total
STP3	D	\$0	\$0	\$0	\$0	\$3,580,500	\$0	\$0	\$3,580,500
NHPM	С	\$0	\$0	\$0	\$0	\$32,224,500	\$0	\$0	\$32,224,500
FY TOT	AL:	\$0	\$0	\$0	\$0	\$35,805,000	\$0	\$0	\$35,805,000



HIGHWAY IMPROVEMENT PROJECTS LISTING

KEY TO INTERPRETING THE INFORMATION PRESENTED FOR HIGHWAY PLAN PROJECTS



Federal Appalachian Development Highways	APD	Safety - R
Federal Bridge Replacement - On System	BRO	Federal S

Federal Appalachian Development Highways	APD	Safety - Railroad Separation	RRS
Federal Bridge Replacement - On System	BRO	Federal Safety Funds	SAF
Federal Bridge Replacement - On/Off System	BRX	Federal STP Funds Dedicated to Huntington/Ashland	SAH
Federal Bridge Replacement - Off System	BRZ	Federal STP Funds Dedicated to Henderson	SHN
Carbon Reduction Program	CARB	Federal STP Funds Dedicated to Louisville	SLO
Congestion Mitigation/Air Quality	CM	Federal STP Funds Dedicated to Lexington	SLX
Electric Vehicles Charging Infrastructure	EV	Federal STP Funds Dedicated to Northern Kentucky	SNK
Federal Bridge Program	FBP	State Construction Funds	SPP
Federal Bridge Program Second Tier	FBP2	Federal Statewide Transportation Program Funds	STP
Garvee Bond Debt Service	GAR	STP (5-200K Pop) (Not for bridge projects and not for pavement projects)	STP1
Guardrail	GR	STP (<5K Pop) (Not for bridge projects and not for pavement projects)	STP2
Innovative Financing	IF	STP (5-200K Pop) for Pavements	STP3
Federal National Highway System	NH	STP (<5k Pop) for Pavements	STP4
Federal National Highway System Funds for Pavement Management	NHPM	STP Flex Funding for Pavements	STP5
Protect Formula Program	PROT	STP Flex Funding (Not for bridge projects and not for pavement projects)	STPF
Safety - Railroad Protection	RRP	Federal Transportation Alternatives Program	TAP

YES

Adair KY-55

From MP 15.900 To 16.000

On NHS Description:

KY 55 NEW TURNING LANE AT BETTY'S OK COUNTRY COOKING. (18CCN)(2020CCR)

(2022CCR) Type of Work: SAFETY(P)

8-80003.00 Parent#: 8-80003.00

Plan Year:

Item#:

2018 Parent Year:

Length 2018 0.10

Bridge ID:

FUND	РΗ	2024	2025	2026	2027	2028	2029	2030	Phase Total
SPP	D	\$260,000	\$0	\$0	\$0	\$0	\$0	\$0	\$260,000
SPP	R	\$0	\$120,000	\$0	\$0	\$0	\$0	\$0	\$120,000
SPP	U	\$0	\$120,000	\$0	\$0	\$0	\$0	\$0	\$120,000
SPP	С	\$0	\$0	\$440,000	\$0	\$0	\$0	\$0	\$440,000
FY TOT	AL:	\$260,000	\$240,000	\$440,000	\$0	\$0	\$0	\$0	\$940,000

YES

KY-55 Adair

From MP 16.400 To 16.800

On NHS Description:

IMPROVE SAFETY AND MOBILITY ALONG KY

55 NEAR DOC'S MARKET. (2022CCN)

Type of Work: SAFETY(P)

Item#: Plan Year: 8-80200.00 Parent#:

2022 Parent Year:

8-80200.00 Length 2022 0.40

Bridge ID:

FUND	РН	2024	2025	2026	2027	2028	2029	2030	Phase Total
SPP	D	\$249,600	\$0	\$0	\$0	\$0	\$0	\$0	\$249,600
SPP	R	\$0	\$210,000	\$0	\$0	\$0	\$0	\$0	\$210,000
SPP	U	\$0	\$0	\$810,000	\$0	\$0	\$0	\$0	\$810,000
SPP	С	\$0	\$0	\$0	\$1,350,000	\$0	\$0	\$0	\$1,350,000
FY TOT	AL:	\$249,600	\$210,000	\$810,000	\$1,350,000	\$0	\$0	\$0	\$2,619,600

NO

KY-100 Allen

From MP 3.100 To 4.200

On NHS Description:

IMPROVEMENTS TO KY 100: CURVE,

BRIDGE. AND INTERSECTION

IMPROVEMENTS FROM NEAR THE STONY POINT ROAD INTERSECTION TO EAST OF THE ALONZO LONG HOLLOW ROAD INTERSECTION (12CCR)(18CCN) (2020CCR)

Type of Work: RECONSTRUCTION(O)

Item#: Plan Year: 3-320.00 Parent#: 2012 Parent Year: 3-320.00

Length

Bridge ID: 2012 1.10

FUND	РН	2024	2025	2026	2027	2028	2029	2030	Phase Total
SPP	R	\$1,940,000	\$0	\$0	\$0	\$0	\$0	\$0	\$1,940,000
SPP	U	\$0	\$1,410,000	\$0	\$0	\$0	\$0	\$0	\$1,410,000
SPP	С	\$0	\$0	\$13,630,000	\$0	\$0	\$0	\$0	\$13,630,000
FY TOT	AL:	\$1,940,000	\$1,410,000	\$13,630,000	\$0	\$0	\$0	\$0	\$16,980,000

NO

Allen **KY-100** From MP 11.800 To 12.700

On NHS Description:

WIDENING OF KY 100 (FRANKLIN ROAD) TO 3 LANES WITH URBAN SECTION FROM OLIVER

STREET TO US 31E TO INCREASE CAPACITY/SAFETY. MP 11.800-12.700 (14CCN)(18CCN) (2020CCR)

Type of Work: MAJOR WIDENING(O)

Item#: Plan Year:

3-8802.00 Parent#:

2014 Parent Year:

3-8802.00 Length 2014 0.90

FUND	РН	2024	2025	2026	2027	2028	2029	2030	Phase Total
SPP	R	\$0	\$580,000	\$0	\$0	\$0	\$0	\$0	\$580,000
SPP	U	\$0	\$0	\$580,000	\$0	\$0	\$0	\$0	\$580,000
SPP	С	\$0	\$0	\$0	\$720,000	\$0	\$0	\$0	\$720,000
FY TOT	AL:	\$0	\$580,000	\$580,000	\$720,000	\$0	\$0	\$0	\$1,880,000

KENTUCKY TRANSPORTATION CABINET SIX YEAR HIGHWAY PLAN

FY - 2024 THRU FY - 2030

NO

Allen KY-98 From MP 9.850 To 10.250 On NHS Description:

RECONSTRUCT 1.0 MILE EAST OF BRIDGE OVER BARREN RIVER LAKE TO CORRECT

VERTICAL AND HORIZONTAL DEFICIENCIES.

(2020CCN)

Type of Work: **GRADE & DRAIN**

Bridge ID:

Item#: 3-8902.00 Parent#: 3-8902.00

Plan Year: 2016 Parent Year: 2016

FUND	РН	2024	2025	2026	2027	2028	2029	2030	Phase Total
SPP	С	\$1,540,000	\$0	\$0	\$0	\$0	\$0	\$0	\$1,540,000
FY TOT	AL:	\$1,540,000	\$0	\$0	\$0	\$0	\$0	\$0	\$1,540,000

Allen **KY-100** From MP 16.343 To 19.123 On NHS Description: RECONSTRUCT KY-100 FROM KY-622 IN SIMPSON COUNTY TO EST OF SULPHUR NO

Length

0.40

FORK CREEK IN ALLEN COUNTY (2012CCR)

(2022CCN)

RECONSTRUCTION(O) Type of Work:

Item#: Bridge ID: 3-80206.00 Parent#: 3-80206.00 Length

Plan Year: 2022 Parent Year: 2022 2.78

FUND	РН	2024	2025	2026	2027	2028	2029	2030	Phase Total
SPP	R	\$0	\$2,440,000	\$0	\$0	\$0	\$0	\$0	\$2,440,000
SPP	U	\$0	\$2,250,000	\$0	\$0	\$0	\$0	\$0	\$2,250,000
SPP	С	\$0	\$0	\$12,900,000	\$0	\$0	\$0	\$0	\$12,900,000
FY TOT	AL:	\$0	\$4,690,000	\$12,900,000	\$0	\$0	\$0	\$0	\$17,590,000

From MP 5.861 To 13.347 Allen **KY-101** On NHS Description: IMPROVE SAFETY ON KY 101 FROM KY 234

TO THE WARREN COUNTY LINE. (2022CCN) NO

Type of Work: SAFETY(P)

Item#: 3-80207.00 Parent#: 3-80207.00 Bridge ID: Length

Plan Year: 2022 Parent Year: 2022 7.49

2016 Parent Year:

Plan Year:

FUND	РН	2024	2025	2026	2027	2028	2029	2030	Phase Total
STP2	R	\$0	\$1,040,000	\$0	\$0	\$0	\$0	\$0	\$1,040,000
STP2	U	\$0	\$0	\$0	\$1,860,000	\$0	\$0	\$0	\$1,860,000
STP2	С	\$0	\$0	\$0	\$0	\$7,440,000	\$0	\$0	\$7,440,000
FY TOT	AL:	\$0	\$1,040,000	\$0	\$1,860,000	\$7,440,000	\$0	\$0	\$10,340,000

Anderson KY-151 From MP 0.000 To 4.587 RECONSTRUCT KY 151 FROM US 127 AT On NHS Description: LAWRENCEBURG TO I-64 IN FRANKLIN Franklin From MP 0.000 To 1.991 NO KY-151

> Type of Work: RECONSTRUCTION(O)

COUNTY. (2020CCN)

6.58

Item#: 5-806.00 Parent#: 5-806.00 Bridge ID: Length

2016

FUND PH 2024 2025 2026 2027 2028 2029 2030 **Phase Total** SPP R \$0 \$5,000,000 \$0 \$0 \$0 \$0 \$0 \$5,000,000 \$0 SPP U \$0 \$5,000,000 \$0 \$0 \$0 \$0 \$5,000,000 С SPP \$0 \$0 \$10,000,000 \$10,000,000 \$0 \$0 \$0 \$20,000,000 \$30,000,000 **FY TOTAL:** \$0 \$10,000,000 \$10,000,000 \$10,000,000 \$0 \$0 \$0

NO

US-62 Anderson

From MP 20.493 To 22.780

On NHS Description:

IMPROVE US-62 (VERSAILLES RD.) FROM HILLTOP DR. TO WEST END OF BRIDGE

OVER KENTUCKY RIVER AT TYRONE(18CCN)

(2020CCR) (2022CCR)

Type of Work:

SPOT IMPROVEMENTS(O)

Plan Year:

Item#:

7-80001.00 Parent#: 2018 Parent Year:

7-80001.00 Length 2018 2.29

Bridge ID:

FUND	РН	2024	2025	2026	2027	2028	2029	2030	Phase Total
STP2	R	\$3,830,000	\$0	\$0	\$0	\$0	\$0	\$0	\$3,830,000
STP2	U	\$0	\$0	\$0	\$4,500,000	\$0	\$0	\$0	\$4,500,000
STPF	С	\$0	\$0	\$0	\$0	\$0	\$13,750,000	\$0	\$13,750,000
FY TOT	AL:	\$3.830.000	\$0	\$0	\$4.500.000	\$0	\$13,750,000	\$0	\$22.080.000

YES

US-60 **Ballard** US-60 McCracken

From MP 14.490 To 16.937 From MP 0.000 To 0.233

On NHS Description:

PADUCAH-WICKLIFFE RD: IMPROVE US-60 FROM STAFFORD ROAD TO BETHEL

CHURCH ROAD (INCLUDES KEVIL BYPASS) (TO BE LET WITH 1-115.10) (06CCR)(12CCR) (14CCR)(18CCR). (2020CCR) (2022CCR)

Type of Work: RECONSTRUCTION

Item#: Plan Year: 1-115.00 Parent#:

1998 Parent Year:

1-115.00 Length 1998 2.68

Bridge ID:

FUND	РН	2024	2025	2026	2027	2028	2029	2030	Phase Total
SPP	С	\$10,000,000	\$0	\$0	\$0	\$0	\$0	\$0	\$10,000,000
FY TOT	AL:	\$10,000,000	\$0	\$0	\$0	\$0	\$0	\$0	\$10,000,000

YES

Ballard US-60 From MP 11.815 To 14.490

On NHS Description:

IMPROVE US-60 FROM HUMPHREY CREEK

BRIDGE TO 0.4 MI WEST OF HESTER SULLIVAN LANE. (02CCR) (2020CCR)

(2022CCR)

Type of Work: SPOT IMPROVEMENTS

Item#: Plan Year: 1-118.00 Parent#: 2000 Parent Year: 1-118.00 Length 2000 2.68

Bridge ID:

FUND	РН	2024	2025	2026	2027	2028	2029	2030	Phase Total
NH	U	\$10,400,000	\$0	\$0	\$0	\$0	\$0	\$0	\$10,400,000
NH	С	\$0	\$0	\$10,260,000	\$0	\$0	\$0	\$0	\$10,260,000
FY TOT	AL:	\$10,400,000	\$0	\$10,260,000	\$0	\$0	\$0	\$0	\$20,660,000

US-51 **Ballard**

From MP 7.327 To 8.297

On NHS Description:

CONSTRUCT NEW STRUCTURE OVER THE

YES

OHIO RIVER AT CAIRO, ILLINOIS (KENTUCKY'S SHARE)(004B00021N)

Type of Work: BRIDGE REPLACEMENT(P)

Bridge ID:

004B00021N

Item#: Plan Year: 1-1140.00 Parent#: 2020 Parent Year: 99-1073.01 2020

Length 0.97

FUND	РН	2024	2025	2026	2027	2028	2029	2030	Phase Total
NH	С	\$0	\$0	\$0	\$0	\$4,000,000	\$25,000,000	\$0	\$29,000,000
FY TOT	AL:	\$0	\$0	\$0	\$0	\$4,000,000	\$25,000,000	\$0	\$29,000,000

YES

US-51 **Ballard**

From MP 7.500 To 7.800

On NHS Description:

CONSTRUCT APPROACH ROADWAY TO NEW BRIDGE OVER THE OHIO RIVER AT CAIRO,

ILLINOIS (KY APPROACH ROADWAY WORK

ONLY).

BRIDGE REPLACEMENT(P) Type of Work:

1-1140.20 Parent#: 1-1140.00 Length

Plan Year:

Item#:

2024 Parent Year:

2024 0.30 Bridge ID:

FUND	РН	2024	2025	2026	2027	2028	2029	2030	Phase Total
NH	С	\$0	\$0	\$0	\$0	\$12,595,000	\$0	\$0	\$12,595,000
FY TOT	AL:	\$0	\$0	\$0	\$0	\$12,595,000	\$0	\$0	\$12,595,000

Barren **KY-90** From MP 0.160 To 8.574

On NHS Description:

MAJOR WIDENING FROM SANDERS STREET

NO

IN CAVE CITY TO US 68 (GLASGOW OUTER LOOP) IN GLASGOW. (14CCN) (2020CCN)

(2022CCR)

MAJOR WIDENING Type of Work:

Item#: Plan Year:

3-8819.00 Parent#: 2014 Parent Year: 3-8819.00 2014

Length 8.41

Bridge ID:

FUND	РН	2024	2025	2026	2027	2028	2029	2030	Phase Total
SPP	С	\$0	\$0	\$6,540,000	\$0	\$0	\$0	\$0	\$6,540,000
FY TOT	ΓAL:	\$0	\$0	\$6,540,000	\$0	\$0	\$0	\$0	\$6,540,000

Barren CR-1366 Barren KY-1297

From MP 0.000 To 1.278 From MP 11.085 To 12.806 On NHS Description: NO

IMPROVE KY-1297 FROM CR-1366

(DONNELLY DRIVE) TO US-31E (ROGER WELLS), AND IMPROVE CR-1366 (DONNELLY

DRIVE) FROM KY-1297 TO US-68 IN GLASGOW. (14CCN) (16CCN) (2020CCR)

Type of Work: MAJOR WIDENING

Item#:

3-8821.00 Parent#:

3-8821.00

Length

Bridge ID:

Plan Year: 2014 2014 Parent Year: 3.00

FUND	РН	2024	2025	2026	2027	2028	2029	2030	Phase Total
SPP	С	\$0	\$0	\$0	\$12,000,000	\$0	\$0	\$0	\$12,000,000
FY TOT	AL:	\$0	\$0	\$0	\$12,000,000	\$0	\$0	\$0	\$12,000,000

YES

Barren LN-9008 From MP 12.800 To 13.000

On NHS Description:

NEW INTERCHANGE ON THE LOUIE NUNN

CUMBERLAND PARKWAY AT KY (CONTINGENT ON ECONOMIC **DEVELOPMENT PROJECTS)-249 IN**

GLASGOW(18CCN) (2022CCR)

Type of Work: NEW INTERCHANGE(O)

Item#: Plan Year: 3-80002.00 Parent#:

2018 Parent Year:

3-80002.00 Length

0.20

2018

FUND	РΗ	2024	2025	2026	2027	2028	2029	2030	Phase Total
SPP	D	\$1,830,000	\$0	\$0	\$0	\$0	\$0	\$0	\$1,830,000
SPP	R	\$0	\$0	\$2,790,000	\$0	\$0	\$0	\$0	\$2,790,000
SPP	U	\$0	\$0	\$1,020,000	\$0	\$0	\$0	\$0	\$1,020,000
FY TOT	AL:	\$1,830,000	\$0	\$3,810,000	\$0	\$0	\$0	\$0	\$5,640,000

YES

LN-9008 Barren

From MP 0.000 To 22.357

On NHS Description:

UPGRADE THE LOUIE B. NUNN CUMBERLAND EXPRESSWAY TO

INTERSTATE STANDARDS IN ORDER TO ESTABLISH THE I 65 SPUR ROUTE BETWEEN

I 65 AND SOMERSET (2020CCN)

Type of Work:

RECONSTRUCTION(O)

3-80150.00 Parent#: 3-80150.00

Plan Year:

2020 Parent Year:

Length 2020 22.36

Bridge ID:

FUND	РН	2024	2025	2026	2027	2028	2029	2030	Phase Total
SPP	Р	\$500,000	\$0	\$0	\$0	\$0	\$0	\$0	\$500,000
FY TOT	AL:	\$500,000	\$0	\$0	\$0	\$0	\$0	\$0	\$500,000

KY-111 **Bath**

From MP 1.000 To 1.500

On NHS Description:

RECONSTRUCT KY-111 IN THE VICINITY OF

THE "S-CURVE" EAST OF OWINGSVILLE NO

(14CCR) (2022CCN)

RECONSTRUCTION(O) Type of Work:

Plan Year:

SPP

FY TOTAL:

Item#:

Item#:

9-193.00 Parent#:

2006 Parent Year:

\$0

\$0

9-193.00 2006

Length 0.50

\$0

\$0

Bridge ID:

FUND	РН	2024	2025	2026	2027	2028	2029	2030	Phase Total
SPP	D	\$0	\$370,000	\$0	\$0	\$0	\$0	\$0	\$370,000
SPP	R	\$0	\$0	\$0	\$2,300,000	\$0	\$0	\$0	\$2,300,000
SPP	U	\$0	\$0	\$0	\$1,960,000	\$0	\$0	\$0	\$1,960,000

\$4,260,000

NO

Bath KY-965

С

From MP 7.147 To 7.247

\$370,000

\$0

On NHS Description:

\$0

RECONSTRUCT CURVE AT .8 MILE SOUTH

\$0

\$0

\$5,800,000

\$10,430,000

OF KY-36 (08CCN)(12CCR) MILEPOINT 7.147

TO 7.247) (2022CCN)

\$5,800,000

\$5,800,000

Type of Work: RECONSTRUCTION(O)

\$0

\$0

Bridge ID:

Plan Year:

Item#:

2008 Parent Year:

9-8404.00 Parent#:

9-8404.00 Length

0.10

2008

FUND	PH	2024	2025	2026	2027	2028	2029	2030	Phase Total
SPP	R	\$0	\$270,000	\$0	\$0	\$0	\$0	\$0	\$270,000
SPP	U	\$0	\$780,000	\$0	\$0	\$0	\$0	\$0	\$780,000
SPP	С	\$0	\$0	\$1,620,000	\$0	\$0	\$0	\$0	\$1,620,000
FY TOT	AL:	\$0	\$1,050,000	\$1,620,000	\$0	\$0	\$0	\$0	\$2,670,000

NO

KY-36 **Bath**

From MP 1.000 To 6.970

On NHS Description:

CORRECT HORIZONTAL AND WIDTH

DEFICIENCES ON KY 36 FROM "OLD KY 11" MP 1.004 TO KY 1325 (MP 6.97) TO IMPROVE SAFETY AND OPERATIONAL EFFICIENCY OF

ROADWAY (14CCN) (2022CCN)

Type of Work: REALIGNMENT

Item#:

Plan Year:

2014 Parent Year:

9-8814.00 Parent#: 9-8814.00

2014 5.97

Length

FUND	РН	2024	2025	2026	2027	2028	2029	2030	Phase Total
SPP	D	\$0	\$0	\$2,300,000	\$0	\$0	\$0	\$0	\$2,300,000
SPP	R	\$0	\$0	\$0	\$0	\$2,975,000	\$0	\$0	\$2,975,000
SPP	U	\$0	\$0	\$0	\$0	\$1,760,000	\$0	\$0	\$1,760,000
SPP	С	\$0	\$0	\$0	\$0	\$0	\$0	\$39,600,000	\$39,600,000
FY TOT	AL:	\$0	\$0	\$2,300,000	\$0	\$4,735,000	\$0	\$39,600,000	\$46,635,000

NO

Bath KY-36

Item#:

Plan Year:

From MP 13.390 To 17.100

On NHS Description:

IMPROVE SAFETY ON KY 36 FROM THE INTERSECTION WITH I-64 TO THE

INTERSECTION OF KY 965 INCLUDING THE CURVES KNOWN AS CLEAR CREEK FURNACE AND THOMAS HILL (2020CCN) MILEPOINT 13.394 TO MILEPOINT 17.104

(2022CCN)

Type of Work: SAFETY(P)

Bridge ID:

9-80101.00 Parent#: 9-80101.00 Length 2020 Parent Year: 2020 3.71

FUND	РН	2024	2025	2026	2027	2028	2029	2030	Phase Total
SPP	R	\$0	\$1,000,000	\$0	\$0	\$0	\$0	\$0	\$1,000,000
SPP	U	\$0	\$0	\$1,080,000	\$0	\$0	\$0	\$0	\$1,080,000
SPP	С	\$0	\$0	\$0	\$13,440,000	\$0	\$0	\$0	\$13,440,000
FY TOT	AL:	\$0	\$1,000,000	\$1,080,000	\$13,440,000	\$0	\$0	\$0	\$15,520,000

Bath **KY-36** From MP 12.300 To 12.993 On NHS Description: IMPROVE SAFETY AND OPERATIONAL EFFICIENCY ON KY 36 FROM NORTH OF NO

MARIELLA DR TO THE INTERSECTION OF

OLD KY 36 (2020 CCN) (2022CCN)

Type of Work: SAFETY(P)

Bridge ID:

Item#: 9-80102.00 Parent#: 9-80102.00 Length

Plan Year: 2020 Parent Year: 2020 0.69

FUND	РН	2024	2025	2026	2027	2028	2029	2030	Phase Total
SPP	R	\$425,000	\$0	\$0	\$0	\$0	\$0	\$0	\$425,000
SPP	U	\$0	\$1,320,000	\$0	\$0	\$0	\$0	\$0	\$1,320,000
SPP	С	\$0	\$0	\$4,000,000	\$0	\$0	\$0	\$0	\$4,000,000
FY TOT	AL:	\$425,000	\$1,320,000	\$4,000,000	\$0	\$0	\$0	\$0	\$5,745,000

US-60 **Bath** From MP 8.400 To 9.200 REALIGN ROADWAY ON US 60 NEAR On NHS Description:

NO

OWINGSVILLE BEGINNING IN THE VICINITY OF ROSE BUSH LN AND ENDING AT WELLS ROAD NEAR I 64 EXIT 123 (2022CCN)

Type of Work: REALIGNMENT

Item#: 9-80250.00 Parent#: 9-80250.00 Bridge ID: Length

Plan Year: 2022 Parent Year: 2022 0.80

FUND	РН	2024	2025	2026	2027	2028	2029	2030	Phase Total
SPP	R	\$0	\$0	\$3,850,000	\$0	\$0	\$0	\$0	\$3,850,000
SPP	U	\$0	\$0	\$0	\$840,000	\$0	\$0	\$0	\$840,000
SPP	С	\$0	\$0	\$0	\$0	\$11,600,000	\$0	\$0	\$11,600,000
FY TOT	AL:	\$0	\$0	\$3,850,000	\$840,000	\$11,600,000	\$0	\$0	\$16,290,000

Bell KY-74 From MP 15.190 To 16.750 On NHS Description: ENHANCING CUMBERLAND AVENUE FROM US 25E TO 18TH STREET WITH STREET NO

IMPROVEMENTS FOR VEHICLE AND PEDESTRIANS, AS WELL AS STORM WATER MANAGEMENT TO IMPROVE SAFETY, CONGESTION, AND ENVIRONMENTAL

IMPACT. (2020CCR)

Type of Work: BIKE/PED FACIL(O)

Bridge ID: Item#: 11-167.00 Parent#: 11-167.00 Length

Plan Year: 2020 Parent Year: 2020 1.56

	FUND	РН	2024	2025	2026	2027	2028	2029	2030	Phase Total
	SPP	R	\$0	\$0	\$580,000	\$0	\$0	\$0	\$0	\$580,000
I	Y TOT	AL:	\$0	\$0	\$580,000	\$0	\$0	\$0	\$0	\$580,000

KENTUCKY TRANSPORTATION CABINET SIX YEAR HIGHWAY PLAN

FY - 2024 THRU FY - 2030

YES

Bell US-119 From MP 3.700 To 5.200

On NHS Description:

PROVIDE PASSING OPPORTUNITIES ON US

119 IN THE VICINITY OF MP 4.5 IN BELL

COUNTY. (12CCN)(14CCR) (2020CCN)

Type of Work: MINOR WIDENING(O)

Item#: Plan Year: 11-8702.00 Parent#: 2012 Parent Year: 11-8702.00 Length 2012 1.50

Bridge ID:

FUND	РН	2024	2025	2026	2027	2028	2029	2030	Phase Total
SPP	R	\$990,000	\$0	\$0	\$0	\$0	\$0	\$0	\$990,000
SPP	U	\$520,000	\$0	\$0	\$0	\$0	\$0	\$0	\$520,000
SPP	С	\$0	\$0	\$5,400,000	\$0	\$0	\$0	\$0	\$5,400,000
FY TOT	AL:	\$1,510,000	\$0	\$5,400,000	\$0	\$0	\$0	\$0	\$6,910,000

YES

Bell US-25-E From MP 2.700 To 3.600

On NHS Description:

FILL IN EXISTING DEPRESSED MEDIAN TO INSTALL A TWO-WAY LEFT TURN LANE

FROM THE INTERSECTION OF KY 441 TO

INTERSECTION OF TIM SHORT AUTOMOTIVE. (2022CCN)

Type of Work: SPOT IMPROVEMENTS(O)

Bridge ID:

Item#: 11-80201.00 Parent#: 11-80201.00 Length

Plan Year:

2022 Parent Year:

2022 0.90

FUND PH 2024 2025 2026 2027 2028 2029 2030 **Phase Total** NH D \$200.000 \$0 \$0 \$0 \$0 \$0 \$0 \$200,000 С \$495,000 \$0 \$0 \$0 \$0 \$0 \$0 \$495,000 NH **FY TOTAL:** \$695,000 \$0 \$0 \$0 \$0 \$0 \$0 \$695,000

YES

Bell US-119 From MP 0.000 To 8.500

On NHS Description:

RECONSTRUCT AND WIDEN US 119 FROM

MILEPOINT 0.0 TO MILEPOINT 8.5 (2022CCN)

Type of Work: RECONSTRUCTION(O)

Item#: Plan Year:

2022 Parent Year:

11-80250.00 Parent#:

11-80250.00 2022

Length 8.50

Bridge ID:

PH 2024 2025 2026 2027 2029 2030 FUND 2028 **Phase Total** SPP \$0 \$0 \$6,500,000 \$0 \$0 \$0 \$0 \$6,500,000 D SPP R \$0 \$0 \$0 \$0 \$8,000,000 \$0 \$0 \$8,000,000 SPP U \$0 \$0 \$0 \$0 \$0 \$9,000,000 \$0 \$9,000,000 SPP С \$0 \$0 \$0 \$0 \$0 \$0 \$110,000,000 \$110,000,000 FY TOTAL: \$0 \$0 \$6,500,000 \$0 \$8,000,000 \$9,000,000 \$110,000,000 \$133,500,000

YES

Boone I -75 Kenton I -75 From MP 182.978 To 183.312 From MP 183.312 To 185.340 On NHS Description:

IMPROVE SAFETY, MOBILITY, OPERATIONS, AND GEOMETRICS AT THE JUNCTION OF

I-75 AND I-275 AND THE SYSTEM-TO-SYSTEM RAMPS.

Type of Work: **CONGESTION MITIGATION**

Bridge ID:

Item#: Plan Year:

6-79.00 Parent#:

6-79.00 Length

2018 Parent Year: 2018 2.36

FUND	РΗ	2024	2025	2026	2027	2028	2029	2030	Phase Total
NH	D	\$0	\$0	\$2,000,000	\$0	\$0	\$0	\$0	\$2,000,000
NH	R	\$0	\$0	\$0	\$0	\$0	\$24,000,000	\$0	\$24,000,000
NH	U	\$0	\$0	\$0	\$0	\$0	\$0	\$11,600,000	\$11,600,000
FY TOT	AL:	\$0	\$0	\$2,000,000	\$0	\$0	\$24,000,000	\$11,600,000	\$37,600,000

\$31,720,000

\$500,000

KENTUCKY TRANSPORTATION CABINET SIX YEAR HIGHWAY PLAN FY - 2024 THRU FY - 2030

YES

Boone I -75

From MP 171.000 To 171.800

On NHS Description:

REDUCE CONGESTION AND IMPROVE TRAFFIC MOBILITY AT THE INTERCHANGE

OF I-75 AND KY-14 IN WALTON. (2020CCR)

(2022CCR)

Type of Work: **CONGESTION MITIGATION**

Plan Year:

FY TOTAL:

Item#:

2018 Parent Year:

\$0

6-80.00 Parent#:

6-80.00 Length 2018 0.80

Bridge ID:

	· · · ·	2010 14	. O.I.C . Odi.	2010 0.00					
FUND	РН	2024	2025	2026	2027	2028	2029	2030	Phase Total
NH	D	\$0	\$3,240,000	\$0	\$0	\$0	\$0	\$0	\$3,240,000
NH	R	\$0	\$0	\$0	\$13,800,000	\$0	\$0	\$0	\$13,800,000
NH	U	\$0	\$0	\$0	\$1,680,000	\$0	\$0	\$0	\$1,680,000
NH	С	\$0	\$0	\$0	\$0	\$0	\$0	\$13,000,000	\$13,000,000

\$15,480,000

NO

Boone **KY-338** From MP 0.756 To 4.613

\$3,240,000

On NHS Description:

CONDUCT PLANNING STUDY TO EVALUATE OPTIONS FOR RECONSTRUCTING KY 338

\$13,000,000

\$0

(RICHWOOD ROAD) FROM TRIPLE CROWN

BLVD TO US 42.

Type of Work: **PLANNING**

\$0

\$0

Item#: Plan Year:

FY TOTAL:

6-113.00 Parent#:

\$500,000

2020 Parent Year:

6-113.00

2020

Length 3.86

\$0

\$0

Bridge ID:

FUND	РН	2024	2025	2026	2027	2028	2029	2030	Phase Total
SPP	Р	\$500,000	\$0	\$0	\$0	\$0	\$0	\$0	\$500,000

YES

Boone US-42 From MP 12.508 To 13.489

\$0

On NHS Description:

\$0

PROVIDE EAST-WEST CONNECTIVITY AND IMPROVED MOBILITY FROM KY-237 (PLEASANT VALLEY ROAD) THRU KY-842 (HOPEFUL CHURCH ROAD) TO MALL ROAD/ I-75 INTERCHANGE. (18CCR) (2020CCR)

\$0

(2022CCR)

Type of Work: **NEW ROUTE**

Item#: Plan Year: 6-446.00 Parent#: 2018 Parent Year: 6-446.00 2018

0.98

Length

Bridge ID:

FUND	РН	2024	2025	2026	2027	2028	2029	2030	Phase Total
NH	R	\$0	\$0	\$0	\$0	\$10,000,000	\$25,000,000	\$10,000,000	\$45,000,000
NH	U	\$0	\$0	\$0	\$0	\$0	\$0	\$4,350,000	\$4,350,000
FY TOT	AL:	\$0	\$0	\$0	\$0	\$10,000,000	\$25,000,000	\$14,350,000	\$49,350,000

NO

\$30,000,000

Boone

US-25

From MP 5.085 To 9.200

\$0

\$31,500,000

On NHS Description:

IMPROVE MOBILITY AND REDUCE CONGESTION ON US-25 FROM WINNING COLORS DRIVE TO THE NORFOLK SOUTHERN RAILROAD CROSSING SOUTH OF KY-1829 (INDUSTRIAL ROAD); EXCLUDES GRADE SEPARATION AT KY-536. (2020CCR)

(2022CCR)

Type of Work: **MAJOR WIDENING**

\$0

Bridge ID:

Item#: Plan Year:

SPP

FY TOTAL:

С

6-447.00 Parent#: 2018 Parent Year: 6-447.00

Length 2018 4.12

> \$0 \$0

> \$0

\$0

2027	2028	2029	2030	Phase Total
\$0	\$0	\$0	\$0	\$22,000,000
\$0	\$0	\$0	\$0	\$9,500,000
\$30,000,000	\$0	\$0	\$0	\$30,000,000

\$0

\$0

\$61,500,000

FUND	PH	2024	2025	2026
SPP	R	\$0	\$22,000,000	
SPP	U	\$0	\$9 500 000	

\$0

\$0

Boone Campbell Kenton

Item#:

On NHS Description:

DEDICATED FEDERAL-AID STP FUNDS EARMARKED FOR NKY URBANIZED AREA AND SUBJECT TO MPO CONTROL FOR FY 2024 THROUGH FY 2030. (FUNDING SUBJECT TO FISCAL CONSTRAINT PENDING MPO TIP)

(2020CCR)

Type of Work: MATCHED FED FUNDS(O)

Bridge ID:

6-966.08 Parent#: Plan Year: 2014 Parent Year: 2014

2030 FUND PH 2024 2025 2026 2027 2028 2029 **Phase Total** SNK С \$8,200,000 \$8,400,000 \$8,600,000 \$8,600,000 \$8,600,000 \$8,600,000 \$8,600,000 \$59,600,000 \$8,200,000 \$8,400,000 \$8,600,000 \$8,600,000 \$8,600,000 \$8,600,000 \$8,600,000 \$59,600,000 **FY TOTAL:**

Boone KY-237 From MP 0.000 To 1.588 On NHS Description: RECONSTRUCT GUNPOWDER RD. FROM US-42 TO KY-536. (18CCN) (2020CCR) YES

(2022CCR)

Type of Work: RECONSTRUCTION(O)

Bridge ID:

Item#: 6-80000.00 Parent#: 6-80000.00 Length

6-966.08

Length

Plan Year: 2018 Parent Year: 2018 1.59

FUND	РН	2024	2025	2026	2027	2028	2029	2030	Phase Total
SPP	R	\$0	\$16,500,000	\$0	\$0	\$0	\$0	\$0	\$16,500,000
SPP	U	\$0	\$0	\$3,660,000	\$0	\$0	\$0	\$0	\$3,660,000
SPP	С	\$0	\$0	\$0	\$0	\$27,340,000	\$0	\$0	\$27,340,000
FY TOT	AL:	\$0	\$16,500,000	\$3,660,000	\$0	\$27,340,000	\$0	\$0	\$47,500,000

Boone KY-237 From MP 11.400 To 11.440 **EXPANSION OF ROUNDABOUTS ALONG** On NHS Description: KY-237 AT CARDINAL COVE AND GRAVES RD Boone **KY-237** From MP 11.840 To 11.920 NO (18CCN) (2020CCR) (2022CCR)

> CONGESTION MITIGTN(O) Type of Work:

6-80001.00 Item#: 6-80001.00 Parent#: Bridge ID:

Length

Plan Year: 2018 Parent Year: 2018 0.12

FUND	РΗ	2024	2025	2026	2027	2028	2029	2030	Phase Total
SPP	R	\$0	\$2,630,000	\$0	\$0	\$0	\$0	\$0	\$2,630,000
SPP	U	\$0	\$1,460,000	\$0	\$0	\$0	\$0	\$0	\$1,460,000
SPP	С	\$0	\$0	\$0	\$5,040,000	\$0	\$0	\$0	\$5,040,000
FY TOTAL:		\$0	\$4,090,000	\$0	\$5,040,000	\$0	\$0	\$0	\$9,130,000

Boone KY-717 From MP 0.000 To 0.368 On NHS Description: CONVERT TURFWAY RD AND

THOROUGHBRED BLVD FROM 2 WAY TO From MP 2.549 To 3.018 Boone KY-1017 NO ONE WAY AND CONSTRUCT NEW I-75

ACCESS (2020CCN) (2022CCR)

RECONSTRUCTION(O) Type of Work:

Item#: 6-80100.00 Parent#: 6-80100.00 Bridge ID: Length

Plan Year: 2020 Parent Year: 2020 0.84

FUND	РΗ	2024	2025	2026	2027	2028	2029	2030	Phase Total
STPF	D	\$0	\$2,500,000	\$0	\$0	\$0	\$0	\$0	\$2,500,000
STPF	R	\$0	\$0	\$0	\$11,000,000	\$0	\$0	\$0	\$11,000,000
STPF	U	\$0	\$0	\$0	\$0	\$0	\$1,500,000	\$0	\$1,500,000
STPF	С	\$0	\$0	\$0	\$0	\$0	\$0	\$25,000,000	\$25,000,000
FY TOTAL:		\$0	\$2,500,000	\$0	\$11,000,000	\$0	\$1,500,000	\$25,000,000	\$40,000,000

YFS

Boone KY-18

From MP 11.000 To 14.600

On NHS Description:

CONVERT KY 18 (BURLINGTON PIKE) TO A

SUPER STREET (2020CCN) (2022CCR)

RECONSTRUCTION(O) Type of Work:

Item#: Р

6-80101.00 Parent#:

6-80101.00 Length Bridge ID:

Plan Year:		2020 Pa	rent Year:	2020	3.60		
FUND	РН	2024	2025	202	6	2027	

FUND	РН	2024	2025	2026	2027	2028	2029	2030	Phase Total
STPF	R	\$2,500,000	\$0	\$0	\$0	\$0	\$0	\$0	\$2,500,000
STPF	U	\$0	\$1,500,000	\$0	\$0	\$0	\$0	\$0	\$1,500,000
STPF	С	\$0	\$0	\$0	\$0	\$0	\$16,000,000	\$0	\$16,000,000
FY TOT	AL:	\$2,500,000	\$1,500,000	\$0	\$0	\$0	\$16,000,000	\$0	\$20,000,000

Boone KY-3060 From MP 0.000 To 2.726

On NHS Description:

RECONSTRUCT KY 3060 (FROGTOWN ROAD)

FROM US 42 TO US 25. (2022CCR)

Type of Work: SAFETY(P)

6-80102.00 Parent#:

6-80102.00

NO

Bridge ID:

Item#: Length Plan Year: 2020 Parent Year: 2020 2.73

FUND	РН	2024	2025	2026	2027	2028	2029	2030	Phase Total
SPP	R	\$0	\$23,100,000	\$0	\$0	\$0	\$0	\$0	\$23,100,000
SPP	U	\$0	\$4,540,000	\$0	\$0	\$0	\$0	\$0	\$4,540,000
SPP	С	\$0	\$0	\$0	\$26,680,000	\$0	\$0	\$0	\$26,680,000
FY TOT	AL:	\$0	\$27,640,000	\$0	\$26,680,000	\$0	\$0	\$0	\$54,320,000

NO

KY-717 Boone Boone KY-717 From MP 0.000 To 0.368 From MP 0.368 To 1.670 On NHS Description:

RECONSTRUCT TURFWAY ROAD (KY 717) FROM AERO PARKWAY (MP 0.0) TO

DONALDSON ROAD (MP 1.67). (2020CCN)

(2022CCR)

Type of Work: **MAJOR WIDENING**

Item#:

Plan Year:

6-80150.00 Parent#:

2020 Parent Year:

6-80150.00 Length

1.67

2020

Bridge ID:

2030 FUND PH 2024 2025 2026 2027 2028 2029 **Phase Total STPF** \$5,000,000 \$0 \$0 \$0 \$0 \$0 \$0 \$5,000,000 R \$0 \$0 \$0 \$0 **STPF** U \$0 \$2,000,000 \$0 \$2,000,000 STPF С \$0 \$0 \$9,500,000 \$0 \$0 \$0 \$0 \$9,500,000 **FY TOTAL:** \$5,000,000 \$2,000,000 \$9,500,000 \$0 \$0 \$0 \$0 \$16,500,000

NO

KY-536 Boone US-42 Boone

From MP 8.140 To 10.930 From MP 2.200 To 10.060

On NHS Description:

CONDUCT A PLANNING STUDY TO **EVALUATE POTENTIAL IMPROVEMENT** OPTIONS TO PROMOTE ECONOMIC GROWTH THROUGH CENTRAL BOONE

COUNTY AS WELL AS IMPROVING SAFETY AND MODERNIZING EXISTING ROADWAYS

(2022CCN)

Type of Work: PLANNING-OKI(O)

Item#: Plan Year: 6-80202.00 Parent#: 2022 Parent Year: 6-80202.00 Length

2022 10.65

FUND	РН	2024	2025	2026	2027	2028	2029	2030	Phase Total
SPP	Р	\$750,000	\$0	\$0	\$0	\$0	\$0	\$0	\$750,000
FY TOT	AL:	\$750,000	\$0	\$0	\$0	\$0	\$0	\$0	\$750,000

NO

KY-536 Boone US-42 **Boone**

From MP 8.140 To 10.930 From MP 2.200 To 10.060 On NHS Description:

PLANNING STUDY TO IMPROVE EXISTING ALLIGNMENTS AND NEW CONSTRUCTION BETWEEN KY 536 (HATHAWAY ROAD) AND

KY 14 (VERONA MUDLICK ROAD) (2022CCN)

Type of Work: PLANNING-OKI(O)

Item#: Plan Year: 6-80204.00 Parent#: 2022 Parent Year: 6-80204.00 Length

2022

Bridge ID:

FUND	РΗ	2024	2025	2026	2027	2028	2029	2030	Phase Total
SPP	Р	\$750,000	\$0	\$0	\$0	\$0	\$0	\$0	\$750,000
FY TOTAL:		\$750,000	\$0	\$0	\$0	\$0	\$0	\$0	\$750,000

Boone KY-18 From MP 9.250 To 10.450

On NHS Description:

IMPROVE SAFETY AND ADDRESS

NO

GEOMETRIC DEFICIENCIES ALONG KY 18 FROM CAROLINE WILLIAMS WAY TO KY 338;

INCLUDE MULTI-MODES. (2022CCN)

Type of Work: SAFETY(P)

Item#: Plan Year: 6-80206.00 Parent#:

2022 Parent Year:

6-80206.00

2022

Length 1.20

10.65

Bridge ID:

FUND	РН	2024	2025	2026	2027	2028	2029	2030	Phase Total
SPP	D	\$0	\$998,400	\$0	\$0	\$0	\$0	\$0	\$998,400
SPP	R	\$0	\$0	\$0	\$2,932,500	\$0	\$0	\$0	\$2,932,500
SPP	U	\$0	\$0	\$0	\$985,600	\$0	\$0	\$0	\$985,600
SPP	С	\$0	\$0	\$0	\$0	\$0	\$9,600,000	\$0	\$9,600,000
FY TOT	AL:	\$0	\$998,400	\$0	\$3,918,100	\$0	\$9,600,000	\$0	\$14,516,500

Boone CR-1001 From MP 0.000 To 4.108

On NHS Description:

IMPROVE SAFETY & MOBILITY, REDUCE CONGESTION AND ADDRESS GEOMETRIC DEFICIENCIES ALONG CAMP ERNST ROAD (CR 1001) FROM KY 237 (PLEASANT VALLEY

RD) TO KY 536 (HATHAWAY RD). (2022CCN)

(INCLUDES ITEM NO. 6-80208)

Type of Work: SAFETY(P)

Item#: Plan Year: 6-80207.00 Parent#: 2022 Parent Year: 6-80207.00 2022

Length 4.11

NO

Bridge ID:

FUND PH 2024 2025 2026 2027 2028 2029 SPP D \$0 \$2,110,000 \$0 \$0 \$0 \$0 **FY TOTAL:** \$0 \$2,110,000 \$0 \$0 \$0 \$0

Boone KY-237 From MP 10.250 To 10.450

On NHS Description:

IMPROVE ACCESS TO KY 237 FOR LITTON

2030

\$0

\$0

Phase Total

\$2,110,000

\$2,110,000

YES

LANE. (2022CCN)

Type of Work:

CONGESTION MITIGTN(O)

Item#: 6-80209.00 Parent#:

6-80209.00 Length Bridge ID:

Plan Year:

2022 Parent Year:

2022 0.20

FUND	РН	2024	2025	2026	2027	2028	2029	2030	Phase Total
SPP	R	\$0	\$6,300,000	\$0	\$0	\$0	\$0	\$0	\$6,300,000
SPP	U	\$0	\$320,000	\$0	\$0	\$0	\$0	\$0	\$320,000
SPP	С	\$0	\$0	\$0	\$5,160,000	\$0	\$0	\$0	\$5,160,000
FY TOT	AL:	\$0	\$6,620,000	\$0	\$5,160,000	\$0	\$0	\$0	\$11,780,000

YES

Boone KY-18

From MP 14.400 To 14.900

On NHS Description:

PAIRED GRADE-SEPARATED

INTERSECTIONS ALONG KY 18 AT KY 842

AND MALL ROAD. (2022CCN)

Type of Work: SAFETY-RR SEPARATN(P)

Plan Year:

Item#:

6-80210.00 Parent#: 2022 Parent Year: 6-80210.00

Length 2022 0.50

Bridge ID:

FUND	РΗ	2024	2025	2026	2027	2028	2029	2030	Phase Total
SPP	D	\$0	\$0	\$0	\$4,992,000	\$0	\$0	\$0	\$4,992,000
SPP	R	\$0	\$0	\$0	\$0	\$0	\$14,662,500	\$0	\$14,662,500
SPP	U	\$0	\$0	\$0	\$0	\$0	\$3,942,400	\$0	\$3,942,400
SPP	С	\$0	\$0	\$0	\$0	\$0	\$0	\$23,040,000	\$23,040,000
FY TOT	AL:	\$0	\$0	\$0	\$4,992,000	\$0	\$18,604,900	\$23,040,000	\$46,636,900

YES

KY-18 Boone

From MP 12.800 To 13.100

On NHS Description:

IMPROVE CAPACITY AT THE KY 18

(BURLINGTON PIKE) INTERSECTION WITH KY 1017 (AERO PARKWAY) TO SUPPORT EXISTING AND FUTURE TRAFFIC VOLUMES. CONSIDER GRADE SEPARATION DESIGN

OPTIONS. (2022CCN)

Type of Work:

CONGESTION MITIGTN(O)

Item#: Plan Year:

6-80211.00 Parent#: 2022 Parent Year: 6-80211.00

Length 2022 0.30

Bridge ID:

FUND	РΗ	2024	2025	2026	2027	2028	2029	2030	Phase Total
SPP	D	\$0	\$0	\$0	\$1,860,000	\$0	\$0	\$0	\$1,860,000
SPP	R	\$0	\$0	\$0	\$0	\$0	\$19,500,000	\$0	\$19,500,000
SPP	U	\$0	\$0	\$0	\$0	\$0	\$1,000,000	\$0	\$1,000,000
SPP	С	\$0	\$0	\$0	\$0	\$0	\$0	\$24,800,000	\$24,800,000
FY TOT	AL:	\$0	\$0	\$0	\$1,860,000	\$0	\$20,500,000	\$24,800,000	\$47,160,000

Boone KY-536 Boone

US-42

From MP 8.140 To 10.930 From MP 2.200 To 10.060 On NHS Description:

NO

CONDUCT PLANNING STUDY EVALUATING POTENTIAL IMPROVEMENT OPTIONS TO IMPROVE MOBILITY AND PROMOTE ECONOMIC GROWTH THROUGH CENTRAL BOONE COUNTY AS WELL AS IMPROVING SAFETY AND MODERNIZING EXISTING

ROADWAYS. (2022CCN)

Type of Work: PLANNING-OKI(O)

Item#: Plan Year:

6-80214.00 Parent#: 2022 Parent Year:

6-80214.00 2022

10.65

Length

Bridge ID:

FUND	РН	2024	2025	2026	2027	2028	2029	2030	Phase Total
SPP	Р	\$0	\$750,000	\$0	\$0	\$0	\$0	\$0	\$750,000
FY TOT	AL:	\$0	\$750,000	\$0	\$0	\$0	\$0	\$0	\$750,000

Boone I -75 From MP 176.500 To 177.200

YES

On NHS Description:

EXPAND NORTHBOUND AND SOUTHBOUND REST AREAS ON I-71/I-75 IN BOONE COUNTY TO ADD MORE TRUCK PARKING. (2022CCN)

Type of Work:

PLANNING-OKI(O)

Item#: Plan Year: 6-80257.00 Parent#: 2022 Parent Year: 6-80257.00 2022

Length 0.70

FUND	РН	2024	2025	2026	2027	2028	2029	2030	Phase Total
NH	R	\$0	\$370,000	\$0	\$0	\$0	\$0	\$0	\$370,000
NH	U	\$0	\$160,000	\$0	\$0	\$0	\$0	\$0	\$160,000
NH	С	\$0	\$0	\$6,720,000	\$0	\$0	\$0	\$0	\$6,720,000
FY TOT	AL:	\$0	\$530,000	\$6,720,000	\$0	\$0	\$0	\$0	\$7,250,000

\$15,000,000

KENTUCKY TRANSPORTATION CABINET SIX YEAR HIGHWAY PLAN FY - 2024 THRU FY - 2030

Bourbon US-460 US-460 Scott

From MP 0.000 To 1.394 From MP 11.221 To 17.658 On NHS Description: NO

IMPROVE US 460 FROM RUSSELL CAVE RD

TO I 75 (2ND PART OF 7-8705) (2020CCN)

(SEE 7-8705.10) (2022CCR) RECONSTRUCTION(O)

7-80104.00 Parent#: 7-80104.00 Length

2025

Plan Year: 2020 Parent Year:

\$0

\$0

2024

2020 7.83

\$15,000,000

\$15,000,000

2026

Bridge ID:

Type of Work:

2028 2029 2030 **Phase Total** \$0 \$0 \$0 \$0 \$15,000,000

\$0

KY-537 Bourbon

С

From MP 0.000 To 3.530

\$0

\$0

On NHS Description:

\$0

IMPROVE SAFETY OF CANE RIDGE ROAD

NO

2027

(KY 537) FROM THE INTERSECTION WITH 460 TO THE ENTRANCE PAST COLOR POINT

\$0

(2020CCN) (2022CCR)

Type of Work: SAFETY(P)

\$0

Item#: Plan Year:

Item#:

FUND PH

FY TOTAL:

STPF

7-80155.00 Parent#:

7-80155.00

Length

2020 Parent Year:

2020 3.53 Bridge ID:

FUND	РН	2024	2025	2026	2027	2028	2029	2030	Phase Total
SPP	D	\$0	\$1,800,000	\$0	\$0	\$0	\$0	\$0	\$1,800,000
FY TOT	AL:	\$0	\$1,800,000	\$0	\$0	\$0	\$0	\$0	\$1,800,000

NO

Bourbon

KY-1939

From MP 7.500 To 7.712

On NHS Description:

MODERNIZE ROADWAY, IMPROVE

CONGESTION, SAFETY AND PEDESTRIAN ACCESS FROM US 27 ALONG Y 1939 FOR . 212 MILES INCLUDING IMPROVEMENTS TO THE INTERSECTION OF MATLACK ST AND

THE BOURBON COUNTY SCHOOL BUS BARN (2022CCN) (INCLUDES ITEM NO. 7-916)

Type of Work: AIR QUALITY(P)

Item#: Plan Year:

7-80203.00 Parent#: 2022 Parent Year: 7-80203.00 Length 2022

0.21

Bridge ID:

FUND	РН	2024	2025	2026	2027	2028	2029	2030	Phase Total
SPP	R	\$325,000	\$0	\$0	\$0	\$0	\$0	\$0	\$325,000
SPP	U	\$0	\$400,000	\$0	\$0	\$0	\$0	\$0	\$400,000
SPP	С	\$0	\$0	\$2,380,000	\$0	\$0	\$0	\$0	\$2,380,000
FY TOT	AL:	\$325,000	\$400,000	\$2,380,000	\$0	\$0	\$0	\$0	\$3,105,000

Boyd

Greenup

On NHS Description:

FEDERAL 'STP' FUNDS DEDICATED TO HUNTINGTON-ASHLAND MPO FOR FY

2024-2030. (FUNDING SUBJECT TO FISCAL

CONSTRAINT PENDING MPO TIP)

(2020CCR) (2022CCR)

Type of Work: MATCHED FED FUNDS(O)

Item#: Plan Year: 9-208.06 Parent#:

2014 Parent Year:

9-208.06 Length

2014

FUND	РН	2024	2025	2026	2027	2028	2029	2030	Phase Total
SAH	С	\$1,800,000	\$1,800,000	\$1,800,000	\$1,800,000	\$1,800,000	\$1,800,000	\$1,800,000	\$12,600,000
FY TOT	AL:	\$1,800,000	\$1,800,000	\$1,800,000	\$1,800,000	\$1,800,000	\$1,800,000	\$1,800,000	\$12,600,000

YES

Boyd KY-67 Carter **KY-67** KY-67 Greenup

From MP 0.000 To 0.845 From MP 0.000 To 0.335 From MP 0.000 To 13.039 On NHS Description:

SAFETY, SPOT IMPROVEMENTS AND CONGESTION MITIGATION FOR INDUSTRIAL PARKWAY (KY 67) IN CARTER, BOYD, AND

GREENUP COUNTIES FOR BRAIDY INDUSTRIES ALUMINUM PLANT

DEVELOPMENT.

Type of Work: SAFETY(P)

Bridge ID:

9-397.00 Parent#: 9-397.00 Lenath

Plan Year:	2018 Parent Year:	2018	14 22

FUND	РН	2024	2025	2026	2027	2028	2029	2030	Phase Total
NH	R	\$0	\$0	\$2,500,000	\$0	\$0	\$0	\$0	\$2,500,000
NH	U	\$0	\$0	\$0	\$2,500,000	\$0	\$0	\$0	\$2,500,000
NH	С	\$0	\$0	\$0	\$0	\$0	\$10,000,000	\$0	\$10,000,000
FY TOT	AL:	\$0	\$0	\$2,500,000	\$2,500,000	\$0	\$10,000,000	\$0	\$15,000,000

Boyle KY-52

From MP 1.586 To 3.773

On NHS Description:

RECONSTRUCT KY 52 FROM KY 1805 (GOGGIN LN) TO KY 590 (2022CCN)

NO

RECONSTRUCTION(O)

Type of Work:

Bridge ID:

Item#: 7-80204.00 Parent#: 7-80204.00 Length 2022 2.19

Plan Year:

Item#:

Item#

2022 Parent Year:

FUND	РΗ	2024	2025	2026	2027	2028	2029	2030	Phase Total
STP2	R	\$0	\$3,000,000	\$0	\$0	\$0	\$0	\$0	\$3,000,000
STP2	U	\$0	\$3,850,000	\$0	\$0	\$0	\$0	\$0	\$3,850,000
STP2	С	\$0	\$0	\$0	\$0	\$7,600,000	\$0	\$0	\$7,600,000
FY TOT	AL:	\$0	\$6,850,000	\$0	\$0	\$7,600,000	\$0	\$0	\$14,450,000

NO

KY-34 **Boyle**

From MP 10.390 To 10.800

On NHS Description:

IMPROVE THE SAFETY AND MOBILITY OF KY 34 FROM ALUM SPRINGS CROSSPIKE (MP

10.391) TO APPROX. 1,000 FEET WEST OF CORPORATE DRIVE (MP 10.800) (2022CCN)

Type of Work: SAFETY(P)

7-80250.00 Parent#: 7-80250.00 Length Bridge ID:

Plan Year: 2022 Parent Year: 2022 0.41

FUND	РΗ	2024	2025	2026	2027	2028	2029	2030	Phase Total
SPP	R	\$450,000	\$0	\$0	\$0	\$0	\$0	\$0	\$450,000
SPP	U	\$800,000	\$0	\$0	\$0	\$0	\$0	\$0	\$800,000
SPP	С	\$0	\$2,250,000	\$0	\$0	\$0	\$0	\$0	\$2,250,000
FY TOT	AL:	\$1,250,000	\$2,250,000	\$0	\$0	\$0	\$0	\$0	\$3,500,000

NO

Bracken

KY-8

From MP 13.100 To 13.200

On NHS Description:

Bridge ID:

OPERATION OF AUGUSTA FERRY FOR FY 2025 THROUGH FY 2030.(12CCR)(14CCR)

(2020CCR)

Type of Work: FERRY OPERATION(P)

6-355.22 Parent#: 6-355.22 Item#: Length

Plan Year: 2014 Parent Year: 2014 0.10

2024 2025 2029 2030 FUND PH 2026 2027 2028 **Phase Total** SPP С \$0 \$283,920 \$283,920 \$283,920 \$283,920 \$283,920 \$283,920 \$1,703,520 **FY TOTAL:** \$0 \$283,920 \$283,920 \$283,920 \$283,920 \$283,920 \$283,920 \$1,703,520

NO

Bracken KY-8

From MP 9.666 To 12.717

On NHS Description:

RECONSTRUCT KY 8 FROM WRANGLING

RUN RD TO OLD KY 19. (2020CCN) (2022CCR)

RECONSTRUCTION(O) Type of Work:

Item#:

6-80103.00 Parent#:

6-80103.00 Length

3.05

Bridge ID:

Plan Year: 2020 Parent Year: 2020

FUND	РН	2024	2025	2026	2027	2028	2029	2030	Phase Total
SPP	D	\$0	\$4,056,000	\$0	\$0	\$0	\$0	\$0	\$4,056,000
SPP	R	\$0	\$0	\$0	\$4,862,000	\$0	\$0	\$0	\$4,862,000
SPP	U	\$0	\$0	\$0	\$2,925,000	\$0	\$0	\$0	\$2,925,000
SPP	С	\$0	\$0	\$0	\$0	\$0	\$31,633,000	\$0	\$31,633,000
FY TOT	AL:	\$0	\$4,056,000	\$0	\$7,787,000	\$0	\$31,633,000	\$0	\$43,476,000

Bracken

KY-9

From MP 13.400 To 13.700

On NHS Description:

IMPROVE SAFETY AND MOBILITY AT THE

INTERSECTION OF KY 9 (AA HIGHWAY) AND YES KY 1019 (LENNOXBURG FOSTER ROAD).

(2022CCN)

AIR QUALITY(P) Type of Work:

Bridge ID:

Item#: Plan Year:

6-80250.00 Parent#: 2022 Parent Year: 6-80250.00 Length

0.30

2022

FUND	РΗ	2024	2025	2026	2027	2028	2029	2030	Phase Total
SPP	D	\$0	\$140,000	\$0	\$0	\$0	\$0	\$0	\$140,000
SPP	R	\$0	\$0	\$20,000	\$0	\$0	\$0	\$0	\$20,000
SPP	U	\$0	\$0	\$0	\$120,000	\$0	\$0	\$0	\$120,000
SPP	С	\$0	\$0	\$0	\$0	\$750,000	\$0	\$0	\$750,000
FY TOT	AL:	\$0	\$140,000	\$20,000	\$120,000	\$750,000	\$0	\$0	\$1,030,000

Breathitt KY-205

From MP 7.804 To 9.954

On NHS Description:

IMPROVE KY-205 FROM NORTH OF KY-1812 TO SOUTH OF PEGGS FORK RD. (2020CCR)

NO

MINOR WIDENING Type of Work:

Item# Plan Year: 10-375.00 Parent#: 2018 Parent Year: 10-375.00 Length

2.15

2018

Bridge ID:

FUND	РН	2024	2025	2026	2027	2028	2029	2030	Phase Total
STPF	U	\$0	\$0	\$0	\$2,190,000	\$0	\$0	\$0	\$2,190,000
STPF	С	\$0	\$0	\$0	\$0	\$0	\$11,540,000	\$0	\$11,540,000
FY TOT	AL:	\$0	\$0	\$0	\$2,190,000	\$0	\$11,540,000	\$0	\$13,730,000

YES

Breathitt

KY-15

From MP 13.750 To 14.644

On NHS Description:

ROCKFALL MITIGATION ON KY 15 FROM 0.593 MILE NORTH OF BEAVERLY ROAD (MP

13.750) TO KY 1098/KY 1813 (MP 14.644).

(2018BOP)

Type of Work: LANDSLIDE REPAIR(P)

Item#: Plan Year: 10-5014.00 Parent#:

2022 Parent Year:

99-511.03 Length 2022

0.89

FUND	РН	2024	2025	2026	2027	2028	2029	2030	Phase Total
PROT	R	\$250,000	\$0	\$0	\$0	\$0	\$0	\$0	\$250,000
PROT	U	\$50,000	\$0	\$0	\$0	\$0	\$0	\$0	\$50,000
PROT	С	\$0	\$12,000,000	\$12,000,000	\$4,400,000	\$0	\$0	\$0	\$28,400,000
FY TOT	AL:	\$300,000	\$12,000,000	\$12,000,000	\$4,400,000	\$0	\$0	\$0	\$28,700,000

NO

From MP 0.000 To 0.001

On NHS Description:

REPLACE BRIDGE OVER PUNCHEON CREEK

ON MAX ROARK RD (2020CCN)

BRIDGE REPLACEMENT(P) Type of Work:

Item#:

Breathitt

10-80107.00 Parent#:

CR-1125

10-80107.00 Length

Bridge ID:

Plan Year: 2020 Parent Year: 2020 0.00

FUND	РΗ	2024	2025	2026	2027	2028	2029	2030	Phase Total
SPP	D	\$125,000	\$0	\$0	\$0	\$0	\$0	\$0	\$125,000
SPP	R	\$0	\$5,000	\$0	\$0	\$0	\$0	\$0	\$5,000
SPP	U	\$0	\$5,000	\$0	\$0	\$0	\$0	\$0	\$5,000
SPP	С	\$0	\$0	\$150,000	\$0	\$0	\$0	\$0	\$150,000
FY TOT	AL:	\$125,000	\$10,000	\$150,000	\$0	\$0	\$0	\$0	\$285,000

NO

Breckinridge **KY-86** From MP 17.569 To 18.800

On NHS Description:

REALIGN KY 86 FROM JESSIE PRIEST ROAD

TO EAST OF ROSETTA CORNERS. (2020CCR)

Type of Work: RECONSTRUCTION

Item#: 4-159.00 Parent#: 4-159.00 Length

Item#:

2020 Parent Year:

1.23

Bridge ID:

Plan Ye	ar:	2020 Pa i	rent Year:	2020 1.23					
FUND	РН	2024	2025	2026	2027	2028	2029	2030	Phase Total
SPP	R	\$0	\$2,100,000	\$0	\$0	\$0	\$0	\$0	\$2,100,000
SPP	U	\$0	\$0	\$1,620,000	\$0	\$0	\$0	\$0	\$1,620,000
SPP	С	\$0	\$0	\$0	\$5,600,000	\$0	\$0	\$0	\$5,600,000
FY TOT	AL:	\$0	\$2,100,000	\$1,620,000	\$5,600,000	\$0	\$0	\$0	\$9,320,000

NO

Breckinridge KY-79 Meade **KY-79**

From MP 15.812 To 16.692

From MP 0.000 To 4.411

On NHS Description:

ADDRESS SAFETY AND GEOMETRIC

DEFICIENCIES ON KY 79 FROM KY 477 TO KY 144 (12CCN)(14CCR)(18CCN)(2020 CCR)

(COMBINED W/ 4-8703) (2022CCR)

Type of Work: SAFETY(P)

4-8702.00 Parent#: 4-8702.00 Length Bridge ID:

Plan Year: 2012 Parent Year: 2012 5.29

FUND	РН	2024	2025	2026	2027	2028	2029	2030	Phase Total
SPP	R	\$0	\$4,200,000	\$0	\$0	\$0	\$0	\$0	\$4,200,000
SPP	U	\$0	\$0	\$2,430,000	\$0	\$0	\$0	\$0	\$2,430,000
SPP	С	\$0	\$0	\$0	\$0	\$8,700,000	\$0	\$0	\$8,700,000
FY TOT	AL:	\$0	\$4,200,000	\$2,430,000	\$0	\$8,700,000	\$0	\$0	\$15,330,000

NO

Bullitt KY-245 Nelson **KY-245** From MP 0.000 To 4.430

From MP 7.720 To 12.260

On NHS Description:

WIDEN KY-245 FROM FLAGET HOSPITAL (MP 7.722) THROUGH COUNTY LINE (MP12.261 NELSON/MP0.000 BULLITT) TO HAPPY

HOLLOW RD (MP 4.425). (2022CCN)

Type of Work: MINOR WIDENING(O)

Item#: 4-8307.20 Parent#: 4-8307.00 Length Bridge ID:

Plan Year: 2016 Parent Year: 2016 8.97

FUND	РΗ	2024	2025	2026	2027	2028	2029	2030	Phase Total
SPP	R	\$0	\$5,500,000	\$0	\$0	\$0	\$0	\$0	\$5,500,000
SPP	U	\$0	\$0	\$0	\$11,760,000	\$0	\$0	\$0	\$11,760,000
SPP	С	\$0	\$0	\$0	\$0	\$0	\$74,400,000	\$0	\$74,400,000
FY TOT	AL:	\$0	\$5,500,000	\$0	\$11,760,000	\$0	\$74,400,000	\$0	\$91,660,000

NO

Bullitt KY-44

From MP 25.270 To 26.286

On NHS Description:

RECONSTRUCT KY 44 FROM KY 1319 KINGS

CHURCH HIGHWAY TO SPENCER COUNTY

LINE (2020CCN)

RECONSTRUCTION(O) Type of Work:

Item#:

5-43.00 Parent#:

Length

Bridge ID:

Plan Year: 2020 Parent Year: 2020 1.02

FUND	РН	2024	2025	2026	2027	2028	2029	2030	Phase Total
SPP	D	\$1,200,000	\$0	\$0	\$0	\$0	\$0	\$0	\$1,200,000
SPP	R	\$0	\$0	\$1,000,000	\$0	\$0	\$0	\$0	\$1,000,000
SPP	U	\$0	\$0	\$850,000	\$0	\$0	\$0	\$0	\$850,000
SPP	С	\$0	\$0	\$0	\$0	\$5,350,000	\$0	\$0	\$5,350,000
FY TOT	AL:	\$1,200,000	\$0	\$1,850,000	\$0	\$5,350,000	\$0	\$0	\$8,400,000

Bullitt KY-44 From MP 13.100 To 15.100

On NHS Description:

RECONSTRUCT KY 44 FROM I 65 TO

CHIMNEY ROCK DRIVE (MILEPOINT 13.1 TO NO

MILEPOINT 15.1). (2022CCN)

AIR QUALITY(P) Type of Work:

Plan Year:

5-150.02 Parent#:

5-150.01 Length Bridge ID:

Item#: 2022 Parent Year: 2022 2.00

FUND	РΗ	2024	2025	2026	2027	2028	2029	2030	Phase Total
SPP	D	\$0	\$2,080,000	\$0	\$0	\$0	\$0	\$0	\$2,080,000
SPP	R	\$0	\$0	\$0	\$7,640,000	\$0	\$0	\$0	\$7,640,000
SPP	U	\$0	\$0	\$0	\$9,790,000	\$0	\$0	\$0	\$9,790,000
SPP	С	\$0	\$0	\$0	\$0	\$0	\$19,430,000	\$0	\$19,430,000
FY TOT	AL:	\$0	\$2,080,000	\$0	\$17,430,000	\$0	\$19,430,000	\$0	\$38,940,000

NO

Bullitt KY-44 From MP 22.800 To 23.250

On NHS Description:

SECTION 5 FROM US 31EX TO US 31E

BYPASS (2008BOPC) (2022CCN)

AIR QUALITY(P) Type of Work:

Item#: Plan Year: 5-150.50 Parent#: 2018 Parent Year: 5-150.01 Length 2018 0.45

Bridge ID:

FUND	РΗ	2024	2025	2026	2027	2028	2029	2030	Phase Total
SPP	R	\$1,630,000	\$0	\$0	\$0	\$0	\$0	\$0	\$1,630,000
SPP	U	\$0	\$580,000	\$0	\$0	\$0	\$0	\$0	\$580,000
SPP	С	\$0	\$0	\$1,883,000	\$0	\$0	\$0	\$0	\$1,883,000
FY TOT	AL:	\$1,630,000	\$580,000	\$1,883,000	\$0	\$0	\$0	\$0	\$4,093,000

NO

KY-44 Bullitt

From MP 23.140 To 25.440

On NHS Description:

MT. WASHINGTON-TAYLORSVILLE RD; RECONSTRUCT KY 44 FROM US31E BYPASS TO KY 1319 KINGS CHURCH HIGHWAY

(2020CCN) (2022CCR)

Type of Work: RECONSTRUCTION(O)

Item#: Plan Year: 5-347.50 Parent#: 1998 Parent Year: 5-347.50 Length 1998 2.30

FUND	РΗ	2024	2025	2026	2027	2028	2029	2030	Phase Total
SPP	R	\$0	\$0	\$0	\$4,500,000	\$0	\$0	\$0	\$4,500,000
SPP	U	\$0	\$0	\$0	\$1,700,000	\$0	\$0	\$0	\$1,700,000
SPP	С	\$0	\$0	\$0	\$0	\$0	\$13,200,000	\$0	\$13,200,000
FY TOT	AL:	\$0	\$0	\$0	\$6,200,000	\$0	\$13,200,000	\$0	\$19,400,000

NO

YES

Bullitt I -65 Bullitt KY-480

From MP 115.150 To 115.940 From MP 0.800 To 1.300

On NHS Description:

IMPROVE OPERATIONAL PERFORMANCE OF THE I-65/KY-480 INTERCHANGE INCLUDING

RAMP IMPROVEMENTS AND TURNING LANES. (12CCR)(14CCR)(2014BOP)(16CCR)

(2020CCR) (2022CCR)

Type of Work:

RECONSTRUCTION(O)

Item#: 5-391.30 Parent#: 5-391.20 Length

Plan Year:

2016 Parent Year:

2016 1.29 Bridge ID:

FUND	РН	2024	2025	2026	2027	2028	2029	2030	Phase Total
NH	С	\$13,246,778	\$0	\$0	\$0	\$0	\$0	\$0	\$13,246,778
FY TOT	AL:	\$13,246,778	\$0	\$0	\$0	\$0	\$0	\$0	\$13,246,778

Bullitt I -65 From MP 112.900 To 113.700

On NHS Description:

EXPAND TRUCK PARKING AT I-65 SB

YES

WELCOME CENTER.

Type of Work:

REST AREA REHAB(P)

Plan Year:

5-578.00 Parent#:

5-578.00

Bridge ID:

Item#: Length 2022 Parent Year: 2022 0.80

FUND	РН	2024	2025	2026	2027	2028	2029	2030	Phase Total
NH	С	\$1,080,000	\$0	\$0	\$0	\$0	\$0	\$0	\$1,080,000
FY TOT	AL:	\$1,080,000	\$0	\$0	\$0	\$0	\$0	\$0	\$1,080,000

Bullitt KY-245 From MP 4.425 To 6.415

On NHS Description:

WIDEN KY-245 FROM BERNHEIM FOREST TO

THE COMMUNITY COLLEGE. (08CCN)(10CCR)

(14CCR)(16CCR) (2020CCR)

RECONSTRUCTION Type of Work:

Item#:

5-8509.00 Parent#:

5-8509.00

Length Bridge ID:

NO

Plan Year: 2008 Parent Year: 2008 1.99

FUND	РН	2024	2025	2026	2027	2028	2029	2030	Phase Total
SPP	С	\$0	\$13,140,000	\$0	\$0	\$0	\$0	\$0	\$13,140,000
FY TOT	AL:	\$0	\$13,140,000	\$0	\$0	\$0	\$0	\$0	\$13,140,000

NO

Bullitt

KY-61

From MP 0.000 To 3.700

On NHS Description:

ACCESS, SAFETY AND ECONOMIC

DEVELOPMENT IMPROVEMENT STUDY ALONG KY 61 IN LEBANON JUNCTION FROM LEBANON JUNCTION MIDDLE SCHOOL TO NELSON COUNTY LINE 9 (MP 0.0 TO 3.7)

(2020CCN)

Type of Work: **PLANNING**

Length Bridge ID:

Item#: Plan Year: 5-80100.00 Parent#: 2020 Parent Year: 5-80100.00 2020 3.70

FUND	РН	2024	2025	2026	2027	2028	2029	2030	Phase Total
SPP	Р	\$250,000	\$0	\$0	\$0	\$0	\$0	\$0	\$250,000
FY TOT	AL:	\$250,000	\$0	\$0	\$0	\$0	\$0	\$0	\$250,000

NO

Bullitt KY-1450 From MP 1.902 To 2.550

On NHS Description:

IMPROVE SAFETY AND REDUCE

CONGESTION ON KY 1450 (BLUE LICK RD.)

BETWEEN THE INTERSECTIONS WITH KY 1526 (JOHN HARPER HIGHWAY) AND CR 1512A (JEFFIE LANE) (2020CCN) (2022CCR)

Type of Work: SAFETY

Item#: 5-80101.00 Parent#: 5-80101.00 Plan Year:

2020 Parent Year:

Length 2020 0.65

Bridge ID:

FUND	РН	2024	2025	2026	2027	2028	2029	2030	Phase Total
SPP	D	\$1,130,000	\$0	\$0	\$0	\$0	\$0	\$0	\$1,130,000
SPP	R	\$0	\$0	\$1,240,000	\$0	\$0	\$0	\$0	\$1,240,000
SPP	U	\$0	\$0	\$2,490,000	\$0	\$0	\$0	\$0	\$2,490,000
SPP	С	\$0	\$0	\$0	\$0	\$4,660,000	\$0	\$0	\$4,660,000
FY TOT	AL:	\$1,130,000	\$0	\$3,730,000	\$0	\$4,660,000	\$0	\$0	\$9,520,000

Bullitt KY-44 From MP 18.527 To 20.997

On NHS Description:

RECONSTRUCT KY 44 FROM BOGARD LANE

NO

TO ARMSTRONG LANE (2020CCN) (2022CCR)

5-80103.00 Parent#: 5-80103.00 Length

Plan Year:

Item#:

2020 Parent Year:

2020

2.47

Type of Work:

Bridge ID:

FUND	РН	2024	2025	2026	2027	2028	2029	2030	Phase Total
SPP	D	\$0	\$2,300,000	\$0	\$0	\$0	\$0	\$0	\$2,300,000
SPP	R	\$0	\$0	\$0	\$4,700,000	\$0	\$0	\$0	\$4,700,000
SPP	U	\$0	\$0	\$0	\$6,600,000	\$0	\$0	\$0	\$6,600,000
SPP	С	\$0	\$0	\$0	\$0	\$0	\$14,600,000	\$0	\$14,600,000
FY TOT	AL:	\$0	\$2,300,000	\$0	\$11,300,000	\$0	\$14,600,000	\$0	\$28,200,000

NO

Butler KY-269 From MP 1.544 To 1.644

On NHS Description:

OPERATION OF REED'S FERRY AT LOGANSPORT FOR FY 2025 THROUGH FY

RECONSTRUCTION(O)

2030.(12CCR) (2020CCR) FERRY OPERATION(P)

Type of Work:

iteiii n .	3
Plan Year:	

3-125.15 Parent#:

2014 Parent Year:

3-125.15

2014 0.10

Length

Bridge ID:

FUND	РН	2024	2025	2026	2027	2028	2029	2030	Phase Total
SPP	С	\$0	\$165,633	\$165,633	\$165,633	\$165,633	\$165,633	\$165,333	\$993,498
FY TOT	ΓAL:	\$0	\$165,633	\$165,633	\$165,633	\$165,633	\$165,633	\$165,333	\$993,498

NO

Butler KY-369 Ohio KY-369 From MP 0.526 To 0.626 From MP 0.000 To 0.067

On NHS Description:

OPERATION OF THE ROCHESTER FERRY BY THE BUTLER AND OHIO COUNTY FERRY

AUTHORITY FOR FY 2025-2030.(12CCR)

(2020CCR)

Type of Work: FERRY OPERATION(P)

Bridge ID:

Item#: 3-8504.10 Parent#: 3-8504.10 Length

2014 Parent Year:

\$0

\$0

2014 0.17

0007	0000	0000	0000	·
2027	2028	2029	2030	Phase Total
\$165,633	\$165,633	\$165,633	\$165,633	\$993,798
\$165,633	\$165,633	\$165,633	\$165,633	\$993,798

Plan Year:

SPP

FUND PH

FY TOTAL:

С

2024

2025

\$165,633

\$165,633

\$165,633

\$165,633

2026 2027

NO

Caldwell US-641 US-641 Lyon

From MP 0.000 To 4.720 From MP 4.548 To 5.715 On NHS Description:

RELOCATE US-641 FROM SOUTH OF THE

LYON/CALDWELL COUNTY LINE TO

FREDONIA, 4.5 MILES. (2020CCN) (2022CCR)

Type of Work: **NEW ROUTE**

Item#: Plan Year: 1-187.60 Parent#: 2016 Parent Year: 1-187.60 Length 2016 5.89

Bridge ID:

FUND	РН	2024	2025	2026	2027	2028	2029	2030	Phase Total
STPF	R	\$3,500,000	\$0	\$0	\$0	\$0	\$0	\$0	\$3,500,000
STPF	U	\$0	\$2,080,000	\$0	\$0	\$0	\$0	\$0	\$2,080,000
SPP	С	\$0	\$0	\$23,920,000	\$0	\$0	\$0	\$0	\$23,920,000
FY TOT	AL:	\$3,500,000	\$2,080,000	\$23,920,000	\$0	\$0	\$0	\$0	\$29,500,000

Caldwell

On NHS Description:

NEW CONNECTOR FROM HOPKINSVILLE ROAD (KY-91) TO WILSON WAREHOUSE ROAD (KY-293) NORTHEAST OF PRINCETON. (06CCR)(10CCR)(12CCR)(14CCR)(16CCR)

(18CCN) (2020CCR)

NEW ROUTE(O) Type of Work:

Bridge ID:

Item#: 2-153.00 Parent#: 2-153.00 Length 2002 0.00

Plan Year:

2002 Parent Year:

FUND	РН	2024	2025	2026	2027	2028	2029	2030	Phase Total
SPP	R	\$0	\$1,910,000	\$0	\$0	\$0	\$0	\$0	\$1,910,000
SPP	U	\$0	\$1,450,000	\$0	\$0	\$0	\$0	\$0	\$1,450,000
SPP	С	\$0	\$0	\$0	\$11,980,000	\$0	\$0	\$0	\$11,980,000
FY TOT	AL:	\$0	\$3,360,000	\$0	\$11,980,000	\$0	\$0	\$0	\$15,340,000

Calloway Calloway Calloway

US-641-X KY-94 KY-2594

From MP 0.400 To 1.700 From MP 10.450 To 10.900 From MP 0.000 To 0.150

On NHS Description:

NO

CITY OF MURRAY BUSINESS LOOP FROM GLENDALE TO INDUSTRIAL ROAD. (SEE 1-120 FOR D, R, U FUNDING) (08CCN)(10CCR)

(LET BY CITY) (2022CCN)

Type of Work: AIR QUALITY(P)

Bridge ID:

Item#: Plan Year:

Calloway

1-8502.00 Parent#:

2008 Parent Year:

1-8502.00

Length

2008 1.90

FUND PH 2024 2025 2026 2027 2028 2029 2030 **Phase Total** \$7,500,000 SPP С \$0 \$0 \$7,500,000 \$0 \$0 \$0 \$0 \$0 **FY TOTAL:** \$0 \$0 \$7,500,000 \$0 \$0 \$0 \$7,500,000

Calloway Calloway

CS-1047 KY-748

From MP 1.079 To 1.179 From MP 0.000 To 0.307

NO

On NHS Description:

IMPROVE N 16TH STREET FROM KY 1327 (5

POINTS) TO KY 121 (2020CCN)

Type of Work: SAFETY

Item#: Plan Year: 1-8952.00 Parent#:

1-8952.00 Length Bridge ID:

0.41 2016 Parent Year: 2016

FUND	РΗ	2024	2025	2026	2027	2028	2029	2030	Phase Total
SPP	R	\$0	\$4,650,000	\$0	\$0	\$0	\$0	\$0	\$4,650,000
SPP	U	\$0	\$0	\$2,260,000	\$0	\$0	\$0	\$0	\$2,260,000
SPP	С	\$0	\$0	\$0	\$0	\$5,400,000	\$0	\$0	\$5,400,000
FY TOT	AL:	\$0	\$4,650,000	\$2,260,000	\$0	\$5,400,000	\$0	\$0	\$12,310,000

On NHS Description:

PLANNING STUDY FOR SCENIC BYWAY ALONG KENTUCKY LAKE (2020CCN)

Type of Work: **PLANNING**

Item#:

Calloway

1-80100.00 Parent#:

1-80100.00 Length Bridge ID:

0.00

Plan te	ar:	2020 Pa	rent rear:	2020).00
FUND	РΗ	2024	2025	2026	2027

FU	JND	РΗ	2024	2025	2026	2027	2028	2029	2030	Phase Total
S	SPP	Р	\$250,000	\$0	\$0	\$0	\$0	\$0	\$0	\$250,000
FY	TOT	AL:	\$250,000	\$0	\$0	\$0	\$0	\$0	\$0	\$250,000

NO

CS-1047 Calloway

From MP 0.000 To 1.079

On NHS Description:

ADDRESS CONGESTION, GEOMETRIC

DEFICIENCIES. AND ACCESS ISSUES FROM KY121 TO UTTERBACK ROAD IN MURRAY.

(2022CCN)

Type of Work: CONGESTION MITIGTN(O)

Item#: Plan Year: 1-80200 00 Parent#

1_80200 00

Lanath

Bridge ID:

1-00200.00	raieiii a .	1-00200.00	Lengin	
2022	Parent Year:	2022	1.08	

FUND	РΗ	2024	2025	2026	2027	2028	2029	2030	Phase Total
SPP	R	\$0	\$3,150,000	\$0	\$0	\$0	\$0	\$0	\$3,150,000
SPP	U	\$0	\$0	\$3,240,000	\$0	\$0	\$0	\$0	\$3,240,000
SPP	С	\$0	\$0	\$0	\$3,780,000	\$0	\$0	\$0	\$3,780,000
FY TOT	AL:	\$0	\$3,150,000	\$3,240,000	\$3,780,000	\$0	\$0	\$0	\$10,170,000

YES

Campbell I -471 From MP 0.573 To 1.300

On NHS Description:

ADD LANE ON RAMP FROM EASTBOUND

I-275 TO NORTHBOUND I-471.

Type of Work: MINOR WIDENING

Item#: 6-23.00 Parent#: 6-23.00

Plan Year: 2022 Parent Year:

2022

Length 0.73

Bridge ID:

FUND	РН	2024	2025	2026	2027	2028	2029	2030	Phase Total
NH	Р	\$0	\$540,000	\$0	\$0	\$0	\$0	\$0	\$540,000
NH	D	\$0	\$0	\$0	\$2,320,000	\$0	\$0	\$0	\$2,320,000
NH	С	\$0	\$0	\$0	\$0	\$0	\$12,400,000	\$0	\$12,400,000
FY TOT	AL:	\$0	\$540,000	\$0	\$2,320,000	\$0	\$12,400,000	\$0	\$15,260,000

YES

Campbell

From MP 0.000 To 5.016

On NHS Description:

Bridge ID:

REDUCE CONGESTION ALONG THE I-471 CORRIDOR FROM US-27 TO OHIO STATE

LINE.

Type of Work: MAJOR WIDENING(O)

Item#: Plan Year: 6-81.00 Parent#: 2018 Parent Year: 6-81.00

2018 5.02

Length

FUND	РН	2024	2025	2026	2027	2028	2029	2030	Phase Total
NH	Р	\$0	\$1,000,000	\$0	\$0	\$0	\$0	\$0	\$1,000,000
FY TOT	AL:	\$0	\$1,000,000	\$0	\$0	\$0	\$0	\$0	\$1,000,000

Campbell On NHS Description: EXTEND PROPOSED POND CREEK ROAD

FROM US-27 TO AA HIGHWAY VIA PORTION OF KY 10/KY 1997 CORRIDOR (NEW KY-536)

(04CCN)(12CCR)(14CCR) (2020CCN)

(2022CCR)

Type of Work: NEW ROUTE(O)

6-352.00 Parent#: 6-352.00 Length Bridge ID:

 Item#:
 6-352.00
 Parent#:
 6-352.00
 Length

 Plan Year:
 1996
 Parent Year:
 1996
 0.00

FUND	РΗ	2024	2025	2026	2027	2028	2029	2030	Phase Total
SPP	R	\$0	\$18,700,000	\$0	\$0	\$0	\$0	\$0	\$18,700,000
SPP	U	\$0	\$0	\$11,200,000	\$0	\$0	\$0	\$0	\$11,200,000
SPP	С	\$0	\$0	\$0	\$0	\$0	\$60,900,000	\$0	\$60,900,000
FY TOT	AL:	\$0	\$18,700,000	\$11,200,000	\$0	\$0	\$60,900,000	\$0	\$90,800,000

Campbell I -471 From MP 4.722 To 4.822 On NHS Description: CONSTRUCT NEW I-471 SOUTHBOUND OFF-RAMP AT KY-8 (SEE ALSO 6-183.00). (02CCN)

(06CCN) (2020CCN)

Type of Work: NEW ROUTE(O)

Item#: 6-8104.00 Parent#: 6-8104.00 Length Bridge ID:

Plan Year: 2002 **Parent Year:** 2002 0.70

FUND	РН	2024	2025	2026	2027	2028	2029	2030	Phase Total
SPP	D	\$0	\$3,500,000	\$0	\$0	\$0	\$0	\$0	\$3,500,000
SPP	R	\$0	\$0	\$0	\$5,000,000	\$0	\$0	\$0	\$5,000,000
SPP	U	\$0	\$0	\$0	\$1,000,000	\$0	\$0	\$0	\$1,000,000
SPP	С	\$0	\$0	\$0	\$0	\$0	\$30,000,000	\$0	\$30,000,000
FY TOT	AL:	\$0	\$3,500,000	\$0	\$6,000,000	\$0	\$30,000,000	\$0	\$39,500,000

Campbell On NHS Description: TRANSPORTATION IMPROVEMENTS TO AA I

275; CONSTRUCT A NEW CONNECTOR RD FROM THE KY 9 TO THE END OF NEW CONSTRUCTION JUST SOUTH OF JOHN'S

HILL RD. (2020CCN) (2022CCR)

Type of Work: RECONSTRUCTION(O)

Item#: 6-8105.07 Parent#: 6-8105.07 Length Bridge ID:

Plan Year: 2020 Parent Year: 2020 0.00

FUND	РН	2024	2025	2026	2027	2028	2029	2030	Phase Total
SPP	U	\$0	\$1,760,000	\$0	\$0	\$0	\$0	\$0	\$1,760,000
SPP	С	\$0	\$0	\$12,410,000	\$0	\$0	\$0	\$0	\$12,410,000
FY TOT	AL:	\$0	\$1,760,000	\$12,410,000	\$0	\$0	\$0	\$0	\$14,170,000

Campbell KY-709 From MP 0.400 To 0.460 On NHS Description: ADD RIGHT TURN LANES FROM AA

NO HIGHWAY ONTO KY 709, AND FROM KY 709

ONTO AA HIGHWAY (2022CCN)

Type of Work: CONGESTION MITIGTN(O)

Item#: 6-80220.00 Parent#: 6-80220.00 Length Bridge ID:

Plan Year: 2022 **Parent Year:** 2022 0.06

FUND	РН	2024	2025	2026	2027	2028	2029	2030	Phase Total
SPP	U	\$110,000	\$0	\$0	\$0	\$0	\$0	\$0	\$110,000
SPP	С	\$0	\$890,000	\$0	\$0	\$0	\$0	\$0	\$890,000
FY TOT	AL:	\$110,000	\$890,000	\$0	\$0	\$0	\$0	\$0	\$1,000,000

NO

Carlisle US-51 Carlisle US-62

From MP 7.800 To 7.980 From MP 0.000 To 0.035 On NHS Description:

CORRECT GEOMETRIC DEFICIENCIES AT INTERSECTION OF US-51/US-62/FRONT ST/

ELM ST IN BARDWELL TO ADDRESS FLOW, SAFETY, AND ACCESS ISSUES.(12CCR)

(18CCN)

Type of Work: SAFETY(P)

Item#: Plan Year:

1-333.00 Parent#: 2012 Parent Year: 1-333.00 Length 2012 0.22

Bridge ID:

FUND	РН	2024	2025	2026	2027	2028	2029	2030	Phase Total
SPP	С	\$340,000	\$0	\$0	\$0	\$0	\$0	\$0	\$340,000
FY TOT	AL:	\$340,000	\$0	\$0	\$0	\$0	\$0	\$0	\$340,000

NO

KY-36 Carroll

From MP 5.150 To 5.450

On NHS Description:

IMPROVE SAFETY AND MOBILITY AND ADDRESS GEOMETRIC DEFICIENCIES AT

THE INTERSECTION OF KY 36 & KY 1492

(LOCUST ROAD). (2022CCN)

Type of Work: SAFETY(P)

Item#: Plan Year: 6-80219.00 Parent#:

2022 Parent Year:

6-80219.00 Length 2022

0.30

Bridge ID:

FUND	РН	2024	2025	2026	2027	2028	2029	2030	Phase Total
SPP	D	\$658,000	\$0	\$0	\$0	\$0	\$0	\$0	\$658,000
SPP	R	\$0	\$422,000	\$0	\$0	\$0	\$0	\$0	\$422,000
SPP	U	\$0	\$263,000	\$0	\$0	\$0	\$0	\$0	\$263,000
SPP	С	\$0	\$0	\$3,948,000	\$0	\$0	\$0	\$0	\$3,948,000
FY TOT	ΔΙ.	\$658,000	\$685,000	\$3.948.000	\$0	\$0	\$0	\$0	\$5.291.000

Carter

From MP 9.830 To 10.240

On NHS Description:

IMPROVE SAFETY AT THE EAST CARTER

HIGH SCHOOL. (06CCN)(08CCR)(12CCR)

(2020CCR)

Type of Work: SAFETY

Item#: Plan Year: 9-8311.00 Parent#: 2006 Parent Year: 9-8311.00 Length 2006 0.41

Bridge ID:

FUND	РΗ	2024	2025	2026	2027	2028	2029	2030	Phase Total
STP1	С	\$3,120,000	\$0	\$0	\$0	\$0	\$0	\$0	\$3,120,000
FY TOT	AL:	\$3,120,000	\$0	\$0	\$0	\$0	\$0	\$0	\$3,120,000

NO

NO

US-60 Carter US-60 Rowan

From MP 0.000 To 0.400 From MP 16.000 To 17.112 On NHS Description:

RECONSTRUCT US-60 FROM WEST OF GLENWOOD HOLLOW ROAD TO EAST OF KY-3296. THE PROJECT SHALL INCLUDE 12'

LANES, WIDE PAVED SHOULDERS,

UNOBSTRUCTED CLEAR ZONES, FLATTER VERTICAL GRADES, AND GENTLY HORIZONTAL CURVES. (08CCN)(12CCR)

(14CCR)(18CCN) (2020CCR)

Type of Work: SAFETY(P)

Plan Year:

Item#:

9-8401.00 Parent#: 2008 Parent Year: 9-8401.00 Length 2008 1.51

Bridge ID:

FUND PH 2024 2025 2026 2027 2028 2029 2030 **Phase Total** SPP R \$0 \$2,630,000 \$0 \$0 \$0 \$2,630,000 \$0 \$0 SPP U \$0 \$0 \$3,780,000 \$0 \$0 \$0 \$0 \$3,780,000 SPP С \$0 \$0 \$0 \$0 \$20,160,000 \$0 \$0 \$20,160,000 FY TOTAL: \$0 \$2,630,000 \$3,780,000 \$0 \$20,160,000 \$0 \$0 \$26,570,000

9-9021.00

US-60 From MP 17.800 To 18.400 Carter On NHS Description: CONSTRUCT TURN LANES AND SAFETY FEATURES AT PROPOSED NEW HIGH NO

Length

SCHOOL AND CAREER TECHNOLOGY

CENTER.

Type of Work: SAFETY

Bridge ID:

9-9021.00 Parent#:

Item#:

Plan Year: 2024 Parent Year: 2024 0.60

FUND	РΗ	2024	2025	2026	2027	2028	2029	2030	Phase Total
SPP	D	\$0	\$500,000	\$0	\$0	\$0	\$0	\$0	\$500,000
SPP	R	\$0	\$150,000	\$0	\$0	\$0	\$0	\$0	\$150,000
SPP	U	\$0	\$350,000	\$0	\$0	\$0	\$0	\$0	\$350,000
SPP	С	\$0	\$0	\$1,500,000	\$0	\$0	\$0	\$0	\$1,500,000
FY TOT	AL:	\$0	\$1,000,000	\$1,500,000	\$0	\$0	\$0	\$0	\$2,500,000

US-60 Carter From MP 12.400 To 13.500 On NHS Description: IMPROVE US-60 GEOMETRY BEGINNING TERMINI AT NEW CONSTRUCTION AT OLIVE

NO HILL MP 12.4 EXTENDING 1.1 MILES TO I-64

EXIT 161.(18CCN) (2022CCR)

Type of Work: RECONSTRUCTION

Item#: 9-80050.00 Parent#: 9-80050.00 Length Bridge ID:

Plan Year: 2018 Parent Year: 2018 1.10

FUND	РΗ	2024	2025	2026	2027	2028	2029	2030	Phase Total
STP2	R	\$0	\$0	\$2,200,000	\$0	\$0	\$0	\$0	\$2,200,000
SPP	U	\$0	\$0	\$2,700,000	\$0	\$0	\$0	\$0	\$2,700,000
SPP	С	\$0	\$0	\$0	\$0	\$10,440,000	\$0	\$0	\$10,440,000
FY TOT	AL:	\$0	\$0	\$4,900,000	\$0	\$10,440,000	\$0	\$0	\$15,340,000

KY-1025 From MP 0.000 To 0.300 On NHS Description: GEOMETRIC IMPROVEMENTS ON KY 1025 Carter FROM US 60 (MP 0.0), EAST OF OLIVE HILL NO

EXTENDING NORTH 0.30 MILES PROVIDING ACCESS TO WEST CARTER MIDDLE AND HIGH SCHOOLS AND FACILITIES. PROJECT

WILL INCLUDE BIKE/PED FACILITIES.

(2022CCN)

Type of Work: CONGESTION MITIGTN(O)

Bridge ID:

Length Item#: 9-80200.00 Parent#: 9-80200.00

Plan Year: 2022 Parent Year: 2022 0.30

FUND	РΗ	2024	2025	2026	2027	2028	2029	2030	Phase Total
STP2	R	\$0	\$0	\$830,000	\$0	\$0	\$0	\$0	\$830,000
SPP	U	\$0	\$0	\$840,000	\$0	\$0	\$0	\$0	\$840,000
SPP	С	\$0	\$0	\$0	\$2,470,000	\$0	\$0	\$0	\$2,470,000
FY TOT	AL:	\$0	\$0	\$1,670,000	\$2,470,000	\$0	\$0	\$0	\$4,140,000

KY-3297 From MP 0.250 To 0.900 On NHS Description: Carter IMPROVE SAFETY AND OPERATIONAL EFFICIENCY OF KY 3297 NEAR EAST NO

CARTER MIDDLE SCHOOL AND THE NEW

SPORTS COMPLEX. (2022CCN)

Type of Work: SAFETY(P)

Bridge ID: Item#: 9-80201.00 Parent#: 9-80201.00 Length

Plan Year: 2022 Parent Year: 2022 0.65

FUND	PH	2024	2025	2026	2027	2028	2029	2030	Phase Total
SPP	R	\$0	\$270,000	\$0	\$0	\$0	\$0	\$0	\$270,000
SPP	U	\$0	\$210,000	\$0	\$0	\$0	\$0	\$0	\$210,000
SPP	С	\$0	\$0	\$710,000	\$0	\$0	\$0	\$0	\$710,000
FY TOT	AL:	\$0	\$480,000	\$710,000	\$0	\$0	\$0	\$0	\$1,190,000

NO

Carter Carter

Carter

Item#:

US-60 KY-1

From MP 23.800 To 24.700 From MP 10.600 To 11.000 On NHS Description:

CONSTRUCT A TWO LANE ROADWAY FROM KY 3297 TO THE INTERSECTION OF US 60 AND KY 1 TO MITIGATE CONGESTION ALONG CAROL MALONE BOULEVARD. (PHASE III OF PROPOSED BYPASS

PROJECT.) (2022CCN)

Type of Work: NEW ROUTE(O)

Bridge ID:

9-80202.00 Parent#: 9-80202.00 Length

2022 Parent Year: Plan Year: 2022 1.30

FUND	РΗ	2024	2025	2026	2027	2028	2029	2030	Phase Total
SPP	R	\$0	\$1,501,000	\$0	\$0	\$0	\$0	\$0	\$1,501,000
SPP	U	\$0	\$748,800	\$0	\$0	\$0	\$0	\$0	\$748,800
SPP	С	\$0	\$0	\$6,899,200	\$0	\$0	\$0	\$0	\$6,899,200
FY TOT	AL:	\$0	\$2,249,800	\$6,899,200	\$0	\$0	\$0	\$0	\$9,149,000

YES

Casey **US-127** Casey

From MP 1.900 To 4.200

On NHS Description:

Bridge ID:

IMPROVE SAFETY AND GEOMETRIC

DEFICIENCIES ALONG US 127 AT DUNNVILLE

(2022CCN)

Type of Work: SAFETY(P)

Item#: 8-164.00 Parent#: 8-164.00 Length

Plan Year: 1998 Parent Year: 1998 2.30

FUND	РН	2024	2025	2026	2027	2028	2029	2030	Phase Total
SPP	R	\$0	\$1,980,000	\$0	\$0	\$0	\$0	\$0	\$1,980,000
SPP	U	\$0	\$0	\$1,070,000	\$0	\$0	\$0	\$0	\$1,070,000
SPP	С	\$0	\$0	\$0	\$11,200,000	\$0	\$0	\$0	\$11,200,000
FY TOT	AL:	\$0	\$1,980,000	\$1,070,000	\$11,200,000	\$0	\$0	\$0	\$14,250,000

NO

KY-70 Casey

From MP 16.800 To 19.000

On NHS Description:

NEW ALIGNMENT ON KY-70 FROM MP 16.8

TO 19 (12CCN) (2022CCN)

REALIGNMENT Type of Work:

\$18,180,000

8-8701.00 Parent#: Item#: 8-8701.00 Length 2012 2.20

2025

\$2,310,000

\$2,310,000

Plan Year:

R

U

С

FUND PH

SPP

SPP

SPP

FY TOTAL:

2012 Parent Year:

\$0

\$0

\$0

\$0

2024

Bridge ID:

\$0

2029 2030 2026 2027 2028 **Phase Total** \$0 \$0 \$0 \$0 \$0 \$2,310,000 \$0 \$0 \$0 \$0 \$1,430,000 \$1,430,000 \$0 \$18,180,000 \$0 \$0 \$18,180,000

KY-70 Casey

From MP 10.400 To 11.900

\$0

\$0

On NHS Description:

RECONSTRUCT BELL HILL FROM MP 10.4 TO MP 11.9.(12CCN)(16CCR)(18CCN) (2020CCR)

\$0

\$21,920,000

\$0

RECONSTRUCTION(O) Type of Work:

Item#: 8-8703.00 Parent#:

8-8703.00 Length Bridge ID:

Plan Year: 2012 Parent Year: 2012 1.50

FUND	РН	2024	2025	2026	2027	2028	2029	2030	Phase Total
SPP	R	\$0	\$3,600,000	\$0	\$0	\$0	\$0	\$0	\$3,600,000
SPP	U	\$0	\$0	\$1,130,000	\$0	\$0	\$0	\$0	\$1,130,000
FY TOT	AL:	\$0	\$3,600,000	\$1,130,000	\$0	\$0	\$0	\$0	\$4,730,000

\$1,430,000

NO

From MP 1.800 To 2.800

On NHS Description: NO

RECONSTRUCT BRUSH CREEK HILL FROM MP 1.8 TO MP 2.8.(12CCN)(16CCR)(18CCN)

(2020CCR) (2022CCR)

Type of Work: RECONSTRUCTION

Item#: 8-8704.00 Parent#: 8-8704.00 Length

KY-49

Casey

Plan Year: 2012 Parent Year: 2012 1.00

FUND	РН	2024	2025	2026	2027	2028	2029	2030	Phase Total
SPP	R	\$0	\$630,000	\$0	\$0	\$0	\$0	\$0	\$630,000
SPP	U	\$0	\$0	\$540,000	\$0	\$0	\$0	\$0	\$540,000
FY TOT	AL:	\$0	\$630,000	\$540,000	\$0	\$0	\$0	\$0	\$1,170,000

Bridge ID:

KY-501 From MP 11.000 To 11.180 On NHS Description: REALIGN KY 501 TO INTERSECT KY 70 EAST Casey

OF EXISTING LOCATION AND CORRECT NO VERTICAL ALIGNMENT OF KY 70 NEAR

EXISTING INTERSECTION.(12CCN)

(2020CCN)

Type of Work: RECONSTRUCTION

Item#: 8-8705.00 Parent#: 8-8705.00 Length Bridge ID:

Plan Year: 2012 Parent Year: 2012 0.18

FUND	РН	2024	2025	2026	2027	2028	2029	2030	Phase Total
SPP	С	\$0	\$0	\$0	\$1,010,000	\$0	\$0	\$0	\$1,010,000
FY TOT	AL:	\$0	\$0	\$0	\$1,010,000	\$0	\$0	\$0	\$1,010,000

US-127 From MP 15.500 To 23.715 On NHS Description: ADD LANES (TWO PLUS ONE) TO US 127 Casey

YES

FROM LIBERTY TO THE LINCOLN CO LINE

(2020CCN)

Type of Work: MAJOR WIDENING(O)

Item#: 8-80150.00 Parent#: 8-80150.00 Bridge ID: Length

Plan Year: 2020 Parent Year: 2020 8.22

FUND	РΗ	2024	2025	2026	2027	2028	2029	2030	Phase Total
NH	R	\$0	\$0	\$7,940,000	\$0	\$0	\$0	\$0	\$7,940,000
NH	U	\$0	\$0	\$0	\$10,210,000	\$0	\$0	\$0	\$10,210,000
NH	С	\$0	\$0	\$0	\$0	\$0	\$0	\$10,000,000	\$10,000,000
FY TOT	AL:	\$0	\$0	\$7,940,000	\$10,210,000	\$0	\$0	\$10,000,000	\$28,150,000

Christian 1-24 From MP 88.100 To 89.400 RECONSTRUCT THE I-24/KY 115 On NHS Description:

YES

INTERCHANGE (EXIT 89) NEAR OAK GROVE

(2022BOP).

DESIGN ENGINEERING(O) Type of Work:

Bridge ID: Item#: 2-10.00 Parent#: 99-391.07 Length

Plan Year: 2024 Parent Year: 2024 1.30

FUND	РН	2024	2025	2026	2027	2028	2029	2030	Phase Total
NH	D	\$0	\$1,500,000	\$0	\$0	\$0	\$0	\$0	\$1,500,000
SPP	R	\$0	\$0	\$0	\$2,500,000	\$0	\$0	\$0	\$2,500,000
SPP	U	\$0	\$0	\$0	\$2,000,000	\$0	\$0	\$0	\$2,000,000
SPP	С	\$0	\$0	\$0	\$0	\$0	\$25,000,000	\$0	\$25,000,000
FY TOT	AL:	\$0	\$1,500,000	\$0	\$4,500,000	\$0	\$25,000,000	\$0	\$31,000,000

Christian On NHS Description: EXTEND KY-1682 FROM THE E.T. BREATHITT

PARKWAY TO US-68/KY-80 EAST OF

HOPKINSVILLE (HOPKINSVILLE NORTHEAST

BYPASS). (2020CCN) (2022CCR)

Type of Work: NEW ROUTE(O)

Item#: 2-136.00 Parent#: 2-136.00 Length Bridge ID:

Plan Year: 2000 **Parent Year:** 2000 0.00

FUND	РН	2024	2025	2026	2027	2028	2029	2030	Phase Total
SPP	R	\$0	\$4,700,000	\$0	\$0	\$0	\$0	\$0	\$4,700,000
SPP	U	\$0	\$0	\$2,600,000	\$0	\$0	\$0	\$0	\$2,600,000
FY TOT	AL:	\$0	\$4,700,000	\$2,600,000	\$0	\$0	\$0	\$0	\$7,300,000

Christian KY-911 From MP 0.448 To 1.844 On NHS Description: WIDEN KY 911 TO A 3 LANE FROM THE

NO DEPARTMENT OF DEFENSE RAILROAD TO KY 115.(SECTION 2)(D,R,U UNDER 2-180)

(2018BOP)

Type of Work: MAJOR WIDENING

Item#: 2-180.20 Parent#: 2-180.00 Length Bridge ID:

Plan Year: 2020 Parent Year: 2020 1.40

FUND	РН	2024	2025	2026	2027	2028	2029	2030	Phase Total
SPP	С	\$0	\$8,000,000	\$0	\$0	\$0	\$0	\$0	\$8,000,000
FY TOT	AL:	\$0	\$8,000,000	\$0	\$0	\$0	\$0	\$0	\$8,000,000

Christian KY-1007 From MP 0.785 To 2.509 On NHS Description: RECONSTRUCT KY 1007 FROM US 68 TO KY
1682 IN HOPKINSVILLE. (INCLUDES 2-227.10)

(2020CCR) (2022CCR)

Type of Work: RECONSTRUCTION

 Item#:
 2-227.00
 Parent#:
 2-227.00
 Length
 Bridge ID:

 Plan Year:
 2012
 Parent Year:
 2012
 1.72

2024 2025 2026 2027 2028 2029 2030 FUND PH **Phase Total** SPP \$0 \$6,900,000 \$0 \$0 \$0 \$0 \$0 \$6,900,000 \$7,400,000 SPP U \$0 \$0 \$7,400,000 \$0 \$0 \$0 \$0 С SPP \$0 \$0 \$0 \$0 \$9,307,920 \$0 \$0 \$9,307,920 FY TOTAL: \$0 \$6,900,000 \$7,400,000 \$0 \$9,307,920 \$0 \$0 \$23,607,920

Christian On NHS Description: CONSTRUCT NEW CONNECTOR FROM JUST

SOUTH OF THE CSX RAILROAD WEST OF

PEMBROKE TO US 41 NEAR THE

INDUSTRIAL PARK. (D,R,U UNDER 2-381)

Type of Work: NEW ROUTE(O)

O 204 00 Paranth

 Item#:
 2-381.20
 Parent#:
 2-381.00
 Length
 Bridge ID:

 Plan Year:
 2024
 Parent Year:
 2024
 0.00

2024 2026 2027 2028 2029 2030 FUND PH 2025 **Phase Total STPF** С \$10,738,000 \$0 \$0 \$0 \$0 \$0 \$0 \$10,738,000 **FY TOTAL:** \$10,738,000 \$0 \$0 \$0 \$0 \$0 \$0 \$10,738,000

Christian EB-9004 From MP 11.600 To 11.780 On NHS Description: RECONSTRUCT THE BREATHITT PARKWAY YES INTERCHANGE AT KY 1682 NORTH OF

INTERCHANGE AT KY 1682 NORTH OF HOPKINSVILLE USING DESIGN BUILD. (BREATHITT PARKWAY/FUTURE INTERSTATE SPUR PROJECT)(16CCR)

(18CCN)(2020CCR)

Type of Work: RECONSTRUCTION(O)

Bridge ID:

Plan Year: 2016 **Parent Year:** 2016 0.18

2-898.00

Length

2-898.00 Parent#:

Item#:

FUND	РΗ	2024	2025	2026	2027	2028	2029	2030	Phase Total
NH	R	\$1,000,000	\$0	\$0	\$0	\$0	\$0	\$0	\$1,000,000
NH	U	\$1,200,000	\$0	\$0	\$0	\$0	\$0	\$0	\$1,200,000
NH	С	\$0	\$0	\$6,550,000	\$10,000,000	\$0	\$0	\$0	\$16,550,000
FY TOT	AL:	\$2,200,000	\$0	\$6,550,000	\$10,000,000	\$0	\$0	\$0	\$18,750,000

Christian US-68 From MP 9.221 To 10.137 On NHS Description: ADDRESS CONGESTION AND MOBILITY OF

YES US 68 FROM KY 91 TO KY 1007 IN HOPKINSVII J. F. (18CCN) (2020CC)

HOPKINSVILLE. (18CCN) (2020CCR)

Type of Work: RECONSTRUCTION

Item#: 2-899.00 Parent#: 2-899.00 Length

Plan Year: 2016 **Parent Year:** 2016 0.92

FUND	РН	2024	2025	2026	2027	2028	2029	2030	Phase Total
NH	С	\$7,200,000	\$0	\$0	\$0	\$0	\$0	\$0	\$7,200,000
FY TOT	AL:	\$7,200,000	\$0	\$0	\$0	\$0	\$0	\$0	\$7,200,000

Christian KY-115 From MP 6.870 To 9.625 On NHS Description: IMPROVE AND WIDEN KY 115 FROM

NO

ANDERSON ROAD (MP 6.87) TO JUST SOUTH OF PEMBROKE (MP 9.625)(16CCN)(18CCN)

(2022CCR)

Type of Work: MINOR WIDENING(O)

Bridge ID:

Bridge ID:

Item#: 2-8953.00 Parent#: 2-8953.00 Length

Plan Year: 2016 **Parent Year:** 2016 2.76

FUND	РН	2024	2025	2026	2027	2028	2029	2030	Phase Total
SPP	U	\$0	\$3,000,000	\$0	\$0	\$0	\$0	\$0	\$3,000,000
SPP	С	\$0	\$0	\$7,229,000	\$0	\$0	\$0	\$0	\$7,229,000
FY TOT	AL:	\$0	\$3,000,000	\$7,229,000	\$0	\$0	\$0	\$0	\$10,229,000

Christian KY-115 From MP 2.900 To 6.870 On NHS Description: IMPROVE AND WIDEN KY 115 FROM I-24 (MP

NO

2.901) TO ANDERSON ROAD (MP 687).

(16CCN) (2022CCR)

Type of Work: SAFETY(P)

Item#: 2-8954.00 Parent#: 2-8954.00 Length Bridge ID:

Plan Year: 2016 Parent Year: 2016 3.97

2024 2025 2026 2027 2028 2029 2030 FUND PH **Phase Total** SPP R \$0 \$0 \$1,590,000 \$0 \$0 \$0 \$0 \$1,590,000 SPP U \$0 \$0 \$3,140,000 \$0 \$0 \$0 \$0 \$3,140,000 SPP С \$0 \$0 \$0 \$0 \$0 \$12,131,000 \$0 \$12,131,000 **FY TOTAL:** \$0 \$0 \$4,730,000 \$0 \$12,131,000 \$0 \$0 \$16,861,000

KENTUCKY TRANSPORTATION CABINET SIX YEAR HIGHWAY PLAN

YES

FY - 2024 THRU FY - 2030

Christian US-41-A From MP 11.350 To 11.400

2018 Parent Year:

On NHS Description:

US 41A NEW TURNING LANE NORTHBOUND AT EXISTING MEDIAN CROSSOVER NEAR

MILEPOST 11.4. CITY TO CONSTRUCT AND

BE REIMBURSED. (18CCN) (2020CCR)

NEW INTERCHANGE(O) Type of Work:

Item#: Plan Year: 2-80001.00 Parent#:

2-80001.00 Length 2018

0.05

Bridge ID:

FUND	РН	2024	2025	2026	2027	2028	2029	2030	Phase Total
SPP	D	\$30,000	\$0	\$0	\$0	\$0	\$0	\$0	\$30,000
SPP	С	\$110,000	\$0	\$0	\$0	\$0	\$0	\$0	\$110,000
FY TOT	AL:	\$140,000	\$0	\$0	\$0	\$0	\$0	\$0	\$140,000

1-24 Christian

From MP 88.459 To 89.113

On NHS Description:

ADDRESS SAFETY ISSUES BY INSTALLING

INTERCHANGE LIGHTING (2020CCN)

YES Type of Work:

LIGHTING(P)

Item#: Plan Year: 2-80103.00 Parent#:

2020 Parent Year:

2-80103.00 Length 2020 0.65

Bridge ID:

FUND	РΗ	2024	2025	2026	2027	2028	2029	2030	Phase Total
SPP	С	\$700,000	\$0	\$0	\$0	\$0	\$0	\$0	\$700,000
FY TOT	AL:	\$700,000	\$0	\$0	\$0	\$0	\$0	\$0	\$700,000

NO

Christian

KY-107

From MP 15.000 To 15.600

On NHS Description:

IMPROVE SAFETY AND MOBILITY BY

WIDENING AND CORRECTING GEOMETRIC DEFICIENCIES ON KY 107 FROM MILEPOINT 15.0 TO MILEPOINT 15.6 (2022CCN)

Type of Work:

MINOR WIDENING(O)

Item#: Plan Year: 2-80250.00 Parent#:

2022 Parent Year:

2-80250.00

2022

Length

0.60

Bridge ID:

FUND	РН	2024	2025	2026	2027	2028	2029	2030	Phase Total
SPP	R	\$1,500,000	\$0	\$0	\$0	\$0	\$0	\$0	\$1,500,000
SPP	U	\$0	\$1,762,500	\$0	\$0	\$0	\$0	\$0	\$1,762,500
SPP	С	\$0	\$0	\$2,500,000	\$0	\$0	\$0	\$0	\$2,500,000
FY TOT	AL:	\$1,500,000	\$1,762,500	\$2,500,000	\$0	\$0	\$0	\$0	\$5,762,500

NO

Christian

KY-107

From MP 14.600 To 15.000

On NHS Description:

PROVIDE LEFT AND RIGHT TURN LANES AND IMPROVE SIGHT DISTANCE ON KY 107 AT THE INTERSECTION OF KY 107 AND LOVERS LANE TO ACCOMMODATE FOR A

NEW SCHOOL.

Type of Work:

MINOR WIDENING(O)

Item#: Plan Year: 2-80250.10 Parent#: 2024 Parent Year: 2-80250.00 Length

0.40

2024

Bridge ID:

FUND PH 2024 2027 2029 2030 2025 2026 2028 **Phase Total** SPP R \$900,000 \$0 \$0 \$0 \$0 \$0 \$0 \$900,000 SPP U \$600.000 \$0 \$0 \$0 \$0 \$0 \$0 \$600,000 SPP С \$0 \$0 \$0 \$0 \$0 \$1,500,000 \$1,500,000 \$0 \$3,000,000 **FY TOTAL:** \$1,500,000 \$1,500,000 \$0 \$0 \$0 \$0 \$0

NO

From MP 0.000 To 0.370

On NHS Description:

REPAIR, RENOATE, AND PRESERVE THE HISTORICAL I-64 EB REST AREA FACILITY IN

CLARK COUNTY.

Type of Work: REST AREA REHAB(P)

Item#: Plan Year:

Clark

7-27.00 Parent#:

I -64

2024 Parent Year:

7-27.00 Length 2024 0.37

Bridge ID:

FUND	РН	2024	2025	2026	2027	2028	2029	2030	Phase Total
SPP	С	\$0	\$3,000,000	\$0	\$0	\$0	\$0	\$0	\$3,000,000
FY TOT	ΓAL:	\$0	\$3,000,000	\$0	\$0	\$0	\$0	\$0	\$3,000,000

NO

Clark US-60 From MP 14.210 To 17.032

On NHS Description:

RECONSTRUCT US 60 FOR SAFETY IMPROVEMENTS FROM I-64 IN CLARK

COUNTY (MP 14.210)) TO 500 FEET WEST OF SEWELL SHOP ROAD (MP 17.032).(16CCN)

(18CCN) (2022CCR)

Type of Work: SAFETY(P)

Item#:

7-8952.00 Parent#:

7-8952.00

Length

Bridge ID:

Plan Year: 2016 Parent Year: 2016 2.82

FUND	РΗ	2024	2025	2026	2027	2028	2029	2030	Phase Total
SPP	D	\$0	\$1,600,000	\$0	\$0	\$0	\$0	\$0	\$1,600,000
SPP	R	\$0	\$0	\$4,400,000	\$0	\$0	\$0	\$0	\$4,400,000
SPP	U	\$0	\$0	\$0	\$4,040,000	\$0	\$0	\$0	\$4,040,000
SPP	С	\$0	\$0	\$0	\$0	\$10,320,000	\$0	\$0	\$10,320,000
FY TOT	AL:	\$0	\$1,600,000	\$4,400,000	\$4,040,000	\$10,320,000	\$0	\$0	\$20,360,000

Clark US-60 **US-60 Fayette**

From MP 0.000 To 4.670 From MP 16.370 To 19.150 On NHS Description:

MODERNIZE AND IMPROVE CAPACITY ON US 60 FROM KY 859 (HALEY RD) TO KY 1958 (BYPASS RD) IN CLARK COUNTY. (2020CCN)

(2022CCR)

MINOR WIDENING(O) Type of Work:

Item#: Plan Year: 7-80151.00 Parent#: 2020 Parent Year: 7-80151.00 2020 7.45

Length Bridge ID:

NO

FUND	РН	2024	2025	2026	2027	2028	2029	2030	Phase Total
SPP	D	\$0	\$3,786,000	\$0	\$0	\$0	\$0	\$0	\$3,786,000
SPP	R	\$0	\$0	\$0	\$10,670,000	\$0	\$0	\$0	\$10,670,000
SPP	U	\$0	\$0	\$0	\$8,080,000	\$0	\$0	\$0	\$8,080,000
SPP	С	\$0	\$0	\$0	\$0	\$0	\$31,890,000	\$0	\$31,890,000
FY TOT	AL:	\$0	\$3,786,000	\$0	\$18,750,000	\$0	\$31,890,000	\$0	\$54,426,000

NO

Clay US-421 From MP 14.300 To 15.400

On NHS Description:

IMPROVE US 421 FROM GOOSE CREEK BRIDGE (MP 15.4) TO CHOP BOTTOM RD (MP

14.3) INCLUDING RECONSTRUCTION OF HIGHWAY/RAIL GRADE CROSSING ON KY-1999 AT THE INTERSECTION WITH

US-421 AND KY-80 (2022CCN)

Type of Work:

RECONSTRUCTION(O)

Item#: Plan Year: 2022 Parent Year:

11-8003.10 Parent#:

11-8003.00 Length

1.10

2022

FUND	РΗ	2024	2025	2026	2027	2028	2029	2030	Phase Total
SPP	С	\$13,500,000	\$0	\$0	\$0	\$0	\$0	\$0	\$13,500,000
FY TOT	AL:	\$13,500,000	\$0	\$0	\$0	\$0	\$0	\$0	\$13,500,000

NO

Clay **KY-638**

From MP 6.700 To 7.100

On NHS Description:

IMPROVE SAFETY AND SIGHT DISTANCE ALONG KY 638 (MP 6.7 TO MP 7.1) AND ITS

INTERSECTION WITH KY 3476. (14CCN)

(18CCN) (2020CCR)

Type of Work: SAFETY(P)

Item#: Plan Year: 11-8861.00 Parent#:

2014 Parent Year:

11-8861.00 Length

2014

Bridge ID:

FUND	РΗ	2024	2025	2026	2027	2028	2029	2030	Phase Total
SPP	С	\$2,000,000	\$0	\$0	\$0	\$0	\$0	\$0	\$2,000,000
FY TOT	AL:	\$2,000,000	\$0	\$0	\$0	\$0	\$0	\$0	\$2,000,000

Clay CR-1286 From MP 0.000 To 3.067

On NHS Description:

IMPROVE GEOMETRICS ALONG URBAN

CREEK ROAD (CR 1286) AND, INCLUDING NO INTERSECTIONS AT HAL ROGERS PARKWAY

AND KY 687. (14CCN)(18CCN) (2020CCR)

Type of Work: SAFETY(P)

Item#:

11-8864.00 Parent#:

11-8864.00

Length

10.91

0.40

Bridge ID:

Plan Year: 2014 Parent Year: 2014 3.07

FUND	РН	2024	2025	2026	2027	2028	2029	2030	Phase Total
SPP	С	\$0	\$9,910,000	\$0	\$0	\$0	\$0	\$0	\$9,910,000
FY TOT	AL:	\$0	\$9,910,000	\$0	\$0	\$0	\$0	\$0	\$9,910,000

YES

HR-9006 Clay

From MP 10.593 To 21.498

On NHS Description:

UPGRADE ROUTE FROM SOMERSET TO HAZARD: 4 LANE FROM CLAY/LAUREL LINE TO MANCHESTER (JUST PAST EXIT 20 AT

BRIDGE OVER KY 80/US 421), MP 10.593 TO MP 21.498 (SEGMENT 7). (16CCN)(18CCN)

(2020CCR)

Type of Work: MAJOR WIDENING(O)

Item#: Plan Year: 11-8910.00 Parent#:

2016 Parent Year:

11-8910.00 2016

Length

Bridge ID:

FUND PH 2024 2025 2026 2027 2028 2029 2030 **Phase Total** \$0 \$0 \$0 \$0 \$1,500,000 NH D \$0 \$1,500,000 \$0 **FY TOTAL:** \$0 \$0 \$1,500,000 \$0 \$0 \$0 \$0 \$1,500,000

YES

HR-9006 Clay

From MP 21.498 To 35.929

On NHS Description:

Bridge ID:

UPGRADE ROUTE FROM SOMERSET TO HAZARD: 4 LANE FROM MANCHESTER TO

CLAY/LESLIE LINE; MP 21.498 TO MP 35.929

(SEGMENT 8) (16CCN)(18CCN)

MAJOR WIDENING(O) Type of Work:

Item#: 11-8911.00 Parent#: 11-8911.00

Length

Plan Year: 2016 Parent Year: 2016 14.43

FUN	1D	PH	2024	2025	2026	2027	2028	2029	2030	Phase Total
NH	1	D	\$0	\$0	\$1,500,000	\$0	\$0	\$0	\$0	\$1,500,000
NH	1	R	\$0	\$0	\$0	\$0	\$18,000,000	\$0	\$0	\$18,000,000
NH	1	U	\$0	\$0	\$0	\$0	\$0	\$5,000,000	\$0	\$5,000,000
FY T	OTA	۹L:	\$0	\$0	\$1,500,000	\$0	\$18,000,000	\$5,000,000	\$0	\$24,500,000

Clay US-421

From MP 17.400 To 17.700

11-80251.00

Length

On NHS Description:

NO

CONSTRUCT NEW CONNECTOR ROAD BETWEEN US 421 AT MP 17.51 TO RAILROAD AVE. AT MP 0.1. THIS WILL REQUIRE APPROXIMATELY 300' OF NEW ROADWAY ALONG THE CONNECTOR, A 450' 3-LANE BRIDGE, NEW RIGHT TURN LANE ON US 421 AND NEW TRAFFIC SIGNALS AT PROPOSED INTERSECTION. THIS IS CONTINGENT ON CONSTRUCTION OF A NEW ECONOMIC DEVELOPMENT PROJECT. (2022CCN)

Type of Work: NEW ROUTE(O)

Bridge ID:

Plan Ye	Year: 2022 Parent Year:			2022 0.30					
FUND	РН	2024	2025	2026	2027	2028	2029	2030	Phase Total
SPP	D	\$354,000	\$0	\$0	\$0	\$0	\$0	\$0	\$354,000
SPP	R	\$0	\$354,000	\$0	\$0	\$0	\$0	\$0	\$354,000
SPP	U	\$0	\$354,000	\$0	\$0	\$0	\$0	\$0	\$354,000
SPP	С	\$0	\$0	\$3,540,000	\$0	\$0	\$0	\$0	\$3,540,000
FY TOT	AL:	\$354,000	\$708,000	\$3,540,000	\$0	\$0	\$0	\$0	\$4,602,000

Clay KY-3472 From MP 1.700 To 3.229

On NHS Description:

NO

IMPROVE GEOMETRIC ALIGNMENT FROM KY 3472 AT MP 1.7 CONTINUING PAST THE

BERT. T. COMBS PARK TO THE

INTERSECTION OF BEECH CREEK ROAD AND WHITE OAK ROAD. (APPROXIMATELY 1.5 MILES OF ROADWAY TO IMPROVE)

(2022CCN)

Type of Work: REALIGNMENT

Bridge ID:

Item#: Plan Year:

Item#:

11-80253.00 Parent#:

2022 Parent Year:

11-80251.00 Parent#:

11-80253.00 2022

Length

1.53

FUND PH 2024 2025 2026 2027 2028 2029 2030 **Phase Total** SPP R \$0 \$2,000,000 \$0 \$0 \$0 \$0 \$0 \$2,000,000 SPP U \$0 \$1,900,000 \$0 \$0 \$0 \$0 \$0 \$1,900,000 SPP С \$0 \$0 \$0 \$0 \$0 \$10,400,000 \$0 \$10,400,000 **FY TOTAL:** \$0 \$3,900,000 \$0 \$10,400,000 \$0 \$0 \$0 \$14,300,000

NO

2027

\$16,000,000

Clay CR-1004 From MP 0.000 To 3.900

On NHS Description:

IMPROVE GEOMETRIC ALIGNMENT FROM THE INTERSECTION OF BEECH CREEK ROAD AND WHITE OAK ROAD TO KY-11 AT MP 14.24. (APPROXIMATELY 4.0 MILES OF ROAD WAY TO IMPROVE) (2022CCN)

Type of Work: REALIGNMENT

\$0

Item#: Plan Year:

FUND PH

R

U

С

SPP

SPP

SPP

FY TOTAL:

11-80254.00 Parent#: 2022 Parent Year:

\$0

\$0

2024

\$2,000,000

\$2,000,000

2025

\$1,200,000

\$1,200,000

\$0

\$0

11-80254.00 Length

2026

2022

3.90

\$0

\$0

\$0

\$0

Bridge ID:

2028 2029 2030 **Phase Total** \$0 \$0 \$0 \$0 \$2,000,000 \$0 \$0 \$0 \$0 \$1,200,000 \$0 \$16,000,000 \$16,000,000 \$0 \$0

\$0

\$0

\$19,200,000

YES

Clinton US-127 From MP 11.700 To 16.320

On NHS Description:

RELOCATION OF US 127 FROM KY 90

INTERSECTION TO AARON RIDGE ROAD (MP

11.7 TO MP 16.315) (2022CCN)

Type of Work: RELOCATION(O)

Item#:

8-8600.00 Parent#:

8-8600.00 Length Bridge ID:

Plan Year: 2010 Parent Year: 2010 4.62

FUND	РН	2024	2025	2026	2027	2028	2029	2030	Phase Total
SPP	D	\$0	\$3,120,000	\$0	\$0	\$0	\$0	\$0	\$3,120,000
SPP	R	\$0	\$0	\$0	\$6,080,000	\$0	\$0	\$0	\$6,080,000
SPP	U	\$0	\$0	\$0	\$0	\$3,640,000	\$0	\$0	\$3,640,000
SPP	С	\$0	\$0	\$0	\$0	\$0	\$0	\$46,020,000	\$46,020,000
FY TOT	AL:	\$0	\$3,120,000	\$0	\$6,080,000	\$3,640,000	\$0	\$46,020,000	\$58,860,000

Clinton US-127 From MP 16.135 To 19.750

On NHS Description:

RELOCATION OF US-127 FROM EAST OF THE

YES

AARON RIDGE RD AND OLD US-127 INTERSECTION, EXTENDING NORTHERLY TO NORTH OF THE KY-3063 AND OLD US-127 INTERSECTION. (SEE 8-108 AND 8-115 FOR

PE&ENV)(12CCR) (2020CCR) (2022CCR)

Type of Work:

RELOCATION(O)

8-8601.30 Parent#:

8-8601.30

Bridge ID:

Item#: Length Plan Year: 2012 Parent Year: 2012 3.62

FUND	РН	2024	2025	2026	2027	2028	2029	2030	Phase Total
NH	D	\$1,600,000	\$0	\$0	\$0	\$0	\$0	\$0	\$1,600,000
NH	R	\$0	\$0	\$1,770,000	\$0	\$0	\$0	\$0	\$1,770,000
NH	U	\$0	\$0	\$630,000	\$0	\$0	\$0	\$0	\$630,000
NH	С	\$0	\$0	\$0	\$0	\$20,000,000	\$10,000,000	\$4,720,000	\$34,720,000
FY TOT	AL:	\$1,600,000	\$0	\$2,400,000	\$0	\$20,000,000	\$10,000,000	\$4,720,000	\$38,720,000

NO

Crittenden KY-91 From MP 15.669 To 15.769

On NHS Description:

OPERATION OF CAVE-IN-ROCK FERRY AT OHIO RIVER FOR FY 2025 THROUGH FY 2030

USING AUDITED COSTS AS THE BASIS.

(12CCR) (2020CCR) (2022CCR)

Type of Work: FERRY OPERATION(P)

Bridge ID:

1-326.17 Length Plan Year: 2014 Parent Year: 2014 0.10

1-326.17 Parent#:

FUND	РН	2024	2025	2026	2027	2028	2029	2030	Phase Total
SPP	С	\$0	\$831,000	\$831,000	\$831,000	\$831,000	\$831,000	\$831,000	\$4,986,000
FY TOT	AL:	\$0	\$831,000	\$831,000	\$831,000	\$831,000	\$831,000	\$831,000	\$4,986,000

NO

Crittenden

Item#:

KY-295

From MP 1.040 To 1.610

On NHS Description:

RECONSTRUCT AND ELEVATE A 0.12 MILE

SECTION OF KY 295 ABOVE THE

FLOODPLAIN FROM M.P. 1.038 TO M.P. 1.605 JUST SOUTH OF DYCUSBURG (2022CCN)

Type of Work: RECONSTRUCTION(O)

Item#:

1-80201.00 Parent#:

1-80201.00 Length

Plan Ye	ar:	2022 Pa	rent Year:	2022 0.57			
FUND	РН	2024	2025	2026	2027	2028	
	_						

FUND	РН	2024	2025	2026	2027	2028	2029	2030	Phase Total
SPP	R	\$150,000	\$0	\$0	\$0	\$0	\$0	\$0	\$150,000
SPP	U	\$100,000	\$0	\$0	\$0	\$0	\$0	\$0	\$100,000
SPP	С	\$0	\$500,000	\$0	\$0	\$0	\$0	\$0	\$500,000
FY TOT	AL:	\$250,000	\$500,000	\$0	\$0	\$0	\$0	\$0	\$750,000

KENTUCKY TRANSPORTATION CABINET SIX YEAR HIGHWAY PLAN

FY - 2024 THRU FY - 2030

NO

Daviess KY-298 From MP 7.700 To 7.800 On NHS Description:

RECONSTRUCT INTERSECTION AT FAIRVIEW DRIVE (KY 3143) AND KY 298.

(12CCR) (16CCR)(18CCN) (2020CCR)

(2022CCR)

Type of Work: SAFETY

Item#: 2-229.00 Parent#: 2012 0.10

Plan Year:

2012 Parent Year:

2-229.00 Length Bridge ID:

FUND	РН	2024	2025	2026	2027	2028	2029	2030	Phase Total
STP1	С	\$0	\$2,240,000	\$0	\$0	\$0	\$0	\$0	\$2,240,000
FY TOT	AL:	\$0	\$2,240,000	\$0	\$0	\$0	\$0	\$0	\$2,240,000

Daviess KY-54 From MP 3.800 To 4.505 On NHS Description: IMPROVE KY-54 FROM BOLD FORBES WAY TO KY 1456 (THRUSTON-DERMONT RD). NO

DESIGN UNDER PARENT 2-8300.00.

(2018BOP) (2022CCN)

SPOT IMPROVEMENTS(O) Type of Work:

2-8300.20 Parent#: Item#: Bridge ID: 2-8300.00 Length

Plan Year: 2022 Parent Year: 2022 0.71

FUND	РН	2024	2025	2026	2027	2028	2029	2030	Phase Total
SPP	R	\$0	\$3,000,000	\$0	\$0	\$0	\$0	\$0	\$3,000,000
SPP	U	\$0	\$4,600,000	\$0	\$0	\$0	\$0	\$0	\$4,600,000
SPP	С	\$0	\$0	\$0	\$4,400,000	\$0	\$0	\$0	\$4,400,000
FY TOT	AL:	\$0	\$7,600,000	\$0	\$4,400,000	\$0	\$0	\$0	\$12,000,000

From MP 4.505 To 5.492 **Daviess** KY-54 On NHS Description: IMPROVE KY-54 FROM KY 1456 (THRUSTON-

DERMONT RD) TO COUNTRYSIDE DRIVE; NO DESIGN UNDER PARENT 2-8300.00.

(2018BOP) (2022CCR)

Type of Work: MAJOR WIDENING

Item#: 2-8300.30 Parent#: 2-8300.00 Length

Plan Year: 2022 Parent Year: 2022 0.99

FUND	РН	2024	2025	2026	2027	2028	2029	2030	Phase Total
SPP	R	\$0	\$3,000,000	\$0	\$0	\$0	\$0	\$0	\$3,000,000
SPP	U	\$0	\$4,400,000	\$0	\$0	\$0	\$0	\$0	\$4,400,000
SPP	С	\$0	\$0	\$0	\$4,200,000	\$0	\$0	\$0	\$4,200,000
FY TOT	AL:	\$0	\$7,400,000	\$0	\$4,200,000	\$0	\$0	\$0	\$11,600,000

Bridge ID:

Daviess KY-54 From MP 5.492 To 8.003 On NHS Description: IMPROVE KY-54 FROM COUNTRYSIDE DRIVE

TO JACK HINTON RD. DESIGN UNDER NO

PARENT 2-8300.00. (2018BOP) (2022CCR)

Type of Work: MAJOR WIDENING(O)

Bridge ID: Item#: 2-8300.40 Parent#: 2-8300.00 Length

Plan Year: 2022 Parent Year: 2022 2.51

FUND	РН	2024	2025	2026	2027	2028	2029	2030	Phase Total
SPP	R	\$0	\$5,000,000	\$0	\$0	\$0	\$0	\$0	\$5,000,000
SPP	U	\$0	\$0	\$6,400,000	\$0	\$0	\$0	\$0	\$6,400,000
SPP	С	\$0	\$0	\$0	\$0	\$11,900,000	\$0	\$0	\$11,900,000
FY TOT	AL:	\$0	\$5,000,000	\$6,400,000	\$0	\$11,900,000	\$0	\$0	\$23,300,000

NO

Daviess KY-1456

From MP 2.780 To 4.710

On NHS Description:

ADDRESS SUBSTANDARD ROADWAY GEOMETRICS AND SAFETY CONCERNS ON

KY 1456 FROM KY 54 TO HAYDEN ROAD. MP 2.778 TO 4.714 (SEE 2-8709.00)(14CCN)

(16CCR) (2022CCN)

Type of Work: REALIGNMENT

Item#: 2-8801.00 Parent#: 2-8801.00

Plan Year:

2014 Parent Year:

Length

Bridge ID:

2014 1.93

FUND	РН	2024	2025	2026	2027	2028	2029	2030	Phase Total
STP1	R	\$0	\$2,500,000	\$0	\$0	\$0	\$0	\$0	\$2,500,000
STP1	U	\$0	\$0	\$0	\$4,200,000	\$0	\$0	\$0	\$4,200,000
STP1	С	\$0	\$0	\$0	\$0	\$6,000,000	\$9,000,000	\$0	\$15,000,000
FY TOT	AL:	\$0	\$2,500,000	\$0	\$4,200,000	\$6,000,000	\$9,000,000	\$0	\$21,700,000

Daviess KY-3143

From MP 1.829 To 2.958

On NHS Description:

IMPROVE KY-3143 FROM KY-3335 TO KY 54.

NO

(14CCN) (2020CCR) (2022CCR)

Bridge ID:

Type of Work: MINOR WIDENING(O)

Item#: 2-8854.00 Parent#: 2-8854.00 Length

Plan Year: 2014 Parent Year: 2014 1.13

FUND	РН	2024	2025	2026	2027	2028	2029	2030	Phase Total
STP1	U	\$0	\$0	\$2,000,000	\$2,000,000	\$0	\$0	\$0	\$4,000,000
STP1	С	\$0	\$0	\$0	\$0	\$7,600,000	\$0	\$0	\$7,600,000
FY TOT	AL:	\$0	\$0	\$2,000,000	\$2,000,000	\$7,600,000	\$0	\$0	\$11,600,000

NO

Daviess KY-144 From MP 2.500 To 3.750

On NHS Description:

ADDRESS SAFETY, CONGESTION, AND MOBILITY ISSUES ON KY 144 FROM MP 2.5 TO MP 3.75 INCLUDING 12 FOOT DRIVING

LANES AND TURNING LANES WHERE NEEDED. (2020CCN) (2022CCR)

Type of Work: SAFETY(P)

Item#: 2-80150.00 Parent#:

Plan Year:

2020 Parent Year:

2-80150.00 2020

1.25

Length

Bridge ID:

FUND	РН	2024	2025	2026	2027	2028	2029	2030	Phase Total
SPP	D	\$600,000	\$0	\$0	\$0	\$0	\$0	\$0	\$600,000
SPP	R	\$0	\$1,400,000	\$0	\$0	\$0	\$0	\$0	\$1,400,000
SPP	U	\$0	\$0	\$2,000,000	\$0	\$0	\$0	\$0	\$2,000,000
SPP	С	\$0	\$0	\$0	\$4,000,000	\$0	\$0	\$0	\$4,000,000
FY TOT	AL:	\$600,000	\$1,400,000	\$2,000,000	\$4,000,000	\$0	\$0	\$0	\$8,000,000

Edmonson Edmonson

Item#:

KY-70 KY-259 From MP 9.939 To 10.401

From MP 11.676 To 12.096

On NHS Description:

NO

RECONSTRUCT KY-70/KY-259 FROM 0.36 MILE NORTH GREEN RIVER BRIDGE AT BROWNSVILLE TO 0.42 MILE NORTH OF THE KY-70/KY-259 INTERSECTION.(06CCR)

(2004BOPC)(12CCR)(14CCR)(18CCN) (2020CCR) (2022CCR)

Type of Work: SPOT IMPROVEMENTS(O)

Bridge ID:

Plan Year: 2006 Parent Year:

3-7030.10 Parent#:

3-7030.00 Length

2006 0.88

FUND	РН	2024	2025	2026	2027	2028	2029	2030	Phase Total
STP2	R	\$550,000	\$0	\$0	\$0	\$0	\$0	\$0	\$550,000
STP2	U	\$0	\$330,000	\$0	\$0	\$0	\$0	\$0	\$330,000
STP1	С	\$0	\$0	\$1,090,000	\$0	\$0	\$0	\$0	\$1,090,000
FY TOT	AL:	\$550,000	\$330,000	\$1,090,000	\$0	\$0	\$0	\$0	\$1,970,000

NO

Edmonson KY-259 From MP 9.939 To 10.401

On NHS Description:

RECONSTRUCT KY-259 FROM 0.42 MILE NORTH OF THE KY-70 INTERSECTION TO NORTH OF THE KYROCK ELEMENTARY

SCHOOL (PRIORITY SECTION)(2004BOPC)

(2022CCN)

Type of Work: RECONSTRUCTION(O)

Item#: 3-7030.50 Parent#: 3-7030.00

\$0

2006 Parent Year Plan Voar

Length 2006 0.46

\$2,410,000

Bridge ID:

ai.	2000 1 41	one rour.	2000 0.40					
РН	2024	2025	2026	2027	2028	2029	2030	Phase Total
R	\$0	\$5,390,000	\$0	\$0	\$0	\$0	\$0	\$5,390,000
U	\$0	\$0	\$2,410,000	\$0	\$0	\$0	\$0	\$2,410,000
С	\$0	\$0	\$0	\$0	\$26,772,000	\$0	\$0	\$26,772,000
	PH R U	PH 2024 R \$0 U \$0	PH 2024 2025 R \$0 \$5,390,000 U \$0 \$0	PH 2024 2025 2026 R \$0 \$5,390,000 \$0 U \$0 \$0 \$2,410,000	PH 2024 2025 2026 2027 R \$0 \$5,390,000 \$0 \$0 U \$0 \$0 \$2,410,000 \$0	PH 2024 2025 2026 2027 2028 R \$0 \$5,390,000 \$0 \$0 \$0 U \$0 \$0 \$2,410,000 \$0 \$0	PH 2024 2025 2026 2027 2028 2029 R \$0 \$5,390,000 \$0 \$0 \$0 \$0 U \$0 \$0 \$2,410,000 \$0 \$0 \$0	PH 2024 2025 2026 2027 2028 2029 2030 R \$0 \$5,390,000 \$0 \$0 \$0 \$0 \$0 U \$0 \$0 \$2,410,000 \$0 \$0 \$0 \$0

Edmonson

FY TOTAL:

KY-259

From MP 15.633 To 22.240

\$5,390,000

On NHS Description:

\$0

IMPROVE SAFETY AND MOBILITY ON KY 259

\$0

\$34,572,000

FROM NORTH OF KYROCK ROAD TO THE GRAYSON COUNTY LINE. (2020CCN)

\$0

SAFETY(P) Type of Work:

\$26,772,000

NO

Bridge ID:

Item#: 3-80107.00 Parent#: 3-80107.00 Length Plan Year:

2020 Parent Year: 2020 6.61

FUND	РΗ	2024	2025	2026	2027	2028	2029	2030	Phase Total
SPP	R	\$320,000	\$0	\$0	\$0	\$0	\$0	\$0	\$320,000
SPP	U	\$310,000	\$0	\$0	\$0	\$0	\$0	\$0	\$310,000
SPP	С	\$0	\$2,050,000	\$0	\$0	\$0	\$0	\$0	\$2,050,000
FY TOT	AL:	\$630,000	\$2,050,000	\$0	\$0	\$0	\$0	\$0	\$2,680,000

NO

KY-32 **Elliott**

From MP 2.000 To 8.656

On NHS Description:

IMPROVE KY-32 FROM WEST OF STEGALL COLD SPRING ROAD TO KY-7 NEAR

NEWFOUNDLAND. (PRIORITY SECTION I) (06CCR) (08CCR) (10CCR)(12CCR)(14CCR)

(16CCR)(18CCR) (2020CCR)

RECONSTRUCTION(O) Type of Work:

Item#: Plan Year: 9-192.01 Parent#: 2010 Parent Year: 9-192.00 2010 6.66

Length

Bridge ID:

FUND	РΗ	2024	2025	2026	2027	2028	2029	2030	Phase Total
STP2	С	\$0	\$0	\$8,500,000	\$10,000,000	\$10,000,000	\$11,000,000	\$10,810,000	\$50,310,000
FY TOTA	AL:	\$0	\$0	\$8,500,000	\$10,000,000	\$10,000,000	\$11,000,000	\$10,810,000	\$50,310,000

NO

KY-7 **Elliott**

From MP 6.500 To 6.900

On NHS Description:

3-LANE CURB AND GUTTER IN THE VICINITY OF ELLIOT COUNTY SCHOOLS IN SANDY

HOOK. (2020CCR) (2022CCR)

Type of Work: RECONSTRUCTION(O)

Item#: Plan Year: 9-228.30 Parent#: 2020 Parent Year: 9-228.00 Length 2020 0.40

FUND	РН	2024	2025	2026	2027	2028	2029	2030	Phase Total
SPP	С	\$3,120,000	\$0	\$0	\$0	\$0	\$0	\$0	\$3,120,000
FY TOT	ΓAL:	\$3,120,000	\$0	\$0	\$0	\$0	\$0	\$0	\$3,120,000

NO

From MP 0.000 To 6.600

RECONSTRUCT KY 7 FROM SANDY HOOK On NHS Description:

TO THE MORGAN COUNTY LINE.

RECONSTRUCTION(O) Type of Work:

Length Bridge ID: Item#: 9-228.40 Parent#: 9-228.00

Plan Year: 2022 Parent Year: 2022

KY-7

Elliott

2024 2025 2026 2027 2028 2029 2030 **Phase Total** FUND PH SPP R \$0 \$0 \$8,800,000 \$0 \$0 \$0 \$0 \$8,800,000 SPP U \$0 \$0 \$0 \$6,480,000 \$0 \$0 \$0 \$6,480,000 \$0 \$0 \$8,800,000 \$6,480,000 \$0 \$0 \$0 \$15,280,000 **FY TOTAL:**

KY-32 From MP 9.200 To 10.200 KY-32 FROM 9.2 MILE MARKER TO 10.2 MILE **Elliott** On NHS Description:

MARKER WIDENING. (14CCN)(16CCR) NO (18CCN)(2020CCR) (2022CCR)

Type of Work: MAJOR WIDENING(O)

6.60

Item#: 9-8802.00 Parent#: 9-8802.00 Length Bridge ID: 2014 Parent Year: 2014 1.00

Plan Year: 2030 FUND PH 2024 2025 2026 2027 2028 2029 **Phase Total** STP2 \$0 \$13,070,000 С \$0 \$0 \$3,070,000 \$10.000.000 \$0 \$0 **FY TOTAL:** \$0 \$0 \$3,070,000 \$10,000,000 \$0 \$0 \$0 \$13,070,000

KY-52 Estill From MP 7.326 To 7.578 On NHS Description: CONSTRUCT A PEDESTRIAN FACILITY OVER

THE KENTUCKY RIVER FROM KY 89 TO NO

MACK STREET.

BIKE/PED FACIL(O) Type of Work:

Item#: 10-187.00 Parent#: 10-187.00 Length Bridge ID:

Plan Year: 2024 Parent Year: 2024 0.25

FUND	РН	2024	2025	2026	2027	2028	2029	2030	Phase Total
SPP	D	\$0	\$440,000	\$0	\$0	\$0	\$0	\$0	\$440,000
SPP	R	\$0	\$0	\$110,000	\$0	\$0	\$0	\$0	\$110,000
SPP	U	\$0	\$0	\$110,000	\$0	\$0	\$0	\$0	\$110,000
SPP	С	\$0	\$0	\$0	\$2,210,000	\$0	\$0	\$0	\$2,210,000
FY TOT	AL:	\$0	\$440,000	\$220,000	\$2,210,000	\$0	\$0	\$0	\$2,870,000

On NHS Description: Estill KY-2459 From MP 0.000 To 0.370 IMPROVE SAFETY ON KY-2459 (CARHARTT

AVE.) FROM KY-89 TO THE RAILROAD NO

BRIDGE. (2020CCR)

SPOT IMPROVEMENTS(O) Type of Work:

Item#:

10-206.00 Parent#: 10-206.00 Length Bridge ID: 2018 0.37 Plan Year: 2018 Parent Year:

FUND PΗ 2024 2025 2026 2027 2028 2029 2030 **Phase Total** SPP \$520.000 \$0 \$0 \$0 \$0 \$0 \$520,000 D \$0 \$0 SPP R \$0 \$0 \$330,000 \$0 \$0 \$0 \$330,000 SPP U \$0 \$0 \$0 \$560,000 \$0 \$0 \$0 \$560,000 **FY TOTAL:** \$520,000 \$0 \$330,000 \$560,000 \$0 \$0 \$0 \$1,410,000

NO

Estill KY-89 From MP 19.806 To 22.428

On NHS Description:

Bridge ID:

IMPROVE GEOMETRICS ON KY-89 IN ESTILL COUNTY FROM KY-1886 TO THE ESTILL/

CLARK COUNTY LINE. (2020CCR)

Type of Work: MAJOR WIDENING(O)

10-207.00 Parent#: 10-207.00 Length 2.62

Plan Year: 2018 Parent Year: 2018

Item#:

Item#:

FY TOTAL:

FUND	РΗ	2024	2025	2026	2027	2028	2029	2030	Phase Total
SPP	D	\$0	\$1,980,000	\$0	\$0	\$0	\$0	\$0	\$1,980,000
STP2	R	\$0	\$0	\$3,020,000	\$0	\$0	\$0	\$0	\$3,020,000
STP2	U	\$0	\$0	\$0	\$2,320,000	\$0	\$0	\$0	\$2,320,000
FY TOT	AL:	\$0	\$1,980,000	\$3,020,000	\$2,320,000	\$0	\$0	\$0	\$7,320,000

Fayette US-25 From MP 18.213 To 19.415 On NHS Description: LEXINGTON-GEORGETOWN;

NO

RECONSTRUCT/WIDEN US 25 FROM SPURR ROAD TO KEARNEY ROAD. (SECTION 1)

Type of Work: MAJOR WIDENING(O)

Length Bridge ID:

7-122.20 Parent#: 7-122.00 1.20 Plan Year: 2022 Parent Year: 2022

\$0

FUND PH 2024 2025 2026 2027 2028 2029 2030 **Phase Total** SPP R \$0 \$0 \$0 \$2,064,000 \$0 \$0 \$0 \$2,064,000 SPP U \$0 \$0 \$0 \$4,945,313 \$0 \$0 \$0 \$4,945,313 SPP С \$0 \$0 \$0 \$0 \$12,750,000 \$0 \$12,750,000 \$0

\$7,009,313

From MP 19.415 To 21.636 US-25 On NHS Description: LEXINGTON-GEORGETOWN; Fayette

\$0

NO

RECONSTRUCT/WIDEN US 25 FROM KEARNEY ROAD TO IRONWORKS ROAD.

\$0

\$19,759,313

(SECTION 2) (2022CCR)

\$12,750,000

Type of Work: MAJOR WIDENING

\$0

Bridge ID:

Item#: 7-122.30 Parent#: 7-122.00 Length

2022 Parent Year: 2.22 Plan Year: 2022

\$0

FUND	РΗ	2024	2025	2026	2027	2028	2029	2030	Phase Total
SPP	С	\$0	\$21,750,000	\$0	\$0	\$0	\$0	\$0	\$21,750,000
FY TOT	AL:	\$0	\$21,750,000	\$0	\$0	\$0	\$0	\$0	\$21,750,000

On NHS Description: DEDICATED FEDERAL-AID STP FUNDS **Fayette**

EARMARKED FOR LEXINGTON URBANIZED AREA AND SUBJECT TO MPO CONTROL FOR FY 2024 THROUGH FY 2030. (FUNDING SUBJECT TO FISCAL CONTRAINT PENDING

MPO TIP) (2020CCR)

Type of Work: MATCHED FED FUNDS(O)

7-227.14 Parent#: 7-227.14 Bridge ID: Item#: Length

2014 Plan Year: 2014 Parent Year:

FUND	РН	2024	2025	2026	2027	2028	2029	2030	Phase Total
SLX	С	\$7,700,000	\$7,800,000	\$7,800,000	\$7,800,000	\$7,800,000	\$7,800,000	\$7,800,000	\$54,500,000
FY TOT	AL:	\$7,700,000	\$7,800,000	\$7,800,000	\$7,800,000	\$7,800,000	\$7,800,000	\$7,800,000	\$54,500,000

Fayette

On NHS Description:

CONSTRUCT CITATION BOULEVARD FROM

RUSSELL CAVE ROAD TO NEWTOWN PIKE.

Type of Work: **NEW ROUTE**

Item#:

7-265.00 Parent#:

2024

2025

7-265.00 Length

2026

\$3,780,000

\$3,780,000

Bridge ID:

Plan Year:

STPF

FUND PH

FY TOTAL:

2022 Parent Year:

\$0

\$0

2022

\$0

\$0

2028 2029 2030 **Phase Total** \$0 \$0 \$0 \$3,780,000 \$0 \$0 \$0 \$3,780,000

Fayette

Jessamine KY-169

С

From MP 0.000 To 0.050

On NHS Description:

OPERATION OF VALLEY VIEW FERRY AT KY RIVER FOR FY 2025 THROUGH FY 2030.

NO

2027

(12CCR)(18CCR) (2020CCR)

FERRY OPERATION(P)

Item#

Madison

KY-169 7-357.17 Parent#:

From MP 12.411 To 12.449

\$0

\$0

7-357.17 Length

Bridge ID:

Type of Work:

Plan Year:

2014 Parent Year:

2014 0.09

FUND	РН	2024	2025	2026	2027	2028	2029	2030	Phase Total
SPP	С	\$0	\$519,792	\$519,792	\$519,792	\$519,792	\$519,792	\$519,792	\$3,118,752
FY TOT	AL:	\$0	\$519,792	\$519,792	\$519,792	\$519,792	\$519,792	\$519,792	\$3,118,752

YES

US-27 Fayette

From MP 8.520 To 8.691

On NHS Description:

REPLACE RJ CORMAN RAILROAD BRIDGE OVERPASS (MP 8.378), IMPROVE DRAINAGE

AND TYPICAL SECTION ON US 27 (NORTH BROADWAY)(12CCR)(14CCR)(16CCR) (18CCN) (2020CCR) (2022CCR)

Type of Work: RECONSTRUCTION

Item#: Plan Year:

7-412.00 Parent#: 2012 Parent Year: 7-412.00 Length 2012 0.17

Bridge ID:

FUND	РН	2024	2025	2026	2027	2028	2029	2030	Phase Total
NH	U	\$0	\$1,810,000	\$0	\$0	\$0	\$0	\$0	\$1,810,000
NH	С	\$0	\$0	\$12,180,000	\$0	\$0	\$0	\$0	\$12,180,000
FY TOT	ΓAL:	\$0	\$1,810,000	\$12,180,000	\$0	\$0	\$0	\$0	\$13,990,000

Fayette

US-27

From MP 8.520 To 8.691

On NHS Description:

YES

REPLACE RJ CORMAN RAILROAD BRIDGE OVERPASS (MP 8.378), IMPROVE DRAINAGE AND TYPICAL SECTION ON US 27 (NORTH BROADWAY)(12CCR)(14CCR)(16CCR) (18CCN) (2020CCR) (2022CCR)(FEDERAL RAISE GRANT FUNDING COMPONENT)

Type of Work:

RECONSTRUCTION

Item#: Plan Year:

7-412.10 Parent#: 2024 Parent Year:

7-412.00 Length 2024 0.17

Bridge ID:

FUND	РН	2024	2025	2026	2027	2028	2029	2030	Phase Total
KYD	С	\$0	\$0	\$8,120,000	\$0	\$0	\$0	\$0	\$8,120,000
FY TO	ΓAL:	\$0	\$0	\$8,120,000	\$0	\$0	\$0	\$0	\$8,120,000

Fayette

KY-4

From MP 13.195 To 14.508

On NHS Description:

REDUCE CONGESTION ON KY-4 (NEW

MAJOR WIDENING

YES

CIRCLE RD) FROM TRADE CENTER DR TO

WOODHILL DR.

Type of Work:

Bridge ID:

Item#:

7-438.00 Parent#:

7-438.00 Length

Plan Year: 2018 Parent Year: 2018 1.31

FUND	РН	2024	2025	2026	2027	2028	2029	2030	Phase Total
NH	R	\$0	\$0	\$2,200,000	\$0	\$0	\$0	\$0	\$2,200,000
NH	U	\$0	\$0	\$0	\$3,000,000	\$0	\$0	\$0	\$3,000,000
FY TOT	AL:	\$0	\$0	\$2,200,000	\$3,000,000	\$0	\$0	\$0	\$5,200,000

YES

Fayette KY-4 From MP 2.224 To 4.335

On NHS Description:

NEW CIRCLE RD: IMPROVE SAFETY AND **REDUCE CONGESTION FROM US-68**

(HARRODSBURG RD) TO US-60 (VERSAILLES RD). SEE SEGMENTS 2A & 2B IN AUGUST,

1998 ADVANCE PLANNING STUDY.

Type of Work:

Item#: Plan Year: 7-439.00 Parent#:

2018 Parent Year:

7-439.00 Length 2018 2.11

Bridge ID:

MINOR WIDENING(O)

FUND	РН	2024	2025	2026	2027	2028	2029	2030	Phase Total
NH	D	\$0	\$0	\$2,290,000	\$0	\$0	\$0	\$0	\$2,290,000
FY TOT	ΓAL:	\$0	\$0	\$2,290,000	\$0	\$0	\$0	\$0	\$2,290,000

YES

KY-4 Fayette

From MP 10.000 To 11.400

On NHS Description:

SAFETY IMPROVEMENTS TO NEW CIRCLE ROAD BETWEEN BOARDWALK AND BRYAN

STATION ROAD. - STATE FUNDED COMPONENT OF FEDERAL GRANT

RECEIVED IN LATE 2023.

Type of Work: SAFETY

Item#: 7-462.00 Parent#: 7-462.00 Length Bridge ID:

1.40 Plan Year: 2024 Parent Year: 2024

FUND	РН	2024	2025	2026	2027	2028	2029	2030	Phase Total
SPP	С	\$0	\$3,980,000	\$0	\$0	\$0	\$0	\$0	\$3,980,000
FY TOT	AL:	\$0	\$3,980,000	\$0	\$0	\$0	\$0	\$0	\$3,980,000

YES

Fayette KY-4 From MP 17.778 To 18.997

On NHS Description:

EVALUATE SOUND BARRIER LOCATIONS AND PRIORITY SECTIONS ALONG NEW CIRCLE ROAD (KY 4) BETWEEN TATES CREEK ROAD AND NICHOLASVILLE ROAD.

(14CCN)(18CCN) (2022CCR)

Type of Work: TRANSP ENHANCEMENT(P)

Item#:

7-8801.00 Parent#:

7-8801.00

Length

Bridge ID:

Plan Year: 2014 Parent Year:

2014 1.22

2025 2027 2029 2030 2024 2026 2028 FUND PH **Phase Total** SPP \$0 \$0 \$0 \$0 \$1,000,000 D \$1,000,000 \$0 \$0 С \$0 \$0 \$0 \$0 SPP \$0 \$6,500,000 \$0 \$6,500,000 **FY TOTAL:** \$0 \$1,000,000 \$6,500,000 \$0 \$0 \$0 \$0 \$7,500,000

NO

Fayette

KY-1927

From MP 0.000 To 1.145

On NHS Description:

IMPROVE LIBERTY ROAD FROM GRAFTONS MILL LANE TO NEW CIRCLE ROAD AND IMPROVE INTERSECTION WITH NEW CIRCLE

ROAD. (16CCN)(18CCR) (2020CCR)

(2022CCR)

Type of Work: MAJOR WIDENING

Item#: Plan Year: 7-8902.00 Parent#: 2016 Parent Year:

7-8902.00 Length 2016 1.15

FUND	РН	2024	2025	2026	2027	2028	2029	2030	Phase Total
STPF	С	\$0	\$0	\$0	\$11,610,000	\$0	\$0	\$0	\$11,610,000
FY TOT	AL:	\$0	\$0	\$0	\$11,610,000	\$0	\$0	\$0	\$11,610,000

KENTUCKY TRANSPORTATION CABINET SIX YEAR HIGHWAY PLAN

FY - 2024 THRU FY - 2030

From MP 115.200 To 117.665

On NHS Description: YES

Bridge ID:

REDUCE CONGESTION ON I-64/I-75 FROM NORTHERN SPLIT TO NEWTOWN PIKE (MP

115.200 - 117.665). SECTION 1

Type of Work: RECONSTRUCTION

Item#: 7-8909.10 Parent#: 7-8909.00 Length

Plan Year: 2022 Parent Year: 2022 2.47

Fayette

Item#:

I -75

FUND	РН	2024	2025	2026	2027	2028	2029	2030	Phase Total
NH	U	\$25,000	\$0	\$0	\$0	\$0	\$0	\$0	\$25,000
NH	С	\$0	\$25,000,000	\$0	\$0	\$0	\$0	\$0	\$25,000,000
FY TOT	AL:	\$25,000	\$25,000,000	\$0	\$0	\$0	\$0	\$0	\$25,025,000

I -75 From MP 111.000 To 112.900 On NHS Description: REDUCE CONGESTION ON I-64/I-75 FROM **Fayette** PARIS PIKE TO THE SOUTHERN SPLIT (MP YES

111.000 - 112.900). SECTION 3 (2022CCR)

Type of Work: RECONSTRUCTION

Item#: 7-8909.30 Parent#: 7-8909.00 Bridge ID: Length

Plan Year: 2022 Parent Year: 2022 1.90

FUND PH 2024 2025 2029 2030 2026 2027 2028 **Phase Total** \$37,700,000 NH С \$0 \$0 \$0 \$0 \$0 \$0 \$37,700,000 \$0 \$0 **FY TOTAL:** \$37,700,000 \$0 \$0 \$0 \$0 \$37,700,000

US-27 From MP 5.655 To 5.735 On NHS Description: CONSTRUCT A RIGHT TURN LANE HEADED Fayette WESTBOUND ON VIRGINIA AVE FROM US 27 YES

AND CONSTRUCT A BUS TURNOUT SOUTH

OF VIRGINIA AVE (2020CCN)

Type of Work: SAFETY(P)

Item#: 7-80112.00 Parent#: 7-80112.00 Length Bridge ID:

2020 Parent Year: 2020 0.08 Plan Year:

FUND	РН	2024	2025	2026	2027	2028	2029	2030	Phase Total
SPP	С	\$163,000	\$0	\$0	\$0	\$0	\$0	\$0	\$163,000
FY TO	TAL:	\$163,000	\$0	\$0	\$0	\$0	\$0	\$0	\$163,000

On NHS Description: **Fayette** US-60 From MP 12.410 To 16.370 ADDRESS CONGESTION AND IMPROVE SAFETY ON US 60 FROM MILEPOINT 12.41 NO

TO MILEPOINT 16.37 BY WIDENING AND MODERNIZING US 60 FROM THE END OF THE FOUR-LANE SECTION NEAR POLO CLUB

BLVD TO KY 859 (HALEY RD). (2020CCN) (2022CCR)

Type of Work: MINOR WIDENING(O)

7-80150.00 Parent#: 7-80150.00 Length Bridge ID:

3.96 Plan Year: 2020 Parent Year: 2020

FUND	РН	2024	2025	2026	2027	2028	2029	2030	Phase Total
SPP	R	\$0	\$1,400,000	\$0	\$0	\$0	\$0	\$0	\$1,400,000
SPP	U	\$0	\$0	\$1,410,000	\$0	\$0	\$0	\$0	\$1,410,000
SPP	С	\$0	\$0	\$0	\$0	\$18,230,000	\$0	\$0	\$18,230,000
FY TOT	AL:	\$0	\$1,400,000	\$1,410,000	\$0	\$18,230,000	\$0	\$0	\$21,040,000

KENTUCKY TRANSPORTATION CABINET SIX YEAR HIGHWAY PLAN

FY - 2024 THRU FY - 2030

YES

Fayette US-27 From MP 2.035 To 2.666 On NHS Description:

ACCESS MANAGEMENT IMPROVEMENT ON US 27 (NICHOLASVILLE RD) AT KY 4 (NEW

CIRCLE) INTERCHANGE. (2022CCN)

Type of Work: AIR QUALITY(P)

Item#:

7-80205.00 Parent#:

7-80205.00 Length **Bridge ID:**

Bridge ID:

Plan Year: 2022 Parent Year: 2022 0.63

FUND	РН	2024	2025	2026	2027	2028	2029	2030	Phase Total
SPP	D	\$1,000,000	\$0	\$0	\$0	\$0	\$0	\$0	\$1,000,000
SPP	R	\$0	\$0	\$2,500,000	\$0	\$0	\$0	\$0	\$2,500,000
SPP	U	\$0	\$0	\$0	\$2,500,000	\$0	\$0	\$0	\$2,500,000
SPP	С	\$0	\$0	\$0	\$0	\$15,000,000	\$0	\$0	\$15,000,000
FY TOT	AL:	\$1,000,000	\$0	\$2,500,000	\$2,500,000	\$15,000,000	\$0	\$0	\$21,000,000

Fayette On NHS Description:

ADDRESS CONGESTION AND IMPROVE SAFETY ON US 60 (WINCHESTER RD) AND MAN O' WAR BLVD (KY 1425 & CS 4524) CREATING AN ALTERNATIVE ROUTE BETWEEN SIR BARTON WAY (CS 2636) AND POLO CLUB BLVD (CS 2548) (2022CCN)

CONGESTION MITIGTN(O) Type of Work:

Item#: 7-80206.00 Parent#: 7-80206.00 Length

Plan Year: 2022 Parent Year: 2022

2024 2027 2028 2029 2030 FUND PH 2025 2026 **Phase Total** SPP D \$0 \$1,880,000 \$0 \$0 \$0 \$0 \$0 \$1,880,000 SPP R \$0 \$0 \$0 \$9.800.000 \$0 \$0 \$0 \$9,800,000 \$0 \$0 \$600,000 SPP U \$0 \$0 \$600,000 \$0 \$0 SPP С \$0 \$0 \$0 \$0 \$0 \$12,700,000 \$0 \$12,700,000 FY TOTAL: \$0 \$0 \$1,880,000 \$10,400,000 \$0 \$12,700,000 \$0 \$24,980,000

On NHS Description: PROVIDE A SAFE AND EFFICIENT Fayette

CONNECTION WITH ACCESS TO I-64 FROM **Fayette** US-60 From MP 11.000 To 13.300 NO

US 60 NEAR THE HAMBURG AREA. **Fayette KY-1425** From MP 0.000 To 1.429 YES (2022CCN)

Type of Work: NEW ROUTE(O)

Item#: 7-80207.00 Parent#: 7-80207.00 Length Bridge ID:

Plan Year: 2022 Parent Year: 2022 3.73

FUND PH 2024 2025 2026 2027 2028 2029 2030 **Phase Total** SPP Р \$310,000 \$0 \$0 \$0 \$0 \$0 \$0 \$310,000 \$0 \$0 **FY TOTAL:** \$310,000 \$0 \$0 \$0 \$0 \$310,000

KY-32 From MP 12.898 To 17.452 SAFETY IMPROVEMENTS AND PAVEMENT **Fleming** On NHS Description: REHAB EAST OF FLEMINGSBURG BYPASS NO

TO KY 156. (2020CCN) (2022CCR)

Type of Work: SAFETY

Item#: 9-8903.00 Parent#: 9-8903.00 Bridge ID: Length

2016 Parent Year: 2016 4.55 Plan Year:

FUND	PH	2024	2025	2026	2027	2028	2029	2030	Phase Total
SPP	С	\$0	\$0	\$16,200,000	\$0	\$0	\$0	\$0	\$16,200,000
FY TOT	AL:	\$0	\$0	\$16,200,000	\$0	\$0	\$0	\$0	\$16,200,000

Phase Total

KENTUCKY TRANSPORTATION CABINET SIX YEAR HIGHWAY PLAN FY - 2024 THRU FY - 2030

NO

2027

NO

KY-801 **Fleming** KY-801 Rowan

From MP 0.000 To 0.912 From MP 15.610 To 17.011 On NHS Description:

WIDEN KY 801 FROM NEAR MMRC

REGIONAL PARK TO KY 158 IN FLEMING CO.

2030

(16CCN)(18CCN) (2020CCR) (2022CCR)

(INCLUDES 9-80104)

2029

Type of Work: MAJOR WIDENING(O)

Bridge ID:

2028

Item#: 9-8915.00 Parent#: 9-8915.00 Length

2025

Plan Year: FUND PH

STP2

STP2

FY TOTAL:

2016 Parent Year:

\$0

2016 2.31

2026

\$26,180,000	\$0	\$0	\$0	\$14,550,000	\$5,000,000	\$0
\$19,550,000	\$0	\$0	\$0	\$14,550,000	\$5,000,000	\$0
\$6,630,000	\$0	\$0	\$0	\$0	\$0	\$0

KY-11 **Fleming**

U

С

2024

\$6,630,000

\$6,630,000

From MP 10.800 To 11.100

On NHS Description:

CONSTRUCT TURN LANES AT PROPOSED NEW SCHOOL, LAVEC CENTER, CENTRAL

OFFICE, AND BUS GARAGE.

Type of Work: SAFETY

Bridge ID:

Plan Year:

Item#:

9-9020.00 Parent#:

2024 Parent Year:

9-9020.00

Length 2024 0.30

FUND	РН	2024	2025	2026	2027	2028	2029	2030	Phase Total
SPP	D	\$0	\$350,000	\$0	\$0	\$0	\$0	\$0	\$350,000
SPP	R	\$0	\$25,000	\$0	\$0	\$0	\$0	\$0	\$25,000
SPP	U	\$0	\$0	\$350,000	\$0	\$0	\$0	\$0	\$350,000
SPP	С	\$0	\$0	\$1,000,000	\$0	\$0	\$0	\$0	\$1,000,000
FY TOT	AL:	\$0	\$375,000	\$1,350,000	\$0	\$0	\$0	\$0	\$1,725,000

NO

Fleming KY-32 **KY-32** Rowan

From MP 27.893 To 28.293 From MP 0.000 To 0.300

On NHS Description:

IMPROVE SAFETY AND SIGHT DISTANCE ON KY-32 BEGINNING AT 0.4 MILES WEST OF

FLEMING/ROWAN CO LINE AND ENDING 0.3 MILES EAST OF THE LINE.(18CCN) (2020CCR)

(2022CCR)

Type of Work: SAFETY(P)

Bridge ID:

Item#: Plan Year:

SPP

SPP

SPP

FUND PH

R

U

С

9-80051.00 Parent#: 2018 Parent Year:

\$0

\$0

\$0

\$0

2024

9-80051.00 2018

2026

Length 0.70

\$0

\$0

\$0

\$0

2027 2028 2029 2030 **Phase Total** \$0 \$0 \$0 \$0 \$1,580,000 \$0 \$0 \$0 \$0 \$1,880,000 \$7,560,000 \$0 \$0 \$0 \$7,560,000

\$0

Fleming

FY TOTAL:

KY-57

From MP 1.876 To 9.183

\$0

2025

\$1,580,000

\$1,880,000

\$3,460,000

On NHS Description:

\$7.560.000

NO

\$0

RECONSTRUCT KY 57 TO PROVIDE BETTER HORIZONTAL AND VERTICAL ALIGNMENT, WIDER SHOULDERS, AND EXTEND CLEAR

\$0

\$11.020.000

ZONES (2020CCN) (2022CCR)

Type of Work:

RECONSTRUCTION(O)

Item#: Plan Year: 9-80103.00 Parent#: 2020 Parent Year: 9-80103.00 2020

Length 7.31

FUND	РН	2024	2025	2026	2027	2028	2029	2030	Phase Total
SPP	R	\$0	\$0	\$10,350,000	\$0	\$0	\$0	\$0	\$10,350,000
SPP	U	\$0	\$0	\$0	\$0	\$8,700,000	\$0	\$0	\$8,700,000
SPP	С	\$0	\$0	\$0	\$0	\$0	\$0	\$86,800,000	\$86,800,000
FY TOT	AL:	\$0	\$0	\$10,350,000	\$0	\$8,700,000	\$0	\$86,800,000	\$105,850,000

\$350,000

KENTUCKY TRANSPORTATION CABINET SIX YEAR HIGHWAY PLAN FY - 2024 THRU FY - 2030

NO

2027

YES

Floyd KY-680 From MP 13.900 To 15.160

On NHS Description:

PERFORM A PLANNING STUDY TO

DETERMINE NEEDED SAFETY

IMPROVEMENTS FROM MP 13.9 TO US 23.

Type of Work: **PLANNING**

\$0

Item#:

12-165.00 Parent#:

\$0

\$0

12-165.00 Length Bridge ID:

Plan Year: FUND PH

SPP

FY TOTAL:

2024 Parent Year:

2024

2024 1.26

2026

\$0

\$0

2028 2029 2030 **Phase Total** \$0 \$0 \$0 \$0 \$350,000

\$0

US-23 Floyd

Ρ

From MP 12.775 To 13.775

2025

\$350,000

\$350,000

On NHS Description:

\$0

IMPROVE SAFETY AND ACCESS ON US-23

\$0

BETWEEN KY-80 AND KY-3384.(12CCR)

Type of Work:

MAJOR WIDENING

Item# Plan Year: 12-191.00 Parent#:

2012 Parent Year:

12-191.00 Length 2012 1.00

Bridge ID:

FUND	РН	2024	2025	2026	2027	2028	2029	2030	Phase Total
NH	С	\$0	\$0	\$2,900,000	\$0	\$0	\$0	\$0	\$2,900,000
FY TO	TAL:	\$0	\$0	\$2,900,000	\$0	\$0	\$0	\$0	\$2,900,000

NO

2027

YES

KY-979 Floyd

From MP 12.398 To 13.950

On NHS Description:

SPOT IMPROVEMENTS FROM BRANHAM'S

CREEK TO JOHN M. STUMBO SCHOOL. (12CCR)(16CCR) (2020CCR) (2022CCR)

Type of Work:

SPOT IMPROVEMENTS

Item#: Plan Year:

SPP

FUND PH

С

12-195.00 Parent#:

2024

2012 Parent Year:

\$0

\$0

2025

\$9,005,000

\$9,005,000

12-195.00 Length

2026

2012 1.55

\$0

\$0

Bridge ID:

Phase Total	2030	2029	2028
\$9,005,000	\$0	\$0	\$0
\$9,005,000	\$0	\$0	\$0

Franklin

FY TOTAL:

I -64

From MP 53.110 To 57.860

On NHS Description:

\$0

\$0

IMPROVE SAFETY, TRUCK MOBILITY, AND REDUCE CONGESTION ALONG I-64 FROM DIRECTLY EAST OF US-127 TO US-60 SOUTH OF FRANKFORT, INCLUDING KY RIVER

BRIDGES.

Type of Work:

RECONSTRUCTION

Item#: Plan Year: 5-551.00 Parent#:

2018 Parent Year:

5-551.00

2018

Length

4.75

Bridge ID:

FUND	PH	2024	2025	2026	2027	2028	2029	2030	Phase Total
NH	D	\$1,500,000	\$0	\$0	\$0	\$0	\$0	\$0	\$1,500,000
NH	R	\$0	\$0	\$750,000	\$0	\$0	\$0	\$0	\$750,000
NH	U	\$0	\$0	\$300,000	\$0	\$0	\$0	\$0	\$300,000
NH	С	\$0	\$0	\$0	\$0	\$20,000,000	\$40,000,000	\$45,000,000	\$105,000,000
FY TOT	AL:	\$1,500,000	\$0	\$1,050,000	\$0	\$20,000,000	\$40,000,000	\$45,000,000	\$107,550,000

Franklin PS-1212 Franklin PS-1213 From MP 0.000 To 0.235 From MP 0.000 To 0.303 On NHS Description: NO

EXTENSION OF VANDALAY DRIVE BACKAGE ROAD FROM WESTRIDGE DRIVE TO THE EAST-WEST CONNECTOR ROAD (KY 676) IN

PARTNERSHIP WITH THE CITY OF FRANKFORT, KENTUCKY. (2022BOP)

Type of Work: NEW ROUTE(O)

Item#: Plan Year:

5-586.00 Parent#: 2024 Parent Year:

5-80212.00 Length 2024 0.54

F	UND	РН	2024	2025	2026	2027	2028	2029	2030	Phase Total
	SPP	С	\$0	\$0	\$2,000,000	\$0	\$0	\$0	\$0	\$2,000,000
F	ү тот	AL:	\$0	\$0	\$2,000,000	\$0	\$0	\$0	\$0	\$2,000,000

Franklin I -64 From MP 46.303 To 47.700 WIDEN I-64 TO 6 LANES FROM KY-395 TO On NHS Description: KY-151 I -64 From MP 43.330 To 46.303 YES Shelby

RECONSTRUCTION Type of Work:

Item#: 5-2035.02 5-2035.40 Parent#: **Bridge ID:**

Length Plan Year: 2006 Parent Year: 2006 4.37

2024 2025 2026 2027 2028 2029 2030 **FUND** PH **Phase Total** \$0 \$0 \$1,040,000 \$0 \$0 \$0 \$0 \$1,040,000 NH D R \$0 \$0 \$0 \$0 \$250,000 \$0 \$0 \$250,000 NH \$0 \$250,000 NH U \$0 \$0 \$0 \$0 \$250,000 \$0 \$0 **FY TOTAL:** \$0 \$1,040,000 \$0 \$500,000 \$0 \$0 \$1,540,000

Franklin US-60 From MP 0.000 To 0.285 On NHS Description: ADD A TURN LANE AT THE INTERSECTION

OF KY 676 AND US 60 (2020CCN)

CONGESTION MITIGTN(O) Type of Work: Bridge ID:

5-80105.00 Parent#: 5-80105.00 Length Item#: Plan Year: 2020 Parent Year: 2020 0.29

2022 Parent Year:

Plan Year:

2030 FUND PH 2024 2025 2026 2027 2028 2029 **Phase Total** \$160,000 \$0 \$160,000 SPP D \$0 \$0 \$0 \$0 \$0 SPP R \$150,000 \$0 \$0 \$0 \$0 \$0 \$150,000 \$0 SPP U \$0 \$100.000 \$0 \$0 \$0 \$0 \$0 \$100,000 SPP С \$0 \$0 \$0 \$0 \$0 \$1,600,000 \$0 \$1,600,000 **FY TOTAL:** \$160,000 \$250,000 \$1,600,000 \$0 \$0 \$0 \$0 \$2,010,000

Franklin **US-127** From MP 4.420 To 6.100 On NHS Description: IMPROVE SAFETY AND REDUCE

CONGESTION ON US 127 IN FRANKFORT YES

FROM I-64 TO US 60 (2022CCN)

Type of Work: CONGESTION MITIGTN(O)

1.68

5-80201.00 Parent#: 5-80201.00 Item#: Lenath **Bridge ID:**

2022

FUND PH 2024 2025 2026 2027 2028 2029 2030 **Phase Total** NH Ρ \$470,000 \$0 \$0 \$0 \$0 \$0 \$0 \$470,000 \$0 \$0 NH D \$0 \$2,000,000 \$0 \$0 \$0 \$2,000,000 \$0 \$0 SPP R \$5,500,000 \$0 \$0 \$0 \$0 \$5,500,000 SPP \$0 \$0 \$0 \$0 \$3,400,000 U \$0 \$3,400,000 \$0 SPP С \$0 \$0 \$0 \$0 \$0 \$0 \$13,100,000 \$13,100,000 **FY TOTAL:** \$470,000 \$7.500.000 \$3,400,000 \$13,100,000 \$0 \$0 \$0 \$24,470,000

Franklin PROVIDE A NEW ROADWAY FROM THE I-64 On NHS Description: WB OFF-RAMP AT US 127 TO THE EAST-Franklin **KY-676** From MP 0.000 To 5.287 YFS

WEST CONNECTOR (KY 676) TO REDUCE Franklin **US-127** From MP 4.471 To 5.208 CONGESTION, IMPROVE SAFETY AND

ENHANCE MOBILITY. (2022CCN)

Type of Work: NEW ROUTE(O)

5-80212.00 Parent#: 5-80212.00 Item#: Length Bridge ID: Plan Year: 2022 Parent Year: 2022 6.02

2029 2030 2024 2025 2026 2027 2028 FUND PH **Phase Total** \$1,110,000 **STPF** \$0 \$0 \$0 \$0 \$0 R \$0 \$1,110,000 \$710,000 \$0 \$0 STPF U \$0 \$0 \$0 \$0 \$710,000 STPF С \$0 \$0 \$4,000,000 \$12,630,000 \$0 \$0 \$0 \$16,630,000 **FY TOTAL:** \$1,820,000 \$0 \$4,000,000 \$12,630,000 \$0 \$0 \$0 \$18,450,000

Fulton JC-9003 From MP 0.000 To 1.660

On NHS Description: IMPROVE THE PURCHASE PARKWAY AT THE YES

KENTUCKY/TENNESSEE LINE TO

SOUTHWEST OF THE US-51 INTERCHANGE. (I-69 CORRIDOR IMPROVEMENT) (2022CCR)

Type of Work: RECONSTRUCTION

Item#: 1-25.00 Parent#: 1-25.00 Bridge ID: Length

Plan Year: 2014 Parent Year: 2014 1.66

FUND	РΗ	2024	2025	2026	2027	2028	2029	2030	Phase Total
NH	R	\$2,500,000	\$0	\$0	\$0	\$0	\$0	\$0	\$2,500,000
NH	U	\$1,000,000	\$0	\$0	\$0	\$0	\$0	\$0	\$1,000,000
NH	С	\$0	\$12,000,000	\$0	\$0	\$0	\$0	\$0	\$12,000,000
FY TOT	AL:	\$3,500,000	\$12,000,000	\$0	\$0	\$0	\$0	\$0	\$15,500,000

KY-1354 From MP 0.000 To 0.100 OPERATION OF HICKMAN FERRY AT **Fulton** On NHS Description:

MISSISSIPPI RIVER FOR FY 2025 THROUGH NO

FY 2030. (12CCR) (2020CCR)

FERRY OPERATION(P) Type of Work: Bridge ID:

Item#: 1-320.17 Parent#: 1-320.17 Length

Plan Year: 2014 Parent Year: 2014 0.10

FUND	РН	2024	2025	2026	2027	2028	2029	2030	Phase Total
SPP	С	\$0	\$144,000	\$144,000	\$144,000	\$144,000	\$144,000	\$144,000	\$864,000
FY TO	ΓAL:	\$0	\$144,000	\$144,000	\$144,000	\$144,000	\$144,000	\$144,000	\$864,000

From MP 2.250 To 2.288 On NHS Description: SAFETY IMPROVEMENT AT INTERSECTION **Fulton** KY-1099

OF KY-1099 AND KY-125. (14CCN)(18CCN) NO

(2022CCR)

Type of Work: SAFETY

Item#: 1-8853.00 Parent#: 1-8853.00 Bridge ID: Length

Plan Year: 2014 Parent Year: 2014 0.04

2016 Parent Year:

Plan Year:

FUND	РН	2024	2025	2026	2027	2028	2029	2030	Phase Total
STP2	С	\$2,500,000	\$0	\$0	\$0	\$0	\$0	\$0	\$2,500,000
FY TOT	AL:	\$2,500,000	\$0	\$0	\$0	\$0	\$0	\$0	\$2,500,000

Gallatin I -71 From MP 62.000 To 64.000 On NHS Description: IMPROVE GEOMETRICS ON I-71 FROM

US-127 TO MP 64. (16CCN)(18CCR) YES

Type of Work: RECONSTRUCTION(O)

2.00

Bridge ID: Item#: 6-8910.00 Parent#: 6-8910.00 Length

2016

FUND	РН	2024	2025	2026	2027	2028	2029	2030	Phase Total
NH	R	\$0	\$1,740,000	\$0	\$0	\$0	\$0	\$0	\$1,740,000
NH	U	\$0	\$0	\$570,000	\$0	\$0	\$0	\$0	\$570,000
NH	С	\$0	\$0	\$0	\$10,000,000	\$20,000,000	\$12,000,000	\$0	\$42,000,000
FY TOT	AL:	\$0	\$1,740,000	\$570,000	\$10,000,000	\$20,000,000	\$12,000,000	\$0	\$44,310,000

YES

Garrard US-27

From MP 5.199 To 10.331

On NHS Description:

IMPROVE US-27 FROM WEST LANCASTER

BYPASS TO KY-34. (2006BOPC) (16CCN)

(18CCR) (2020CCR)

RECONSTRUCTION Type of Work:

Item#: Plan Year: 7-196.30 2016 Parent Year:

2016 5.13 lge ID:

0	Parent#:	7-196.01	Length	Bridg

FUND	РН	2024	2025	2026	2027	2028	2029	2030	Phase Total
NH	R	\$0	\$4,560,000	\$0	\$0	\$0	\$0	\$0	\$4,560,000
NH	U	\$0	\$0	\$4,080,000	\$0	\$0	\$0	\$0	\$4,080,000
NH	С	\$0	\$0	\$0	\$0	\$29,000,000	\$0	\$0	\$29,000,000
FY TOT	AL:	\$0	\$4,560,000	\$4,080,000	\$0	\$29,000,000	\$0	\$0	\$37,640,000

Garrard Lincoln

On NHS Description:

WEST LANCASTER BYPASS FROM NORTH

OF LANCASTER TO BELL STREET AT

STANFORD, KY.

NEW ROUTE Type of Work:

Item#: 7-196.50 Parent#:

Plan Year:

7-196.00 Length

Bridge ID:

2024 2024 Parent Year:

FUND	РН	2024	2025	2026	2027	2028	2029	2030	Phase Total
NH	D	\$0	\$0	\$1,800,000	\$2,950,000	\$0	\$0	\$0	\$4,750,000
NH	R	\$0	\$0	\$0	\$0	\$0	\$11,575,000	\$0	\$11,575,000
NH	U	\$0	\$0	\$0	\$0	\$0	\$10,500,000	\$0	\$10,500,000
FY TOT	AL:	\$0	\$0	\$1,800,000	\$2,950,000	\$0	\$22,075,000	\$0	\$26,825,000

Grant US-25 From MP 19.400 To 23.200

On NHS Description:

UPDATING US-25 FROM KY 1994 TO KY 491

NORTH JUNCTION. (2022CCN)

Type of Work: RECONSTRUCTION(O)

Bridge ID:

Item#: Plan Year: 6-80216.00 Parent#:

2022 Parent Year:

6-80216.00

2022 3.80

Length

NO

FUND	РН	2024	2025	2026	2027	2028	2029	2030	Phase Total
SPP	R	\$0	\$0	\$4,600,000	\$0	\$0	\$0	\$0	\$4,600,000
SPP	U	\$0	\$0	\$0	\$3,360,000	\$0	\$0	\$0	\$3,360,000
SPP	С	\$0	\$0	\$0	\$0	\$36,000,000	\$0	\$0	\$36,000,000
FY TOT	AL:	\$0	\$0	\$4,600,000	\$3,360,000	\$36,000,000	\$0	\$0	\$43,960,000

NO

Graves

KY-303

From MP 16.030 To 16.853

On NHS Description:

WIDEN KY 303 FROM MP 16.034 (EAST

FARTHING ST) TO MP 16.807 (CHARLES DR)

(2020CCN) (2022CCR)

Type of Work: MINOR WIDENING

Item#:

1-80103.00 Parent#:

1-80103.00

Length

Bridge ID:

Plan Year: 2020 Parent Year: 2020 0.82

FUND	РΗ	2024	2025	2026	2027	2028	2029	2030	Phase Total
SPP	R	\$0	\$4,200,000	\$0	\$0	\$0	\$0	\$0	\$4,200,000
SPP	U	\$0	\$0	\$3,640,000	\$0	\$0	\$0	\$0	\$3,640,000
SPP	С	\$0	\$0	\$0	\$0	\$5,600,000	\$0	\$0	\$5,600,000
FY TOT	AL:	\$0	\$4,200,000	\$3,640,000	\$0	\$5,600,000	\$0	\$0	\$13,440,000

Phase Total

\$4,200,000

\$2,700,000

\$19,440,000

\$26,340,000

\$0

\$0

\$0

\$0

KENTUCKY TRANSPORTATION CABINET SIX YEAR HIGHWAY PLAN

FY - 2024 THRU FY - 2030

NO

Graves **KY-131** From MP 0.000 To 4.555

\$0

\$0

2022 Parent Year:

On NHS Description:

WIDEN KY 131 FROM MP 0 (KY 58) TO MP

4.555 (KY 483) (2020CCN) (2022CCR)

MINOR WIDENING(O) Type of Work:

Item#: Plan Year:

1-80104.00 Parent#:

1-80104.00 Length

Bridge ID:

PI	an Ye	ar:	2020 Pa	rent Year:	2020 4.56				
F	UND	РН	2024	2025	2026	2027	2028	2029	2030
;	SPP	R	\$0	\$4,200,000	\$0	\$0	\$0	\$0	
;	SPP	U	\$0	\$0	\$2,700,000	\$0	\$0	\$0	

\$0

3.44

\$2,700,000

KY-121 **Graves**

С

SPP

FY TOTAL:

From MP 5.499 To 8.938

\$4,200,000

\$0

On NHS Description:

\$0

\$0

UPGRADE/WIDEN KY 121 BYPASS IN

\$0

\$0

MAYFIELD TO FOUR LANES. (2022CCN)

MAJOR WIDENING(O) Type of Work:

\$19,440,000

\$19,440,000

Item#: Plan Year: 1-80202.00 Parent#:

1-80202.00 2022

Length

Bridge ID:

FUND	РН	2024	2025	2026	2027	2028	2029	2030	Phase Total
SPP	R	\$0	\$270,000	\$0	\$0	\$0	\$0	\$0	\$270,000
SPP	U	\$0	\$520,000	\$0	\$0	\$0	\$0	\$0	\$520,000
SPP	С	\$0	\$0	\$0	\$10,800,000	\$0	\$0	\$0	\$10,800,000
FY TOT	٠١٨.	\$0	\$790,000	\$0	\$10,800,000	\$0	\$0	\$0	\$11 590 000

NO

YES

US-62 Grayson

From MP 24.200 To 25.500

On NHS Description:

IMPROVE US 62 FROM JUST EAST OF

BEEHIVE CURVE TO KY224. CONSTRUCTION

SEGMENT 2.

Type of Work: MINOR WIDENING

Item#:

4-8502.20 Parent#:

4-8502.00

Length

Bridge ID:

Plan Year:

2018 Parent Year:

2018 1.30

FUND	РΗ	2024	2025	2026	2027	2028	2029	2030	Phase Total
SPP	С	\$0	\$0	\$7,560,000	\$0	\$0	\$0	\$0	\$7,560,000
FY TOT	AL:	\$0	\$0	\$7,560,000	\$0	\$0	\$0	\$0	\$7,560,000

Grayson

On NHS Description:

EXTEND THE WILLIAM THOMASON BYWAY

(KY 3155) FROM THE SOUTHERN

INTERSECTION AT KY 259 WESTERLY TO KY 54. (16CCN)(18CCN)(2020CCR) (2022CCR)

NEW ROUTE(O) Type of Work:

Item#: Plan Year: 4-8954.00 Parent#:

2016 Parent Year:

4-8954.00 Length

0.00 2016

FUND	РН	2024	2025	2026	2027	2028	2029	2030	Phase Total
SPP	С	\$0	\$15,000,000	\$0	\$0	\$0	\$0	\$0	\$15,000,000
FY TOT	AL:	\$0	\$15,000,000	\$0	\$0	\$0	\$0	\$0	\$15,000,000

Grayson

On NHS Description:

ADDRESS CONNECTIVITY, MOBILITY, AND

SAFETY CONCERNS ON THE WEST SIDE OF

LEITCHFIELD FROM KY 54 TO THE NORTHERN INTERSECTION OF KY 259 AND

KY 3155 (2020CCN) (2022CCR)

AIR QUALITY(P)

Type of Work:

4-80100.00 Parent#: 4-80100.00 Length

Plan Year:

FY TOTAL:

Item#:

2020 Parent Year:

\$0

2020

0.00

Bridge ID:

FUND PH 2024 2025 2026 2027 2028 2029 2030 **Phase Total** SPP D \$0 \$2,000,000 \$0 \$0 \$0 \$0 \$0 \$2,000,000 SPP R \$0 \$0 \$5,720,000 \$0 \$0 \$0 \$0 \$5,720,000 SPP U \$0 \$0 \$0 \$0 \$0 \$2,700,000 \$0 \$2,700,000 SPP С \$0 \$0 \$0 \$0 \$20,880,000 \$0 \$0 \$20,880,000

\$2,700,000

KY-259 Grayson

From MP 9.217 To 11.761

\$2,000,000

On NHS Description:

ADDRESS SAFETY, GOMETRIC

\$0

NO

DEFICIENCIES, AND MAINTENANCE ISSUES ALONG KY 259 FROM BEAR CREEK ROAD

\$0

\$31,300,000

(MP 9.217) TO THE NORTHERN

INTERSECTION OF BLOOMINGTON ROAD

(MP 11.761) SOUTH OF LEITCHFIELD

(2020CCN) (2022CCR)

Type of Work: SAFETY(P)

\$20,880,000

Item#: Plan Year:

4-80101.00 Parent#:

2020 Parent Year:

4-80101.00 Length

2020 2.54

\$5,720,000

Bridge ID:

FUND	РН	2024	2025	2026	2027	2028	2029	2030	Phase Total
SPP	D	\$1,690,000	\$0	\$0	\$0	\$0	\$0	\$0	\$1,690,000
SPP	R	\$0	\$0	\$1,990,000	\$0	\$0	\$0	\$0	\$1,990,000
SPP	U	\$0	\$0	\$0	\$3,030,000	\$0	\$0	\$0	\$3,030,000
SPP	С	\$0	\$0	\$0	\$0	\$14,790,000	\$0	\$0	\$14,790,000
FY TOT	AL:	\$1,690,000	\$0	\$1,990,000	\$3,030,000	\$14,790,000	\$0	\$0	\$21,500,000

Grayson CS-1136 From MP 0.585 To 0.961

On NHS Description:

NO

ADDRESS SAFETY AND TURN MOVEMENTS ALONG WALLACE AVENUE (CS 1136) IN LEITCHFIELD FROM THE INTERSECTION WITH EAST CARROLL GIBSON BLVD TO THE WILLIAM THOMASON BYWAY (2020CCN)

Type of Work: SAFETY(P)

Item#: Plan Year: 4-80150.00 Parent#: 2020 Parent Year:

4-80150.00 2020

Length 0.38

FUND	РН	2024	2025	2026	2027	2028	2029	2030	Phase Total
SPP	D	\$0	\$560,000	\$0	\$0	\$0	\$0	\$0	\$560,000
SPP	R	\$0	\$0	\$750,000	\$0	\$0	\$0	\$0	\$750,000
SPP	U	\$0	\$0	\$560,000	\$0	\$0	\$0	\$0	\$560,000
SPP	С	\$0	\$0	\$0	\$2,800,000	\$0	\$0	\$0	\$2,800,000
FY TOT	AL:	\$0	\$560,000	\$1,310,000	\$2,800,000	\$0	\$0	\$0	\$4,670,000

NO

US-68 Green From MP 0.000 To 0.700 Metcalfe **US-68** From MP 18.820 To 20.016

On NHS Description:

HORIZONTAL AND VERTICAL ALIGNMENT SPOT IMPROVEMENT ON US 68 IN

METCALFE AND GREEN COUNTIES, NORTH

OF EDMONTON, BETWEEN THE

INTERSECTIONS OF US 68/745 AND US 68/KY

729. (2020BOP)

Type of Work: SPOT IMPROVEMENTS(O)

Bridge ID:

Bridge ID:

Item#: 3-8706.20 Parent#: 3-8706.00 Length

2022 Parent Year: 2022 1.90 Plan Year:

FUND	РН	2024	2025	2026	2027	2028	2029	2030	Phase Total
SPP	С	\$0	\$8,970,000	\$0	\$0	\$0	\$0	\$0	\$8,970,000
FY TOT	AL:	\$0	\$8,970,000	\$0	\$0	\$0	\$0	\$0	\$8,970,000

Green US-68 From MP 6.425 To 9.985 On NHS Description: ADDRESS SAFETY, GEOMETRIC

NO

DEFICIENCIES AND MAINTENANCE ISSUES ALONG US 68 FROM THE METCALFE COUNTY LINE (MP 0.000) TO 1600 FEET WEST OF SOUTH THURLOW ROAD (MP

9.682) (2020CCN) (2022CCR)

AIR QUALITY(P) Type of Work:

Item#: 4-397.11 Parent#: 4-397.00 Length

Plan Year: 2020 Parent Year: 2020 3.56

FUND	РН	2024	2025	2026	2027	2028	2029	2030	Phase Total
STP2	D	\$0	\$1,040,000	\$0	\$0	\$0	\$0	\$0	\$1,040,000
SPP	R	\$0	\$0	\$2,880,000	\$0	\$0	\$0	\$0	\$2,880,000
SPP	U	\$0	\$0	\$3,770,000	\$0	\$0	\$0	\$0	\$3,770,000
SPP	С	\$0	\$0	\$0	\$0	\$13,640,000	\$0	\$0	\$13,640,000
FY TOT	AL:	\$0	\$1,040,000	\$6,650,000	\$0	\$13,640,000	\$0	\$0	\$21,330,000

On NHS Description: CONSTRUCT NEW CONNECTOR ON THE Green

EAST SIDE OF GREENSBURG BEGINNING NEAR THE US-61 AND US-68 INTERSECTION SOUTH OF TOWN AND EXTENDING TO KY

3535 ON THE NORTH SIDE OF

GREENSBURG. (2020CCR) (2022CCR)

Type of Work: NEW ROUTE(O)

Item#: 4-398.00 Parent#: 8-8711.00 Length Bridge ID:

Plan Year: 2016 Parent Year: 2016 0.00

FUND	РΗ	2024	2025	2026	2027	2028	2029	2030	Phase Total
SPP	R	\$0	\$0	\$4,240,000	\$0	\$0	\$0	\$0	\$4,240,000
SPP	U	\$0	\$0	\$0	\$3,030,000	\$0	\$0	\$0	\$3,030,000
SPP	С	\$0	\$0	\$0	\$0	\$27,280,000	\$0	\$0	\$27,280,000
FY TOT	AL:	\$0	\$0	\$4,240,000	\$3,030,000	\$27,280,000	\$0	\$0	\$34,550,000

Green KY-61 From MP 11.113 To 13.500 On NHS Description: IMPROVE SAFETY AND MOBILITY ON KY-61 FROM PITMAN CREEK BRIDGE TO JUST NO

NORTH OF KY323. (12CCN)(14CCR)(16CCR)

(2020CCR) (2022CCR)

Type of Work: MAJOR WIDENING

Bridge ID:

Item#: 4-8712.00 Parent#: 8-8712.00 Length

Plan Year: 2014 Parent Year: 2014 2.39

FUND	РН	2024	2025	2026	2027	2028	2029	2030	Phase Total
STPF	С	\$0	\$0	\$0	\$0	\$9,520,000	\$0	\$0	\$9,520,000
FY TOT	AL:	\$0	\$0	\$0	\$0	\$9,520,000	\$0	\$0	\$9,520,000

NO

KY-88 Green

From MP 8.996 To 11.232

On NHS Description:

SPOT IMPROVEMENTS & IMPROVE EXISTING ALIGNMENT ON KY 88 FROM 0.20 MILES WEST OF AKIN NARROWS OF PITMAN RD (MP 8.996) TO KY 61 (MP 11.232). (14CCN)

(16CCR)(18CCN) (2020CCR) (2022CCR)

Type of Work: SPOT IMPROVEMENTS(O)

4-8853.00 Parent#: 4-8853.00 Length Bridge ID:

Item#: Plan Year: 2014 Parent Year: 2014 2.24

FUND	РΗ	2024	2025	2026	2027	2028	2029	2030	Phase Total
SPP	D	\$0	\$1,080,000	\$0	\$0	\$0	\$0	\$0	\$1,080,000
SPP	R	\$0	\$0	\$0	\$5,400,000	\$0	\$0	\$0	\$5,400,000
SPP	U	\$0	\$0	\$0	\$2,700,000	\$0	\$0	\$0	\$2,700,000
SPP	С	\$0	\$0	\$0	\$0	\$11,520,000	\$0	\$0	\$11,520,000
FY TOT	AL:	\$0	\$1,080,000	\$0	\$8,100,000	\$11,520,000	\$0	\$0	\$20,700,000

US-68 Green **US-68** Taylor

From MP 14.260 To 18.380

On NHS Description:

IMPROVE SAFETY AND PASSING

OPPORTUNITIES ALONG US 68 FROM KY 61 From MP 0.000 To 4.000 NO IN GREEN COUNTY TO KY 323 IN TAYLOR

COUNTY. (2020CCN) (2022CCR)

Type of Work: SAFETY(P)

4-80102.00 4-80102.00 Parent#: Bridge ID: Item#: Length

Plan Year: 2020 Parent Year: 2020 8.12

FUND	РΗ	2024	2025	2026	2027	2028	2029	2030	Phase Total
SPP	R	\$50,000	\$0	\$0	\$0	\$0	\$0	\$0	\$50,000
SPP	U	\$500,000	\$0	\$0	\$0	\$0	\$0	\$0	\$500,000
SPP	С	\$0	\$15,600,000	\$0	\$0	\$0	\$0	\$0	\$15,600,000
FY TOT	AL:	\$550,000	\$15,600,000	\$0	\$0	\$0	\$0	\$0	\$16,150,000

NO

Green **KY-210** KY-210 Larue Taylor KY-210

From MP 0.000 To 0.750 From MP 6.994 To 16.613 From MP 0.000 To 14.148 On NHS Description:

ADDRESS SAFETY BY IMPROVING EXISTING ALIGNMENT IN SPOTS AND ADD PASSING

LANES ALONG KY 210 FROM

CAMPBELLSVILLE TO HODGENVILLE. MILEPOINTS 0-14.148 AND 6.994-16.613 AND 0-0.750 IN TAYLOR, LARUE, AND GREEN.

(2020CCN)

Type of Work: SAFETY

Bridge ID:

4-80154.00 Parent#: Item#: 4-80154.00 Length

Plan Year: 2020 Parent Year: 2020 24.52

FUND	РН	2024	2025	2026	2027	2028	2029	2030	Phase Total
SPP	R	\$0	\$500,000	\$0	\$0	\$0	\$0	\$0	\$500,000
SPP	U	\$0	\$0	\$2,500,000	\$0	\$0	\$0	\$0	\$2,500,000
SPP	С	\$0	\$0	\$0	\$0	\$22,000,000	\$0	\$0	\$22,000,000
FY TOT	AL:	\$0	\$500,000	\$2,500,000	\$0	\$22,000,000	\$0	\$0	\$25,000,000

NO

Greenup KY-2 From MP 13.200 To 17.200

On NHS Description:

RECONSTRUCT KY-2 FROM MP 13.2 TO US-23 (MP 17.2)(08CCN)(14CCR)(16CCR)

(18CCN)

Type of Work: PE & ENVIRONMENTAL(O)

Bridge ID:

Item#: 9-132.00 Parent#: 9-132.00 Length Plan Year: 1998 Parent Year: 1998 4.00

FUND	РН	2024	2025	2026	2027	2028	2029	2030	Phase Total
SPP	R	\$0	\$0	\$6,600,000	\$0	\$0	\$0	\$0	\$6,600,000
SPP	U	\$0	\$0	\$0	\$5,040,000	\$0	\$0	\$0	\$5,040,000
SPP	С	\$0	\$0	\$0	\$0	\$0	\$64,200,000	\$0	\$64,200,000
FY TOT	AL:	\$0	\$0	\$6,600,000	\$5,040,000	\$0	\$64,200,000	\$0	\$75,840,000

NO

Greenup KY-207

From MP 10.932 To 15.880

9-8509.00

Length

On NHS Description:

IMPROVE KY-207 FROM THE INDUSTRIAL PARKWAY TO THE KY-693 INTERSECTION IN

FLATWOODS.(08CCN)(16CCR) (2020CCR)

(2022CCR)

Type of Work: **NEW ROUTE**

Bridge ID:

2008 Parent Year: 2008

9-8509.00 Parent#:

Plan Year: 4.95

FUND	РН	2024	2025	2026	2027	2028	2029	2030	Phase Total
SPP	R	\$0	\$0	\$13,000,000	\$0	\$0	\$0	\$0	\$13,000,000
STPF	R	\$0	\$0	\$2,750,000	\$0	\$0	\$0	\$0	\$2,750,000
SPP	U	\$0	\$0	\$9,000,000	\$0	\$0	\$0	\$0	\$9,000,000
STPF	U	\$0	\$0	\$1,400,000	\$0	\$0	\$0	\$0	\$1,400,000
SPP	С	\$0	\$0	\$0	\$0	\$0	\$0	\$10,000,000	\$10,000,000
FY TOT	AL:	\$0	\$0	\$26,150,000	\$0	\$0	\$0	\$10,000,000	\$36,150,000

KY-251 Hardin

From MP 2.681 To 6.288

On NHS Description:

KY251 IMPROVEMENTS FROM KY-3005 TO 800' SOUTH OF KY-434 (MP 2.681 TO 6.137)

(2022CCR)

Type of Work:

PHASE I DESIGN(O)

Bridge ID:

Item#: Plan Year:

Item#:

4-153.01 Parent#: 2008 Parent Year:

4-153.00

Length 2008 3.61

FUND	РН	2024	2025	2026	2027	2028	2029	2030	Phase Total
SPP	С	\$0	\$0	\$11,440,000	\$0	\$0	\$0	\$0	\$11,440,000
FY TOT	AL:	\$0	\$0	\$11,440,000	\$0	\$0	\$0	\$0	\$11,440,000

YES

NO

Hardin US-31-W From MP 20.432 To 28.400

On NHS Description:

ADDRESS CONGESTION, SAFETY, AND MOBILITY ALONG US 31W FROM VETERANS WAY IN ELIZABETHTOWN TO THE NORTH

WILSON ROAD OVERPASS IN RADCLIFF.

(2018BOP) (2022CCR)

Type of Work:

CONGESTION MITIGTN(O)

Bridge ID:

Item#: Plan Year:

Item#:

4-154.30 Parent#: 2022 Parent Year: 4-154.00 Length

2022 7.97

FUND	РН	2024	2025	2026	2027	2028	2029	2030	Phase Total
SPP	R	\$0	\$3,890,000	\$0	\$0	\$0	\$0	\$0	\$3,890,000
SPP	U	\$0	\$0	\$0	\$4,320,000	\$0	\$0	\$0	\$4,320,000
SPP	С	\$0	\$0	\$0	\$0	\$43,200,000	\$0	\$0	\$43,200,000
FY TOT	AL:	\$0	\$3,890,000	\$0	\$4,320,000	\$43,200,000	\$0	\$0	\$51,410,000

Hardin KY-1136

From MP 0.000 To 2.760

On NHS Description:

RECONSTRUCTION OF KY 1136 FROM KY

1868 TO US 31W IN HARDIN COUNTY.

NO

Type of Work: MINOR WIDENING

Bridge ID:

4-171.00 Parent#: 99-391.07 Length

Plan Year: 2022 Parent Year: 2022 2.76

FUND	РН	2024	2025	2026	2027	2028	2029	2030	Phase Total
STP2	С	\$29,800,000	\$0	\$0	\$0	\$0	\$0	\$0	\$29,800,000
FY TOT	AL:	\$29,800,000	\$0	\$0	\$0	\$0	\$0	\$0	\$29,800,000

Hardin

Item#:

On NHS Description:

EXTEND RING ROAD FROM THE WESTERN KENTUCKY PARKWAY TO I-65. (REQUIRES RELOCATION OF I-65 SOUTHBOUND COMMERCIAL VEHICLE MONITORING STATION, PROJECT 4-286.10) (12CCR) (14CCR)(2020CCN) (2022CCR)

Type of Work: **NEW ROUTE**

Bridge ID:

4-198.00 Parent#: 4-198.00 Length

Plan Year: 2012 Parent Year: 2012 0.00

FUND	РН	2024	2025	2026	2027	2028	2029	2030	Phase Total
STP2	R	\$9,100,000	\$0	\$0	\$0	\$0	\$0	\$0	\$9,100,000
STP2	U	\$0	\$2,000,000	\$0	\$0	\$0	\$0	\$0	\$2,000,000
STP2	С	\$0	\$0	\$0	\$5,000,000	\$10,000,000	\$15,000,000	\$8,990,000	\$38,990,000
FY TOT	AL:	\$9,100,000	\$2,000,000	\$0	\$5,000,000	\$10,000,000	\$15,000,000	\$8,990,000	\$50,090,000

Hardin US-31-W US-31-W Hart

From MP 0.005 To 0.008 From MP 22.179 To 22.181 On NHS Description: NO

REMOVAL OF TWO AT-GRADE CSX

RAILROAD CROSSINGS ON QUARRY ROAD

(CS-1518) NEAR US31W, AND THE

CONSTRUCTION OF A SINGLE SEPARATED GRADE CROSSING, IN THE CITY OF UPTON

IN HARDIN COUNTY.

Type of Work: SAFETY-RR SEPARATN(P)

Bridge ID:

Item#: 4-201.00 Parent#: 99-352.16 Length

Plan Year: 2024 Parent Year: 2024 0.01

FUND	РН	2024	2025	2026	2027	2028	2029	2030	Phase Total
RRS	D	\$250,000	\$0	\$0	\$0	\$0	\$0	\$0	\$250,000
RRS	R	\$0	\$400,000	\$0	\$0	\$0	\$0	\$0	\$400,000
RRS	U	\$0	\$750,000	\$0	\$0	\$0	\$0	\$0	\$750,000
RRS	С	\$0	\$0	\$3,000,000	\$0	\$0	\$0	\$0	\$3,000,000
FY TOT	AL:	\$250,000	\$1,150,000	\$3,000,000	\$0	\$0	\$0	\$0	\$4,400,000

YES

Hardin I -65 From MP 81.950 To 82.050

On NHS Description:

I-65 SOUTHBOUND PORT OF ENTRY FOR A

COMMERCIAL VEHICLE MONITORING

STATION. (2022CCR)

Type of Work: WEIGH STA REHAB(P)

Bridge ID:

Item#: 4-286.10 Parent#: Length 4-286.00 0.10

Plan Year: 2000 Parent Year: 2000

FUND	РН	2024	2025	2026	2027	2028	2029	2030	Phase Total
NH	D	\$0	\$2,080,000	\$0	\$0	\$0	\$0	\$0	\$2,080,000
NH	R	\$0	\$0	\$550,000	\$0	\$0	\$0	\$0	\$550,000
NH	С	\$0	\$0	\$0	\$0	\$10,000,000	\$10,000,000	\$10,000,000	\$30,000,000
FY TOT	AL:	\$0	\$2,080,000	\$550,000	\$0	\$10,000,000	\$10,000,000	\$10,000,000	\$32,630,000

NO

US-62 Hardin

From MP 20.560 To 23.351

On NHS Description:

IMPROVE SAFETY, MOBILITY AND GEOMETRICS ON US-62 FROM I-65 TO

UPPER COLESBURG ROAD (CR-1038)

Type of Work: RECONSTRUCTION(O)

Item#:

4-442.00 Parent#:

4-442.00 Length Bridge ID:

Plan Year: 2018 Parent Year: 2018 2.79

FUND	РΗ	2024	2025	2026	2027	2028	2029	2030	Phase Total
SPP	D	\$0	\$1,500,000	\$0	\$0	\$0	\$0	\$0	\$1,500,000
SPP	R	\$0	\$0	\$0	\$3,000,000	\$0	\$0	\$0	\$3,000,000
SPP	U	\$0	\$0	\$0	\$3,000,000	\$0	\$0	\$0	\$3,000,000
FY TOT	AL:	\$0	\$1,500,000	\$0	\$6,000,000	\$0	\$0	\$0	\$7,500,000

NO

Hardin US-62 From MP 18.839 To 20.560

On NHS Description:

ADDRESS SAFETY, MOBILITY, AND ACCESS MANAGEMENT, ALONG WITH POTENTIALLY

RECONFIGURING THE INTERCHANGE TO I

65. (2022CCN)

Type of Work: SAFETY(P)

Bridge ID:

Plan Year:

4-80200.00 Parent#:

Item#:

Hardin

2022 Parent Year: 2022 1.72

FUND	РН	2024	2025	2026	2027	2028	2029	2030	Phase Total
SPP	R	\$0	\$0	\$4,400,000	\$0	\$0	\$0	\$0	\$4,400,000
SPP	U	\$0	\$0	\$0	\$4,480,000	\$0	\$0	\$0	\$4,480,000
SPP	С	\$0	\$0	\$0	\$0	\$0	\$24,000,000	\$0	\$24,000,000
FY TOT	AL:	\$0	\$0	\$4,400,000	\$4,480,000	\$0	\$24,000,000	\$0	\$32,880,000

EXTEND RING ROAD FROM US 31W TO KY 61 On NHS Description:

(LINCOLN PARKWAY) (2022CCN)

Type of Work: AIR QUALITY(P)

Item#: 4-80250.00 Parent#: 4-80250.00 Length Bridge ID:

4-80200.00

Length

Plan Year: 2022 Parent Year: 2022

FUND	РН	2024	2025	2026	2027	2028	2029	2030	Phase Total
SPP	D	\$1,250,000	\$0	\$0	\$0	\$0	\$0	\$0	\$1,250,000
SPP	R	\$0	\$0	\$2,200,000	\$0	\$0	\$0	\$0	\$2,200,000
SPP	U	\$0	\$0	\$2,240,000	\$0	\$0	\$0	\$0	\$2,240,000
SPP	С	\$0	\$0	\$0	\$0	\$10,800,000	\$0	\$0	\$10,800,000
FY TOT	AL:	\$1,250,000	\$0	\$4,440,000	\$0	\$10,800,000	\$0	\$0	\$16,490,000

Harlan US-421 From MP 0.000 To 3.650 On NHS Description: IMPROVE MOBILITY ON US 421 NEAR THE STATE LINE BY ELIMINATING A SWITCHBACK NO

CURVE. (FUNDING FOR PHASES OF PDB CONTRACT YET TO BE AUTHORIZED)

MAJOR WIDENING(O) Type of Work:

Item#: 11-269.11 Parent#: 11-269.10 Bridge ID: Length

Plan Year: 2020 Parent Year: 2020 3.65

FUND	РН	2024	2025	2026	2027	2028	2029	2030	Phase Total
SPP	С	\$0	\$26,433,000	\$0	\$0	\$0	\$0	\$0	\$26,433,000
FY TOT	AL:	\$0	\$26,433,000	\$0	\$0	\$0	\$0	\$0	\$26,433,000

Harlan KY-72 From MP 4.600 To 5.000 On NHS Description: EXTEND KY 72 FROM ALVA/BLACK STAR NEAR HARLAN /BELL COUNTY LINE TO NO

LIGGETT WEST OF HARLAN CITY. APPROXIMATELY 5 MILES OF RECONSTRUCTION (2022CCN)

Type of Work: RECONSTRUCTION(O)

Bridge ID:

Item#: 11-80257.00 11-80257.00 Parent#: Length Plan Year: 2022 Parent Year: 2022 0.40

FUND	РН	2024	2025	2026	2027	2028	2029	2030	Phase Total
SPP	D	\$0	\$0	\$1,750,000	\$0	\$0	\$0	\$0	\$1,750,000
SPP	R	\$0	\$0	\$0	\$0	\$2,000,000	\$0	\$0	\$2,000,000
SPP	U	\$0	\$0	\$0	\$0	\$0	\$500,000	\$0	\$500,000
SPP	С	\$0	\$0	\$0	\$0	\$0	\$0	\$30,000,000	\$30,000,000
FY TOT	AL:	\$0	\$0	\$1,750,000	\$0	\$2,000,000	\$500,000	\$30,000,000	\$34,250,000

NO

Harlan US-421 From MP 17.200 To 23.000

On NHS Description:

SPOT IMPROVEMENTS TO IMPROVE GEOMETRICS AT PARTICULAR LOCATIONS

OF US 421 CROSSING OVER PINE

MOUNTAIN BETWEEN US 119 AND KY 221 IN HARLAN COUNTY TO ADDRESS SAFETY CONCERNS. MILEPOINT 17.2 TO MILEPOINT

23.0 (2022CCN)

SPOT IMPROVEMENTS(O) Type of Work:

Item#: 11-80259.00 Parent#: 11-80259.00 Length

Plan Year:

2022 Parent Year:

2022 5.80 Bridge ID:

FUND	РН	2024	2025	2026	2027	2028	2029	2030	Phase Total
SPP	R	\$0	\$750,000	\$0	\$0	\$0	\$0	\$0	\$750,000
SPP	U	\$0	\$0	\$750,000	\$0	\$0	\$0	\$0	\$750,000
SPP	С	\$0	\$0	\$0	\$11,500,000	\$0	\$0	\$0	\$11,500,000
FY TOT	AL:	\$0	\$750,000	\$750,000	\$11,500,000	\$0	\$0	\$0	\$13,000,000

NO

Harlan KY-72 From MP 4.600 To 5.000

On NHS Description:

TO IMPROVE ACCESS, CONNECTIVITY AND MOBILITY BY EXTENDING KY 72 FROM ALVA/

BLACK STAR NEAR HARLAN/ BELL COUNTY LINE. RECONSTRUCT EXISTING COAL HAUL

ROAD TO CONNECT KY 72 TO KY 72

(2022CCN)

Type of Work: RECONSTRUCTION(O)

Item#: 11-80260.00 Parent#: 11-80260.00 Length

Plan Year:

2022 Parent Year:

2022 0.40 Bridge ID:

0000

FUND	РН	2024	2025	2026	2027	2028	2029	2030	Phase Total
SPP	D	\$0	\$0	\$1,000,000	\$0	\$0	\$0	\$0	\$1,000,000
SPP	R	\$0	\$0	\$0	\$0	\$500,000	\$0	\$0	\$500,000
SPP	U	\$0	\$0	\$0	\$0	\$200,000	\$0	\$0	\$200,000
SPP	С	\$0	\$0	\$0	\$0	\$0	\$8,000,000	\$0	\$8,000,000
FY TOT	AL:	\$0	\$0	\$1,000,000	\$0	\$700,000	\$8,000,000	\$0	\$9,700,000

NO

Harrison **US-27** From MP 12.700 To 13.400

On NHS Description:

RECONSTRUCT US 27 FROM MP 11.9 TO MP

12.4. (12CCN)(14CCR)(18CCN) (2022CCR)

Type of Work: RECONSTRUCTION(O)

Bridge ID:

Item#: Plan Year: 6-8708.00 Parent#: 2012 Parent Year:

6-8708.00

2012 0.70

Length

10.95

FUND	РН	2024	2025	2026	2027	2028	2029	2030	Phase Total
SPP	R	\$840,000	\$0	\$0	\$0	\$0	\$0	\$0	\$840,000
SPP	С	\$0	\$7,500,000	\$0	\$0	\$0	\$0	\$0	\$7,500,000
FY TOT	AL:	\$840,000	\$7,500,000	\$0	\$0	\$0	\$0	\$0	\$8,340,000

NO

Harrison

Plan Year:

Harrison KY-982 KY-982 Harrison Harrison **US-27**

From MP 0.000 To 2.582 From MP 2.582 To 6.000 From MP 2.130 To 2.653

From MP 0.000 To 4.428

On NHS Description:

CONSTRUCT A CONNECTOR ROAD

BETWEEN OLD LAIR ROAD AND KY 982 (NEW LAIR ROAD) NEAR THE HARRISON COUNTY

HIGH SCHOOL. (2022CCN)

Type of Work: AIR QUALITY(P)

Harrison CR-1124

Length 2022 Parent Year: 2022

FUND	РН	2024	2025	2026	2027	2028	2029	2030	Phase Total
SPP	R	\$0	\$1,500,000	\$0	\$0	\$0	\$0	\$0	\$1,500,000
SPP	U	\$0	\$0	\$200,000	\$0	\$0	\$0	\$0	\$200,000
SPP	С	\$0	\$0	\$0	\$10,000,000	\$0	\$0	\$0	\$10,000,000
FY TOT	AL:	\$0	\$1,500,000	\$200,000	\$10,000,000	\$0	\$0	\$0	\$11,700,000

NO

Harrison CS-1159 From MP 0.200 To 0.250

On NHS Description:

CONSTRUCT A ROUNDABOUT AT THE INTERSECTION OF WEBSTER AVENUE

(CS-1071) AND EDUCATION DRIVE.

(2022CCN)

Type of Work: AIR QUALITY(P)

6-80252.00 Parent#: 6-80252.00 Length

Plan Year:

Item#:

2022 Parent Year:

Bridge ID:

2022 0.05 2024 2025 2026 2027 2028 2029 2030 FUND PH **Phase Total** SPP \$0 \$500,000 \$0 \$0 \$0 \$0 \$0 \$500,000 R SPP \$0 \$0 \$0 \$0 \$0 \$100,000 U \$0 \$100,000 С SPP \$0 \$0 \$0 \$650,000 \$0 \$0 \$0 \$650,000 **FY TOTAL:** \$0 \$500,000 \$100,000 \$650,000 \$0 \$0 \$0 \$1,250,000

KY-335 Hart

From MP 1.200 To 2.545

On NHS Description:

IMPROVE MOBILITY, CONNECTIVITY AND

NO

SAFETY BY ADDRESSING COMMERCIAL AND INDUSTRIAL TRAFFIC MOVEMENT FROM US-31W SOUTH OF KY-218 TO I-65. (16CCR)

(18CCR)

Type of Work:

ECONOMIC DEVEL(O)

4-441.00 Parent#: 4-441.00 Item#: Length

Plan Year:

2016 Parent Year:

2016 1.35 Bridge ID:

FUND	РН	2024	2025	2026	2027	2028	2029	2030	Phase Total
STP2	С	\$6,240,000	\$0	\$0	\$0	\$0	\$0	\$0	\$6,240,000
FY TOT	AL:	\$6,240,000	\$0	\$0	\$0	\$0	\$0	\$0	\$6,240,000

NO

CS-1372 Henderson

From MP 0.725 To 1.393

On NHS Description:

IMPROVE WATSON LANE (CS-1372) FROM

SUNSET LANE TO STONEGATE DRIVE.

(2022CCR)

RECONSTRUCTION Type of Work:

STP1

FY TOTAL:

Item#:

2-383.10 Parent#:

2024

\$4,480,000

\$4,480,000

2-383.00

Length

\$0

\$0

Bridge ID:

Plan Year: 2022 Parent Year: 2022 0.67

2025

FUND PH

2026

2027 2028 2030 2029 **Phase Total** \$4,480,000 \$0 \$0 \$0 \$0 \$0 \$0 \$0 \$0 \$4,480,000

Henderson CS-1372 Henderson CS-1372

C

From MP 0.309 To 0.725

On NHS Description:

IMPROVE WATSON LANE (CS-1372) FROM

From MP 1.200 To 1.395

\$0

\$0

NO

STONEGATE DRIVE TO GREEN RIVER ROAD.

2-383.20 Parent#: 2-383.10 Length

Type of Work:

RECONSTRUCTION(O)

Item#: Plan Year:

2022 Parent Year:

2022 0.61 Bridge ID:

FUND PH 2024 2025 2026 2027 2028 2029 2030 **Phase Total** STP1 С \$2,300,000 \$0 \$0 \$0 \$0 \$0 \$0 \$2,300,000 **FY TOTAL:** \$2,300,000 \$0 \$0 \$0 \$0 \$0 \$0 \$2,300,000

Henderson

On NHS Description:

FEDERAL 'STP' FUNDS DEDICATED TO HENDERSON FOR FY 2024. (FUNDING

SUBJECT TO FISCAL CONSTRAINT PENDING

MPO TIP). (2020CCR)

MATCHED FED FUNDS(O) Type of Work:

Item#: 2-700.15 Parent#: 2-700.15 Length Bridge ID:

2014 Plan Year: 2014 Parent Year:

FUND	РН	2024	2025	2026	2027	2028	2029	2030	Phase Total
SHN	С	\$885,000	\$0	\$0	\$0	\$0	\$0	\$0	\$885,000
FY TOTAL:		\$885,000	\$0	\$0	\$0	\$0	\$0	\$0	\$885,000

\$142,000,000

KENTUCKY TRANSPORTATION CABINET SIX YEAR HIGHWAY PLAN FY - 2024 THRU FY - 2030

Henderson

On NHS Description:

I-69 OHIO RIVER CROSSING (ORX) AT

HENDERSON/EVANSVILLE (KY SHARE) - NH

FUND COMPONENT

Type of Work: NEW ROUTE(O)

Item#: Plan Year: 2-1088.50 Parent#: 2020 Parent Year:

\$5,000,000

\$22,000,000

2-1088.10 Length

\$25,000,000

2020

0.00

Bridge ID:

FUND PH 2024 2025 2026 2027 2028 2029 2030 **Phase Total** NH С \$5,000,000 \$22,000,000 \$25,000,000 \$35,000,000 \$29,000,000 \$26,000,000 \$0 \$142,000,000

\$35,000,000

Henderson

FY TOTAL:

On NHS Description:

I-69 OHIO RIVER CROSSING (ORX) AT HENDERSON/EVANSVILLE (KY SHARE) -STATE GENERAL FUND COMPONENT (MAY

\$0

ALSO BE USED FOR 10-169.20)

\$26,000,000

Type of Work: NEW ROUTE(O)

\$29,000,000

Item#: Plan Year: 2-1088.51 Parent#:

2022 Parent Year:

2-1088.50 2022

Length 0.00

Bridge ID:

FUND	РН	2024	2025	2026	2027	2028	2029	2030	Phase Total
IF	С	\$0	\$48,000,000	\$52,000,000	\$50,000,000	\$0	\$0	\$0	\$150,000,000
FY TOT	AL:	\$0	\$48,000,000	\$52,000,000	\$50,000,000	\$0	\$0	\$0	\$150,000,000

Henderson

On NHS Description:

I-69 OHIO RIVER CROSSING (ORX) AT HENDERSON/EVANSVILLE (KY SHARE) -

FEDERAL MPDG GRANT REQUEST

Type of Work: NEW ROUTE(O)

Item#: Plan Year: 2-1088.52 Parent#:

2024 Parent Year:

2-1088.50 Length 2024 0.00

Bridge ID:

FUND	РН	2024	2025	2026	2027	2028	2029	2030	Phase Total
IF	С	\$0	\$0	\$38,000,000	\$115,000,000	\$91,000,000	\$0	\$0	\$244,000,000
FY TO	ΓAL:	\$0	\$0	\$38,000,000	\$115,000,000	\$91,000,000	\$0	\$0	\$244,000,000

Henry Oldham I -71

I -71

From MP 24.727 To 28.000 From MP 22.033 To 24.727 On NHS Description:

YES

IMPROVE SAFETY AND REDUCE CONGESTION ON I-71 FROM KY-53 TO

KY-153.

Type of Work: RECONSTRUCTION

Item#: Plan Year: 5-552.00 Parent#:

2018 Parent Year:

5-552.00 Length 2018 5.97

Bridge ID:

FUND	РН	2024	2025	2026	2027	2028	2029	2030	Phase Total
NH	D	\$0	\$0	\$0	\$5,600,000	\$0	\$0	\$0	\$5,600,000
NH	R	\$0	\$0	\$0	\$0	\$0	\$1,500,000	\$0	\$1,500,000
FY TOT	AL:	\$0	\$0	\$0	\$5,600,000	\$0	\$1,500,000	\$0	\$7,100,000

Hickman US-51 From MP 7.264 To 8.275

On NHS Description: NO

CORRECT GEOMETRIC DEFICIENCIES AND IMPROVE SAFETY, ACCESS, AND REGIONAL CONNECTIVITY FROM CLAYTON STREET TO

KY-703 IN CLINTON. (2022CCN)

REALIGNMENT

Type of Work:

Plan Year:

Item#:

1-80203.00 Parent#:

2022 Parent Year:

1-80203.00 2022

Length 1.01

FUND	РН	2024	2025	2026	2027	2028	2029	2030	Phase Total
SPP	R	\$0	\$1,580,000	\$0	\$0	\$0	\$0	\$0	\$1,580,000
SPP	U	\$0	\$2,600,000	\$0	\$0	\$0	\$0	\$0	\$2,600,000
SPP	С	\$0	\$0	\$0	\$7,280,000	\$0	\$0	\$0	\$7,280,000
FY TOT	AL:	\$0	\$4,180,000	\$0	\$7,280,000	\$0	\$0	\$0	\$11,460,000

KENTUCKY TRANSPORTATION CABINET SIX YEAR HIGHWAY PLAN

FY - 2024 THRU FY - 2030

NO

Hopkins KY-281 From MP 0.996 To 2.000 On NHS Description:

IMPROVE KY-281 FROM ISLAND PARK DRIVE TO 0.25 MI NORTH OF CARRIAGE LANE

(KY-2281).

MAJOR WIDENING(O) Type of Work:

Item#: Plan Year: 2-384.00 Parent#: 2018 Parent Year: 2-384.00 Length 2018 1.00

Bridge ID:

FUND	РН	2024	2025	2026	2027	2028	2029	2030	Phase Total
SPP	R	\$0	\$2,000,000	\$0	\$0	\$0	\$0	\$0	\$2,000,000
SPP	U	\$0	\$1,850,000	\$0	\$0	\$0	\$0	\$0	\$1,850,000
SPP	С	\$0	\$0	\$0	\$3,200,000	\$0	\$0	\$0	\$3,200,000
FY TOT	AL:	\$0	\$3,850,000	\$0	\$3,200,000	\$0	\$0	\$0	\$7,050,000

Hopkins On NHS Description: EXTEND MIDTOWN BLVD FROM CSX

RAILROAD TO WHITTINGTON DRIVE, 500' SOUTH OF COMMERCE DRIVE. (2022CCR)

Type of Work: NEW ROUTE(O)

Bridge ID:

Item#: 2-804.30 Parent#: 2-804.00 Length 0.00 Plan Year: 2022 Parent Year: 2022

FUND	РН	2024	2025	2026	2027	2028	2029	2030	Phase Total
SPP	R	\$500,000	\$0	\$0	\$0	\$0	\$0	\$0	\$500,000
SPP	U	\$0	\$1,200,000	\$0	\$0	\$0	\$0	\$0	\$1,200,000
SPP	С	\$0	\$0	\$4,600,000	\$0	\$0	\$0	\$0	\$4,600,000
FY TOT	AL:	\$500,000	\$1,200,000	\$4,600,000	\$0	\$0	\$0	\$0	\$6,300,000

NO

Hopkins CS-1287

Item#:

From MP 0.000 To 0.318

On NHS Description:

Bridge ID:

RECONSTRUCT WHITTINGTON DRIVE BEGINNING 500' SOUTH OF COMMERCE DRIVE AND ENDING AT THE INTERSECTION OF WHITTINGTON DRIVE AND ISLAND FORD

ROAD (KY 281), INCLUDING THE RECONSTRUCTION OF THE KY 281 INTERSECTION. (2022CCR)

RECONSTRUCTION Type of Work:

Item#: 2-804.40 Parent#: 2-804.00 Length

Plan Year: 2022 Parent Year: 2022 0.32

FUND	РН	2024	2025	2026	2027	2028	2029	2030	Phase Total
SPP	R	\$0	\$2,000,000	\$0	\$0	\$0	\$0	\$0	\$2,000,000
SPP	U	\$0	\$0	\$1,500,000	\$0	\$0	\$0	\$0	\$1,500,000
SPP	С	\$0	\$0	\$0	\$0	\$3,100,000	\$0	\$0	\$3,100,000
FY TOT	AL:	\$0	\$2,000,000	\$1,500,000	\$0	\$3,100,000	\$0	\$0	\$6,600,000

Hopkins US-41 From MP 16.989 To 17.548 IMPROVE NORTH MAIN STREET FROM On NHS Description: NO

Length

HOSPITAL DRIVE TO KY-281. (06CCN)

(12CCR)(18CCR)

Type of Work: MAJOR WIDENING(O)

Bridge ID:

Plan Year: 2006 Parent Year: 2006 0.56

2-8305.00

2-8305.00 Parent#:

2030 2024 2025 2026 2027 2028 2029 FUND PH **Phase Total** SPP С \$0 \$8,190,000 \$0 \$0 \$0 \$0 \$0 \$8,190,000 \$0 \$8,190,000 \$0 \$0 \$0 \$0 \$0 \$8,190,000 **FY TOTAL:**

Hopkins

On NHS Description:

CONSTRUCT A 3 LANE CURB, GUTTER AND SIDEWALK ROADWAY FROM THE END OF MIDTOWN BLVD. TO THE INTERSECTION OF COMMERCE DR. AND WHITTINGTON DR.

(2020CCN) (2022CCR)

Type of Work:

NEW ROUTE(O)

2-80102.00

Plan Year:

Item#:

2020 Parent Year:

2-80102.00 Parent#:

Length 2020 0.00

Bridge ID:

FUND	РΗ	2024	2025	2026	2027	2028	2029	2030	Phase Total
SPP	D	\$400,000	\$0	\$0	\$0	\$0	\$0	\$0	\$400,000
SPP	R	\$0	\$600,000	\$0	\$0	\$0	\$0	\$0	\$600,000
SPP	U	\$0	\$0	\$150,000	\$0	\$0	\$0	\$0	\$150,000
SPP	С	\$0	\$0	\$0	\$2,900,000	\$0	\$0	\$0	\$2,900,000
FY TOT	AL:	\$400,000	\$600,000	\$150,000	\$2,900,000	\$0	\$0	\$0	\$4,050,000

Hopkins US-41-A US-41-A Webster

From MP 3.275 To 13.278

On NHS Description: NO

IMPROVE US 41A BEGINNING AT

From MP 0.000 To 1.330

INDUSTRIAL DR AT HOPKINS CO ENDING AT

PROVIDENCE (2022CCR)

Type of Work: RECONSTRUCTION(O)

Item#: Plan Year: 2-80105.00 Parent#:

2020 Parent Year:

2-80105.00 Length 2020

11.33

Bridge ID:

FUND PH 2024 2025 2026 2027 2028 2029 2030 **Phase Total** SPP D \$0 \$2.600.000 \$0 \$0 \$0 \$0 \$2,600,000 \$0 SPP R \$0 \$0 \$0 \$2,200,000 \$0 \$0 \$0 \$2,200,000 SPP \$0 \$0 \$5,400,000 U \$0 \$0 \$5,400,000 \$0 \$0 SPP С \$0 \$0 \$0 \$0 \$0 \$34,800,000 \$0 \$34,800,000 **FY TOTAL:** \$0 \$2,600,000 \$0 \$7,600,000 \$34,800,000 \$0 \$45,000,000

US-421 Jackson

From MP 26.700 To 27.312

On NHS Description:

ADDRESS SUBSTARNDARD HORIZONTAL AND VERTICAL ALIGNMENT OF US 421 IN

THE CLOVER BOTTOM AREA NEAR THE

STONE QUARRY. (2020CCN)

Type of Work: RECONSTRUCTION(O)

Item#: Plan Year: 11-80104.00 Parent#:

2020 Parent Year:

2020

11-80104.00

0.61

Length Bridge ID:

NO

FUND	РН	2024	2025	2026	2027	2028	2029	2030	Phase Total
SPP	R	\$0	\$1,540,000	\$0	\$0	\$0	\$0	\$0	\$1,540,000
SPP	U	\$0	\$220,000	\$0	\$0	\$0	\$0	\$0	\$220,000
SPP	С	\$0	\$0	\$0	\$8,400,000	\$0	\$0	\$0	\$8,400,000
FY TOT	AL:	\$0	\$1,760,000	\$0	\$8,400,000	\$0	\$0	\$0	\$10,160,000

NO

Jackson

US-421

From MP 11.600 To 12.600

On NHS Description:

ADDRESS SAFETY ISSUES WITH VERTICAL AND HORIZONTAL ALIGNMENT ON US 421 FROM MP 11.6 EAST OF PILGRIMS REST RD

TO MP 12.6 (2020CCN)

Type of Work: SAFETY

Item#: Plan Year: 11-80105.00 Parent#: 2020 Parent Year: 11-80105.00 Length

2020 1.00

FUND	РН	2024	2025	2026	2027	2028	2029	2030	Phase Total
SPP	R	\$1,690,000	\$0	\$0	\$0	\$0	\$0	\$0	\$1,690,000
SPP	U	\$0	\$600,000	\$0	\$0	\$0	\$0	\$0	\$600,000
SPP	С	\$0	\$0	\$5,350,000	\$0	\$0	\$0	\$0	\$5,350,000
FY TOT	AL:	\$1,690,000	\$600,000	\$5,350,000	\$0	\$0	\$0	\$0	\$7,640,000

NO

From MP 1.500 To 1.970

On NHS Description: ADDRESS SAFETY AND HORIZONTAL

ALIGNMENT OF THE CURVE ON US 421 WITH

ITS INTERSECTION AT KY 3443 (2020CCN)

(2022CCR)

Type of Work: RIDESHARE(P)

Bridge ID:

11-80106.00 Parent#: 11-80106.00 Length

Plan Year: 2020 Parent Year: 2020 0.47

US-421

Jackson

Item#:

Item#:

Item#:

Item#:

Plan Year:

FUND	РН	2024	2025	2026	2027	2028	2029	2030	Phase Total
SPP	R	\$270,000	\$0	\$0	\$0	\$0	\$0	\$0	\$270,000
SPP	U	\$0	\$1,300,000	\$0	\$0	\$0	\$0	\$0	\$1,300,000
SPP	С	\$0	\$0	\$1,100,000	\$0	\$0	\$0	\$0	\$1,100,000
FY TOT	AL:	\$270,000	\$1,300,000	\$1,100,000	\$0	\$0	\$0	\$0	\$2,670,000

NO

From MP 3.800 To 4.200 Jackson **KY-578**

On NHS Description:

MOVE KY 578 OVER 10FT FOR IMPROVED SIGHT DISTANCE AND CREATE A BETTER

APPROACH FOR MOORE CREEK GREEN

HILL ROAD (2022CCN)

Type of Work: REALIGNMENT

Bridge ID:

11-80261.00 Parent#: 11-80261.00 Length Plan Year:

2022 Parent Year: 2022 0.40

FUND	РΗ	2024	2025	2026	2027	2028	2029	2030	Phase Total
SPP	R	\$40,000	\$0	\$0	\$0	\$0	\$0	\$0	\$40,000
SPP	U	\$110,000	\$0	\$0	\$0	\$0	\$0	\$0	\$110,000
SPP	С	\$0	\$1,080,000	\$0	\$0	\$0	\$0	\$0	\$1,080,000
FY TOT	AL:	\$150,000	\$1,080,000	\$0	\$0	\$0	\$0	\$0	\$1,230,000

YES

Jefferson I -71 From MP 0.000 To 2.500

5-48.10 Parent#:

2006 Parent Year:

On NHS Description:

ADDITION OF NB AND SB AUXILIARY LANES

ON I-71 NEAR KENNEDY, INCLUDING OPERATIONAL IMPROVEMENTS TO THE ZORN INTERCHANGE. (2004BOPC)

Type of Work: RECONSTRUCTION

Bridge ID:

FUND	РН	2024	2025	2026	2027	2028	2029	2030	Phase Total
NH	С	\$0	\$0	\$35,080,000	\$0	\$0	\$0	\$0	\$35,080,000
FY TOT	AL:	\$0	\$0	\$35,080,000	\$0	\$0	\$0	\$0	\$35,080,000

Jefferson CR-1005-H KY-864 Jefferson **Jefferson** KY-1065

From MP 3.004 To 3.239 From MP 4.018 To 4.647

From MP 9.647 To 10.305

5-122.00

5-48.02

2006

Length

2.50

On NHS Description: NO

MAJOR REVISION OF THE INTERSECTION

LOCATED AT THE OUTER LOOP,

FEGENBUSH LANE, AND BEULAH CHURCH ROAD. TURN LANE TO BE COMPLETED BY TRANSPORTATION CABINET PER

AGREEMENT. (04CCN)(08CCR)(10CCR) (12CCR) (2020CCN) (2022CCR)

Type of Work: SAFETY(P)

Bridge ID:

Length Plan Year: 2000 Parent Year: 2000 1.52

5-122.00 Parent#:

FUND	РН	2024	2025	2026	2027	2028	2029	2030	Phase Total
SPP	С	\$0	\$9,060,000	\$0	\$0	\$0	\$0	\$0	\$9,060,000
FY TOT	AL:	\$0	\$9,060,000	\$0	\$0	\$0	\$0	\$0	\$9,060,000

Jefferson

On NHS Description:

TRAFFIC CALMING MEASURES FOR SHELBY

PARK AND SMOKETOWN NEIGHBORHOODS

IN LOUISVILLE. (2020CCR)

Type of Work: CONGESTION MITIGTN(O)

Item#:

5-193.00 Parent#:

5-193.00 Length

Plan Year:

2020 Parent Year:

2020

Bridge ID:

FUND	РН	2024	2025	2026	2027	2028	2029	2030	Phase Total
SPP	С	\$3,000,000	\$0	\$0	\$0	\$0	\$0	\$0	\$3,000,000
FY TOT	AL:	\$3,000,000	\$0	\$0	\$0	\$0	\$0	\$0	\$3,000,000

NO

2027

YES

Jefferson KY-1931 From MP 0.540 To 3.148

On NHS Description:

WIDEN GREENWOOD ROAD FROM

GREENBELT HWY TO DIXIE HWY (US-31W) (3-LANE IMPROVEMENT) FROM MP 0.54 TO MP 3.148. (98CCR)(R-04DEOB)(04CCR) (BOP2006P)(10CCR)(12CCR) (2020CCR)

(2022CCR)

Type of Work: MAJOR WIDENING

Item#: 5-323.01 Parent#: 5-323.01 Length Plan Year: 1996 Parent Year:

\$0

\$0

2025

FUND PH 2024 1996 2.61

2026

\$13,080,000

\$13,080,000

Bridge ID:

2028 2029 2030 **Phase Total** \$13,080,000 \$0 \$0 \$0 \$13,080,000 \$0 \$0 \$0

I -265 **Jefferson**

С

From MP 10.250 To 17.300

\$0

\$0

On NHS Description:

\$0

\$0

IMPROVE SAFETY AND REDUCE

CONGESTION ON I-265 FROM I-65 TO

US-31E.

Type of Work: RECONSTRUCTION

Item#: Plan Year:

SPP

FY TOTAL:

5-554.00 Parent#:

2018 Parent Year:

5-554.00 2018

Length 7.05

Bridge ID:

FUND	РН	2024	2025	2026	2027	2028	2029	2030	Phase Total
NH	D	\$0	\$0	\$3,250,000	\$0	\$0	\$0	\$0	\$3,250,000
FY TOT	AL:	\$0	\$0	\$3,250,000	\$0	\$0	\$0	\$0	\$3,250,000

Jefferson I -71 From MP 2.000 To 9.000

On NHS Description:

IMPROVE SAFETY AND REDUCE

YES

CONGESTION ON I-71 FROM I-264 TO I-265.

Type of Work:

MAJOR WIDENING

Item# Plan Year:

2018 Parent Year:

5-557.00 Parent#:

5-557.00 Length 2018 7.00

Bridge ID:

FUND	PH	2024	2025	2026	2027	2028	2029	2030	Phase Total
NH	D	\$0	\$0	\$0	\$4,000,000	\$0	\$0	\$0	\$4,000,000
FY TOT	AL:	\$0	\$0	\$0	\$4,000,000	\$0	\$0	\$0	\$4,000,000

YES

Jefferson

1-265

From MP 17.300 To 23.100

On NHS Description:

IMPROVE SAFETY AND REDUCE CONGESTION ON I-265 FROM US-31E

(BARDSTOWN RD) TO KY-155

(TAYLORSVILLE RD).

Type of Work:

MAJOR WIDENING

Item# 5-558.00 Parent#: 5-558.00 Length 2018 5.80

Plan Year:

2018 Parent Year:

FUND	РН	2024	2025	2026	2027	2028	2029	2030	Phase Total
NH	D	\$0	\$0	\$0	\$7,500,000	\$0	\$0	\$0	\$7,500,000
NH	R	\$0	\$0	\$0	\$0	\$0	\$2,500,000	\$0	\$2,500,000
NH	U	\$0	\$0	\$0	\$0	\$0	\$1,500,000	\$0	\$1,500,000
FY TOT	AL:	\$0	\$0	\$0	\$7,500,000	\$0	\$4,000,000	\$0	\$11,500,000

KENTUCKY TRANSPORTATION CABINET SIX YEAR HIGHWAY PLAN

FY - 2024 THRU FY - 2030

YES

Jefferson I -65 From MP 129.289 To 131.587 On NHS Description:

I-65/I-264 INTERCHANGE SHORT TERM OPERATIONAL IMPROVEMENTS FOR

SAFETY AND CONGESTION MITIGATION

IMPROVEMENTS.

Type of Work: RECONSTRUCTION

Item#: 5-559.00 Parent#: 5-559.00 Length

Plan Year:

2018 Parent Year:

2018 2.30 Bridge ID:

FUND	РН	2024	2025	2026	2027	2028	2029	2030	Phase Total
NH	D	\$0	\$1,000,000	\$0	\$0	\$0	\$0	\$0	\$1,000,000
NH	С	\$0	\$5,000,000	\$5,000,000	\$0	\$0	\$0	\$0	\$10,000,000
FY TOT	AL:	\$0	\$6,000,000	\$5,000,000	\$0	\$0	\$0	\$0	\$11,000,000

YES

Jefferson I -65 From MP 124.700 To 125.700 On NHS Description:

IMPROVE SAFETY AND REDUCE

CONGESTION AT THE I-65/I-265 (GENE SNYDER FREEWAY) INTERCHANGE.

Type of Work: RECONSTRUCTION(O)

Bridge ID:

Item#: 5-560.00 Parent#: 5-560.00 Length

Plan Year: 2018 Parent Year: 2018 1.00

FUND	РН	2024	2025	2026	2027	2028	2029	2030	Phase Total
NH	Р	\$0	\$0	\$400,000	\$0	\$0	\$0	\$0	\$400,000
FY TOT	AL:	\$0	\$0	\$400,000	\$0	\$0	\$0	\$0	\$400,000

REPLACE SIGNS ALONG THE GENE SNYDER Jefferson On NHS Description:

FREEWAY TO DENOTE OFFICIAL

CONVERSION OF THE NEW EAST END OHIO

RIVER CROSSING AS I-265.

Type of Work: SIGNING

Item#: 5-591.00 Parent#: 2024

Plan Year: 2024 Parent Year: 5-591.00 Length

Bridge ID:

	. ui .	2024 14	ront rour.	2024					
FUND	РН	2024	2025	2026	2027	2028	2029	2030	Phase Total
NH	D	\$0	\$80,000	\$0	\$0	\$0	\$0	\$0	\$80,000
NH	С	\$0	\$1,100,000	\$0	\$0	\$0	\$0	\$0	\$1,100,000
FY TOT	AL:	\$0	\$1,180,000	\$0	\$0	\$0	\$0	\$0	\$1,180,000

Jefferson On NHS Description: CONVERSION OF 2ND AND 3RD STREETS

FROM ONE-WAY TO TWO-WAY IN

DOWNTOWN LOUISVILLE - STATE FUNDED

COMPONENT OF FEDERAL GRANT

RECEIVED IN LATE 2023.

Type of Work: SAFETY

Bridge ID:

Item#: 5-592.00 Parent#: 5-592.00 Length

Plan Year: 2024 Parent Year: 2024

FUND	РН	2024	2025	2026	2027	2028	2029	2030	Phase Total
SPP	С	\$0	\$2,500,000	\$0	\$0	\$0	\$0	\$0	\$2,500,000
FY TOT	AL:	\$0	\$2,500,000	\$0	\$0	\$0	\$0	\$0	\$2,500,000

YES

Jefferson 1-264

From MP 20.900 To 22.600

On NHS Description:

RECONSTRUCT/WIDEN I-264 (WATTERSON EXPRESSWAY) FROM WESTPORT ROAD

(KY-1447) TO I-71, INCLUDING THE US-42 INTERCHANGE AS A SPUI.(PROJECT

INCLUDES 5-594)

Type of Work: RECONSTRUCTION

Item#: Plan Year: 5-804.00 Parent#: 2010 Parent Year: 5-390.00 Length 2010 1.70

Bridge ID:

FUN	D P	Ή	2024	2025	2026	2027	2028	2029	2030	Phase Total
NH	(С	\$0	\$0	\$35,000,000	\$20,000,000	\$15,000,000	\$16,050,000	\$0	\$86,050,000
FY TO	IATC	L:	\$0	\$0	\$35,000,000	\$20,000,000	\$15,000,000	\$16,050,000	\$0	\$86,050,000

Jefferson

On NHS Description:

DEDICATED FEDERAL AID STP FUNDS EARMARKED FOR LOUISVILLE URBANIZED AREA AND SUBJECT TO MPO CONTROL FOR FY 2024-2030. (FUNDING SUBJECT TO FISCAL CONSTRAINT PENDING MPO TIP).

(2020CCR) (2022CCR)

Type of Work: MATCHED FED FUNDS(O)

Item#: Plan Year: 5-965.19 Parent#:

2016 Parent Year:

5-965.19 Length

2016

Bridge ID:

FUND	РН	2024	2025	2026	2027	2028	2029	2030	Phase Total
SLO	С	\$25,800,000	\$26,800,000	\$26,800,000	\$26,800,000	\$26,800,000	\$26,800,000	\$26,800,000	\$186,600,000
FY TOT	AL:	\$25,800,000	\$26,800,000	\$26,800,000	\$26,800,000	\$26,800,000	\$26,800,000	\$26,800,000	\$186,600,000

Jefferson

CR-1007-G From MP 0.114 To 1.004

On NHS Description:

NO

WIDEN BUECHEL BANK ROAD TO 3 LANES FROM GE APPLIANCE PARK TO BUECHEL BY-PASS (00CCN) (FUNDING MOVED FROM 5-8105 IN 2010 ENACTED HIGHWAY PLAN FOR R, U, AND C PHASES.)(12CCR)

(2022CCN)

MINOR WIDENING(O) Type of Work:

Item#: Plan Year: 5-8001.00 Parent#:

2000 Parent Year:

5-8001.00 Length

0.89

2000

Bridge ID:

FUND	РН	2024	2025	2026	2027	2028	2029	2030	Phase Total
SPP	U	\$800,000	\$0	\$0	\$0	\$0	\$0	\$0	\$800,000
SPP	С	\$0	\$4,500,000	\$0	\$0	\$0	\$0	\$0	\$4,500,000
FY TOT	AL:	\$800,000	\$4,500,000	\$0	\$0	\$0	\$0	\$0	\$5,300,000

Jefferson

KY-1819

From MP 6.900 To 8.100

On NHS Description:

NO

RECONSTRUCT BILLTOWN ROAD FROM NORTH OF COLONNADES PLACE TO SOUTH

OF EASUM ROAD. (04CCN)(06CCN)(08CCR)

(10CCR)(12CCR) (2020CCR)

Type of Work: RECONSTRUCTION

5-8203.00 Parent#: 5-8203.00 Length

Item#: Plan Year:

2004 Parent Year:

2004 1.20

FUND	РН	2024	2025	2026	2027	2028	2029	2030	Phase Total
SPP	С	\$3,700,000	\$0	\$0	\$0	\$0	\$0	\$0	\$3,700,000
FY TOT	AL:	\$3,700,000	\$0	\$0	\$0	\$0	\$0	\$0	\$3,700,000

NO

Jefferson KY-1931

From MP 4.585 To 5.500

5-8810.00

Length

On NHS Description:

THREE LANE WIDENING ALONG KY-1931

FROM THE DOSS HIGH SCHOOL ENTRANCE

TO PALATKA ROAD, INCLUDING INTERSECTION IMPROVEMENTS WITH PALATKA ROAD AND TURN LANES. (14CCN)

(2020CCR)

Type of Work: MINOR WIDENING

Bridge ID:

5-8810.00 Parent#:

2014 0.92 Plan Year: 2014 Parent Year:

FUND	РН	2024	2025	2026	2027	2028	2029	2030	Phase Total
SPP	U	\$0	\$4,680,000	\$0	\$0	\$0	\$0	\$0	\$4,680,000
SPP	С	\$0	\$0	\$5,415,000	\$0	\$0	\$0	\$0	\$5,415,000
FY TOT	AL:	\$0	\$4,680,000	\$5,415,000	\$0	\$0	\$0	\$0	\$10,095,000

NO

KY-155 Jefferson

From MP 4.400 To 5.750

On NHS Description:

WIDEN TAYLORSVILLE ROAD TO 3 LANES

FROM I-265 TO KY-148. (18CCN)

Type of Work: RECONSTRUCTION

Item#: Plan Year:

Item#:

5-8908.00 Parent#:

5-8908.00 Length

Bridge ID:

Plan Ye	Year: 2018 Parent Year:			2018 1.35					
FUND	РН	2024	2025	2026	2027	2028	2029	2030	Phase Total
SPP	R	\$2,500,000	\$0	\$0	\$0	\$0	\$0	\$0	\$2,500,000
SPP	U	\$500,000	\$0	\$0	\$0	\$0	\$0	\$0	\$500,000
SPP	С	\$0	\$0	\$23,750,000	\$0	\$0	\$0	\$0	\$23,750,000
FY TOT	AL:	\$3,000,000	\$0	\$23,750,000	\$0	\$0	\$0	\$0	\$26,750,000

NO

Jefferson US-60 From MP 14.720 To 15.110

On NHS Description:

WIDEN US 60 INCLUDING REALLIGNMENT OF GILLILAND ROAD AND EASTWOOD CUTOFF (MP 14.7) TO ROCKCREST WAY (MP 15.1).

LOCALS WILL DO DESIGN FOR \$330,000. (16CCN)(18CCR)(2020CCR) (2022CCR)

Type of Work: MINOR WIDENING(O)

Item#: Plan Year:

Item#:

5-8952.00 Parent#:

2016 Parent Year:

5-8952.00 2016

Length 0.39

Bridge ID:

FUND	РН	2024	2025	2026	2027	2028	2029	2030	Phase Total
STPF	С	\$0	\$1,560,000	\$0	\$0	\$0	\$0	\$0	\$1,560,000
FY TOT	AL:	\$0	\$1,560,000	\$0	\$0	\$0	\$0	\$0	\$1,560,000

Jefferson **KY-155** Spencer KY-55 **KY-155 Spencer**

From MP 0.000 To 4.000 From MP 10.560 To 11.270 From MP 0.000 To 4.247

NO

On NHS Description:

CONSTRUCT A 2+1 ROAD ON KY 55/155 (TAYLORSVILLE ROAD) IN SPENCER COUNTY AND KY 155 (TAYLORSVILLE LAKE

ROAD) IN JEFFERSON COUNTY BY ADDING A CONTINUOUS THIRD LANE THAT SERVES AS AN ALTERNATING PASSING LANE. (16CCN)(18CCN) (2020CCR) (2022CCR)

Type of Work: RECONSTRUCTION

5-8954.00 Length Bridge ID:

Plan Year:

2016 Parent Year:

5-8954.00 Parent#:

2016 8.96

FUND	РН	2024	2025	2026	2027	2028	2029	2030	Phase Total
SPP	R	\$0	\$3,380,000	\$0	\$0	\$0	\$0	\$0	\$3,380,000
SPP	U	\$0	\$8,820,000	\$0	\$0	\$0	\$0	\$0	\$8,820,000
SPP	С	\$0	\$0	\$0	\$23,180,000	\$0	\$0	\$0	\$23,180,000
FY TOT	AL:	\$0	\$12,200,000	\$0	\$23,180,000	\$0	\$0	\$0	\$35,380,000

KENTUCKY TRANSPORTATION CABINET SIX YEAR HIGHWAY PLAN

FY - 2024 THRU FY - 2030

NO

Jefferson KY-1531 From MP 8.100 To 8.300 On NHS Description:

EASTWOOD FISHERSVILLE CONNECTOR TO

I-64 (18CCN) (2020CCR) (2022CCR)

NEW INTERCHANGE(O) Type of Work:

5-80000.00 Parent#:

Plan Year:

Item#:

2018 Parent Year:

5-80000.00 Length 2018 0.20

Bridge ID:

FUND	РН	2024	2025	2026	2027	2028	2029	2030	Phase Total
SPP	D	\$0	\$5,000,000	\$0	\$0	\$0	\$0	\$0	\$5,000,000
SPP	R	\$0	\$0	\$0	\$8,000,000	\$0	\$0	\$0	\$8,000,000
SPP	U	\$0	\$0	\$0	\$2,000,000	\$0	\$0	\$0	\$2,000,000
SPP	С	\$0	\$0	\$0	\$0	\$0	\$45,000,000	\$0	\$45,000,000
FY TOT	AL:	\$0	\$5,000,000	\$0	\$10,000,000	\$0	\$45,000,000	\$0	\$60,000,000

US-60 Jefferson

From MP 11.093 To 11.684

On NHS Description:

WIDEN US-60 TO 6 LANES FROM OLD SHELBYVILLE RD. TO NORTH ENGLISH

YES STATION RD.(18CCN) (2020CCR)

> Type of Work: MAJOR WIDENING

Item#: 5-80001.00 Parent#: 5-80001.00 Length

Plan Year: 2018 Parent Year: 2018 Bridge ID:

Plan Ye	Year: 2018 Parent Year:			2018 0.59					
FUND	РН	2024	2025	2026	2027	2028	2029	2030	Phase Total
NH	R	\$0	\$0	\$560,000	\$0	\$0	\$0	\$0	\$560,000
NH	U	\$0	\$0	\$617,325	\$0	\$0	\$0	\$0	\$617,325
NH	С	\$0	\$0	\$0	\$0	\$4,325,900	\$0	\$0	\$4,325,900
FY TOT	AL:	\$0	\$0	\$1,177,325	\$0	\$4,325,900	\$0	\$0	\$5,503,225

lefferson On NHS Description: NEW INTERCHANGE ON I-64E EAST OF THE

GENE SNYDER FREEWAY(18CCN)

(2020CCR)

NEW INTERCHANGE(O) Type of Work:

Item#: 5-80002.00 Parent#: 5-80002.00 Length Bridge ID:

Plan Year:

2018 Parent Year:

2018 0.00

FUND	РН	2024	2025	2026	2027	2028	2029	2030	Phase Total
SPP	Р	\$0	\$0	\$650,000	\$0	\$0	\$0	\$0	\$650,000
FY TOT	AL:	\$0	\$0	\$650,000	\$0	\$0	\$0	\$0	\$650,000

Jefferson On NHS Description: EXTEND PLANTSIDE DRIVE FROM REHL

ROAD TO TAYLORSVILLE ROAD. (18CCN)

(2020CCR) (2022CCR)

Type of Work: NEW ROUTE(O)

Item#: 5-80003.00 Parent#: 5-80003.00 Bridge ID: Length

Plan Year: 2018 Parent Year: 2018 0.00

FUND	РН	2024	2025	2026	2027	2028	2029	2030	Phase Total
SPP	R	\$0	\$0	\$200,000	\$0	\$0	\$0	\$0	\$200,000
SPP	U	\$0	\$0	\$800,000	\$0	\$0	\$0	\$0	\$800,000
SPP	С	\$0	\$0	\$0	\$0	\$10,000,000	\$0	\$0	\$10,000,000
FY TOT	AL:	\$0	\$0	\$1,000,000	\$0	\$10,000,000	\$0	\$0	\$11,000,000

NO

YES

US-31-E Jefferson Jefferson CS-1596-B

From MP 16.635 To 17.567 From MP 0.000 To 0.056

On NHS Description:

RECONSTRUCT EAST MARKET (US 31E) FROM FIRST ST TO JOHNSON ST TO IMPROVE PEDESTRIAN SAFETY AND

ENHANCE ECONOMIC DEVELOPMENT.

(2020CCR) (2022CCN)

Type of Work: AIR QUALITY(P)

Item#: Plan Year: 5-80053.00 Parent#: 2018 Parent Year: 5-80053.00 Length 0.99 2018

Bridge ID:

FUND	РН	2024	2025	2026	2027	2028	2029	2030	Phase Total
SPP	С	\$2,500,000	\$0	\$0	\$0	\$0	\$0	\$0	\$2,500,000
FY TOT	ΓAL:	\$2,500,000	\$0	\$0	\$0	\$0	\$0	\$0	\$2,500,000

Jefferson

CR-1015-G From MP 0.000 To 1.229

On NHS Description:

WIDEN AND IMPROVE RANGELAND RD

FROM POLAR LEVEL RDS TO NO

SHEPHERDSVILLE RD (2020CCN) (2022CCR)

Type of Work: MINOR WIDENING(O)

Item#: Plan Year: 5-80108.00 Parent#:

2020 Parent Year:

5-80108.00

2020

Length 1.23

Bridge ID:

FUND	РН	2024	2025	2026	2027	2028	2029	2030	Phase Total
SPP	R	\$0	\$1,250,000	\$0	\$0	\$0	\$0	\$0	\$1,250,000
SPP	U	\$0	\$0	\$1,100,000	\$0	\$0	\$0	\$0	\$1,100,000
SPP	С	\$0	\$0	\$0	\$3,500,000	\$0	\$0	\$0	\$3,500,000
FY TOT	AL:	\$0	\$1,250,000	\$1,100,000	\$3,500,000	\$0	\$0	\$0	\$5,850,000

Jefferson

KY-2055

From MP 0.295 To 0.763

On NHS Description:

CONSTRUCT A SIDEWALK ALONG MT HOLLY RD FROM CHARLENE DR TO FOX AVE FOR

CORAL RIDGE ELEMENTARY (2020CCN)

Type of Work: TRANSP ENHANCEMENT(P)

Item#:

5-80110.00 Parent#:

5-80110.00

Length

NO

Bridge ID:

2020 Plan Year: 2020 Parent Year: 0.47 FUND PH 2024 2025 2026 2027 2028 2029 2030 **Phase Total** \$150,000 SPP D \$150,000 \$0 \$0 \$0 \$0 \$0 \$0 \$0 \$0 \$0 \$0 \$0 \$30,000 SPP R \$0 \$30,000 \$0 \$0 \$0 \$0 SPP U \$0 \$30,000 \$0 \$30,000 SPP С \$0 \$280,000 \$0 \$0 \$280,000 \$0 \$0 \$0 **FY TOTAL:** \$150,000 \$60,000 \$280,000 \$0 \$0 \$0 \$0 \$490,000

Jefferson

US-31-E

From MP 15.600 To 15.700

On NHS Description:

RECONSTRUCT THE INTERSECTION OF BARDSTOWN ROAD (US 31E) AND BAXTER AVENUE (KY 1703) FOR PEDESTRIAN

SAFETY

Type of Work: I-CHANGE RECONST(O)

5-80151.00 Parent#: 5-80151.00 Length

Plan Year:

Item#:

2020 Parent Year:

2020 0.10

Bridge ID:

YES

FUN	ID	PH	2024	2025	2026	2027	2028	2029	2030	Phase Total
SPF	Р	С	\$150,000	\$0	\$0	\$0	\$0	\$0	\$0	\$150,000
FY T	ОТ	AL:	\$150,000	\$0	\$0	\$0	\$0	\$0	\$0	\$150,000

NO

KY-2050 **Jefferson**

From MP 0.950 To 1.500

On NHS Description:

REDUCE CONGESTION, IMPROVE SAFETY, AND ENHANCE MOBILITY ON KY 2050 (HERR

LANE) FROM PRINCE VALIANT DRIVE/ WESTMAR TERRACE TO BEDFORD LANE.

(2022CCN)

Type of Work:

CONGESTION MITIGTN(O)

5-80200.00 Parent#:

Plan Year:

Item#:

2022 Parent Year:

5-80200.00 Length 2022 0.55

Bridge ID:

FUND	РН	2024	2025	2026	2027	2028	2029	2030	Phase Total
SPP	D	\$350,000	\$0	\$0	\$0	\$0	\$0	\$0	\$350,000
SPP	R	\$0	\$55,000	\$0	\$0	\$0	\$0	\$0	\$55,000
SPP	U	\$0	\$0	\$160,000	\$0	\$0	\$0	\$0	\$160,000
SPP	С	\$0	\$0	\$0	\$2,160,000	\$0	\$0	\$0	\$2,160,000
FY TOT	AL:	\$350.000	\$55.000	\$160,000	\$2,160,000	\$0	\$0	\$0	\$2,725,000

NO

Jefferson KY-1065 From MP 4.930 To 7.660

On NHS Description:

IMPROVE SAFETY AND REDUCE

CONGESTION ON KY 1065 (OUTER LOOP) FROM I-65 TO KY 2052 (SHEPHERDSVILLE ROAD). PROJECT WILL EVALUATE THE ADDITION OF ONE TRAVEL LANE IN EACH

DIRECTION AND CONSIDER

ACCOMMODATIONS FOR BICYCLISTS AND

PEDESTRIANS (2022CCN)

Type of Work: SAFETY(P)

Bridge ID:

Item#: 5-80203.00 Parent#: 5-80203.00 Length Plan Year:

2022 Parent Year: 2022 2.73

FUND	РН	2024	2025	2026	2027	2028	2029	2030	Phase Total
SPP	D	\$0	\$2,180,000	\$0	\$0	\$0	\$0	\$0	\$2,180,000
SPP	R	\$0	\$0	\$0	\$3,270,000	\$0	\$0	\$0	\$3,270,000
SPP	U	\$0	\$0	\$0	\$2,730,000	\$0	\$0	\$0	\$2,730,000
SPP	С	\$0	\$0	\$0	\$0	\$0	\$27,250,000	\$0	\$27,250,000
FY TOT	AL:	\$0	\$2,180,000	\$0	\$6,000,000	\$0	\$27,250,000	\$0	\$35,430,000

Jefferson **KY-1931** From MP 5.480 To 7.700

On NHS Description:

NO

Bridge ID:

IMPROVE SAFETY AND REDUCE CONGESTION ON KY 1931 (MANSLICK ROAD) FROM KY 1931 (ST. ANDREWS CHURCH ROAD) TO I-264 (HENRY WATTERSON

EXPRESSWAY). PROJECT WILL EVALUATE 3-

LANE WIDENING AND CONSIDER

ACCOMMODATIONS FOR BICYCLISTS AND

PEDESTRIANS. (2022CCN)

Type of Work: CONGESTION MITIGTN(O)

5-80204.00 Parent#: Item#: 5-80204.00 Length

Plan Year: 2022 Parent Year: 2022 2.22

FUND	РН	2024	2025	2026	2027	2028	2029	2030	Phase Total
SPP	D	\$1,557,500	\$0	\$0	\$0	\$0	\$0	\$0	\$1,557,500
SPP	R	\$0	\$0	\$6,325,500	\$0	\$0	\$0	\$0	\$6,325,500
SPP	U	\$0	\$0	\$11,559,000	\$0	\$0	\$0	\$0	\$11,559,000
SPP	С	\$0	\$0	\$0	\$0	\$10,270,000	\$0	\$0	\$10,270,000
FY TOT	AL:	\$1,557,500	\$0	\$17,884,500	\$0	\$10,270,000	\$0	\$0	\$29,712,000

NO

KY-61 Jefferson

From MP 1.395 To 8.400

On NHS Description:

IMPROVE SAFETY, REDUCE CONGESTION,

AND IMPROVE MULTI-MODAL

TRANSPORTATION OPTIONS ALONG KY 61 FROM COMMERCE CROSSINGS DR (BMP 1.395) TO BRIDEN AVENUE (EMP 8.400) INCLUDING THE I-264 (WATTERSON EXPRESSWAY) AND I-265 (GENE SNYDER FREEWAY) INTERCHANGES. (2022CCN)

Type of Work: RECONSTRUCTION(O)

Bridge ID:

Item#: 5-80205.00 Parent#: 5-80205.00 Length

Plan Year: 2022 Parent Year: 2022 7.01

FUND	РН	2024	2025	2026	2027	2028	2029	2030	Phase Total
SPP	D	\$0	\$6,310,000	\$0	\$0	\$0	\$0	\$0	\$6,310,000
SPP	R	\$0	\$0	\$0	\$10,510,000	\$0	\$0	\$0	\$10,510,000
SPP	U	\$0	\$0	\$0	\$0	\$10,570,000	\$0	\$0	\$10,570,000
SPP	С	\$0	\$0	\$0	\$0	\$0	\$0	\$58,850,000	\$58,850,000
FY TOT	AL:	\$0	\$6,310,000	\$0	\$10,510,000	\$10,570,000	\$0	\$58,850,000	\$86,240,000

NO

CR-1006-N **Jefferson**

From MP 0.000 To 0.009

On NHS Description:

DESIGN AND CONSTRUCTION OF A REALIGNED OLD BARDSTOWN ROAD TO

ALIGN WITH THE ENTRANCE TO

WALGREENS AT HILLOCK. (MILEPOINT 0.0 TO MILEPOINT 0.01) WITH A MEMORANDUM OF AGREEMENT WITH THE LOUISVILLE METRO GOVERNMENT. (2022CCN)

Type of Work: AIR QUALITY(P)

Bridge ID:

Item#: 5-80250.00 Parent#: 5-80250.00 Length

2022 Plan Year: 2022 Parent Year: 0.01

FUND	РН	2024	2025	2026	2027	2028	2029	2030	Phase Total
SPP	D	\$70,000	\$0	\$0	\$0	\$0	\$0	\$0	\$70,000
SPP	U	\$40,000	\$0	\$0	\$0	\$0	\$0	\$0	\$40,000
SPP	С	\$0	\$400,000	\$0	\$0	\$0	\$0	\$0	\$400,000
FY TOT	AL:	\$110,000	\$400,000	\$0	\$0	\$0	\$0	\$0	\$510,000

YES

Jefferson I -65 From MP 0.000 To 0.155

On NHS Description:

Bridge ID:

IMPROVE ALIGNMENT OF THE I 65 SOUTHBOUND RAMP TO BROOK/

JEFFERSON THROUGH THE ADDITION OF LANES AND IMPROVED GEOMETRY.

(2022CCN)

Type of Work: AIR QUALITY(P)

Item#: 5-80251.00 Parent#: 5-80251.00 Length

Plan Year: 2022 Parent Year: 2022 0.16

FUND	РН	2024	2025	2026	2027	2028	2029	2030	Phase Total
NH	D	\$520,000	\$0	\$0	\$0	\$0	\$0	\$0	\$520,000
NH	R	\$0	\$30,000	\$0	\$0	\$0	\$0	\$0	\$30,000
NH	U	\$0	\$920,000	\$0	\$0	\$0	\$0	\$0	\$920,000
NH	С	\$0	\$0	\$11,460,000	\$0	\$0	\$0	\$0	\$11,460,000
FY TOT	AL:	\$520,000	\$950,000	\$11,460,000	\$0	\$0	\$0	\$0	\$12,930,000

YES

US-31-E **Jefferson**

From MP 13.129 To 14.630

On NHS Description:

RESURFACING, SAFETY IMPROVEMENTS, AND PEDESTRIAN ACCESS IMPROVEMENTS

ON US 31E FROM MP 14.625 (EASTERN PARKWAY) TO MILEPOINT 13.125 (TAYLORSVILLE ROAD). (2022CCN)

Type of Work: AIR QUALITY(P)

5-80253.00 Parent#: 5-80253.00

Plan Year:

Item#:

2022 Parent Year:

Length 2022 1.50

Bridge ID:

FUND	РΗ	2024	2025	2026	2027	2028	2029	2030	Phase Total
SPP	D	\$0	\$50,000	\$0	\$0	\$0	\$0	\$0	\$50,000
SPP	С	\$0	\$0	\$1,450,000	\$0	\$0	\$0	\$0	\$1,450,000
FY TOT	AL:	\$0	\$50,000	\$1,450,000	\$0	\$0	\$0	\$0	\$1,500,000

Jefferson KY-1819 From MP 11.760 To 12.810

On NHS Description:

REDUCE CONGESTION, IMPROVE SAFETY, AND ENHANCE MOBILITY ON KY 1819 (WATTERSON TRAIL) FROM BLUEGRASS

PARKWAY TO BLANKENBAKER PARKWAY

(KY 913) (2022CCN)

Type of Work: AIR QUALITY(P)

Item#: Plan Year: 5-80258.00 Parent#:

2022 Parent Year:

5-80258.00

Length 2022 1.05

NO

Bridge ID:

FUND	РН	2024	2025	2026	2027	2028	2029	2030	Phase Total
SPP	D	\$0	\$200,000	\$0	\$0	\$0	\$0	\$0	\$200,000
SPP	U	\$0	\$0	\$1,535,000	\$0	\$0	\$0	\$0	\$1,535,000
SPP	С	\$0	\$0	\$0	\$7,200,000	\$0	\$0	\$0	\$7,200,000
FY TOT	AL:	\$0	\$200,000	\$1,535,000	\$7,200,000	\$0	\$0	\$0	\$8,935,000

YES

Jefferson US-31-E From MP 13.129 To 14.630

On NHS Description:

RIGHT SIZING AND PEDESTRIAN ACCESS IMPROVEMENTS ON US 31E FROM

MILEPOINT 14.625 TO MILEPOINT 13.125

(2022CCN)

Type of Work: AIR QUALITY(P)

Item#: Plan Year: 5-80259.00 Parent#:

2022 Parent Year:

5-80259.00 2022

1.50

Length

Bridge ID:

FUND	РН	2024	2025	2026	2027	2028	2029	2030	Phase Total
SPP	D	\$0	\$50,000	\$0	\$0	\$0	\$0	\$0	\$50,000
SPP	С	\$0	\$0	\$1,450,000	\$0	\$0	\$0	\$0	\$1,450,000
FY TOT	AL:	\$0	\$50,000	\$1,450,000	\$0	\$0	\$0	\$0	\$1,500,000

YES

Jefferson

US-31-E

From MP 0.000 To 5.600

On NHS Description:

REDUCE CONGESTION, IMPROVE SAFETY AND ENHANCE MOBILITY ALONG THE US 31E (BARDSTOWN ROAD) CORRIDOR FROM THE BULLITT/JEFFERSON COUNTY LINE TO KY 1065 (BEULAH CHURCH/SEATONVILLE

ROAD). (MP 0.0 - MP 5.6) (2022CCN)

Type of Work: PLANNING-OKI(O)

Item#:

5-80261.00 Parent#:

5-80261.00 Length

				_
Plan Year:	2022	Parent Year:	2022	5.60

FUND	РН	2024	2025	2026	2027	2028	2029	2030	Phase Total
SPP	Р	\$450,000	\$0	\$0	\$0	\$0	\$0	\$0	\$450,000
FY TOT	AL:	\$450,000	\$0	\$0	\$0	\$0	\$0	\$0	\$450,000

NO

YES

Jessamine Jessamine US-27-X US-27 Jessamine Jessamine **US-27** Jessamine US-27-X

From MP 0.000 To 0.061 From MP 10.825 To 11.110 From MP 10.825 To 11.008 From MP 2.378 To 3.890 From MP 8.410 To 10.457

On NHS Description:

EAST NICHOLASVILLE BYPASS SECTION 1B FROM 125 FEET NORTH OF KY 169 TO END OF PROJECT AT TIE-IN TO WEST BYPASS. THIS INCLUDES THE INTERCHANGE AT US 27 NORTH OF NICHOLASVILLE (14CCR)

(2022CCN)

Type of Work: NEW ROUTE(O)

Item#: Plan Year:

Jessamine

7-87.30 Parent#:

KY-169

7-87.10 Length Bridge ID:

2014 Parent Year: 2014 4.09

FUND	РН	2024	2025	2026	2027	2028	2029	2030	Phase Total
SPP	С	\$0	\$0	\$0	\$44,460,000	\$0	\$0	\$0	\$44,460,000
FY TOT	AL:	\$0	\$0	\$0	\$44,460,000	\$0	\$0	\$0	\$44,460,000

NO

Jessamine

KY-1980

From MP 0.000 To 3.205

On NHS Description:

IMPROVE ROADWAY GEOMETRICS. TYPICAL SECTION, AND ROADWAY HAZARDS ON KY

1980 (BRANNON RD) FROM US 68 (HARRODSBURG RD) TO US 27 (NICHOLASVILLE RD)(12CCR)(18CCN)

(2022CCR)

Type of Work: SAFETY

Item#: Plan Year: 7-414.00 Parent#: 2012 Parent Year: 7-414.00 Length 2012 3.21

Bridge ID:

FUND	РН	2024	2025	2026	2027	2028	2029	2030	Phase Total
SPP	С	\$0	\$0	\$21,270,000	\$0	\$0	\$0	\$0	\$21,270,000
FY TOT	AL:	\$0	\$0	\$21,270,000	\$0	\$0	\$0	\$0	\$21,270,000

Jessamine KY-169 Woodford KY-169 From MP 18.640 To 19.180 From MP 0.000 To 3.540

On NHS Description:

IMPROVE KY-169 FROM NORTH OF CLEAR CREEK RD IN JESSAMINE COUNTY TO

NORTH OF KY-1967 IN WOODFORD COUNTY.

(2020CCN)

Type of Work:

SPOT IMPROVEMENTS(O)

Item#: 7-80108.00 Parent#: 7-80108.00 Length 4.08

Plan Year:

2020 Parent Year:

2020

Bridge ID:

NO

FUND	РН	2024	2025	2026	2027	2028	2029	2030	Phase Total
SPP	R	\$0	\$5,150,000	\$0	\$0	\$0	\$0	\$0	\$5,150,000
SPP	U	\$0	\$5,350,000	\$0	\$0	\$0	\$0	\$0	\$5,350,000
SPP	С	\$0	\$0	\$0	\$16,800,000	\$0	\$0	\$0	\$16,800,000
FY TOT	AL:	\$0	\$10,500,000	\$0	\$16,800,000	\$0	\$0	\$0	\$27,300,000

NO

Jessamine Mercer

US-68 US-68

From MP 0.000 To 1.380

From MP 14.450 To 20.058

On NHS Description:

SAFETY IMPROVEMENTS: FEASIBILITY STUDY TO IMPROVE THE SAFETY AND DRIVER EXPECTION ON US 68IN MERCER AND JESSAMINE COUNTIES NEAR THE KY RIVER. (MP 14.45 IN MERCER COUNTY TO MP 1.38 IN JESSAMINE COUNTY) (2022CCN)

Type of Work: SAFETY(P)

Bridge ID:

Item#: 7-80251.00 Parent#: 7-80251.00 Length Plan Year:

6.99 2022 Parent Year: 2022

FUND	РН	2024	2025	2026	2027	2028	2029	2030	Phase Total
SPP	Р	\$250,000	\$0	\$0	\$0	\$0	\$0	\$0	\$250,000
FY TOT	AL:	\$250,000	\$0	\$0	\$0	\$0	\$0	\$0	\$250,000

US-460 Johnson Magoffin US-460

From MP 0.000 To 7.620 From MP 14.570 To 20.406 On NHS Description: YES

IMPROVE US 460 FROM THE INTERSECTION

WITH KY 114 TO THE INTERCHANGE WITH

US 23 (2020CCR) (2022CCR)

Type of Work: MAJOR WIDENING(O)

Item#: Plan Year: 10-80101.00 Parent#: 2020 Parent Year: 10-80101.00 Length 2020 13.46

Bridge ID:

FUND	РН	2024	2025	2026	2027	2028	2029	2030	Phase Total
SPP	D	\$0	\$3,750,000	\$0	\$0	\$0	\$0	\$0	\$3,750,000
SPP	R	\$0	\$0	\$1,120,000	\$0	\$0	\$0	\$0	\$1,120,000
SPP	U	\$0	\$0	\$500,000	\$0	\$0	\$0	\$0	\$500,000
SPP	С	\$0	\$0	\$0	\$37,500,000	\$0	\$0	\$0	\$37,500,000
FY TOT	AL:	\$0	\$3,750,000	\$1,620,000	\$37,500,000	\$0	\$0	\$0	\$42,870,000

Johnson KY-40 From MP 9.800 To 10.700

On NHS Description:

IMPROVE ROADWAY GEOMETRICS AND CAPACITY FROM GARBAGE HOLLOW TO

EAST OF MILL STREET. (2020CCR)

(2022CCR)

Type of Work: RECONSTRUCTION

Plan Year:

12-149.00 Parent#:

Length

NO

Bridge ID:

Item#: 12-149.00 2020 Parent Year: 2020 0.90

FUND	РΗ	2024	2025	2026	2027	2028	2029	2030	Phase Total
SPP	R	\$0	\$3,000,000	\$0	\$0	\$0	\$0	\$0	\$3,000,000
SPP	U	\$0	\$0	\$3,000,000	\$0	\$0	\$0	\$0	\$3,000,000
SPP	С	\$0	\$0	\$0	\$8,189,000	\$0	\$0	\$0	\$8,189,000
FY TOT	AL:	\$0	\$3,000,000	\$3,000,000	\$8,189,000	\$0	\$0	\$0	\$14,189,000

NO

Johnson KY-172 From MP 0.000 To 12.370

On NHS Description:

PERFORM A DESIGN STUDY TO EXAMINE POTENTIAL SPOT IMPROVEMENTS ON KY

172 TO MATCH MAGOFFIN CO.

IMPROVEMENTS.

Type of Work: **DESIGN ENGINEERING**

Item#: Plan Year: 12-171.00 Parent#: 2024 Parent Year: 12-171.00 2024 12.37

Length

Bridge ID:

FUND PH 2024 2025 2026 2027 2028 2029 2030 **Phase Total** SPP Ρ \$0 \$0 \$0 \$450,000 \$0 \$450,000 \$0 \$0 **FY TOTAL:** \$0 \$450,000 \$0 \$0 \$0 \$0 \$0 \$450,000

NO

KY-40 Johnson

From MP 9.375 To 9.575

On NHS Description:

ADDRESS GEOMETRIC AND SAFETY ISSUES AND FUTURE CONGESTION MITIGATION ON KY 40 FROM 0.10 MILE WEST OF TEAYS BR.

ROAD TO 0.10 MILE EAST OF TEAYS BR. ROAD.(12CCR) (2020CCN) (2022CCR)

Type of Work: SAFETY(P)

Item#: Plan Year: 12-194.00 Parent#: 2012 Parent Year: 12-194.00 Length 2012 0.20

FUND	РН	2024	2025	2026	2027	2028	2029	2030	Phase Total
SPP	R	\$500,000	\$0	\$0	\$0	\$0	\$0	\$0	\$500,000
SPP	U	\$500,000	\$0	\$0	\$0	\$0	\$0	\$0	\$500,000
SPP	С	\$0	\$2,300,000	\$0	\$0	\$0	\$0	\$0	\$2,300,000
FY TOT	AL:	\$1,000,000	\$2,300,000	\$0	\$0	\$0	\$0	\$0	\$3,300,000

NO

KY-40 Johnson

From MP 9.155 To 9.800

On NHS Description:

IMPROVE ROADWAY GEOMETRICS AND CAPACITY ON KY 40 FROM KY 321 TO

GARBAGE HOLLOW (2020CCN) (2022CCR)

Type of Work: SAFETY(P)

12-80100.00 Parent#:

12-80100.00 Length Bridge ID:

Item#: Plan Year: 2020 Parent Year: 2020 0.65

FUND	РН	2024	2025	2026	2027	2028	2029	2030	Phase Total
SPP	D	\$811,000	\$0	\$0	\$0	\$0	\$0	\$0	\$811,000
SPP	R	\$0	\$579,000	\$0	\$0	\$0	\$0	\$0	\$579,000
SPP	U	\$0	\$0	\$7,019,000	\$0	\$0	\$0	\$0	\$7,019,000
SPP	С	\$0	\$0	\$0	\$0	\$9,253,000	\$0	\$0	\$9,253,000
FY TOT	AL:	\$811,000	\$579,000	\$7,019,000	\$0	\$9,253,000	\$0	\$0	\$17,662,000

NO

Johnson KY-321 From MP 7.113 To 8.791

On NHS Description:

ADDRESS CONGESTION AND SAFETY ISSUES ON KY 321 FROM THE 6TH STREET TO THE JUNCTION OF KY 321 AND KY 40

(2020CCN) (SAME AS 12-8102 IN 2020 HIGHWAY PLAN) (2022CCR)

Type of Work: AIR QUALITY(P)

Item#: Plan Year: 12-80116.00 Parent#:

2022 Parent Year:

12-80116.00 2022

Length

1.68

Bridge ID:

FUND	РΗ	2024	2025	2026	2027	2028	2029	2030	Phase Total
SPP	D	\$0	\$1,770,000	\$0	\$0	\$0	\$0	\$0	\$1,770,000
SPP	R	\$0	\$0	\$0	\$6,650,000	\$0	\$0	\$0	\$6,650,000
SPP	U	\$0	\$0	\$0	\$3,170,000	\$0	\$0	\$0	\$3,170,000
SPP	С	\$0	\$0	\$0	\$0	\$0	\$37,220,000	\$0	\$37,220,000
FY TOT	AL:	\$0	\$1,770,000	\$0	\$9,820,000	\$0	\$37,220,000	\$0	\$48,810,000

Johnson

KY-40 Johnson

From MP 8.000 To 9.500

On NHS Description:

NO

CONSTRUCT ACCESS ROAD TO PROPOSED JOHNSON COUNTY HIGH SCHOOL AND

MIDDLE SCHOOL CAMPUS. TO INTERSECT WITH KY 40 AT MILEPOINT 8.85 (2022CCN)

Type of Work: NEW ROUTE(O)

Item#: Plan Year:

2022 Parent Year:

12-80250.00 Parent#:

12-80250.00 2022

Length

1.50

Bridge ID:

FUND	РН	2024	2025	2026	2027	2028	2029	2030	Phase Total
SPP	R	\$0	\$750,000	\$0	\$0	\$0	\$0	\$0	\$750,000
SPP	U	\$0	\$350,000	\$0	\$0	\$0	\$0	\$0	\$350,000
SPP	С	\$0	\$0	\$10,609,253	\$0	\$0	\$0	\$0	\$10,609,253
FY TOT	AL:	\$0	\$1,100,000	\$10,609,253	\$0	\$0	\$0	\$0	\$11,709,253

YES

Kenton

I -75

From MP 191.277 To 191.777

On NHS Description:

UPGRADE THE EXISTING I-71/75 BRENT SPENCE BRIDGE CORRIDOR AT THE OHIO RIVER BETWEEN COVINGTON, KY AND

CINCINNATI, OHIO. (02KYD)

Type of Work:

CONGESTION MITIGTN(O)

Item#: Plan Year:

2000 Parent Year:

6-17.00 Parent#:

6-17.00

Length 0.50

2000

FUN	ND	РН	2024	2025	2026	2027	2028	2029	2030	Phase Total
N	Н	С	\$0	\$0	\$0	\$0	\$5,000,000	\$64,330,000	\$142,590,000	\$211,920,000
FY T	ГОТ	AL:	\$0	\$0	\$0	\$0	\$5,000,000	\$64,330,000	\$142,590,000	\$211,920,000

Kenton On NHS Description: CONSTRUCT A COMPANION BRIDGE TO THE

EXISTING I-71/75 BRENT SPENCE BRIDGE OVER THE OHIO RIVER BETWEEN COVINGTON, KY AND CINCINNATI, OH. (KY SHARE)(FEDERAL BRIDGE IMPROVEMENT

PROGRAM GRANT FUNDING)

Type of Work: CONGESTION MITIGTN(O)

Bridge ID:

6-17.30 Parent#:

Item#:

Item#:

2022 Parent Year: Plan Year: 2022

FUND	РН	2024	2025	2026	2027	2028	2029	2030	Phase Total
KYD	С	\$20,000,000	\$108,000,000	\$230,400,000	\$172,000,000	\$172,000,000	\$158,270,000	\$82,410,000	\$943,080,000
FY TOT	AL:	\$20,000,000	\$108,000,000	\$230,400,000	\$172,000,000	\$172,000,000	\$158,270,000	\$82,410,000	\$943,080,000

Kenton On NHS Description: CONSTRUCT A COMPANION BRIDGE TO THE

EXISTING I-71/75 BRENT SPENCE BRIDGE OVER THE OHIO RIVER BETWEEN COVINGTON, KY AND CINCINNATI, OH. (KY SHARE)(DEDICATED STATE GENERAL

FUNDS)

CONGESTION MITIGTN(O) Type of Work:

Item#: 6-17.31 Parent#: 6-17.30 Length **Bridge ID:**

6-17.00

Length

Plan Year: 2022 Parent Year: 2022

FUND	РН	2024	2025	2026	2027	2028	2029	2030	Phase Total
FD56	С	\$18,000,000	\$54,000,000	\$74,600,000	\$53,000,000	\$48,000,000	\$2,400,000	\$0	\$250,000,000
FY TOT	AL:	\$18,000,000	\$54,000,000	\$74,600,000	\$53,000,000	\$48,000,000	\$2,400,000	\$0	\$250,000,000

Kenton On NHS Description: CONSTRUCT A COMPANION BRIDGE TO THE

EXISTING I-71/75 BRENT SPENCE BRIDGE OVER THE OHIO RIVER BETWEEN COVINGTON, KY AND CINCINNATI, OH.

(GARVEE BOND COMPONENT)

Type of Work: CONGESTION MITIGTN(O) Item#: 6-17.32 Parent#: 6-17.30 Bridge ID: Length

Plan Year: 2022 Parent Year: 2022

FUND	РН	2024	2025	2026	2027	2028	2029	2030	Phase Total
IF	С	\$0	\$0	\$150,000,000	\$0	\$0	\$0	\$0	\$150,000,000
FY TOT	AL:	\$0	\$0	\$150,000,000	\$0	\$0	\$0	\$0	\$150,000,000

KY-1303 From MP 0.000 To 1.100 Kenton On NHS Description: IMPROVE SAFETY AND REDUCE

> CONGESTION ON KY-1303 FROM KY-536 TO NO

BEECHGROVE ELEMENTARY (PRIORITY SECTION 4). DESIGN PHASE UNDER PARENT NO. 6-162.01. (2012BOP)(16CCR)

(18CCR) (2022CCR)

Type of Work: RECONSTRUCTION

6-162.10 Parent#: Bridge ID: 6-162.01 Length

Plan Year: 2016 Parent Year: 2016 1.10

FUND	PH	2024	2025	2026	2027	2028	2029	2030	Phase Total
SPP	С	\$0	\$0	\$9,000,000	\$0	\$0	\$0	\$0	\$9,000,000
FY TOT	AL:	\$0	\$0	\$9,000,000	\$0	\$0	\$0	\$0	\$9,000,000

NO

Kenton **KY-536**

From MP 1.061 To 2.542

6-162.01

On NHS Description:

IMPROVE SAFETY AND REDUCE

CONGESTION ON KY-536 FROM KY 1303 TO WILLIAMSWOOD ROAD/CALVARY DRIVE

(PRIORITY SECTION 2). DESIGN PHASE UNDER PARENT NO. 6-162.01. (2012BOP)

(18CCN) (2020CCR)

Type of Work: RECONSTRUCTION

Bridge ID:

Length

6-162.30 Parent#:

2018 Plan Year: 2018 Parent Year: 1.48

FUND	РН	2024	2025	2026	2027	2028	2029	2030	Phase Total
STPF	С	\$0	\$28,000,000	\$0	\$0	\$0	\$0	\$0	\$28,000,000
FY TOT	AL:	\$0	\$28,000,000	\$0	\$0	\$0	\$0	\$0	\$28,000,000

NO

Kenton **KY-536**

From MP 2.542 To 4.476

On NHS Description:

IMPROVE SAFETY AND REDUCE

CONGESTION ON KY-536 FROM

WILLIAMSWOOD ROAD/CALVARY DRIVE TO KY-17 (PRIORITY SECTION 3). DESIGN PHASE UNDER PARENT NO. 6-162.01.

(2012BOP)(18CCR) (2020CCR)

RECONSTRUCTION Type of Work:

Item#:

6-162.40 Parent#:

6-162.01

Bridge ID:

Item#: Length

Plan Year: 2018 Parent Year:

2018 1.93

FUND	РН	2024	2025	2026	2027	2028	2029	2030	Phase Total
SPP	U	\$0	\$0	\$1,760,000	\$0	\$0	\$0	\$0	\$1,760,000
SPP	С	\$0	\$0	\$0	\$38,080,000	\$0	\$0	\$0	\$38,080,000
FY TOT	AL:	\$0	\$0	\$1,760,000	\$38,080,000	\$0	\$0	\$0	\$39,840,000

Kenton KY-17 From MP 21.571 To 23.900

On NHS Description:

YES

CONVERT SCOTT STREET/GREENUP STREET (KY 17) ONE-WAY COUPLET TO

TWO-WAY STREETS AND UPGRADE MADISON PIKE IN COVINGTON.

Type of Work:

Item#:

6-359.00 Parent#:

6-359.00 Length Bridge ID:

CONGESTION MITIGTN(O)

Plan Year:

2022 Parent Year:

2022 2.33

FUND	РН	2024	2025	2026	2027	2028	2029	2030	Phase Total
STPF	С	\$2,600,000	\$0	\$0	\$0	\$0	\$0	\$0	\$2,600,000
FY TOT	AL:	\$2,600,000	\$0	\$0	\$0	\$0	\$0	\$0	\$2,600,000

YES

Kenton KY-17

From MP 18.150 To 18.900

On NHS Description:

IMPROVE SAFETY AND REDUCE

CONGESTION ON KY-17 AT THE I-275 INTERCHANGE. (18CCR) (2020CCR)

Type of Work:

Bridge ID:

CONGESTION MITIGATION

Item#: 6-449.00 Parent#: 6-449.00 Length

Plan Year: 2018 Parent Year: 2018 0.75

FUND	РН	2024	2025	2026	2027	2028	2029	2030	Phase Total
SPP	R	\$0	\$10,500,000	\$0	\$0	\$0	\$0	\$0	\$10,500,000
SPP	U	\$0	\$0	\$2,000,000	\$0	\$0	\$0	\$0	\$2,000,000
SPP	С	\$0	\$0	\$0	\$10,500,000	\$0	\$0	\$0	\$10,500,000
FY TOT	AL:	\$0	\$10,500,000	\$2,000,000	\$10,500,000	\$0	\$0	\$0	\$23,000,000

From MP 5.010 To 6.248

6-450.00

Length

On NHS Description: IMPROVE SAFETY AND REDUCE NO

CONGESTION ALONG KY-1303

(TURKEYFOOT RD) FROM DUDLEY RD TO US-25 (DIXIE HWY). (18CCR) (2020CCR)

CONGESTION MITIGATION Type of Work:

Bridge ID:

6-450.00 Parent#:

KY-1303

Kenton

Item#:

Plan Year:

Plan Year: 2018 Parent Year: 2018 1.24

FUND	РН	2024	2025	2026	2027	2028	2029	2030	Phase Total
SPP	D	\$0	\$3,500,000	\$0	\$0	\$0	\$0	\$0	\$3,500,000
SPP	R	\$0	\$0	\$4,920,000	\$0	\$0	\$0	\$0	\$4,920,000
SPP	U	\$0	\$0	\$0	\$3,120,000	\$0	\$0	\$0	\$3,120,000
SPP	С	\$0	\$0	\$0	\$0	\$0	\$0	\$32,480,000	\$32,480,000
FY TOT	AL:	\$0	\$3,500,000	\$4,920,000	\$3,120,000	\$0	\$0	\$32,480,000	\$44,020,000

CS-2097 Kenton From MP 0.144 To 0.223 On NHS Description: WEST 15TH STREET; ADDRESS DEFICIENCIES OF BRIDGE AND NO

APPROACHES OVER CSX RR IN COVINGTON (FUNDS TO BE PROVIDED BY THE CITY AS

PER MEMORANDUM OF AGREEMENT).

(059C00029N)(12CCR)(SD)

AM-BRIDGE (P) Type of Work: Item#: 6-1070.00 Bridge ID: 059C00029N 6-1070.00 Parent#: Length

Plan Year: 2008 Parent Year: 2008 0.08

2016 Parent Year:

FUND	PH	2024	2025	2026	2027	2028	2029	2030	Phase Total
SPP	С	\$3,262,646	\$0	\$0	\$0	\$0	\$0	\$0	\$3,262,646
FY TO	TAL:	\$3,262,646	\$0	\$0	\$0	\$0	\$0	\$0	\$3,262,646

Kenton **US-25** From MP 8.583 To 8.667 On NHS Description: IMPROVE EXISTING ALIGNMENT WITH BUTTERMILK PIKE, ORPHANAGE ROAD, AND NO US 25. FT. MITCHELL WILL PAY \$50,000

TOWARD DESIGN. (16CCN)(18CCN)

(2020CCR) (2022CCR)

Type of Work: RECONSTRUCTION(O)

Item#: 6-8951.00 Parent#: 6-8951.00 Length Bridge ID:

2016

0.08

FUND PH 2024 2025 2026 2027 2028 2029 2030 **Phase Total** SPP \$0 \$0 \$0 \$18,000,000 R \$0 \$18,000,000 \$0 \$0 SPP U \$0 \$0 \$2,500,000 \$0 \$0 \$0 \$0 \$2,500,000 SPP С \$0 \$6,000,000 \$0 \$0 \$0 \$6,000,000 \$0 \$0 \$0 FY TOTAL: \$18,000,000 \$2,500,000 \$0 \$6,000,000 \$0 \$0 \$26,500,000

Kenton **KY-236** From MP 0.141 To 1.368

On NHS Description:

NO

RECONSTRUCT KY 236 (STEVENSON ROAD) FROM ALICE STREET TO JACQUELINE DRIVE.(18CCN) (2020CCR) KENTON CO. GOVERNMENT WILL ALLOCATE \$250,000 TO SANITARY SEWER AND WATERLINE RELOCATION. THE CITY OF ERLANGER UP TO \$350,000. THE CITY OF ERLANGER IS ES ELIGIBLE TO APPLY TO SD1 FOR UP TO 50% OF THE TOTAL COST OF STORM WATER

INFRASTRUCTURE. (2022CCR)

Type of Work: RECONSTRUCTION

Bridge ID:

6-80002.00 6-80002.00 Parent#: Length 2018

1.23

Plan Year:

Item#:

2018 Parent Year:

FUND	РН	2024	2025	2026	2027	2028	2029	2030	Phase Total
SPP	R	\$0	\$0	\$0	\$0	\$12,000,000	\$6,600,000	\$0	\$18,600,000
SPP	U	\$0	\$0	\$0	\$0	\$0	\$0	\$6,380,000	\$6,380,000
FY TOT	ΔΙ ·	\$0	\$0	\$0	\$0	\$12 000 000	\$6,600,000	\$6 380 000	\$24 980 000

YES

Kenton **KY-17** From MP 17.268 To 19.600

On NHS Description:

RESURFACE AND REPAIR MEDIAN ON KY 17

FROM PIONEER PARK TO KYLES LANE

(2020CCN)

Type of Work: SAFETY(P)

Item#: Plan Year:

Item#:

6-80104.00 Parent#:

6-80105.00 Parent#:

2020 Parent Year:

6-80104.00 2020

Length

2.33

Length

Bridge ID:

FUND	РН	2024	2025	2026	2027	2028	2029	2030	Phase Total
SPP	D	\$50,000	\$0	\$0	\$0	\$0	\$0	\$0	\$50,000
SPP	С	\$0	\$2,010,000	\$0	\$0	\$0	\$0	\$0	\$2,010,000
FY TOT	AL:	\$50,000	\$2,010,000	\$0	\$0	\$0	\$0	\$0	\$2,060,000

NO

Kenton KY-2373 From MP 0.000 To 0.804

6-80105.00

On NHS Description:

WIDEN KENTON LANDS ROAD FROM US 25

TO RIGGS ROAD (2020CCN) (2022CCR)

Type of Work:

MINOR WIDENING(O)

Bridge ID:

				-
Plan Year:	2020	Parent Year:	2020	0.80

FUND	РΗ	2024	2025	2026	2027	2028	2029	2030	Phase Total
SPP	D	\$0	\$3,000,000	\$0	\$0	\$0	\$0	\$0	\$3,000,000
SPP	R	\$0	\$0	\$0	\$17,830,000	\$0	\$0	\$0	\$17,830,000
SPP	U	\$0	\$0	\$0	\$0	\$5,600,000	\$0	\$0	\$5,600,000
SPP	С	\$0	\$0	\$0	\$0	\$0	\$30,000,000	\$0	\$30,000,000
FY TOT	AL:	\$0	\$3,000,000	\$0	\$17,830,000	\$5,600,000	\$30,000,000	\$0	\$56,430,000

YES

Kenton 1-75 From MP 0.000 To 0.326

On NHS Description:

IMPROVE NORTHBOUND ENTRACE RAMP

ONTO I 75 FROM KYLES LANE (KY 1072) (2020CCN) (2022CCR)

CONGESTION MITIGTN(O) Type of Work:

Item#: Plan Year: 6-80106.00 Parent#:

2020 Parent Year:

6-80106.00 Length

2020 0.33

FUND	РН	2024	2025	2026	2027	2028	2029	2030	Phase Total
SPP	D	\$0	\$500,000	\$0	\$0	\$0	\$0	\$0	\$500,000
SPP	R	\$0	\$0	\$1,275,000	\$0	\$0	\$0	\$0	\$1,275,000
SPP	U	\$0	\$0	\$0	\$250,000	\$0	\$0	\$0	\$250,000
SPP	С	\$0	\$0	\$0	\$0	\$5,180,000	\$0	\$0	\$5,180,000
FY TOT	AL:	\$0	\$500,000	\$1,275,000	\$250,000	\$5,180,000	\$0	\$0	\$7,205,000

NO

Kenton KY-536

From MP 4.600 To 6.060

On NHS Description:

PROVIDE CONNECTIVITY, IMPROVE MOBILITY, AND REDUCE CONGESTION

ALONG KY 536 FROM KY 17 TO KY 16; INCLUDE MULTI-MODES. (2022CCN)

Type of Work: CONGESTION MITIGTN(O)

Item#: Plan Year: 6-80217.00 Parent#:

2022 Parent Year:

6-80217.00 Length

1.46

2022

Bridge ID:

FUND	РН	2024	2025	2026	2027	2028	2029	2030	Phase Total
SPP	R	\$0	\$5,865,000	\$0	\$0	\$0	\$0	\$0	\$5,865,000
SPP	U	\$0	\$0	\$1,478,400	\$0	\$0	\$0	\$0	\$1,478,400
SPP	С	\$0	\$0	\$0	\$12,000,000	\$0	\$0	\$0	\$12,000,000
FY TOT	AL:	\$0	\$5,865,000	\$1,478,400	\$12,000,000	\$0	\$0	\$0	\$19,343,400

US-25 Kenton

From MP 8.580 To 9.860

On NHS Description:

REHABILITATE/RECONSTRUCT US 25 FROM

NO

BUTTERMILK PIKE (KY371) TO I-75 (MP 8.58

TO MP 9.86) (2022CCN) Type of Work:

Item#:

6-80254.00 Parent#:

6-80254.00 Length Bridge ID:

RECONSTRUCTION(O)

Plan Year:

2022 Parent Year:

2022 1.28

FUND	РН	2024	2025	2026	2027	2028	2029	2030	Phase Total
SPP	R	\$0	\$840,000	\$0	\$0	\$0	\$0	\$0	\$840,000
SPP	U	\$0	\$1,350,000	\$0	\$0	\$0	\$0	\$0	\$1,350,000
SPP	С	\$0	\$0	\$0	\$19,720,000	\$0	\$0	\$0	\$19,720,000
FY TOT	AL:	\$0	\$2,190,000	\$0	\$19,720,000	\$0	\$0	\$0	\$21,910,000

NO

Kenton

CS-8086

From MP 0.328 To 0.813

On NHS Description:

CONSTRUCT PAVEMENT, SLOPE STABILITY,

DRAINAGE, AND SIGHT DISTANCE IMPROVEMENTS ALONG THE ROUTE BETWEEN HOLLYHOCK ROAD AND DECOURSEY PIKE (KY 177). KENTON COUNTY FISCAL COURT WILL SERVE AS

PROJECT MANAGER (2022CCN)

Type of Work: DRAINAGE IMPROVE(P)

6-80255.00 Parent#: Item#: 6-80255.00 2022 0.49

Plan Year:

2022 Parent Year:

Length

Bridge ID:

FUND PH 2024 2025 2026 2027 2029 2030 2028 **Phase Total** \$600,000 SPP С \$600,000 \$0 \$0 \$0 \$0 \$0 \$0 \$600,000 \$0 \$0 \$0 \$0 \$0 \$0 \$600,000 FY TOTAL:

YES

Knott

KY-80 From MP 14.690 To 16.000 On NHS Description:

ELIMINATE ROCKFALL HAZARDS FROM KY

2029 TO ROCK FORK ROAD.

Type of Work: SAFETY

Item#: Plan Year: 12-158.00 Parent#: 2022 Parent Year: 12-158.00 Length

1.31

2022

FUND	РН	2024	2025	2026	2027	2028	2029	2030	Phase Total
PROT	R	\$221,000	\$0	\$0	\$0	\$0	\$0	\$0	\$221,000
PROT	U	\$649,000	\$0	\$0	\$0	\$0	\$0	\$0	\$649,000
PROT	С	\$0	\$5,849,000	\$0	\$0	\$0	\$0	\$0	\$5,849,000
FY TOT	AL:	\$870,000	\$5,849,000	\$0	\$0	\$0	\$0	\$0	\$6,719,000

KENTUCKY TRANSPORTATION CABINET SIX YEAR HIGHWAY PLAN

FY - 2024 THRU FY - 2030

NO

Knott KY-1231 From MP 6.982 To 7.982 On NHS Description:

NEW CONSTRUCTION OF ONE MILE STRETCH OF KY-1231 BEGINNING AT

BRIDGE AFTER LEAVING KY-550. (04CCN) (06CCR)(08CCR)(10CCR)(12CCR) (2020CCN)

Type of Work: RESURFACING(P)

Item#: 12-8200.00 Parent#: 12-8200.00 Length

Plan Year: 2004 Parent Year: 2004 Bridge ID:

FUND	РН	2024	2025	2026	2027	2028	2029	2030	Phase Total
SPP	С	\$0	\$4,920,000	\$0	\$0	\$0	\$0	\$0	\$4,920,000
FY TOT	AL:	\$0	\$4,920,000	\$0	\$0	\$0	\$0	\$0	\$4,920,000

KY-3439 Knox From MP 0.000 To 0.900 On NHS Description: IMPROVE SAFETY OF INTERSECTION AT US 25E AND KY 3439 AND PROVIDE SIDEWALKS NO

1.00

TO AN AREA FREQUENTED BY

PEDESTRIANS (MP 0.0 - MP 0.9) (2022CCR)

BIKE/PED FACIL(O) Type of Work:

Item#: Bridge ID: 11-8857.00 Parent#: 11-8857.00 Length

Plan Year: 2014 Parent Year: 2014 0.90

FUND	РН	2024	2025	2026	2027	2028	2029	2030	Phase Total
SPP	D	\$300,000	\$0	\$0	\$0	\$0	\$0	\$0	\$300,000
SPP	R	\$0	\$1,300,000	\$0	\$0	\$0	\$0	\$0	\$1,300,000
SPP	U	\$0	\$1,000,000	\$0	\$0	\$0	\$0	\$0	\$1,000,000
SPP	С	\$0	\$0	\$2,810,000	\$0	\$0	\$0	\$0	\$2,810,000
FY TOT	AL:	\$300,000	\$2,300,000	\$2,810,000	\$0	\$0	\$0	\$0	\$5,410,000

Knox US-25-E From MP 11.500 To 12.300 On NHS Description: CONDUCT A TRAFFIC SAFETY STUDY ON US

YES

25E AT HEIDRICK, KY IN KNOX COUNTY.

(18CCN) (2020CCR)

Type of Work: SAFETY(P)

Item#: 11-80009.00 Parent#: 11-80009.00 Length Bridge ID:

Plan Year: 2018 Parent Year: 2018 0.80

FUND PH 2024 2025 2026 2027 2028 2029 2030 **Phase Total** Ρ \$0 \$0 \$0 SPP \$50,000 \$0 \$0 \$0 \$50,000 \$0 \$0 \$0 \$0 FY TOTAL: \$50,000 \$0 \$0 \$50,000

From MP 0.369 To 1.176 KY-1487 On NHS Description: IMPROVE SAFETY, ADDRESS GEOMETRIC Knox DEFICIENCIES AND PROVIDE FLOOD NO

MITIGATION ON KY 1487 (MANCHESTER STREET) FROM JUDGE STREET TO US 25E

(2020CCN) (2022CCR)

Type of Work: SAFETY(P)

Item#: 11-80155.00 Parent#: 11-80155.00 Length Bridge ID:

Plan Year: 2020 Parent Year: 2020 0.81

2024 2025 2026 2027 2028 2029 2030 **Phase Total** FUND PH SPP R \$850,000 \$0 \$0 \$0 \$0 \$0 \$0 \$850,000 SPP U \$1,150,000 \$0 \$0 \$0 \$0 \$0 \$0 \$1,150,000 \$0 SPP С \$0 \$0 \$6,760,000 \$0 \$6,760,000 \$0 \$0 **FY TOTAL:** \$2,000,000 \$6,760,000 \$0 \$0 \$0 \$0 \$0 \$8,760,000

Knox KY-830 From MP 4.775 To 6.566 On NHS Description: IMPROVE SAFETY AND ADDRESS

NO GEOMETRIC DEFICIENCIES ALONG N KY 830

FROM US 25E TO KY 1629 INCLUDING WIDENING AND NEW TURNING LANES

(2020CCN)

Type of Work: SAFETY(P)

Item#: 11-80156.00 Parent#: 11-80156.00 Length Bridge ID:

Plan Year: 2020 **Parent Year:** 2020 1.79

FUND	РН	2024	2025	2026	2027	2028	2029	2030	Phase Total
SPP	R	\$0	\$390,000	\$0	\$0	\$0	\$0	\$0	\$390,000
SPP	U	\$0	\$1,350,000	\$0	\$0	\$0	\$0	\$0	\$1,350,000
SPP	С	\$0	\$0	\$2,160,000	\$0	\$0	\$0	\$0	\$2,160,000
FY TOT	AL:	\$0	\$1,740,000	\$2,160,000	\$0	\$0	\$0	\$0	\$3,900,000

Knox KY-11 From MP 10.727 To 11.681 On NHS Description: IMPROVE SAFETY AND ACCESS ALONG KY

NO 11 BY RAISING ROADWAY ABOVE FLOOD X

ELEVATION. (2022CCN)

Type of Work: SAFETY(P)

Item#: 11-80203.00 Parent#: 11-80203.00 Length Bridge ID:

Plan Year: 2022 **Parent Year:** 2022 0.95

FUND	РН	2024	2025	2026	2027	2028	2029	2030	Phase Total
STP2	R	\$0	\$57,000	\$0	\$0	\$0	\$0	\$0	\$57,000
STP2	U	\$0	\$249,600	\$0	\$0	\$0	\$0	\$0	\$249,600
STP2	С	\$0	\$0	\$0	\$2,300,000	\$0	\$0	\$0	\$2,300,000
FY TOT	AL:	\$0	\$306,600	\$0	\$2,300,000	\$0	\$0	\$0	\$2,606,600

Knox KY-3041 From MP 2.100 To 2.500 On NHS Description: PROVIDE LEFT AND RIGHT TURN AT NEWLY

YES

CONSTRUCTED WINNER'S WAY AND OPPORTUNITY DRIVE. RECONSTRUCTION OF WINNER'S WAY AND OPPORTUNITY DRIVE TO IMPROVE ACCESS TO KY 3041 (MILEPOINT 2.1 TO MILEPOINT 2.5)

(2022CCN)

Type of Work: RECONSTRUCTION(O)

Item#: 11-80263.00 Parent#: 11-80263.00 Length Bridge ID:

Plan Year: 2022 **Parent Year:** 2022 0.40

FUND	РΗ	2024	2025	2026	2027	2028	2029	2030	Phase Total
SPP	D	\$550,000	\$0	\$0	\$0	\$0	\$0	\$0	\$550,000
SPP	R	\$0	\$1,000,000	\$0	\$0	\$0	\$0	\$0	\$1,000,000
SPP	С	\$0	\$0	\$2,675,000	\$0	\$0	\$0	\$0	\$2,675,000
FY TOT	AL:	\$550,000	\$1,000,000	\$2,675,000	\$0	\$0	\$0	\$0	\$4,225,000

Larue KY-84 From MP 6.561 To 8.449 On NHS Description: ADDRESS SAFETY AND GEOMETRIC

NO DEFICIENCIES ALONG KY 84 FROM KY 357

TO KY 61 (LINCOLN PARKWAY) NEAR

TO KY 61 (LINCOLN PARKWAY) NEAR HODGINSVILLE (2020CCR) (2022CCR)

Type of Work: SPOT IMPROVEMENTS

Item#: 4-8909.00 Parent#: 4-8909.00 Length Bridge ID:

 Item#:
 4-8909.00
 Parent#:
 4-8909.00
 Length
 Bridg

 Plan Year:
 2016
 Parent Year:
 2016
 1.89

FUND	РΗ	2024	2025	2026	2027	2028	2029	2030	Phase Total
SPP	R	\$0	\$1,320,000	\$0	\$0	\$0	\$0	\$0	\$1,320,000
SPP	U	\$0	\$1,040,000	\$0	\$0	\$0	\$0	\$0	\$1,040,000
SPP	С	\$0	\$0	\$8,100,000	\$0	\$0	\$0	\$0	\$8,100,000
FY TOT	AL:	\$0	\$2,360,000	\$8,100,000	\$0	\$0	\$0	\$0	\$10,460,000

NO

KY-61 Larue

From MP 5.150 To 8.030

On NHS Description:

ADDRESS SAFETY AND GEOMETRIC DEFICIENCIES ALONG KY 61 FROM NEAR SOUTH L AND N TPKE (KY 470)(MP 5.152) TO

THE INTERSECTION OF LINCOLN FARM RD

(US 31E)(MP 8.031) (2022CCN)

Type of Work: SAFETY(P)

Item#: Plan Year: 4-80258.00 Parent#: 2022 Parent Year:

4-80258.00

\$1,000,000

Length 2022 2.88

Bridge ID:

2024 2025 2026 2027 2028 2029 2030 FUND PH **Phase Total** SPP \$1,000,000 \$0 \$1,000,000 D \$0 \$0 \$0 \$0 \$0 SPP R \$0 \$0 \$1,396,500 \$0 \$0 \$0 \$0 \$1,396,500 SPP U \$0 \$1,401,600 \$0 \$0 \$0 \$0 \$0 \$1,401,600 SPP С \$0 \$0 \$0 \$0 \$7,884,800 \$0 \$0 \$7,884,800

\$1,401,600

YES

I -75 Laurel Whitley I -75

From MP 27.943 To 28.851 From MP 24.000 To 27.943 On NHS Description:

TENN. STATE LINE-LEXINGTON; WIDEN I-75 FROM MP 24 IN WHITLEY COUNTY TO MP

\$0

\$11,682,900

28.85. US-25E NORTH OF CORBIN. (C-COST= \$110,000,000)(18CCR) (2020CCR)

\$0

MAJOR WIDENING(O)

Type of Work:

Bridge ID:

\$7,884,800

Item# Plan Year:

FY TOTAL:

11-14.80 Parent#:

2000 Parent Year:

\$0

11-14.00

2000 4.85

\$1,396,500

Length

FUND	РН	2024	2025	2026	2027	2028	2029	2030	Phase Total
NH	R	\$500,000	\$0	\$0	\$0	\$0	\$0	\$0	\$500,000
NH	U	\$500,000	\$0	\$0	\$0	\$0	\$0	\$0	\$500,000
NH	С	\$0	\$0	\$10,000,000	\$20,000,000	\$20,000,000	\$10,000,000	\$0	\$60,000,000
SPP	С	\$0	\$0	\$15,500,000	\$15,500,000	\$15,500,000	\$0	\$0	\$46,500,000
FY TOT	AL:	\$1,000,000	\$0	\$25.500.000	\$35.500.000	\$35.500.000	\$10.000.000	\$0	\$107.500.000

NO

Laurel

US-25

From MP 9.000 To 10.505

On NHS Description:

REDUCE CONGESTION ON US-25 FROM

KY-1006 TO KY-2069; IMPROVE

CONNECTIVITY FROM US-25 NEAR KY-2069 TO KY-229; IMPROVE KY-229 FROM THE NEW CONNECTOR NORTH TO KY-192; AND IMPROVE ACCESS TO THE SCHOOL FROM KY-192 BYPASS. (06CCR)(10CCR)(12CCR)

(14CCR) (2020CCR) (2022CCR)

MAJOR WIDENING(O) Type of Work:

Item#:

11-147.00 Parent#:

Bridge ID:

11-147.00 Length

Plan Year: 2006 Parent Year: 2006 1.51

FUND	РН	2024	2025	2026	2027	2028	2029	2030	Phase Total
SPP	С	\$0	\$0	\$15,000,000	\$31,640,000	\$0	\$0	\$0	\$46,640,000
FY TOT	AL:	\$0	\$0	\$15,000,000	\$31,640,000	\$0	\$0	\$0	\$46,640,000

Laurel

On NHS Description:

IMPROVE RUDY BEAR ROAD AND KY 3007 FROM KY 80 SOUTH TO KY 3432 WEST OF

I-75. (2022CCR)

Type of Work: OTHR HWY IMPR

Item#: Plan Year: 11-169.00 Parent#: 2022 Parent Year: 11-169.00 Length

2022

FUND	РН	2024	2025	2026	2027	2028	2029	2030	Phase Total
SPP	R	\$2,500,000	\$0	\$0	\$0	\$0	\$0	\$0	\$2,500,000
SPP	U	\$1,500,000	\$0	\$0	\$0	\$0	\$0	\$0	\$1,500,000
SPP	С	\$0	\$0	\$6,750,000	\$0	\$0	\$0	\$0	\$6,750,000
FY TOT	AL:	\$4,000,000	\$0	\$6,750,000	\$0	\$0	\$0	\$0	\$10,750,000

KENTUCKY TRANSPORTATION CABINET SIX YEAR HIGHWAY PLAN

YFS

FY - 2024 THRU FY - 2030 From MP 33.700 To 33.200

EXPAND TRUCK PARKING AT I-75 NB TRUCK On NHS Description:

REST HAVEN.

REST AREA REHAB(P) Type of Work:

Item#: 11-179.00 Parent#: 11-179.00 Length **Bridge ID:**

Plan Year: 2022 Parent Year: 2022 0.50

Laurel

FY TOTAL:

I -75

FUND PH 2024 2025 2026 2027 2028 2029 2030 **Phase Total** NH С \$1,080,000 \$0 \$0 \$0 \$0 \$0 \$0 \$1,080,000 FY TOTAL: \$1,080,000 \$0 \$0 \$0 \$0 \$0 \$0 \$1,080,000

Laurel EXPAND TRUCK PARKING AT I-75 SB TRUCK I -75 From MP 33.600 To 34.100 On NHS Description:

REST HAVEN. YES

> Type of Work: REST AREA REHAB(P)

11-180.00 Parent#: 11-180.00 Bridge ID: Item#: Length

Plan Year: 2022 Parent Year: 2022 0.50

FUND	РН	2024	2025	2026	2027	2028	2029	2030	Phase Total
NH	С	\$1,080,000	\$0	\$0	\$0	\$0	\$0	\$0	\$1,080,000
FY TOT	AL:	\$1,080,000	\$0	\$0	\$0	\$0	\$0	\$0	\$1,080,000

HR-9006 From MP 1.089 To 3.877 REDUCE CONGESTION ON THE HAL Laurel On NHS Description: ROGERS PARKWAY FROM RELOCATED YES

KY-30 TO KY-192.

\$0

\$0

MAJOR WIDENING Type of Work:

11-365.00 Parent#: Bridge ID: Item#: 11-365.00 Length Plan Year: 2018 Parent Year: 2018 2.79

\$14,900,000

FUND PH 2024 2025 2026 2027 2028 2029 2030 **Phase Total** NH С \$0 \$14,900,000 \$0 \$0 \$0 \$0 \$0 \$14,900,000

\$0

US-25 IMPROVE CONNECTIVITY BETWEEN CORBIN From MP 0.000 To 10.475 Laurel On NHS Description:

AND LONDON FROM KY-1006 TO US-25E. NO

(08CCN)

Type of Work: DESIGN ENGINEERING(O)

\$0

Item#: 11-8515.00 Parent#: 11-8515.00 Bridge ID: Length

2008 Plan Year: 2008 Parent Year: 10.48

\$0

2030 FUND PH 2024 2025 2026 2027 2028 2029 **Phase Total** SPP D \$0 \$2,080,000 \$0 \$0 \$0 \$0 \$0 \$2.080.000 \$2,080,000 \$0 \$0 \$0 \$0 \$0 \$0 **FY TOTAL:** \$2,080,000

CR-1221 From MP 1.000 To 1.080 On NHS Description: REPLACE BRIDGE LOCATED ON LILY ROAD Laurel

(CR 1221) (MP 1.045) (AREA ADJACENT TO NO FARISTON INDUSTRIAL PARK WITH NEW

ROADWAY ALIGNMENT). (14CCN)(18CCN)

\$0

\$14,900,000

Type of Work: BRIDGE REPLACEMENT(P)

Item#: 11-8811.00 Parent#: 11-8811.00 Length Bridge ID: 063C00016N

Plan Year: 2014 Parent Year: 2014 0.08

FUND	РН	2024	2025	2026	2027	2028	2029	2030	Phase Total
STP1	С	\$1,520,000	\$0	\$0	\$0	\$0	\$0	\$0	\$1,520,000
FY TOT	AL:	\$1,520,000	\$0	\$0	\$0	\$0	\$0	\$0	\$1,520,000

\$39,350,000

KENTUCKY TRANSPORTATION CABINET SIX YEAR HIGHWAY PLAN FY - 2024 THRU FY - 2030

YES

HR-9006 Laurel

From MP 7.877 To 10.593

On NHS Description:

IMPROVE THE HAL ROGERS PARKWAY FROM 4.0 MI EAST OF KY 192 TO LAUREL/

CLAY CO. LINE. (I-75 TO HAZARD) (16CCN)

(18CCR)

Type of Work: RECONSTRUCTION(O)

Plan Year:

FY TOTAL:

Item#:

11-8909.00 Parent#:

\$1,500,000

11-8909.00 Length 2016 Parent Year: 2016 2.72

Bridge ID:

FUND	РН	2024	2025	2026	2027	2028	2029	2030	Phase Total
NH	D	\$1,500,000	\$0	\$0	\$0	\$0	\$0	\$0	\$1,500,000
NH	R	\$0	\$0	\$3,000,000	\$0	\$0	\$0	\$0	\$3,000,000
NH	U	\$0	\$0	\$2,000,000	\$0	\$0	\$0	\$0	\$2,000,000
NH	С	\$0	\$0	\$0	\$0	\$10,000,000	\$15,000,000	\$7,850,000	\$32,850,000

YES

Laurel HR-9006 From MP 5.050 To 5.100

\$0

On NHS Description:

\$0

ADDRESS ACCESS AND SAFETY ISSUES AT THE INTERSECTION OF KY 80 AND PAYNE

\$7,850,000

TRAIL AND BUSH ELEMENTARY SCHOOL BY CONSTRUCTING A CONNECTOR ROAD FROM HAL ROGERS PARKWAY (HR 9006) TO

KY 6264 (PAYNE TRAIL). (2020CCN) (2022CCN)

\$15,000,000

Type of Work: SAFETY(P)

\$10,000,000

Item#:

11-80154.00 Parent#:

11-80154.00

Length

\$5,000,000

Bridge ID:

Plan Year: 2020 Parent Year: 2020 0.05

FUND	РН	2024	2025	2026	2027	2028	2029	2030	Phase Total
SPP	D	\$100,000	\$0	\$0	\$0	\$0	\$0	\$0	\$100,000
SPP	R	\$0	\$710,000	\$0	\$0	\$0	\$0	\$0	\$710,000
SPP	U	\$0	\$28,000	\$0	\$0	\$0	\$0	\$0	\$28,000
SPP	С	\$0	\$0	\$562,000	\$0	\$0	\$0	\$0	\$562,000
FY TOT	AL:	\$100,000	\$738,000	\$562,000	\$0	\$0	\$0	\$0	\$1,400,000

NO

US-25 Laurel

From MP 8.900 To 9.100

On NHS Description:

IMPROVE SAFETY AND ALLEVIATE

CONGESTION ALONG US 25 AND KY 1006 BY

ADDING EXTENDED TURNING LANES.

(2022CCN)

Type of Work: SAFETY(P)

Item#:

11-80200.00 Parent#:

11-80200.00

Length

Bridge ID:

Plan Year: 2022 Parent Year: 2022 0.20

FUND	PH	2024	2025	2026	2027	2028	2029	2030	Phase Total
SPP	D	\$50,000	\$0	\$0	\$0	\$0	\$0	\$0	\$50,000
SPP	R	\$0	\$50,000	\$0	\$0	\$0	\$0	\$0	\$50,000
SPP	U	\$0	\$50,000	\$0	\$0	\$0	\$0	\$0	\$50,000
SPP	С	\$0	\$0	\$1,100,000	\$0	\$0	\$0	\$0	\$1,100,000
FY TOT	AL:	\$50,000	\$100,000	\$1,100,000	\$0	\$0	\$0	\$0	\$1,250,000

Laurel

Item#:

US-25

From MP 7.620 To 7.990

On NHS Description:

CONSTRUCT 3 NEW LEFT TURN LANES BETWEEN MILEPOINTS 7.615 AND 7.994.

(2022CCN)

Type of Work: Bridge ID:

CONGESTION MITIGTN(O)

11-80205.00 Parent#: 11-80205.00 Length

Plan Year: 2022 Parent Year: 2022 0.37

FUND	РН	2024	2025	2026	2027	2028	2029	2030	Phase Total
STP1	С	\$325,000	\$0	\$0	\$0	\$0	\$0	\$0	\$325,000
FY TOT	AL:	\$325,000	\$0	\$0	\$0	\$0	\$0	\$0	\$325,000

NO

YFS

US-23

From MP 18.350 To 18.450

LIGHTING AT THE INTERSECTION OF US 23 On NHS Description:

AND KY 3 FOR ROADWAY SAFETY.

LIGHTING Type of Work:

Item#: Plan Year:

Lawrence

12-151.00 Parent#: 2024 Parent Year: 12-151.00 Length Bridge ID:

Plan Ye	ar:	2024 Pa	rent Year:	2024 0.10					
FUND	РН	2024	2025	2026	2027	2028	2029	2030	Phase Total
SPP	С	\$0	\$0	\$350,000	\$0	\$0	\$0	\$0	\$350,000
FY TOT	AL:	\$0	\$0	\$350.000	\$0	\$0	\$0	\$0	\$350.000

KY-3 Lawrence

From MP 12.580 To 0.000

On NHS Description:

REPAVE ROUTE 3 SOUTH FROM MP 12.58 TO

MP 0 AND PLACE GUARD RAILS ON FALLS NO

HILL (2020CCN) (2022CCR)

SAFETY(P) Type of Work:

Item# Plan Year: 12-80105.00 Parent#:

2020 Parent Year:

12-80105.00

2020

Length 12.58

Bridge ID:

FUND	РН	2024	2025	2026	2027	2028	2029	2030	Phase Total
SPP	С	\$1,700,000	\$0	\$0	\$0	\$0	\$0	\$0	\$1,700,000
FY TOT	AL:	\$1,700,000	\$0	\$0	\$0	\$0	\$0	\$0	\$1,700,000

Lawrence KY-1690 From MP 4.300 To 6.300

On NHS Description:

REPAVE KY 1690 FROM MP 4.3 TO MP 6.3 AND PLACE GUARD RAILS ON RICHARDSON

HILL (2020CCN)

Type of Work:

PAVEMENT REHAB-INT(P)

Item#: Plan Year:

2020 Parent Year:

12-80107.00 Parent#:

12-80107.00 2.00 2020

Length

NO

Bridge ID:

FUND	РΗ	2024	2025	2026	2027	2028	2029	2030	Phase Total
SPP	С	\$0	\$0	\$200,000	\$0	\$0	\$0	\$0	\$200,000
FY TOT	AL:	\$0	\$0	\$200,000	\$0	\$0	\$0	\$0	\$200,000

Lee KY-52 From MP 19.400 To 19.900

On NHS Description:

REPLACE OR REPAIR MULTIPLE CULVERTS

ALONG KY 52 IN LEE COUNTY.

NO

Type of Work: Bridge (P)

Bridge ID:

Item#:

10-175.00 Parent#: 10-175.00 Length Plan Year: 2022 Parent Year: 2022 0.50

FUND	РН	2024	2025	2026	2027	2028	2029	2030	Phase Total
PROT	С	\$0	\$6,760,000	\$0	\$0	\$0	\$0	\$0	\$6,760,000
FY TOT	AL:	\$0	\$6,760,000	\$0	\$0	\$0	\$0	\$0	\$6,760,000

NO

KY-587 Lee

From MP 11.650 To 12.138

On NHS Description:

UPGRADE GEOMETRICS ON KY 587 FROM

MP 11.65 TO THE INTERSECTION WITH KY 11. (SEE 10-292.10 FOR D,R,U PHASES)

Type of Work: RECONSTRUCTION

Item#:

10-292.12 Parent#:

10-292.10

Length

Plan Year:

2022 Parent Year:

2022 0.49 Bridge ID:

FUND PH 2024 2025 2026 2027 2028 2029 2030 **Phase Total** STP2 С \$0 \$0 \$2,240,000 \$2,240,000 \$0 \$0 \$0 \$0 **FY TOTAL:** \$0 \$2,240,000 \$0 \$0 \$0 \$0 \$0 \$2,240,000

NO

Lee KY-11

Item#:

Plan Year:

From MP 4.306 To 4.800

On NHS Description:

EXTEND TWO WAY LEFT TURNING LANE FROM .047 MILES NORTH OF LEE COUNTY

SENIOR CITIZENS CENTER TO .103 MILES SOUTH OF GRAND AVE (2020CCN)

(2022CCR)

Type of Work: SAFETY

Bridge ID:

10-80102.00 Parent#: 10-80102.00 Length

Plan Year: 2020 Parent Year: 2020 0.49

FUND	РН	2024	2025	2026	2027	2028	2029	2030	Phase Total
SPP	R	\$25,000	\$0	\$0	\$0	\$0	\$0	\$0	\$25,000
SPP	U	\$100,000	\$0	\$0	\$0	\$0	\$0	\$0	\$100,000
SPP	С	\$0	\$500,000	\$0	\$0	\$0	\$0	\$0	\$500,000
FY TOT	AL:	\$125,000	\$500.000	\$0	\$0	\$0	\$0	\$0	\$625,000

KY-11 From MP 9.400 To 9.423 On NHS Description: ADD TURN LANE AT THE INTERSECTION OF Lee

KY 11 AND KY 498 (2022CCR) NO

Type of Work: SAFETY(P)

Item#: 10-80103.00 Parent#: 10-80103.00 Bridge ID: Length

0.02 Plan Year: 2020 Parent Year: 2020

FUND	РН	2024	2025	2026	2027	2028	2029	2030	Phase Total
SPP	R	\$25,000	\$0	\$0	\$0	\$0	\$0	\$0	\$25,000
SPP	U	\$50,000	\$0	\$0	\$0	\$0	\$0	\$0	\$50,000
SPP	С	\$0	\$250,000	\$0	\$0	\$0	\$0	\$0	\$250,000
FY TOT	AL:	\$75,000	\$250,000	\$0	\$0	\$0	\$0	\$0	\$325,000

KY-399 From MP 5.750 To 6.200 On NHS Description: RECONSTRUCT ALONG KY 399 BETWEEN NO

MP 5.75 AND 6.2 (2020CCN) (2022CCR)

RECONSTRUCTION(O) Type of Work:

Item#: 10-80104.00 Parent#: 10-80104.00 Bridge ID: Length

Plan Year: 2020 Parent Year: 2020 0.45

2014 Parent Year:

FUND	РΗ	2024	2025	2026	2027	2028	2029	2030	Phase Total
SPP	R	\$200,000	\$0	\$0	\$0	\$0	\$0	\$0	\$200,000
SPP	U	\$100,000	\$0	\$0	\$0	\$0	\$0	\$0	\$100,000
SPP	С	\$0	\$0	\$1,000,000	\$0	\$0	\$0	\$0	\$1,000,000
FY TOT	AL:	\$300,000	\$0	\$1,000,000	\$0	\$0	\$0	\$0	\$1,300,000

Leslie US-421 From MP 18.423 To 18.437 On NHS Description: ADDRESS DEFICIENCIES OF BRIDGE OVER

NO

MUNCY CREEK ON US 421 0.5 MILE SOUTH OF TAYLOR MORGAN ROAD (CR 1090).

(066B00006N)

Type of Work: AM-BRIDGE (P)

Item#: 11-1095.00 Parent#: 11-1095.00 Length Bridge ID: 066B00006N

0.01

2014

FUND	РΗ	2024	2025	2026	2027	2028	2029	2030	Phase Total
STP2	D	\$109,500	\$0	\$0	\$0	\$0	\$0	\$0	\$109,500
FY TOT	AL:	\$109,500	\$0	\$0	\$0	\$0	\$0	\$0	\$109,500

NO

From MP 0.090 To 0.190

On NHS Description:

Bridge ID:

CONSTRUCT A NEW APPROACH FROM KY-1482 ONTO THE HAL ROGERS PARKWAY

AT MP 39. (08CCN)(10CCR)(2011BOPP)

(18CCN) (2020CCR) (2022CCR)

NEW ROUTE(O) Type of Work:

11-8516.00 Parent#: 11-8516.00 Length

Plan Year: 2008 Parent Year: 2008 0.10

KY-1482

Leslie

Item#:

FUND	РН	2024	2025	2026	2027	2028	2029	2030	Phase Total
SPP	D	\$260,000	\$0	\$0	\$0	\$0	\$0	\$0	\$260,000
SPP	R	\$0	\$1,020,000	\$0	\$0	\$0	\$0	\$0	\$1,020,000
SPP	U	\$0	\$460,000	\$0	\$0	\$0	\$0	\$0	\$460,000
SPP	С	\$0	\$0	\$6,860,000	\$0	\$0	\$0	\$0	\$6,860,000
FY TOT	AL:	\$260,000	\$1,480,000	\$6,860,000	\$0	\$0	\$0	\$0	\$8,600,000

HR-9006 Leslie From MP 35.929 To 44.188 On NHS Description: UPGRADE ROUTE FROM SOMERSET TO HAZARD: 4 LANE FROM CLAY/LESLIE LINE

YES TO HYDEN SPUR, MP 35.929 TO MP 44.188

(SEGMENT 9). (16CCN)(18CCN)

Type of Work: MINOR WIDENING(O)

Item#: 11-8912.00 Parent#: 11-8912.00 Length Bridge ID:

Plan Year: 2016 Parent Year: 2016 8.26

FUND	РН	2024	2025	2026	2027	2028	2029	2030	Phase Total
NH	D	\$1,500,000	\$0	\$0	\$0	\$0	\$0	\$0	\$1,500,000
NH	R	\$0	\$0	\$0	\$12,000,000	\$0	\$0	\$0	\$12,000,000
NH	U	\$0	\$0	\$0	\$0	\$0	\$9,000,000	\$0	\$9,000,000
FY TOT	AL:	\$1,500,000	\$0	\$0	\$12,000,000	\$0	\$9,000,000	\$0	\$22,500,000

Leslie HR-9006 From MP 44.188 To 51.026 On NHS Description: UPGRADE ROUTE FROM SOMERSET TO YES

HAZARD: 4 LANE FROM HYDEN SPUR TO LESLIE/PERRY LINE (SEGMENT 10). (16CCN)

(18CCN)

Type of Work: MAJOR WIDENING(O)

Item#: 11-8913.00 Parent#: 11-8913.00 Length Bridge ID:

2016 Plan Year: 2016 Parent Year: 6.84

2024 2025 2026 2027 2028 2029 2030 FUND PH **Phase Total** NH D \$0 \$0 \$1,000,000 \$0 \$0 \$0 \$0 \$1,000,000 R \$0 \$0 \$0 \$0 \$10,000,000 \$0 \$0 \$10,000,000 NH NH U \$0 \$0 \$0 \$0 \$0 \$0 \$7.000.000 \$7,000,000 **FY TOTAL:** \$0 \$0 \$0 \$10,000,000 \$1,000,000 \$0 \$7,000,000 \$18,000,000

Leslie US-421 From MP 21.470 To 21.486 On NHS Description: CONSTRUCT RIGHT TURN LANE ON US 421

AT INTERSECTION WITH KY 80. (16CCN) NO

(18CCN) (2022CCR)

Type of Work: SAFETY(P)

Item#: 11-8951.00 Parent#: 11-8951.00 Length Bridge ID:

Plan Year: 0.02 2016 Parent Year: 2016

FUND	РН	2024	2025	2026	2027	2028	2029	2030	Phase Total
SPP	R	\$120,000	\$0	\$0	\$0	\$0	\$0	\$0	\$120,000
SPP	U	\$280,000	\$0	\$0	\$0	\$0	\$0	\$0	\$280,000
SPP	С	\$0	\$1,300,000	\$0	\$0	\$0	\$0	\$0	\$1,300,000
FY TOT	AL:	\$400,000	\$1,300,000	\$0	\$0	\$0	\$0	\$0	\$1,700,000

\$1,300,000

KENTUCKY TRANSPORTATION CABINET SIX YEAR HIGHWAY PLAN

FY - 2024 THRU FY - 2030

NO

Leslie KY-3424 From MP 1.100 To 1.500 On NHS Description:

SAFETY IMPROVEMENTS ON KY 3424 FROM

MP 1.1 TO MP 1.5.(18CCN)

Type of Work:

Item#:

FUND PH

FY TOTAL:

SPP

11-80002.00 Parent#:

11-80002.00 Length

SAFETY(P)

2018 Parent Year:

\$0

\$0

2025

\$1,300,000

\$1,300,000

Plan Year: 2024 2018 0.40 2026

Bridge ID:

2027	2028	2029	2030	Phase Total
\$0	\$0	\$0	\$0	\$1,300,000

KY-2009 Leslie

С

From MP 13.418 To 14.767

On NHS Description:

\$0

INSTALL NEW GUARDRAIL ON KY 2009 FROM

\$0

MP 13.418 TO MP 14.767.(18CCN)

Type of Work: SAFETY(P)

\$0

Item#:

11-80003.00 Parent#:

11-80003.00

Length

\$0

\$0

Bridge ID:

Plan Year: 2018 Parent Year: 2018 1.35

FUND	РН	2024	2025	2026	2027	2028	2029	2030	Phase Total
SPP	С	\$500,000	\$0	\$0	\$0	\$0	\$0	\$0	\$500,000
FY TOT	AL:	\$500,000	\$0	\$0	\$0	\$0	\$0	\$0	\$500,000

NO

NO

KY-1482 Leslie

From MP 0.000 To 1.900

On NHS Description:

INSTALL NEW GUARDRAIL ON KY 1482 FROM

MP 0 TO MP 1.9.(18CCN)

Type of Work: SAFETY(P)

Item#: Plan Year:

Item#:

Plan Year:

11-80005.00 Parent#:

2018 Parent Year:

11-80004.00 11-80004.00 Parent#: 2018 Parent Year: 2018 1.90

Length

Length

0.13

Bridge ID:

FUND	РН	2024	2025	2026	2027	2028	2029	2030	Phase Total
SPP	С	\$110,000	\$0	\$0	\$0	\$0	\$0	\$0	\$110,000
FY TOT	AL:	\$110,000	\$0	\$0	\$0	\$0	\$0	\$0	\$110,000

NO

Leslie **KY-257** From MP 5.723 To 5.853

11-80005.00

2018

On NHS Description:

INSTALL NEW GUARDRAIL ON KY 257 FROM

MP 5.723 TO MP 5.853.(18CCN)

Type of Work: SAFETY(P)

Bridge ID:

FUND	РН	2024	2025	2026	2027	2028	2029	2030	Phase Total
SPP	С	\$30,000	\$0	\$0	\$0	\$0	\$0	\$0	\$30,000
FY TOT	AL:	\$30,000	\$0	\$0	\$0	\$0	\$0	\$0	\$30,000

NO

Leslie

KY-1807 From MP 0.914 To 1.256 On NHS Description:

INSTALL NEW GUARDRAIL ON KY 1807 FROM

MP 0.914 TO MP 1.256.(18CCN)

Type of Work: SAFETY(P)

Bridge ID:

Item#: 11-80006.00 Parent#: 11-80006.00 Plan Year:

Length

2018 Parent Year: 2018 0.34

FUND	РН	2024	2025	2026	2027	2028	2029	2030	Phase Total
SPP	С	\$50,000	\$0	\$0	\$0	\$0	\$0	\$0	\$50,000
FY TOT	AL:	\$50,000	\$0	\$0	\$0	\$0	\$0	\$0	\$50,000

NO

KY-118 Leslie

From MP 0.020 To 0.100

On NHS Description:

CONSTRUCT A SECONDARY RUNAWAY TRUCK RAMP ON KY 118 (HYDEN SPUR) JUST BEFORE THE INTERSECTION WITH KY

80/US 421 TO INCLUDE A NEW BOX CULVERT OR BRIDGE AT THE INTERSECTION(18CCN) (2020CCR)

(2022CCR)

Type of Work: SAFETY(P)

Item#: 11-80007.00 Parent#: 11-80007.00 Length

Plan Year: 2018 Parent Year: 2018 0.08

Bridge ID:

FUND	РН	2024	2025	2026	2027	2028	2029	2030	Phase Total
SPP	D	\$550,000	\$0	\$0	\$0	\$0	\$0	\$0	\$550,000
SPP	R	\$0	\$0	\$410,000	\$0	\$0	\$0	\$0	\$410,000
SPP	U	\$0	\$0	\$90,000	\$0	\$0	\$0	\$0	\$90,000
SPP	С	\$0	\$0	\$0	\$1,470,000	\$0	\$0	\$0	\$1,470,000
FY TOT	AL:	\$550,000	\$0	\$500,000	\$1,470,000	\$0	\$0	\$0	\$2,520,000

Letcher US-119 From MP 15.930 To 17.740

On NHS Description:

IMPROVE US-119 FROM NORTH OF KY-15 TO BRASS DRIVE (SOUTH).(16CCN)(18CCR)

YES

(2020CCR) (2022CCR)

RECONSTRUCTION(O) Type of Work:

Item#: Plan Year: 12-199.10 Parent#:

2016 Parent Year:

12-199.10

2016

Length 1.81

Bridge ID:

FUND	РН	2024	2025	2026	2027	2028	2029	2030	Phase Total
SPP	R	\$1,300,000	\$0	\$0	\$0	\$0	\$0	\$0	\$1,300,000
SPP	U	\$1,750,000	\$0	\$0	\$0	\$0	\$0	\$0	\$1,750,000
SPP	С	\$0	\$0	\$10,060,000	\$0	\$0	\$0	\$0	\$10,060,000
FY TOT	AL:	\$3,050,000	\$0	\$10,060,000	\$0	\$0	\$0	\$0	\$13,110,000

Letcher

US-119

From MP 16.731 To 17.740

On NHS Description:

YES

IMPROVE US-119 FROM KY-2034/COUGAR DRIVE TO BRASS DRIVE (MP 16.731 TO 17.740). THROUGH MAYKING (MP 19.925 TO 20.6) AND AUXILIARY LANE (MP 22.0 TO 22.75) (16CCN)(SEE 12-199.10 FOR D, R, U)

(18CCR) (2022CCR)

Type of Work: CONGESTION MITIGTN(O)

Item#: Plan Year: 12-199.15 Parent#:

2016 Parent Year:

12-199.15 Length

2016

1.01

Bridge ID:

FUND	РН	2024	2025	2026	2027	2028	2029	2030	Phase Total
NH	С	\$0	\$11,495,000	\$0	\$0	\$0	\$0	\$0	\$11,495,000
FY TOT	AL:	\$0	\$11,495,000	\$0	\$0	\$0	\$0	\$0	\$11,495,000

YES

Letcher

US-119

From MP 24.400 To 26.117

On NHS Description:

RECONSTRUCT US-119 BY WIDENING TO 4-

LANES ALONG A NEW ALIGNMENT (ORANGE) THROUGH THE GATEWAY INDUSTRIAL PARK TO US-23, INCLUDING

US-23 FLYOVER RAMP.(16CCN)

RECONSTRUCTION Type of Work:

Item#: Plan Year: 12-199.50 Parent#: 2016 Parent Year: 12-199.50 Length 2016

1.72

FUND	РН	2024	2025	2026	2027	2028	2029	2030	Phase Total
NH	R	\$0	\$3,030,000	\$0	\$0	\$0	\$0	\$0	\$3,030,000
NH	U	\$0	\$0	\$3,000,000	\$0	\$0	\$0	\$0	\$3,000,000
NH	С	\$0	\$0	\$0	\$0	\$5,000,000	\$15,000,000	\$17,200,000	\$37,200,000
FY TOT	AL:	\$0	\$3,030,000	\$3,000,000	\$0	\$5,000,000	\$15,000,000	\$17,200,000	\$43,230,000

Phase Total

Phase Total

KENTUCKY TRANSPORTATION CABINET SIX YEAR HIGHWAY PLAN FY - 2024 THRU FY - 2030

NO

Letcher **KY-805** From MP 9.176 To 9.247

On NHS Description:

IMPROVE THE EXISTING ROADWAY TO MEET CURRENT STANDARDS AND IMPROVE

CONGESTION INTO AND OUT OF JENKINS

BETWEEN MP 9.176 AND MP 9.247.

Type of Work:

CONGESTION MITIGATION

Bridge ID:

Item#: 12-8702.00 Parent#: 12-8702.00 Length 0.07

Plan Year:

FUND PH

Item#:

2012 Parent Year: 2012

2024 2025 2026 2027 2028 2029 2030

STP2 С \$0 \$0 \$0 \$713,000 \$0 \$0 \$0 \$713,000 **FY TOTAL:** \$0 \$0 \$0 \$713,000 \$0 \$0 \$0 \$713,000

NO

Letcher KY-3401 From MP 0.928 To 0.938

On NHS Description:

INSTALL A LEFT TURN AT INTERSECTION OF

KY 15 AND KY 3401 (2020CCN) (2022CCR)

12-80114.00 Parent#: 2020 Parent Year: 12-80114.00 Length **Bridge ID:**

Type of Work: CONGESTION MITIGTN(O)

Plan Year: 2020 0.01 FUND PH 2024 2025 2026 2027 2028 2029 2030 SPP R \$30,000 \$0 \$0 \$0 \$0 \$0 \$0

\$30,000 SPP \$0 \$0 \$0 \$0 \$0 \$0 \$20,000 U \$20,000 SPP С \$0 \$750,000 \$0 \$0 \$0 \$0 \$750,000 \$0 **FY TOTAL:** \$50,000 \$0 \$750,000 \$0 \$0 \$0 \$0 \$800,000

NO

Letcher **KY-113** From MP 1.446 To 4.035

On NHS Description:

SPOT IMPROVEMENTS ALONG KY 113 FROM KY 2545 TO LANDFILL RD WHERE THE

LETCHER COUNTY TRANSFER STATION IS

LOCATED. (2022CCN)

Type of Work: SPOT IMPROVEMENTS(O)

Item#: 12-80200.00 Parent#: 12-80200.00 Length

Plan Year:

2022 Parent Year:

Bridge ID:

2022 2.59 2024 2025 2026 2027 2028 2029 2030 FUND PH **Phase Total** STP2 D \$30,000 \$0 \$0 \$0 \$0 \$0 \$0 \$30,000 STP2 R \$0 \$25,000 \$0 \$0 \$0 \$0 \$0 \$25,000 STP2 U \$0 \$130,000 \$0 \$0 \$0 \$0 \$0 \$130,000 SPP С \$0 \$0 \$604,800 \$0 \$0 \$0 \$0 \$604,800 **FY TOTAL:** \$30,000 \$155,000 \$604,800 \$0 \$0 \$0 \$0 \$789,800

NO

Lewis

KY-59

From MP 18.100 To 23.190

On NHS Description:

NEW ROUTE FROM VANCEBURG TO KY-59 FROM POLLITT LANE IN VANCEBURG (ALT. 5B1-2 PER PLANNING STUDY). (2020CCR)

(2022CCR)

Type of Work: NEW ROUTE(O)

Item#: Plan Year: 9-231.00 Parent#: 2014 Parent Year:

9-231.00 2014 5.09

Length

FUND	РН	2024	2025	2026	2027	2028	2029	2030	Phase Total
SPP	R	\$0	\$2,500,000	\$0	\$0	\$0	\$0	\$0	\$2,500,000
SPP	U	\$0	\$0	\$1,500,000	\$0	\$0	\$0	\$0	\$1,500,000
SPP	С	\$0	\$0	\$0	\$0	\$40,000,000	\$0	\$0	\$40,000,000
FY TOT	AL:	\$0	\$2,500,000	\$1,500,000	\$0	\$40,000,000	\$0	\$0	\$44,000,000

NO

From MP 24.016 To 28.950

On NHS Description:

RECONSTRUCT KY-8 FROM KY-8C IN GARRISON TO SCAFFOLD LICK ROAD.

(16CCN)(18CCN)

Type of Work: NEW ROUTE(O)

Item#: Plan Year:

Lewis

9-8806.10 Parent#:

KY-8

2016 Parent Year:

9-8806.10 Length 2016 4.93

Bridge ID:

FUND	РН	2024	2025	2026	2027	2028	2029	2030	Phase Total
SPP	D	\$0	\$2,080,000	\$0	\$0	\$0	\$0	\$0	\$2,080,000
FY TOT	AL:	\$0	\$2,080,000	\$0	\$0	\$0	\$0	\$0	\$2,080,000

NO

KY-57 Lewis

From MP 0.500 To 4.557

On NHS Description:

RECONSTRUCT KY-57 FROM KY-9 TO FLEMING/LEWIS COUNTY LINE (14CCN)

(16CCR) (18CCN) (2020CCR) (2022CCR)

Type of Work: RECONSTRUCTION(O)

Item#: Plan Year: 9-8807.00 Parent#:

2014 Parent Year:

9-8807.00

2014

Length

4.06

Bridge ID:

FUND	РН	2024	2025	2026	2027	2028	2029	2030	Phase Total
SPP	R	\$0	\$0	\$6,630,000	\$0	\$0	\$0	\$0	\$6,630,000
SPP	U	\$0	\$0	\$4,140,000	\$0	\$0	\$0	\$0	\$4,140,000
SPP	С	\$0	\$0	\$0	\$0	\$44,080,000	\$0	\$0	\$44,080,000
FY TOT	AL:	\$0	\$0	\$10,770,000	\$0	\$44,080,000	\$0	\$0	\$54,850,000

Lewis KY-9 From MP 18.200 To 18.800

On NHS Description:

YES

CONSTRUCT RIGHT AND LEFT TURN LANES

AT THE INTERSECTION OF KY 989 (MP18.553) TO IMPROVE SAFETY AND DECREASE COLLISIONS. (2022CCN)

Type of Work: SAFETY(P)

Item#: Plan Year: 9-80251.00 Parent#:

2022 Parent Year:

9-80251.00 2022

Length 0.60

Bridge ID:

FUND	РН	2024	2025	2026	2027	2028	2029	2030	Phase Total
SPP	D	\$0	\$260,000	\$0	\$0	\$0	\$0	\$0	\$260,000
SPP	R	\$0	\$0	\$280,000	\$0	\$0	\$0	\$0	\$280,000
SPP	U	\$0	\$0	\$380,000	\$0	\$0	\$0	\$0	\$380,000
SPP	С	\$0	\$0	\$0	\$1,120,000	\$0	\$0	\$0	\$1,120,000
FY TOT	AL:	\$0	\$260,000	\$660,000	\$1,120,000	\$0	\$0	\$0	\$2,040,000

Lincoln

US-27

From MP 11.169 To 15.881

On NHS Description: YES

US-27 CORRIDOR FROM SOMERSET TO LEXINGTON. IMPROVE SAFETY AND REDUCE CONGESTION ON US-27 FROM

KY-1247 TO EDUCATION WAY. (2022CCR)

Type of Work: RECONSTRUCTION

Item#: Plan Year: 8-167.00 Parent#: 2012 Parent Year:

8-167.00 Length

2012 4.71

FUND	РН	2024	2025	2026	2027	2028	2029	2030	Phase Total
NH	R	\$0	\$0	\$0	\$12,390,000	\$0	\$0	\$0	\$12,390,000
NH	U	\$0	\$0	\$0	\$0	\$0	\$13,500,000	\$0	\$13,500,000
FY TOT	AL:	\$0	\$0	\$0	\$12,390,000	\$0	\$13,500,000	\$0	\$25,890,000

From MP 9.600 To 9.740

NEW TURNING LANE AT ARCADIA VIEW On NHS Description:

DRIVE(18CCN) (2020CCR) YES

Type of Work: NEW INTERCHANGE(O)

Item#: 8-80000.00 Parent#: 8-80000.00 Length

Plan Year: 2018 Parent Year: 2018 0.14

US-127

Lincoln

FUND	РН	2024	2025	2026	2027	2028	2029	2030	Phase Total
SPP	R	\$60,000	\$0	\$0	\$0	\$0	\$0	\$0	\$60,000
SPP	U	\$60,000	\$0	\$0	\$0	\$0	\$0	\$0	\$60,000
SPP	С	\$0	\$840,000	\$0	\$0	\$0	\$0	\$0	\$840,000
FY TOT	AL:	\$120,000	\$840,000	\$0	\$0	\$0	\$0	\$0	\$960,000

Bridge ID:

From MP 2.485 To 2.521 US 150 NEW TURNING LANE NEAR HUBBLE Lincoln US-150 On NHS Description: ROAD AND CRAWFORD LANE(18CCN)

YES

(2020CCR)

NEW INTERCHANGE(O) Type of Work:

Bridge ID: Item#: 8-80001.00 Parent#: 8-80001.00 Length

Plan Year: 2018 Parent Year: 2018 0.04

FUND	РН	2024	2025	2026	2027	2028	2029	2030	Phase Total
SPP	D	\$150,000	\$0	\$0	\$0	\$0	\$0	\$0	\$150,000
SPP	R	\$0	\$380,000	\$0	\$0	\$0	\$0	\$0	\$380,000
SPP	U	\$0	\$0	\$330,000	\$0	\$0	\$0	\$0	\$330,000
SPP	С	\$0	\$0	\$0	\$1,350,000	\$0	\$0	\$0	\$1,350,000
FY TOT	AL:	\$150,000	\$380,000	\$330,000	\$1,350,000	\$0	\$0	\$0	\$2,210,000

Lincoln US-150 From MP 4.390 To 4.550 On NHS Description: INSTALL TURN LANE AT DOLLAR GENERAL

STORE ON US 150 (2020CCN) (2022CCR) YES

Type of Work: MINR WIDENING

Item#: 8-80111.00 Parent#: 8-80111.00 Bridge ID: Length

Plan Year: 2020 Parent Year: 2020 0.16

FUND	РН	2024	2025	2026	2027	2028	2029	2030	Phase Total
NH	D	\$100,000	\$0	\$0	\$0	\$0	\$0	\$0	\$100,000
NH	С	\$900,000	\$0	\$0	\$0	\$0	\$0	\$0	\$900,000
FY TOT	AL:	\$1,000,000	\$0	\$0	\$0	\$0	\$0	\$0	\$1,000,000

Lincoln US-27 From MP 3.032 To 7.314 CONTINUE ONGOING IMPROVEMENTS TO On NHS Description: US 27 CORRIDOR FROM SOMERSET TO YES

LEXINGTON. IMPROVE LEVEL OF SERVICE AND SAFETY ON US 27 FROM KY 328 TO KY

501 IN LINCOLN COUNTY. (2022CCN)

Type of Work: SPOT IMPROVEMENTS(O)

8-80201.00 8-80201.00 Parent#: Bridge ID: Item#: Length

Plan Year: 2022 Parent Year: 2022 4.28

FUND	РН	2024	2025	2026	2027	2028	2029	2030	Phase Total
NH	D	\$2,455,800	\$0	\$0	\$0	\$0	\$0	\$0	\$2,455,800
NH	R	\$0	\$0	\$7,310,000	\$0	\$0	\$0	\$0	\$7,310,000
NH	U	\$0	\$0	\$0	\$4,430,000	\$0	\$0	\$0	\$4,430,000
NH	С	\$0	\$0	\$0	\$0	\$0	\$34,390,000	\$0	\$34,390,000
FY TOT	AL:	\$2,455,800	\$0	\$7,310,000	\$4,430,000	\$0	\$34,390,000	\$0	\$48,585,800

KENTUCKY TRANSPORTATION CABINET SIX YEAR HIGHWAY PLAN

FY - 2024 THRU FY - 2030

NO

Lincoln KY-300 From MP 3.750 To 3.950

On NHS Description:

CONDUCT A PLANNING STUDY TO ASSES

HOW TO FURTHER MITIGATE ROCKSLIDE

DAMAGE ON KY 300 (2022CCN)

Type of Work: PLANNING-OKI(O)

Item#:

8-80202.00 Parent#:

8-80202.00

Length

Bridge ID:

Plan Year:

2022 Parent Year:

2022 0.20

FUND	РН	2024	2025	2026	2027	2028	2029	2030	Phase Total
SPP	Р	\$0	\$1,000,000	\$0	\$0	\$0	\$0	\$0	\$1,000,000
FY TOT	AL:	\$0	\$1,000,000	\$0	\$0	\$0	\$0	\$0	\$1,000,000

Lincoln Lincoln

US-27

From MP 15.279 To 18.644

On NHS Description: NO

CONDUCT A PLANNING STUDY FOR NEW

ROADWAY FROM THE END OF KY 1194 TO

US 27 (2022CCN)

Lincoln **KY-78**

From MP 9.529 To 14.402

YES

NO

Type of Work: PLANNING-OKI(O)

Item#: Plan Year: 8-80203.00 Parent#:

2022 Parent Year:

8-80203.00 2022

Length 8.24

\$0

\$0

Bridge ID:

FUND PH SPP Ρ \$0 \$500,000

\$0

2024 2025 2026

2027 2028 2029 2030 **Phase Total** \$0 \$0 \$0 \$0 \$500,000 \$0 \$0 \$0 \$0 \$500,000

Livingston

Plan Year:

FY TOTAL:

US-60

From MP 0.891 To 4.200

\$500,000

On NHS Description:

PADUCAH-HENDERSON; RELOCATE US-60 FROM EAST OF THE TENNESSEE RIVER BRIDGE TO EAST OF RUDD-SPEES ROAD

(00CCR)(12CCR)(14CCR) (2020CCR)

RELOCATION(O)

Type of Work:

Item#:

1-330.00 Parent#:

1998 Parent Year:

1-330.00 1998

Length 3.31

Bridge ID:

FUND	РН	2024	2025	2026	2027	2028	2029	2030	Phase Total
SPP	U	\$0	\$1,040,000	\$0	\$0	\$0	\$0	\$0	\$1,040,000
SPP	С	\$0	\$0	\$0	\$12,960,000	\$0	\$0	\$0	\$12,960,000
FY TOT	AL:	\$0	\$1,040,000	\$0	\$12,960,000	\$0	\$0	\$0	\$14,000,000

Logan

KY-2349

From MP 0.300 To 0.500

On NHS Description:

NO

IMPROVE SAFETY BY IMPROVING SIGHT LINES CROSSING RAILROAD BETWEEN

STOCKYARDS AND INDUSTRIAL PARK.

(16CCN)(18CCN) (2020CCR) BRIDGE REPLACEMENT(P)

Item#:

3-8908.00 Parent#:

3-8908.00

Length

Bridge ID:

Type of Work:

Plan Ye	ar:	2016 Pa i	rent Year:	2016 0.20					
FUND	РΗ	2024	2025	2026	2027	2028	2029	2030	Phase Total
SPP	R	\$120,000	\$0	\$0	\$0	\$0	\$0	\$0	\$120,000
SPP	U	\$170,000	\$0	\$0	\$0	\$0	\$0	\$0	\$170,000
SPP	С	\$0	\$1,000,000	\$0	\$0	\$0	\$0	\$0	\$1,000,000
FY TOT	AL:	\$290,000	\$1,000,000	\$0	\$0	\$0	\$0	\$0	\$1,290,000

KENTUCKY TRANSPORTATION CABINET SIX YEAR HIGHWAY PLAN

FY - 2024 THRU FY - 2030

YES

Logan US-79 From MP 5.935 To 5.951 On NHS Description:

Bridge ID:

REPLACE AND WIDEN TO 4 LANES BRIDGE

ON US-79 AT MP 5.950 (BRIDGE OVER DRY

FORK) (2020CCN)

Type of Work: BRIDGE REPLACEMENT(P)

071B00024N

Item#: 3-80101.00 Parent#: 3-80101.00 Length

Plan Year: 2020 Parent Year: 2020 0.02

FUND	РН	2024	2025	2026	2027	2028	2029	2030	Phase Total
SPP	R	\$150,000	\$0	\$0	\$0	\$0	\$0	\$0	\$150,000
SPP	U	\$250,000	\$0	\$0	\$0	\$0	\$0	\$0	\$250,000
SPP	С	\$0	\$1,800,000	\$0	\$0	\$0	\$0	\$0	\$1,800,000
FY TOT	AL:	\$400,000	\$1,800,000	\$0	\$0	\$0	\$0	\$0	\$2,200,000

Logan US-68-X From MP 4.900 To 5.000 On NHS Description: INTERSECTION IMPROVEMENTS AT US-68X

> AND KY-103. (2022CCN) NO

SPOT IMPROVEMENTS(O) Type of Work:

Item#: 3-80216.00 Parent#: 3-80216.00 Length Bridge ID:

Plan Year: 2022 Parent Year: 2022 0.10

FUND PH 2024 2025 2026 2027 2028 2029 2030 **Phase Total** SPP U \$50,000 \$0 \$0 \$0 \$0 \$0 \$0 \$50,000 \$150,000 SPP С \$0 \$150,000 \$0 \$0 \$0 \$0 \$0 **FY TOTAL:** \$50,000 \$150,000 \$0 \$0 \$0 \$0 \$0 \$200,000

YES

1-24 From MP 35.800 To 35.901 On NHS Description: ADD RESTROOM FACILITY TO 1-24 Lyon

EASTBOUND & WESTBOUND WEIGH STATIONS IN LYON COUNTY (DESIGN FUNDS AUTHORIZED UNDER ITEM NO.

99-44.00)

Type of Work: WEIGH STA REHAB(P)

1-7.00 Parent#: 1-7.00 Item#: Length Bridge ID:

Plan Year: 2000 Parent Year: 2000 0.10

FUND PH 2024 2025 2026 2027 2028 2029 2030 **Phase Total** \$1,900,000 \$0 \$0 \$0 \$0 \$0 \$0 \$1,900,000 NH C \$0 \$0 \$0 FY TOTAL: \$1,900,000 \$0 \$0 \$0 \$1,900,000

US-641 Lyon From MP 0.000 To 4.550 On NHS Description: RELOCATE US-641 FROM US-62 NEAR EDDYVILLE TO SOUTH OF THE LYON/ Lyon US-62 From MP 10.450 To 11.800 NO CALDWELL COUNTY LINE (2020CCR)

(2022CCR)

Type of Work: RELOCATION(O)

5.90

Bridge ID: Item#: 1-187.50 Parent#: 1-187.50 Length

2006 Parent Year:

Plan Year:

2006

2024 2025 2027 2029 2030 FUND PH 2026 2028 **Phase Total** \$3.680.000 \$0 \$3.680.000 SPP R \$0 \$0 \$0 \$0 \$0 SPP \$0 \$0 \$0 \$0 U \$0 \$1,080,000 \$0 \$1,080,000 SPP С \$0 \$0 \$0 \$0 \$20,520,000 \$0 \$0 \$20,520,000 **FY TOTAL:** \$0 \$3,680,000 \$1,080,000 \$0 \$20,520,000 \$0 \$0 \$25,280,000

1-24 From MP 41.616 To 54.842 Lyon From MP 54.842 To 57.389 Caldwell 1-24 1-24 Trigg From MP 57.389 To 69.830 Christian I -24 From MP 69.830 To 93.373

1.00 Parent#:

2024 Parent Year:

On NHS Description: YES

STUDY THE I-24 CORRIDOR FROM THE I-69 INTERCHANGE IN LYON COUNTY TO THE

TENNESSEEE STATE LINE.

Type of Work: **PLANNING**

Bridge ID:

FUND	РΗ	2024	2025	2026	2027	2028	2029	2030	Phase Total
NH	Р	\$0	\$750,000	\$0	\$0	\$0	\$0	\$0	\$750,000
FY TOT	AL:	\$0	\$750,000	\$0	\$0	\$0	\$0	\$0	\$750,000

Madison I -75

Plan Year:

From MP 77.000 To 90.000

2-11.00

2024

Length

51.76

On NHS Description:

Bridge ID:

YES

CONSTRUCT NEW I-75 INTERCHANGE BETWEEN BEREA & RICHMOND TO

ACCOMODATE NEW INDUSTRIAL SITE BACK

ENTRANCE. (**THIS PROJECT ONLY PROCEEDS AFTER PROSPECTIVE INDUSTRIAL COMMITMENT HAS BEEN

FINALIZED**)

NEW INTERCHANGE Type of Work:

Item#: 7-3.00 Parent#: 7-3.00 Length

2024 13.00 Plan Year: 2024 Parent Year:

FUND	РΗ	2024	2025	2026	2027	2028	2029	2030	Phase Total
SPP	D	\$0	\$2,000,000	\$0	\$0	\$0	\$0	\$0	\$2,000,000
SPP	R	\$0	\$0	\$0	\$3,000,000	\$0	\$0	\$0	\$3,000,000
SPP	U	\$0	\$0	\$0	\$2,500,000	\$0	\$0	\$0	\$2,500,000
SPP	С	\$0	\$0	\$0	\$0	\$0	\$30,000,000	\$0	\$30,000,000
FY TOT	AL:	\$0	\$2,000,000	\$0	\$5,500,000	\$0	\$30,000,000	\$0	\$37,500,000

Madison CR-1236 Madison KY-2877 Madison KY-2881

From MP 0.000 To 0.429 From MP 0.000 To 0.806 From MP 0.783 To 2.780

\$140,000

\$0

\$14,500,000

On NHS Description:

NO

PROPOSED ROADWAY IMPROVEMENTS FROM DUNCANNON RD TO THE MADISON CO AIRPORT TO INCLUDE CALEAST RD (KY 2881 MP.783-MP 2.780), JOHN BALLARD RD (KY 2877 MP0-MP.806 & CR 1236 MP0-MP.429) FROM MENELAUS TO AIRPORT RD. & A NEW BRIDGE OVER SILVER CR.(14CCN)(16CCR) (2020CCR) (2022CCR) PROJECT MAY BE REVISED TO BETTER DOVETAIL WITH INDUSTRIAL PROJECT INTERSTATE

CONNECTIONS.

\$0

\$0

\$16,270,000

Type of Work: SPOT IMPROVEMENTS(O)

Item#: 7-8853.00 Parent#: 7-8853.00 Length 2014 3.23

Plan Year: 2014 Parent Year: 2024

\$1,630,000

FUND PH

R

U

С

STPF

STPF

STPF

FY TOTAL:

2025	2026	2027	2028	2029	2030	Phase Total
\$0	\$0	\$0	\$0	\$0	\$0	\$1,630,000
\$140,000	\$0	\$0	\$0	\$0	\$0	\$140,000
\$0	\$0	\$14,500,000	\$0	\$0	\$0	\$14,500,000
	\$140,000	\$140,000 \$0	\$140,000 \$0 \$0	\$140,000 \$0 \$0	\$140,000 \$0 \$0 \$0	\$140,000 \$0 \$0 \$0 \$0

\$0

Madison CR-1200 Madison CS-1526

From MP 0.940 To 0.944 From MP 0.840 To 0.843 On NHS Description: NO

EXTEND BOGGS LN TO CONNECT TO

PAVILION WAY (2020CCN) (2022CCR)

Type of Work:

Item#: Plan Year: 7-80110.00 Parent#:

2020 Parent Year:

7-80110.00

2020

Length 0.01

Bridge ID:

CONGESTION MITIGTN(O)

FUND	РН	2024	2025	2026	2027	2028	2029	2030	Phase Total
SPP	D	\$270,000	\$0	\$0	\$0	\$0	\$0	\$0	\$270,000
SPP	R	\$0	\$830,000	\$0	\$0	\$0	\$0	\$0	\$830,000
SPP	U	\$0	\$0	\$270,000	\$0	\$0	\$0	\$0	\$270,000
SPP	С	\$0	\$0	\$0	\$1,060,000	\$0	\$0	\$0	\$1,060,000
FY TOT	AL:	\$270,000	\$830,000	\$270,000	\$1,060,000	\$0	\$0	\$0	\$2,430,000

NO

Madison KY-374 From MP 0.000 To 4.806

On NHS Description:

WIDEN KY 374 (SPEEDWELL RD) FROM KY 25

TO US 421 (2020CCN) (2022CCR)

Type of Work:

MINOR WIDENING(O)

Bridge ID:

Item#: Plan Year: 7-80111.00 Parent#:

2020 Parent Year:

7-80111.00 Length 2020

4.81

FUND	РН	2024	2025	2026	2027	2028	2029	2030	Phase Total
SPP	D	\$0	\$4,160,000	\$0	\$0	\$0	\$0	\$0	\$4,160,000
SPP	R	\$0	\$0	\$0	\$5,700,000	\$0	\$0	\$0	\$5,700,000
SPP	U	\$0	\$0	\$0	\$11,040,000	\$0	\$0	\$0	\$11,040,000
SPP	С	\$0	\$0	\$0	\$0	\$0	\$25,520,000	\$0	\$25,520,000
FY TOT	AL:	\$0	\$4,160,000	\$0	\$16,740,000	\$0	\$25,520,000	\$0	\$46,420,000

NO

Madison Madison

KY-1983

From MP 0.000 To 5.237

On NHS Description:

NEW ROAD THAT EXTENDS FROM

MENELAUS ROAD (KY 1983) AT EXISTING MP

2.851 TO MAYDE ROAD IN BEREA.

(2022CCN)

NEW ROUTE(O) Type of Work:

Item#: Plan Year: 7-80201.00 Parent#:

7-80201.00 Length

Bridge ID:

Plan Ye	ar:	2022 Par	ent Year:	2022 5.24					
FUND	РН	2024	2025	2026	2027	2028	2029	2030	Phase Total
SPP	R	\$750,000	\$0	\$0	\$0	\$0	\$0	\$0	\$750,000
SPP	U	\$0	\$750,000	\$0	\$0	\$0	\$0	\$0	\$750,000
SPP	С	\$0	\$0	\$2,640,000	\$0	\$0	\$0	\$0	\$2,640,000
FY TOT	AL:	\$750,000	\$750,000	\$2,640,000	\$0	\$0	\$0	\$0	\$4,140,000

Madison

KY-876

From MP 4.733 To 7.129

On NHS Description:

YES

SMALL URBAN AREA STUDY TO EVALUATE POTENTIAL IMPROVEMENTS AND LAND ACCESS OPPORTUNITIES ON GOGGINS LANE, TATES CREEK, CRUTCHER PIKE, AND BARNES MILL ROAD, WITH IMPROVEMENTS ON BARNES MILL ROAD INCLUDING THE LENGTH FROM CRUTCHER PIKE TO THE

INTERSTATE. (2022CCN)

Type of Work:

SCOPING STUDY(O)

Item#: Plan Year: 7-80210.00 Parent#: 2022 Parent Year: 7-80210.00 Length 2022 2.40

FUND	РН	2024	2025	2026	2027	2028	2029	2030	Phase Total
SPP	D	\$150,000	\$0	\$0	\$0	\$0	\$0	\$0	\$150,000
FY TOT	AL:	\$150,000	\$0	\$0	\$0	\$0	\$0	\$0	\$150,000

KY-114 Magoffin Floyd **KY-114** From MP 0.000 To 5.026 From MP 0.000 To 12.517 On NHS Description:

MOUNTAIN PARKWAY CORRIDOR: EXTEND THE FOUR LANE MOUNTAIN PARKWAY FROM US 460 AT SALYERSVILLE EAST TO

PRESTONSBURG. - NH FUND COMPONENT

(2022CCR)

Type of Work: RECONSTRUCTION

Item#: Plan Year:

Item#:

10-169.00 Parent#: 2014 Parent Year: 12-1.01 Length 2014 17.54

Bridge ID:

YES

FUND	РН	2024	2025	2026	2027	2028	2029	2030	Phase Total
NH	С	\$13,620,000	\$26,270,000	\$10,000,000	\$12,550,000	\$35,000,000	\$0	\$0	\$97,440,000
FY TOT	AL:	\$13,620,000	\$26,270,000	\$10,000,000	\$12,550,000	\$35,000,000	\$0	\$0	\$97,440,000

YES

KY-114 Magoffin

From MP 0.000 To 5.026

On NHS Description:

MOUNTAIN PARKWAY CORRIDOR: EXTEND THE FOUR LANE MOUNTAIN PARKWAY

FROM US 460 AT SALYERSVILLE EAST TO PRESTONSBURG. - FEDERAL MPDG GRANT

REQUEST (2022CCR)

RECONSTRUCTION Type of Work:

10-169.10 Parent#: 10-169.00 Length

Plan Year:

2024 Parent Year:

5.03 2024

Bridge ID:

FUND	РН	2024	2025	2026	2027	2028	2029	2030	Phase Total
IF	С	\$36,380,000	\$50,000,000	\$50,000,000	\$77,540,000	\$2,080,000	\$0	\$0	\$216,000,000
FY TOT	AL:	\$36,380,000	\$50,000,000	\$50,000,000	\$77,540,000	\$2,080,000	\$0	\$0	\$216,000,000

YES

KY-114 Magoffin

From MP 0.000 To 5.026

On NHS Description:

MOUNTAIN PARKWAY CORRIDOR: EXTEND THE FOUR LANE MOUNTAIN PARKWAY FROM US 460 AT SALYERSVILLE EAST TO

PRESTONSBURG. - STATE GENERAL FUND COMPONENT (2022CCR) (MAY ALSO BE

USED FOR 2-1088.51)

Type of Work: RECONSTRUCTION

Item#: 10-169.20 Parent#:

2024 Parent Year:

10-169.00 Length 2024

5.03

Bridge ID:

FUND PH 2024 2025 2026 2027 2028 2029 2030 **Phase Total** ΙF \$0 \$58,180,000 \$50,000,000 \$18,090,000 \$0 \$0 \$150,000,000 C \$23,730,000 **FY TOTAL:** \$0 \$23,730,000 \$58,180,000 \$50,000,000 \$18,090,000 \$0 \$0 \$150,000,000

NO

Magoffin

Plan Year:

KY-40

From MP 0.145 To 0.660

On NHS Description:

ROADWAY IMPROVEMENTS AND SIDEWALK

CONSTRUCTION ALONG KY 40 (MP 0.145-0.660) TO BETTER FACILITATE

ALTERNATIVE TRANSPORTATION METHODS

(2018BOP). (2020CCR)

Type of Work: TRANSP ENHANCEMENT(P)

Item#: Plan Year: 10-213.00 Parent#:

99-195.15 2020 Parent Year: 2020

Length

0.52

FUND	РН	2024	2025	2026	2027	2028	2029	2030	Phase Total
SPP	U	\$0	\$1,680,000	\$0	\$0	\$0	\$0	\$0	\$1,680,000
FY TOT	AL:	\$0	\$1,680,000	\$0	\$0	\$0	\$0	\$0	\$1,680,000

NO

Marion KY-49

Item#:

From MP 7.987 To 10.500

4-8715.00

On NHS Description:

ADDRESS SAFETY AND GEOMETRIC DEFICIENCIES ALONG KY 49 FROM RIVERSIDE BRIDGE TO NARROWS RD,

APPROXIMATELY 1.3 MILES SOURTH OF KY 337 (12CCN)(2020CCN) MP 6.692 TO 10.5

(2022CCR)

Type of Work: NEW ROUTE(O)

Bridge ID:

Length

2012 Parent Year: 2012 2.51 Plan Year:

4-8715.00 Parent#:

FUND	РН	2024	2025	2026	2027	2028	2029	2030	Phase Total
SPP	D	\$0	\$2,380,000	\$0	\$0	\$0	\$0	\$0	\$2,380,000
SPP	R	\$0	\$0	\$0	\$4,000,000	\$0	\$0	\$0	\$4,000,000
SPP	U	\$0	\$0	\$0	\$1,920,000	\$0	\$0	\$0	\$1,920,000
SPP	С	\$0	\$0	\$0	\$0	\$0	\$25,600,000	\$0	\$25,600,000
FY TOT	AL:	\$0	\$2,380,000	\$0	\$5,920,000	\$0	\$25,600,000	\$0	\$33,900,000

EXTEND MARTIN LUTHER KING AVENUE Marion On NHS Description:

FROM DOWNTOWN LEBANON BYPASS (VETERANS MEMORIAL HIGHWAY). ESTIMATED DISTANCE IS 1.5 MILES (14CCN)

(2022CCN)

Type of Work: AIR QUALITY(P)

Bridge ID:

Item#: 4-8805.00 Parent#: 4-8805.00 Length

Plan Year: 2014 Parent Year: 2014 1.24

FUND	РН	2024	2025	2026	2027	2028	2029	2030	Phase Total
SPP	D	\$0	\$850,000	\$0	\$0	\$0	\$0	\$0	\$850,000
SPP	R	\$0	\$0	\$3,000,000	\$0	\$0	\$0	\$0	\$3,000,000
SPP	U	\$0	\$0	\$0	\$500,000	\$0	\$0	\$0	\$500,000
SPP	С	\$0	\$0	\$0	\$0	\$10,100,000	\$0	\$0	\$10,100,000
FY TOT	AL:	\$0	\$850,000	\$3,000,000	\$500,000	\$10,100,000	\$0	\$0	\$14,450,000

KY-243 Marion From MP 1.750 To 2.558 SAFETY IMPROVEMENTS TO KY 243 On NHS Description: NO

BETWEEN HWY 68 AND GRAVEL SWITCH (MP 1.751 TO MP 2.558). (14CCN) (2022CCN)

Type of Work: AIR QUALITY(P)

Bridge ID: Item#: 4-8810.00 Parent#: 4-8810.00 Length

2014 Plan Year: 2014 Parent Year: 0.81

FUND	РН	2024	2025	2026	2027	2028	2029	2030	Phase Total
SPP	D	\$0	\$150,000	\$0	\$0	\$0	\$0	\$0	\$150,000
SPP	R	\$0	\$0	\$750,000	\$0	\$0	\$0	\$0	\$750,000
FY TOT	AL:	\$0	\$150,000	\$750,000	\$0	\$0	\$0	\$0	\$900,000

Marion KY-2154 From MP 0.000 To 0.600 On NHS Description: REDUCE CONGESTION AT MAJOR INTERSECTION IN FRONT OF NEW SCHOOL

US-68 From MP 12.200 To 12.570 NO Marion

MP 12.2 TO 12.8 (2020CCN) (2022CCR)

Type of Work: **CONGESTION MITIGATION**

Item#: 4-80152.00 Parent#: 4-80152.00 Bridge ID: Length Plan Year: 2020 Parent Year: 2020 0.97

FUND PH 2024 2025 2026 2027 2028 2029 2030 **Phase Total** \$1,200,000 \$0 STPF R \$0 \$0 \$0 \$0 \$0 \$1,200,000

FY TOT	AL:	\$3,000,000	\$5,200,000	\$0	\$0	\$0	\$0	\$0	\$8,200,000
STPF	С	\$0	\$5,200,000	\$0	\$0	\$0	\$0	\$0	\$5,200,000
STPF	U	\$1,800,000	\$0	\$0	\$0	\$0	\$0	\$0	\$1,800,000
		7 7 7	* -	* -	* -	* -	* -	* -	, , ,

Marion KY-2154 From MP 5.473 To 6.000 EXTEND KY2154 BYPASS FROM KY208 TO On NHS Description:

KY49. (2022CCR) NO

NEW ROUTE(O) Type of Work: Bridge ID:

Item#: 4-80153.00 Parent#: 4-80153.00 Length Plan Year: 2020 Parent Year: 2020 0.53

FUND PH 2024 2025 2026 2027 2028 2029 2030 **Phase Total** STP2 R \$5,500,000 \$0 \$0 \$0 \$0 \$0 \$0 \$5,500,000 STP2 U \$0 \$0 \$2,320,000 \$0 \$0 \$0 \$0 \$2,320,000 STP2 С \$0 \$0 \$0 \$20,880,000 \$0 \$0 \$10,000,000 \$10,880,000 \$28,700,000 FY TOTAL: \$5,500,000 \$0 \$2,320,000 \$0 \$10,000,000 \$10,880,000 \$0

From MP 27.370 To 27.380 IMPROVE THE INTERSECTION OF KY 49 AT Marion KY-49 On NHS Description: KY 52 IN LORETTO AT MP 27.374 (2022CCN)

NO

AIR QUALITY(P) Type of Work:

Item#: 4-80251.00 Parent#: 4-80251.00 Bridge ID: Length

Plan Year: 2022 Parent Year: 2022 0.01

FUND	РН	2024	2025	2026	2027	2028	2029	2030	Phase Total
SPP	D	\$160,000	\$0	\$0	\$0	\$0	\$0	\$0	\$160,000
SPP	R	\$0	\$60,000	\$0	\$0	\$0	\$0	\$0	\$60,000
SPP	U	\$0	\$0	\$340,000	\$0	\$0	\$0	\$0	\$340,000
SPP	С	\$0	\$0	\$0	\$680,000	\$0	\$0	\$0	\$680,000
FY TOT	AL:	\$160,000	\$60,000	\$340,000	\$680,000	\$0	\$0	\$0	\$1,240,000

IMPROVE CONNECTIVITY AND CONGESTION Marion On NHS Description: BETWEEN US 68 AND KY 55 ON THE EAST Marion **US-68** From MP 9.000 To 13.000 NO SIDE OF LEBANON (APPROXIMATELY 2

Marion KY-2154 From MP 0.000 To 1.337 YES MILES) (2022CCN) KY-2154

Marion From MP 1.337 To 6.576 Type of Work: SAFETY(P) Marion KY-55 From MP 1.614 To 1.866 Bridge ID: Length

2022 Plan Year: 2022 Parent Year: 10.83

FUND	РН	2024	2025	2026	2027	2028	2029	2030	Phase Total
SPP	D	\$1,000,000	\$0	\$0	\$0	\$0	\$0	\$0	\$1,000,000
SPP	R	\$0	\$3,680,000	\$0	\$0	\$0	\$0	\$0	\$3,680,000
SPP	U	\$0	\$0	\$1,080,000	\$0	\$0	\$0	\$0	\$1,080,000
SPP	С	\$0	\$0	\$0	\$0	\$16,240,000	\$0	\$0	\$16,240,000
FY TOT	AL:	\$1,000,000	\$3,680,000	\$1,080,000	\$0	\$16,240,000	\$0	\$0	\$22,000,000

US-62 Marshall From MP 7.200 To 8.497 On NHS Description: IMPROVE ACCESS AND REDUCE

CONGESTION ON US-62 FROM KY-95 TO THE NO EXISTING FOUR-LANE HIGHWAY AT LONE

VALLEY RD NEAR I-24 INTERCHANGE AND FUTURE I-69 CONNECTION. (2020CCR)

MAJOR WIDENING Type of Work:

Item#: 1-398.00 Parent#: 1-398.00 Length Bridge ID:

Plan Year: 2018 Parent Year: 2018 1.30

FUND	РН	2024	2025	2026	2027	2028	2029	2030	Phase Total
SPP	R	\$0	\$2,100,000	\$0	\$0	\$0	\$0	\$0	\$2,100,000
SPP	U	\$0	\$1,560,000	\$0	\$0	\$0	\$0	\$0	\$1,560,000
SPP	С	\$0	\$0	\$4,480,000	\$0	\$0	\$0	\$0	\$4,480,000
FY TOT	AL:	\$0	\$3,660,000	\$4,480,000	\$0	\$0	\$0	\$0	\$8,140,000

NO

Martin On NHS

From MP 11.923 To 19.320

On NHS Description:

INEZ TO WARFIELD (CONSTRUCT NEW KY 40 CORRIDOR) (SECTION 2-1): FROM LITTLE BLACKLOG TO BOOTH FORK. [STA. 190+00 TO STA. 208+00 (ENGLISHI) (2002BOP)

TO STA. 298+00 (ENGLISH)] (2002BOP) (12CCR)(AR/W)(16CCR) (2022CCN)

Type of Work: RELOCATION(O)

i ype or w 11 Parent#: 12-154.10 Length Bridge ID:

 Item#:
 12-154.11
 Parent#:
 12-154.10
 Lengt

 Plan Year:
 2004
 Parent Year:
 2004
 7.40

2014 Parent Year:

KY-40

Martin

Plan Year:

FUND	РН	2024	2025	2026	2027	2028	2029	2030	Phase Total
SPP	U	\$0	\$2,000,000	\$0	\$0	\$0	\$0	\$0	\$2,000,000
SPP	С	\$0	\$0	\$0	\$40,320,000	\$0	\$0	\$0	\$40,320,000
FY TOT	AL:	\$0	\$2,000,000	\$0	\$40,320,000	\$0	\$0	\$0	\$42,320,000

Martin On NHS Description: INEZ TO WARFIELD (CONSTRUCT NEW KY 40

 Martin
 KY-40
 From MP 11.938 To 19.467
 NO
 CORRIDOR) (SECTION 2-2): FROM BOOTH FORK TO KY-2031 [STA. 298+00 TO STA.

382+00 (ENGLISH)] (2002BOP)(16CCR)

(2022CCN)

Type of Work: RELOCATION(O)

7.53

2014

Item#: 12-154.16 Parent#: 12-154.10 Length Bridge ID:

FUND PH 2024 2025 2026 2027 2028 2029 2030 **Phase Total** SPP C \$0 \$0 \$0 \$39.360.000 \$0 \$0 \$0 \$39,360,000 FY TOTAL: \$0 \$0 \$0 \$39,360,000 \$0 \$0 \$0 \$39,360,000

Martin On NHS Description: INEZ TO WARFIELD (CONSTRUCT NEW KY 40

CORRIDOR) (SECTION 2-2): FROM BOOTH FORK TO KY-2031 [STA. 298+00 TO STA. 382+00 (ENGLISH)](16CCR) (2022CCN)

Type of Work: RELOCATION(O)

Item#: 12-154.17 Parent#: 12-154.17 Length Bridge ID:

Plan Year: 2016 **Parent Year:** 2016 0.00

FUND	РН	2024	2025	2026	2027	2028	2029	2030	Phase Total
SPP	С	\$0	\$0	\$0	\$18,720,000	\$0	\$0	\$0	\$18,720,000
FY TOT	AL:	\$0	\$0	\$0	\$18,720,000	\$0	\$0	\$0	\$18,720,000

Martin On NHS Description: INEZ TO WARFIELD (CONSTRUCT NEW KY 40 CORRIDOR)(SECTION 2-3): FROM KY-2031

From MP 11.937 To 19.471 NO CORRIDOR)(SECTION 2-3): FROM KY-2031 TO KY-292 [STA. 382+00 TO STA. 427+00 (ENGLISH)] (2002BOP)(16CCR) (2022CCN)

Type of Work: RELOCATION(O)

Item#: 12-154.21 Parent#: 12-154.10 Length Bridge ID:

 Plan Year:
 2014
 Parent Year:
 2014
 7.53

 FUND PH
 2024
 2025
 2026
 2027
 2028
 2029
 2030

Phase Total SPP C \$0 \$0 \$0 \$24.855.000 \$0 \$0 \$0 \$24.855.000 \$0 \$0 \$0 \$0 \$0 \$0 \$24,855,000 FY TOTAL: \$24,855,000

Martin On NHS Description: INEZ TO WARFIELD; BRIDGE OVER TUG

FORK (CONSTRUCT NEW KY 40 CORRIDOR) (SECTION III) (R & U IDENTIFIED IN SECTION

II-ITEM NO. 154.10)(16CCR) (2022CCN)

Type of Work: RELOCATION(O)

Item#: 12-154.30 Parent#: 12-154.10 Length Bridge ID:

Plan Year: 2014 Parent Year: 2014 0.00

FUND	PH	2024	2025	2026	2027	2028	2029	2030	Phase Total
SPP	С	\$0	\$0	\$0	\$0	\$17,080,000	\$0	\$0	\$17,080,000
FY TOT	AL:	\$0	\$0	\$0	\$0	\$17,080,000	\$0	\$0	\$17,080,000

NO

Martin KY-40 From MP 18.200 To 18.400

Item#:

Plan Year:

On NHS Description:

IMPROVE ALIGNMENT AND GEOMETRICS OF THE CURVE LOCATED JUST BEFORE THE JUNCTION OF KY-2031 AND KY-40 TO .1 MILES BEFORE GORDON HOLLOW ROAD, AND IMPROVE THE CULVERT/SAFETY DESIGN TO INCREASE MOTORIST AND PEDESTRIAN SAFETY. (12CCR) (2020CCR)

(2022CCR)

Type of Work: REALIGNMENT

Bridge ID:

12-192.00 Parent#: 12-192.00 Length

Plan Year: 2012 Parent Year: 2012 0.20

FUND	РН	2024	2025	2026	2027	2028	2029	2030	Phase Total
SPP	С	\$0	\$0	\$1,865,000	\$0	\$0	\$0	\$0	\$1,865,000
FY TOT	AL:	\$0	\$0	\$1,865,000	\$0	\$0	\$0	\$0	\$1,865,000

NEW FULLY CONTROLLED ACCESS ROUTE On NHS Description: Mason

FROM US 68 NEAR WASHINGTON EAST TO KY 11 INCLUDING A NEW I-CHNG AT KY 11. (PRIORITY SECTION)(2004BOPC)(06CCR)

(18CCN)

Type of Work: NEW ROUTE(O)

Bridge ID:

Item#: 9-147.20 Parent#: 9-147.11 Length

Plan Year: 2006 Parent Year: 2006 0.00

FUND	РН	2024	2025	2026	2027	2028	2029	2030	Phase Total
SPP	D	\$0	\$4,160,000	\$0	\$0	\$0	\$0	\$0	\$4,160,000
SPP	R	\$0	\$0	\$0	\$12,000,000	\$0	\$0	\$0	\$12,000,000
SPP	U	\$0	\$0	\$0	\$0	\$7,200,000	\$0	\$0	\$7,200,000
SPP	С	\$0	\$0	\$0	\$0	\$0	\$0	\$99,200,000	\$99,200,000
FY TOT	AL:	\$0	\$4,160,000	\$0	\$12,000,000	\$7,200,000	\$0	\$99,200,000	\$122,560,000

On NHS Description: NEW FULLY CONTROLLED ACCESS ROUTE Mason

FROM KY 11 NORTHEAST TO KY 9 (AA HWY)

INCLUDING NEW I-CHNG AT KY 9.

(2004BOPC)(06CCR)(18CCN)

Type of Work: NEW ROUTE(O)

Item#: 9-147.60 Parent#: 9-147.11 Bridge ID: Length

Plan Year: 2006 Parent Year: 2006 0.00

2024 Parent Year:

FUND PH 2024 2025 2026 2027 2028 2029 2030 **Phase Total** SPP D \$0 \$4,160,000 \$0 \$0 \$0 \$0 \$0 \$4,160,000 SPP R \$0 \$0 \$0 \$7,200,000 \$0 \$0 \$0 \$7,200,000 SPP U \$0 \$0 \$0 \$0 \$6,000,000 \$0 \$0 \$6,000,000 SPP С \$0 \$0 \$0 \$0 \$0 \$0 \$93.000.000 \$93,000,000 \$0 **FY TOTAL:** \$4,160,000 \$0 \$7,200,000 \$6,000,000 \$93,000,000 \$110,360,000 \$0

From MP 0.000 To 0.010 DOVER COVERED BRIDGE RESTORATION. Mason KY-3113 On NHS Description:

> 081B00048N NO

BRIDGE REHAB Type of Work:

Item#: 9-1103.00 Parent#: 9-1103.00 Bridge ID: 081B00048N Length

0.01

2024

2024 2025 2026 2027 2028 2029 2030 FUND PH **Phase Total** SPP С \$0 \$0 \$2,200,000 \$0 \$0 \$0 \$0 \$2,200,000 **FY TOTAL:** \$0 \$0 \$2,200,000 \$0 \$0 \$0 \$0 \$2,200,000

YES

Mason KY-9

From MP 10.200 To 10.300

On NHS Description:

IMPROVE SAFETY AND OPERATIONAL EFFICIENCY OF THE INTERSECTION OF KY 9

(AA) AND US 62 LOCATED IN MAYSVILLE.

(2020CCN) (2022CCR)

Type of Work: SAFETY(P)

Item#: Plan Year: 9-80107.00 Parent#:

2020 Parent Year:

9-80107.00 Length

2020

0.10

Bridge ID:

FUND	РН	2024	2025	2026	2027	2028	2029	2030	Phase Total
SPP	С	\$0	\$3,330,000	\$0	\$0	\$0	\$0	\$0	\$3,330,000
FY TOT	AL:	\$0	\$3,330,000	\$0	\$0	\$0	\$0	\$0	\$3,330,000

YES

McCracken

US-60

From MP 0.233 To 1.563

On NHS Description:

PADUCAH-WICKLIFFE RD: IMPROVE US-60

FROM BETHEL CHURCH ROAD TO KY-1154 (MARTIN MARIETTA) (04CCR) (TO BE LET WITH 1-115.00).(10CCR)(12CCR)(18CCR)

(2020CCR) (2022CCR)

Type of Work:

MAJOR WIDENING

Item#: Plan Year:

1-115.10 Parent#:

1-115.10 Length

Bridge ID:

1998 1998 Parent Year: 1.33

FUND	РН	2024	2025	2026	2027	2028	2029	2030	Phase Total
SPP	С	\$0	\$3,000,000	\$0	\$0	\$0	\$0	\$0	\$3,000,000
FY TOT	AL:	\$0	\$3,000,000	\$0	\$0	\$0	\$0	\$0	\$3,000,000

McCracken KY-1286 From MP 6.910 To 6.916

NO

On NHS Description:

EXTEND KY 1286 FROM KY 998 (MP 6.916) TO

US 60. (PRIORITY SECTION 2) (2022CCR)

Type of Work: **NEW ROUTE**

Item#: Plan Year: 1-153.20 Parent#:

1-153.00 2022

Length 0.01

Bridge ID:

FUND	РН	2024	2025	2026	2027	2028	2029	2030	Phase Total
STP1	С	\$0	\$5,000,000	\$0	\$0	\$0	\$0	\$0	\$5,000,000
FY TOT	AL:	\$0	\$5,000,000	\$0	\$0	\$0	\$0	\$0	\$5,000,000

NO

McCracken KY-1286

2022 Parent Year:

From MP 5.000 To 5.896

On NHS Description:

IMPROVE KY 1286 FROM US 62(MP 5.000) TO

PERKINS CREEK BRIDGE (MP 5.896, B00167N). (PRIORITY SECTION 3) (2022CCN)

Type of Work:

SPOT IMPROVEMENTS(O)

Item# 1-153.30 Parent#: 1-153.00 Length

Plan Year:

2022 Parent Year:

2022

0.90

Bridge ID:

	٠	LOLL I GI	one roun	2022 0.00					
FUND	РН	2024	2025	2026	2027	2028	2029	2030	Phase Total
STP1	R	\$0	\$2,630,000	\$0	\$0	\$0	\$0	\$0	\$2,630,000
STP1	U	\$0	\$2,080,000	\$0	\$0	\$0	\$0	\$0	\$2,080,000
STP1	С	\$0	\$0	\$0	\$4,580,000	\$0	\$0	\$0	\$4,580,000
FY TOT	AL:	\$0	\$4,710,000	\$0	\$4,580,000	\$0	\$0	\$0	\$9,290,000

McCracken KY-1286 From MP 5.896 To 6.916

On NHS Description: NO

IMPROVE KY 1286 FROM PERKINS CREEK BRIDGE (MP 5.896, B00167N) TO KY 998 (MP 6.916). (PRIORITY SECTION 4) (2022CCN)

Type of Work:

SPOT IMPROVEMENTS(O)

Plan Year:

Item#:

1-153.40 Parent#: 2022 Parent Year: 1-153.00 Length

2022 1.02

FUND	РН	2024	2025	2026	2027	2028	2029	2030	Phase Total
STP1	U	\$0	\$2,080,000	\$0	\$0	\$0	\$0	\$0	\$2,080,000
STP1	С	\$0	\$0	\$0	\$5,220,000	\$0	\$0	\$0	\$5,220,000
FY TOT	AL:	\$0	\$2,080,000	\$0	\$5,220,000	\$0	\$0	\$0	\$7,300,000

YES

McCracken US-60 From MP 18.650 To 20.000

On NHS Description:

Bridge ID:

RELOCATION AND MINOR WIDENING OF US-60 FROM CLARKS RIVER TO US-62 JCT.

(10CCR)(14CCR)(LET W/ 1-1115.20)(16CCR)

RECONSTRUCTION Type of Work:

Item#: 1-1115.10 Parent#: 1-1115.00 Length

Plan Year: 2000 Parent Year: 2000 1.35

FUND	РΗ	2024	2025	2026	2027	2028	2029	2030	Phase Total
NH	D	\$500,000	\$0	\$0	\$0	\$0	\$0	\$0	\$500,000
NH	R	\$0	\$0	\$3,500,000	\$0	\$0	\$0	\$0	\$3,500,000
NH	U	\$0	\$0	\$0	\$3,000,000	\$0	\$0	\$0	\$3,000,000
FY TOT	AL:	\$500,000	\$0	\$3,500,000	\$3,000,000	\$0	\$0	\$0	\$7,000,000

McCracken On NHS Description: NEW ACCESS ROAD FROM KY-305 NEAR

KY-998, EXTENDING WEST TO THE OHIO RIVER MEGAPARK. (2-LANE INITIAL, 4-LANE

ULTIMATE)(12CCN)(14CCR)(18CCN)

(2022CCR)

Type of Work: NEW ROUTE(O)

Bridge ID:

Bridge ID:

Item#: 1-8702.00 Parent#: 1-8702.00 Length Plan Year: 2012 Parent Year: 2012 0.00

FUND PH 2024 2025 2026 2027 2028 2029 2030 **Phase Total** \$16,000,000 SPP C \$16,000,000 \$0 \$0 \$0 \$0 \$0 \$0 \$0 **FY TOTAL:** \$16,000,000 \$0 \$0 \$0 \$0 \$0 \$16,000,000

McCreary KY-92 From MP 0.000 To 15.629 PRELIMINARY ENGINEERING AND On NHS Description:

ENVIRONMENTAL CORRIDOR STUDY FOR KY-92 From MP 11.269 To 22.127 Wayne NO IMPROVING SAFETY AND MAKING KY-92 A SCENIC ROUTE FROM MONTICELLO TO

STEARNS (FLEXIBLE SOLUTIONS)(18CCN)

(2020CCR)

Type of Work: PLANNING-OKI(O)

Item#: 8-80004.00 Parent#: 8-80004.00 Length

Plan Year: 2018 Parent Year: 2018 26.49

FUND PH 2024 2025 2026 2027 2028 2029 2030 **Phase Total** SPP Ρ \$0 \$1,500,000 \$0 \$0 \$0 \$0 \$0 \$1,500,000 \$0 \$1,500,000 \$0 \$0 \$0 \$0 \$0 \$1,500,000 FY TOTAL:

McCreary US-27 From MP 11.430 To 11.900 On NHS Description: IMPROVE SAFETY BY CONSTRUCTING TURN

YES

LANES INTO COMMUNITY PARK AND WHITLEY CITY ELEMENTARY (2020CCN)

SAFETY(P) Type of Work:

Item#: 8-80101.00 Parent#: 8-80101.00 Bridge ID: Length

2020 Parent Year: 2020 0.47 Plan Year:

FUND	РΗ	2024	2025	2026	2027	2028	2029	2030	Phase Total
SPP	R	\$0	\$690,000	\$0	\$0	\$0	\$0	\$0	\$690,000
SPP	U	\$0	\$0	\$980,000	\$0	\$0	\$0	\$0	\$980,000
SPP	С	\$0	\$0	\$0	\$3,360,000	\$0	\$0	\$0	\$3,360,000
FY TOT	AL:	\$0	\$690,000	\$980,000	\$3,360,000	\$0	\$0	\$0	\$5,030,000

YES

US-27 **McCreary**

From MP 7.700 To 7.800

On NHS Description:

Bridge ID:

PROVIDE CONNECTIVITY, IMPROVE MOBILITY AND RESPONSE FROM US 27 TO

MCCREARY COUNTY HIGH SCHOOL (CONNECTOR ROAD IS INELIGIBLE FOR ROAD FUNDS) (2020CCN) (2022CCR)

Type of Work: MINOR WIDENING

8-80102.00 Parent#: 8-80102.00 Length

Item#: Plan Year: 2020 Parent Year: 2020 0.10

FUND	РН	2024	2025	2026	2027	2028	2029	2030	Phase Total
SPP	R	\$0	\$110,000	\$0	\$0	\$0	\$0	\$0	\$110,000
SPP	U	\$0	\$0	\$1,080,000	\$0	\$0	\$0	\$0	\$1,080,000
SPP	С	\$0	\$0	\$0	\$3,360,000	\$0	\$0	\$0	\$3,360,000
FY TOT	AL:	\$0	\$110,000	\$1,080,000	\$3,360,000	\$0	\$0	\$0	\$4,550,000

McCreary CR-1199-A From MP 0.000 To 0.058 On NHS Description: IMPROVE MOBILITY AND SAFETY RR

CROSSING ELIMINATION BY NO

CONSTRUCTING BRIDGE AND REALINGNING KY 1470, APPROX 0.177 MILES WEST OF CR1199A (DICK WILSON RD) AND

EXTENDING EASTERLY TO US 27. (2020CCN)

(2022CCR)

Type of Work: NEW ROUTE(O)

Bridge ID:

Item#: 8-80103.00 Parent#: 8-80103.00 Length Plan Year: 2020 Parent Year: 2020 0.06

FUND	РΗ	2024	2025	2026	2027	2028	2029	2030	Phase Total
SPP	R	\$0	\$696,000	\$0	\$0	\$0	\$0	\$0	\$696,000
SPP	U	\$0	\$580,000	\$0	\$0	\$0	\$0	\$0	\$580,000
SPP	С	\$0	\$0	\$5,332,000	\$0	\$0	\$0	\$0	\$5,332,000
FY TOT	AL:	\$0	\$1,276,000	\$5,332,000	\$0	\$0	\$0	\$0	\$6,608,000

McLean US-431 From MP 9.800 To 9.900 On NHS Description: SPOT IMPROVEMENTS AT THE

NO

INTERSECTION OF US-431 AND KY-250. (08CCN)(12CCR)(18CCN) (2020CCR)

(2022CCR)

Type of Work: SPOT IMPROVEMENTS(O)

Item#: 2-8400.00 Parent#: Bridge ID: 2-8400.00 Length

Plan Year: 2008 Parent Year: 2008 0.10

FUND	РН	2024	2025	2026	2027	2028	2029	2030	Phase Total
SPP	С	\$0	\$1,300,000	\$0	\$0	\$0	\$0	\$0	\$1,300,000
FY TOT	AL:	\$0	\$1,300,000	\$0	\$0	\$0	\$0	\$0	\$1,300,000

McLean KY-56 From MP 6.100 To 6.220 On NHS Description: CORRECT LINE OF SIGHT WITH

NO

INTERSECTION OF KY 56 & KY 1233. (14CCN)

(18CCN) (2020CCR) (2022CCR)

Type of Work: RECONSTRUCTION(O)

Item#: 2-8852.00 Parent#: 2-8852.00 Bridge ID: Length

Plan Year: 2014 Parent Year: 2014 0.12

FUND	РН	2024	2025	2026	2027	2028	2029	2030	Phase Total
SPP	С	\$0	\$1,950,000	\$0	\$0	\$0	\$0	\$0	\$1,950,000
FY TOT	AL:	\$0	\$1,950,000	\$0	\$0	\$0	\$0	\$0	\$1,950,000

NO

Meade KY-79

From MP 4.411 To 8.237

On NHS Description:

RECONSTRUCT KY 79 FROM KY 144 TO KY 1051. (12CCN)(14CCR)(18CCN) (2020CCR)

(2022CCR)

Type of Work: RECONSTRUCTION

Item#: Plan Year: 4-8705.00 Parent#: 2012 Parent Year: 4-8705.00 Length 2012 3.83

Bridge ID:

FUND	РН	2024	2025	2026	2027	2028	2029	2030	Phase Total
SPP	U	\$0	\$4,680,000	\$0	\$0	\$0	\$0	\$0	\$4,680,000
SPP	С	\$0	\$0	\$0	\$17,360,000	\$0	\$0	\$0	\$17,360,000
FY TOT	AL:	\$0	\$4,680,000	\$0	\$17,360,000	\$0	\$0	\$0	\$22,040,000

Menifee Morgan

US-460 US-460

From MP 15.233 To 19.003 From MP 0.000 To 0.700

On NHS Description:

NO

IMPROVE SAFETY, CORRECT GEOMETRICS, AND ENHANCE REGIONAL CONNECTIVITY ON US 460 FROM THE INTERSECTION OF KY

1240 TO 0.7 MILES EAST OF THE MORGAN COUNTY LINE (2022CCN)

Type of Work:

RECONSTRUCTION(O)

Item#: Plan Year: 10-80200.00 Parent#: 2022 Parent Year: 10-80200.00 Length 2022 4.47

Bridge ID:

FUND	РН	2024	2025	2026	2027	2028	2029	2030	Phase Total
SPP	D	\$1,000,000	\$0	\$0	\$0	\$0	\$0	\$0	\$1,000,000
SPP	R	\$0	\$0	\$6,300,000	\$0	\$0	\$0	\$0	\$6,300,000
SPP	U	\$0	\$0	\$3,240,000	\$0	\$0	\$0	\$0	\$3,240,000
SPP	С	\$0	\$0	\$0	\$0	\$32,480,000	\$0	\$0	\$32,480,000
FY TOT	AL:	\$1,000,000	\$0	\$9,540,000	\$0	\$32,480,000	\$0	\$0	\$43,020,000

Menifee

US-460

From MP 3.300 To 4.800

On NHS Description:

NO

IMPROVE SAFETY, CORRECT GEOMETRICS, AND ENHANCE REGIONAL CONNECTIVITY ON US 460 FROM THE BRIDGE OVER DOG TROT FORK (MP 3.3) TO ROTHWELL (MP 4.8).

(2022CCN)

Type of Work: SAFETY(P)

Item#: Plan Year: 10-80201.00 Parent#: 2022 Parent Year: 10-80201.00 Length 1.50 2022

Bridge ID:

FUND	РΗ	2024	2025	2026	2027	2028	2029	2030	Phase Total
SPP	R	\$0	\$1,260,000	\$0	\$0	\$0	\$0	\$0	\$1,260,000
SPP	U	\$0	\$0	\$1,300,000	\$0	\$0	\$0	\$0	\$1,300,000
SPP	С	\$0	\$0	\$0	\$13,220,000	\$0	\$0	\$0	\$13,220,000
FY TOT	AL:	\$0	\$1,260,000	\$1,300,000	\$13,220,000	\$0	\$0	\$0	\$15,780,000

NO

Mercer

CS-1237

2024

From MP 0.000 To 0.341

On NHS Description:

IMPROVE SYSTEM MOBILITY ALONG MOBERLY ROAD FROM KY 390 TO KY 1989 IN

NORTHWEST HARRODSBURG. (12CCR)

(2020CCN)

Type of Work:

SPOT IMPROVEMENTS(O)

Item#: Plan Year:

SPP

SPP

FY TOTAL:

FUND PH SPP

R

U

С

7-417.00 Parent#: 2012 Parent Year:

\$280,000

\$280,000

\$0

\$0

7-417.00 Length 2012 0.34

Dhasa Tatal	2030	2029	2028	2027	2026	2025
Phase Total	2030	2029	2020	2021	2020	2025
\$280,000	\$0	\$0	\$0	\$0	\$0	\$0
\$260,000	\$0	\$0	\$0	\$0	\$0	\$260,000
\$1,870,000	\$0	\$0	\$0	\$0	\$1,870,000	\$0
\$2,410,000	\$0	\$0	\$0	\$0	\$1,870,000	\$260,000

NO

Metcalfe **US-68** From MP 17.650 To 18.210

On NHS Description:

HORIZONTAL AND VERTICAL ALIGNMENT

SPOT IMPROVEMENT ON US 68 IN METCALFE COUNTY, NORTH OF

EDMONTON, AT THE KY 70 INTERSECTION.

(2020BOP) (2022CCR)

Type of Work:

SPOT IMPROVEMENTS(O)

3-8706.10 Parent#: 3-8706.00 Length Bridge ID: Item#:

Plan Year: 2022 Parent Year: 2022 0.56

2024 2025 2026 2027 2028 2029 2030 FUND PH **Phase Total** SPP С \$0 \$0 \$0 \$0 \$0 \$2,270,000 \$2,270,000 \$0 FY TOTAL: \$0 \$2,270,000 \$0 \$0 \$0 \$0 \$0 \$2,270,000

NO

KY-163 Metcalfe From MP 9.777 To 11.220 On NHS Description:

RECONSTRUCT KY 163 AS A NEW ROUTE ON WEST SIDE OF EDMONTON FROM KY 163

AT GARY BELL RD (MP 10.0) S OF

EDMONTON CROSSING US 68 (STOCKTON ST) 2000 FT WEST OF THE COURTHOUSE SQ, TO US 68 (GREENSBURG ST) AT I-CHNG WITH NUNN PKWY (MP 9.8).(14CCN)(16CCR)

(18CCN) (2020CCR)

Type of Work: RECONSTRUCTION(O)

Bridge ID:

Item#: 3-8859.00 Parent#: 3-8859.00 Length Plan Year: 2014 Parent Year: 2014 1.44

2024 2025 2026 2027 2028 2029 2030 **Phase Total** FUND PH SPP \$0 R \$0 \$0 \$3,480,000 \$0 \$0 \$0 \$3,480,000 SPP U \$0 \$0 \$2,470,000 \$0 \$0 \$0 \$0 \$2,470,000

\$13,980,000 SPP С \$0 \$0 \$0 \$0 \$0 \$13,980,000 \$0 **FY TOTAL:** \$0 \$0 \$5,950,000 \$0 \$13,980,000 \$0 \$0 \$19,930,000

KY-163 From MP 2.907 To 9.777 On NHS Description: IMPROVE HIGHWAY SAFETY AND SYSTEMS Metcalfe

NO

MOBILITY IN THE KY 163 CORRIDOR BETWEEN KY 90 (MP 2.907) AND THE PROPOSED WEST EDMONTON BYPASS (MP

9.777). (16CCN)(18CCN)

Type of Work: CONGESTION MITIGTN(O)

3-8955.00 Parent#: 3-8955.00 Item#: Length Bridge ID:

2016 Parent Year: 2016 6.87

FUND PH 2024 2026 2027 2029 2030 2025 2028 **Phase Total** STP2 D \$2,930,000 \$0 \$0 \$0 \$0 \$0 \$0 \$2,930,000 FY TOTAL: \$2,930,000 \$0 \$0 \$0 \$0 \$0 \$0 \$2,930,000

From MP 1.737 To 1.837 On NHS Description: OPERATION OF TURKEY NECK BEND FERRY Monroe **KY-214**

FOR FY 2025-2030.(12CCR) (2020CCR) NO

Type of Work: FERRY OPERATION(P)

Item# 3-128.11 Parent#: 3-128.11 Length Bridge ID:

Plan Year: 2014 Parent Year: 2014 0.10

Plan Year:

2024 2030 FUND PH 2025 2026 2027 2028 2029 **Phase Total** SPP C \$0 \$1,250,000 \$1,250,000 \$1,250,000 \$1,250,000 \$1,250,000 \$1,250,000 \$7,500,000 **FY TOTAL:** \$0 \$1,250,000 \$1,250,000 \$1,250,000 \$1,250,000 \$1,250,000 \$1,250,000 \$7,500,000

NO

KY-63 Monroe

From MP 10.500 To 10.600

On NHS Description:

RECONSTRUCT INTERSECTION OF KY 63

AND POPLAR LOG CHURCH ROAD

(2020CCN) (2022CCR)

Type of Work: RECONSTRUCTION(O)

Item#: Plan Year:

2016 Parent Year:

3-8954.00 2016 Bridge ID:

3-8954.00 Parent#: Length 0.10

FUND	РΗ	2024	2025	2026	2027	2028	2029	2030	Phase Total
STP2	R	\$440,000	\$0	\$0	\$0	\$0	\$0	\$0	\$440,000
STP2	U	\$510,000	\$0	\$0	\$0	\$0	\$0	\$0	\$510,000
STP2	С	\$0	\$960,000	\$0	\$0	\$0	\$0	\$0	\$960,000
FY TOT	ΔΙ.	\$950 000	\$960,000	\$0	\$0	\$0	\$0	\$0	\$1 910 000

Montgomery KY-1991

From MP 0.000 To 1.768

On NHS Description:

WIDEN KY-1991 FROM MAYSVILLE ROAD TO

NO

MIDLAND TRAIL INDUSTRIAL PARK, MONTGOMERY COUNTY. (SEE 7-8501.00 FOR "SPB" FUNDS) (2005HPP-KY129)

(2022CCR)

Type of Work: MAJOR WIDENING(O)

Bridge ID:

Item#: Plan Year: 7-240.00 Parent#:

2006 Parent Year:

7-240.00 Length 2006

1.77

FUND	РΗ	2024	2025	2026	2027	2028	2029	2030	Phase Total
SPP	С	\$0	\$3,876,000	\$0	\$0	\$0	\$0	\$0	\$3,876,000
FY TOT	AL:	\$0	\$3,876,000	\$0	\$0	\$0	\$0	\$0	\$3,876,000

NO

Montgomery KY-1991 From MP 1.768 To 2.800

On NHS Description:

UPGRADE HINKSTON PIKE IN MT. STERLING FROM NEW MIDLAND TRAIL TO THE NEW

INDUSTRIAL PARK ENTRANCE (INCLUDES EXTENSION OF INDUSTRIAL ACCESS ROAD

TO HINKSTON PIKE). (12CCR)(18CCN)

(2022CCR)

Type of Work: MINOR WIDENING(O)

Item#: Plan Year: 7-411.00 Parent#: 2012 Parent Year: 7-411.00 Length 2012 1.03

Bridge ID:

FUND	РН	2024	2025	2026	2027	2028	2029	2030	Phase Total
SPP	R	\$530,000	\$0	\$0	\$0	\$0	\$0	\$0	\$530,000
SPP	U	\$0	\$865,000	\$0	\$0	\$0	\$0	\$0	\$865,000
SPP	С	\$0	\$0	\$8,050,000	\$0	\$0	\$0	\$0	\$8,050,000
FY TOT	AL:	\$530,000	\$865,000	\$8,050,000	\$0	\$0	\$0	\$0	\$9,445,000

Montgomery

US-60

From MP 2.007 To 4.311

On NHS Description:

NO

WIDEN EXISTING PAVEMENT & IMPROVE VERTICAL & HORIZONTAL CURVES FROM EXISTING MT STERLING BYPASS (KY 686) TO 500' W OF BENTBROOK SUBDIVISION. ADD FULL WIDTH SHOULDERS & A CENTER TURNING LANE IN CONGESTION AREAS FROM MP 2.2 TO 4.311.(14CCN)(16CCR)

(18CCN) (2020CCR)

Type of Work: MAJOR WIDENING

Item#: Plan Year:

FUND PH

U

С

SPP

SPP

FY TOTAL:

7-8810.00 Parent#: 2014 Parent Year:

\$0

\$0

2024

7-8810.00 2014

2025

\$1,200,000

\$1,200,000

\$0

2.30

Length

Phase Total	2030	2029	2028	2027	2026
\$1,200,000	\$0	\$0	\$0	\$0	\$0
\$10,200,000	\$0	\$0	\$0	\$10,200,000	\$0
\$11,400,000	\$0	\$0	\$0	\$10,200,000	\$0

Morgan

On NHS Description:

WEST LIBERTY BYPASS - CONSTRUCT NEW

ROUTE FROM US 460 @ KY 2498 TO US 460

@ KY 172. (00CCN)

NEW ROUTE(O) Type of Work:

Item#: Plan Year: 10-8004.00 Parent#: 2000 Parent Year: 10-8004.00 Length 2000 0.00

Bridge ID:

FUND	РН	2024	2025	2026	2027	2028	2029	2030	Phase Total
SPP	D	\$0	\$1,600,000	\$0	\$0	\$0	\$0	\$0	\$1,600,000
SPP	R	\$0	\$0	\$0	\$3,500,000	\$0	\$0	\$0	\$3,500,000
SPP	U	\$0	\$0	\$0	\$0	\$1,100,000	\$0	\$0	\$1,100,000
SPP	С	\$0	\$0	\$0	\$0	\$0	\$0	\$18,900,000	\$18,900,000
FY TOT	AL:	\$0	\$1,600,000	\$0	\$3,500,000	\$1,100,000	\$0	\$18,900,000	\$25,100,000

KY-2498 Morgan

From MP 7.086 To 7.719

On NHS Description:

IMPROVE KY-2498 FROM US-460 TO THE

ARH HOSPITAL. (14CCN)(16CCN) (2022CCR)

NO Type of Work:

RECONSTRUCTION

Item#: Plan Year: 10-8804.00 Parent#:

10-8804.00 Length 2014 Parent Year: 2014 0.63

Bridge ID:

FUND	РН	2024	2025	2026	2027	2028	2029	2030	Phase Total
SPP	С	\$0	\$8,270,000	\$0	\$0	\$0	\$0	\$0	\$8,270,000
FY TOT	AL:	\$0	\$8,270,000	\$0	\$0	\$0	\$0	\$0	\$8.270.000

NO

US-460 Morgan

From MP 0.000 To 0.800

On NHS Description:

IMPROVE SAFETY AND SUBSTANDARD GEOMETRICS ON US 460 FROM THE

MENIFEE COUNTY LINE TO APPROXIMATELY

MILEPOINT 0.8. (2022CCN)

Type of Work: SAFETY(P)

Item#: Plan Year: 10-80202.00 Parent#:

2022 Parent Year:

10-80202.00 Length 2022

0.80

Bridge ID:

FUND	РΗ	2024	2025	2026	2027	2028	2029	2030	Phase Total	
SPP	D	\$500,000	\$0	\$0	\$0	\$0	\$0	\$0	\$500,000	
SPP	R	\$0	\$475,000	\$0	\$0	\$0	\$0	\$0	\$475,000	
SPP	U	\$0	\$167,000	\$0	\$0	\$0	\$0	\$0	\$167,000	
SPP	С	\$0	\$0	\$5,858,000	\$0	\$0	\$0	\$0	\$5,858,000	
FY TOT	AL:	\$500,000	\$642,000	\$5,858,000	\$0	\$0	\$0	\$0	\$7,000,000	

NO

Muhlenberg

KY-181

From MP 12.767 To 15.234

On NHS Description:

WIDEN KY-181 BY FOUR FEET ON EACH SIDE FROM INTERSECTION 601 TO

WENDELL FORD CENTER. (14CCN)(18CCN)

(2022CCR)

Type of Work: MINOR WIDENING

Item#:

2-8802.00 Parent#:

2-8802.00 Length Bridge ID:

Plan Year: 2014 Parent Year: 2014 2.47

FUND	РН	2024	2025	2026	2027	2028	2029	2030	Phase Total
SPP	С	\$0	\$4,890,000	\$0	\$0	\$0	\$0	\$0	\$4,890,000
FY TOT	AL:	\$0	\$4,890,000	\$0	\$0	\$0	\$0	\$0	\$4,890,000

Muhlenberg KY-2533

From MP 0.000 To 2.023

On NHS Description:

NO

STRAIGHTEN DEAN ROAD INTERSECTION OF 189 BYPASS TO KY 181 NORTH NEAR THE INTERSECTION WITH THE WKY PARKWAY, WENDELL FORD NATIONAL GUARD CENTER, AND JOB CORP. (14CCN)

(18CCN) (2020CCR) (2022CCR)

Type of Work: RECONSTRUCTION(O)

Bridge ID:

2-8803.00 Parent#: 2-8803.00 Length Plan Year: 2014 Parent Year: 2014 2.02

FUND	РН	2024	2025	2026	2027	2028	2029	2030	Phase Total
SPP	R	\$0	\$1,500,000	\$0	\$0	\$0	\$0	\$0	\$1,500,000
SPP	U	\$0	\$1,000,000	\$0	\$0	\$0	\$0	\$0	\$1,000,000
SPP	С	\$0	\$0	\$7,020,000	\$0	\$0	\$0	\$0	\$7,020,000
FY TOT	AL:	\$0	\$2.500.000	\$7.020.000	\$0	\$0	\$0	\$0	\$9.520.000

Muhlenberg **KY-246**

From MP 0.000 To 0.040

On NHS Description:

ADDRESS SAFETY AND MOBILITY ISSUES AT

NO

KY 246 INTERSECTION WITH KY 176

(2020CCN) (2022CCR)

Type of Work: SAFETY(P)

Item#: Plan Year:

Item#:

2-80100.00 Parent#:

2020 Parent Year:

2-80100.00 Length 2020 0.04

Bridge ID:

FUND	РН	2024	2025	2026	2027	2028	2029	2030	Phase Total
SPP	С	\$0	\$1,500,000	\$0	\$0	\$0	\$0	\$0	\$1,500,000
FY TOT	AL:	\$0	\$1,500,000	\$0	\$0	\$0	\$0	\$0	\$1,500,000

NO

YES

Muhlenberg Muhlenberg

KY-81 **KY-181** From MP 7.025 To 7.381

From MP 25.200 To 25.296

On NHS Description:

ADDRESS SAFETY AND MOBILITY ISSUES AT THE INTERSECTION OF KY 81 AND KY 181

(2020CCN)

Type of Work: SAFETY(P)

Item#:

С

2-80101.00 Parent#:

2-80101.00

Length

\$0

\$0

Bridge ID:

2025

Plan Year: FUND PH

SPP

2020 Parent Year:

2020 0.45

2026

2027 2028 2029 2030 **Phase Total** \$0 \$0 \$0 \$0 \$400,000 \$0 \$0 \$0 \$0 \$400,000

Muhlenberg

FY TOTAL:

wk-9001

2024

\$400,000

\$400,000

From MP 57.400 To 58.500

\$0

\$0

On NHS Description:

WESTERN KENTUCKY PKY - RECONSTRUCT INTERCHANGE AT US 431 AT CENTRAL CITY

(2022CCN)

Type of Work: RECONSTRUCTION(O)

Item#:

2-80201.00 Parent#:

2-80201.00

Length

Plan Ye	Year: 2022 Parent Year:		Plan Year: 2		2022 Parent Year:						
FUND	РΗ	2024	2025	2026	2027	2028	2029	2030	Phase Total		
SPP	D	\$0	\$1,730,000	\$0	\$0	\$0	\$0	\$0	\$1,730,000		
SPP	R	\$0	\$0	\$0	\$1,380,000	\$0	\$0	\$0	\$1,380,000		
SPP	U	\$0	\$0	\$0	\$2,090,000	\$0	\$0	\$0	\$2,090,000		
SPP	С	\$0	\$0	\$0	\$0	\$0	\$15,600,000	\$0	\$15,600,000		
FY TOT	AL:	\$0	\$1,730,000	\$0	\$3,470,000	\$0	\$15,600,000	\$0	\$20,800,000		

NO

From MP 1.952 To 7.653

On NHS Description:

Bridge ID:

IMPROVE SAFETY, MOBILITY, AND GEOMETRICS ON US-150 FROM THE BLUEGRASS PARKWAY TO THE NELSON/ WASHINGTON COUNTY LINE. (2016BOP) (18CCR)(D-AUTH UNDER 4-396) (2022CCR)

Type of Work: **MAJOR WIDENING**

Length Item#: 4-396.10 Parent#: 4-396.00

Plan Year: 2018 Parent Year: 2018 5.70

US-150

Nelson

FUND	РΗ	2024	2025	2026	2027	2028	2029	2030	Phase Total
STPF	D	\$1,500,000	\$0	\$0	\$0	\$0	\$0	\$0	\$1,500,000
STPF	U	\$0	\$0	\$2,000,000	\$0	\$0	\$0	\$0	\$2,000,000
SPP	С	\$0	\$0	\$0	\$0	\$42,000,000	\$0	\$0	\$42,000,000
STPF	С	\$0	\$0	\$0	\$0	\$0	\$14,000,000	\$0	\$14,000,000
FY TOT	AL:	\$1,500,000	\$0	\$2,000,000	\$0	\$42,000,000	\$14,000,000	\$0	\$59,500,000

Nelson US-150 From MP 0.440 To 1.697 On NHS Description: WIDEN US-150 FROM KY-49 TO NEAR KY-245/

WAL-MART WIDENING. (06CCN) (2022CCN) NO

Type of Work: MINOR WIDENING(O) Bridge ID:

Item#: 4-8308.10 Parent#: 4-8308.00 Length

Plan Year: 2008 Parent Year: 2008 1.26

FUND	РН	2024	2025	2026	2027	2028	2029	2030	Phase Total
STP1	R	\$3,500,000	\$0	\$0	\$0	\$0	\$0	\$0	\$3,500,000
SPP	U	\$0	\$2,080,000	\$0	\$0	\$0	\$0	\$0	\$2,080,000
SPP	С	\$0	\$0	\$0	\$22,400,000	\$0	\$0	\$0	\$22,400,000
FY TOT	AL:	\$3,500,000	\$2,080,000	\$0	\$22,400,000	\$0	\$0	\$0	\$27,980,000

Nelson US-31-E From MP 13.972 To 15.400 On NHS Description: NEW ROUTE BETWEEN US 62 AND KY 245

WEST OF BARDSTOWN (2020CCN) NO (2022CCR)

NEW ROUTE Type of Work:

Item#: 4-8809.00 Parent#: 4-8809.00 Length Bridge ID: Plan Year: 2014 Parent Year: 2014 1.43

FUND PH 2024 2025 2026 2027 2028 2029 2030 **Phase Total** STPF \$0 \$0 \$10,000,000 \$8,000,000 \$0 \$0 \$0 \$18,000,000 \$18,000,000 **FY TOTAL:** \$0 \$0 \$10,000,000 \$8,000,000 \$0 \$0 \$0

Nelson KY-52 From MP 12.010 To 12.050 On NHS Description: ADDRESS SAFETY AND GEOMETRIC DEFICIENCIES ON KY 52 (MP 12.009) AND NO

IMPROVE INTERSECTION AT DEE HEAD ROAD. (2022CCN)

Type of Work: AIR QUALITY(P)

4-80253.00 Parent#: 4-80253.00 Bridge ID: Item#: Length Plan Year: 2022 Parent Year: 2022 0.04

FUND	РН	2024	2025	2026	2027	2028	2029	2030	Phase Total
STPF	D	\$150,000	\$0	\$0	\$0	\$0	\$0	\$0	\$150,000
STPF	R	\$0	\$50,000	\$0	\$0	\$0	\$0	\$0	\$50,000
STPF	U	\$0	\$150,000	\$0	\$0	\$0	\$0	\$0	\$150,000
STPF	С	\$0	\$0	\$650,000	\$0	\$0	\$0	\$0	\$650,000
FY TOT	AL:	\$150,000	\$200,000	\$650,000	\$0	\$0	\$0	\$0	\$1,000,000

NO

Nelson Nelson

US-31-E

From MP 12.000 To 21.000

On NHS Description:

IMPROVE CONNECTIVITY WEST OF BARDSTOWN BY CONSTRUCTION NEW

ROUTE FROM THE BLUEGRASS PARKWAY BEGINNING WEST OF EXIT 21 TO KY245

(2022CCN).

Type of Work: AIR QUALITY(P)

Item#: 4-80254.00 Parent#: Plan Year: 2022 Parent Year:

4-80254.00 Length 2022 9.00

Bridge ID:

FUND	РН	2024	2025	2026	2027	2028	2029	2030	Phase Total
SPP	D	\$6,000,000	\$0	\$0	\$0	\$0	\$0	\$0	\$6,000,000
SPP	R	\$0	\$0	\$9,500,000	\$0	\$0	\$0	\$0	\$9,500,000
SPP	U	\$0	\$0	\$0	\$6,000,000	\$0	\$0	\$0	\$6,000,000
SPP	С	\$0	\$0	\$0	\$0	\$0	\$60,000,000	\$0	\$60,000,000
FY TOT	AL:	\$6,000,000	\$0	\$9,500,000	\$6,000,000	\$0	\$60,000,000	\$0	\$81,500,000

NO

Nelson Nelson

US-31-E

From MP 12.000 To 21.000

On NHS Description:

IMPROVE MOBILITY AND CONNECTIVITY

WEST OF BARDSTOWN FROM KY 245 TO US 31E NEAR COX'S CREEK. (2022CCN)

Type of Work: AIR QUALITY(P)

Item#: Plan Year: 4-80255.00 Parent#:

2022 Parent Year:

4-80255.00

Length 2022 9.00

Bridge ID:

FUND	РН	2024	2025	2026	2027	2028	2029	2030	Phase Total
SPP	D	\$0	\$0	\$1,120,000	\$0	\$0	\$0	\$0	\$1,120,000
SPP	R	\$0	\$0	\$0	\$6,000,000	\$0	\$0	\$0	\$6,000,000
SPP	U	\$0	\$0	\$0	\$0	\$3,600,000	\$0	\$0	\$3,600,000
SPP	С	\$0	\$0	\$0	\$0	\$0	\$0	\$23,040,000	\$23,040,000
FY TOT	AL:	\$0	\$0	\$1.120.000	\$6.000.000	\$3.600.000	\$0	\$23.040.000	\$33.760.000

NO

Nicholas

KY-36

From MP 3.100 To 3.283

On NHS Description:

IMPROVE THE KY-36/KY-32 INTERSECTION NEAR THE NICHOLAS COUNTY SCHOOL

PROPERTY (12CCR)(16CCR)(2020CCR)

(2022CCR) SAFETY(P)

Type of Work: 9-205.00 Parent#: 9-205.00 Length

Bridge ID:

Item#: Plan Year:

SPP

SPP

FY TOTAL:

FUND PH SPP

R

U

С

2012 Parent Year:

\$5,500,000

2012 0.18

2024	2025	2026	2027	2028	2029	2030	Phase Total
\$0	\$1,500,000	\$0	\$0	\$0	\$0	\$0	\$1,500,000
\$0	\$1,000,000	\$0	\$0	\$0	\$0	\$0	\$1,000,000
\$0	\$0	\$5,500,000	\$0	\$0	\$0	\$0	\$5,500,000

Nicholas

KY-36

From MP 8.835 To 9.065

\$2,500,000

On NHS Description:

\$0

RECONSTRUCT KY 36/KY 928

\$0

\$0

\$8,000,000

INTERSECTION. (14CCN)(16CCR)(18CCN)

\$0

9-8811.00 Parent#:

\$0

9-8811.00 Length Bridge ID:

Type of Work:

RECONSTRUCTION(O)

Item#: Plan Year:

2014 Parent Year:

2014 0.23

bridge	Ш

FUND	РН	2024	2025	2026	2027	2028	2029	2030	Phase Total
SPP	R	\$0	\$320,000	\$0	\$0	\$0	\$0	\$0	\$320,000
SPP	С	\$0	\$0	\$1,080,000	\$0	\$0	\$0	\$0	\$1,080,000
FY TOT	AL:	\$0	\$320,000	\$1,080,000	\$0	\$0	\$0	\$0	\$1,400,000

NO

NO

Ohio KY-136

From MP 0.000 To 9.600

On NHS Description:

REPLACE, IMPROVE ALIGNMENTS AND APPROACHES, AND ADDRESS SAFETY

ISSUES WITH BRIDGES ON KY-136 IN OHIO COUNTY FROM THE MCLEAN COUNTY LINE

TO US-231. (2022CCR)

Type of Work:

RECONSTRUCTION

Item#: 2-8812.20 Parent#: 2-8812.10 Bridge ID: Length

Plan Year: 2022 Parent Year: 2022 9.60

FUND	РН	2024	2025	2026	2027	2028	2029	2030	Phase Total
SPP	С	\$0	\$10,730,000	\$0	\$0	\$0	\$0	\$0	\$10,730,000
FY TOT	AL:	\$0	\$10,730,000	\$0	\$0	\$0	\$0	\$0	\$10,730,000

KY-54 Ohio

From MP 7.047 To 7.995

On NHS Description:

IMPROVE SAFETY ON KY 54 BY UPGRADING

NO

MP 7.0 TO MP 8.0 TO THREE LANES INCLUDING CURB AND GUTTER AND ADDRESSING TWO SHARP TURNS. (16CCN)

(18CCN) (2020CCR) (2022CCR)

MINOR WIDENING(O) Type of Work:

Plan Year:

2-8951.00 Parent#:

2-8951.00 Length

Bridge ID:

Item#: 0.95 2016 Parent Year: 2016

FUND	РН	2024	2025	2026	2027	2028	2029	2030	Phase Total
SPP	R	\$0	\$1,750,000	\$0	\$0	\$0	\$0	\$0	\$1,750,000
SPP	U	\$0	\$2,440,000	\$0	\$0	\$0	\$0	\$0	\$2,440,000
SPP	С	\$0	\$0	\$7,300,000	\$0	\$0	\$0	\$0	\$7,300,000
FY TOT	AL:	\$0	\$4,190,000	\$7,300,000	\$0	\$0	\$0	\$0	\$11,490,000

NO

KY-146 Oldham Oldham KY-393

From MP 7.419 To 7.640 From MP 5.130 To 5.868 On NHS Description:

KY-393 RECONSTRUCT FROM 140FEET SOUTH OF RAILROAD CROSSING (CSX)

EXTENDING NORTHWEST TOWARDS KY 146 ENDING AT STATION 12+00 (DESIGN UNDER 5-230.00). (CONSTRUCTION SEQ.#2)

(2020CCN) (2022CCR)

Type of Work: MAJOR WIDENING

Item#: Plan Year:

5-234.00 Parent#: 2000 Parent Year: 5-230.00 Length 2000 0.96

Bridge ID:

FUND	РΗ	2024	2025	2026	2027	2028	2029	2030	Phase Total
STPF	С	\$0	\$0	\$9,000,000	\$12,320,000	\$0	\$0	\$0	\$21,320,000
FY TOTA	AL:	\$0	\$0	\$9,000,000	\$12,320,000	\$0	\$0	\$0	\$21,320,000

YES

Oldham I -71 From MP 14.100 To 18.000

On NHS Description:

WIDEN I-71 FROM FOUR TO SIX LANES

FROM KY-329 (MP 14.1) TO KY-393 (MP 18.0).

(2022CCR)

Type of Work: **MAJOR WIDENING**

Item#: Plan Year: 5-483.10 Parent#: 2016 Parent Year: 5-483.10 Length 2016

3.90

FUND	РН	2024	2025	2026	2027	2028	2029	2030	Phase Total
NH	R	\$2,000,000	\$0	\$0	\$0	\$0	\$0	\$0	\$2,000,000
NH	U	\$1,880,000	\$0	\$0	\$0	\$0	\$0	\$0	\$1,880,000
NH	С	\$0	\$0	\$15,000,000	\$25,000,000	\$25,000,000	\$7,800,000	\$0	\$72,800,000
FY TOT	AL:	\$3,880,000	\$0	\$15,000,000	\$25,000,000	\$25,000,000	\$7,800,000	\$0	\$76,680,000

YES

Oldham From MP 18.000 To 22.400 I -71

On NHS Description:

WIDEN I-71 FROM FOUR TO SIX LANES FROM KY-393 (MP 18.0) TO KY-53 (MP 22.4).

(16CCN)

MAJOR WIDENING(O) Type of Work:

Item#: Plan Year: 5-483.20 Parent#: 2016 Parent Year: 5-483.20 Length 2016 4.40

Bridge ID:

FUND	РН	2024	2025	2026	2027	2028	2029	2030	Phase Total
NH	D	\$5,500,000	\$0	\$0	\$0	\$0	\$0	\$0	\$5,500,000
NH	R	\$0	\$2,300,000	\$0	\$0	\$0	\$0	\$0	\$2,300,000
NH	U	\$0	\$1,000,000	\$0	\$0	\$0	\$0	\$0	\$1,000,000
NH	С	\$0	\$0	\$0	\$20,000,000	\$20,000,000	\$0	\$0	\$40,000,000
FY TOT	AL:	\$5,500,000	\$3,300,000	\$0	\$20,000,000	\$20,000,000	\$0	\$0	\$48,800,000

NO

KY-53 Oldham

From MP 3.068 To 5.685

On NHS Description:

IMPROVE KY-53 FROM ZHALE SMITH ROAD

TO KY-22 (TOTAL 3.2 MILES). (14CCN)

(18CCN) (2022CCR)

DESIGN ENGINEERING(O) Type of Work:

Bridge ID:

Item#: Plan Year: 5-8852.00 Parent#:

2014 Parent Year:

5-8852.00 Length

2014 2.62

FUND	РН	2024	2025	2026	2027	2028	2029	2030	Phase Total
SPP	R	\$0	\$1,700,000	\$0	\$0	\$0	\$0	\$0	\$1,700,000
SPP	U	\$0	\$0	\$700,000	\$0	\$0	\$0	\$0	\$700,000
SPP	С	\$0	\$0	\$0	\$35,000,000	\$0	\$0	\$0	\$35,000,000
FY TOT	AL:	\$0	\$1,700,000	\$700.000	\$35,000,000	\$0	\$0	\$0	\$37,400,000

YES

Oldham I -71 From MP 14.000 To 14.800

On NHS Description:

IMPROVE THE INTERCHANGE OF I 71 AND

KY 329. (18CCN) (2020CCR) (DESIGNED

UNDER 5-483.10) (2022CCR)

Type of Work: SAFETY

Item#: Plan Year: 5-80005.00 Parent#: 2018 Parent Year: 5-80005.00 Length 2018 0.80

Bridge ID:

FUND	РН	2024	2025	2026	2027	2028	2029	2030	Phase Total
NH	D	\$370,000	\$0	\$0	\$0	\$0	\$0	\$0	\$370,000
NH	R	\$0	\$960,000	\$0	\$0	\$0	\$0	\$0	\$960,000
NH	U	\$0	\$900,000	\$0	\$0	\$0	\$0	\$0	\$900,000
NH	С	\$0	\$0	\$0	\$8,200,000	\$0	\$0	\$0	\$8,200,000
FY TOT	AL:	\$370,000	\$1,860,000	\$0	\$8,200,000	\$0	\$0	\$0	\$10,430,000

Oldham KY-53 From MP 5.690 To 6.270

On NHS Description:

IMPROVE SAFETY AND REDUCE

NO

CONGESTION ON KY 53 FROM I-71 TO ZHALE SMITH ROAD. INCLUDES CONSIDERATION OF A FIVE LANE WIDENING AND BIKE/PED

ACCOMMODATIONS. (2022CCN)

Type of Work:

CONGESTION MITIGTN(O)

5-80209.00 Parent#: Item#:

Plan Year:

2022 Parent Year:

5-80209.00

Length 2022 0.58

Bridge ID:

2029 FUND PH 2024 2025 2026 2027 2028 2030 **Phase Total STPF** D \$1,600,000 \$0 \$0 \$0 \$0 \$0 \$0 \$1,600,000 \$0 \$0 \$0 \$0 \$820,000 STPF R \$0 \$820,000 \$0 STPF U \$0 \$0 \$0 \$0 \$350,000 \$0 \$0 \$350,000 С \$0 STPF \$0 \$0 \$0 \$0 \$0 \$17,400,000 \$17,400,000 **FY TOTAL:** \$1,600,000 \$0 \$0 \$820,000 \$350,000 \$0 \$17,400,000 \$20,170,000

Oldham **KY-146** From MP 2.640 To 7.670 On NHS Description: IMPROVE SAFETY AND REDUCE

> CONGESTION ON KY 146 (LAGRANGE ROAD) NO

FROM KY 329B (KY 329 BYPASS) TO KY 393. INCLUDES CONSIDERATION OF A FOUR

LANE WIDENING AND BIKE/PED ACCOMMODATIONS. (2022CCN)

Type of Work: PLANNING-OKI(O)

5-80210.00 Parent#: 5-80210.00 Length Bridge ID:

2022 Parent Year: 2022 5.03 Plan Year:

Item#:

Plan Year:

FUND	РΗ	2024	2025	2026	2027	2028	2029	2030	Phase Total
SPP	Р	\$240,000	\$0	\$0	\$0	\$0	\$0	\$0	\$240,000
FY TOT	AL:	\$240,000	\$0	\$0	\$0	\$0	\$0	\$0	\$240,000

Oldham **KY-524** From MP 0.000 To 1.000 On NHS Description: LANDSLIDE REPAIR ON WESTPORT ROAD (KY-524) FROM JCT. US-42 WEST, NORTH 1.0

NO MILE. (2002BOPC)(NOT REQUIRED)

(2022CCN)

LANDSLIDE REPAIR(P) Type of Work:

Bridge ID:

Item#: 5-80211.00 Parent#: 5-80211.00 Length 1.00 Plan Year: 2022 Parent Year: 2022

FUND PH 2024 2025 2026 2027 2028 2029 2030 **Phase Total** SPP \$600,000 \$0 \$0 \$0 \$0 \$600,000 D \$0 \$0 SPP R \$0 \$500.000 \$0 \$0 \$0 \$0 \$0 \$500,000 SPP U \$0 \$0 \$500.000 \$0 \$0 \$0 \$0 \$500,000 SPP С \$0 \$0 \$0 \$4,000,000 \$0 \$0 \$0 \$4,000,000 FY TOTAL: \$600,000 \$500,000 \$4,000,000 \$0 \$5,600,000 \$500,000 \$0 \$0

KY-11 From MP 3.800 To 4.200 On NHS Description: RECONSTRUCT THE INTERSECTION OF KY Owsley

> 11 AND KY 846 (2020CCN) NO

Type of Work: RECONSTRUCTION(O)

10-80105.00 Parent#: Item#: 10-80105.00 Length Bridge ID:

Plan Year: 2020 Parent Year: 2020 0.40

2022 Parent Year:

FUND PH 2024 2025 2026 2027 2028 2029 2030 **Phase Total** \$220,000 \$0 \$0 SPP \$0 \$0 \$0 \$0 \$220,000 R \$240,000 SPP U \$0 \$0 \$0 \$0 \$0 \$0 \$240,000 SPP С \$0 \$0 \$1,880,000 \$0 \$0 \$0 \$0 \$1,880,000 \$220,000 \$240,000 \$0 \$0 \$0 \$2,340,000 FY TOTAL: \$1,880,000 \$0

On NHS Description: RELOCATE KY 22 FROM THE INTERSECTION Pendleton

OF FRYER ROAD AND KY 330 TO US 27 **Pendleton KY-22** From MP 4.300 To 10.360 NO

(ALIGNMENT H FROM 1988 STUDY)

(2022CCN)

Type of Work: RELOCATION(O)

Item#: **Bridge ID:** 2022

6.06

6-8508.10 Parent#: 6-8508.00 Length

FUND	РН	2024	2025	2026	2027	2028	2029	2030	Phase Total
SPP	D	\$0	\$2,745,600	\$0	\$0	\$0	\$0	\$0	\$2,745,600
SPP	R	\$0	\$0	\$0	\$8,806,500	\$0	\$0	\$0	\$8,806,500
SPP	U	\$0	\$0	\$0	\$1,662,400	\$0	\$0	\$0	\$1,662,400
SPP	С	\$0	\$0	\$0	\$0	\$0	\$51,398,400	\$0	\$51,398,400
FY TOT	AL:	\$0	\$2,745,600	\$0	\$10,468,900	\$0	\$51,398,400	\$0	\$64,612,900

NO

From MP 11.600 To 12.000

On NHS Description:

IMPROVE SAFETY AND MOBILITY ON US 27 AT THE KY INTERSECTION (MILEPOINT 11.6

TO MILEPOINT 12) (2022CCN)

Type of Work: SAFETY(P)

Item#: Plan Year:

Pendleton

6-80253.00 Parent#: 2022 Parent Year:

US-27

6-80253.00 2022

Length 0.40

\$0

Bridge ID:

FUND	РН	2024	2025	2026	2027	2028	2029	2030	Phase Total
SPP	D	\$0	\$380,000	\$0	\$0	\$0	\$0	\$0	\$380,000
SPP	R	\$0	\$0	\$0	\$360,000	\$0	\$0	\$0	\$360,000
SPP	U	\$0	\$0	\$0	\$210,000	\$0	\$0	\$0	\$210,000
SPP	С	\$0	\$0	\$0	\$0	\$0	\$3,720,000	\$0	\$3,720,000

\$570,000

NO

KY-177 Pendleton

From MP 5.800 To 9.200

\$380,000

On NHS Description:

RECONSTRUCTION FROM KY 3185 IN

\$0

\$4,670,000

\$3,720,000

BUTLER TO KY 467 (2022CCN)

Type of Work: RECONSTRUCTION(O)

\$0

Item#: Plan Year:

FY TOTAL:

6-80258.00 Parent#:

2022 Parent Year:

\$0

6-80258.00 Length 2022 3.40

Bridge ID:

FUND	PH	2024	2025	2026	2027	2028	2029	2030	Phase Total
SPP	D	\$0	\$1,996,800	\$0	\$0	\$0	\$0	\$0	\$1,996,800
FY TOT	AL:	\$0	\$1,996,800	\$0	\$0	\$0	\$0	\$0	\$1,996,800

KY-7 Perry

From MP 9.800 To 10.000

On NHS Description:

ADDRESS ROADWAY SLIDE ON KY 7 FROM

MP 9.8 TO MP 10.0.

Type of Work: LANDSLIDE REPAIR(P)

Bridge ID:

Item#: 10-178.00 Parent#: 10-178.00 2022 Parent Year: 2022 0.20

Plan Year:

Length

NO

FUND	РН	2024	2025	2026	2027	2028	2029	2030	Phase Total
PROT	R	\$150,000	\$0	\$0	\$0	\$0	\$0	\$0	\$150,000
PROT	U	\$2,300,000	\$0	\$0	\$0	\$0	\$0	\$0	\$2,300,000
PROT	С	\$0	\$0	\$5,400,000	\$0	\$0	\$0	\$0	\$5,400,000
FY TOT	AL:	\$2,450,000	\$0	\$5,400,000	\$0	\$0	\$0	\$0	\$7,850,000

KY-476 Perry

From MP 0.000 To 0.900

On NHS Description:

IMPROVE KY-476 FROM KY-15X IN WALKERTOWN TO NORTH OF WALKER

CORNETT ROAD IN WABACO.

Type of Work: RECONSTRUCTION

Item#:

10-209.00 Parent#:

10-209.00 Length Bridge ID:

Plan Year:

2018 Parent Year:

2018 0.90

NO

FUND	PH	2024	2025	2026	2027	2028	2029	2030	Phase Total
STP2	U	\$0	\$0	\$0	\$570,000	\$0	\$0	\$0	\$570,000
STP2	С	\$0	\$0	\$0	\$0	\$3,600,000	\$0	\$0	\$3,600,000
FY TOT	AL:	\$0	\$0	\$0	\$570,000	\$3,600,000	\$0	\$0	\$4,170,000

YES

KY-15 Perry

From MP 16.847 To 20.135

On NHS Description:

RECONSTRUCTION OF KY 15 FROM

BONNYMAN TO NEAR KY 28. (14CCN)

(2020CCN) (2022CCR)

Type of Work: RECONSTRUCTION

Item#: Dian Vaar 10-269.20 Parent#: 2014 Doront Voor 10-269.01

Length

Bridge ID:

Plan Ye	ar:	2014 Pa	rent Year:	2014 3.29	
FUND	РН	2024	2025	2026	2027

FUND	PH	2024	2025	2026	2027	2028	2029	2030	Phase Total
SPP	R	\$0	\$4,730,000	\$0	\$0	\$0	\$0	\$0	\$4,730,000
SPP	U	\$0	\$0	\$2,700,000	\$0	\$0	\$0	\$0	\$2,700,000
SPP	С	\$0	\$0	\$0	\$0	\$81,990,000	\$0	\$0	\$81,990,000
FY TOT	AL:	\$0	\$4,730,000	\$2,700,000	\$0	\$81,990,000	\$0	\$0	\$89,420,000

Perry HR-9006 From MP 54.900 To 55.100

On NHS Description:

NEW INTERCHANGE OFF OF A NEW EXIT 55

YES

HAL ROGERS PARKWAY TO SERVE THE SKYVIEW REGIONAL HOUSING

DEVELOPMENT. (16CCN)(18CCN)

Type of Work: NEW INTERCHANGE(O)

10-8903.00 Parent#:

10-8903.00 Length

Bridge ID:

Item#: Plan Year:

2016 Parent Year:

2016 0.20

FUND	РН	2024	2025	2026	2027	2028	2029	2030	Phase Total
NH	D	\$0	\$0	\$500,000	\$0	\$0	\$0	\$0	\$500,000
NH	R	\$0	\$0	\$0	\$1,330,000	\$0	\$0	\$0	\$1,330,000
NH	U	\$0	\$0	\$0	\$370,000	\$0	\$0	\$0	\$370,000
NH	С	\$0	\$0	\$0	\$0	\$4,120,000	\$10,000,000	\$0	\$14,120,000
FY TOT	AL:	\$0	\$0	\$500,000	\$1,700,000	\$4,120,000	\$10,000,000	\$0	\$16,320,000

Perry

CR-1365-Q4 From MP 0.000 To 0.937

On NHS Description:

NEW IMPROVED ACCESS TO WENDALL FORD AIRPORT (2020CCN) (2022CCR)

Type of Work: NEW ROUTE(O)

10-80100.00 Parent#: 10-80100.00 Length

2020 Parent Year: 2020 0.94

Bridge ID:

NO

FUND	РН	2024	2025	2026	2027	2028	2029	2030	Phase Total
SPP	С	\$0	\$15,125,000	\$0	\$0	\$0	\$0	\$0	\$15,125,000
FY TO	ΓAL:	\$0	\$15,125,000	\$0	\$0	\$0	\$0	\$0	\$15,125,000

NO

Pike

Item#:

Plan Year:

KY-1426

From MP 7.076 To 9.638

On NHS Description:

MITIGATE OR ELIMINATE ROCKFALL HAZARDS AND IMPROVE ROADWAY FOR

BETTER FLOW AND EFFICIENCY IN ORDER TO HANDLE THE EXPECTED CONGESTION ARISING FROM EVENTS AT THE EXPO CENTER. IDENTIFIED IN THE 1999 PIKEVILLE URBAN STUDY, FROM BILL KING RD. TO US

119. (2020CCR)

Type of Work: RECONSTRUCTION

Item#: Plan Year: 12-147.00 Parent#:

2020 Parent Year:

12-147.00 Length 2020

2.56

ο.	ıuç	J	

FUND	РН	2024	2025	2026	2027	2028	2029	2030	Phase Total
PROT	R	\$870,000	\$0	\$0	\$0	\$0	\$0	\$0	\$870,000
PROT	U	\$0	\$2,640,000	\$0	\$0	\$0	\$0	\$0	\$2,640,000
PROT	С	\$0	\$0	\$7,500,000	\$7,700,000	\$0	\$0	\$0	\$15,200,000
FY TOT	AL:	\$870,000	\$2,640,000	\$7,500,000	\$7,700,000	\$0	\$0	\$0	\$18,710,000

NO

Pike KY-194

From MP 17.951 To 21.000

On NHS Description:

IMPROVE KY 194 FROM US 119 RAMP NEAR SMITH FARMS BOTTOM (CR 1458) TO NEAR

DESKINS BRANCH CULVERT. (18CCR)

(2020CCR)

Type of Work: RECONSTRUCTION

12-198.00 Length

\$0

Plan Year:

Item#:

2014 Parent Year:

12-198.00 Parent#:

2014 3.05 Bridge ID:

FUND	РН	2024	2025	2026	2027	2028	2029	2030	Phase Total
STPF	С	\$0	\$0	\$4,000,000	\$9,711,000	\$0	\$0	\$0	\$13,711,000
FY TOT	AL:	\$0	\$0	\$4,000,000	\$9,711,000	\$0	\$0	\$0	\$13,711,000

US-460 Pike

From MP 2.570 To 2.770

\$2,490,000

On NHS Description:

IMPROVE SAFETY AND REDUCE

YES

CONGESTION AT THE US-460 AND KY-1460 INTERSECTION. (2020CCR) (2022CCR)

MINOR WIDENING(O) Type of Work:

Item#:

12-346.00 Parent#:

12-346.00 Length

Bridge ID:

Plan Ye	ar:	2018 Pa	rent Year:	2018 0.20					
FUND	РΗ	2024	2025	2026	2027	2028	2029	2030	Phase Total
NH	R	\$570,000	\$0	\$0	\$0	\$0	\$0	\$0	\$570,000
NH	U	\$630,000	\$0	\$0	\$0	\$0	\$0	\$0	\$630,000
NH	С	\$0	\$2,490,000	\$0	\$0	\$0	\$0	\$0	\$2,490,000

Pike

On NHS Description:

\$0

PLANNING STUDY TO EVALUATE

\$0

REPLACING OLD NOLAN TOLL BRIDGE AT KY 292 JUST SW OF KY 468 INTERSECTION.

\$0

\$3,690,000

(2020CCR)

Type of Work: **PLANNING**

Item#:

FY TOTAL:

12-1129.00 Parent#:

\$1,200,000

12-1129.00 Length

\$0

2020 Plan Year: 2020 Parent Year:

FUND PH

FY TOTAL:

SPP

Bridge ID:

2024 2025 2026 2027 2028 2029 2030 **Phase Total** \$0 \$250,000 \$0 \$0 \$0 \$0 \$0 \$250,000 \$250,000 \$0 \$0 \$0 \$0 \$0 \$0 \$250,000

Pike CS-1215

D

From MP 0.000 To 0.271

On NHS Description:

IMPROVE CONNECTIVITY BETWEEN THOMPSON ROAD AND US-23 AT

STONECOAL.(12CCN)(14CCR)(16CCR)

Type of Work: NEW ROUTE(O)

Item#: Plan Year: 12-8705.00 Parent#: 2012 Parent Year: 12-8705.00 Length 2012 0.27

Bridge ID:

FUND	РΗ	2024	2025	2026	2027	2028	2029	2030	Phase Total
SPP	U	\$730,000	\$0	\$0	\$0	\$0	\$0	\$0	\$730,000
SPP	С	\$0	\$0	\$7,240,000	\$0	\$0	\$0	\$0	\$7,240,000
FY TOT	AL:	\$730,000	\$0	\$7,240,000	\$0	\$0	\$0	\$0	\$7,970,000

NO

NO

Powell KY-213

From MP 9.000 To 11.271

On NHS Description:

IMPROVE SAFETY, UPGRADE GEOMETRICS, AND ADDRESS CAPACITY ISSUES FOR KY

213 FROM KY 615 TO BOTTOM OF

MOUNTAIN. (PRIORITY SECTION 2)(2018BOP)

(2022CCN)

Type of Work: SAFETY(P)

Item#: 10-163.20 Parent#: 10-163.00

Plan Year:

2022 Parent Year:

2022

Length

2.27

Bridge ID:

FUND	РН	2024	2025	2026	2027	2028	2029	2030	Phase Total
SPP	R	\$0	\$3,300,000	\$0	\$0	\$0	\$0	\$0	\$3,300,000
SPP	U	\$0	\$0	\$1,680,000	\$0	\$0	\$0	\$0	\$1,680,000
SPP	С	\$0	\$0	\$0	\$0	\$8,700,000	\$0	\$0	\$8,700,000
FY TOT	Δ1 ·	\$0	\$3 300 000	\$1 680 000	\$0	\$8 700 000	\$0	\$0	\$13 680 000

Powell

KY-613

From MP 0.000 To 0.363

On NHS Description:

CORRECT FLOODING ISSUES ON KY 613 AT

BOWEN FROM KY 11 TO BRIDGE OVER RED NO

RIVER IN POWELL COUNTY.

Type of Work: SPOT IMPROVEMENTS

Bridge ID:

Item#: 10-174.00 Parent#: 10-174.00 Length

Plan Year:

2022 Parent Year:

2022 0.36

FUND	РН	2024	2025	2026	2027	2028	2029	2030	Phase Total
PROT	R	\$202,000	\$0	\$0	\$0	\$0	\$0	\$0	\$202,000
PROT	U	\$176,000	\$0	\$0	\$0	\$0	\$0	\$0	\$176,000
PROT	С	\$0	\$0	\$1,080,000	\$0	\$0	\$0	\$0	\$1,080,000
FY TOT	AL:	\$378,000	\$0	\$1,080,000	\$0	\$0	\$0	\$0	\$1,458,000

NO

KY-15 Powell

From MP 0.000 To 3.450

On NHS Description:

MINOR WIDENING TO IMPROVE

REDUNDANCY OF REGIONAL TRAVEL.

Type of Work: MINOR WIDENING

Bridge ID:

Item#: Plan Year: 10-176.00 Parent#: 2022 Parent Year:

10-176.00

Length

2022 3.45

FUND	РН	2024	2025	2026	2027	2028	2029	2030	Phase Total
PROT	R	\$0	\$0	\$0	\$290,000	\$0	\$0	\$0	\$290,000
PROT	U	\$0	\$0	\$0	\$280,000	\$0	\$0	\$0	\$280,000
PROT	С	\$0	\$0	\$0	\$0	\$0	\$4,720,000	\$0	\$4,720,000
FY TOT	AL:	\$0	\$0	\$0	\$570,000	\$0	\$4,720,000	\$0	\$5,290,000

NO

Powell

Plan Year:

KY-11

From MP 3.400 To 3.850

On NHS Description:

CONSTRUCT A BRIDGE ON KY 11 (CAMPTON

RD MP 3.4 TO 3.85) ACROSS THE BERT T. COMBS MOUNTAIN PARKWAY (2022CCN)

BRIDGE REHAB(P) Type of Work:

Item#: 10-80250.00 Parent#: 10-80250.00

2022 Parent Year:

Length 2022 0.45

Bridge ID:

099B00085L, 099B00085R, 099B00087N

FUND	РН	2024	2025	2026	2027	2028	2029	2030	Phase Total
SPP	R	\$0	\$5,000,000	\$0	\$0	\$0	\$0	\$0	\$5,000,000
SPP	U	\$0	\$0	\$5,000,000	\$0	\$0	\$0	\$0	\$5,000,000
FY TOT	AL:	\$0	\$5,000,000	\$5,000,000	\$0	\$0	\$0	\$0	\$10,000,000

NO

Pulaski KY-39

From MP 0.280 To 1.130

On NHS Description:

IMPROVE SAFETY AND MOBILITY ALONG KY 39 BETWEEN KY 80 AND OAK LEAF LANE TO

ENHANCE SCHOOL CAMPUS

CONNECTIVITY. (2020CCR)

RECONSTRUCTION Type of Work:

Bridge ID:

Item#: 8-169.00 Parent#: 8-169.00 Length

Plan Year: 2020 Parent Year: 2020 0.85

FUND	РΗ	2024	2025	2026	2027	2028	2029	2030	Phase Total
STP1	D	\$0	\$0	\$425,000	\$0	\$0	\$0	\$0	\$425,000
STP1	R	\$0	\$0	\$0	\$1,780,000	\$0	\$0	\$0	\$1,780,000
STP1	U	\$0	\$0	\$0	\$0	\$690,000	\$0	\$0	\$690,000
STP1	С	\$0	\$0	\$0	\$0	\$0	\$3,790,000	\$0	\$3,790,000
FY TOT	AL:	\$0	\$0	\$425,000	\$1,780,000	\$690,000	\$3,790,000	\$0	\$6,685,000

Pulaski KY-1247 Pulaski

From MP 0.450 To 0.700

On NHS Description:

ACCESS IMPROVEMENTS TO

NO

ACCOMMODATE BURNSIDE ELEMENTARY

SCHOOL (2022CCR)

SPOT IMPROVEMENTS(O) Type of Work:

Bridge ID:

Plan Year:

Item#:

8-174.00 Parent#:

2022 Parent Year:

8-174.00 2022

0.25

Length

FUND	РН	2024	2025	2026	2027	2028	2029	2030	Phase Total
STPF	R	\$1,100,000	\$0	\$0	\$0	\$0	\$0	\$0	\$1,100,000
STPF	U	\$470,000	\$0	\$0	\$0	\$0	\$0	\$0	\$470,000
STPF	С	\$0	\$5,200,000	\$0	\$0	\$0	\$0	\$0	\$5,200,000
FY TOT	AL:	\$1,570,000	\$5,200,000	\$0	\$0	\$0	\$0	\$0	\$6,770,000

NO

KY-635 Pulaski

From MP 7.062 To 7.686

On NHS Description:

SAFETY PROJECT TO RECONSTRUCT KY 635 TO ELIMINATE AT GRADE RAILROAD

CROSSING AND REPLACE WITH RAILROAD SEPARATION CROSSING AT SCIENCE HILL, KENTUCKY IN PULASKI COUNTY. (2016BOP)

(2020CCR)

Type of Work:

SAFETY-RR SEPARATN(P)

Item#: Plan Year: 8-9010.00 Parent#: 2018 Parent Year: 99-352.13 2018

Length 0.62

Bridge ID:

FUND PH 2024 2027 2029 2030 2025 2026 2028 **Phase Total RRS** С \$0 \$0 \$1,000,000 \$4,000,000 \$2,400,000 \$0 \$0 \$7,400,000 **FY TOTAL:** \$0 \$0 \$1,000,000 \$4,000,000 \$2,400,000 \$0 \$0 \$7,400,000

NO

Pulaski

KY-90

From MP 0.000 To 3.061

On NHS Description:

REDUCE CONGESTION AND IMPROVE SAFETY, CAPACITY AND MOBILIITY ALONG

KY 90 BETWEEN WAYNE COUNTY LINE AND

NEW CUMBERLAND RIVER BRIDGE

(2020CCN) (2022CCR)

Type of Work: CONGESTION MITIGATION

Item#: Plan Year: 8-80104.00 Parent#:

2020 Parent Year:

8-80104.00 2020

Length 3.06

FUND	РΗ	2024	2025	2026	2027	2028	2029	2030	Phase Total
SPP	R	\$0	\$6,300,000	\$0	\$0	\$0	\$0	\$0	\$6,300,000
SPP	U	\$0	\$0	\$2,270,000	\$0	\$0	\$0	\$0	\$2,270,000
SPP	С	\$0	\$0	\$0	\$21,280,000	\$0	\$0	\$0	\$21,280,000
FY TOT	AL:	\$0	\$6,300,000	\$2,270,000	\$21,280,000	\$0	\$0	\$0	\$29,850,000

YES

Pulaski LN-9008

From MP 72.105 To 88.376

On NHS Description:

UPGRADE THE CUMBERLAND PARKWAY

(EXPRESSWAY) FOR ENTRY INTO THE

FEDERAL HIGHWAY SYSTEM AS A SPUR OF I

65 (2020CCN)

Type of Work: **PLANNING**

8-80109.00 Parent#: 8-80109.00 Length

Plan Year:

Item#:

2020 Parent Year:

2020

16.27

Bridge ID:

FUND	РΗ	2024	2025	2026	2027	2028	2029	2030	Phase Total
SPP	Р	\$500,000	\$0	\$0	\$0	\$0	\$0	\$0	\$500,000
FY TOT	AL:	\$500,000	\$0	\$0	\$0	\$0	\$0	\$0	\$500,000

Robertson

KY-616

From MP 6.300 To 6.503

On NHS Description:

IMPROVE CURVE ON KY 616 AND IMPROVE

NO

ROADWAY FROM THE NEW ROBERTSON COUNTY SCHOOL TO MT OLIVET. (12CCN)

(14CCR)(18CCN) (2020CCR) (2022CCR)

Type of Work: RECONSTRUCTION(O)

Item#: Plan Year: 6-8711.00 Parent#:

2012 Parent Year:

6-8711.00

Length

0.20

2012

Bridge ID:

FUND	РН	2024	2025	2026	2027	2028	2029	2030	Phase Total
SPP	R	\$270,000	\$0	\$0	\$0	\$0	\$0	\$0	\$270,000
SPP	U	\$210,000	\$0	\$0	\$0	\$0	\$0	\$0	\$210,000
SPP	С	\$0	\$2,710,000	\$0	\$0	\$0	\$0	\$0	\$2,710,000
FY TOT	AL:	\$480,000	\$2,710,000	\$0	\$0	\$0	\$0	\$0	\$3,190,000

Rockcastle

From MP 7.000 To 9.404 KY-461

On NHS Description:

IMPROVE KY-461 FROM US-150 TO THE

EXISTING FOUR LANE APPROACH AT US-25. (16CCN)(18CCR) (2020CCR) (2022CCR)

RECONSTRUCTION

Item#:

Plan Year:

8-8952.00 Parent#:

2016 Parent Year:

8-8952.00 2016

Length 2.40

Bridge ID:

Type of Work:

FUND	РН	2024	2025	2026	2027	2028	2029	2030	Phase Total
NH	С	\$0	\$0	\$9,000,000	\$12,620,000	\$0	\$0	\$0	\$21,620,000
FY TOT	ΓAL:	\$0	\$0	\$9,000,000	\$12,620,000	\$0	\$0	\$0	\$21,620,000

YES

YES

Rockcastle

US-25

From MP 15.018 To 15.785

On NHS Description:

ADDRESS SAFETY, MOBILITY, AND

CONGESTION WITH ACCESS AMANGEMENT ALONG US-25 (RICHMOND ST) FROM THE US 25/US 461 INTERSECTION TO I 75 (2020CCN) (\$7 MILLION CONGRESSIONAL EARMARK

DEMO ID KY194)

Type of Work:

CONGESTION MITIGATION

Item#:

8-80106.00 Parent#:

8-80106.00 Length

Plan Ye	Year: 2020 Parent Year:			2020 0.77					
FUND	РΗ	2024	2025	2026	2027	2028	2029	2030	Phase Total
KYD	R	\$0	\$1,160,000	\$0	\$0	\$0	\$0	\$0	\$1,160,000
KYD	U	\$0	\$1,190,000	\$0	\$0	\$0	\$0	\$0	\$1,190,000
KYD	С	\$0	\$0	\$5,090,000	\$0	\$0	\$0	\$0	\$5,090,000
FY TOT	AL:	\$0	\$2,350,000	\$5,090,000	\$0	\$0	\$0	\$0	\$7,440,000

Rockcastle US-25

From MP 15.910 To 17.300

On NHS Description:

US 25 FROM I 75 EXIT 62 NORTHERLY TO MP 17.3 - PLANNING STUDY TO ADDRESS

NO

ECONOMIC DEVELOPMENT (2020CCN)

Type of Work: PLANNING-OKI(O)

Item#:

8-80107.00 Parent#:

8-80107.00 Length Bridge ID:

Plan Year: 2020 Parent Year: 2020 1.39

FUND	PH	2024	2025	2026	2027	2028	2029	2030	Phase Total
SPP	Р	\$0	\$300,000	\$0	\$0	\$0	\$0	\$0	\$300,000
FY TOT	AL:	\$0	\$300,000	\$0	\$0	\$0	\$0	\$0	\$300,000

KY-32 Rowan

From MP 2.235 To 4.157

On NHS Description:

IMPROVE KY-32 FROM PARK HILLS DRIVE

NO

TO VIKING DRIVE NORTH. (12CCR)(18CCR)

(2020CCR) (2022CCR)

RECONSTRUCTION

Type of Work:

Item#: Plan Year:

9-204.00 Parent#: 2012 Parent Year: 9-204.00

2012

Length

1.92

Bridge ID:

FUND	РН	2024	2025	2026	2027	2028	2029	2030	Phase Total
SPP	С	\$0	\$0	\$23,400,000	\$0	\$0	\$0	\$0	\$23,400,000
FY TOT	AL:	\$0	\$0	\$23,400,000	\$0	\$0	\$0	\$0	\$23,400,000

NO

KY-801 Rowan

From MP 15.610 To 17.011

On NHS Description:

PROVIDE A PLANNING STUDY TO

DETERMINE POSSIBLE ALTERNATES AND FEASIBILITY OF EXTENDING KY 801 FROM ITS INTERSECTION WITH KY 158 AT SHARKEY TO KY 32 NEAR THE FLEMING/

ROWAN COUNTY LINE.

Type of Work: **NEW ROUTE**

Item#: Plan Year: 9-234.00 Parent#:

2022 Parent Year:

9-234.00 2022

Length

1 40

Bridge ID:

FUND	РН	2024	2025	2026	2027	2028	2029	2030	Phase Total
STP2	Р	\$0	\$0	\$0	\$0	\$250,000	\$0	\$0	\$250,000
FY TOT	AL:	\$0	\$0	\$0	\$0	\$250,000	\$0	\$0	\$250,000

NO

Rowan **KY-377** From MP 0.000 To 8.300

On NHS Description:

IMPROVE SAFETY AND CONNECTIVITY AND REDUCE CONGESTION ON KY-377 FROM

KY-32 TO NORTH OF KY-799. (08CCN) (10CCR) (16CCR)(18CCR) (2020CCR)

(2022CCR)

Type of Work: SAFETY(P)

Item#: Plan Year: 9-8406.00 Parent#:

2008 Parent Year:

9-8406.00 Length 2008 8.30

Bridge ID:

FUND	РН	2024	2025	2026	2027	2028	2029	2030	Phase Total
SPP	U	\$0	\$11,340,000	\$0	\$0	\$0	\$0	\$0	\$11,340,000
SPP	С	\$0	\$0	\$5,000,000	\$43,600,000	\$0	\$0	\$0	\$48,600,000
FY TOT	AL:	\$0	\$11,340,000	\$5,000,000	\$43,600,000	\$0	\$0	\$0	\$59,940,000

Rowan

Plan Year:

CR-1391

From MP 0.000 To 0.250

On NHS Description:

WIDEN AND SOFTEN CURVE ON CR 1391 (BRATTON BRANCH RD) AT WALMART

(2020CCN)

Type of Work: SAFETY(P)

Item#:

9-80108.00 Parent#:

2020 Parent Year:

9-80108.00 Length 2020

0.25

Bridge ID:

FUND	РН	2024	2025	2026	2027	2028	2029	2030	Phase Total
SPP	С	\$150,000	\$0	\$0	\$0	\$0	\$0	\$0	\$150,000
FY TOT	AL:	\$150,000	\$0	\$0	\$0	\$0	\$0	\$0	\$150,000

NO

YES

Russell US-127

Item#:

From MP 14.142 To 17.610

8-156.00

Length

On NHS Description:

REDUCE CONGESTION AND IMPROVE CAPACITY, SAFETY AND MOBILITY ON US 127 BETWEEN THE WEST BYPASS OF JAMESTOWN TO THE CUMBERLAND

PARKWAY. SEE SEGMENT 12 IN JUNE 1998

ADVANCE

Type of Work: RECONSTRUCTION

Bridge ID:

2022 Parent Year: 2022 Plan Year: 3.47

8-156.00 Parent#:

FUND	РН	2024	2025	2026	2027	2028	2029	2030	Phase Total
NH	D	\$0	\$0	\$2,000,000	\$0	\$0	\$0	\$0	\$2,000,000
NH	R	\$0	\$0	\$0	\$0	\$5,250,000	\$0	\$0	\$5,250,000
NH	U	\$0	\$0	\$0	\$0	\$4,010,000	\$0	\$0	\$4,010,000
NH	С	\$0	\$0	\$0	\$0	\$0	\$0	\$20,890,000	\$20,890,000
FY TOT	AL:	\$0	\$0	\$2,000,000	\$0	\$9,260,000	\$0	\$20,890,000	\$32,150,000

YES

US-127 Russell

From MP 17.610 To 19.080

On NHS Description:

REDUCE CONGESTION AND IMPROVE SAFETY, CAPACITY AND MOBILITY ALONG

US 127 FROM THE CUMBERLAND PARKWAY TO LAKEWAY DRIVE KY 379 IN RUSSELL

SPRINGS.

Type of Work: RECONSTRUCTION

Item#: Plan Year:

8-166.00 Parent#: 2022 Parent Year:

8-166.00

2022 1.47

Length

Bridge ID:

FUND	РΗ	2024	2025	2026	2027	2028	2029	2030	Phase Total
NH	D	\$0	\$0	\$0	\$750,000	\$0	\$0	\$0	\$750,000
FY TOT	AL:	\$0	\$0	\$0	\$750,000	\$0	\$0	\$0	\$750,000

Russell US-127 From MP 17.200 To 17.450

On NHS Description:

IMPROVE CONGESTION AND SAFETY ALONG US 127 AT KY 1381 (VOILS ROAD) AND SK LANE IN RUSSELL SPRINGS (MILEPOINT 17.2 TO MILEPOINT 17.45)

(2022CCN)

Type of Work: CONGESTION MITIGTN(O)

Item#: Plan Year:

8-80250.00 Parent#: 2022 Parent Year: 8-80250.00

2022 0.25

Bridge ID: Length

YES

FUND	РΗ	2024	2025	2026	2027	2028	2029	2030	Phase Total
SPP	D	\$200,000	\$0	\$0	\$0	\$0	\$0	\$0	\$200,000
SPP	R	\$0	\$50,000	\$0	\$0	\$0	\$0	\$0	\$50,000
SPP	U	\$0	\$685,000	\$0	\$0	\$0	\$0	\$0	\$685,000
SPP	С	\$0	\$0	\$960,000	\$0	\$0	\$0	\$0	\$960,000
FY TOT	AL:	\$200,000	\$735,000	\$960.000	\$0	\$0	\$0	\$0	\$1,895,000

KY-32 Scott Scott KY-32 Scott **US-25**

From MP 22.466 To 23.003 From MP 23.003 To 23.600 From MP 16.581 To 16.837 On NHS Description: NO

Bridge ID:

RECONSTRUCT KY 32/I-75 INTERCHANGE

EXIT 136 (LOVE'S TRUCK STOP),

REALIGNING PORTER RD WITH SADIEVILLE

RD AT US25. (2020CCR) (2022CCR)

Type of Work: RECONSTRUCTION

Item#: 7-119.00 Parent#: 7-119.00 Length

Plan Year: 2020 Parent Year: 2020 1.39

FUND	РΗ	2024	2025	2026	2027	2028	2029	2030	Phase Total
SPP	D	\$0	\$800,000	\$0	\$0	\$0	\$0	\$0	\$800,000
SPP	R	\$0	\$0	\$780,000	\$0	\$0	\$0	\$0	\$780,000
SPP	U	\$0	\$0	\$0	\$840,000	\$0	\$0	\$0	\$840,000
SPP	С	\$0	\$0	\$0	\$0	\$3,590,000	\$0	\$0	\$3,590,000
FY TOT	AL:	\$0	\$800,000	\$780,000	\$840,000	\$3,590,000	\$0	\$0	\$6,010,000

NO

Scott KY-2906

From MP 0.000 To 1.118

On NHS Description:

IMPROVE CAPACITY AND ACCESS ON KY 2906 FROM US 460 TO US 62 (2020CCN)

(2022CCR)

CONGESTION MITIGTN(O) Type of Work:

Item#:

7-80102.00 Parent#:

7-80102.00 Length **Bridge ID:**

Plan Year: 2020 Parent Year: 2020 1.12

FUND	РН	2024	2025	2026	2027	2028	2029	2030	Phase Total
SPP	R	\$0	\$5,155,000	\$0	\$0	\$0	\$0	\$0	\$5,155,000
SPP	U	\$0	\$1,600,000	\$0	\$0	\$0	\$0	\$0	\$1,600,000
SPP	С	\$0	\$0	\$0	\$6,464,771	\$0	\$0	\$0	\$6,464,771
FY TOT	AL:	\$0	\$6,755,000	\$0	\$6,464,771	\$0	\$0	\$0	\$13,219,771

YES

Shelby

I -64 From MP 32.300 To 35.900 On NHS Description:

WIDEN I-64 TO 6-LANES FROM 0.458 MILE EAST OF THE KY-55 INTERCHANGE MP 32.30

TO JUST EAST OF KY-53 UNDERPASS AT MP

35.90. (2022CCR)

Type of Work: RECONSTRUCTION

5-65.40 Parent#:

5-65.20 Length Bridge ID:

Item#:

Plan Year: 2018 Parent Year: 2018 3.60

FUND	РН	2024	2025	2026	2027	2028	2029	2030	Phase Total
NH	С	\$0	\$10,000,000	\$20,000,000	\$25,000,000	\$25,000,000	\$0	\$0	\$80,000,000
FY TOT	ΓAL:	\$0	\$10,000,000	\$20,000,000	\$25,000,000	\$25,000,000	\$0	\$0	\$80,000,000

YES

Shelby I -64 From MP 28.200 To 28.900

On NHS Description:

EXPAND TRUCK PARKING AT I-64 EB

WELCOME CENTER.

Type of Work: REST AREA REHAB(P)

Item#: Plan Year: 5-579.00 Parent#: 2022 Parent Year: 5-579.00 Length 2022 0.70

Bridge ID:

2024 2025 2026 2027 2028 2029 2030 FUND PH **Phase Total** NHС \$1,080,000 \$0 \$0 \$0 \$0 \$0 \$0 \$1,080,000 **FY TOTAL:** \$1,080,000 \$0 \$0 \$0 \$0 \$0 \$0 \$1,080,000

NO

2027

NO

Shelby US-60 From MP 11.500 To 12.880

On NHS Description:

CONSTRUCT A THIRD LANE ON US-60 FROM THE MASONIC HOME TO ROCKET LANE.

(12CCN)(14CCR)(2020CCR) (2022CCR)

Type of Work:

RECONSTRUCTION(O)

Item#: Plan Year:

FUND PH

FY TOTAL:

C

5-8713.00 Parent#: 2012 Parent Year:

\$0

\$0

5-8713.00 2012

Length 1.38

\$0

\$0

2026

Bridge ID:

2028 2029 2030 **Phase Total** \$0 \$0 \$0 \$3,100,000 \$0

\$0

Shelby

SPP

KY-55-X

2024

From MP 1.200 To 1.300

2025

\$3,100,000

\$3,100,000

On NHS Description:

\$0

\$0

FOUR RIGHT TURNING LANES AT THE INTERSECTION OF KY 55X AND KY 43 AND TWO LEFT TURNING LANES FROM KY 55X

\$3,100,000

\$0

ONTO KY 43.(18CCN) (2020CCR)

Type of Work: SAFETY(P)

Item#:

5-80004.00 Parent#:

5-80004.00 Length

	0004	0005	200	•	_	
lan Year:	2018 Pa	Parent Year: 2018				

FUND	РΗ	2024	2025	2026	2027	2028	2029	2030	Phase Total
SPP	R	\$30,000	\$0	\$0	\$0	\$0	\$0	\$0	\$30,000
SPP	U	\$30,000	\$0	\$0	\$0	\$0	\$0	\$0	\$30,000
SPP	С	\$0	\$520,000	\$0	\$0	\$0	\$0	\$0	\$520,000
FY TOT	AL:	\$60,000	\$520,000	\$0	\$0	\$0	\$0	\$0	\$580,000

Simpson **KY-1008** From MP 3.688 To 4.333

On NHS Description:

IMPROVE KY-1008 FROM KY-73 TO NORTH

FRANKLIN STREET. (14CCN) (2022CCR)

MAJOR WIDENING Type of Work:

Item#: Plan Year: 3-8855.00 Parent#:

2014 Parent Year:

3-8855.00 2014

Length Bridge ID:

NO

FUND	РН	2024	2025	2026	2027	2028	2029	2030	Phase Total
SPP	U	\$0	\$2,500,000	\$0	\$0	\$0	\$0	\$0	\$2,500,000
SPP	С	\$0	\$0	\$3,500,000	\$0	\$0	\$0	\$0	\$3,500,000
FY TOT	AL:	\$0	\$2,500,000	\$3,500,000	\$0	\$0	\$0	\$0	\$6,000,000

US-31-W Simpson

From MP 8.477 To 10.799

On NHS Description:

IMPROVE US-31W FROM KY-1008 TO KY-621.

(14CCN)(16CCR) (2020CCR) NO

MAJOR WIDENING Type of Work:

Item#: Plan Year: 3-8856.00 Parent#: 2014 Parent Year: 3-8856.00 Length 2014 2.32

0.65

Bridge ID:

FUND	РН	2024	2025	2026	2027	2028	2029	2030	Phase Total
SPP	R	\$0	\$0	\$1,320,000	\$0	\$0	\$0	\$0	\$1,320,000
SPP	U	\$0	\$0	\$0	\$0	\$8,880,000	\$0	\$0	\$8,880,000
FY TOT	ΔΙ.	\$0	\$0	\$1,320,000	\$0	\$8 880 000	\$0	\$0	\$10,200,000

NO

Simpson **KY-1008** From MP 2.100 To 2.400

On NHS Description:

ADD A TURN LANE AT THE INTERSECTION

OF KY 1008 AND US 31W (2020CCN)

Type of Work: CONGESTION MITIGATION

3-80106.00 Parent#: 3-80106.00 Length

Plan Year:

Item#:

Item#:

2020 Parent Year:

2020 0.30 Bridge ID:

FUND	РН	2024	2025	2026	2027	2028	2029	2030	Phase Total
SPP	С	\$950,000	\$0	\$0	\$0	\$0	\$0	\$0	\$950,000
FY TOT	AL:	\$950,000	\$0	\$0	\$0	\$0	\$0	\$0	\$950,000

NO

KY-100 Simpson

From MP 13.520 To 14.180

On NHS Description:

SUPPLEMENTAL MOA FOR INDUSTRIAL ACCESS ROADS FOR STONE-GIVENS PARK

(2022CCN)

Type of Work: ECONOMIC DEVEL(O)

Bridge ID:

3-80202.00 Parent#: 3-80202.00 Length

Plan Year: 2022 0.66 2022 Parent Year:

FUND	РН	2024	2025	2026	2027	2028	2029	2030	Phase Total
SPP	С	\$300,000	\$0	\$0	\$0	\$0	\$0	\$0	\$300,000
FY TOT	AL:	\$300,000	\$0	\$0	\$0	\$0	\$0	\$0	\$300,000

Spencer

KY-44

From MP 0.280 To 0.440

On NHS Description:

IMPROVE SAFETY AND ADDRESS

GEOMETRIC DEFICIENCIES ALONG KY-44 NEAR DUTCHMAN CREEK ROAD. (16CCN)

(2020CCR)

Type of Work: SAFETY

Item#: Plan Year: 5-8955.00 Parent#:

5-8955.00

Length Bridge ID:

NO

2016 Parent Year: 2016 0.16

FUND	РН	2024	2025	2026	2027	2028	2029	2030	Phase Total
SPP	R	\$250,000	\$0	\$0	\$0	\$0	\$0	\$0	\$250,000
SPP	U	\$0	\$230,000	\$0	\$0	\$0	\$0	\$0	\$230,000
SPP	С	\$0	\$0	\$1,430,000	\$0	\$0	\$0	\$0	\$1,430,000
FY TOT	AL:	\$250,000	\$230,000	\$1,430,000	\$0	\$0	\$0	\$0	\$1,910,000

From MP 6.610 To 6.840

5-80213.00

On NHS Description: REDUCE CONGESTION, IMPROVE SAFETY, NO

AND ENHANCE MOBILITY ON KY 55 FROM KY

44 TO INDUSTRIAL DR. (MP 6.610 TO MP

6.838) (2022CCN)

Type of Work: SAFETY(P)

Bridge ID:

Plan Year: 2022 Parent Year: 2022 0.23

5-80213.00 Parent#:

KY-55

Spencer

Item#:

FUND	РН	2024	2025	2026	2027	2028	2029	2030	Phase Total
SPP	D	\$220,000	\$0	\$0	\$0	\$0	\$0	\$0	\$220,000
SPP	U	\$0	\$30,000	\$0	\$0	\$0	\$0	\$0	\$30,000
SPP	С	\$0	\$0	\$570,000	\$0	\$0	\$0	\$0	\$570,000
FY TOT	AL:	\$220,000	\$30,000	\$570,000	\$0	\$0	\$0	\$0	\$820,000

KY-44 From MP 1.200 To 7.540 On NHS Description: IMPROVE CAPACITY, RELIEVE Spencer

Length

NO

CONGESTION, AND IMPROVE SAFETY ALONG KY 44 FROM GOOSE CREEK ROAD (CR 1121) TO OAK TREE WAY (CS 1053) (MILEPOINT 1.202 TO MILEPOINT 7.542)

(2022CCN)

Type of Work: AIR QUALITY(P)

Bridge ID:

Item#: 5-80254.00 Parent#: 5-80254.00 Length Plan Year: 2022 Parent Year: 2022 6.34

2024 2025 2027 2029 2030 FUND PH 2026 2028 **Phase Total** SPP D \$0 \$8,290,000 \$0 \$0 \$0 \$0 \$0 \$8,290,000 \$0 SPP R \$0 \$6,750,000 \$0 \$0 \$0 \$0 \$6,750,000 SPP U \$0 \$0 \$5,720,000 \$0 \$0 \$0 \$5,720,000 \$0 SPP С \$0 \$0 \$0 \$0 \$0 \$36,810,000 \$0 \$36,810,000 **FY TOTAL:** \$0 \$8,290,000 \$6,750,000 \$5,720,000 \$0 \$36,810,000 \$0 \$57,570,000

KY-44 From MP 0.000 To 1.200 **Spencer** On NHS Description: IMPROVE CAPACITY, RELIEVE

NO

CONGESTION, AND IMPROVE SAFETY ALONG KY 44 FROM COXS LANE (CR 1087) NEAR THE BULLITT/SPENCER CO LINE TO GOOSE CREEK ROAD (CR 1121) (MILEPOINT

0 TO MILEPOINT 1.202). (2022CCN)

Type of Work: AIR QUALITY(P)

Bridge ID:

Item#: 5-80255.00 Parent#: 5-80255.00 Length

Plan Year: 2022 Parent Year: 2022 1.20

FUND	PH	2024	2025	2026	2027	2028	2029	2030	Phase Total
SPP	D	\$0	\$1,580,000	\$0	\$0	\$0	\$0	\$0	\$1,580,000
SPP	R	\$0	\$0	\$1,280,000	\$0	\$0	\$0	\$0	\$1,280,000
SPP	U	\$0	\$0	\$1,090,000	\$0	\$0	\$0	\$0	\$1,090,000
SPP	С	\$0	\$0	\$0	\$0	\$6,980,000	\$0	\$0	\$6,980,000
FY TOT	AL:	\$0	\$1,580,000	\$2,370,000	\$0	\$6,980,000	\$0	\$0	\$10,930,000

KY-55 Spencer

Item#:

From MP 6.600 To 10.560

5-80256.00

Length

On NHS Description:

NO

IMPROVE SAFETY AND TRAFFIC OPERATIONS ON KY 55 FROM KY 44 IN TAYLORSVILLE TO KY 1169 (NORMANDY ROAD) BY PROVIDING ADDITIONAL TURNING AND PASSING OPPORTUNITIES (2+1 ROAD BY ADDING A TURN LANE THAT CAN SERVE AS AN ALTERNATING PASSING LANE).

(2022CCN)

Type of Work: AIR QUALITY(P)

Bridge ID:

Plan Year: 2022 Parent Year: 2022 3.96

5-80256.00 Parent#:

FUND	РН	2024	2025	2026	2027	2028	2029	2030	Phase Total
SPP	D	\$0	\$1,590,000	\$0	\$0	\$0	\$0	\$0	\$1,590,000
SPP	R	\$0	\$0	\$0	\$40,000	\$0	\$0	\$0	\$40,000
SPP	U	\$0	\$0	\$0	\$440,000	\$0	\$0	\$0	\$440,000
SPP	С	\$0	\$0	\$0	\$0	\$6,020,000	\$0	\$0	\$6,020,000
FY TOT	AL:	\$0	\$1,590,000	\$0	\$480,000	\$6,020,000	\$0	\$0	\$8,090,000

KY-55 Spencer

From MP 11.270 To 0.000

On NHS Description:

Bridge ID:

NO

IMPROVE SAFETY AND TRAFFIC OPERATIONS ON KY 55 FROM KY 155 NEAR ELK CREEK TO KY 148 AT FINCHVILLE. PROJECT LIMITS ARE ON KY 55 IN SPENCER COUNTY FROM KY 155 (TAYLORSVILLE ROAD) AT MP 11 270 TO THE SPENCER/ SHELBY COUNTY LINE AT MP 13.566 AND IN SPENCER COUNTY FROM MP 0.00 TO JUST NORTH OF KY 148 (FINCHVILLE RD) AT MP

2.260. (2022CCN)

Type of Work: AIR QUALITY(P)

Item#:

Plan Year:

5-80257.00 Parent#: 2022 Parent Year: 5-80257.00 Length 2022 11.27

FUND	РН	2024	2025	2026	2027	2028	2029	2030	Phase Total
SPP	D	\$0	\$3,140,000	\$0	\$0	\$0	\$0	\$0	\$3,140,000
SPP	R	\$0	\$0	\$0	\$2,280,000	\$0	\$0	\$0	\$2,280,000
SPP	U	\$0	\$0	\$0	\$1,590,000	\$0	\$0	\$0	\$1,590,000
SPP	С	\$0	\$0	\$0	\$0	\$0	\$24,830,000	\$0	\$24,830,000
FY TOT	AL:	\$0	\$3.140.000	\$0	\$3.870.000	\$0	\$24.830.000	\$0	\$31.840.000

KY-70 Taylor

Item#:

From MP 0.000 To 1.367

4-443.00

Length

On NHS Description:

NO

IMPROVE SAFETY, ACCESS, GEOMETRICS

AND DRAINAGE ON KY-70 IN CAMPBELLSVILLE FROM US-68 TO COUNTRY VIEW COURT (CS-1305)

Type of Work: RECONSTRUCTION(O)

Bridge ID:

2018 Plan Year: 2018 Parent Year: 1.37

4-443.00 Parent#:

FUND	РН	2024	2025	2026	2027	2028	2029	2030	Phase Total
SPP	D	\$0	\$0	\$1,080,000	\$0	\$0	\$0	\$0	\$1,080,000
SPP	R	\$0	\$0	\$0	\$0	\$2,400,000	\$0	\$0	\$2,400,000
SPP	U	\$0	\$0	\$0	\$0	\$2,320,000	\$0	\$0	\$2,320,000
FY TOT	AL:	\$0	\$0	\$1,080,000	\$0	\$4,720,000	\$0	\$0	\$5,800,000

NO

Taylor KY-70

From MP 3.100 To 4.100

On NHS Description:

ADDRESS SAFETY AND GEOMETRIC DEFICIENCIES ALONG KY 70 FROM 0. MILES EAST OF ROBERTS RD (NEAR ELKHORN BAPTIST CHURCH) TO NEAR KY 76

(MILEPOINT 3.1 TO MILEPOINT 4.1)

(2022CCN)

Type of Work: AIR QUALITY(P)

Plan Year:

Item#:

4-80256.00 Parent#: 2022 Parent Year:

4-80256.00 Length 1.00 2022

Bridge ID:

FUND	РН	2024	2025	2026	2027	2028	2029	2030	Phase Total
SPP	D	\$0	\$840,000	\$0	\$0	\$0	\$0	\$0	\$840,000
SPP	R	\$0	\$0	\$0	\$1,380,000	\$0	\$0	\$0	\$1,380,000
SPP	U	\$0	\$0	\$0	\$0	\$1,120,000	\$0	\$0	\$1,120,000
SPP	С	\$0	\$0	\$0	\$0	\$0	\$5,400,000	\$0	\$5,400,000
FY TOT	AL:	\$0	\$840,000	\$0	\$1,380,000	\$1,120,000	\$5,400,000	\$0	\$8,740,000

NO

Taylor Taylor

KY-3350

From MP 0.000 To 2.621

On NHS Description:

EXTEND KY 3350 (CAMPBELLSVILLE BYPASS) FROM KY 289 TO US 68 ON THE EAST SIDE OF CAMPBELLSVILLE. (2022CCN)

Type of Work: AIR QUALITY(P)

4-80257.00 Parent#: Item#: 4-80257.00

Plan Year:

2022 Parent Year: 2022 Length

2.62

Bridge ID:

FUND	РΗ	2024	2025	2026	2027	2028	2029	2030	Phase Total
SPP	D	\$0	\$1,560,000	\$0	\$0	\$0	\$0	\$0	\$1,560,000
SPP	R	\$0	\$0	\$0	\$2,880,000	\$0	\$0	\$0	\$2,880,000
SPP	U	\$0	\$0	\$0	\$1,680,000	\$0	\$0	\$0	\$1,680,000
SPP	С	\$0	\$0	\$0	\$0	\$0	\$14,400,000	\$0	\$14,400,000
FY TOT	AL:	\$0	\$1,560,000	\$0	\$4,560,000	\$0	\$14,400,000	\$0	\$20,520,000

Todd **KY-848** From MP 7.314 To 8.814

3-170.00

2022

On NHS Description:

UPGRADE CONNECTION FOR NEW **INDUSTRIAL SITE ON KY 848**

(HADDENSVILLE ROAD).

INDUSTRIAL ACCESS Type of Work:

Item#: Plan Year: 3-170.00 Parent#:

2022 Parent Year:

Length

1.50

Bridge ID:

FUND	РН	2024	2025	2026	2027	2028	2029	2030	Phase Total
SPP	С	\$4,860,000	\$0	\$0	\$0	\$0	\$0	\$0	\$4,860,000
FY TOT	ΓAL:	\$4,860,000	\$0	\$0	\$0	\$0	\$0	\$0	\$4,860,000

NO

NO

Todd KY-181 From MP 0.000 To 0.400

On NHS Description:

RECONSTRUCT KY-181 (ELKTON ROAD) FROM US-79 (MP 0.000) TO NORTH OF INTERSECTION WITH US-41 (MP 0.214) TO INCLUDE A NEW INTERSECTION WITH

KY-294. (MP 0.000-0.400) (14CCN)(18CCN) (2022CCR)

Type of Work: RECONSTRUCTION(O)

Bridge ID:

Item#: Plan Year: 3-8811.00 Parent#: 2014 Parent Year: 3-8811.00 2014

0.40

Length

FUND	РН	2024	2025	2026	2027	2028	2029	2030	Phase Total
STP2	R	\$280,000	\$0	\$0	\$0	\$0	\$0	\$0	\$280,000
STP2	U	\$730,000	\$0	\$0	\$0	\$0	\$0	\$0	\$730,000
STP2	С	\$0	\$2,820,000	\$0	\$0	\$0	\$0	\$0	\$2,820,000
FY TOT	AL:	\$1,010,000	\$2,820,000	\$0	\$0	\$0	\$0	\$0	\$3,830,000

KENTUCKY TRANSPORTATION CABINET SIX YEAR HIGHWAY PLAN

FY - 2024 THRU FY - 2030

NO

Trigg KY-139 From MP 17.830 To 17.980 On NHS Description:

REALIGN KY 124 APPROACH TO KY 139 TO IMPROVE INTERSECTION ANGLE AND SIGHT

DISTANCE. (16CCN)(18CCN) (2020CCR)

Type of Work: SIGNING

Item#: Plan Year:

1-8951.00 Parent#:

1-8951.00 Length Bridge ID:

2016 Parent Year: 2016 0.15

FUND	РΗ	2024	2025	2026	2027	2028	2029	2030	Phase Total
STP2	С	\$1,000,000	\$0	\$0	\$0	\$0	\$0	\$0	\$1,000,000
FY TOTA	AL:	\$1.000.000	\$0	\$0	\$0	\$0	\$0	\$0	\$1,000,000

NO

Trimble US-421 From MP 11.278 To 11.678

On NHS Description:

ADDRESS SAFETY ISSUES AND ACCESS AT

THE INTERSECTION OF US-421/KY-1226 AT

MP 11.5. (12CCR) (2020CCR)

Type of Work: SAFETY(P)

Item#: Plan Year: 5-905.00 Parent#:

2010 Parent Year:

5-905.00 Length

0.40

2010

Bridge ID:

FUND	РΗ	2024	2025	2026	2027	2028	2029	2030	Phase Total
STP2	R	\$690,000	\$0	\$0	\$0	\$0	\$0	\$0	\$690,000
STP2	U	\$550,000	\$0	\$0	\$0	\$0	\$0	\$0	\$550,000
SPP	С	\$0	\$1,070,000	\$0	\$0	\$0	\$0	\$0	\$1,070,000
FY TOT	AL:	\$1,240,000	\$1.070.000	\$0	\$0	\$0	\$0	\$0	\$2,310,000

NO

Union **KY-56** From MP 2.723 To 7.182

On NHS Description:

ADDRESS SAFETY, CONDITION AND

SERVICE CONCERN FROM KY 109 TO WEST OF KY 360 TO ESTABLISH TRUCK NETWORK CONNECTION TO SHAWNEETOWN BRIDGE. (14CCR) (SAME AS ITEM NO. 2-310.20 IN 2014

SYP) (2020CCR) (2022CCR)

Type of Work: SAFETY(P)

Item#: Plan Year: 2-310.21 Parent#: 2016 Parent Year: 2-310.01

Length 4.46

Bridge ID:

2016 FUND PH 2024 2025 2026 2027 2028 2029 2030 **Phase Total** STPF \$0 \$20,000,000 \$0 \$0 \$0 \$0 \$0 \$20,000,000 С \$0 \$20,000,000 \$0 \$0 \$0 \$0 \$0 \$20,000,000 FY TOTAL:

NO

Union US-60 From MP 10.200 To 13.290

On NHS Description:

ADDRESS SAFETY AND SERVICE

CONCERNS OF US-60 FROM THE KY-950 TO

KY-492. (2022CCN)

Type of Work: SAFETY(P)

Item#: Plan Year: 2-80202.00 Parent#:

2022 Parent Year:

2-80202.00

2022

Length

3.09

FUND	РН	2024	2025	2026	2027	2028	2029	2030	Phase Total
STP2	R	\$0	\$3,500,000	\$0	\$0	\$0	\$0	\$0	\$3,500,000
STP2	U	\$0	\$0	\$0	\$2,500,000	\$0	\$0	\$0	\$2,500,000
STP2	С	\$0	\$0	\$0	\$0	\$0	\$10,000,000	\$0	\$10,000,000
FY TOT	AL:	\$0	\$3,500,000	\$0	\$2,500,000	\$0	\$10,000,000	\$0	\$16,000,000

NO

Union **KY-56**

From MP 13.100 To 19.800

On NHS Description:

ADDRESS THE SERVICE, SAFETY AND

CONDITION OF KY 56 FROM MORGANFIELD

TO KY 141. (2022CCN)

Type of Work: SAFETY(P)

Item#: Plan Year: 2-80203.00 Parent#: 2022 Parent Year: 2-80203.00 Length 2022 6.70

Bridge ID:

FUND	РН	2024	2025	2026	2027	2028	2029	2030	Phase Total
STP1	R	\$0	\$3,500,000	\$0	\$0	\$0	\$0	\$0	\$3,500,000
STP1	U	\$0	\$0	\$0	\$3,800,000	\$0	\$0	\$0	\$3,800,000
STP1	С	\$0	\$0	\$0	\$0	\$0	\$5,000,000	\$15,237,000	\$20,237,000
FY TOT	AL:	\$0	\$3,500,000	\$0	\$3,800,000	\$0	\$5,000,000	\$15,237,000	\$27,537,000

YES

Warren

I -65

From MP 13.711 To 14.000

On NHS Description:

COMPLETE I65/US68 (GLASGOW ROAD)

DIAMOND INTERCHANGE BY ADDING NORTHBOUND ON-RAMP AND SOUTHBOUND OFF-RAMP.

Type of Work:

I-CHANGE RECONST(O)

Plan Year:

Item#:

3-20.00 Parent#:

3-20.00 Length Bridge ID:

2024 Parent Year: 2024 0.29 2024 2025 2026 2027 2028 2029 2030 FUND PH **Phase Total** \$700.000 NH D \$0 \$0 \$700.000 \$0 \$0 \$0 \$0 R \$0 \$0 \$0 \$0 \$500,000 \$0 \$0 \$500,000 NH

NH U \$0 \$0 \$0 \$0 \$1,100,000 \$0 \$0 \$1,100,000 С \$0 \$0 \$8.000.000 \$8,000,000 NH \$0 \$0 \$0 \$0 \$0 \$8,000,000 \$10,300,000 **FY TOTAL:** \$0 \$700,000 \$0 \$1,600,000 \$0

I -65 Warren

From MP 14.000 To 16.000

On NHS Description:

PRELIMINARY ENGINEERING AND **ENVIRONMENTAL STUDY FOR NEW I-65** INTERCHANGE IN SOUTHERN WARREN

COUNTY NEAR WOODBURN.

Type of Work: **NEW INTERCHANGE**

Item#: Plan Year: 3-21.00 Parent#: 2024 Parent Year: 3-21.00 2024

Length 2.00

YES

Bridge ID:

FUND PH 2024 2025 2026 2027 2028 2029 2030 **Phase Total** SPP \$0 \$0 \$0 \$2,000,000 D \$0 \$0 \$0 \$2,000,000 FY TOTAL: \$0 \$0 \$0 \$2,000,000 \$0 \$0 \$0 \$2,000,000

NO

Warren **KY-185** From MP 6.540 To 8.350

On NHS Description:

\$0

IMPROVE KY 185 FROM 0.24 MILES SOUTH OF PRUITT ROAD TO 0.16 MILES SOUTH OF

KY 1320. (2018BOP) (2022CCR)

Type of Work: RECONSTRUCTION(O)

\$0

Item#: Plan Year:

FUND PH

FY TOTAL:

С

STP1

3-110.30 Parent#: 2020 Parent Year:

\$0

\$0

2024

2025

\$8,500,000

\$8,500,000

3-110.00 Length 2020

2026

1.81

\$0

\$0

Bridge ID:

2027	2028	2029	2030	Phase Total
\$0	\$0	\$0	\$0	\$8,500,000

\$0

\$0

\$8,500,000

Warren From MP 9.480 To 11.020 KY-185

On NHS Description:

Bridge ID:

IMPROVE KY 185 FROM 0.32 MILES SOUTH OF THE AUSTIN RAYMER ROAD TO 0.08 MILES SOUTH OF THE BRIDGE OVER IVY

CREEK. (2018BOP) (2022CCR)

Type of Work: RECONSTRUCTION(O)

NO

Item#: 3-110.40 Parent#: 3-110.00 Length 1.54

Plan Year: 2020 Parent Year: 2020

FUND	РН	2024	2025	2026	2027	2028	2029	2030	Phase Total
SPP	R	\$770,000	\$0	\$0	\$0	\$0	\$0	\$0	\$770,000
SPP	U	\$0	\$435,000	\$0	\$0	\$0	\$0	\$0	\$435,000
SPP	С	\$0	\$0	\$0	\$4,665,000	\$0	\$0	\$0	\$4,665,000
FY TOT	AL:	\$770,000	\$435,000	\$0	\$4,665,000	\$0	\$0	\$0	\$5,870,000

NO

US-68 Warren

From MP 16.850 To 17.300

On NHS Description:

CONSTRUCT LEFT AND RIGHT TURN LANES FROM US 68/KY 80 ONTO FRED MADISON

ROAD AT APPROXIMATELY THE 17.1

MILEPOINT. (2020BOP)

Type of Work: SAFETY

Bridge ID:

Item#: 3-166.00 Parent#: 99-391.07 Length

Plan Year: 2022 Parent Year: 2022 0.45

FUND	РН	2024	2025	2026	2027	2028	2029	2030	Phase Total
STPF	С	\$1,600,000	\$0	\$0	\$0	\$0	\$0	\$0	\$1,600,000
FY TOT	AL:	\$1,600,000	\$0	\$0	\$0	\$0	\$0	\$0	\$1,600,000

NO

KY-622 Warren

From MP 6.454 To 6.895

On NHS Description:

RECONSTRUCT KY 622 (PLANO RD) TO ELIMINATE TWO RIGHT-ANGLE CURVES.

(2022CCR)

Type of Work: RECONSTRUCTION

Item#: Plan Year: 3-182.00 Parent#: 2022 Parent Year: 3-182.00 Length

2022 0.44 Bridge ID:

FUND	РН	2024	2025	2026	2027	2028	2029	2030	Phase Total
SPP	R	\$2,630,000	\$0	\$0	\$0	\$0	\$0	\$0	\$2,630,000
SPP	U	\$0	\$2,140,000	\$0	\$0	\$0	\$0	\$0	\$2,140,000
SPP	С	\$0	\$0	\$3,490,000	\$0	\$0	\$0	\$0	\$3,490,000
FY TOT	AL:	\$2,630,000	\$2,140,000	\$3,490,000	\$0	\$0	\$0	\$0	\$8,260,000

NO

Warren KY-884 From MP 7.302 To 8.622

On NHS Description:

THREE SPRINGS ROAD EXTENSION FROM FLEALAND TO THE NATCHER PARKWAY

INCLUDING BRIDGE OVER PARKWAY. (14CCN)(18CCN) (2020CCR) (2022CCR)

Type of Work: MINOR WIDENING(O)

Item#: 3-8818.00 Parent#: 3-8818.00

Plan Year: 2014 Parent Year:

Length 2014 1.32

FUND	РΗ	2024	2025	2026	2027	2028	2029	2030	Phase Total
SPP	С	\$0	\$8,840,000	\$0	\$0	\$0	\$0	\$0	\$8,840,000
FY TOT	AL:	\$0	\$8,840,000	\$0	\$0	\$0	\$0	\$0	\$8,840,000

NO

US-31-W Warren

From MP 0.000 To 4.258

On NHS Description:

WIDEN US-31W FROM WARREN/SIMPSON

COUNTY LINE TO BUCHANON PARK. (14CCN)

(2020CCN) (2022CCR)

Type of Work: MINOR WIDENING(O)

Item#: Plan Year:

3-8853.00 Parent#: 2014 Parent Year: 3-8853.00 Length 2014 4.26

Bridge ID:

FUND	РН	2024	2025	2026	2027	2028	2029	2030	Phase Total
SPP	U	\$0	\$4,290,000	\$0	\$0	\$0	\$0	\$0	\$4,290,000
SPP	С	\$0	\$0	\$14,240,000	\$0	\$0	\$0	\$0	\$14,240,000
FY TOT	AL:	\$0	\$4,290,000	\$14,240,000	\$0	\$0	\$0	\$0	\$18,530,000

NO

Warren KY-234

From MP 7.878 To 9.625

On NHS Description:

MAJOR WIDENING/RECONSTRUCTION OF CEMETERY ROAD (KY-234) FROM FOUNTAIN TRACE TO ROGER PORTER ROAD (MP 7.878

TO MP 9.625).(14CCN) (2020CCN) (2022CCR) MAJOR WIDENING(O)

Type of Work:

Item#: Plan Year:

FY TOTAL:

3-8854.00 Parent#:

2014 Parent Year:

\$0

3-8854.00 Length 2014

1.75

Bridge ID:

FUND	РН	2024	2025	2026	2027	2028	2029	2030	Phase Total
SPP	R	\$0	\$3,150,000	\$0	\$0	\$0	\$0	\$0	\$3,150,000
SPP	U	\$0	\$0	\$3,380,000	\$0	\$0	\$0	\$0	\$3,380,000
SPP	С	\$0	\$0	\$0	\$5,040,000	\$0	\$0	\$0	\$5,040,000

\$5,040,000

NO

US-31-W Warren

From MP 10.561 To 11.817

\$3,150,000

On NHS Description:

IMPROVE US-31W FROM CAMPBELL LANE (US-231) TO UNIVERSITY BOULEVARD (US-231X). (14CCN)(16CCR)(18CCR)

\$0

\$11,570,000

\$0

(2020CCR) (2022CCR)

Type of Work:

\$0

Item#:

Item#:

3-8857.00 Parent#:

3-8857.00

Length

\$3,380,000

Bridge ID:

MAJOR WIDENING

Plan Year: 2014 Parent Year: 2014 1.26

FUND	РΗ	2024	2025	2026	2027	2028	2029	2030	Phase Total
SPP	С	\$0	\$0	\$0	\$4,820,000	\$0	\$0	\$0	\$4,820,000
FY TOT	AL:	\$0	\$0	\$0	\$4,820,000	\$0	\$0	\$0	\$4,820,000

NO

Warren

US-31-W

3-8904.10 Parent#:

From MP 13.698 To 14.250

On NHS Description:

WIDEN US 31W FROM PARK AVENUE TO FAIRVIEW AVENUE MP 13.7-14.25. (18CCN)

(2020CCR)

Type of Work: MINOR WIDENING

Bridge ID:

3-8904.10 Length Plan Year: 2018 Parent Year: 2018 0.55

FUND	РН	2024	2025	2026	2027	2028	2029	2030	Phase Total
SPP	U	\$0	\$4,160,000	\$0	\$0	\$0	\$0	\$0	\$4,160,000
SPP	С	\$0	\$0	\$2,810,000	\$0	\$0	\$0	\$0	\$2,810,000
FY TOT	AL:	\$0	\$4,160,000	\$2,810,000	\$0	\$0	\$0	\$0	\$6,970,000

NO

US-31-W Warren

From MP 20.904 To 22.490

On NHS Description:

IMPROVE MOBILITY AND REDUCE CONGESTION ON US-31W FROM US-68 TO

MIZPAH. (16CCN) (2020CCR)

MAJOR WIDENING Type of Work:

Item#:

3-8905.00 Parent#:

3-8905.00 Length Bridge ID:

2016 Parent Year: Plan Year: 2016 1.59

FUND	РН	2024	2025	2026	2027	2028	2029	2030	Phase Total
STP1	С	\$0	\$5,760,000	\$0	\$0	\$0	\$0	\$0	\$5,760,000
FY TOT	AL:	\$0	\$5,760,000	\$0	\$0	\$0	\$0	\$0	\$5,760,000

NO

KY-242 Warren

From MP 3.800 To 3.950

On NHS Description:

ADD LEFT TURNING LANE ON KY 242 INTO RICHPOND ELEMENTARY SCHOOL AT MP 3.8

TO 3.95(18CCN)

Type of Work: SAFETY(P)

Item#:

3-80005.00 Parent#:

3-80005.00 Length Bridge ID:

Plan Year: 2018 Parent Year: 2018 0.15

FUND	РН	2024	2025	2026	2027	2028	2029	2030	Phase Total
SPP	С	\$280,000	\$0	\$0	\$0	\$0	\$0	\$0	\$280,000
FY TOT	AL:	\$280,000	\$0	\$0	\$0	\$0	\$0	\$0	\$280,000

KY-3225 Warren

From MP 0.000 To 1.000

On NHS Description:

SAFETY IMPROVEMENTS AND

REHABILITATION ON KY-3225. KEEP NO EXISTING FOOTPRINT BY REPLACING CURBLINE IN SAME LOCATION FROM MP 0

TO MP 1(18CCN) (2022CCR)

Type of Work: SAFETY(P)

Item#: Plan Year: 3-80051.00 Parent#:

2018 Parent Year:

3-80051.00 2018

Length 1.00

Bridge ID:

FUND	РΗ	2024	2025	2026	2027	2028	2029	2030	Phase Total
SPP	R	\$1,230,000	\$0	\$0	\$0	\$0	\$0	\$0	\$1,230,000
SPP	U	\$110,000	\$0	\$0	\$0	\$0	\$0	\$0	\$110,000
SPP	С	\$0	\$0	\$1,350,000	\$0	\$0	\$0	\$0	\$1,350,000
FY TOT	AL:	\$1,340,000	\$0	\$1,350,000	\$0	\$0	\$0	\$0	\$2,690,000

Warren

KY-234

From MP 11.900 To 12.400

On NHS Description:

NO

WIDEN KY-234 FROM MP 11.9 TO 12.4.

IMPROVEMENTS MAY INCLUDE A ROUNDABOUT, TURN LANE, AND A SIGNAL

AT HAMPTON DR. (18CCN) (2022CCR)

Type of Work: MINOR WIDENING(O)

Item#: Plan Year: 3-80052.00 Parent#:

2018 Parent Year:

3-80052.00 2018

Length 0.50

Bridge ID:

FUND	РН	2024	2025	2026	2027	2028	2029	2030	Phase Total
SPP	R	\$220,000	\$0	\$0	\$0	\$0	\$0	\$0	\$220,000
SPP	U	\$0	\$1,760,000	\$0	\$0	\$0	\$0	\$0	\$1,760,000
SPP	С	\$0	\$0	\$1,710,000	\$0	\$0	\$0	\$0	\$1,710,000
FY TOT	AL:	\$220,000	\$1,760,000	\$1,710,000	\$0	\$0	\$0	\$0	\$3,690,000

CS-1432 Warren CR-1704-X Warren Warren CS-2281

From MP 1.036 To 1.541 From MP 0.000 To 0.879

From MP 0.570 To 0.943

On NHS Description:

NO

REDUCE CONGESTION AND INCREASE SAFETY ON CAVE MILL ROAD/DISHMAN LANE FROM THE END OF THE THREE-LANE SECTION NEAR RAINTREE DRIVE (MP 0.570)

JUST EAT OF GRIDER POND ROAD.

(2022CCN)

Type of Work: CONGESTION MITIGTN(O)

Item#: Plan Year: 3-80201.00 Parent#:

3-80201.00 2022 Parent Year: 1.76

2022

Length

FUND	РΗ	2024	2025	2026	2027	2028	2029	2030	Phase Total
SPP	R	\$0	\$6,500,000	\$0	\$0	\$0	\$0	\$0	\$6,500,000
SPP	U	\$0	\$0	\$6,200,000	\$0	\$0	\$0	\$0	\$6,200,000
SPP	С	\$0	\$0	\$0	\$0	\$12,400,000	\$0	\$0	\$12,400,000
FY TOT	AL:	\$0	\$6,500,000	\$6,200,000	\$0	\$12,400,000	\$0	\$0	\$25,100,000

NO

From MP 22.489 To 23.239

On NHS Description: IMPROVE MOBILITY AND REDUCE

CONGESTION ON US-31W FROM MIZPAH

ROAD TO FREEPORT ROAD (2022CCN)

Type of Work: CONGESTION MITIGTN(O)

Bridge ID: Item#: 3-80203.00 Parent#: 3-80203.00 Length

Plan Year: 2022 Parent Year: 2022 0.75

US-31-W

Warren

FUND	РН	2024	2025	2026	2027	2028	2029	2030	Phase Total
SPP	R	\$2,000,000	\$0	\$0	\$0	\$0	\$0	\$0	\$2,000,000
SPP	U	\$1,000,000	\$0	\$0	\$0	\$0	\$0	\$0	\$1,000,000
SPP	С	\$0	\$3,000,000	\$0	\$0	\$0	\$0	\$0	\$3,000,000
FY TOT	AL:	\$3,000,000	\$3,000,000	\$0	\$0	\$0	\$0	\$0	\$6,000,000

Warren CR-1060 From MP 0.000 To 2.656 On NHS Description: IMPROVE CONNECTIVITY TO TRANSPARK.

> (2022CCN) NO

> > Type of Work: TRANSP ENHANCEMENT(P)

Length Item#: 3-80204.00 Parent#: 3-80204.00 Bridge ID:

Plan Year: 2022 Parent Year: 2022 2.66

FUND PH 2024 2025 2026 2027 2028 2029 2030 **Phase Total** SPP С \$6,900,000 \$0 \$0 \$0 \$0 \$0 \$0 \$6,900,000 \$6,900,000 \$6,900,000 **FY TOTAL:** \$0 \$0 \$0 \$0 \$0 \$0

KY-101 From MP 7.550 To 8.200 Warren On NHS Description: CONSTRUCT A TWO-LANE ROUNDABOUT AT THE INTERSECTION OF KY 101 AND THE I-65 NO

SOUTHBOUND ENTRANCE AND EXIT RAMPS IN SMITHS GROVE. WIDEN THE EXISTING I-65 SOUTHBOUND EXIT RAMP TO TWO LANES AND EXTEND THE BEGINNING POINT IF THE RAMP APPROXIMATELY FIVE-HUNDRED TO ONE-THOUSAND FEET NORTH. WIDEN APPROXIMATELY FIVE HUNDRED FEET OF EXISTING KY 101 FROM THE NEW ROUNDABOUT NORTH TOWARDS SMITHS GROVE IF REQUIRED BY DESIGN. (2022CCN)

Type of Work: MINOR WIDENING(O)

3-80214.00 Parent#: 3-80214.00 Bridge ID: Item#: Length

Plan Year: 2022 Parent Year: 2022 0.65

FUND	РΗ	2024	2025	2026	2027	2028	2029	2030	Phase Total
SPP	R	\$0	\$0	\$1,000,000	\$0	\$0	\$0	\$0	\$1,000,000
SPP	U	\$0	\$0	\$1,000,000	\$0	\$0	\$0	\$0	\$1,000,000
SPP	С	\$0	\$0	\$0	\$0	\$7,500,000	\$0	\$0	\$7,500,000
FY TOT	AL:	\$0	\$0	\$2,000,000	\$0	\$7,500,000	\$0	\$0	\$9,500,000

Washington **KY-555** From MP 0.000 To 8.700 On NHS Description: IMPROVE MOBILITY ON THE KY 555 YES

HEARTLAND PARKWAY CORRIDOR FROM

US 150X (MP 0.00) TO KY 53 (MP 8.7) (2022CCN)

Type of Work: AIR QUALITY(P)

Item#: 4-164.10 Parent#: 4-164.10 Length **Bridge ID:** Plan Year: 2022 Parent Year: 2022 8.70

FUND	РΗ	2024	2025	2026	2027	2028	2029	2030	Phase Total
STPF	D	\$1,300,000	\$0	\$0	\$0	\$0	\$0	\$0	\$1,300,000
STPF	R	\$0	\$500,000	\$0	\$0	\$0	\$0	\$0	\$500,000
STPF	U	\$0	\$1,300,000	\$0	\$0	\$0	\$0	\$0	\$1,300,000
STPF	С	\$0	\$0	\$5,000,000	\$10,000,000	\$5,800,000	\$0	\$0	\$20,800,000
FY TOT	AL:	\$1,300,000	\$1,800,000	\$5,000,000	\$10,000,000	\$5,800,000	\$0	\$0	\$23,900,000

YES

Length

Washington KY-555 From MP 8.643 To 14.639

On NHS Description: IMPROVE MOBILITY ON THE KY 555

HEARTLAND PARKWAY CORRIDOR FROM KY

53 TO BLUEGRASS PARKWAY (2022CCN)

Type of Work: AIR QUALITY(P)

Bridge ID:

Item#: 4-164.20 Parent#: 4-164.20

Plan Year: 2022 Parent Year: 2022 6.00

FUND	РН	2024	2025	2026	2027	2028	2029	2030	Phase Total
STPF	D	\$1,500,000	\$0	\$0	\$0	\$0	\$0	\$0	\$1,500,000
STPF	R	\$0	\$2,100,000	\$0	\$0	\$0	\$0	\$0	\$2,100,000
STPF	U	\$0	\$0	\$0	\$4,430,000	\$0	\$0	\$0	\$4,430,000
STPF	С	\$0	\$0	\$0	\$0	\$7,000,000	\$12,720,000	\$0	\$19,720,000
FY TOT	AL:	\$1,500,000	\$2,100,000	\$0	\$4,430,000	\$7,000,000	\$12,720,000	\$0	\$27,750,000

NO

From MP 0.426 To 2.500 Washington US-150

On NHS Description: IMPROVE SAFETY, MOBILITY, AND

GEOMETRICS ALONG US-150 FROM WEST OF OLD FREDERICKTOWN-BARDSTOWN ROAD (KY-1872) THROUGH GRUNDY HOME

CURVE TO MAYFIELD LN (CR-1336). (2016BOP) (2020CCR)(D-AUTH UNDER 4-396)

(2022CCR)

Type of Work: RECONSTRUCTION

Item#: 4-396.00 4-396.20 Parent#: Length

Plan Year: 2018 Parent Year: 2018 2.07

FUND	РН	2024	2025	2026	2027	2028	2029	2030	Phase Total
STPF	С	\$0	\$0	\$5,000,000	\$12,500,000	\$0	\$0	\$0	\$17,500,000
FY TOT	AL:	\$0	\$0	\$5,000,000	\$12,500,000	\$0	\$0	\$0	\$17,500,000

NO

US-150 Washington From MP 2.500 To 6.560 On NHS Description:

Bridge ID:

Bridge ID:

ADDRESS SAFETY, MOBILITY, AND GEOMETRIC ISSUES ALONG US 150 IN

WASHINGTON COUNTY FROM 0.7 MILES EAST OF GRUNDY HOME ROAD (MILEPOINT 2.50) TO US 150X (MP 6.557) AT THE OLD ST.

CATHERINE'S COLLEGE. (2016BOP)

(2022CCN)

Type of Work: AIR QUALITY(P)

4-396.30 Parent#: Item# 4-396.00 Length

Plan Year: 2022 Parent Year: 2022 4.06

FUND	РН	2024	2025	2026	2027	2028	2029	2030	Phase Total
STPF	D	\$750,000	\$0	\$0	\$0	\$0	\$0	\$0	\$750,000
STPF	R	\$0	\$0	\$1,000,000	\$0	\$0	\$0	\$0	\$1,000,000
STPF	U	\$0	\$0	\$0	\$1,500,000	\$0	\$0	\$0	\$1,500,000
STPF	С	\$0	\$0	\$0	\$0	\$0	\$8,000,000	\$0	\$8,000,000
FY TOT	AL:	\$750,000	\$0	\$1,000,000	\$1,500,000	\$0	\$8,000,000	\$0	\$11,250,000

NO

From MP 4.479 To 4.700 Wayne KY-1275

On NHS Description:

IMPROVE CURVE ON KY 1275 AT KY 833/ ROGERS GROVE ROAD AND RESURFACE FROM KY 1275 FROM BELL LANE TO KY 833/

ROGERS GROVE ROAD(18CCN) (2020CCR)

Type of Work: SAFETY(P)

Bridge ID: Item#: 8-80005.00 Parent#: 8-80005.00 Length

Plan Year: 2018 Parent Year: 2018 0.22

FUND	РΗ	2024	2025	2026	2027	2028	2029	2030	Phase Total
SPP	R	\$3,500	\$0	\$0	\$0	\$0	\$0	\$0	\$3,500
SPP	U	\$60,000	\$0	\$0	\$0	\$0	\$0	\$0	\$60,000
SPP	С	\$0	\$210,000	\$0	\$0	\$0	\$0	\$0	\$210,000
FY TOT	AL:	\$63,500	\$210,000	\$0	\$0	\$0	\$0	\$0	\$273,500

NO

Wayne **KY-1275**

From MP 4.000 To 4.479

On NHS Description:

REDUCE CONGESTION AND IMPROVE SAFETY, CAPACITY, AND MOBILITY ALONG

KY 1275, INCLUDING SIDEWALKS, FROM KY 90 TO BELL LANE. (18CCN) (2020CCR)

(2022CCR)

Type of Work: MAJOR WIDENING(O)

Item#: 8-80006.00 Parent#: 8-80006.00 Length

Plan Year:

Bridge ID:

2018 Parent Year: 2018 0.48

FUND	РΗ	2024	2025	2026	2027	2028	2029	2030	Phase Total
STP2	R	\$0	\$210,000	\$0	\$0	\$0	\$0	\$0	\$210,000
STP2	U	\$0	\$540,000	\$0	\$0	\$0	\$0	\$0	\$540,000
STP2	С	\$0	\$0	\$0	\$3,240,000	\$0	\$0	\$0	\$3,240,000
FY TOT	AL:	\$0	\$750,000	\$0	\$3,240,000	\$0	\$0	\$0	\$3,990,000

NO

Wayne

KY-90

From MP 12.931 To 15.617

On NHS Description:

REDUCE CONGESTION AND IMPROVES SAFETY, CAPACITY AND MOBILITY OF KY 90

BETWEEN KY 90X/KY 1275 AND KY 3106

(2020CCN) (2022CCR)

Type of Work:

CONGESTION MITIGTN(O)

Item#: 8-80105.00 Parent#: 8-80105.00 Length

Plan Year:

2020 Parent Year:

2020 2.69

Bridge ID:

FUND	РН	2024	2025	2026	2027	2028	2029	2030	Phase Total
SPP	R	\$0	\$5,250,000	\$0	\$0	\$0	\$0	\$0	\$5,250,000
SPP	U	\$0	\$0	\$2,600,000	\$0	\$0	\$0	\$0	\$2,600,000
SPP	С	\$0	\$0	\$0	\$19,600,000	\$0	\$0	\$0	\$19,600,000
FY TOT	AL:	\$0	\$5,250,000	\$2,600,000	\$19,600,000	\$0	\$0	\$0	\$27,450,000

NO

KY-90-X Wayne KY-92 Wayne

From MP 1.264 To 1.327

From MP 8.860 To 9.380

On NHS Description:

ADDRESS SAFETY, MOBILITY, AND

CONNECTIVITY BY RELOCATING ALONG KY 92 IN MONTICELLO BETWEEN LOCUST ST AND ELK SPRINGS CREEK RD (2020CCN)

(2022CCR)

Type of Work: MAJOR WIDENING

Bridge ID:

Item#: Plan Year: 8-80108.00 Parent#: 2020 Parent Year: 8-80108.00

Length

2020 0.58

FUND	РН	2024	2025	2026	2027	2028	2029	2030	Phase Total
SPP	R	\$0	\$1,160,000	\$0	\$0	\$0	\$0	\$0	\$1,160,000
SPP	U	\$0	\$420,000	\$0	\$0	\$0	\$0	\$0	\$420,000
SPP	С	\$0	\$0	\$1,300,000	\$0	\$0	\$0	\$0	\$1,300,000
FY TOT	AL:	\$0	\$1,580,000	\$1,300,000	\$0	\$0	\$0	\$0	\$2,880,000

NO

Webster **KY-138**

From MP 10.439 To 10.727

On NHS Description:

RECONSTRUCT BETWEEN KY 120 AND RR BRIDGE AT SLAUGHTERS TO ALLEVIATE

FLOODING. (12CCR)(18CCN) (2020CCR)

(2022CCR)

Type of Work: RECONSTRUCTION(O)

Item#: Plan Year: 2-228.00 Parent#: 2012 Parent Year: 2-228.00

Length 2012 0.29

FUND	РН	2024	2025	2026	2027	2028	2029	2030	Phase Total
SPP	D	\$200,000	\$0	\$0	\$0	\$0	\$0	\$0	\$200,000
SPP	R	\$0	\$110,000	\$0	\$0	\$0	\$0	\$0	\$110,000
SPP	U	\$0	\$260,000	\$0	\$0	\$0	\$0	\$0	\$260,000
SPP	С	\$0	\$0	\$1,360,000	\$0	\$0	\$0	\$0	\$1,360,000
FY TOT	AL:	\$200,000	\$370,000	\$1,360,000	\$0	\$0	\$0	\$0	\$1,930,000

Whitley KY-92 From MP 9.700 To 10.300

On NHS Description:

NO

RECONFIGURE EXISTING INTERSECTION OF KY 92 AND PENNY LANE TO IMPROVE SAFETY ALONG AT INTERSECTION. CONSTRUCT NEW CONNECTOR ROAD BETWEEN KY 92 AND PENNY LANE. RECONFIGURE TRAFFIC OPERATION ALONG

PENNY LANE BETWEEN KY 92 AND NEW

CONNECTOR ROAD (2022CCN)

Type of Work: SAFETY(P)

Bridge ID:

Item#:	11-80264.00	Parent#:	11-80264.00	Length	
Plan Year:	2022	Parent Year:	2022	0.60	

FUND	РН	2024	2025	2026	2027	2028	2029	2030	Phase Total
SPP	R	\$0	\$0	\$1,610,000	\$0	\$0	\$0	\$0	\$1,610,000
SPP	U	\$0	\$0	\$140,000	\$0	\$0	\$0	\$0	\$140,000
SPP	С	\$0	\$0	\$0	\$1,400,000	\$0	\$0	\$0	\$1,400,000
FY TOT	AL:	\$0	\$0	\$1,750,000	\$1,400,000	\$0	\$0	\$0	\$3,150,000

Wolfe KY-15 From MP 13.600 To 18.704

10-212.00 Parent#:

On NHS Description:

MINOR WIDENING TO IMPROVE

NO

REDUNDANCY OF REGIONAL TRAVEL.

Type of Work:

Bridge ID:

Item#: 10-177.00 Parent#: 10-177.00 Length Plan Year: 2022 Parent Year: 2022 5.10

FUND	РΗ	2024	2025	2026	2027	2028	2029	2030	Phase Total
PROT	R	\$0	\$0	\$0	\$290,000	\$0	\$0	\$0	\$290,000
PROT	U	\$0	\$0	\$0	\$560,000	\$0	\$0	\$0	\$560,000
PROT	С	\$0	\$0	\$0	\$0	\$0	\$4,960,000	\$0	\$4,960,000
FY TOT	AL:	\$0	\$0	\$0	\$850,000	\$0	\$4,960,000	\$0	\$5,810,000

NO

Wolfe **KY-191**

Item#:

From MP 4.765 To 4.965

10-212.00

On NHS Description:

IMPROVE THE KY-191 AND KY-1812

INTERSECTION. RECONSTRUCTION(O)

MINOR WIDENING

Type of Work:

Bridge ID:

Plan Year: 2018 Parent Year: 2018 0.20

Length

FUND	PH	2024	2025	2026	2027	2028	2029	2030	Phase Total
STP2	R	\$120,000	\$0	\$0	\$0	\$0	\$0	\$0	\$120,000
STP2	U	\$120,000	\$0	\$0	\$0	\$0	\$0	\$0	\$120,000
STP2	С	\$0	\$1,030,000	\$0	\$0	\$0	\$0	\$0	\$1,030,000
FY TOT	AL:	\$240,000	\$1,030,000	\$0	\$0	\$0	\$0	\$0	\$1,270,000

Woodford US-60 From MP 11.238 To 12.612

On NHS Description: YES

IMPROVE US 60 (VERSAILLES ROAD) FROM THE BLUEGRASS PARKWAY/HUNTERTOWN

PIKE TO PISGAH PIKE.

Type of Work: MAJOR WIDENING

7-117.00 Parent#: Item#: Plan Year:

2006 Parent Year:

7-117.00 Length 2006 1.37

FUND	РН	2024	2025	2026	2027	2028	2029	2030	Phase Total
NH	R	\$0	\$0	\$230,000	\$0	\$0	\$0	\$0	\$230,000
NH	U	\$0	\$0	\$1,380,000	\$0	\$0	\$0	\$0	\$1,380,000
NH	С	\$0	\$0	\$0	\$0	\$2,940,000	\$0	\$0	\$2,940,000
FY TOT	AL:	\$0	\$0	\$1,610,000	\$0	\$2,940,000	\$0	\$0	\$4,550,000

YES

From MP 9.380 To 9.700

On NHS Description:

Bridge ID:

ACCESS MANAGEMENT IMPROVEMENTS ON

US 60 FROM LEXINGTON ROAD AT

WOODFORD FEED TO MARSAILLES DRIVE (MP 9.38 TO MP 9.70).(16CCN)(18CCN)

(2022CCR)

Type of Work: CONGESTION MITIGATION

7-8905.00 Parent#: 7-8905.00 Length

Item#: Plan Year: 2016 Parent Year: 2016 0.32

Woodford

US-60

FUND	РН	2024	2025	2026	2027	2028	2029	2030	Phase Total
SPP	R	\$1,000,000	\$0	\$0	\$0	\$0	\$0	\$0	\$1,000,000
SPP	U	\$0	\$780,000	\$0	\$0	\$0	\$0	\$0	\$780,000
SPP	С	\$0	\$0	\$2,250,000	\$0	\$0	\$0	\$0	\$2,250,000
FY TOT	AL:	\$1,000,000	\$780,000	\$2,250,000	\$0	\$0	\$0	\$0	\$4,030,000

NO

Woodford KY-1659 From MP 6.960 To 7.460 On NHS Description:

Bridge ID:

RECONSTRUCT MCCRACKEN PIKE (KY-1659) ON A NEW HORIZONTAL ALIGNMENT TO MINIMIZE PEDESTRIAN AND VEHICLE CONFLICTS NEAR WOODFORD RESERVE DISTILLERY (ROW TO BE PROVIDED BY

COUNTY) (2022CCN)

Type of Work: RECONSTRUCTION(O)

Item#: 7-80200.00 Parent#: 7-80200.00 Length

Plan Year: 2022 Parent Year: 2022 0.50

FUND	РН	2024	2025	2026	2027	2028	2029	2030	Phase Total
SPP	U	\$300,000	\$0	\$0	\$0	\$0	\$0	\$0	\$300,000
SPP	С	\$0	\$1,530,000	\$0	\$0	\$0	\$0	\$0	\$1,530,000
FY TOT	AL:	\$300,000	\$1,530,000	\$0	\$0	\$0	\$0	\$0	\$1,830,000

From MP 6.496 To 6.700 Woodford US-62 On NHS Description: **RECONSTRUCT INTERSECTION AT US 62** (ROSE HILL AVE & TYRONE PK) AND KY 1964 NO

(CLIFTON RD) IN VERSAILLES (2022CCN)

RECONSTRUCTION(O) Type of Work:

7-80252.00 Bridge ID: Item#: 7-80252.00 Parent#: Length Plan Year: 2022 Parent Year: 2022 0.20

FUND	РН	2024	2025	2026	2027	2028	2029	2030	Phase Total
SPP	D	\$0	\$350,000	\$0	\$0	\$0	\$0	\$0	\$350,000
SPP	R	\$0	\$0	\$500,000	\$0	\$0	\$0	\$0	\$500,000
SPP	U	\$0	\$0	\$0	\$1,000,000	\$0	\$0	\$0	\$1,000,000
SPP	С	\$0	\$0	\$0	\$0	\$2,000,000	\$0	\$0	\$2,000,000
FY TOT	AL:	\$0	\$350,000	\$500,000	\$1,000,000	\$2,000,000	\$0	\$0	\$3,850,000



"ZVARIOUS" PROJECTS LISTING

On NHS Description:

Bridge ID:

BRIDGE REPAIRS ON VARIOUS BRIDGES

FOR FY 2024 THROUGH FY 2030.

Type of Work: AM-BRIDGE (P)

Item#:

Statewide

99-65.19 Parent#:

99-65.19 Length

Plan Year: 2016 Parent Year:

2016

FUND	РН	2024	2025	2026	2027	2028	2029	2030	Phase Total
BRO	С	\$5,000,000	\$5,000,000	\$5,000,000	\$5,000,000	\$5,000,000	\$5,000,000	\$5,000,000	\$35,000,000
FY TOT	AL:	\$5,000,000	\$5,000,000	\$5,000,000	\$5,000,000	\$5,000,000	\$5,000,000	\$5,000,000	\$35,000,000

Statewide On NHS Description: BRIDGE REPAIRS ON VARIOUS BRIDGES

FOR FY 2024 THROUGH FY 2030.

Type of Work: AM-BRIDGE (P)

Item#:

99-65.20 Parent#:

99-65.20 Length Bridge ID:

Plan Year: 2018 Parent Year: 2018

FUND PH 2024 2025 2026 2027 2028 2029 2030 **Phase Total** \$2,000,000 BRX С \$3,000,000 \$2,000,000 \$2,000,000 \$1,000,000 \$1,000,000 \$1,000,000 \$12,000,000 \$1,000,000 **FY TOTAL:** \$3,000,000 \$2,000,000 \$2,000,000 \$2,000,000 \$1,000,000 \$1,000,000 \$12,000,000

Statewide On NHS Description: BRIDGE REPAIRS ON VARIOUS OFF SYSTEM

BRIDGES FOR FY 2024 THROUGH FY 2030.

Type of Work: AM-BRIDGE (P)

Item#: Plan Year:

99-65.21 Parent#:

2018 Parent Year:

99-65.21 Length

2018

Bridge ID:

FUND	РН	2024	2025	2026	2027	2028	2029	2030	Phase Total
BRZ	С	\$2,000,000	\$1,000,000	\$1,000,000	\$1,000,000	\$1,000,000	\$1,000,000	\$1,000,000	\$8,000,000
FY TOT	AL:	\$2,000,000	\$1,000,000	\$1,000,000	\$1,000,000	\$1,000,000	\$1,000,000	\$1,000,000	\$8,000,000

Statewide On NHS Description: BRIDGE REPAIRS ON VARIOUS BRIDGES

FOR FY 2024-2030. (FBP PROGRAM)

AM-BRIDGE (P) Type of Work:

Item#: Plan Year: 99-65.22 Parent#:

2022 Parent Year:

99-65.21 2022

Length

Length

Bridge ID:

Bridge ID:

Bridge ID:

FUND	РН	2024	2025	2026	2027	2028	2029	2030	Phase Total
FBP	С	\$5,000,000	\$5,000,000	\$5,000,000	\$5,000,000	\$5,000,000	\$5,000,000	\$5,000,000	\$35,000,000
FY TOT	AL:	\$5,000,000	\$5,000,000	\$5,000,000	\$5,000,000	\$5,000,000	\$5,000,000	\$5,000,000	\$35,000,000

Statewide BRIDGE REPAIRS ON VARIOUS BRIDGES On NHS Description:

FOR FY 2022-2028. (FBP2 PROGRAM)

AM-BRIDGE (P) Type of Work:

Item#: 99-65.23 Parent#: 99-65.22

Plan Year: 2022 Parent Year: 2022

FUND PH 2024 2025 2026 2027 2028 2029 2030 **Phase Total** FBP2 С \$2,000,000 \$2,000,000 \$2,000,000 \$2,000,000 \$2,000,000 \$2,000,000 \$2,000,000 \$14,000,000 **FY TOTAL:** \$2,000,000 \$2,000,000 \$2,000,000 \$2,000,000 \$2,000,000 \$2,000,000 \$2,000,000 \$14,000,000

Statewide 'ITS' AND 'TSMO' ACTIVITIES ON VARIOUS On NHS Description:

NHS ROUTES IN KENTUCKY FOR FY 2024

THROUGH FY 2030.

Type of Work: ITS(P)

Item#: 99-66.19 99-66.19 Parent#: Length

Plan Year: 2018 Parent Year: 2018

FUND	РΗ	2024	2025	2026	2027	2028	2029	2030	Phase Total
NH	С	\$5,000,000	\$5,000,000	\$5,000,000	\$5,000,000	\$5,000,000	\$5,000,000	\$5,000,000	\$35,000,000
FY TOT	AL:	\$5,000,000	\$5,000,000	\$5,000,000	\$5,000,000	\$5,000,000	\$5,000,000	\$5,000,000	\$35,000,000

Statewide On NHS Description: TRANSPORTATION SYSTEMS MANAGEMENT

AND OPERATIONS (TSMO) ACTIVITIES ON VARIOUS ROUTES FOR FY-2024 THROUGH

FY 2030.

Type of Work: ITS(P)

99-66.21 Parent#: 99-66.00 Length Bridge ID:

Plan Year: 2022 Parent Year: 2022

Item#:

2024 2025 2027 2028 2029 2030 FUND PH 2026 **Phase Total** SPP С \$2,000,000 \$2,000,000 \$2,000,000 \$2,000,000 \$2,000,000 \$2,000,000 \$2,000,000 \$14,000,000 \$2,000,000 \$2,000,000 \$2,000,000 \$2,000,000 \$2,000,000 \$14,000,000 **FY TOTAL:** \$2,000,000 \$2,000,000

Statewide On NHS Description: STATEWIDE TRANSPORTATION

ALTERNATIVES PROGRAM FOR FY 2024

THROUGH FY 2030

Type of Work: TRANSP ENHANCEMENT(P)

Item#: 99-195.16 Parent#: 99-195.16 Length

Plan Year: 2008 Parent Year: 2008

FUND	РН	2024	2025	2026	2027	2028	2029	2030	Phase Total
TAP	С	\$11,900,000	\$12,100,000	\$12,300,000	\$12,300,000	\$12,300,000	\$12,300,000	\$12,300,000	\$85,500,000
FY TOT	AL:	\$11,900,000	\$12,100,000	\$12,300,000	\$12,300,000	\$12,300,000	\$12,300,000	\$12,300,000	\$85,500,000

Bridge ID:

Statewide On NHS Description: NON-ATTAINMENT AREAS STATEWIDE

CMAQ FUNDED PROJECTS FOR FY 2024

THROUGH FY 2030.

Type of Work: CONGESTION MITIGTN(O)

Item#: 99-219.18 Parent#: 99-219.18 Length Bridge ID:

Plan Year: 2014 Parent Year: 2014

2024 FUND PH 2025 2026 2027 2028 2029 2030 **Phase Total** С \$15,529,670 \$15,800,000 \$16,200,000 \$16,200,000 \$16,200,000 \$16,200,000 \$16,200,000 \$112,329,670 CM **FY TOTAL:** \$15,800,000 \$16,200,000 \$16,200,000 \$16,200,000 \$16,200,000 \$112,329,670 \$15,529,670 \$16,200,000

Statewide On NHS Description: PAVEMENT REHAB ON STATE (NON RS)

SYSTEM ROUTES IN KENTUCKY FOR FY

2024 THROUGH FY 2030.

Type of Work: AM-PAVEMENT (PRI)(P)

Item#: 99-224.14 Parent#: 99-224.14 Length Bridge ID:

Plan Year: 2016 Parent Year: 2016

FUND	РΗ	2024	2025	2026	2027	2028	2029	2030	Phase Total
STP5	С	\$5,000,000	\$5,000,000	\$5,000,000	\$5,000,000	\$5,000,000	\$5,000,000	\$5,000,000	\$35,000,000
FY TOT	AL:	\$5,000,000	\$5,000,000	\$5,000,000	\$5,000,000	\$5,000,000	\$5,000,000	\$5,000,000	\$35,000,000

Statewide On NHS Description: PROMOTING RESILIENT OPERATIONS FOR

TRANSFORMATIVE, EFFICIENT, AND COST SAVING TRANSPORTATION (PROTECT)

PROGRAM FORMULA FUNDS.

Type of Work: UNKNOWN

Item#: 99-239.00 Parent#: 99-239.00 Length Bridge ID:

Plan Year: 2022 Parent Year: 2022

FUND PH 2024 2025 2026 2027 2028 2029 2030 **Phase Total** \$148,340,000 PROT C \$26,900,000 \$5,000,000 \$19,580,000 \$33,130,000 \$7,150,000 \$23,450,000 \$33,130,000 FY TOTAL: \$26,900,000 \$5,000,000 \$7,150,000 \$19,580,000 \$33,130,000 \$23,450,000 \$33,130,000 \$148,340,000

Statewide

On NHS Description:

STATEWIDE CARBON REDUCTION

PROGRAM.

Type of Work: AIR QUALITY(P)

Item#: Plan Year: 99-244.00 Parent#:

2022 Parent Year:

99-244.00 Length

2022

Bridge ID:

FUND	PH	2024	2025	2026	2027	2028	2029	2030	Phase Total
CARB	С	\$28,000,000	\$28,500,000	\$29,130,000	\$29,130,000	\$29,130,000	\$29,130,000	\$29,130,000	\$202,150,000
FY TOT	AL:	\$28,000,000	\$28,500,000	\$29,130,000	\$29,130,000	\$29,130,000	\$29,130,000	\$29,130,000	\$202,150,000

Statewide

On NHS Description:

STATEWIDE ELECTRIC VEHICLE CHARGING

STATION PROGRAM

Type of Work: **IVHS**

Item#:

99-247.00 Parent#:

99-247.00 Length Bridge ID:

Plan Year: 2022 Parent Year: 2022

FUND	РН	2024	2025	2026	2027	2028	2029	2030	Phase Total
EV	С	\$13,800,000	\$13,800,000	\$13,800,000	\$13,800,000	\$13,800,000	\$13,800,000	\$13,800,000	\$96,600,000
FY TOT	AL:	\$13,800,000	\$13,800,000	\$13,800,000	\$13,800,000	\$13,800,000	\$13,800,000	\$13,800,000	\$96,600,000

Statewide

On NHS Description:

STATEWIDE BRIDGE INSPECTION FOR FY

2024 THROUGH FY 2030.

BRIDGE INSPECTION(P) Type of Work:

Item#: Plan Year: 99-327.16 Parent#:

99-327.16 2014 Parent Year: 2014

Length

Length

Bridge ID:

FUND	РΗ	2024	2025	2026	2027	2028	2029	2030	Phase Total
BRX	С	\$5,000,000	\$5,000,000	\$5,000,000	\$5,000,000	\$5,000,000	\$5,000,000	\$5,000,000	\$35,000,000
FY TOT	AL:	\$5,000,000	\$5,000,000	\$5,000,000	\$5,000,000	\$5,000,000	\$5,000,000	\$5,000,000	\$35,000,000

Statewide

Plan Year:

Item#:

On NHS Description:

STATEWIDE I-STATE ROUTES FOR FY 2024

THROUGH FY 2030.

Type of Work: AM-PAVEMENT (INT)(P)

Bridge ID:

FUND	РН	2024	2025	2026	2027	2028	2029	2030	Phase Total
NHPM	С	\$5,000,000	\$5,000,000	\$5,000,000	\$5,000,000	\$5,000,000	\$5,000,000	\$5,000,000	\$35,000,000
FY TOT	AL:	\$5,000,000	\$5,000,000	\$5,000,000	\$5,000,000	\$5,000,000	\$5,000,000	\$5,000,000	\$35,000,000

Statewide

On NHS Description:

STATEWIDE OFF-SYSTEM BRIDGE INSPECTION FOR FY 2024 THROUGH FY

2030.

Type of Work: BRIDGE INSPECTION(P)

Item#: Plan Year: 99-346.16 Parent#:

2014 Parent Year:

99-337.15 Parent#:

2014 Parent Year:

99-346.16 Length

2014

99-337.15

2014

FUND	РН	2024	2025	2026	2027	2028	2029	2030	Phase Total
BRZ	С	\$3,000,000	\$3,000,000	\$3,000,000	\$3,000,000	\$3,000,000	\$3,000,000	\$3,000,000	\$21,000,000
FY TOT	AL:	\$3,000,000	\$3,000,000	\$3,000,000	\$3,000,000	\$3,000,000	\$3,000,000	\$3,000,000	\$21,000,000

Statewide On NHS Description: RAILWAY-HIGHWAY CROSSINGS PROGRAM

ON VARIOUS ROUTES FOR FY 2024

THROUGH FY 2030.

Type of Work: SAFETY-RR PROTECTN(P)

Item#: 99-352.16 Parent#: 99-352.16 Length

Plan Year: 2014 Parent Year: 2014

FUND	РН	2024	2025	2026	2027	2028	2029	2030	Phase Total
RRP	С	\$3,750,000	\$2,850,000	\$0	\$0	\$1,600,000	\$4,000,000	\$4,000,000	\$16,200,000
FY TOT	AL:	\$3,750,000	\$2,850,000	\$0	\$0	\$1,600,000	\$4,000,000	\$4,000,000	\$16,200,000

Bridge ID:

Statewide On NHS Description: PAVEMENT REHABILITATION FOR VARIOUS

NHS ROUTES IN KENTUCKY FOR FY 2024

THROUGH FY 2030.

Type of Work: AM-PAVEMENT (PRI)(P)

Item#: 99-369.10 Parent#: 99-369.10 Length Bridge ID:

Plan Year: 2014 Parent Year: 2014

FUND F	РΗ	2024	2025	2026	2027	2028	2029	2030	Phase Total
NHPM	С	\$5,000,000	\$5,000,000	\$5,000,000	\$5,000,000	\$5,000,000	\$5,000,000	\$5,000,000	\$35,000,000
FY TOTA	۱L:	\$5,000,000	\$5,000,000	\$5,000,000	\$5,000,000	\$5,000,000	\$5,000,000	\$5,000,000	\$35,000,000

Statewide On NHS Description: OHIO RIVER BRIDGES FRACTURE CRITICAL

FOR FY 2024 THROGH FY 2030.

Type of Work: BRIDGE INSPECTION(P)

Item#: 99-388.10 Parent#: 99-388.10 Length Bridge ID:

Plan Year: 2014 Parent Year: 2014

FUND	PH	2024	2025	2026	2027	2028	2029	2030	Phase Total
BRX	С	\$4,000,000	\$4,000,000	\$4,000,000	\$4,000,000	\$4,000,000	\$4,000,000	\$4,000,000	\$28,000,000
FY TOT	ΓAL:	\$4,000,000	\$4,000,000	\$4,000,000	\$4,000,000	\$4,000,000	\$4,000,000	\$4,000,000	\$28,000,000

Statewide On NHS Description: STATEWIDE HIGHWAY PROJECT DESIGN

ACTIVITIES FOR FY 2024 THROUGH FY 2030.

Type of Work: DESIGN ENGINEERING(O)

Item#: 99-391.06 Parent#: 99-391.06 Length

Plan Year: 2014 Parent Year: 2014

FUND	РΗ	2024	2025	2026	2027	2028	2029	2030	Phase Total
STPF	D	\$1,000,000	\$1,000,000	\$1,000,000	\$1,000,000	\$1,000,000	\$1,000,000	\$1,000,000	\$7,000,000
FY TOT	AL:	\$1,000,000	\$1,000,000	\$1,000,000	\$1,000,000	\$1,000,000	\$1,000,000	\$1,000,000	\$7,000,000

Bridge ID:

Statewide On NHS Description: STATEWIDE HIGHWAY PROJECT DESIGN

ACTIVITIES FOR FY 2024 THROUGH FY 2030.

Type of Work: DESIGN ENGINEERING(O)

Item#: 99-391.07 Parent#: 99-391.07 Length Bridge ID:

Plan Year: 2018 Parent Year: 2018

2024 2025 2026 2027 2028 2029 2030 FUND PH **Phase Total** SPP \$5,000,000 \$5,000,000 \$5,000,000 \$5,000,000 \$5,000,000 \$5,000,000 \$5,000,000 \$35,000,000 D **FY TOTAL:** \$5,000,000 \$5,000,000 \$5,000,000 \$5,000,000 \$5,000,000 \$5,000,000 \$5,000,000 \$35,000,000

F1 - 2024 IHRU F1 - 20

On NHS Description: UPGRADE NAVIGATIONAL LIGHTING FOR

BRIDGES OVER MAJOR STREAMS AND WATERWAYS FOR FY 2024 THROUGH FY

2030.

Type of Work: LIGHTING(P)

Item#: 99-400.07 Parent#: 99-400.07

Plan Year: 2016 Parent Year: 2016

Statewide

Bridge ID:

Bridge ID:

FUND	РΗ	2024	2025	2026	2027	2028	2029	2030	Phase Total
BRX	С	\$500,000	\$500,000	\$500,000	\$500,000	\$500,000	\$500,000	\$500,000	\$3,500,000
FY TOT	AL:	\$500,000	\$500,000	\$500,000	\$500,000	\$500,000	\$500,000	\$500,000	\$3,500,000

Statewide On NHS Description: HONORING BORDER STATES

Length

COMMITMENTS FOR EXISTING BRIDGES (CANNOT BE MOVED) FOR FY 2024

THROUGH FY 2030.

Type of Work: AM-BRIDGE (P)

Item#: 99-510.05 Parent#: 99-510.05 Length

Plan Year: 2016 Parent Year: 2016

FUND	РН	2024	2025	2026	2027	2028	2029	2030	Phase Total
BRX	С	\$2,000,000	\$2,000,000	\$2,000,000	\$2,000,000	\$2,000,000	\$2,000,000	\$2,000,000	\$14,000,000
FY TOT	AL:	\$2,000,000	\$2,000,000	\$2,000,000	\$2,000,000	\$2,000,000	\$2,000,000	\$2,000,000	\$14,000,000

Statewide On NHS Description: STATEWIDE CORRECTIONS OF ROCK FALL

OR EMBANKMENT STABILIZATION FOR FY

2024 THROUGH FY 2030.

Type of Work: LANDSLIDE REPAIR(P)

Item#: 99-511.04 Parent#: 99-511.04 Length Bridge ID:

Plan Year: 2016 Parent Year: 2016

FUND	РН	2024	2025	2026	2027	2028	2029	2030	Phase Total
SPP	С	\$1,000,000	\$1,000,000	\$1,000,000	\$1,000,000	\$1,000,000	\$1,000,000	\$1,000,000	\$7,000,000
FY TOT	AL:	\$1,000,000	\$1,000,000	\$1,000,000	\$1,000,000	\$1,000,000	\$1,000,000	\$1,000,000	\$7,000,000

Statewide On NHS Description: PREVENTATIVE MAINTENANCE FOR BRIDGE

STRUCTURES FOR FY 2024 THROUGH FY

2030.

Type of Work: AM-BRIDGE (P)

Item#: 99-514.01 Parent#: 99-514.01 Length Bridge ID:

Plan Year: 2018 Parent Year: 2018

2024 2025 2026 2027 2028 2029 2030 FUND PH **Phase Total** BRX С \$2,500,000 \$2,500,000 \$2,500,000 \$2,500,000 \$2,500,000 \$2,500,000 \$2,500,000 \$17,500,000 \$2,500,000 **FY TOTAL:** \$2,500,000 \$2,500,000 \$2,500,000 \$2,500,000 \$2,500,000 \$2,500,000 \$17,500,000

Statewide On NHS Description: STATEWIDE CORRECTIONS OF ROCKFALL

OR EMBANKMENT STABILIZATION ON NH ROUTES FOR FY 2024 THROUGH FY 2030.

Type of Work: LANDSLIDE REPAIR(P)

Item#: 99-518.01 Parent#: 99-518.00 Length Bridge ID:

Plan Year: 2018 Parent Year: 2018

FUND PH 2024 2025 2026 2027 2028 2029 2030 **Phase Total** С \$5,000,000 \$5,000,000 \$5,000,000 \$5,000,000 \$5,000,000 \$5,000,000 \$5,000,000 \$35,000,000 NH FY TOTAL: \$5,000,000 \$5,000,000 \$5,000,000 \$5,000,000 \$5,000,000 \$5,000,000 \$5,000,000 \$35,000,000

Statewide

Item#:

Plan Year:

On NHS Description:

Bridge ID:

STATEWIDE CORRECTIONS OF ROCKFALL OR EMBANKMENT STABILIZATION ON NON NH ROUTES FOR FY 2024 THROUGH FY

2030.

Type of Work: LANDSLIDE REPAIR(P)

Length

0040 B----- W----- 004

99-518.03 Parent#:

2018 Parent Year: 2018

99-518.00

2024 2025 2026 2027 2028 2029 2030 FUND PH **Phase Total** STPF С \$3,000,000 \$5,000,000 \$5,000,000 \$5,000,000 \$5,000,000 \$5,000,000 \$5,000,000 \$33,000,000 **FY TOTAL:** \$3,000,000 \$5,000,000 \$5,000,000 \$5,000,000 \$5,000,000 \$5,000,000 \$5,000,000 \$33,000,000

Statewide On NHS Description: STATEWIDE NHS REST AREA AND

WELCOME CENTER RENOVATION.

Type of Work: REST AREA REHAB(P)

Item#: 99-600.00 Parent#: 99-600.00 Length Bridge ID:

Plan Year: 2024 Parent Year: 2024

FUND PH 2024 2025 2026 2027 2028 2029 2030 **Phase Total** NH С \$0 \$5,000,000 \$5,000,000 \$5,000,000 \$5,000,000 \$5,000,000 \$5,000,000 \$30,000,000 \$0 \$5,000,000 \$5,000,000 \$5,000,000 \$30,000,000 FY TOTAL: \$5,000,000 \$5,000,000 \$5,000,000

Statewide On NHS Description: STATEWIDE REST AREA / WELCOME

CENTERS / WEIGH STATION REPAIRS.

Type of Work: REST AREA REHAB(P)

Item#: 99-600.10 Parent#: 99-600.00 Length Bridge ID:

Dien Veen 2004 Beneat Veen 2004

Plan Year: 2024 Parent Year: 2024

FUND	РН	2024	2025	2026	2027	2028	2029	2030	Phase Total
SPP	С	\$0	\$5,000,000	\$5,000,000	\$5,000,000	\$5,000,000	\$5,000,000	\$5,000,000	\$30,000,000
FY TOT	AL:	\$0	\$5,000,000	\$5,000,000	\$5,000,000	\$5,000,000	\$5,000,000	\$5,000,000	\$30,000,000

Statewide On NHS Description: ADDITIONAL TRUCK PARKING AT NHS REST

AREA AND WEIGH STATIONS.

Type of Work: REST AREA REHAB(P)

Item#: 99-601.00 Parent#: 99-601.00 Length

Plan Year: 2024 Parent Year: 2024

FUND	РН	2024	2025	2026	2027	2028	2029	2030	Phase Total
NH	С	\$0	\$5,000,000	\$5,000,000	\$5,000,000	\$5,000,000	\$5,000,000	\$5,000,000	\$30,000,000
FY TOT	AL:	\$0	\$5,000,000	\$5,000,000	\$5,000,000	\$5,000,000	\$5,000,000	\$5,000,000	\$30,000,000

Statewide On NHS Description: STATEWIDE SAFETY PROGRAM FOR FY 2024

THROUGH FY 2030. (HSIP)

Type of Work: SAFETY-HAZARD ELIM(P)

Bridge ID:

Item#: 99-911.09 Parent#: 99-911.09 Length Bridge ID:

Plan Year: 2014 Parent Year: 2014

FUND	РН	2024	2025	2026	2027	2028	2029	2030	Phase Total
SAF	С	\$47,500,000	\$69,630,000	\$71,130,000	\$71,130,000	\$71,130,000	\$71,130,000	\$71,130,000	\$472,780,000
FY TOT	AL:	\$47,500,000	\$69,630,000	\$71,130,000	\$71,130,000	\$71,130,000	\$71,130,000	\$71,130,000	\$472,780,000

Statewide

Item#:

On NHS Description:

STATEWIDE SAFETY FUNDING TO BE USED ALONGSIDE FEDERAL HSIP FUNDING TO ENHANCE ROADWAY SAFETY IN KENTUCKY.

(2022CCR)

SAFETY-HAZARD ELIM(P) Type of Work:

Bridge ID:

Bridge ID:

99-911.50 Parent#: Plan Year: 2020 Parent Year: 2020

FUND	РН	2024	2025	2026	2027	2028	2029	2030	Phase Total
SPP	С	\$2,500,000	\$2,500,000	\$2,500,000	\$2,500,000	\$2,500,000	\$2,500,000	\$2,500,000	\$17,500,000
FY TOT	AL:	\$2,500,000	\$2,500,000	\$2,500,000	\$2,500,000	\$2,500,000	\$2,500,000	\$2,500,000	\$17,500,000

Statewide On NHS Description: STATEWIDE UNDERWATER BRIDGE

INSPECTION FOR FY 2024 THROUGH FY

2030.

BRIDGE INSPECTION(P) Type of Work:

Item#: 99-1063.16 Parent#: 99-1063.16 Length

Plan Year: 2014 Parent Year: 2014

FUND PH 2024 2025 2026 2027 2028 2029 2030 **Phase Total** \$1,000,000 \$7,000,000 BRX С \$1,000,000 \$1,000,000 \$1,000,000 \$1,000,000 \$1,000,000 \$1,000,000 **FY TOTAL:** \$1,000,000 \$1,000,000 \$7,000,000 \$1,000,000 \$1,000,000 \$1,000,000 \$1,000,000 \$1,000,000

Statewide On NHS Description: STATEWIDE PROGRAM TO FUND BRIDGE

SCOUR COUNTER-MEASURES FOR STATE-

MAINTAINED BRIDGES FOR FY 2024

THROUGH FY 2030.

Type of Work: BRIDGE INSPECTION(P)

Item#: 99-1071.08 Parent#: 99-1071.08 Length **Bridge ID:**

99-911.00

Length

Plan Year: 2014 Parent Year: 2014

FUND	РΗ	2024	2025	2026	2027	2028	2029	2030	Phase Total
BRX	С	\$3,000,000	\$3,000,000	\$3,000,000	\$3,000,000	\$3,000,000	\$3,000,000	\$3,000,000	\$21,000,000
FY TOT	AL:	\$3,000,000	\$3,000,000	\$3,000,000	\$3,000,000	\$3,000,000	\$3,000,000	\$3,000,000	\$21,000,000

Statewide STATEWIDE BRIDGE REPLACEMENT On NHS Description:

PROGRAM FOR FY 2024 THROUGH FY 2030.

Type of Work: AM-BRIDGE (P)

Bridge ID: Item#: 99-1074.08 Parent#: 99-1074.08 Length

Plan Year: 2018 Parent Year: 2018

FUND	РΗ	2024	2025	2026	2027	2028	2029	2030	Phase Total
BRX	С	\$3,000,000	\$2,000,000	\$2,000,000	\$2,000,000	\$1,000,000	\$1,000,000	\$1,000,000	\$12,000,000
FY TOT	AL:	\$3,000,000	\$2,000,000	\$2,000,000	\$2,000,000	\$1,000,000	\$1,000,000	\$1,000,000	\$12,000,000

Statewide On NHS Description: PAVEMENT PREVENTATIVE MAINTENANCE

PROGRAM FOR FY 2024 THROUGH FY 2030

STP5 FUNDING

Type of Work: AM-PAVEMENT (PRI)(P)

Item#: 99-2700.14 Parent#: 99-2700.14 Length

Plan Year: 2016 Parent Year: 2016

FUND	РН	2024	2025	2026	2027	2028	2029	2030	Phase Total
STP5	С	\$2,000,000	\$2,000,000	\$2,000,000	\$2,000,000	\$2,000,000	\$2,000,000	\$2,000,000	\$14,000,000
FY TOT	AL:	\$2,000,000	\$2,000,000	\$2,000,000	\$2,000,000	\$2,000,000	\$2,000,000	\$2,000,000	\$14,000,000

Statewide On NHS Description: AMERICANS WITH DISABILITIES ACT (ADA)

TRANSITION PLAN IMPLEMENTATION PROJECTS FY 2024 THROUGH FY 2030.

Type of Work: SAFETY(P)

Bridge ID:

Item#: 99-3011.01 Parent#: 99-3011.01 Length

Plan Year: 2018 Parent Year: 2018

FUND	РН	2024	2025	2026	2027	2028	2029	2030	Phase Total
STPF	С	\$1,000,000	\$3,000,000	\$4,000,000	\$5,000,000	\$5,000,000	\$5,000,000	\$5,000,000	\$28,000,000
FY TOT	AL:	\$1,000,000	\$3,000,000	\$4,000,000	\$5,000,000	\$5,000,000	\$5,000,000	\$5,000,000	\$28,000,000

Statewide On NHS Description: SCHOOL TURN LANE PROJECTS FOR NEW

SCHOOLS FOR FY 2024 THROUGH FY 2030.

(2022CCR)

Type of Work: SAFETY(P)

Item#: 99-8500.16 Parent#: 99-8500.16 Length Bridge ID:

Plan Year: 2016 Parent Year: 2016

FUND	РН	2024	2025	2026	2027	2028	2029	2030	Phase Total
SPP	С	\$2,500,000	\$2,500,000	\$2,500,000	\$2,500,000	\$2,500,000	\$2,500,000	\$2,500,000	\$17,500,000
FY TOT	AL:	\$2,500,000	\$2,500,000	\$2,500,000	\$2,500,000	\$2,500,000	\$2,500,000	\$2,500,000	\$17,500,000

Statewide On NHS Description: WESTERN KY DECEMBER 2021 TORNADO

RELIEF FUNDING POOL FOR THE LAST DOLLAR (UNCOVERED BY FEMA OR INSURANCE) RECONSTRUCTION OF EXISTING ROADS. ALSO APPLYING FOR A FEDERAL GRANT TO REBUILD MAYFIELD STREET SYSTEM WITH POTENTIAL USE OF

THESE FUNDS AS FEDERAL MATCH.

(2022CCR)

Type of Work: UNKNOWN

Item#: 99-8600.00 Parent#: 99-8600.00 Length Bridge ID:

Plan Year: 2022 Parent Year: 2022

FUND	РН	2024	2025	2026	2027	2028	2029	2030	Phase Total
SPP	С	\$20,000,000	\$0	\$0	\$0	\$0	\$0	\$0	\$20,000,000
FY TOT	AL:	\$20,000,000	\$0	\$0	\$0	\$0	\$0	\$0	\$20,000,000

Statewide On NHS Description: ADVANCE CONSTRUCTION COMMITMENTS

FOR I-69 ORX AND OTHER ACTIVE DESIGN/

BUILD PROJECTS.

Type of Work: RECONSTRUCTION(O)

Item#: 99-8601.00 Parent#: 99-8601.00 Length Bridge ID:

Plan Year: 2022 Parent Year: 2022

FUND	РН	2024	2025	2026	2027	2028	2029	2030	Phase Total
NH	С	\$0	\$32,000,000	\$32,000,000	\$0	\$0	\$0	\$0	\$64,000,000
FY TOT	AL:	\$0	\$32,000,000	\$32,000,000	\$0	\$0	\$0	\$0	\$64,000,000

Statewide On NHS Description: GARVEE BOND COMPONENT TO BE USED

FOR EITHER THE I-69 ORX OR THE MOUNTAIN PARKWAY EXTENSION.

Type of Work: MATCHED FED FUNDS

Item#: 99-8602.00 Parent#: 99-8602.00 Length Bridge ID:

Plan Year: 2024 Parent Year: 2024

FUND	РΗ	2024	2025	2026	2027	2028	2029	2030	Phase Total
IF	С	\$0	\$0	\$150,000,000	\$0	\$0	\$0	\$0	\$150,000,000
FY TOT	AL:	\$0	\$0	\$150,000,000	\$0	\$0	\$0	\$0	\$150,000,000

FY - 2024 THRU FY - 203

On NHS Description: US 68/KY 80 LAKE BARKLEY AND KENTUCKY

LAKE GARVEE BOND DEBT SERVICE (NH)

FOR FY 2024 THROUGH FY 2030.

Type of Work: AM-BRIDGE (P)

Item#: 99-9068.61 Parent#:

Statewide

Plan Year:

2010 Parent Year:

99-9068.61 Length

2010

Bridge ID:

Bridge ID:

FUND	РН	2024	2025	2026	2027	2028	2029	2030	Phase Total
GAR	С	\$21,000,000	\$21,000,000	\$36,000,000	\$6,000,000	\$0	\$0	\$0	\$84,000,000
FY TOT	AL:	\$21,000,000	\$21,000,000	\$36,000,000	\$6,000,000	\$0	\$0	\$0	\$84,000,000

Statewide On NHS Description: US 68/KY 80 LAKE BARKLEY AND KENTUCKY

Length

LAKE GARVEE BOND DEBT SERVICE (STP)

FOR FY 2024 THROUGH FY 2030.

Type of Work: AM-BRIDGE (P)

Item#: 99-9068.66 Parent#: 99-9068.66

Plan Year: 2014 Parent Year: 2014

FUND	РН	2024	2025	2026	2027	2028	2029	2030	Phase Total
GAR	С	\$21,000,000	\$21,000,000	\$36,000,000	\$6,000,000	\$0	\$0	\$0	\$84,000,000
FY TOT	AL:	\$21,000,000	\$21,000,000	\$36,000,000	\$6,000,000	\$0	\$0	\$0	\$84,000,000

Statewide On NHS Description: GARVEE BOND DEBT SERVICE FOR

LOUISVILLE BRIDGES PROJECT FOR FY 2024

THROUGH FY 2030 "NH" FUNDING.

Type of Work: RECONSTRUCTION(O)

Item#: 99-9659.23 Parent#: 99-9659.23 Length Bridge ID:

Plan Year: 2014 Parent Year: 2014

FUND	РН	2024	2025	2026	2027	2028	2029	2030	Phase Total
GAR	С	\$30,000,000	\$30,000,000	\$0	\$0	\$0	\$0	\$0	\$60,000,000
FY TOT	AL:	\$30,000,000	\$30,000,000	\$0	\$0	\$0	\$0	\$0	\$60,000,000



transportation.ky.gov

200 Mero Street Frankfort, KY 40622