

# **ENVIRONMENTAL OVERVIEW**

CORBIN BYPASS (KY 3041) EXTENSION STUDY KNOX AND LAUREL COUNTIES, KENTUCKY KYTC ITEM #11-190.00



# **ENVIRONMENTAL OVERVIEW**

Corbin Bypass (KY 3041)
Extension Study
Knox and Laurel Counties,
Kentucky
KYTC Item #11-190.00



Prepared for:

Kentucky Transportation Cabinet
District 11

Prepared by:

Stantec Consulting Services Inc.

#### **ENVIRONMENTAL OVERVIEW**

Corbin Bypass (KY 3041) Extension Study Knox and Laurel Counties, Kentucky KYTC Item #11-190.00

## **Executive Summary**

This Environmental Overview has been completed for the Corbin Bypass (KY 3041) Extension Study to identify environmental resources and potential issues of concern, and establishes an environmental footprint for consideration in the development of future transportation projects and avoidance and minimization of impacts. The study area assessed for this report includes the area east of I-75 and north of US 25E between the cities of Corbin in Knox County and London in Laurel County, having total area of approximately 9.1 square miles.

Natural environment resources identified within the study area and issues which must be addressed if impacts occur include:

- Aquatic resources: Forty-three streams and 81 NWI-mapped wetlands are mapped within the study area. Of particular concern is the Laurel River (a Kentucky Division of Water (KDOW) 305(b) and 303(d) listed stream), and the mapped wetlands along Robinson Creek.
- <u>Floodplains:</u> Federal Emergency Management Agency (FEMA) mapped 100-year floodplains are Floodplains are associated with Laurel River and Robinson Creek, both crossing through the middle of the study area, and Horse Creek crossing the study area just north of the Knox County border. No floodways are mapped through these locations.
- Groundwater resources: Fourteen water wells registered for domestic use and eight groundwater monitoring wells are present in the study area. One mapped spring occurs within the study area, and the underlying geology contributes to a moderate susceptibility to contamination of groundwater resources.
- <u>Public water supplies</u>: The majority of the study area is within one of two Source Water Assessment and Protection (SWAP) areas which include surface drainages that flow into Laurel River and Robinson Creek. The Laurel River at the southwest corner of the study area is a public surface water supply source.
- Threatened and endangered species and habitats: One federal endangered species, Cumberland elktoe (*Alasmidonta atropurpurea*), has been reported to occur in the Laurel River within the study area, and four additional federal-listed species are known to occur in or within 5 miles of the study area. An additional 12 state-listed species are recorded as occurring within 5 miles of the study area. The sensitive natural communities of bottomland hardwood forest and Cumberland Plateau gravel/cobble bar are present within the study area.
- <u>Section 4(f)/6(f) public resources</u>: One potential Section 4(f) resource, a publicly accessible recreation facility, was identified in the study area. No facilities have received federal funds as recreation or conservation areas (Section 6(f) Resources).

#### **ENVIRONMENTAL OVERVIEW**

Corbin Bypass (KY 3041) Extension Study Knox and Laurel Counties, Kentucky KYTC Item #11-190.00

Human environment resources identified within the study area and issues which will require being addressed include:

- Section 4(f) and Section 106 cultural resources: No National Register of Historic Places listed archaeological or cultural historic properties are present in the study area. One previously recorded archaeological site and 93 cultural historic sites (one recommended eligible for NRHP listing) are identified within the study area. Only a small portion of the study area has been previously surveyed for archaeological resources. It is anticipated that additional archaeological and cultural historic resources are potentially present throughout the study area.
- Potential hazardous materials concern sites: One State Hazardous Waste Site (SHWS) is present within the study area, along with one historical landfill (HIST LF) site, one RCRA site, 14 Underground Storage Tank (UST) sites and two producing gas wells.
- <u>Mining:</u> Former strip mined lands, several small mined-out areas and two small, abandoned underground mines are mapped within the study area.
- <u>Infrastructure Facilities</u>: Several infrastructure facilities exist in the study area, such as the CSX railroad line, the Laurel Water District #2 Water Treatment Plant, two electrical substations and two cellular towers.

Corbin Bypass (KY 3041) Extension Study Knox and Laurel Counties, Kentucky KYTC Item #11-190.00

# **Table of Contents**

EX	ECUTIVE SUMMARY	E.1
	PROJECT DESCRIPTION AND ENVIRONMENTAL SETTING	
	PROJECT DESCRIPTION, HISTORY AND STATUS	
	LAND COVER	
	PHYSIOGRAPHY AND TOPOGRAPHY	
	GEOLOGY AND SOILS	
1.5	DRAINAGE	3
2.0	NATURAL ENVIRONMENT	3
2.1	SURFACE STREAMS	3
2.2	FLOODPLAINS	4
2.3	WETLANDS	4
	PONDS	
2.5	GROUNDWATER RESOURCES AND PUBLIC WATER SUPPLIES	5
	2.5.1 Groundwater Resources	
	2.5.2 Public Water Supplies	
2.6	THREATENED & ENDANGERED SPECIES	
	2.6.1 Federal-Listed Species	
	2.6.2 State-Listed Species	
	WOODLAND HABITATS	
2.8	PUBLIC PARKS – SECTION 4(F) AND SECTION 6(F) FACILITIES	11
	HUMAN ENVIRONMENT	
_	SOCIAL AND ECONOMIC RESOURCES	
3.2	ARCHAEOLOGICAL AND CULTURAL HISTORIC RESOURCES - SECTION 106 AM	
	SECTION 4(F) RESOURCES	
	3.2.1 Archaeological Resources	
	3.2.2 Cultural Historic Resources	
3.3	HAZARDOUS MATERIALS CONCERNS	
	3.3.1 USEPA and State Regulated Sites	
	3.3.2 Underground Storage Tanks	
	3.3.3 Oil and Gas Wells	
2 4	3.3.4 Landfills	
	AGRICULTURE	
	MINING	
3.6	AIR QUALITY AND NOISE	
	3.6.1 Air Quality	
27	ADDITIONAL ITEMS OF CONCERN	
J.1	3.7.1 Railroad Line	
	3.7.1 Railload Line	
	3.7.3 Utility Infrastructure	

## **ENVIRONMENTAL OVERVIEW**

Corbin Bypass (KY 3041) Extension Study Knox and Laurel Counties, Kentucky KYTC Item #11-190.00

#### REFERENCES

#### **ATTACHMENT A**

## **Project Location and Environmental Footprint Mapping**

- A1. Project Location Map
- A2. Environmental Footprint, Natural Environment
- A3. Environmental Footprint, Human Environment
- A4. Environmental Footprint on USGS Base

#### **ATTACHMENT B**

#### **Supplemental Information**

- B1. Land Cover (2005 Land Cover Dataset)
- B2. Physiographic Regions of Kentucky
- B3. Ecoregions of Kentucky
- B4. Topography
- B5. Geologic Maps (Knox and Laurel Counties)
- B6. Laurel County Karst Areas
- B7. Hydric Soils
- B8. Watersheds and Mapped Streams
- B9. 100-Year Floodplains and Floodways
- B10. NWI-Mapped Wetlands
- B11. Availability of Ground Water in Bell, Clay, Jackson, Knox, Laurel, Leslie, McCreary, Owsley, Rockcastle and Whitely Counties, Kentucky. HA-38
- B12. Groundwater Sensitivity Regions of Kentucky
- B13. Groundwater Resources and Public Water Supplies
- B14. USFWS Kentucky Ecological Services Field Office List of Endangered, Threatened, & Candidate Species in Knox County and Laurel County, Kentucky
- B15. KDFWR List of State-Listed Species on Corbin and Lily quads
- B16. KSNPC Response April 2, 2013
- B17. Known Threatened & Endangered Species Habitat in Project Vicinity
- B18. USEPA EJView Maps
- B19. USEPA Regulated Facilities Listing
- B20. UST Records List Summary
- B21. Environmental Data Resources, The EDR Radius Atlas<sup>™</sup> with GeoCheck® Report (excerpt)
- B22. Prime and Other Important Farmland Soils

#### ATTACHMENT C

**Cultural Resources Records Review Report** 

#### ATTACHMENT D

Photograph Index Map and Study Area Representative Photographs

Corbin Bypass (KY 3041) Extension Study Knox and Laurel Counties, Kentucky KYTC Item #11-190.00

## 1.0 PROJECT DESCRIPTION AND ENVIRONMENTAL SETTING

#### 1.1 PROJECT DESCRIPTION, HISTORY AND STATUS

The Corbin Bypass (KY 3041) Extension Study will develop and evaluate alternatives for the possible extension of the Corbin Bypass (KY 3041) in Knox County to the north and west to I-75 in Laurel County. The existing bypass is a 3.9-mile long, two-lane facility connecting US 25W to US 25E around the southeast quadrant of the City of Corbin. There is a need to expand access to Interstate 75 from the Corbin Bypass to facilitate efficient freight distribution and to alleviate congestion on existing interstate access routes.

The study area assessed for this report includes the area east of I-75 and north of US 25E in the north-Corbin/south-London area (see Attachment A1). This study area begins at the existing KY 3041 and US 25E intersection in Knox County, extends north to Laurel County, and then widens to the north and west to end at I-75 around the KY 552 overpass. The total area under consideration is approximately 9.1 square miles, extending 6 miles in length north to south and from 0.3 to 3 miles in width (east to west), with 9 percent of the study area in Knox County and 91 percent in Laurel County.

This Environmental Overview, a component of the Strategic Corridor Planning Study work in progress, identifies environmental resources and potential issues of concern, and establishes an environmental footprint for consideration in the development of project alternatives and avoidance and minimization of impact efforts. Information for this overview was obtained from literature review, resource agency coordination, field observation and additional secondary source information relevant to the study area and the resources of concern. Information obtained from secondary source materials are mapped on the aerial photograph Environmental Footprint planning level base maps provided in Attachments A2 and A3 and a USGS Topographic map base provided in Attachment A4.

Resources and issues of concern identified through secondary source materials and a field review conducted 5 April 2013 include those related to both the natural and human environment. Natural environment resources are presented in Section II, which includes streams, floodplains, wetlands, ponds, water supplies, threatened, endangered and special concern species and habitat, woodland and terrestrial areas, and parks (Attachment A2). Human environment resources are presented in Section III, which includes social and economic resources, historic and archaeological resources, hazardous materials issues, agriculture, mining, air quality, noise, and additional concerns (Attachment A3).

## 1.2 LAND COVER

Land cover in the project area was determined through a review of aerial photographs and the 2005 Kentucky Land Cover Dataset (KDGI, 2007a; Attachment B1). General land cover in the

Corbin Bypass (KY 3041) Extension Study Knox and Laurel Counties, Kentucky KYTC Item #11-190.00

study area is developed along US 25 (high and medium intensity, commercial and industrial, approximately 10% of the study area), with residential (low intensity, rural and suburban, 5%) along secondary and back roads, and agricultural (40% as pasture/hay and 30% as grassland/herbaceous) covering much of the land. Natural areas (forests and open water, 15%) comprise the remainder of the study area.

## 1.3 PHYSIOGRAPHY AND TOPOGRAPHY

The study area is located in the Eastern Kentucky Coalfields (also called Cumberland Plateau and Mountains) physiographic region (KGS, 2001a, Newell, 2001; Attachment B2) and the Cumberland Plateau ecoregion of the Southwestern Appalachians subarea (Woods et al, 2002; Attachment B3). These regions are described as generally highly dissected with steep valley walls and narrow, sinuous valleys, having local relief of open hills, ridges, rolling uplands and intervening valleys. Historic and potential natural vegetation includes mixed mesophytic forests ranging from poplar-maple-ash to mixed oak-pine. Most of the rich, mixed forest have been logged and are in various stages of second and third growth dominated by pine, maple and gum on drier and higher slopes, with poplar and maple dominant in mesic, lower slopes.

The study area and vicinity has level and rolling terrain with moderate relief. Review of the United States Geologic Survey topographic maps (USGS, 1970a and 1970b; Attachment B4) indicate elevations range from about 1100 feet above mean sea level (AMSL) along the Laurel River and Robinson Creek valleys to over 1300 feet AMSL in the southern hilltops. The broad river valleys are surrounded by narrow ridges and knobs which rise higher in the east and south than to the north and west.

## 1.4 GEOLOGY AND SOILS

In general, surficial geology consists of unconsolidated colluvium and alluvium of Quaternary age over Pennsylvanian sandstone, shale, siltstone and coal of the lower Breathitt Group above the sandstones of the Grundy, Alvy Creek and Bee Rock Formations (Kilburn, et al, 1962; Woods et al, 2002; Carey and Stickney, 2005a and 2005b; Carey and Storm, 2007a and 2007b; KGS, 2013a; Attachment B5). Subsurface and surface coal mining has occurred throughout the region for many years. Knox County is considered to be a non-karst area while the only karst-prone area in Laurel County is along the northwest boundary of the county, well outside of the project area (KGS, 2001b; Attachment B6).

Soils in the study area and vicinity occur primarily as Whitley silt loams, Lily loams and fine sandy loams, Shelocta-Latham silt loams and gravelly silt loams, Bonnie silt loams and Wernock silt loams. These soils, except for Bonnie silt loams, are described as moderately deep to deep, upland, mostly well drained, some with gravelly and sandy subsoils and sloping (2 to 60 percent slopes) soils of uplands and terraces. Bonnie silt loams are the only major soil series that are poorly drained, silty clay loams of floodplains. Five soil series are listed as hydric or having hydric inclusions, being found on flood plains and stream terraces and comprising approximately 10 percent of the study area. Bonnie silt loams (frequently flooded and terrace,

Corbin Bypass (KY 3041) Extension Study Knox and Laurel Counties, Kentucky KYTC Item #11-190.00

occasionally flooded) are listed as hydric, while Stendal silt loams (frequently flooded and terrace, occasionally flooded) are listed with hydric inclusions comprising three to five percent of map units (USDA, 2012a, 2012b and 2012c; Attachment B7).

#### 1.5 DRAINAGE

The study area includes three watersheds (HUC-12) of the Laurel River drainage (HUC-10), within the Upper Cumberland River accounting unit of the Ohio River Basin (Carey, 2003; KDOW, 2013a; Attachment B8). The central portion and majority of the study is within the Robinson Creek-Laurel River watershed, with the northwest corner along I-75 occurring within the Little Laurel River watershed, and the portions south of KY 1223 occurring within the Lynn Camp Creek watershed.

Watersheds in Study Area

	Accounting Unit	Catalog Unit	Drainage (HUC 10)	W ( 1 1 (W) ( 10)	Drainage	
Basin	(HUC-6)	(HUC-8)	(HUC-10)	Watershed (HUC-12)	Area (mi²)	
	1301 pper berland 30101 pper berland tucky, nessee			051301010802	44.1	
ke ke			Little Laurel River	44.1		
5 River	30 per erlb	30101 pper berlan ntucky,	0513010108	051301010803	46.0	
	Obio Rive  051301 Upper Cumberlan Upper Upper Cumberlan Kentucky, Tennessee	130 Uppl nbc	Laurel River	Robinson Creek-Laurel River	40.0	
) Jhj			051301010804	61.2		
				Lynn Camp Creek	61.3	

Local surface drainage is generally to the west and south following the Laurel River (USGS, 2004). Larger surface streams within the study area include the Laurel River and Robinson Creek, which both flow to the west through the center of the study area, and Horse Creek in the south of the study area. A total of 43 surface streams are mapped within the study area, including two larger streams, three additional perennial streams, and 38 mapped intermittent streams.

## 2.0 NATURAL ENVIRONMENT

Natural environment resources include streams; floodplains; wetlands; ponds; water supplies; threatened, endangered and special concern species and habitat; woodland and terrestrial areas; and parks located within the study area. Information concerning each resource was obtained primarily from publicly available secondary source information such as maps and GIS files, with limited field review. An overview of natural resources present in the study area is provided in Attachment A2.

#### 2.1 SURFACE STREAMS

Forty-three (43) streams are mapped in the study area with the Laurel River being the largest, followed by Robinson Creek and then Horse Creek (Attachment B8). One stream in the study

Corbin Bypass (KY 3041) Extension Study Knox and Laurel Counties, Kentucky KYTC Item #11-190.00

area is listed in the 2010 Kentucky Division of Water (KDOW) 305(b) and 303(d) integrated water quality report (KDOW, 2010a and 2010b), namely the Laurel River (segment river miles 26.3 to 33.7, Waterbody ID KY513263\_03) that is listed as Not Supporting in Aquatic Life (WAH) and Fully Supporting for Primary Contact Recreation (305(b) Waters, Attachment B8). Causes for the non-supporting designation include iron and unknown indicators, with sources listed as unknown non-point source.

The Laurel River portion within the study area (river mile 25.2 to 30.1) is also listed in the 2010 303(d) list of impaired waters. A Watershed Plan has been developed by KDOW for the Laurel River watershed, and KDOW will pursue development of nutrient and organic enrichment total maximum daily loads (TMDLs) when nutrient targets are available.

Information from the Kentucky Division of Water indicates there are no Special Use Waters (cold water aquatic habitat, exceptional water, reference reach water, and outstanding state resource water; KDOW, 2008) in the vicinity of the study area.

A comprehensive stream survey and impact assessment, including evaluation of avoidance and minimization measures, will need to be conducted as this project further develops. Unavoidable impacts to streams will require coordination with the U.S. Army Corps of Engineers (USACE) and KDOW to determine Section 404/401 permitting and mitigation requirements.

#### 2.2 FLOODPLAINS

Based on review of Flood Emergency Management Agency (FEMA) Flood Insurance Rate Maps (FIRMs), 100-Year floodplains occur at several locations in the northeast and central portions of the study area, all in Laurel County (FEMA, 2006a and 2006b; Attachment B9). Floodplains are associated with Laurel River and Robinson Creek, both crossing through the middle of the study area, and Horse Creek crossing the study area just north of the Knox County border. No floodways are mapped through these locations.

Coordination for subsequent transportation projects in mapped 100-year floodplain areas will be required with the Laurel County Floodplain Administrator (County Judge Executive David Westerfield, 101 South Main Street, London, KY, as of November 2012) and the Kentucky Division of Water, Surface Water Permits Branch, Floodplain Management Section to determine limitations on construction activities in these areas, and local and state permit requirements.

#### 2.3 WETLANDS

A review of National Wetlands Inventory (NWI) data indicates that a total of 81 NWI-mapped wetlands are located throughout the study area (USFWS, 2013a; Attachment B10). The majority of the NWI mapped features (78) are identified as ponds, typically small farm ponds, landscape and recreational ponds or stormwater retention ponds readily observable in the landscape. Larger mapped wetlands present are forested (2 features along Robinson Creek) or riverine

Corbin Bypass (KY 3041) Extension Study Knox and Laurel Counties, Kentucky KYTC Item #11-190.00

(one feature, the Laurel River pool created by the Dorthae Dam just downstream of the study area).

NWI maps utilized aerial photo interpretation from high-altitude aerial photography to detect areas with apparent soil saturation or inundation. Large wetlands systems are usually obvious while smaller wetlands are more difficult to detect. NWI maps provide useful background information to identify areas with potential wetlands, though actual field conditions may differ. Observations made during field review indicated a limited potential for extensive wetland systems beyond those mapped as NWI wetlands due to the high degree of topographic relief throughout much of the study area. Unmapped wetlands within the study area would likely be limited to areas adjacent to Robinson Creek and the Laurel River or sporadically occurring wetlands of small size.

Comprehensive wetland surveys and impact assessments, including evaluation of avoidance and minimization measures, will need to be conducted for subsequent transportation projects. Unavoidable wetland impacts would require coordination with the USACE and KDOW to determine Section 404/401 permitting and mitigation requirements.

#### 2.4 PONDS

Ponds within the study area are mapped as part of the NWI resources discussed above. The 78 identified features are predominantly diked or excavated ponds and are present throughout the study area. Recently constructed ponds (less than 10 years) are not included in the NWI-mapped resources and will most likely be present in locations which have experienced new home or commercial development since that time. Ponds observed within the study area included agricultural use farm ponds, stormwater retention ponds in residential and commercial developments, and residential recreational use ponds.

## 2.5 GROUNDWATER RESOURCES AND PUBLIC WATER SUPPLIES

## 2.5.1 Groundwater Resources

Groundwater, spring and water well information from the Kentucky Geologic Survey (KGS) and KDOW was reviewed for the study area. In general, groundwater resources in Knox and Laurel Counties derive primarily from the sandstones and shales of the Breathitt Group which underlie the valleys and form the hills throughout the area, and the Corbin and Rockcastle sandstone members of other formations which cap the tops of hills and ridges. Availability of groundwater is adequate for domestic use for about one-half to three-quarters of wells drilled in the sandstones and shales. Water is typically soft to moderately hard, and contains noticeable levels of iron (Kilburn et al, 1962, Attachment B11; Carey and Stickney, 2005a and 2005b).

Laurel and Knox Counties are mapped as having moderate sensitivity to groundwater pollution potential (Ray et al., 1994; Attachment B12). Underlying geology contains fissure networks and enlarged fractures throughout shales and sandstones, making this area susceptible to the

Corbin Bypass (KY 3041) Extension Study Knox and Laurel Counties, Kentucky KYTC Item #11-190.00

migration of contaminants into the underlying aquifer. The majority of Laurel County and all of Knox County are mapped as non-karst areas (see Section 1.4 and Attachment BB6).

Review of Kentucky Geologic Survey data (KGS, 2013b) indicate there are 26 water wells registered in the study area (Attachment B13). Of these, 8 are monitoring wells (31%), 14 are domestic use wells (54%) and 4 are unknown wells (15%). All of the monitoring wells are listed under underground storage tank (UST) regulatory authority, including remediation monitoring wells installed in 2010 and 2011.

One spring is mapped within the study area (KGS, 2013b), and an unnamed feature is located in Laurel County at the head of an unnamed tributary to Robinson Creek and south of KY 553. Based on available groundwater and bedrock geology data, the presence of springs is not considered to be common or widespread throughout the study area.

## 2.5.2 Public Water Supplies

The study area is served by two water utilities: Corbin Utilities Commission and Laurel County Water District #2. The Corbin Utilities Commission is the main supplier of treated drinking water in the area. Their water supply intake is located at the City Reservoir on the Laurel River Lake just upstream of the City of Corbin and several miles downstream of the study area. The Laurel County Water District #2 serves more rural areas, with a water supply intake located on the Laurel River downstream of the Robinson Creek confluence and just outside of the study area (KDOW, 2013b).

The study area includes portions of two Source Water Assessment and Protection (SWAP) areas (KDGI, 2012; Attachment B13), one for each of the two local water utilities. The SWAP areas overlap each other and include the Laurel River and Robinson Creek watersheds in Laurel County, covering the entire north half of the study area. Within the study area, the SWAP zones include contamination protection areas of Zone 2 (zone of responsibility) and Zone 3 (zone of potential impact) for Corbin Utilities Commission, and Zone 1 (critical zone, entire Laurel River watershed upstream of intake) for Laurel County Water District #2 (CVADD, 2003).

Any subsequent transportation projects will require coordination with the Cumberland Valley Area Development District (CVADD) and the local water utilities to identify requirements of the local pertinent SWAP Programs, limitations on construction activities that may be present, and local permit requirements. Construction activities may require the preparation of a Groundwater Protection Plan per 401 KAR 5:307.

#### 2.6 THREATENED & ENDANGERED SPECIES

Information concerning federal and state endangered, threatened and special concern species and unique habitats in the project vicinity was obtained from the United States Fish and Wildlife Service (USFWS, 2013b), the USFWS Ecological Services Kentucky Field Office (USFWS,

Corbin Bypass (KY 3041) Extension Study Knox and Laurel Counties, Kentucky KYTC Item #11-190.00

2008a), the Kentucky Department of Fish and Wildlife Resources (KDFWR, 2013), and the Kentucky State Nature Preserves Commission (KSNPC, 2013).

The USFWS Ecological Services Kentucky Field Office reports 11 federal endangered, threatened and candidate species known or with the potential to occur in Knox and Laurel Counties, as of the last publication date of 2008 (Attachment B14). In addition, the bald eagle (*Haliaeetus leucocephalus*) is listed as known to occur in Laurel County.

The KDFWR indicates 8 state-listed species as being observed within the extent of the two USGS quadrangle maps that cover the study area, including 3 state-endangered, 1 state-threatened and 2 state-special concern species (Attachment B15). Two of the listed species also occurred on the USFWS species lists. A listing for observations within all of Knox and Laurel counties included 43 species.

Based on data received directly from KSNPC, there are 32 records-of-occurrence of state and federal listed species in or within 5 miles of the study area (Attachment B16). The KSNPC response covered a review area significantly larger than the current study area. This response indicates that four federal- and state-listed species, as well as the sensitive natural communities of Cumberland Plateau gravel/cobble bars and bottomland hardwood forests, are present in or near the current study area. Due to the sensitive nature of listed-species information, location information for these records is not included in this report.

## 2.6.1 Federal-Listed Species

Twelve (12) federal-listed species are known or have the potential to occur within the study area based on review of database information, including seven federal-endangered, two federal-threatened and three federal candidate species. These species include:

- \*Cumberland elktoe (Alasmidonta atropurpurea), federal and state endangered mussel species known to occur in Laurel County with potential to occur in Knox County. Prefers medium size, low to moderate gradient, high quality streams usually in areas of near zero flow with cobble and/or boulder substrate with sand/gravel/mud mixtures (USFWS, KSNPC). Critical habitat for Cumberland elktoe has been designated in Laurel County, namely Sinking Creek, not within or in the vicinity of the study area (Attachment B17). Recorded presence in Laurel River.
- \*Blackside dace (Chrosomus cumberlandensis; synonym Phoxinus cumberlandensis), federal and state threatened fish species known to occur in Knox and Laurel Counties. Found in small upland streams usually in pools that are well shaded by dense riparian vegetation and with cool (< 20 C) water much of the year. Stream widths range from 1 to 4 meters with depths to 1 meter, with substrates consisting of bedrock and rubble, some areas of silty sand, current moderate to sluggish, and often with considerable in-stream cover (KSNPC).</p>

Corbin Bypass (KY 3041) Extension Study Knox and Laurel Counties, Kentucky KYTC Item #11-190.00

- Cumberlandian combshell (*Epioblasma brevidens*), federal and state endangered mussel species known to occur in Laurel County. Prefers medium to large, clear streams and rivers with clean-swept rubble, gravel and sand substrates (USFWS, KSNPC).
- Oyster mussel (Epioblasma capsaeiformis), federal and state endangered mussel species known to occur in Laurel County. Prefers medium to large rivers in shallow riffles or shoals of rubble, gravel and sand (USFWS).
- \*Cumberland arrow darter (Etheostoma sagitta sagitta), federal candidate and state
  special concern fish species known to occur in Knox County. Inhabits small headwaters
  streams (intermittent and perennial) with rocky pools, runs and glides in areas with low
  to moderate flow, substrates of boulder, cobble and gravel with lesser amounts of
  interspersed sand (USFWS).
- Gray bat (Myotis grisescens), federal endangered and state threatened species with
  potential to occur in Laurel County. Primarily use caves throughout the year though
  smaller colonies also occasionally roost under bridge structures (USFWS, KSNPC).
- Indiana bat (*Myotis sodalis*), federal and state endangered species with potential to occur in Knox and Laurel Counties. In summer, found under exfoliating bark and in cavities of dead and live trees in upland and riparian forests, and wooded fencerows. In winter, found hibernating in caves and old mine portals (KDFWR).
- Littlewing pearlymussel (Pegias fabula), federal and state endangered mussel species known to occur in Laurel County. Prefers small to medium-size streams with cool water; found in pools and riffles on and sometimes buried in sand and gravel substrate or under large rocks (USFWS, KSNPC).
- \*White fringeless orchid (Platanthera integrilabia), federal candidate and state
  endangered plant species known to occur in Laurel County. Found in partial shade or
  open seepage areas both wooded and herbaceous, including swamps, floodplains
  forests and seepage slopes (KNSPC).
- Fluted kidneyshell mussel (Ptychobranchus subtentum), federal candidate and state
  endangered mussel species known to occur in Laurel County. Apparently prefers smaller
  streams and rivers where it occupies clean swept rubble, gravel and sand substrates in
  shallow riffles and shoals with moderate to swift current (USFWS, KSNPC).
- \*Virginia spiraea (Spiraea virginiana), federal and state threatened plant species known to occur in Laurel County. Found on riverbanks and boulder/cobble bars that periodically flood, creating scoured banks (KSNPC). Recorded presence along Laurel River.
- Cumberland bean pearlymussel (Vilosa trabilis), federal and state endangered mussel species known from Laurel County. Prefers small to medium size streams in sand or gravel with slow to moderate current (USFWS, KSNPC).

Corbin Bypass (KY 3041) Extension Study Knox and Laurel Counties, Kentucky KYTC Item #11-190.00

Species marked with an asterisk \* indicate a KSNPC record in or within 5 miles of the study area.

Review of information provided in the Indiana Bat Mitigation Guidance for the Commonwealth of Kentucky (USFWS, 2008b) indicates that the study area does not occur within any specifically defined USFWS Indiana Bat Recovery and Mitigation Focus Areas (RMFA). No Indiana bat priority habitat occurs in the study area, with the nearest mapped locations identified as "Known Swarming (P3 and P4)" Indiana bat hibernacula zones located seven or more miles to the west and north (Attachment B17).

Several federal listed species have the potential to occur in the study area based on database records, habitat preferences and possible habitat presence, including Cumberland Elktoe (Laurel River), Indiana bat (wooded riparian and upland areas), white fringeless orchid (floodplain forests along Laurel River upstream of Dorthae Dam pool and along Robinson Creek) and Virginia spiraea (Laurel River upstream of Dorthae Dam pool). Specific habitat surveys may be required for subsequent projects which impact potential habitat for federal listed species. The need for and implementation of such surveys should be coordinated with the USFWS Kentucky Field Office on a project specific basis.

## 2.6.2 State-Listed Species

There are 25 known records-of-occurrence for state listed species in and within 5 miles of the study area (KSNPC response, Attachment B16). Information obtained from KDFWR and KSNPC together list five state-endangered species (in addition to those in the federal-listed section above), three state-threatened species, and seven state-special concern species as known or having the potential to occur in the vicinity of the study area, as summarized below along with their associated habitat requirements.

Species marked with an asterisk \* indicate a KSNPC record in or within 5 miles of the study area.

#### 2.6.2.1 State-Endangered

- \*Cumberland papershell (Anodontoides denigratus); federal species of management concern; mussel species that inhabits sand, silt, mud, and small gravel often near cobble and boulders in pools and runs with slow current in small to medium-sized streams (KSNPC).
- \*Kentucky Lady's-slipper (Cypripedium kentuckiense); federal plant species of management concern; mesophytic forests on annually inundated floodplains of mid-sized or rarely large streams in sandy alluvium (KSNPC).
- \*Geometrid moth (*Lytrosis permagnaria*); federal insect species of management concern; insect found in dry oak, oak-hickory, or scrub, sometimes with southern pines in canopy. May be restricted to old-growth areas (KSNPC).
- \*Crossleaf Milkwort (*Polygala cruciata*); plant found in KY in swamps, bogs, edge of lowland woods (KSNPC).

Corbin Bypass (KY 3041) Extension Study Knox and Laurel Counties, Kentucky KYTC Item #11-190.00

• \*Narrowleaved bluecurls (*Trichostema setaceum*); plant found in dry upland woods (oakhickory), dry-moist old fields, and disturbed areas; also thin soils around rock outcrops and dry sandy soils (KSNPC).

#### 2.6.2.2 State-Threatened

- \*St. Peter's-wort (*Hypericum crux-andreas*); plant found in moist or dry sandy woods, meadows, barrens and pine flatwoods (KSNPC).
- \*Nuttall's lobelia (Lobelia nuttallii); plant found in damp to dry sandy soil, wet meadows and sandy swamps (KSNPC).
- **\*Yellow-crested orchid** (*Platanthera cristata*); plant found in dry to moist open soil, thickets, woods and bogs, moist open ephemeral stream heads, and pond margins (KSNPC).

## 2.6.2.3 State Special Concern

Seven state-listed special concern species are recorded as known or having the potential to occur in the vicinity of the study area according to KDFWR and KSNPC, as indicated below.

- \*Longclaw crayfish (Cambarus buntingi);
- \*Sedge Wren (Cistothorus platensis)
- \*Short's hedgehyssop (Gratiola viscidula)
- Least weasel (Mustela nivalis)
- \*Curtis's goldenrod (Solidago curtisii)
- \*Green comma (Polygonia faunus); historical record
- \*Long-bract green orchis (Coeloglossum viride var. virescens); extirpated from the state

The KSNPC response (Attachment B16) for this report specifically mentioned several ecological features in the vicinity of the study area that should be given special consideration during the implementation of any project. These features include:

- **Bottomland hardwood forests**: an ecological community of special concern recorded in southeast of the study area in Knox County along a small perennial stream, similar to portions of Robinson Creek at the east side of the study area.
- Cumberland Plateau gravel/cobble bar: an ecological community known within the Laurel River below the Dorothea Dam and containing several plant species considered globally significant, such as the federal-threatened *Virginia spiraea*, and that can be adversely impacted by disturbance within the watershed that alters the normal stream flow or water quality. A through search of suitable habitat by a qualified botanist is recommended along any suitable stream features that may be disturbed or impacted.
- Sensitive aquatic species: Several rare aquatic organisms and habitats in the vicinity are sensitive to increased turbidity, sediment and other adverse influences on water quality, with particular mention of blackside dace and Cumberland arrow darter. Impacted streams should be surveyed for these species prior to any in-stream disturbance and a written

Corbin Bypass (KY 3041) Extension Study Knox and Laurel Counties, Kentucky KYTC Item #11-190.00

erosion control plan be developed that includes stringent erosion control methods. None of the specified sensitive aquatic species have been recorded in the study area.

#### 2.7 WOODLAND HABITATS

Woodland habitats comprise approximately 15 percent of the study area (see discussion in Section 1.2 and Attachment B1). Woodlands occur across steep slopes and drainage feature corridors. Large, continuous tracts of woodland stretch across the landscape to the northeast (steep slopes and ridges), southwest (Laurel River corridor) and south end (drainage features) of the study area. Woodland habitats in the study area and vicinity are not considered to be significant natural (tourism, hunting, camping) or economic (forestry products) resources.

Woodland habitat in the study area was observed during field review activities and found to be predominantly an oak-hickory mix along ridgetops and upper level slopes, changing to an oak-maple then to a beech-oak mix at lower elevations. Several portions of mapped woodland habitat have been more recently impacted through development, selective cutting/harvesting and heavy storm damage related to tornado activity reported in the area during 2012.

Knox and Laurel Counties are located within the Appalachian Forest Priority Area as identified in the Kentucky Statewide Assessment of Forest Resources (Third Rock Consultants, LLC, 2010). However, woodland habitats in the vicinity of the study area are not included in the specifically identified Forest Legacy Areas (as defined in the report) or in the Cumberland/Pine Mountain Conservation Area. No specific regulations concerning the clearing of woodland habitats are currently in force in the study area. The forest resource assessment report does recommend the reduction of forest fragmentation or minimization of the impact of fragmentation caused by roadway projects through the expansion of existing right-of-ways versus creating new roadway alignments.

## 2.8 PUBLIC PARKS – SECTION 4(F) AND SECTION 6(F) FACILITIES

Based on review of secondary source information (GIS layers such as Kentucky local parks, ESRI statewide and nation-wide parks, and USGS Geographic Names Information Systems) and available mapping (such as aerial photography, USGS topographic maps and Google Maps), no public parks (Section 4(f) resources) are located in the study area (KDGI, 2007b; KYTC, 2013a; USGS, 1970a and 1970b). No state or federal managed areas, parks, forests or preserves (other Section 4(f) resources) occur within the study area. No facilities in the study area were identified as having received Land and Water Conservation Fund (LWCF) grants (Section 6(f) resources; NPS, 2013).

One facility in the study area was identified during field review as a potential Section 4(f) concern. An athletic facility is located on Lily School Road that includes a baseball field and a running track. Signage at the facility indicates it is privately owned (by the Lily Baptist Church) but is open for public use. Privately owned facilities are not subject to Section 4(f) regulations.

Corbin Bypass (KY 3041) Extension Study Knox and Laurel Counties, Kentucky KYTC Item #11-190.00

Additional coordination with Lily Baptist Church should be undertaken to determine the Section 4(f) status of this facility if it were to be impacted by any subsequent roadway projects.

## 3.0 HUMAN ENVIRONMENT

Through review of secondary source information (including ESRI, 2012; USGS, 1970a and 1970b), the following social and economic resources were identified in the study area (Attachment A3):

#### 3.1 SOCIAL AND ECONOMIC RESOURCES

<u>Cemeteries</u> – Four cemeteries are mapped in the study area. Three are shown only on USGS topographic maps indicating they may be historical or are small, unnamed cemeteries which often occur as family burial plots or associated with small, rural churches. The cemeteries identified during field review include:

- Cumberland Memorial Gardens, US 25, Lily
- Horse Creek Church Cemetery, Horse Creek Road, Laurel County
- Lynn Camp Cemetery, KY 2412 (Lynn Camp Church Road), Knox County
- Unnamed family cemetery, KY 552, Lily (confirmed extant)

<u>Churches/Houses of Worship</u> – Seven houses of worship are present in the study area, located along rural roads as well as around the community of Lily. The facilities verified during field review include:

- Horse Creek Church, Horse Creek Road, Laurel County
- Lily Missionary Baptist Church, 267 Lily School Road, Lily
- Lily Church of Christ, KY 552, Lily
- Lily Holiness Church, US 25, Lily
- Lynn Camp Church, Lynn Camp Church Road, Knox County
- Oak Ridge Church, Oak Ridge Church Road, Laurel County
- Redemption Tabernacle, KY 552, Lily

<u>Fire Departments and Emergency Services</u> – One fire department is mapped in the study area, though there are no emergency operations centers:

Lily Fire Station #1, 4034 KY 552, Lily

Hospitals – No hospitals are mapped in the study area.

<u>Law Enforcement</u> – No law enforcement facilities are mapped within the study area.

Corbin Bypass (KY 3041) Extension Study Knox and Laurel Counties, Kentucky KYTC Item #11-190.00

<u>Schools, Institutions and Learning Centers</u> – Two schools are mapped as occurring in the study area, including:

- Cornerstone Christian School, 420 Lily School Road, Lily
- Hunter Hills Elementary School, 8325 US 25, Laurel County

<u>Industrial Parks</u> – No industrial parks are located in the study area. The Southeast Kentucky Regional Business Park and the Tri-County Industrial Park are both located just south of the study area along existing Corbin Bypass. Industrial facilities present in study area include Aisin Automotive Castings, R.C. Miller Oil distributors and several additional facilities along US 25 north of Lily.

<u>Federal Facilities</u> – No federal facilities or federal government owned lands are mapped in the study area.

<u>Golf Courses</u> – One golf course is located in the study area, including:

Sweet Hollow Golf Course, 424 Sweet Hollow Road, Laurel County

<u>Environmental Justice</u> – Basic population data for the study area and vicinity was derived from U.S. Census 2010 data, Census Tracts 9304 (Knox County), and 9710.01 and 9710.02 (Laurel County). Additional demographic and economic characteristics of the population in the study area vicinity will be provided by the Cumberland Valley Area Development District separately.

Base Population Data (Census 2010, Summary File 1 and 2)

Dasor operation Data (Oblicus 2010) Califficacy 1 no 1 and 2										
	Knox County	Laurel County		Knox	Laurel	Kentucky				
Census Tract	9304	9710.01	9710.02	County	County	Remacky				
Total Population	7,670	3,654	6,483	31,883	58,849	4,339,367				
Minority	191 (2.5%)	103 (2.8%)	193 (3%)	916 (2.9%)	1737 (3%)	529,830 (12.2%)				

The total population of the study area vicinity was 17,807 in 2010, with a minority population percentage of 2.7, consistent with all of Knox and Laurel Counties but significantly less than the state as a whole (12.2% minority population). This data is consistent with environmental justice mapping provided by the USEPA's EJView website (USEPA, 2013), that indicates the study area and vicinity had a percent minority population of 0-10% (Attachment B18).

The USEPA EJView site indicated the census tracts in Laurel County had a mapped percentage population below poverty level of 10-20%, and the census tract in Knox County had a mapped level of 30-40%. As a whole, Knox and Laurel Counties are mapped as having a percentage population below poverty level of 10-20%, with surrounding counties being 10-20% or 20-30% (Attachment B18).

Corbin Bypass (KY 3041) Extension Study Knox and Laurel Counties, Kentucky KYTC Item #11-190.00

# 3.2 ARCHAEOLOGICAL AND CULTURAL HISTORIC RESOURCES – SECTION 106 AND SECTION 4(F) RESOURCES

Information concerning archaeological and cultural historic resources in the vicinity of the project study area was provided by Cultural Resource Analysts, Inc. (CRA). CRA conducted a records review of the study area to identify previous archaeological and cultural historic resource survey areas and previously recorded archaeological or cultural historic sites. Additional information concerning cultural resources that could be expected and a context for cultural resources recovered from the study area was also provided.

No National Register of Historic Places (NRHP) listed archaeological or cultural historic sites are situated in the study area. The full records review report is provided in Attachment C of this report.

## 3.2.1 Archaeological Resources

One prehistoric archaeological site has been documented within the study area, located near the confluence of Robinson Creek and Laurel River. Only a small portion of the study area has been previously surveyed for archaeological resources. CRA recommends that an archaeological survey be conducted for all portions of the study area that will be impacted by subsequent transportation projects and that have not been previously surveyed. In addition, if the one recorded archaeological site cannot be avoided by a subsequent transportation project, an archeological evaluation will be required to assess its eligibility for inclusion in the NRHP.

#### 3.2.2 Cultural Historic Resources

No previously recorded cultural historic sites are located within the study area. However, CRA is currently completing a cultural historic baseline survey along US 25 through the study area. The US 25 review within the study area has identified 93 cultural historic sites, with one of those sites being recommended eligible for listing in the NRHP. Historic maps of the study area indicate that a large number of properties over 50 years in age are located throughout the remainder of the study area. CRA recommends that a cultural historic baseline survey be conducted of the study area that will be impacted by subsequent transportation projects not included within the current US 25 review area.

## 3.3 HAZARDOUS MATERIALS CONCERNS

Properties with hazardous material concerns were identified through review of readily available state and federal database records. Federal and state regulatory database records research was provided in part by Environmental Data Resources, Inc. (EDR, 2013), in addition to a review of the Kentucky Statewide Underground (UST) Database Report (KDWM, 2011b), Kentucky Solid Waste Facilities GIS information (KDWM, 2011a), and USEPA Envirofacts Data Warehouse information (2012a).

Corbin Bypass (KY 3041) Extension Study Knox and Laurel Counties, Kentucky KYTC Item #11-190.00

Records of most concern which were identified include one SHWS (State Hazardous Waste Sites, Superfund equivalent), three US MINES (mining permits), three EDR US Hist Auto Stat (historical auto station records), one HIST LF (historical landfill) site, one RCRA INFO (USEPA RCRA listed) site, and 14 UST (Underground Storage Tank) sites.

## 3.3.1 USEPA and State Regulated Sites

The occurrence of USEPA regulated sites and incident reports in the vicinity of the study area was determined through review of the USEPA Envirofacts Data Warehouse (USEPA, 2012a) and the EDR (2013) regulatory database search of the following databases:

**USEPA** 

NPL (National Priority List-Active and Delisted); CERCLIS (Comprehensive Environmental Response Compensation and Liability Information System – Superfund); NFRAP (CERCLIS Archived Sites); RCRA (Resource Conservation and Recovery Act: Generators, Corrective Action, Treatment Storage and Disposal Facilities); Brownfields; ACRES (Assessment, Cleanup and Redevelopment Exchange System); AIRS/AFS (Aerometric Information Retrieval System/AIRS Facility Subsystem); Biennial Reporting; PCS (Permit Compliance System); and TRI (Toxics Release Inventory).

STATE

SHWS (State level Superfund); SWL (Permitted Operating Landfills); LUST (Senate Bill 193 and PSTEAF); Brownfields, and CDL (Clandestine Drug Labs).

Review of data indicated the following USEPA and State regulated facilities are present in the study area. See Attachment B19 for a listing of identified facilities in addition to those highlighted below:

<u>RCRA</u> (Resource Conservation and Recovery Act; Hazardous Materials Generators, Corrective Actions, Treatment Storage or Disposal Facilities): one record of inactive RCRA operation:

 Stallion Oil Company, Jenny Lane (at Oak Ridge Road), Corbin; unspecified activities, inactive since 2008. The site was observed to contain a large above ground storage tank marked "Used Oil" at a location storing old trailer homes in various states of disrepair.

<u>SHWS</u> (State Hazardous Waste Sites, Kentucky Superfund equivalent): one record of facility listed for cleanup:

DG Trucking, 1282 Robinson Creek Road, Lily; also having a HIST LF (historic landfill) record, closed since 2007; record of petroleum cleanup due to waste oil discharge, site restored. The site was identified as a gravel lot for industrial equipment storage and adjacent ground clearing present during field review.

Corbin Bypass (KY 3041) Extension Study Knox and Laurel Counties, Kentucky KYTC Item #11-190.00

<u>AIRS</u> (Aerometric Information Retrieval System): three records of facilities with federally registered permits to discharge pollutants to the air are mapped as occurring within the study area.

#### 3.3.2 Underground Storage Tanks

The occurrence of Underground Storage Tanks (USTs) within the study area boundaries was determined through a review of state UST (KDWM, 2011b) and State Petroleum Cleanup LUST (Leaking Underground Storage Tank; EDR, 2013) databases. The database and field reviews identified five UST sites (15 total records; Attachment B20) and no LUST sites (Attachment B21) located in the study area. All UST sites are located in Laurel County along US 25. One additional UST site is immediately adjacent to the south terminus of the study area at the southeast corner of US 25E and KY 3041.

Three historical auto station records were identified in the study area, which indicate the possible presence of UST's that were installed and/or abandoned prior to effective record keeping by state regulating authority. None of these three sites was positively identified during field review of the study area.

A Phase I survey for UST's will need to be conducted if subsequent transportation projects should impact any of these properties.

#### 3.3.3 Oil and Gas Wells

Oil and gas well locations in the vicinity of the study area were identified through review of information from the Kentucky Geological Survey, Geologic Information Service (KGS, 2013c). Two active oil and gas wells are located within the study area, located at the Sweet Hollow Golf Course around Horse Creek and permitted in 1991. Each is in active production of gas and their presence and production activity was verified by employees of the golf course during field review (Attachment A3).

#### 3.3.4 Landfills

Review of information from Kentucky Environmental and Public Protection Cabinet, Division of Waste Management (KDWM), Solid Waste Branch indicated that there are no active solid waste facilities in the study area (KDWM, 2011a). However, the Laurel Ridge Landfill, an active, contained landfill, is located at the northwest corner of the study area adjacent to I-75. This facility is accessed via Line Creek Road directly from the study area. This facility also includes the nearest located CERCLIS record, one of the three AIRS records, and multiple US MINES records. All operational aspects of this facility are located outside and down-gradient of the study area.

Corbin Bypass (KY 3041) Extension Study Knox and Laurel Counties, Kentucky KYTC Item #11-190.00

## 3.4 AGRICULTURE

Review of 2007 Agricultural Census data from the United States Department of Agriculture (USDA) indicates that Knox County is ranked 99<sup>th</sup> and Laurel County 70<sup>th</sup> out of Kentucky's 120 counties in agricultural production value, with livestock exceeding crop values by factors of two (Laurel County) or three (Knox County) (USDA, 2007a and 2007b). The agricultural practices having the largest value in sales include nursery commodities (Laurel County) and grains/oilseeds/dry beans (Knox County). The top crop item, by acre, in both counties is forage, consistent with the high value and numbers of livestock reported.

Review of soil data information for the project study area (USDA, 2012b and 2012c) indicated that prime farmland soils cover approximately 52 percent of the study area (Attachment B22), nearly all located in Laurel County. Substantial portions of these soils are not in agricultural land uses; instead they are in areas that have been developed in residential and commercial land uses along US 25 and in the small community of Lily.

Aerial photography review (USDA-FSA, 2012) indicated that agricultural lands are dispersed throughout the study area, though they are more prevalent between I-75 and US 25, south of Lily, along State Route 1223 just north of the Knox County border, and just north of US 25E at the south end of the study area. Large, continuous tracts of farmland are not typical in Knox and Laurel Counties due to the topographical limitations of undeveloped level land.

Subsequent transportation projects affecting existing farmland will require coordination with the local NRCS office regarding the completion of Farmland Conversion Impact Rating assessments and the evaluation of potential impacts to the agricultural economy and prime farmland soils.

## 3.5 MINING

The presence of mines or quarries in the study area was investigated through review of information from the Kentucky Department for Natural Resources (Division of Mine Permits, Division of Mine Reclamation and Enforcement, and Division of Abandoned Mine Lands; KDNR, 2013), Kentucky Geological Survey (KGS, 2013a) and review of USGS mapping and aerial photography.

Review of secondary source information indicated no active mines are located in the study area (KMMI, 2013). Two mine shafts mapped within the study area are consistent with mapped mine locations shown on USGS mapping. These locations, both on hillsides above Robinson Creek, may be underground mine entrances and appear to be in areas of historic leveling or grading activities. No evidence of active mining operations was observed at any of the mapped mine locations during field review. Multiple closed, expired or abandoned mine permits are mapped in the study area (Attachment A3).

Corbin Bypass (KY 3041) Extension Study Knox and Laurel Counties, Kentucky KYTC Item #11-190.00

The Kentucky Division of Abandoned Mine Lands indicates there are several mined out lands in and adjacent to the study area. Within the study area, several small patches occur on and near the Laurel Ridge Landfill at the northwest corner, consistent with USGS mapping labeled as "strip mines" (USGS, 1970a), though that mapping shows a greater extent of strip mining in the area. Areas labeled as mined out or former strip mine were observed to be primarily covered with pasture or open field herbaceous cover during field survey.

## 3.6 AIR QUALITY AND NOISE

## 3.6.1 Air Quality

Review of available USEPA Green Book data (USEPA, 2012b) indicated Knox and Laurel Counties and the surrounding areas are not listed for any criteria pollutants. The Kentucky Transportation Cabinet (KYTC), Division of Planning's Air Quality Modal Program does list Knox and Laurel County as an Air Quality Maintenance Area for *8-Hour Ozone* as of July 2012 (KYTC, 2013b).

A review of the FHWA air quality checklist indicates the following conditions currently exist for criteria pollutants in regards to subsequent transportation projects in the study area:

- Carbon Monoxide (CO): Current average daily traffic (ADT) on roads in and around the study area include 14,100 vehicles per day on US 25 at Lily, 17,300 vehicles per day on US 25E at KY 3041, and 44,300 on I-75 at KY 552. Subsequent projects most likely will not meet the criteria requiring a CO project level analysis (a signalized intersection with an ADT greater than 80,000) and most likely will not produce a project violation of the CO standards.
- Lead: There is no air quality concern regarding Lead (Pb) for the study area, as all areas in Kentucky are in attainment.
- Nitrogen Dioxide (NO2): There is no air quality concern regarding Nitrogen Dioxide (NO2) for the study area, as all areas in Kentucky are in attainment.
- 8-Hour Ozone (O3): The study area is located in an Ozone attainment area and this pollutant is not a project-level concern.
- Sulfur Dioxide (SO2): There is no air quality concern regarding Sulfur Dioxide (SO2) for the study area, as all areas in Kentucky are in attainment.
- Particular Matter (PM2.5): The study area is located in PM2.5 attainment area and this pollutant is not a project-level concern, and the conformity procedures of 23 CFR 770 do not apply.
- Mobile Source Air Toxics (MSATs): A new bypass route in the study area would most likely require a Qualitative Analysis and an Uncertainty Assessment for MSATs, as it would

Corbin Bypass (KY 3041) Extension Study Knox and Laurel Counties, Kentucky KYTC Item #11-190.00

not fall under a Categorical Exclusion or a Conformity Regulation Exempt Project under existing regulations.

#### 3.6.2 Noise

Noise-sensitive receptors, as identified per KYTC's Noise Analysis and Abatement Policy (KYTC, 2011), are present throughout the study area, including specified activity categories (land uses) of:

Category B Residential areas, exterior;

Category C & D Active sport areas, cemeteries, places of worship, Section 4(f) sites,

schools, exterior and interior;

Noise sensitive receptors are mapped individually as identified resources (Category C & D) or as a developed neighborhood by a larger oval marking (residential areas) on Attachment A3. Project- specific traffic noise impact analyses may need to be conducted to identify and mitigate traffic noise impacts as subsequent transportation projects are developed.

#### 3.7 ADDITIONAL ITEMS OF CONCERN

#### 3.7.1 Railroad Line

An active CSX railroad line runs from southwest to northeast through the study area, paralleling the path of the Laurel River and passing through the community of Lily. Existing roadways cross the railroad line by narrow underpasses (Underpass Road in Lily, Fariston Road at US 25 at north end of study area and Water Plant Road at Robinson Creek Road) or at-grade crossings (KY 552 at north end of study area).

#### 3.7.2 Water Treatment Plant

The Laurel Water District #2 operates a water treatment plant located on Water Plant Road at the Laurel River, in the southwest corner of the study area. The facilities water intake is located just south of the facility near the Dorthae Dam on the Laurel River, adjacent to the study area.


## 3.7.3 Utility Infrastructure

Several additional facilities related to utility infrastructure were observed in the study area during field review, including:

- Electrical substation located on Watch Road at Lynn Camp Church Road in Knox County;
- Small electrical substation located on Greta Lane at the north end of the study area;
- Water tower located behind industrial plant off Greta Lane at the north end of the study area;

Corbin Bypass (KY 3041) Extension Study Knox and Laurel Counties, Kentucky KYTC Item #11-190.00

• Two cellular towers located along S. Old Whitely Road near I-75 in Laurel County.



#### **ENVIRONMENTAL OVERVIEW**

Corbin Bypass (KY 3041) Extension Study Knox and Laurel Counties, Kentucky KYTC Item #11-190.00

#### **REFERENCES**

- Carey, Daniel I. 2003. *Catalog of Hydrologic Units in Kentucky*. Kentucky Geological Survey. University of Kentucky. Lexington, Kentucky.
- Carey, D.I. and J.F. Stickney. 2005a. *Groundwater Resources of Knox County, Kentucky*. Kentucky Geological Survey, County Report 61, Series XII. Website: http://www.uky.edu/KGS/water/library/gwatlas/Knox/Knox.htm. Kentucky Geological Survey. University of Kentucky. Lexington, Kentucky.
- Carey, D.I. and J.F. Stickney. 2005b. *Groundwater Resources of Laurel County, Kentucky*. Kentucky Geological Survey, County Report 63, Series XII. Website: http://www.uky.edu/KGS/water/library/gwatlas/Laurel/Laurel.htm. Kentucky Geological Survey. University of Kentucky. Lexington, Kentucky.
- Carey, D.I and J. Storm. 2007a. *Generalized Geologic Map for Land Use Planning: Laurel County, Kentucky*. Map and Chart 165, Series XII. Kentucky Geological Survey. University of Kentucky. Lexington, Kentucky.
- Carey, D.I and J. Storm. 2007b. *Generalized Geologic Map for Land Use Planning: Knox County, Kentucky*. Map and Chart 170, Series XII. Kentucky Geological Survey. University of Kentucky. Lexington, Kentucky.
- CVADD. 2003. Source Water Assessment and Protection Plan Susceptibility Analysis and Protection Recommendations for Laurel County. Acquired through KGS website at: http://kgs.uky.edu/kgsweb/download/water/swapp/drinking\_water\_protection/Tables/CVADD\_tabl t.htm. Cumberland Valley Area Development District.
- Environmental Data Resources, Inc. 2013. *The EDR Radius Atlas™ with GeoCheck*®. Environmental database search report for project area. March 27, 2013. Milford, Connecticutt.
- ESRI. 2012. U.S. Geographic Names Information System. ESRI® Data & Maps. Redlands, California.
- FEMA. 2006a. Flood Insurance Rate Map (FIRM), Laurel County Kentucky, and Incorporated Areas. Map Numbers 21125C0375C, 21125C0240C and 21125C0245C. Effective Date August 2, 2006. Federal Emergency Management Agency, Map Service Center, Oakton, Virginia.
- FEMA. 2006b. Flood Insurance Rate Map (FIRM), Knox County, Kentucky and Incorporated Areas. Map Number 21121C0108E. Effective Date August 16, 2006. Federal Emergency Management Agency, Map Service Center, Oakton, Virginia.
- KDFWR. 2013. Species Information, Corbin and Lily USGS Quads. Website: http://fw.ky.gov/kfwis/speciesInfo/ countyListSpecies.asp. Kentucky Department of Fish and Wildlife Resources. Frankfort, Kentucky.

#### **ENVIRONMENTAL OVERVIEW**

Corbin Bypass (KY 3041) Extension Study Knox and Laurel Counties, Kentucky KYTC Item #11-190.00

## REFERENCES (CONT.)

- KDGI. 2007a. *Kentucky 2005 Land Cover Anderson Level II Raster Dataset*. Kentucky Division of Geographic Information, Commonwealth Office of Technology. Frankfort, Kentucky.
- KDGI. 2007b. *LocalParks*. Shapefile. Kentucky Division of Geographic Information, Commonwealth Office of Technology. Frankfort, Kentucky.
- KDGI. 2012. Source Water Area Protection (SWAP). Kentucky Division of Geographic Information, Commonwealth Office of Technology. Frankfort, Kentucky.
- KDNR. 2013. *Division of Mine Permits*. Website: http://www.minepermits.ky.gov/. Kentucky Energy and Environment Cabinet, Department for Natural Resources. Frankfort, Kentucky.
- KDOW. 2008. 401 KAR 10:030 Exceptional Use Waters (2008). DOW Exceptional Use Waters.lyr, geospatial data layer. Kentucky Energy and Environment Cabinet, Department for Environmental Protection, Division of Water. Frankfort, Kentucky.
- KDOW. 2010a. Integrated Report to Congress on Water Quality in Kentucky, 2010. Volume I. 305(b) Assessment Results with Emphasis on the Big Sandy-Little Sandy-Tygarts Basin Management Unit and the Kentucky River Basin Management Unit. April 2010. Kentucky Energy and Environment Cabinet, Department for Environmental Protection, Division of Water. Frankfort, Kentucky.
- KDOW. 2010b. Draft 2010 Integrated Report to Congress on the Condition of Water Resources in Kentucky. Volume II. 303(d) List of Surface Waters. February 2010. Kentucky Energy and Environment Cabinet, Department for Environmental Protection, Division of Water. Frankfort, Kentucky.
- KDOW. 2013a. *Kentucky Watershed Viewer*. Website: http://eppcmaps.ky.gov/website/watershed/viewer.htm. Kentucky Energy and Environment Cabinet, Department for Environmental Protection, Division of Water. Frankfort, Kentucky.
- KDOW. 2013b. *Drinking Water Watch*. Website http://dep.gateway.ky.gov/DWW/. Kentucky Energy and Environment Cabinet, Department for Environmental Protection, Division of Water, Drinking Water Branch. Frankfort, Kentucky.
- KDWM. 2011a. *Kentucky Solid Waste Facilities*. Website: http://waste.ky.gov/SWB/Pages/default.aspx. Kentucky Energy and Environment Cabinet, Department for Environmental Protection, Division of Waste Management, Solid Waste Branch. Frankfort, Kentucky.
- KDWM. 2011b. Statewide UST Database Report. Updated 13 May 2011. Kentucky Energy and Environment Cabinet, Department for Environmental Protection, Division of Waste Management, Underground Storage Tank Branch. Frankfort, Kentucky.
- Kentucky Administrative Regulations. 1994. *401 KAR 5:037. Groundwater Protection Plans*. Effective 8-24-94. Frankfort, Kentucky.

#### **ENVIRONMENTAL OVERVIEW**

Corbin Bypass (KY 3041) Extension Study Knox and Laurel Counties, Kentucky KYTC Item #11-190.00

## REFERENCES (CONT.)

- KMMI. 2013. *Kentucky Mine Mapping Initiative: Available Mine Maps*. Internet Viewer accessed at: http://minemaps.ky.gov/website/availablemaps/viewer.htm? Kentucky Mine Mapping Information System. Office of Mine Safety and Licensing. Frankfort, Kentucky.
- KGS. 2001a. *Illustrated Physiographic Diagram of Kentucky*. Map and Chart 24, Series XII, 2001. Kentucky Geological Survey, University of Kentucky. Lexington, Kentucky.
- KGS. 2001b. Laurel County Karst Areas. Extracted from the Geologic Map of Kentucky. Kentucky Geological Survey, University of Kentucky. Lexington, Kentucky.
- KGS. 2003. A GIS Sinkhole Coverage for the Karst Areas of Kentucky. Kentucky Geological Survey and Kentucky Speleological Survey, Inc. Kentucky Geological Survey, University of Kentucky. Lexington, KY.
- KGS. 2013a. *Geologic Information Service*. Website: http://kgs.uky.edu/kgsmap/KGSGeology/viewer.asp. Kentucky Geological Survey, University of Kentucky. Lexington, Kentucky.
- KGS. 2013b. Kentucky Groundwater Data Repository: Water Well and Springs Record Database. Website: http://kgs.uky.edu/kgsweb/datasearching/water/waterwellsearch.asp. Accessed: 19 March 2013. Kentucky Geological Survey, University of Kentucky. Lexington, Kentucky.
- KGS. 2013c. Search the Oil and Gas Records Database. Website: http://kgs.uky.edu/kgsweb/datasearching/OilGas/OGSearch.asp. Accessed: 19 March 2013. Kentucky Geological Survey, University of Kentucky. Lexington, Kentucky.
- Kilburn, Chabot, W.E. Price, Jr., and D.S. Mull. 1962. Availability of Ground Water in Bell, Clay, Jackson, Knox, Laurel, Leslie, McCreary, Owsley, Rockcastle and Whitley Counties, Kentucky. Hydrologic Investigations Atlas HA-38. United States Geological Survey. Department of the Interior. Washington, D.C.
- KSNPC. 2013. Endangered, Threatened, and Special Concern Plants, Animals and Natural Communities by HUC-11 Watershed(s). Response to Data Request dated April 2, 2013. Kentucky State Nature Preserves Commission. Frankfort, Kentucky.
- KYTC. 2011. *Noise Analysis and Abatement Policy*. Effective Date July 13, 2011. Kentucky Transportation Cabinet. Frankfort, Kentucky.
- KYTC. 2013a. *KYTC Environmental Overview*. Website: http://kytcgis.ky.gov/enviro/viewer.htm. Kentucky Transportation Cabinet. Frankfort, Kentucky.
- KYTC. 2013b. *Modal Programs; Air Quality*. Website: http://www.planning.kytc.ky.gov/modal\_programs/air\_quality.asp. Kentucky Transportation Cabinet, Division of Planning. Frankfort, Kentucky.

#### **ENVIRONMENTAL OVERVIEW**

Corbin Bypass (KY 3041) Extension Study Knox and Laurel Counties, Kentucky KYTC Item #11-190.00

## **REFERENCES (CONT.)**

- NPS. 2013. Land and Water Conservation Fund Detailed Listing of Grants Grouped by County. Website: http://www.nps.gov/ncrc/programs/lwcf/. Accessed 6/25/2012. National Park Service, United States Department of the Interior. Washington D.C.
- NatureServe. 2012. *NatureServe Explorer: An online encyclopedia of life [web application]. Version 7.1*. Available http://www.natureserve.org/explorer. Accessed: June, 2012. NatureServe. Arlington, Virginia.
- Newell, WL. 2001. *Description of Physiographic Regions of Kentucky*. Appendix 1.7 In: The Geology of Kentucky A Text to Accompany the Geologic Map of Kentucky.
- Ray, J.A., J.S. Webb and P.W. O'dell. 1994. *Groundwater Sensitivity Regions of Kentucky*. Kentucky Department for Environmental Protection, Division of Water, Groundwater Branch. Frankfort, Kentucky.
- Third Rock Consultants. 2010. *Kentucky Statewide Assessment of Forest Resources: A Comprehensive Analysis and Plan for Action*. Prepared for Kentucky Division of Forestry. June 2010. Third Rock Consultants, LLC, Lexington, Kentucky.
- United States Census Bureau. 2010. 2010 Census. Data extracted from Summary File 1 (SF 1) via American FactFinder web portal http://factfinder2.census.gov/faces/nav/jsf/pages/index.xhtml. U.S. Department of Commerce. Washington, D.C.
- United States Department of Agriculture (USDA). 2007a. 2007 Census of Agriculture County Profile Knox County, Kentucky. Website: http://www.agcensus.usda.gov. USDA, National Agricultural Statistics Service, The Census of Agriculture. Washington, D.C.
- United States Department of Agriculture (USDA). 2007b. 2007 Census of Agriculture County Profile Laurel County, Kentucky. Website: http://www.agcensus.usda.gov. USDA, National Agricultural Statistics Service, The Census of Agriculture. Washington, D.C.
- United States Department of Agriculture-Farm Services Agency. 2012. *NAIP Digital Ortho Photo Images*. USDS-FSA Aerial Photography Field Office. Salt Lake City, Utah.
- United States Department of Agriculture. 2012a. *Web Soil Survey*. Website: http://websoilsurvey.nrcs.usda.gov/app/WebSoilSurvey.aspx. USDA, Natural Resources Conservation Service. Washington, D.C.
- United States Department of Agriculture (USDA). 2012b. Soil Survey Geographic (SSURGO) Database for Knox and Eastern Part of Whitley Counties, Kentucky. Website: http://SoilDataMart.nrcs.usda.gov/. USDA, Natural Resources Conservation Service. Washington, D.C.
- United States Department of Agriculture (USDA). 2012c. Soil Survey Geographic (SSURGO) Database for Laurel and Rockcastle Counties, Kentucky. Website:

#### **ENVIRONMENTAL OVERVIEW**

Corbin Bypass (KY 3041) Extension Study Knox and Laurel Counties, Kentucky KYTC Item #11-190.00

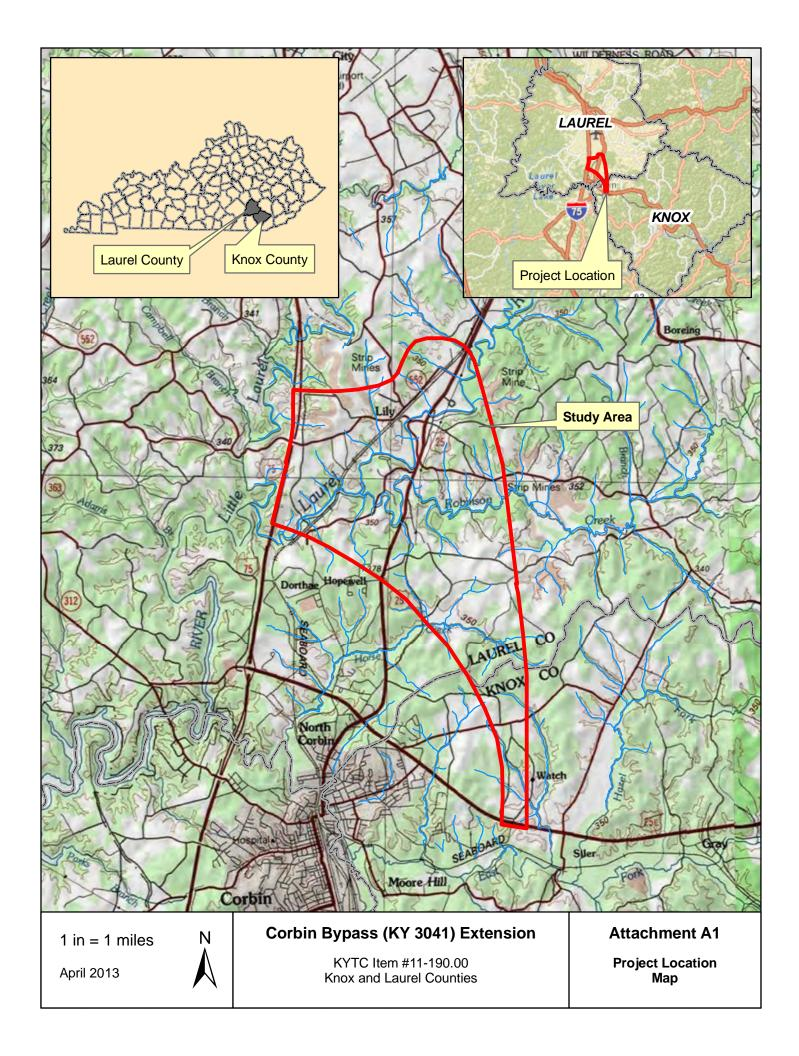
## **REFERENCES (CONT.)**

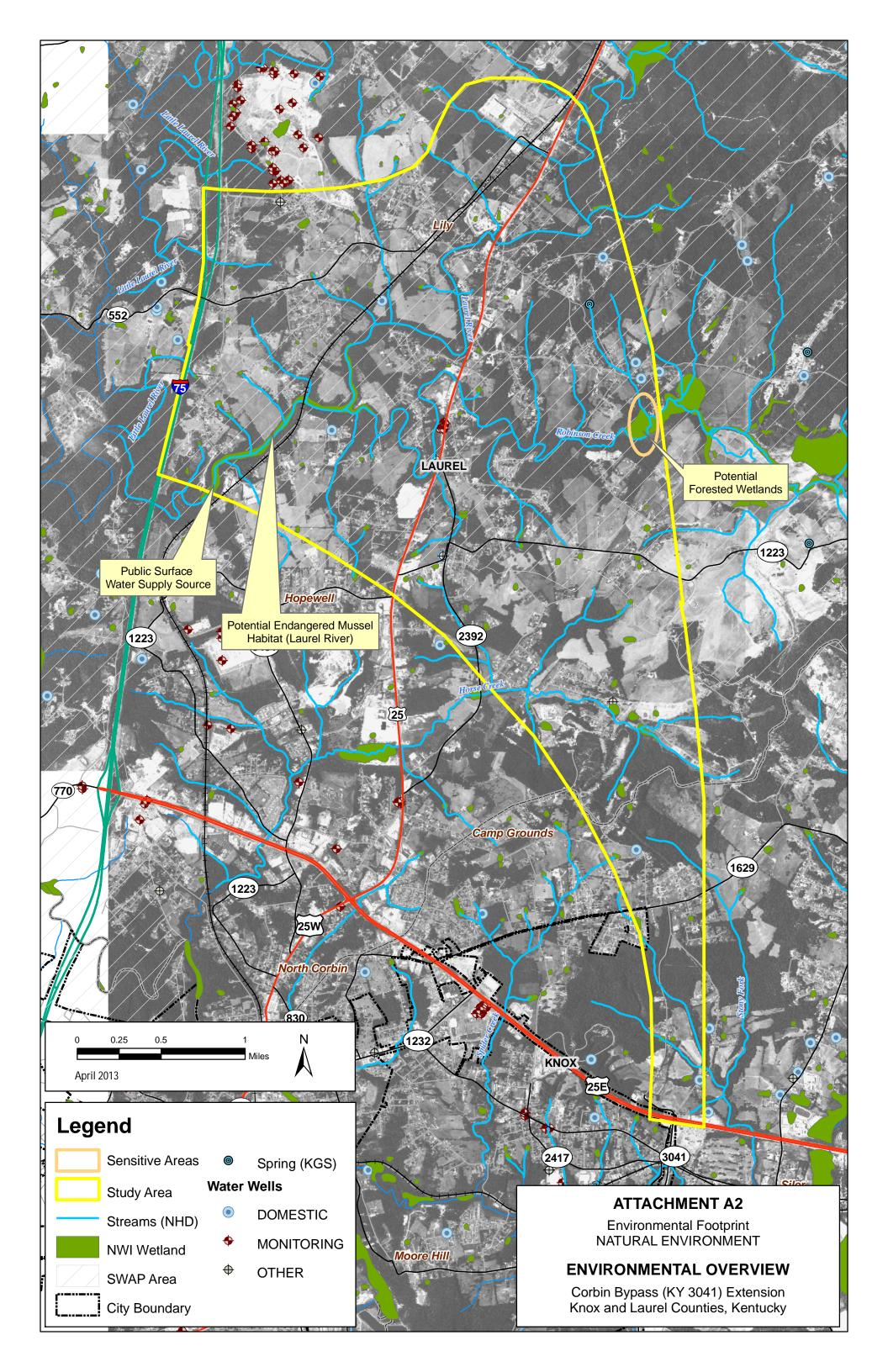
http://SoilDataMart.nrcs.usda.gov/. USDA, Natural Resources Conservation Service. Washington, D.C.

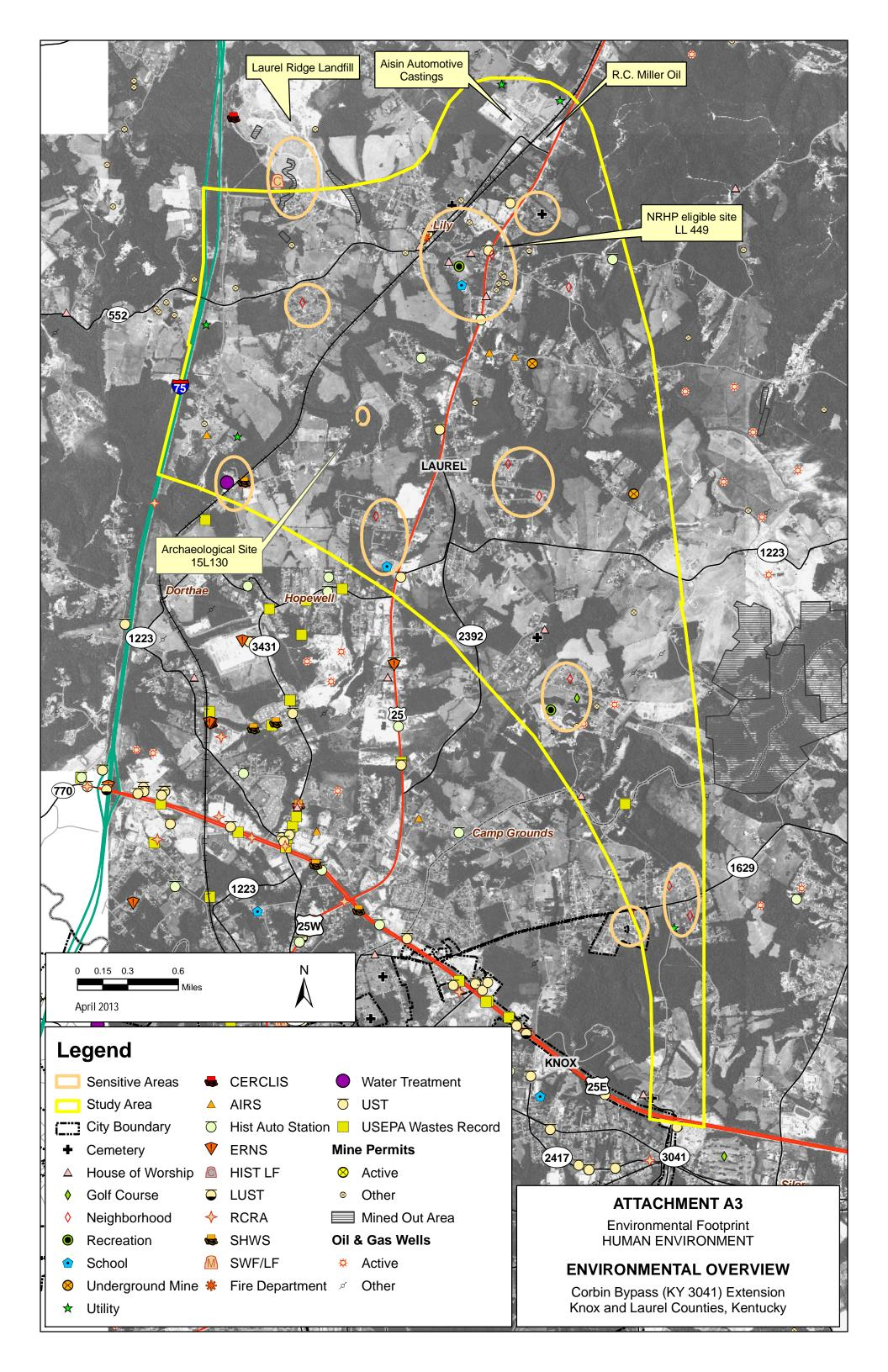
- United States Environmental Protection Agency (USEPA). 2012a. *Envirofacts Data Warehouse*. Website: http://www.epa.gov/enviro/index.html. Accessed 2 October 2012. Washington, D.C.
- United States Environmental Protection Agency (USEPA). 2012b. *Green Book: Currently Designated Nonattainment Areas for All Criteria Pollutants*. As of 20 December 2012. Website: http://epa.gov/airquality/greenbk/ancl.html#. Washington, D.C.
- United States Environmental Protection Agency (USEPA). 2013. *EJView*. Available at http://epamap14.epa.gov/ejmap/entry.html. Accessed 30 April 2013. Washington, D.C.
- United States Fish and Wildlife Service (USFWS). 2008a. Species List By County. FWS 2008 SPP LIST.xls:Knox and xls:Laurel. Updated July 30, 2008. USFWS Kentucky Ecological Services Field Office. Website: http://www.fws.gov/frankfort/EndangeredSpecies.html. Frankfort, Kentucky.
- Unites States Fish and Wildlife Service (USFWS). 2008b. *Indiana Bat Mitigation Guidance for the Commonwealth of Kentucky* and *GIS Layers of Known Myotis sodalis Habitat*. Effective Date: 05 June 2008. USFWS-Kentucky Ecological Services Field Station, Frankfort, Kentucky.
- United States Fish and Wildlife Service (USFWS). 2013a. *National Wetlands Inventory Wetlands Data Extraction Tool*. Website: http://www.fws.gov/wetlands/Data/DataDownload.html. Arlington, Virginia.
- United States Fish and Wildlife Service (USFWS). 2013b. *Information, Planning, and Conservation System.* Website: http://ecos.fws.gov/ipac/wizard/managementActionList!actionList.action. Arlington, Virginia.
- United States Geological Survey. 1970a. 7.5' Topographic Quadrangle, Corbin, Kentucky. Photorevised 1978. USGS. Reston, Virginia.
- United States Geological Survey. 1970b. 7.5' Topographic Quadrangle, Lily, Kentucky. USGS. Reston, Virginia.
- United States Geological Survey. 2004. NHD Kentucky, Upper Cumberland River Basin, Hydrologic Unit 051302. Shapefile vector data. USGS Kentucky Water Science Center. Louisville, Kentucky.
- Woods, A.J., J.M. Omernik, W.H. Martin, G.J. Pond, W.M. Andrews, S.M. Call, J.A. Comstock, and D.D. Taylor. 2002. *Ecoregions of Kentucky*. U.S. Geological Survey. Reston, Virginia.

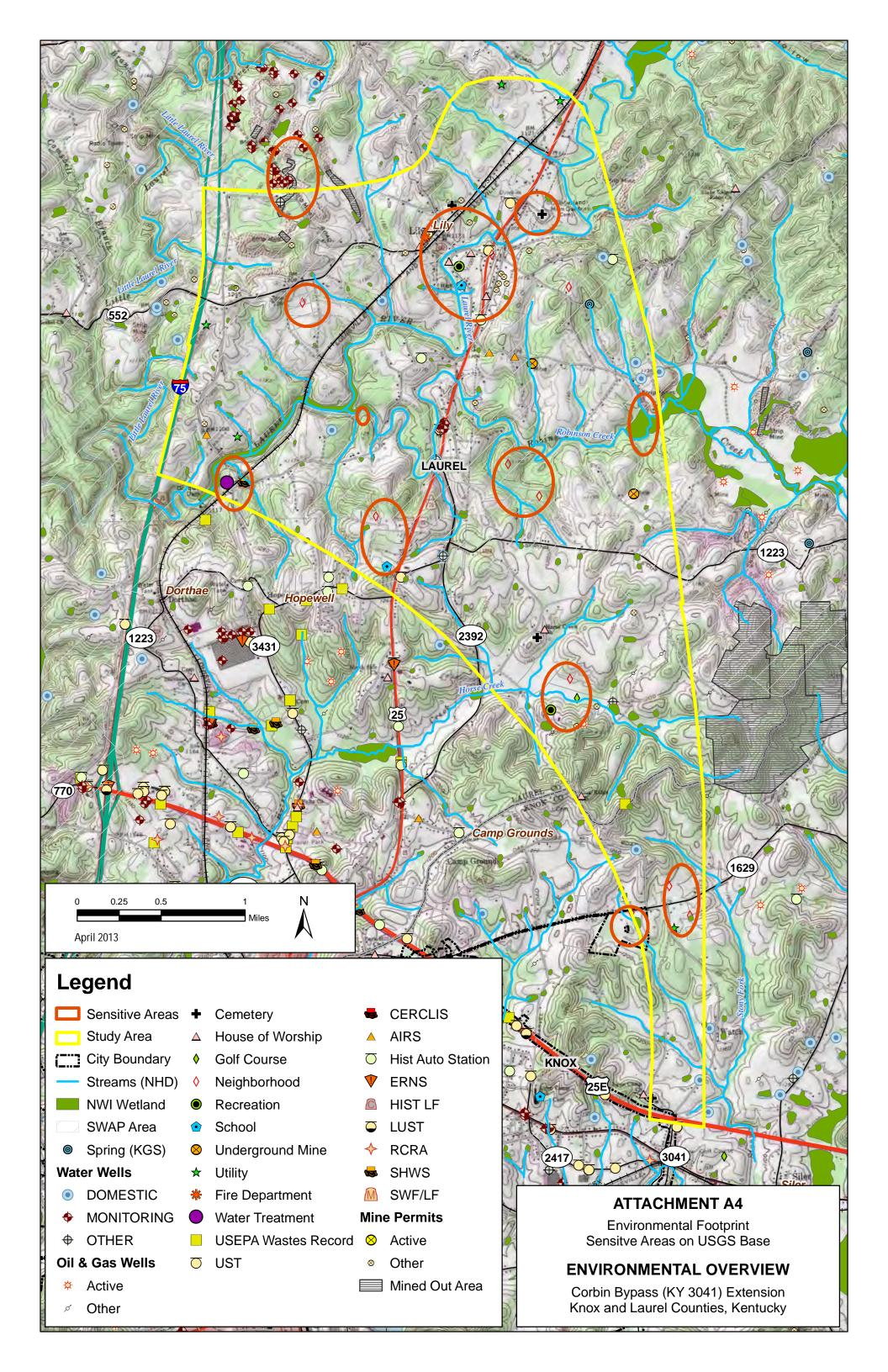
# **ATTACHMENT A**

- A1.
- Project Location Map Environmental Footprint, Natural Environment A2.
- **Environmental Footprint, Human Environment** A3.
- **Environmental Footprint on USGS Base** A4.





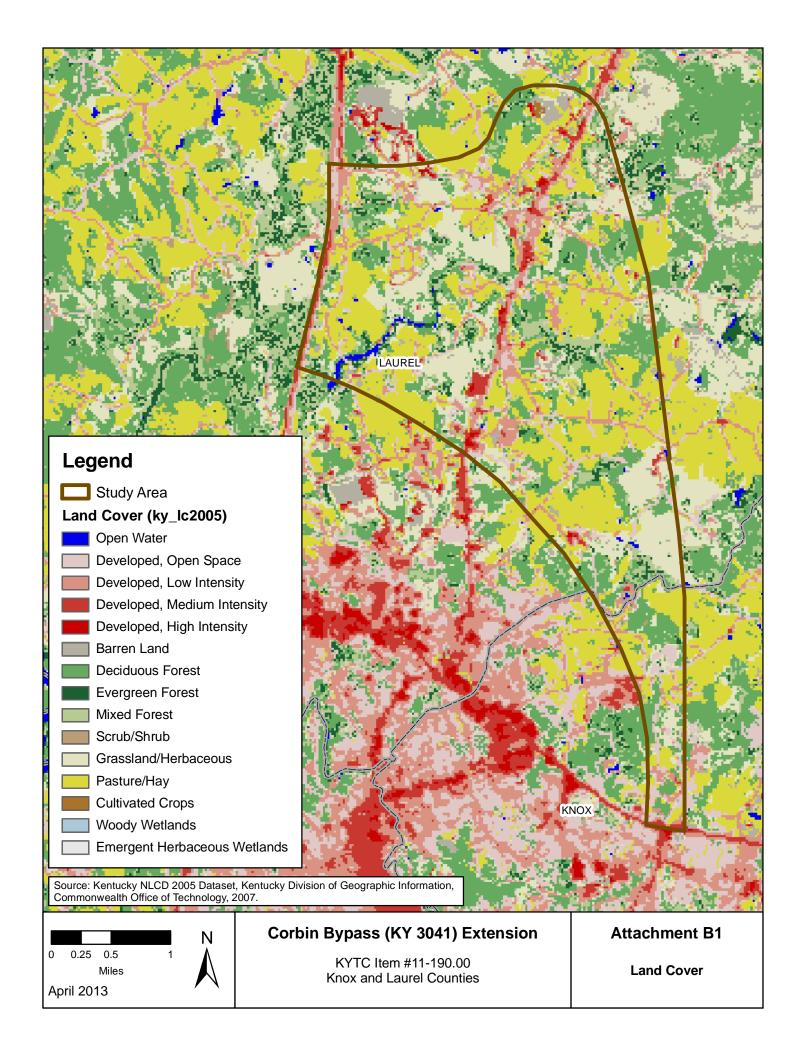




#### **ATTACHMENT B**

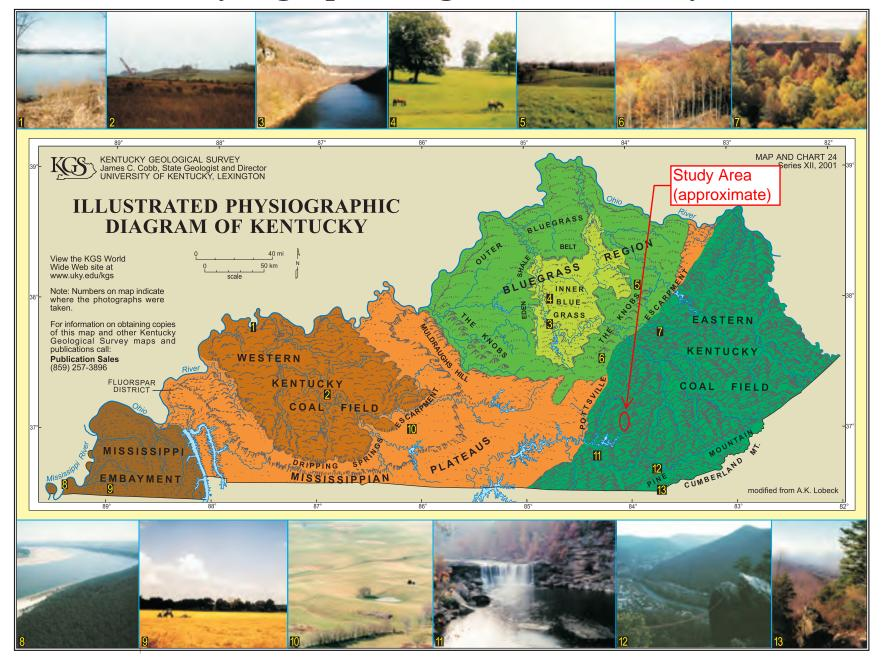
#### **Supplemental Information**

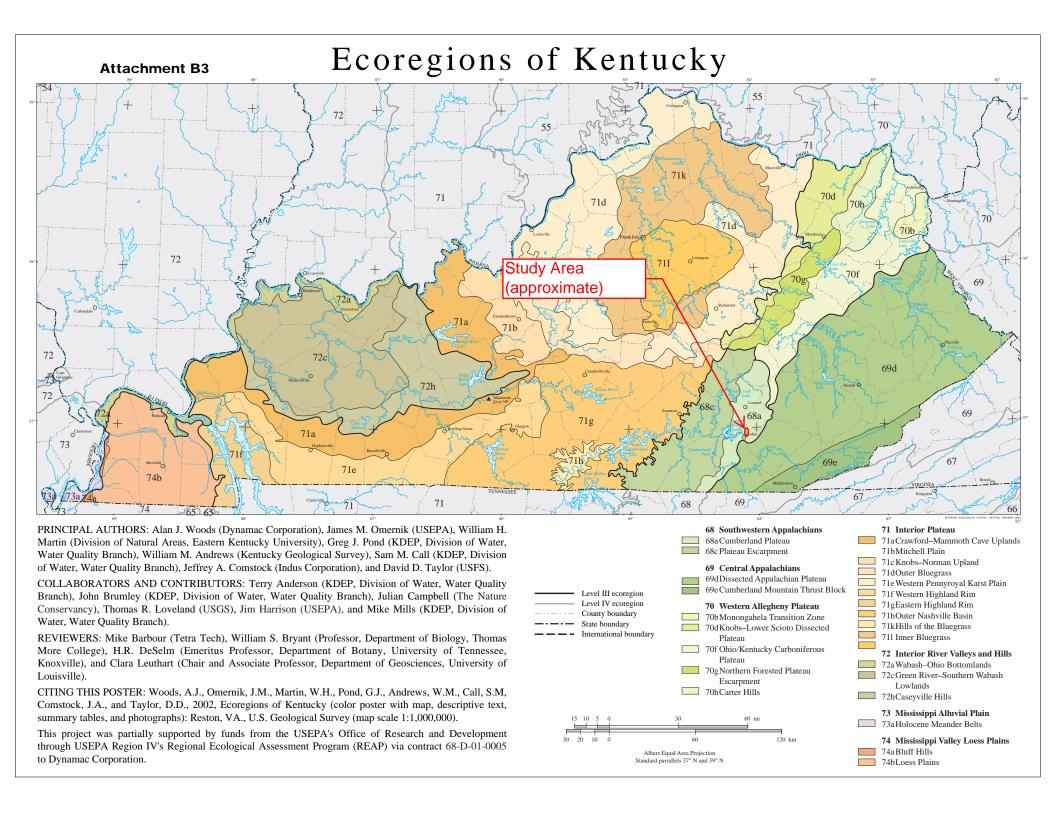
- **B1.** Land Cover (2005 Land Cover Dataset)
- B2. Physiographic Regions of Kentucky
- B3. Ecoregions of Kentucky
- **B4.** Topography
- **B5.** Geologic Maps (Knox and Laurel Counties)
- **B6.** Laurel County Karst Areas
- **B7.** Hydric Soils
- B8. Watersheds and Mapped Streams
- B9. 100-Year Floodplains and Floodways
- **B10.** NWI-Mapped Wetlands
- B11. Availability of Ground Water in Bell, Clay, Jackson, Knox, Laurel, Leslie, McCreary, Owsley, Rockcastle and Whitley Counties, Kentucky; HA-38
- **B12.** Groundwater Sensitivity Regions of Kentucky
- B13. Groundwater Resources and Public Water Supplies
- B14. USFWS Kentucky Ecological Services Field Office List of Endangered, Threatened, & Candidate Species in Knox County and Laurel County, Kentucky
- B15. KDFWR List of State-Listed Species on Corbin and Lily quads
- B16. KSNPC Response April 2, 2013
- B17. Known Threatened & Endangered Species Habitat in Project Vicinity
- **B18. UST Records List Summary**
- B19. *Environmental Data Resources,* The EDR Radius Atlas<sup>™</sup> with GeoCheck® Report (excerpt)
- **B20.** USEPA Regulated Facilities Listing
- **B21.** Prime and Other Important Farmland Soils

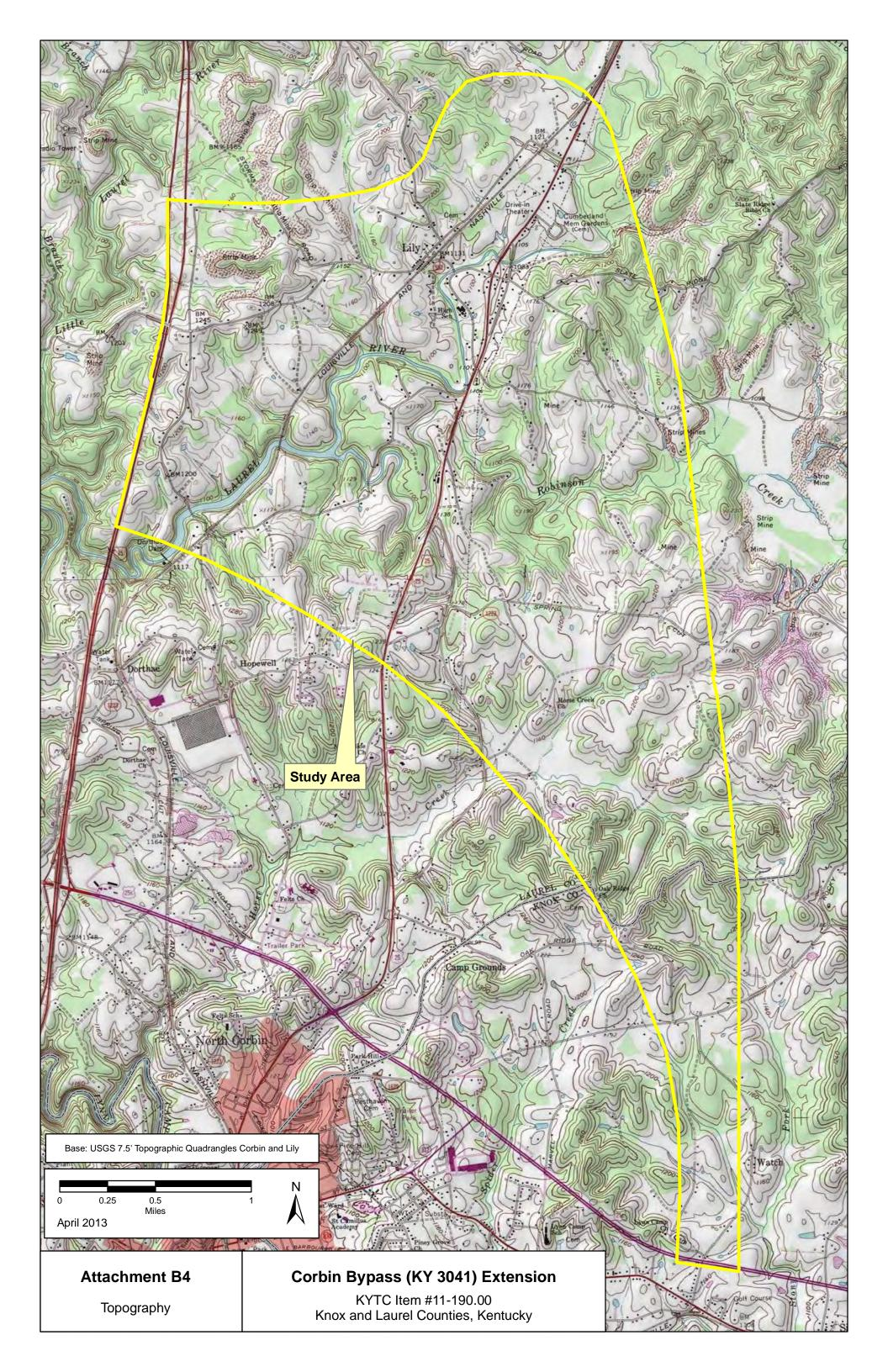


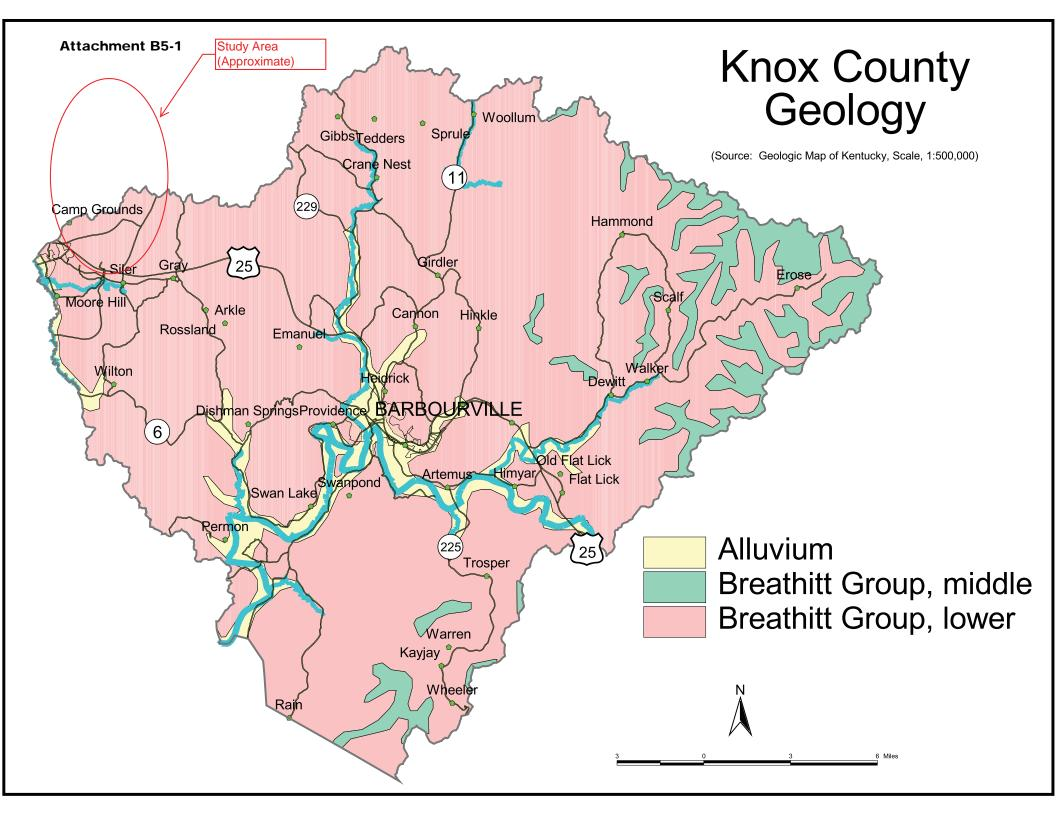
#### **Attachment B2**

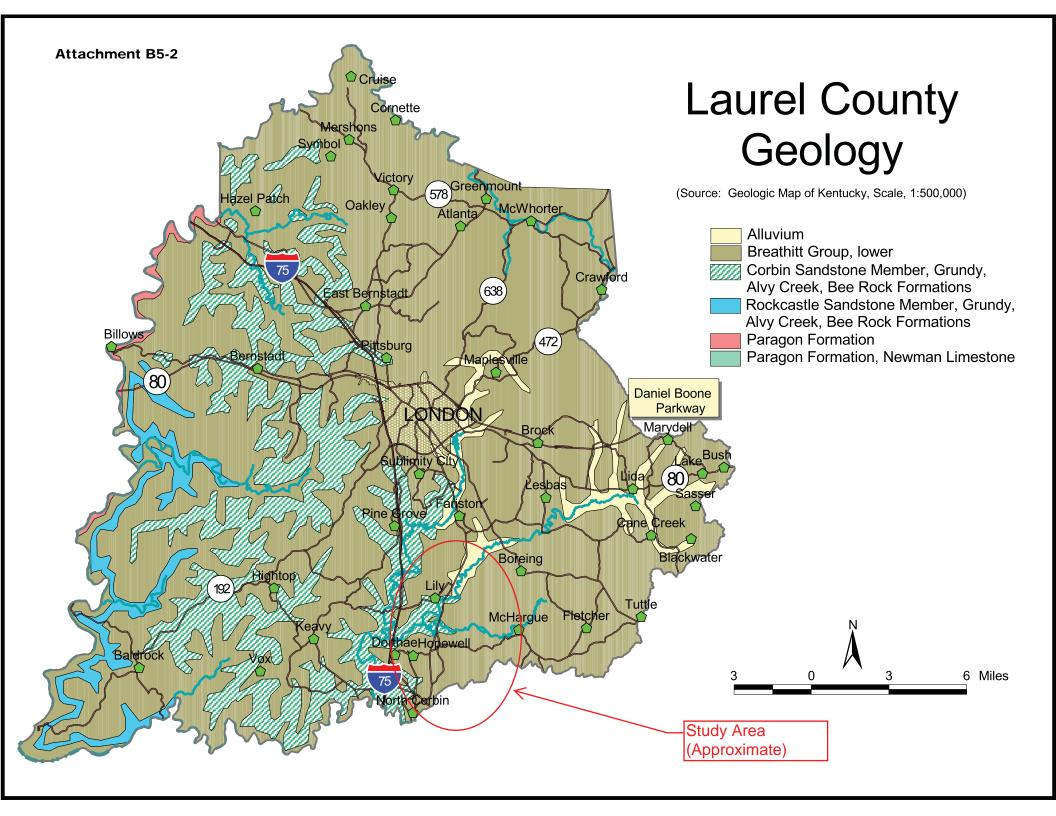
## **Physiographic Regions of Kentucky**

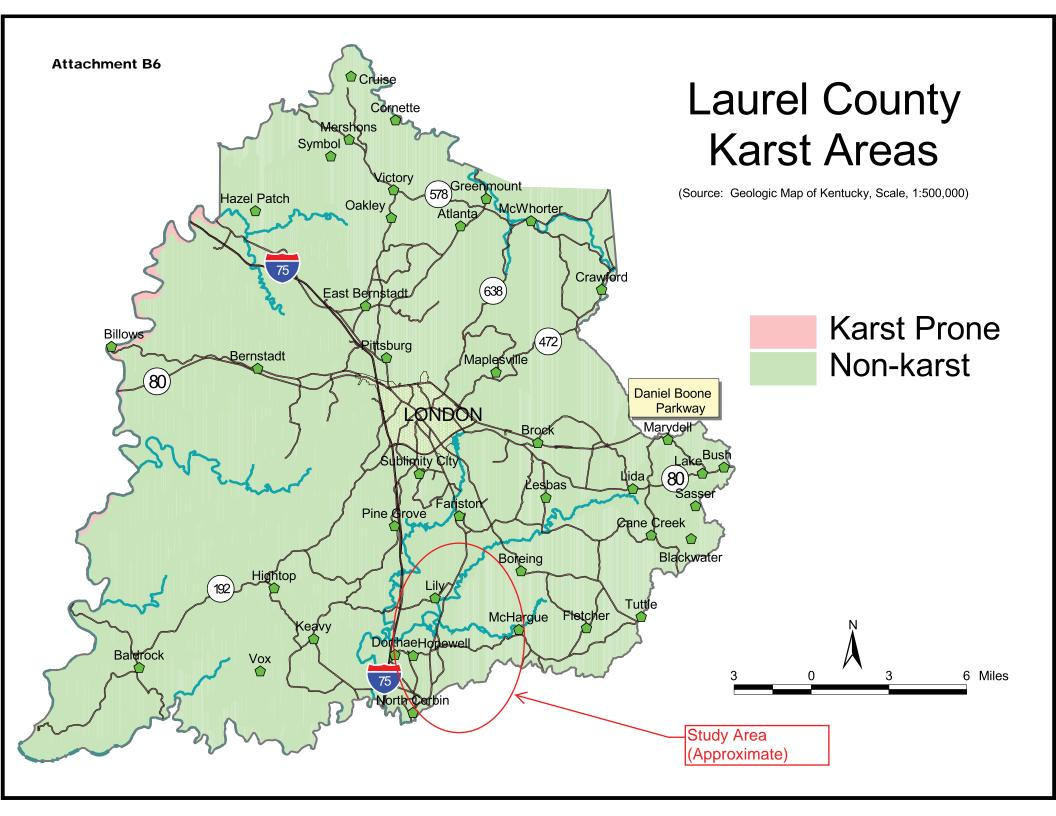


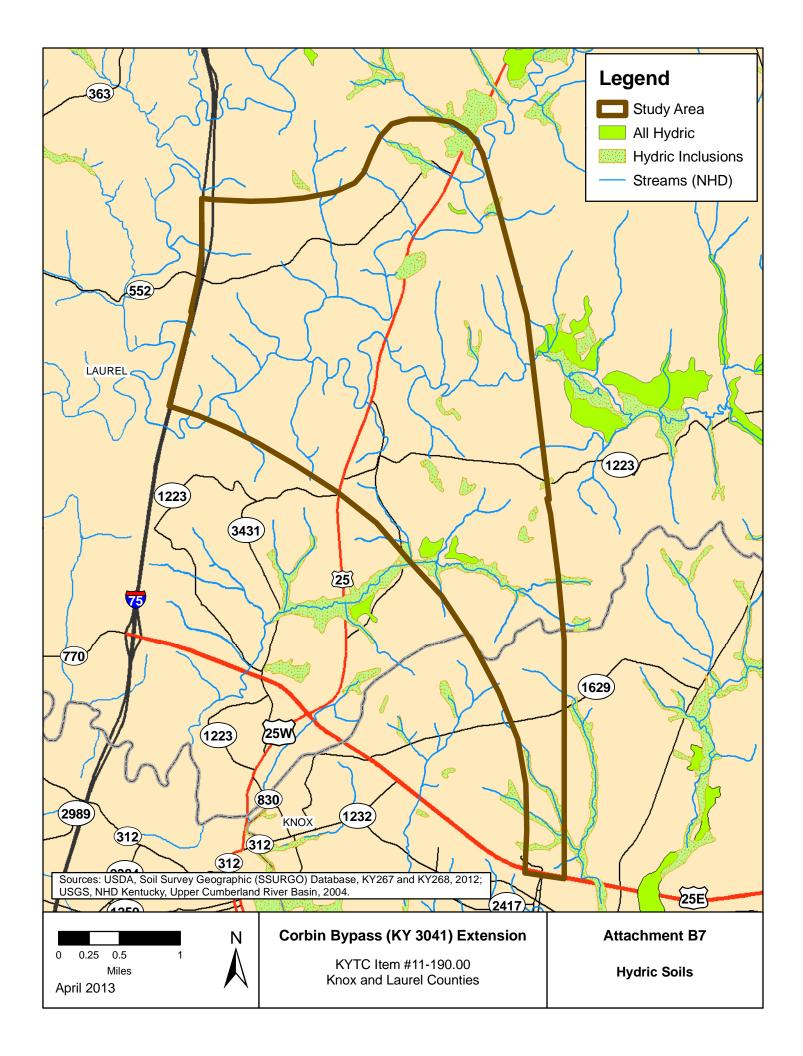


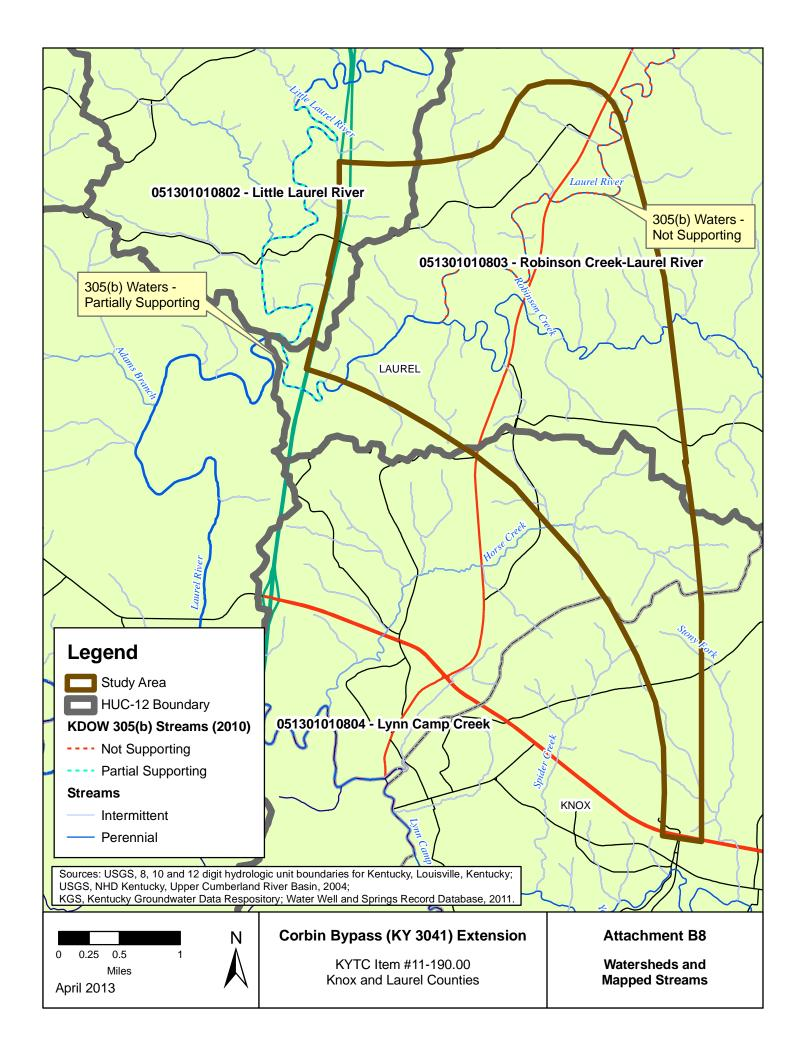


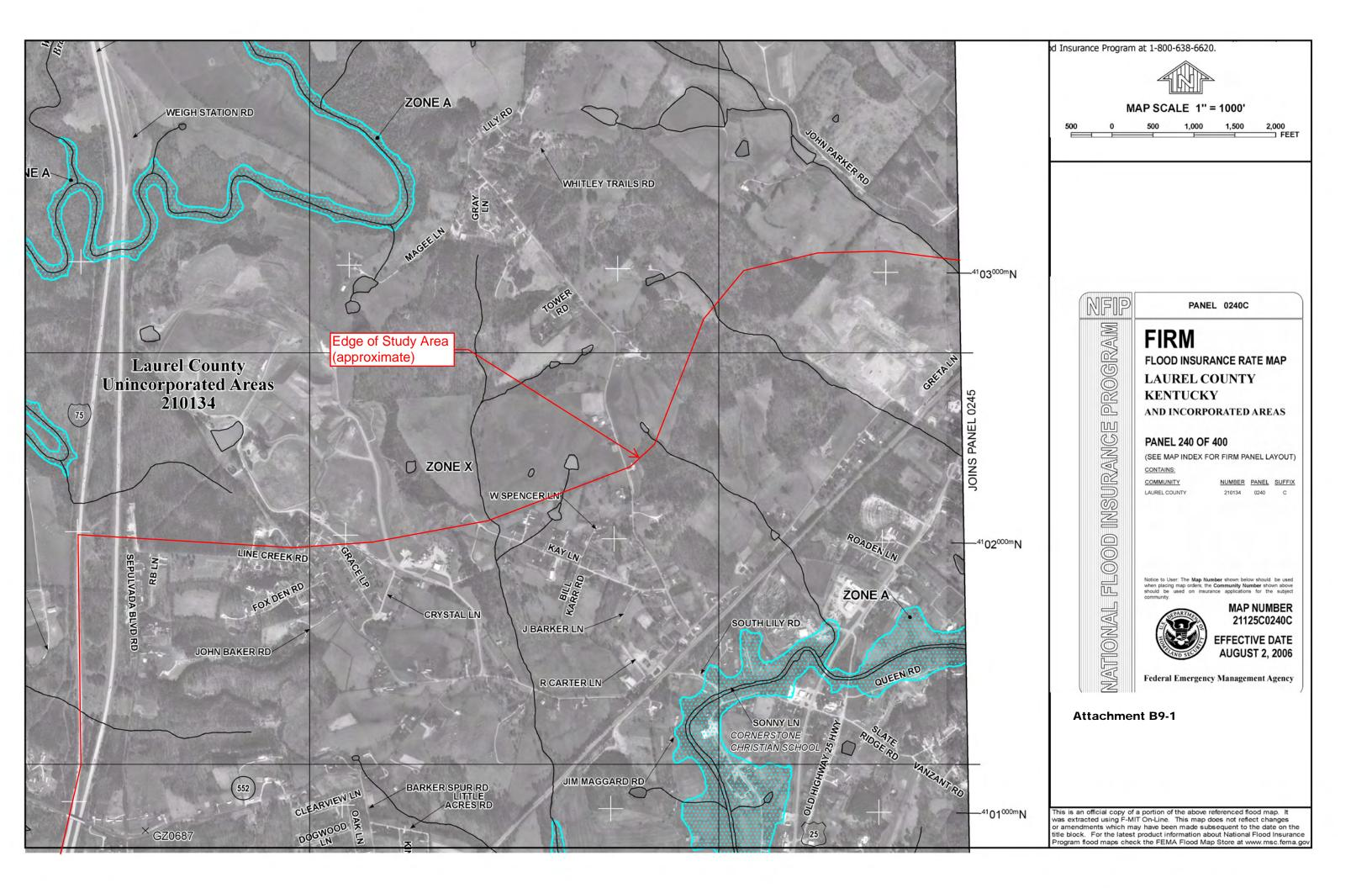


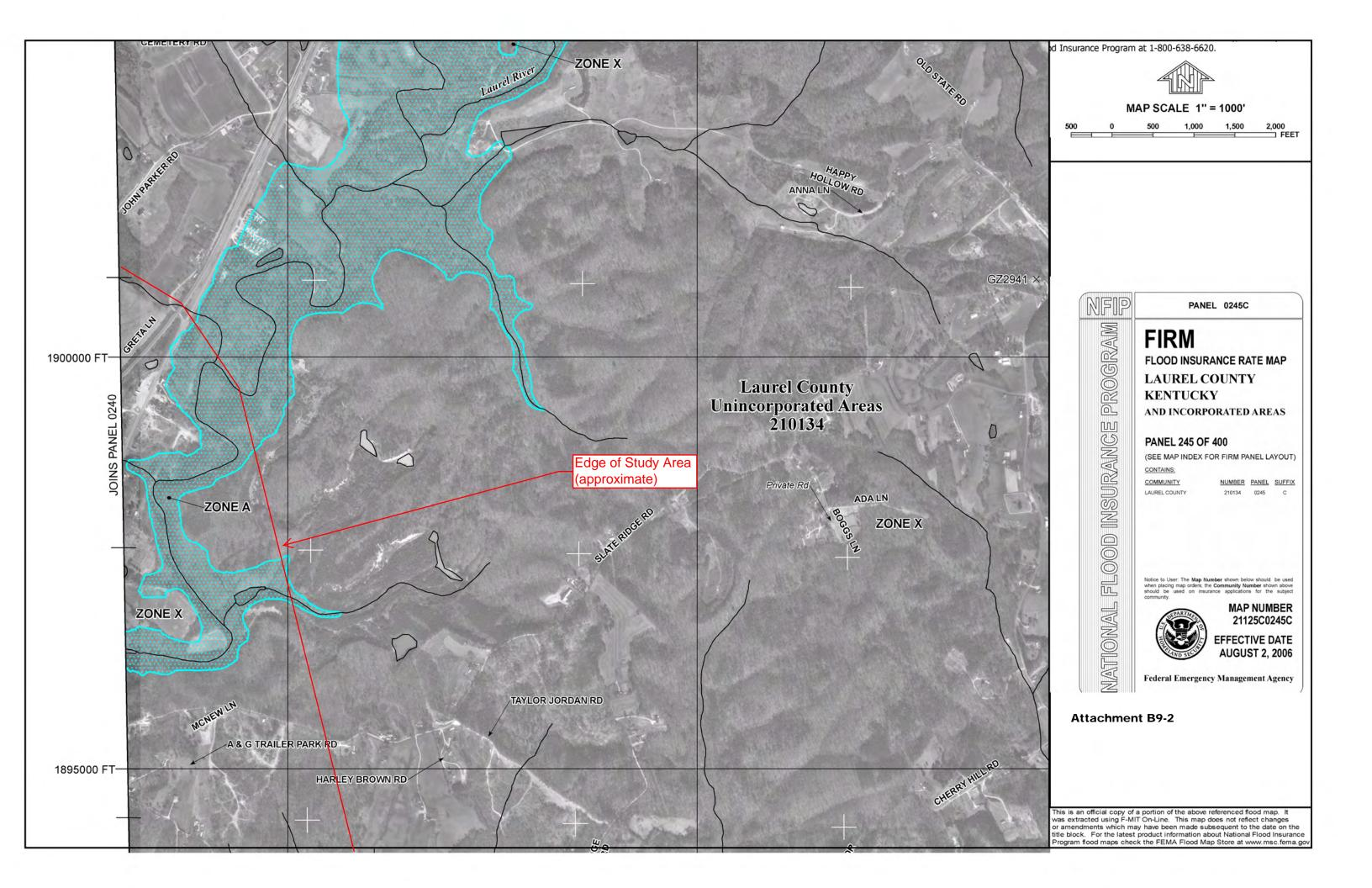


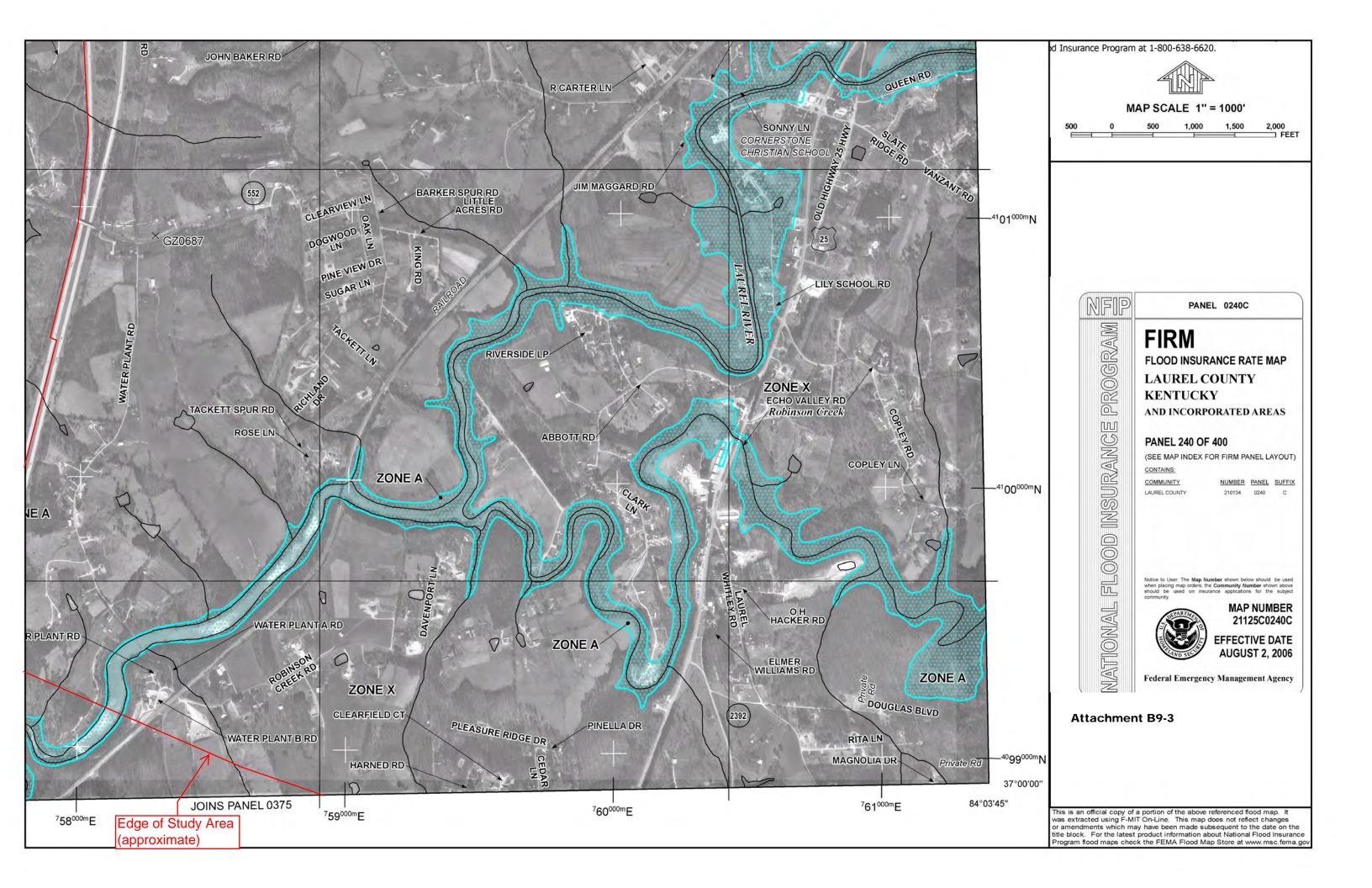


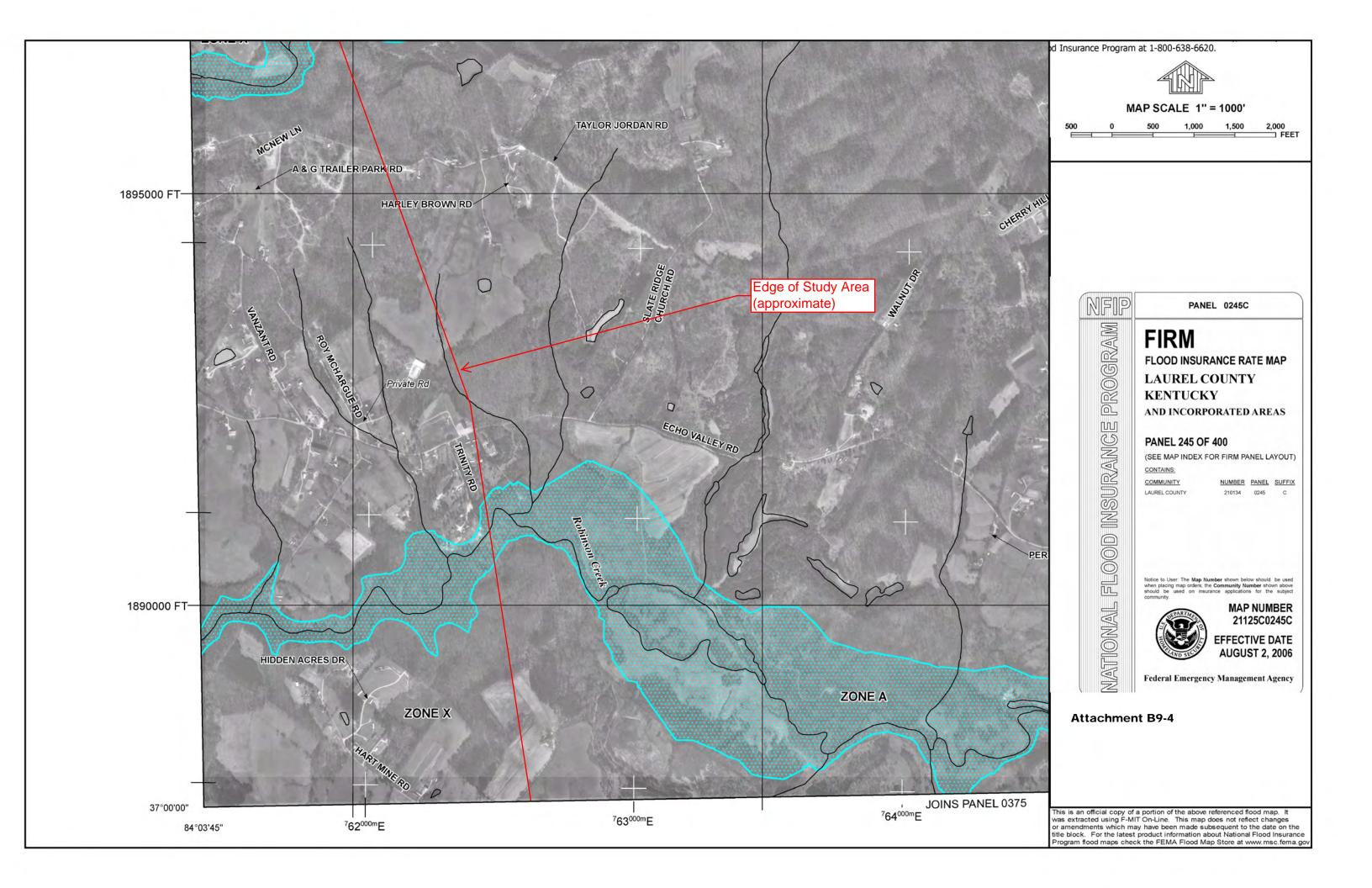


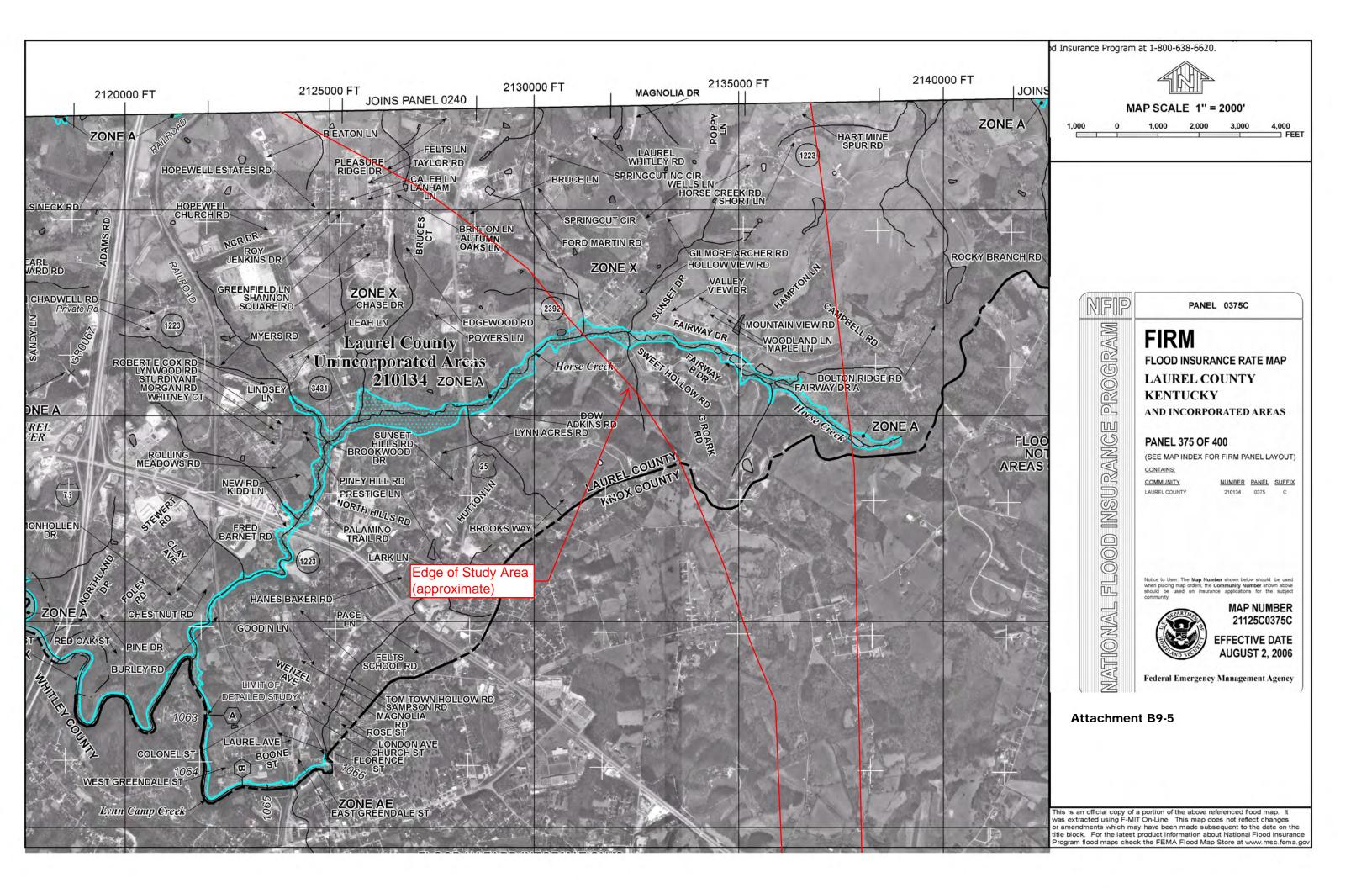


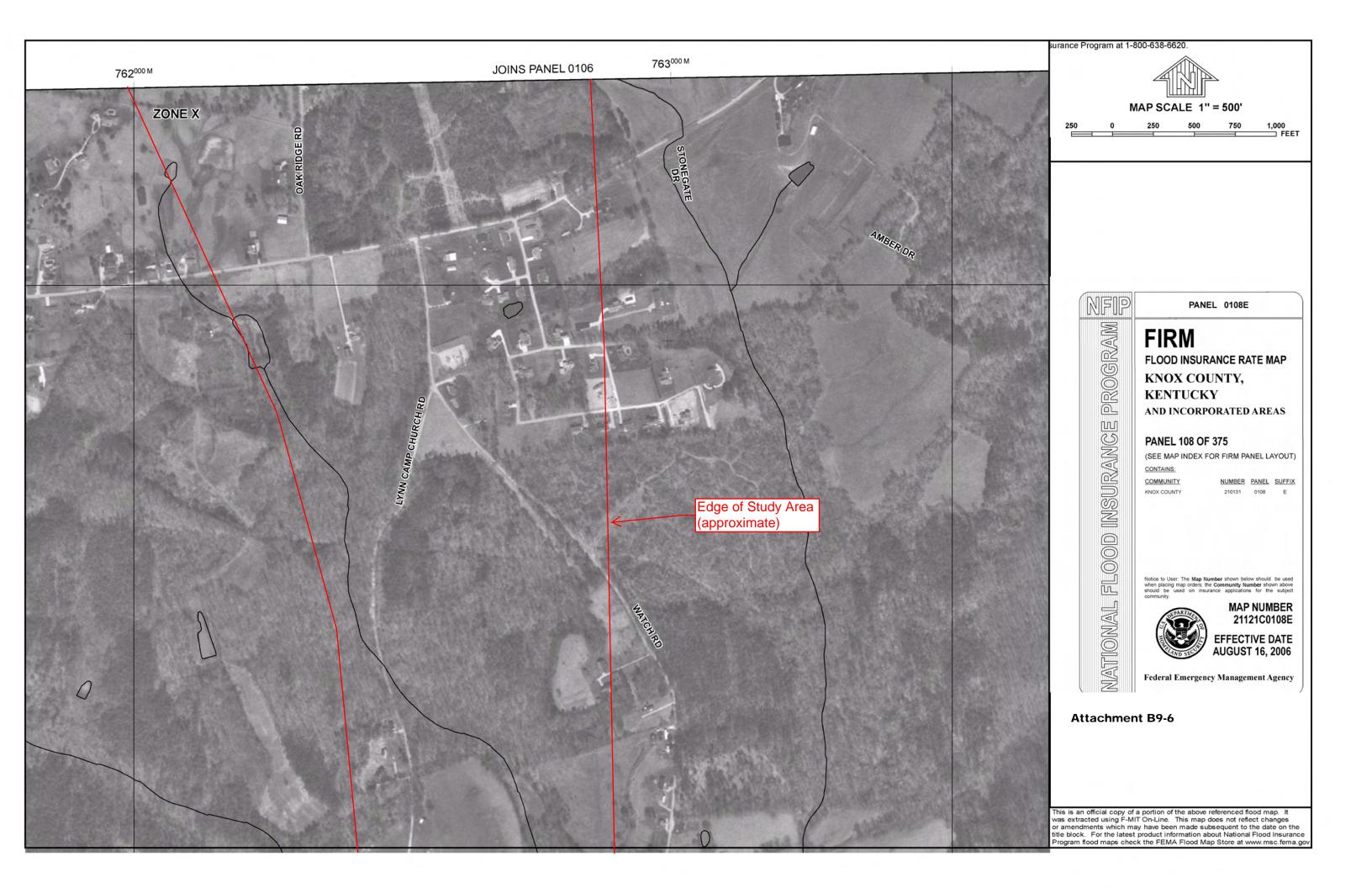


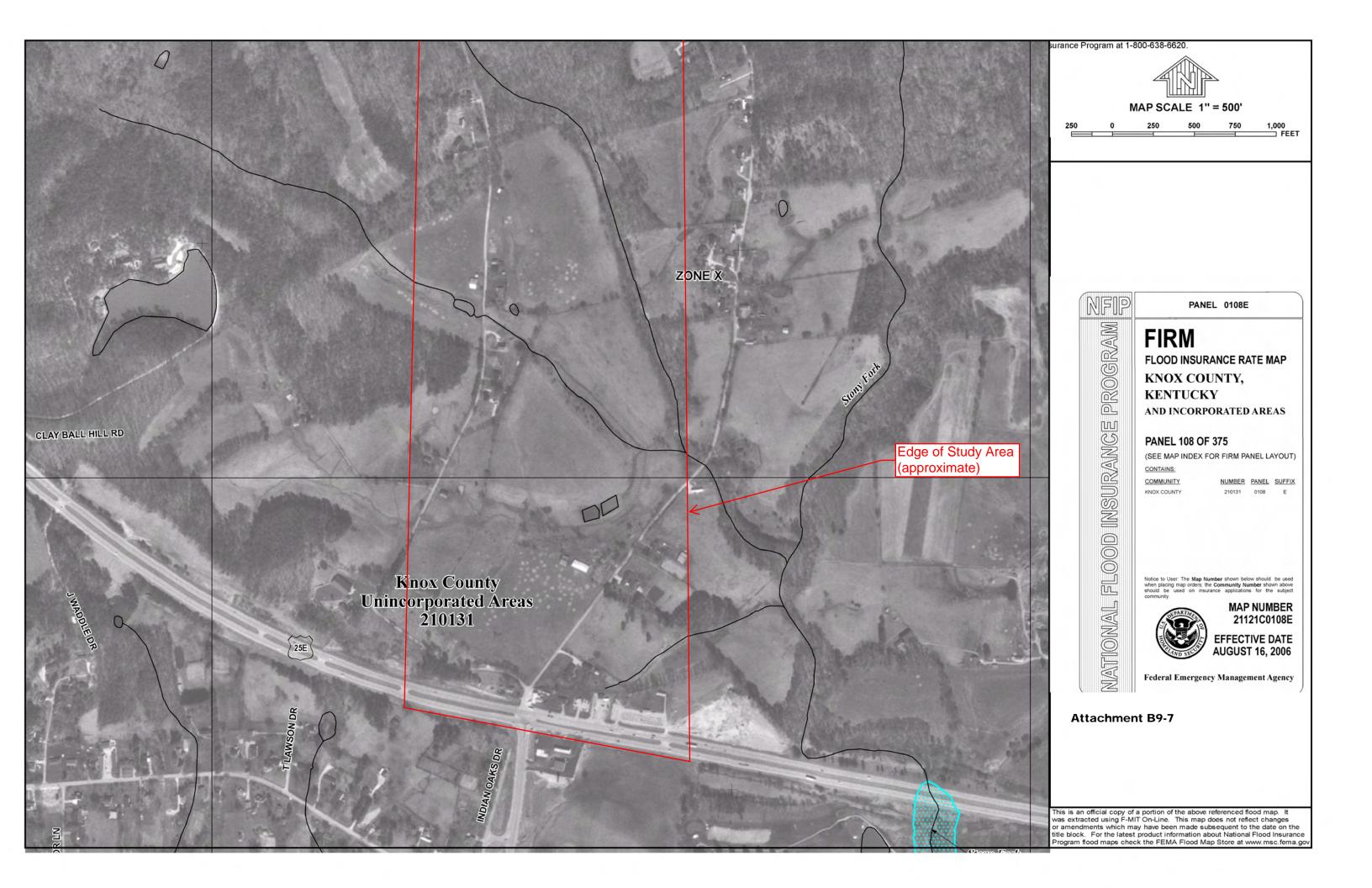


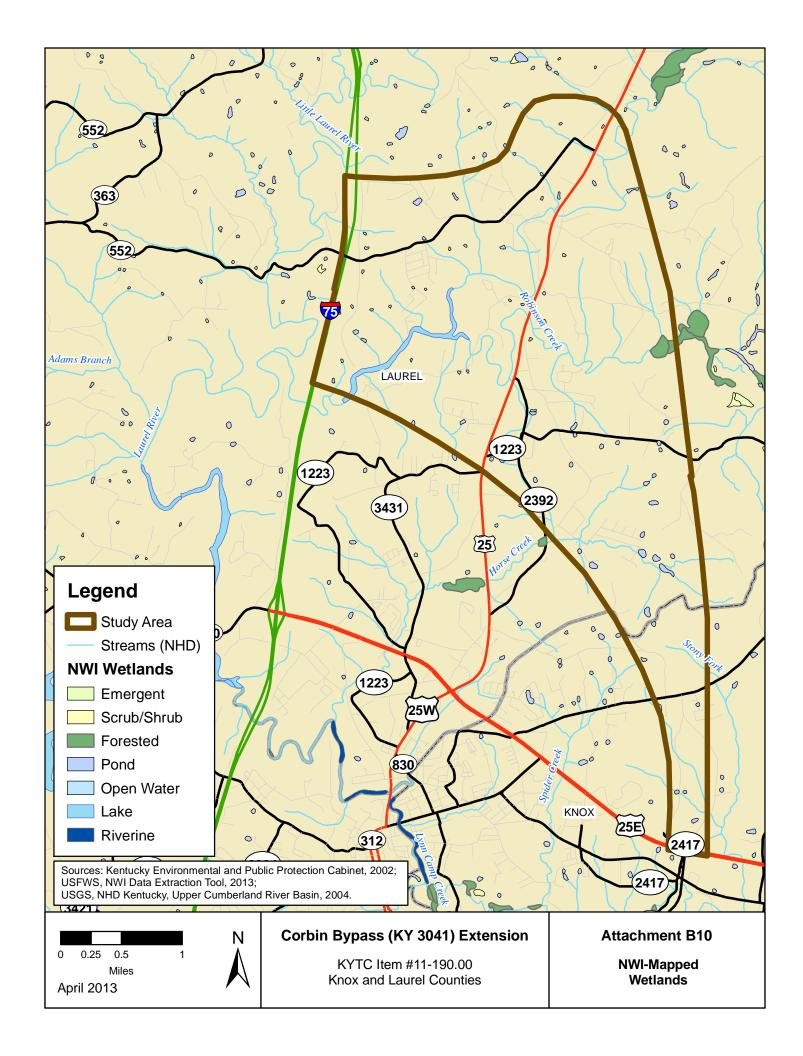












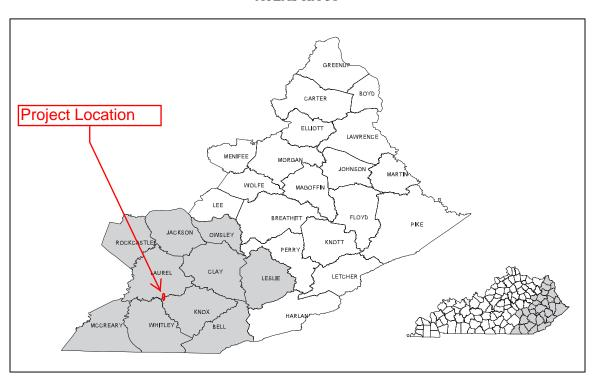
## DEPARTMENT OF THE INTERIOR UNITED STATES GEOLOGICAL SURVEY

PREPARED IN COOPERATION WITH THE COMMONWEALTH OF KENTUCKY AND THE KENTUCKY GEOLOGICAL SURVEY UNIVERSITY OF KENTUCKY

# AVAILABILITY OF GROUND WATER IN BELL, CLAY, JACKSON, KNOX, LAUREL, LESLIE, McCREARY, OWSLEY, ROCKCASTLE, AND WHITLEY COUNTIES, KENTUCKY

By Chabot Kilburn, W.E. Price, Jr., and D.S. Mull

#### HYDROLOGIC INVESTIGATIONS ATLAS HA-38

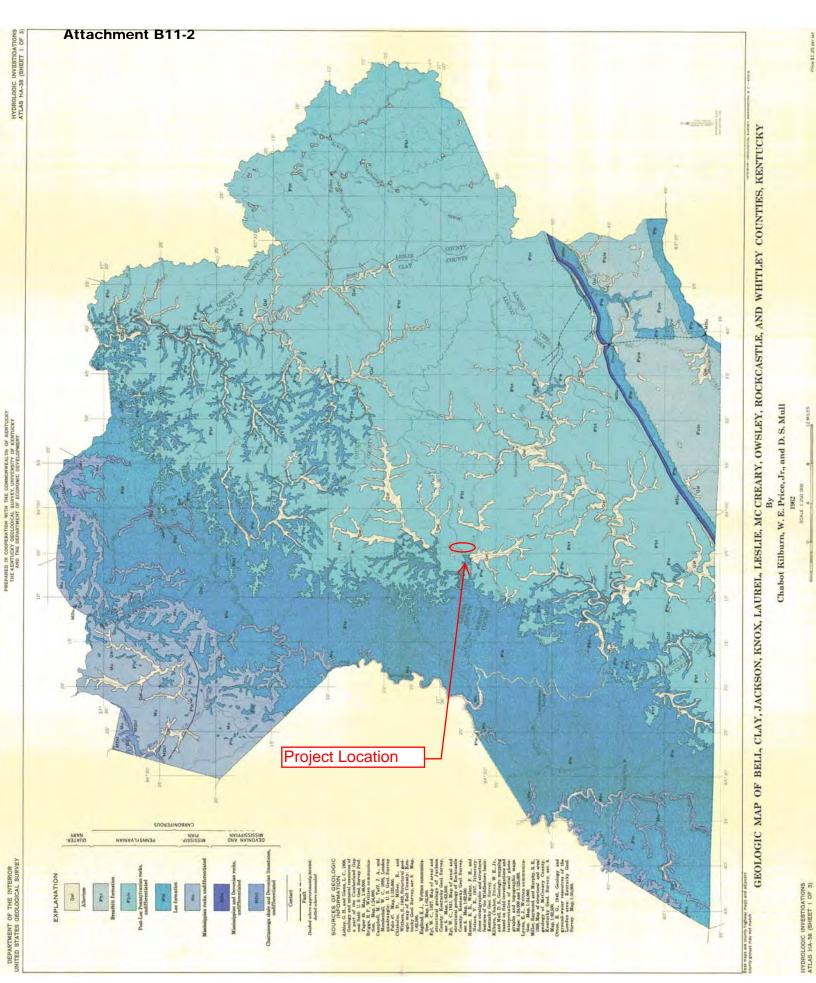


## INDEX MAP OF THE EASTERN COAL FIELD REGION, KENTUCKY, SHOWING COUNTY GROUPS AND AREA OF THIS ATLAS

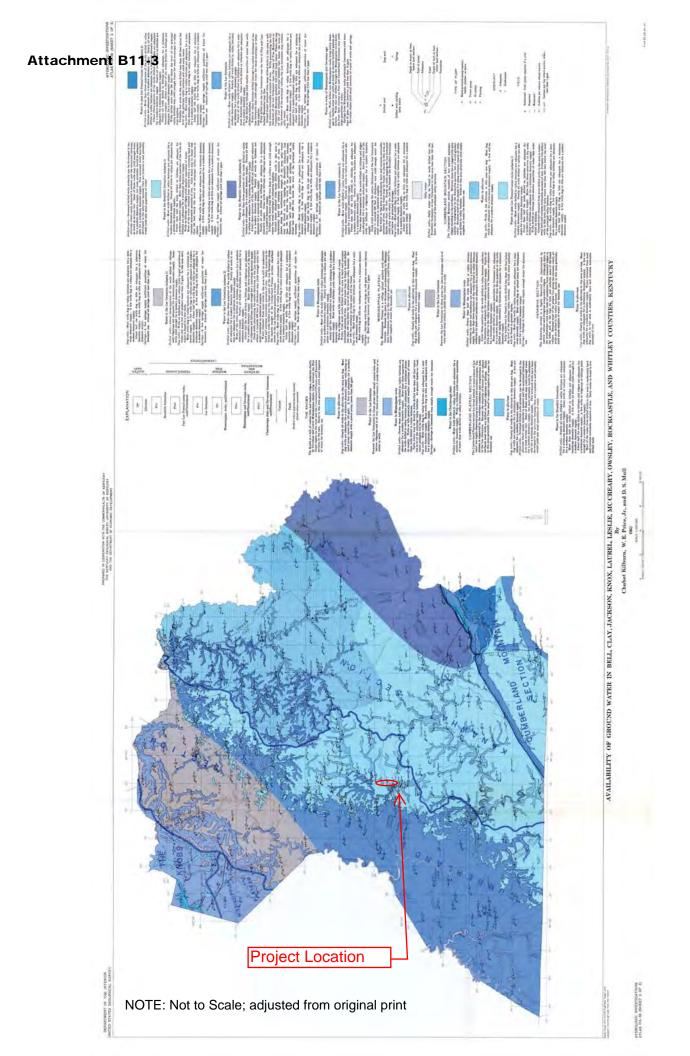
This is 1 of 3 atlases (HA-36, HA-37, HA-38) showing geology and availability of ground water in the Eastern Coal Field region, Kentucky U.S. Geological Survey Water-Supply Paper 1607 contains a text description and illustrations providing further information on the occurrence and quality of ground water in the Eastern Coal Field region.

#### PUBLISHED BY THE U.S. GEOLOGICAL SURVEY

WASHINGTON, D.C.



NOTE: Not to Scale; adjusted from original print



PREPARED IN COOPERATION WITH THE COMMONWEALTH OF KENTUCKY THE KENTUCKY GEOLOGICAL SURVEY, UNIVERSITY OF KENTUCKY AND THE DEPARTMENT OF ECONOMIC DEVELOPMENT DEPARTMENT OF THE INTERIOR UNITED STATES GEOLOGICAL SURVEY HYDROLOGIC INVESTIGATIONS ATLAS HA-38 (SHEET 3 OF 3) SERIES CHARACTER OF MINOR DIVISIONS GENERAL CHARACTER OF FORMATIONS TOPOGRAPHY HYDROLOGY Attachment B11-4 Alluvium Silt clay, and minor amounts of sand and gravel. Magoffin beds I PENNSYLVANIAN Corbin sandstone member? Livingston conglomerate

Upper

St. Louis limestone

Muldraugh formation 8

0 0 0

MISSISSIPPIAN

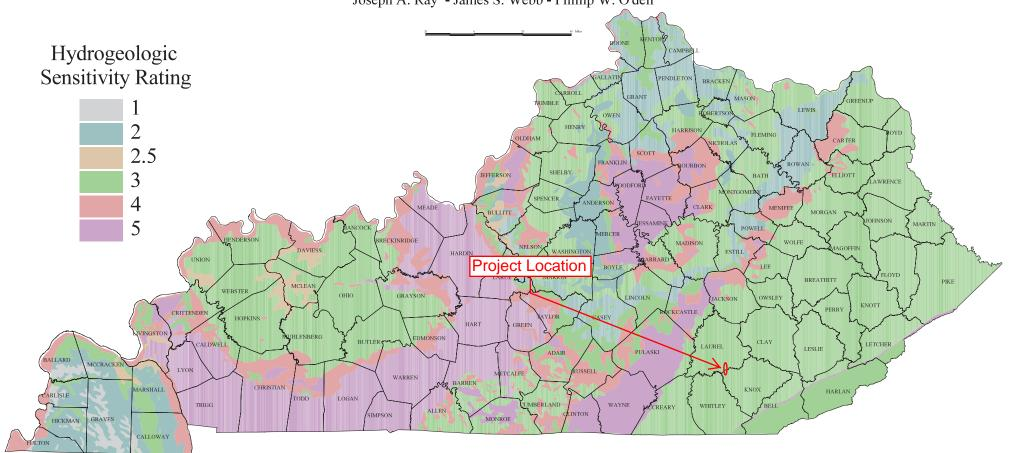
## Groundwater Sensitivity Regions of Kentucky

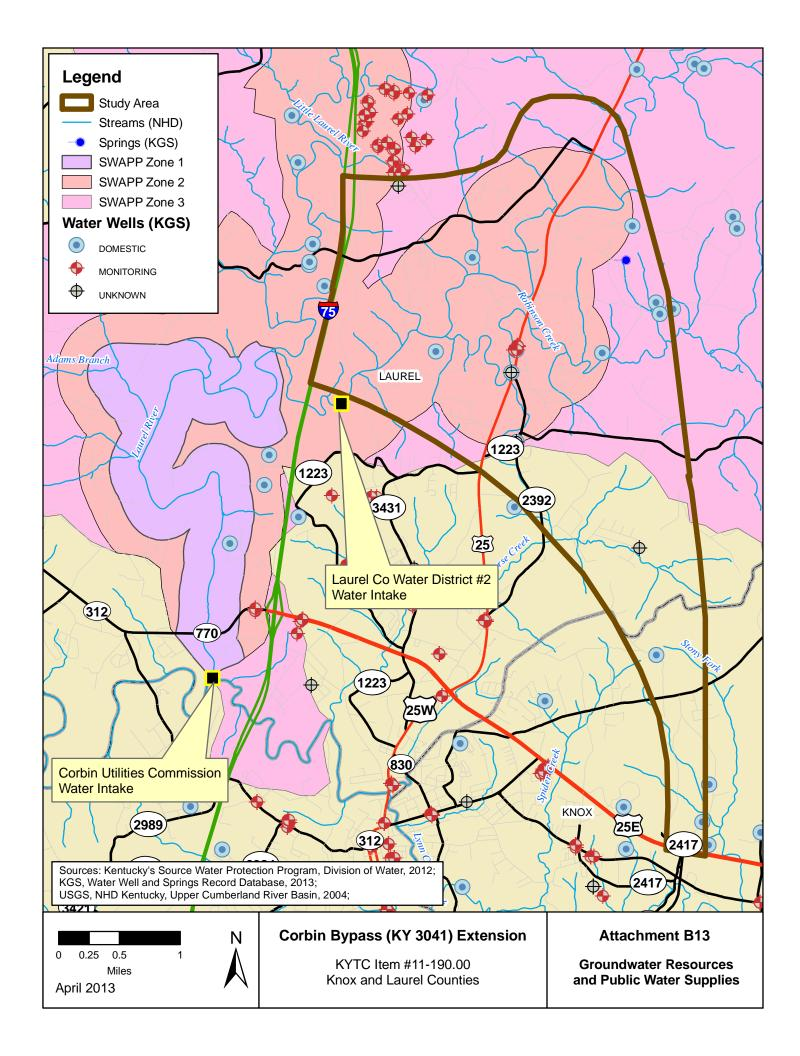
Kentucky Department for Environmental Protection Division of Water Groundwater Branch

#### 1994

Interpreted by

Joseph A. Ray - James S. Webb - Phillip W. O'dell





#### **Attachment B14-1**

PISH & WILDLIFE
SERVICE
-
A A
- 100 M 185 M

#### U.S. Fish & Wildlife Service

Kentucky Ecological Services Field Office

U.S. Fish & Wildlife Service 330 West Broadway, Rm 265 Frankfort, KY 40601 Phone: 502-695-0468

Fax: 502-695-1024

Endangered,	Threatened, a	& Candidate
Species in	KNOX_	County, KY

Group	Species	Common name	Legal* Status	Known** Potential	Special Comments
Mammals	Myotis sodalis	Indiana bat	E	Р	
Mussels	Alasmidonta atropurpurea	Cumberland elktoe	E	Р	
Fishes	Phoxinus cumberlandensis	blackside dace	Т	К	

#### NOTES:

* Key to notations: E = Endangered, T = Threatened, C = Candidate, CH = Critical Habitat
**Key to notations: K = Known occurrence record within the county, P = Potential for the species to occur within the county based upon historic range

<sup>\*\*</sup>Key to notations: K = Known occurrence record within the county, P = Potential for the species to occur within the county based upon historic range, proximity to known occurrence records, biological, and physiographic characteristics.

#### **Attachment B14-2**



U.S. Fish & Wildlife Service 330 West Broadway, Rm 265 Frankfort, KY 40601 Phone: 502-695-0468 Fax: 502-695-1024

Endangered, Threatened, & Candidate

Species in _	LAURELC	County, KY			
Group	Species	Common name	Legal* Status	Known** Potential	Special Comments
Mammals	Myotis sodalis	Indiana bat	Е	Р	
	Myotis grisescens	gray bat	E	Р	
Mussels	Villosa trabilis	Cumberland bean pearlymussel	E	К	
	Alasmidonta atropurpurea	Cumberland elktoe	E, CH	К	Critical Habitat designation in 2004: Sinking Creek, Laurel County (8 RM: mth upstream to mth Laurel Branch) (68 Federal Register 33234-33282).
	Epioblasma brevidens	Cumberlandian combshell	E	к	
	Ptychobranchus subtentum	fluted kidneyshell	С	К	
	Pegias fabula	littlewing pearlymussel	E	K	
	Epioblasma capsaeiformis	oyster mussel	E	к	
Plants	Spiraea virginiana	Virginia spiraea	Т	к	
	Platanthera integrilabia	white fringeless orchid	С	К	
Fishes	Phoxinus cumberlandensis	blackside dace	т	К	
Birds	Haliaeetus leucocephalus	bald eagle	Delisted	к	species was delisted July 9, 2007

#### NOTES:

Key to notations: E = Endangered, T = Threatened, C = Candi	idate, CH = Critical Habitat
---	------------------------------

<sup>\*\*</sup>Key to notations: K = Known occurrence record within the county, P = Potential for the species to occur within the county based upon historic range, proximity to known occurrence records, biological, and physiographic characteristics.

#### **Attachment B15**



HOME | CONTACT US | BUY LICENSES | LINKS | EVENTS | WHAT'S NEW | KENTUCKY AFIELD |

Species Information

**KDFWR Maps** 

Public Hunting Area Maps

**Game Maps** 

Download GIS Data

Links

### **Species Information**

State Threatened, Endangered, and Special Concern Species observations for selected quads

Linked life history provided courtesy of NatureServe Explorer.

Records may include both recent and historical observations.

US Status Definitions Kentucky Status Definitions

List State Threatened, Endangered, and Special Concern Species observations in 2 selected quads.

Selected quads are: Corbin, Lily.

Scientific Name and Life History	Common Name and Pictures Class Qua		Quad	US Status	KY Status	WAP	Reference
Lytrosis permagnaria	A Geometrid Moth	Insecta	Corbin	N	E		<u>Reference</u>
Alasmidonta atropurpurea	Cumberland Elktoe	Bivalvia	Corbin	LE	E	<u>Yes</u>	<u>Reference</u>
Alasmidonta atropurpurea	Cumberland Elktoe	Bivalvia	Lily	LE	E	<u>Yes</u>	<u>Reference</u>
Anodontoides denigratus	Cumberland Papershell	Bivalvia	Lily	N	E	<u>Yes</u>	<u>Reference</u>
Anodontoides denigratus	Cumberland Papershell	Bivalvia	Corbin	N	E	<u>Yes</u>	<u>Reference</u>
Myotis grisescens	Gray Myotis	Mammalia	Lily	LE	Т	<u>Yes</u>	<u>Reference</u>
Polygonia faunus	Green Comma	Insecta	Corbin	N	Н		<u>Reference</u>
Mustela nivalis	Least Weasel	Mammalia	Lily	N	S		<u>Reference</u>
Cambarus buntingi	Longclaw Crayfish	Malacostraca	Lily	N	S	<u>Yes</u>	<u>Reference</u>
Speyeria idalia	Regal Fritillary	Insecta	Lily	N	Н		<u>Reference</u>

<sup>10</sup> species are listed.

Privacy Policy | Disclaimer | Individuals with Disabilities |

Steven L. Beshear Governor



Leonard K. Peters
Secretary
Energy and Environment Cabinet

Donald S. Dott, Jr.
Director

## Commonwealth of Kentucky Kentucky State Nature Preserves Commission

801 Schenkel Lane Frankfort, Kentucky 40601-1403 502-573-2886 Voice 502-573-2355 Fax

April 2, 2013

Bill Leopold Stantec Consulting Services, Inc. 1848 Summit Road Cincinnati, OH 45237

Data Request 13-056

Dear Mr. Leopold:

This letter is in response to your data request of March 15, 2013 for the Corbin Bypass Extension from US 25E in Knox County to I-75 in Laurel County (Knox & Laurel Counties) project. We have reviewed our Natural Heritage Program Database to determine if any of the endangered, threatened, or special concern plants and animals or exemplary natural communities monitored by the Kentucky State Nature Preserves Commission occur near the project area on the Corbin and Somerset USGS Quadrangles, as shown on the map provided. Please see the attached reports for more information:

All records within the delineated area – 18 records 5-mile radius for aquatic, bird, and mammal records – 14 records

Cypripedium kentuckiense (Kentucky Lady's-slipper, KSNPC special concern) occurs within the search area and may be impacted by proposed construction work. Kentucky Lady's slipper is a globally rare plant and is listed by the United States Fish and Wildlife Service as a Species of Management Concern. Because of the species' sensitive status, its location is not given. Please contact KSNPC for more information.

Gravel Bar Communities: The reach of the Laurel River extending from about 0.5 mi upstream of Adams Branch to Dorthae Dam is the location of a series of high quality gravel bar communities. Several plant species associated with the gravel bar habitat have a "GRANK" of "G3" or higher (G2, G1). These species should be considered globally significant.

*Spiraea virginiana* (Virginia spiraea, federally threatened, KSNPC threatened) occurs on gravel bars and banks of generally fourth to sixth order streams of the Cumberland, Tennessee,



Attachment B16-2 Data Request 13-056 March 27, 2013 Page 2

and upper Ohio River drainages. This plant can be adversely impacted by disturbance within the watershed that alters the normal stream flow or water quality. A thorough search of suitable habitat by a qualified botanist is recommended.

Several rare aquatic organisms are located within five miles of the proposed project, including: *Chrosomus cumberlandensis* (Blackside Dace, federally listed threatened, KSNPC threatened), and *Etheostoma sagitta sagitta* (Cumberland Arrow Darter, federal candidate, KSNPC special concern). Aquatic species and habitats in the area are sensitive to increased turbidity, sediment, and other adverse influences on water quality. A written erosion control plan should be developed that includes stringent erosion control methods (i.e., straw bales, silt fences and erosion mats, immediate seeding and mulching of disturbed areas), which are placed in a staggered manner to provide several stages of control. All erosion control measures should be monitored periodically to ensure that they are functioning as planned. Our data are not sufficient to guarantee absence of endangered, threatened or sensitive species from the sites of proposed construction disturbance. We recommend that impacted streams be thoroughly surveyed by a qualified biologist prior to any in-stream disturbance.

I would like to take this opportunity to remind you of the terms of the data request license, which you agreed upon in order to submit your request. The license agreement states "Data and data products received from the Kentucky State Nature Preserves Commission, including any portion thereof, may not be reproduced in any form or by any means without the express written authorization of the Kentucky State Nature Preserves Commission." The exact location of plants, animals, and natural communities, if released by the Kentucky State Nature Preserves Commission, may not be released in any document or correspondence. These products are provided on a temporary basis for the express project (described above) of the requester, and may not be redistributed, resold or copied without the written permission of the Kentucky State Nature Preserves Commission's Data Manager (801 Schenkel Lane, Frankfort, KY, 40601. Phone: (502) 573-2886).

Please note that the quantity and quality of data collected by the Kentucky Natural Heritage Program are dependent on the research and observations of many individuals and organizations. In most cases, this information is not the result of comprehensive or site-specific field surveys; many natural areas in Kentucky have never been thoroughly surveyed, and new plants and animals are still being discovered. For these reasons, the Kentucky Natural Heritage Program cannot provide a definitive statement on the presence, absence, or condition of biological elements in any part of Kentucky. Heritage reports summarize the existing information known to the Kentucky Natural Heritage Program at the time of the request regarding the biological elements or locations in question. They should never be regarded as final statements on the elements or areas being considered, nor should they be substituted for on-site surveys required for environmental assessments. We would greatly appreciate receiving any pertinent information obtained as a result of on-site surveys.



Attachment B16-3
Data Request 13-056
March 27, 2013
Page 3

If you have any questions or if I can be of further assistance, please do not hesitate to contact me.

Sincerely,

Sara Hines
Data Manager

SLD/SGH

Data Report and Interpretation Key



Enclosures:

## Endangered, Threatened, and Special Concern Plants, Animals, and Natural Communities by HUC-11 Watershed(s)

Kentucky State Nature Preserves
Commission
801 Schenkel Lane
Frankfort, KY 40601
(502) 573-2886 (phone)
(502) 573-2355 (fax)

www.naturepreserves.ky.gov

#### **Attachment B16-5**

Watershed Report of Endangered, Threatened, and Special Concern Plants, Animals, and Natural Communities of Kentucky Kentucky State Nature Preserves Commission

Kentucky State	e Nature Preserves Comm	ission				# of Occurrences					
Watershed	Taxonomic Group	Scientific name	Common name	Statuses	Ranks	E	H	F	X	U	
5130101450 -	- Little Laurel River										
5130101450	Vascular Plants	Agalinis decemloba	Ten-lobed False Foxglove	E/	G4Q / S1	1	0	0	0	0	
5130101450	Vascular Plants	Ageratina luciae-brauniae	Lucy Braun's White Snakeroot	S / SOMC	G3 / S3	3	0	0	0	0	
5130101450	Vascular Plants	Baptisia tinctoria	Yellow Wild Indigo	T /	G5 / S1S2	1	0	0	0	0	
5130101450	Vascular Plants	Bartonia virginica	Yellow Screwstem	T /	G5 / S2	4	0	0	0	0	
5130101450	Vascular Plants	Calopogon tuberosus	Grass Pink	E /	G5 / S1	0	0	0	1	0	
5130101450	Vascular Plants	Carex gigantea	Large Sedge	E /	G4 / S1S2	1	0	0	0	0	
5130101450	Vascular Plants	Castanea pumila	Allegheny Chinkapin	T /	G5 / S2	1	0	0	0	0	
5130101450	Vascular Plants	Coeloglossum viride var. virescens	Long-bract Green Orchis	X /	G5T5 / SX	0	0	0	3	0	
5130101450	Vascular Plants	Eriophorum virginicum	Tawny Cotton-grass	E/	G5 / S1?	1	0	0	0	0	
5130101450	Vascular Plants	Gentiana decora	Showy Gentian	S /	G4? / S3	1	0	0	0	0	
5130101450	Vascular Plants	Gratiola pilosa	Shaggy Hedgehyssop	T /	G5? / S2	3	0	0	0	0	
5130101450	Vascular Plants	Gratiola viscidula	Short's Hedgehyssop	S /	G4G5 / S3	1	1	0	3	0	
5130101450	Vascular Plants	Hexastylis contracta	Southern Heartleaf	E / SOMC	G3 / S1	2	0	0	0	0	
5130101450	Vascular Plants	Hypericum crux-andreae	St. Peter's-wort	T /	G5 / S2S3	3	2	0	0	0	
5130101450	Vascular Plants	Lilium philadelphicum	Wood Lily	T /	G5 / S2S3	2	0	0	0	0	
5130101450	Vascular Plants	Lobelia nuttallii	Nuttall's Lobelia	Τ/	G4G5 / S2	10	6	2	0	0	
5130101450	Vascular Plants	Platanthera cristata	Yellow-crested Orchid	T /	G5 / S1S2	6	3	0	0	0	
5130101450	Vascular Plants	Platanthera integrilabia	White Fringeless Orchid	E/C	G2G3 / S1	2	0	1	0	0	
130101450	Vascular Plants	Polygala cruciata	Crossleaf Milkwort	E/	G5 / S1	0	3	0	0	0	
5130101450	Vascular Plants	Potamogeton pulcher	Spotted Pondweed	T /	G5 / S1S2	1	0	0	0	0	
5130101450	Vascular Plants	Rhynchospora recognita	Globe Beaked-rush	S/	G5? / S3	4	0	0	0	0	
5130101450	Vascular Plants	Scleria ciliata	Fringed Nutrush	N/	G5 / SNA	1	0	0	0	0	
5130101450	Vascular Plants	Solidago gracillima	Southern Bog Goldenrod	S/	G4? / S2?	2	0	0	0	0	
5130101450	Vascular Plants	Solidago simplex ssp. randii var. racemosa	Rand's Goldenrod	S /	G5T3? / S3	1	0	0	0	0	
5130101450	Vascular Plants	Spiraea virginiana	Virginia Spiraea	T / LT	G2 / S2	3	0	1	0	0	
5130101450	Vascular Plants	Stenanthium gramineum	Eastern Featherbells	T /	G4G5 / S2S3	2	0	0	1	0	
5130101450	Vascular Plants	Symphyotrichum concolor	Eastern Silvery Aster	T /	G5 / S2	1	0	0	0	0	
5130101450	Vascular Plants	Tephrosia spicata	Spiked Hoary-pea	E /	G4G5 / S1S2	0	1	0	0	0	
ata Current a	as of March 2013						Page	2 of 4			

**Attachment B16-6** 

Watershed Report of Endangered, Threatened, and Special Concern Plants, Animals, and Natural Communities of Kentucky Kentucky State Nature Preserves Commission

tentucky State Nature Preserves Commission							# of Occurrences					
Vatershed	Taxonomic Group	Scientific name	Common name	Statuses	Ranks	E	Н	F	X	U		
130101450	Vascular Plants	Vernonia noveboracensis	New York Ironweed	N /	G5 / S3S4	12	0	0	1	0		
5130101450	Gastropods	Fumonelix wetherbyi	Clifty Covert	S/	G2G3 / S2	2	0	0	0	0		
5130101450	Freshwater Mussels	Alasmidonta atropurpurea	Cumberland Elktoe	E / LE STWG	G1G2 / S1	0	0	0	1	0		
5130101450	Freshwater Mussels	Anodontoides denigratus	Cumberland Papershell	E / SOMC STWG	G1 / S1	0	0	0	3	0		
5130101450	Crustaceans	Cambarus buntingi	Longclaw Crayfish	S / Currently Stable	G4Q / S3S4	4	0	0	0	0		
5130101450	Insects	Lytrosis permagnaria	A Geometrid Moth	E / SOMC	G3G4 / S1	0	3	0	0	0		
5130101450	Insects	Nannothemis bella	Elfin Skimmer	E/	G4 / S1S2	0	4	0	0	0		
130101450	Insects	Polygonia faunus	Green Comma	H /	G5 / SH	0	3	0	0	0		
5130101450	Insects	Speyeria idalia	Regal Fritillary	H / SOMC	G3 / SH	0	0	0	1	0		
130101450	Reptiles	Eumeces anthracinus	Coal Skink	T / STWG	G5 / S2	1	0	0	0	0		
130101450	Reptiles	Pituophis melanoleucus melanoleucus	Northern Pine Snake	E / SOMC STWG	G4T4 / S2	0	1	0	0	0		
5130101450	Breeding Birds	Aimophila aestivalis	Bachman's Sparrow	E / SOMC STWG	G3 / S1B	0	0	0	1	0		
5130101450	Breeding Birds	Ardea herodias	Great Blue Heron	N/	G5 / S3B,S4N	1	0	0	0	0		
5130101450	Breeding Birds	Cistothorus platensis	Sedge Wren	S / STWG	G5 / S3B	0	2	0	0	0		
130101450	Breeding Birds	Haliaeetus leucocephalus	Bald Eagle	T / Delisted STWG	G5 / S2B,S2S3N	2	0	0	0	0		
5130101450	Breeding Birds	Picoides borealis	Red-cockaded Woodpecker	X / LE STWG	G3 / SX	0	0	0	1	0		
130101450	Mammals	Mustela nivalis	Least Weasel	S /	G5 / S2S3	1	0	0	0	0		
3130101450	Communities	Appalachian seep/bog		T /	GNR / S1S2	2	0	0	0	0		
5130101450	Communities	Cumberland Plateau gravel/cobble bar		E /	GNR / S1S2	3	0	0	0	0		
atershed To	otal:					85	29	4	16	(		
3130101460 -	- Horse Creek											
130101460	Vascular Plants	Coeloglossum viride var. virescens	Long-bract Green Orchis	X /	G5T5 / SX	0	0	0	3	0		
130101460	Vascular Plants	Lobelia nuttallii	Nuttall's Lobelia	T /	G4G5 / S2	0	3	0	0	0		
130101460	Vascular Plants	Platanthera cristata	Yellow-crested Orchid	T /	G5 / S1S2	0	3	0	0	0		

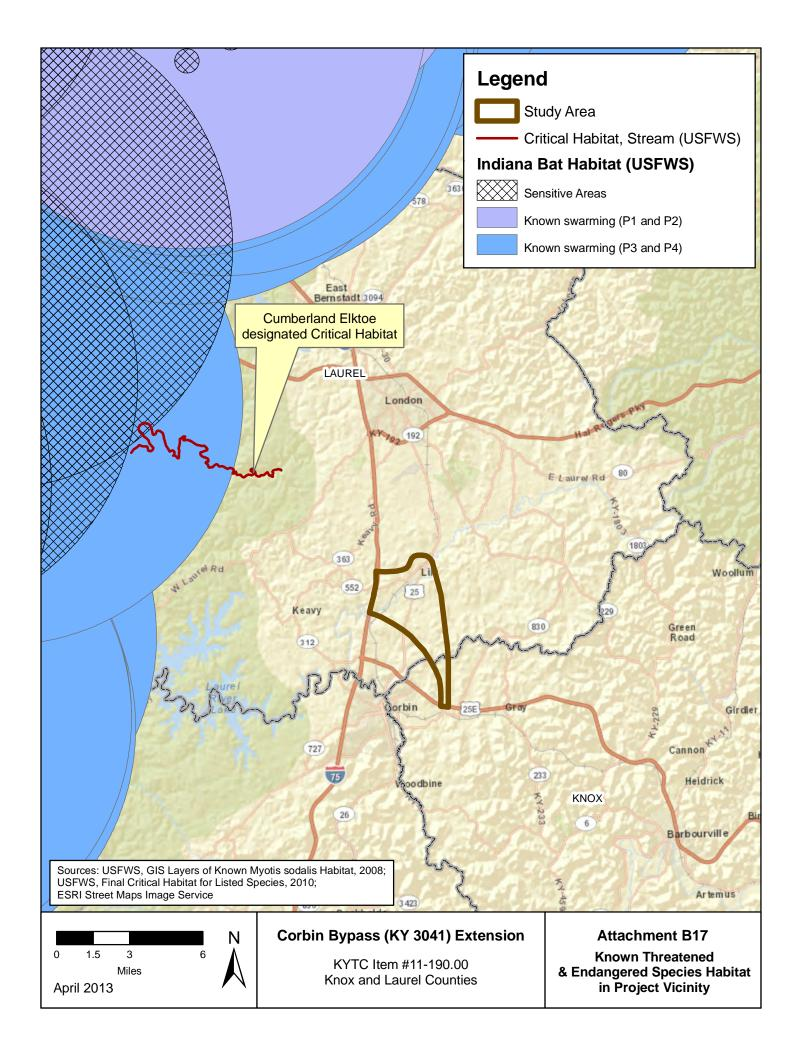
Data Current as of March 2013 Page 3 of 4

#### Attachment B16-7

Watershed Report of Endangered, Threatened, and Special Concern Plants, Animals, and Natural Communities of Kentucky Kentucky State Nature Preserves Commission

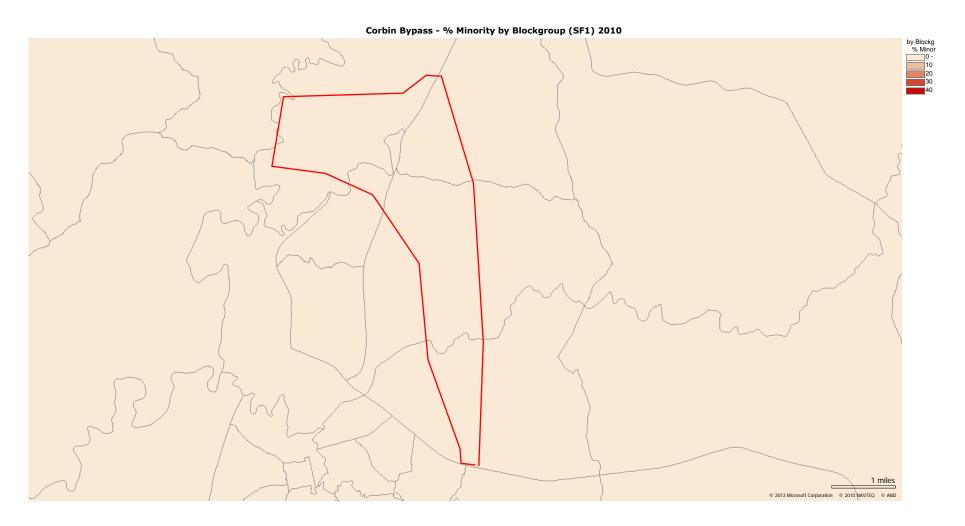
Remucky State Nature Preserves Commission								rence	es		
Watershed	Taxonomic Group	Scientific name	Common name	Statuses	Ranks	E	Н	F	X	U	
05130101460	Vascular Plants	Polygala cruciata	Crossleaf Milkwort	E /	G5 / S1	0	3	0	0	0	
05130101460	Freshwater Mussels	Alasmidonta atropurpurea	Cumberland Elktoe	E / LE STWG	G1G2 / S1	0	3	0	0	0	
05130101460	Freshwater Mussels	Anodontoides denigratus	Cumberland Papershell	E / SOMC STWG	G1 / S1	0	0	0	5	0	
Watershed Total:								0	8	0	

Data Current as of March 2013 Page 4 of 4



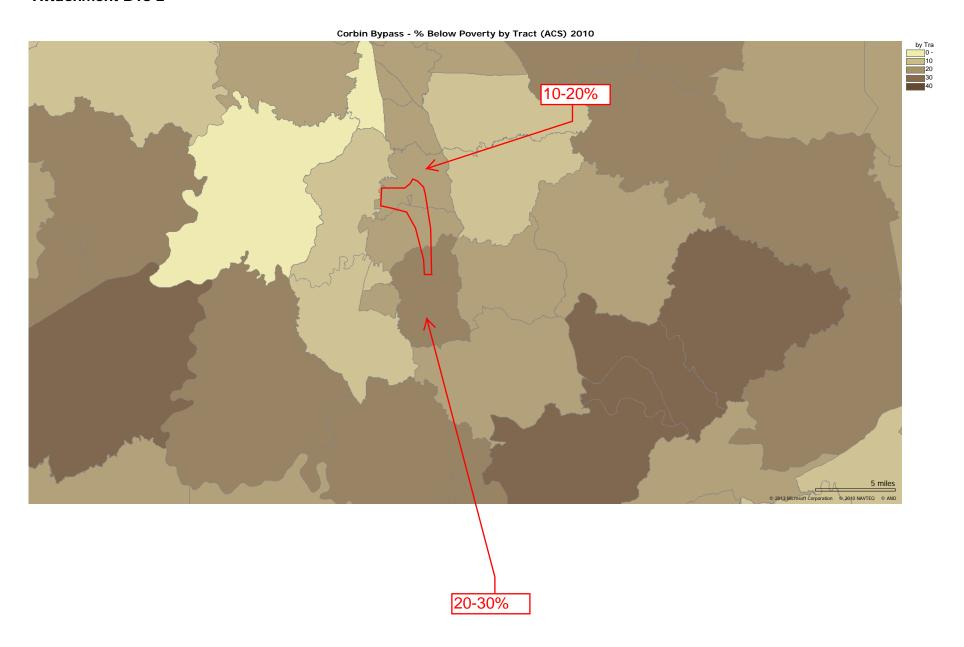
EJView Print Map

# **Attachment B18-1**



EJView Print Map

# **Attachment B18-2**



# USEPA WASTE Records

fac_id	name	addr	city	state	zip
110000591137	Aisin Automotive Casting Llc	4870 E. HWY. 552	LONDON	KY	40744-9532
110000834410	American Greetings Corporation	259 AMERICAN GREETINGS ROAD	CORBIN	KY	40701
110008364858	Ashland Branded Marketing Inc. 031-101	ROUTE 80 EAST	BUSH	KY	40724
110006498058	Brandeis Machinery	1484 AMERICAN GREETING CARD ROAD	CORBIN	KY	40701-4813
110044281862	Circle T Oil & Recycling Service	116 CHASE LANE	CORBIN	KY	40701
110022303504	Circle T Oil & Recycling Service	AMERICAN GREETING CARD RD	CORBIN	KY	40701
110046438388	City Utilities Commission	155 BOONE ST	CORBIN	KY	40701
110003253568	Cold Hill Grocery	5820 W LAUREL RD	LONDON	KY	40741
110008370645	Crossroads Market	JCT 229 & 1189	LONDON	KY	40741
110013835733	Cta Acoustics Inc	296 ROBERT E COX ROAD	CORBIN	KY	40701
110033156144	D & T Oil & Recycling Service	320 NORTH HWY. 1223	CORBIN	KY	40701-4830
110008367418	Dairy Mart #62	US 127 & TRAMMELL	LIBERTY	KY	42539
110044281853	Environmental Emergency Response	116 CHASE LANE	CORBIN	KY	40701
110008363797	Gambrel Toyota	1185 E. CUMBERLAND GAP PARKWAY	CORBIN	KY	40701
110003254273	Hinkle And Helton Food Market	KY 312	KEAVY	KY	40737
110031318759	Kentucky Cabinet Corporation	260 AMERICAN GREETINGS ROAD	CORBIN	KY	40701-4801
110039085487	Kmart #9513	997 CUMBERLAND GAP PARKWAY	CORBIN	KY	40701
110037390711	Kroger Co - Store 760	14889 NORTH US HWY 25E	CORBIN	KY	40701
110008370725	Kydoh Fe02-063-0075-030.56(B43)	I-75 OVER LAUREL RIVER	LONDON	KY	40741
110003250008	Kydoh Fe02-063-0075-049.10(B36)	KY 909 OVER I-75	LONDON	KY	40741
110037392005	Lowe'S Of Corbin #494	777 WEST CUMBERLAND GAP PKWY	CORBIN	KY	40701-4822
110006543561	Mattingly Grocery	9490 BARBOURVILLE RD	LONDON	KY	40744
110006017416	Mcclure'S Auto Glass Center	7435 S US HWY 25	CORBIN	KY	40701-4961
110003254353	Mlf Knuckles Md Psc	1101 E MASTER ST	CORBIN	KY	40701-3511
110003228258	Na-Jen, Inc.	BOX 469B AMERICAN GREETING RD.	CORBIN	KY	40702
110007035243	Ncr Corporation	SYSTEMEDIA DR	CORBIN	KY	40701
110008991671	Pilot Travel Centers Llc #231	311 WEST CUMBERLAND GAP PKWY	CORBIN	KY	40701-4818
110043660473	Southeastern Ky E-Scrap	21 VALLEYBROOK PLACE	CORBIN	KY	40701
110022305968	Stallion Oil Company	JENNY LANE	CORBIN	KY	40701
110012573937	Steward Chevron	34 ADAMS RD	CORBIN	KY	40701
110006017354	Tco Inc	1349 HWY. 3041	CORBIN	KY	40701-7947
110033156126	Town & Country Quik Stop	1414 AMERICAN GREETING CARD ROAD	CORBIN	KY	40701
110006015784	Tri-Co Wood Preserving	1377 NORTH HIGHWAY 1223	CORBIN	KY	40701-4840
110020747511	Wal-Mart Supercenter #1259	60 SOUTH STEWART RD	CORBIN	KY	40701-4675
110046430938	Walgreens Store #12111	990 E CUMBERLAND GAP PKWY	CORBIN	KY	40701

Attachment B October 2, 2012

## **Attachment B20**

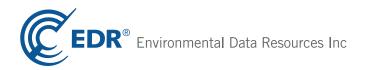
KY 3041 Extension Knox-Laurel County Corbin, KY 40701

Inquiry Number: 3559661.1s

March 27, 2013

# The EDR Radius Atlas™ with GeoCheck®

**EXCERPT** 



440 Wheelers Farms Road Milford, CT 06461 Toll Free: 800.352.0050 www.edrnet.com

# **TABLE OF CONTENTS**

SECTION	PAGE
Executive Summary	ES1
Overview Map.	2
Details Maps.	
Map Findings Summary.	<b>28</b>
Map Findings	31
Orphan Summary	
Government Records Searched/Data Currency Tracking	GR-1
GEOCHECK ADDENDUM	
Physical Setting Source Addendum	A-1
Physical Setting Source Summary.	A-2
Physical Setting SSURGO Soil Map.	A-5
Physical Setting Source Map	A-21
Physical Setting Source Map Findings.	A-23
Physical Setting Source Records Searched	A-167

**Thank you for your business.**Please contact EDR at 1-800-352-0050 with any questions or comments.

## **Disclaimer - Copyright and Trademark Notice**

This Report contains certain information obtained from a variety of public and other sources reasonably available to Environmental Data Resources, Inc. It cannot be concluded from this Report that coverage information for the target and surrounding properties does not exist from other sources. NO WARRANTY EXPRESSED OR IMPLIED, IS MADE WHATSOEVER IN CONNECTION WITH THIS REPORT. ENVIRONMENTAL DATA RESOURCES, INC. SPECIFICALLY DISCLAIMS THE MAKING OF ANY SUCH WARRANTIES, INCLUDING WITHOUT LIMITATION, MERCHANTABILITY OR FITNESS FOR A PARTICULAR USE OR PURPOSE. ALL RISK IS ASSUMED BY THE USER. IN NO EVENT SHALL ENVIRONMENTAL DATA RESOURCES, INC. BE LIABLE TO ANYONE, WHETHER ARISING OUT OF ERRORS OR OMISSIONS, NEGLIGENCE, ACCIDENT OR ANY OTHER CAUSE, FOR ANY LOSS OF DAMAGE, INCLUDING, WITHOUT LIMITATION, SPECIAL, INCIDENTAL, CONSEQUENTIAL, OR EXEMPLARY DAMAGES. ANY LIABILITY ON THE PART OF ENVIRONMENTAL DATA RESOURCES, INC. IS STRICTLY LIMITED TO A REFUND OF THE AMOUNT PAID FOR THIS REPORT. Purchaser accepts this Report "AS IS". Any analyses, estimates, ratings, environmental risk levels or risk codes provided in this Report are provided for illustrative purposes only, and are not intended to provide, nor should they be interpreted as providing any facts regarding, or prediction or forecast of, any environmental risk for any property. Only a Phase I Environmental Site Assessment performed by an environmental professional can provide information regarding the environmental risk for any property. Additionally, the information provided in this Report is not to be construed as legal advice.

Copyright 2013 by Environmental Data Resources, Inc. All rights reserved. Reproduction in any media or format, in whole or in part, of any report or map of Environmental Data Resources, Inc., or its affiliates, is prohibited without prior written permission.

EDR and its logos (including Sanborn and Sanborn Map) are trademarks of Environmental Data Resources, Inc. or its affiliates. All other trademarks used herein are the property of their respective owners.

A search of available environmental records was conducted by Environmental Data Resources, Inc (EDR). The report was designed to assist parties seeking to meet the search requirements of EPA's Standards and Practices for All Appropriate Inquiries (40 CFR Part 312), the ASTM Standard Practice for Environmental Site Assessments (E 1527-05) or custom requirements developed for the evaluation of environmental risk associated with a parcel of real estate.

#### TARGET PROPERTY INFORMATION

#### **ADDRESS**

KNOX-LAUREL COUNTY CORBIN, KY 40701

#### **COORDINATES**

Latitude (North): 36.9911000 - 36° 59' 27.96" Longitude (West): 84.0641000 - 84° 3' 50.76"

Universal Tranverse Mercator: Zone 16 UTM X (Meters): 761293.5 UTM Y (Meters): 4097712.0

Elevation: 1182 ft. above sea level

#### USGS TOPOGRAPHIC MAP ASSOCIATED WITH TARGET PROPERTY

Target Property Map: 36084-H1 CORBIN, KY

Most Recent Revision: 1978

North Map: 37084-A1 LILY, KY

Most Recent Revision: 1970

## TARGET PROPERTY SEARCH RESULTS

The target property was not listed in any of the databases searched by EDR.

#### **DATABASES WITH NO MAPPED SITES**

No mapped sites were found in EDR's search of available ("reasonably ascertainable ") government records either on the target property or within the search radius around the target property for the following databases:

## STANDARD ENVIRONMENTAL RECORDS

#### Federal NPL site list

NPL..... National Priority List

Proposed NPL..... Proposed National Priority List Sites

NPL LIENS..... Federal Superfund Liens Federal Delisted NPL site list Delisted NPL..... National Priority List Deletions Federal CERCLIS list FEDERAL FACILITY..... Federal Facility Site Information listing Federal CERCLIS NFRAP site List CERC-NFRAP..... CERCLIS No Further Remedial Action Planned Federal RCRA CORRACTS facilities list CORRACTS..... Corrective Action Report Federal RCRA generators list RCRA-LQG...... RCRA - Large Quantity Generators Federal institutional controls / engineering controls registries US ENG CONTROLS..... Engineering Controls Sites List US INST CONTROL..... Sites with Institutional Controls LUCIS..... Land Use Control Information System State and tribal leaking storage tank lists INDIAN LUST..... Leaking Underground Storage Tanks on Indian Land State and tribal registered storage tank lists INDIAN UST..... Underground Storage Tanks on Indian Land FEMA UST...... Underground Storage Tank Listing State and tribal institutional control / engineering control registries ENG CONTROLS..... Engineering Controls Site Listing INST CONTROL..... State Superfund Database State and tribal voluntary cleanup sites VCP...... Voluntary Cleanup Program Sites INDIAN VCP..... Voluntary Cleanup Priority Listing ADDITIONAL ENVIRONMENTAL RECORDS Local Lists of Landfill / Solid Waste Disposal Sites DEBRIS REGION 9..... Torres Martinez Reservation Illegal Dump Site Locations

INDIAN ODI...... Report on the Status of Open Dumps on Indian Lands

ODI...... Open Dump Inventory

#### Local Land Records

LIENS 2..... CERCLA Lien Information

#### Records of Emergency Release Reports

HMIRS..... Hazardous Materials Information Reporting System

SPILLS\_\_\_\_\_State spills

#### Other Ascertainable Records

DOT OPS...... Incident and Accident Data FUDS...... Formerly Used Defense Sites
CONSENT..... Superfund (CERCLA) Consent Decrees

ROD...... Records Of Decision UMTRA..... Uranium Mill Tailings Sites

TRIS...... Toxic Chemical Release Inventory System

TSCA..... Toxic Substances Control Act SSTS..... Section 7 Tracking Systems MLTS\_\_\_\_\_ Material Licensing Tracking System RADINFO...... Radiation Information Database

RAATS...... RCRA Administrative Action Tracking System

INDIAN RESERV...... Indian Reservations
SCRD DRYCLEANERS..... State Coalition for Remediation of Drycleaners Listing

COAL ASH...... Coal Ash Disposal Sites

COAL ASH EPA..... Coal Combustion Residues Surface Impoundments List

COAL ASH DOE..... Steam-Electric Plant Operation Data PCB TRANSFORMER...... PCB Transformer Registration Database US FIN ASSUR..... Financial Assurance Information 2020 COR ACTION............ 2020 Corrective Action Program List .....Potentially Responsible Parties

EPA WATCH LIST..... EPA WATCH LIST

## **EDR HIGH RISK HISTORICAL RECORDS**

#### **EDR Exclusive Records**

EDR MGP..... EDR Proprietary Manufactured Gas Plants

#### SURROUNDING SITES: SEARCH RESULTS

Surrounding sites were identified in the following databases.

Elevations have been determined from the USGS Digital Elevation Model and should be evaluated on a relative (not an absolute) basis. Relative elevation information between sites of close proximity should be field verified. Sites with an elevation equal to or higher than the target property have been differentiated below from sites with an elevation lower than the target property.

Page numbers and map identification numbers refer to the EDR Radius Map report where detailed data on individual sites can be reviewed.

Sites listed in **bold italics** are in multiple databases.

Unmappable (orphan) sites are not considered in the foregoing analysis.

#### STANDARD ENVIRONMENTAL RECORDS

#### Federal CERCLIS list

CERCLIS: The Comprehensive Environmental Response, Compensation and Liability Information System contains data on potentially hazardous waste sites that have been reported to the USEPA by states, municipalities, private companies and private persons, pursuant to Section 103 of the Comprehensive Environmental Response, Compensation and Liability Act (CERCLA). CERCLIS contains sites which are either proposed to or on the National Priorities List (NPL) and sites which are in the screening and assessment phase for possible inclusion on the NPL.

A review of the CERCLIS list, as provided by EDR, and dated 02/04/2013 has revealed that there are 2 CERCLIS sites within approximately 4 miles of the target property.

Lower Elevation	Address	Direction / Distance	Map ID	Page
CTA ACOUSTICS FIRE	296 ROBERT E. COX RD	WSW >2 (2.067 mi.)	N59	128
LAUREL RIDGE LANDFILL	HIGHWAY 552	NNW >2 (3.497 mi.)	194	316

#### Federal RCRA non-CORRACTS TSD facilities list

RCRA-TSDF: RCRAInfo is EPA's comprehensive information system, providing access to data supporting the Resource Conservation and Recovery Act (RCRA) of 1976 and the Hazardous and Solid Waste Amendments (HSWA) of 1984. The database includes selective information on sites which generate, transport, store, treat and/or dispose of hazardous waste as defined by the Resource Conservation and Recovery Act (RCRA). Transporters are individuals or entities that move hazardous waste from the generator offsite to a facility that can recycle, treat, store, or dispose of the waste.

A review of the RCRA-TSDF list, as provided by EDR, and dated 02/12/2013 has revealed that there is 1 RCRA-TSDF site within approximately 4 miles of the target property.

Lower Elevation	Address	Direction / Distance	Map ID	Page
CTA ACOUSTICS	ROBERT E. COX ROAD	WSW >2 (2.036 mi.)	51	113

## Federal RCRA generators list

RCRA-SQG: RCRAInfo is EPA's comprehensive information system, providing access to data supporting the Resource Conservation and Recovery Act (RCRA) of 1976 and the Hazardous and Solid Waste Amendments (HSWA) of 1984. The database includes selective information on sites which generate, transport, store, treat and/or dispose of hazardous waste as defined by the Resource Conservation and Recovery Act (RCRA). Small quantity generators (SQGs) generate between 100 kg and 1,000 kg of hazardous waste per month.

A review of the RCRA-SQG list, as provided by EDR, and dated 02/12/2013 has revealed that there is 1 RCRA-SQG site within approximately 3.75 miles of the target property.

Lower Elevation	Address	Direction / Distance	Map ID	Page
WAL-MART SUPERCENTER #1259	60 SOUTH STEWART RD	WSW >2 (2.642 mi.)	W106	183

RCRA-CESQG: RCRAInfo is EPA's comprehensive information system, providing access to data supporting the Resource Conservation and Recovery Act (RCRA) of 1976 and the Hazardous and Solid Waste Amendments (HSWA) of 1984. The database includes selective information on sites which generate, transport, store, treat and/or dispose of hazardous waste as defined by the Resource Conservation and Recovery Act (RCRA). Conditionally exempt small quantity generators (CESQGs) generate less than 100 kg of hazardous waste, or less than 1 kg of acutely hazardous waste per month.

A review of the RCRA-CESQG list, as provided by EDR, and dated 02/12/2013 has revealed that there are 9 RCRA-CESQG sites within approximately 3.75 miles of the target property.

Equal/Higher Elevation	Address	Direction / Distance	Map ID	Page
GAMBREL TOYOTA	1185 E. CUMBERLAND GAP	S >2 (2.659 mi.)	108	188
Lower Elevation	Address	Direction / Distance	Map ID	Page
KENTUCKY CABINET CORPORATION	260 AMERICAN GREETINGS	SW 1 - 2 (1.829 mi.)	I31	59
LOWE'S OF CORBIN #494	777 WEST CUMBERLAND GA	PSW >2 (2.167 mi.)	P68	134
KROGER CO - STORE 760	14889 NORTH US HWY 25E	SSW >2 (2.284 mi.)	Q76	148
KMART #9513	997 CUMBERLAND GAP PARI	KS >2 (2.475 mi.)	S89	162
WALGREENS STORE #12111	990 E CUMBERLAND GAP PK	S >2 (2.479 mi.)	S91	164
CSX TRANSPORTATION CORBIN YARD	100 LYNN AVENUE	SSW >2 (3.485 mi.)	AP190	305
CORBIN ONE HOUR CLEANERS	315 S MAIN ST	SSW >2 (3.593 mi.)	AR198	326
CENTRAL AUTOMOTIVE SUPPLY, INC	707 SOUTH MAIN STREET	SSW >2 (3.735 mi.)	AU214	352

#### Federal ERNS list

ERNS: The Emergency Response Notification System records and stores information on reported releases of oil and hazardous substances. The source of this database is the U.S. EPA.

A review of the ERNS list, as provided by EDR, and dated 12/31/2012 has revealed that there are 11 ERNS sites within approximately 3.5 miles of the target property.

Equal/Higher Elevation	Address	Direction / Distance	Map ID	Page
Not reported	1371 LONDON HIGHWAY	WSW 1/2 - 1 (0.923 mi.)	A3	32
Not reported	EXIT 29 ON I-75	WSW >2 (2.769 mi.)	Z125	221
Not reported	EXIT 29 OFF I-75 ON CUM	WSW >2 (2.769 mi.)	Z126	221
Lower Elevation	Address	Direction / Distance	Map ID	Page
Not reported	AMERICAN GREETING CARD	W 1 - 2 (1.787 mi.)	H27	48
Not reported	AMERICAN GREETING RD	W 1 - 2 (1.787 mi.)	H28	48
Not reported	296 ROBERT E COX ROAD	WSW >2 (2.067 mi.)	N62	132
Not reported	296 ROBERT COX RD	WSW >2 (2.075 mi.)	N64	132
Not reported	1878 ROBINSON CREEK RD	E >2 (2.896 mi.)	AC142	239
Not reported	1878 ROBINSON CREEK RD	E >2 (2.896 mi.)	AC143	239
Not reported	1878 ROBINSON CREEK RD	E >2 (2.896 mi.)	AC145	240
Not reported	307 FOLEY RD.	SW >2 (2.968 mi.)	151	257

## State- and tribal - equivalent CERCLIS

SHWS: The State Hazardous Waste Sites records are the states' equivalent to CERCLIS. These sites may or may not already be listed on the federal CERCLIS list. Priority sites planned for cleanup using state funds (state equivalent of Superfund) are identified along with sites where cleanup will be paid for by potentially responsible parties. The data come from the Department of Environmental Protection's Uncontrolled Site Branch List.

A review of the SHWS list, as provided by EDR, and dated 01/02/2013 has revealed that there are 13 SHWS sites within approximately 4.5 miles of the target property.

Lower Elevation	Address	<b>Direction / Distance</b>	Map ID	Page
D & K MANAGEMENT PROPERTY Facility Status: Closed	67 ROBERT E COX ROAD, A	WSW 1 - 2 (1.703 mi.)	23	47
AMERICAN GREETINGS CORP Facility Status: Closed	259 AMERICAN GREETINGS	SW 1 - 2 (1.828 mi.)	130	49
D & K MANAGEMENT PROPERTY Facility Status: Closed	145 ROBERT E. COX ROAD	WSW 1 - 2 (1.840 mi.)	37	82
<b>DG TRUCKING</b> Facility Status: Closed	1282 ROBINSON CREEK ROA	A WNW 1 - 2 (1.947 mi.)	40	85
PILOT TRAVEL CENTER 231 Facility Status: Closed	311 W CUMBERLAND GAP P	KSW 1 - 2 (1.995 mi.)	K46	110
BRAY PROPERTY Facility Status: Closed	CUMBERLAND GAP APARTM	E <b>S</b> ISW >2 (2.055 mi.)	L54	122
LONDON NATIONAL GUARD ARMORY Facility Status: Closed	20 STATE POLICE RD	N >2 (2.142 mi.)	67	133
USDA RURAL DEVELOPMENT PROPERT Facility Status: Closed	1265 STANDARD AVE., APT	SSW >2 (2.802 mi.)	130	223
CORBIN WWTP Facility Status: Closed	155 BOONE STREET	SW >2 (2.852 mi.)	AA134	227
GRAY PROPERTY Facility Status: Closed	515 ROY KIDD AVE.	SSW >2 (3.124 mi.)	163	273
BIRCHFIELD PROPERTY Facility Status: Closed	103 MITCHELL STREET	SW >2 (3.942 mi.)	AX222	372
OLD CORBIN HOSPITAL Facility Status: Closed	110 MITCHELL ST	SW >2 (3.948 mi.)	AX223	373
CLIFTON PROPERTY Facility Status: Closed	622 17TH STREET	SSW >2 (4.481 mi.)	226	379

## State and tribal landfill and/or solid waste disposal site lists

SWF/LF: The Solid Waste Facilities/Landfill Sites records typically contain an inventory of solid waste disposal facilities or landfills in a particular state. The data come from the Department of Environmental Protection's List of All Active Contained & Residential Landfills/List of All Transfer Stations.

A review of the SWF/LF list, as provided by EDR, and dated 11/28/2012 has revealed that there are 5

SWF/LF sites within approximately 4 miles of the target property.

Lower Elevation	Address	Direction / Distance	Map ID	Page
KY TIRE DISPOSAL	477 US 25 W	SW >2 (2.262 mi.)	73	146
CORBIN WWTP	155 BOONE STREET	SW >2 (2.852 mi.)	AA134	227
DALE GREER CD&D LANDFILL 1	2120 ROBINSON CREEK RD	E >2 (2.955 mi.)	150	256
CORBIN RECYCLING CENTER	707 S MAIN ST	SSW >2 (3.735 mi.)	AU215	354
CITY UTILITIES COMMISSION	901 SOUTH MAIN STREET	SSW >2 (3.852 mi.)	AW221	368

#### State and tribal leaking storage tank lists

SB193: The inventory indicates facilities that have performed permanent closure activities at a regulated underground storage tank facility and have known soil and/or groundwater contamination.

A review of the SB193 list, as provided by EDR, and dated 09/05/2006 has revealed that there are 9 SB193 sites within approximately 4 miles of the target property.

<b>Equal/Higher Elevation</b>	Address	<b>Direction / Distance</b>	Map ID	Page
PILOT TRAVEL CENTER #231	311 W CUMBERLAND GAP PK	( WSW >2 (2.786 mi.)	128	222
DAIRY MART #461	1142 GORDON HILL PIKE	SW >2 (3.750 mi.)	AV219	365
Lower Elevation	Address	Direction / Distance	Map ID	Page
PILOT TRAVEL CENTER 231	311 W CUMBERLAND GAP PI	KSW 1 - 2 (1.995 mi.)	K46	110
L & M QUICK STOP	607 HWY 25 W	SW >2 (2.381 mi.)	R84	158
TRADEMART CITGO	990 E CUMBERLAND GAP	S >2 (2.479 mi.)	S93	166
BETTY'S FLOWERS	612 MASTERS ST	SSW >2 (2.974 mi.)	AE154	260
EAST CORBIN FIRE DEPARTMENT	MASTER ST @ FORD & CHRI	SSW >2 (3.131 mi.)	AI165	275
MARVINS AUTO PLUS	9TH & MAIN ST	SSW >2 (3.851 mi.)	AW220	365
TOM'S TIRE	1103 S MAIN ST	SSW >2 (3.959 mi.)	AY224	376

PSTEAF: The Underground Storage Tank Branch (USTB) has ranked all PSTEAF reimbursable facilities requiring corrective action, in accordance with 401 KAR 42:290. Directive letters will be issued on the basis of facility ranking and available PSTEAF funding in sequential order as ranked. For example, Rank 2 facilities will be issued directives before Rank 3 facilities.

A review of the PSTEAF list, as provided by EDR, and dated 01/01/2013 has revealed that there are 3 PSTEAF sites within approximately 4 miles of the target property.

Equal/Higher Elevation	Address	<b>Direction / Distance</b>	Map ID	Page
DAIRY MART #3291	1142 GORDON HILL PIKE	SW >2 (3.750 mi.)	AV218	362
Lower Elevation	Address	Direction / Distance	Map ID	Page
TRADEMART CITGO SOUTHSIDE TIRES	990 E CUMBERLAND GAP 1103 S MAIN ST	S >2 (2.479 mi.) SSW >2 (3.959 mi.)	S93 A Y225	166 377

## State and tribal registered storage tank lists

UST: The Underground Storage Tank database contains registered USTs. USTs are regulated under Subtitle I of the Resource Conservation and Recovery Act (RCRA). The data come from the Department of Environmental Protection's Owner/Facility Report of All Tanks Regardless of Status list.

A review of the UST list, as provided by EDR, and dated 10/01/2012 has revealed that there are 43 UST sites within approximately 3.75 miles of the target property.

Equal/Higher Elevation	Address	<b>Direction / Distance</b>	Map ID	Page
BRANDEIS MACHINERY & SUPPLY CO	1484 AMERICAN GREETINGS	W 1 - 2 (1.662 mi.)	22	44
BELK SIMPSON COMPANY	TRADEMART SHOPPING CEN		74	147
CHRISTIAN CH CAMPUS SE	COMMONWEALTH AVE	SSW >2 (2.362 mi.)	81	155
CORBIN #106	8198 KY 1232	S >2 (2.635 mi.)	102	177
CORBIN SHELL	KY 770 & I-75	WSW >2 (2.761 mi.)	Z124	217
KRISNICK MARATHON	34 ADAMS RD	WSW >2 (2.887 mi.)	AB139	235
LOVE'S TRAVEL STOP 321	222 KY 770	WSW >2 (2.994 mi.)	AF156	261
E-Z FOOD MART	2020 LILY RD	NNW >2 (3.654 mi.)	203	336
Lower Elevation	Address	Direction / Distance	Map ID	Page
CERTAINTEED CORP	AMERICA GREETING RD	WSW 1 - 2 (1.612 mi.)	17	41
AMERICAN GREETINGS CORP	259 AMERICAN GREETINGS	SW 1 - 2 (1.828 mi.)	<i>1</i> 30	49
JOHNS STOP & GO	354 W CUMBERLAND GAP PK		41	86
PILOT TRAVEL CENTER 231	311 W CUMBERLAND GAP R	DSW 1 - 2 (1.995 mi.)	K45	94
PEER SERVICE STATION 6	US 25 W	SW >2 (2.060 mi.)	M56	124
RUDD EQUIPMENT CO	HIGHWAY 25 EAST	WSW >2 (2.258 mi.)	71	136
KROGER L-760	14889 N US 25 E STE A	SSW >2 (2.284 mi.)	Q78	151
PIT STOP	1120 W CUMBERLAND GAP P	WSW >2 (2.310 mi.)	80	153
FORMER L & M QUICK STOP	1371 LONDON HWY	SW >2 (2.371 mi.)	R82	156
TRADEMART CITGO	990 E CUMBERLAND GAP	S >2 (2.479 mi.)	S93	166
MURPHY OIL USA INC 5777	48 S STEWART RD	WSW >2 (2.664 mi.)	W109	205
HELTON OIL CORP	1100 MASTER ST	SSW >2 (2.749 mi.)	Y120	209
MLF KNUCKLES MD PSC	1101 E MASTER ST	SSW >2 (2.750 mi.)	Y123	214
WALLENS WRECKER SERVICE	1009 MASTER ST	SSW >2 (2.830 mi.)	131	223
MEGA MART	918 MASTER ST	SSW >2 (2.859 mi.)	136	229
LANHAMS MARATHON	885 HWY 25 W	SW >2 (2.902 mi.)	AD148	250
BETTYS FLOWERS	612 MASTERS ST	SSW >2 (2.974 mi.)	AE153	257
E-Z MART	501 MASTER ST	SSW >2 (3.097 mi.)	AH162	271
EAST CORBIN FIRE DEPARTMENT	MASTER ST @ FORD & CHRI	'	AI165	275
CITY OF CORBIN (GARAGE)	N LAUREL AVE	SSW >2 (3.241 mi.)	AJ167	278
CHEVRON 49191	UNION & LAUREL AVE	SSW >2 (3.281 mi.)	169	281
CHRISTIAN APPALACHIAN PROJECT	201 INDUSTRIAL BLVD.	S >2 (3.296 mi.)	AK171	285
CHRISTIAN APPALACHIAN PROJECT	210 INDUSTRIAL BLVD	S >2 (3.298 mi.)	AK173	292
AMOCO CAR RENUE	108 N LAUREL	SSW >2 (3.305 mi.)	AL174	293
WILLIAMS PROP 32 ITEM NO 11-12	LAUREL AVE US 25W	SSW >2 (3.338 mi.)	177	296
PARCEL 34	104 E CENTER ST	SSW >2 (3.402 mi.)	AM179	297
FOLEYS SERVICE CENTER	217 N MAIN ST	SSW >2 (3.476 mi.)	AO186	300
SEABOARD SYSTEM RR	LYNN AVE	SSW >2 (3.485 mi.)	AP188	302
CSX TRANSPORTATION CORBIN YARD	100 LYNN AVENUE	SSW >2 (3.485 mi.)	AP190	305
ADVANCED CHECK & TITLE	415 S MAIN ST	SSW >2 (3.629 mi.)	202	334
G & E PHILLIPS 66 SERVICE	508 S MAIN ST	SSW >2 (3.661 mi.)	AS207	340
ELLICON CORBIN INC	5581 S HWY 25	S >2 (3.683 mi.)	AT208	343
CORBIN CO GLC 52145	400 W THIRD ST	SSW >2 (3.684 mi.)	209	346
TOWN & COUNTRY QUICK STOP	1414 AMERICAN GREETING	S >2 (3.699 mi.)	AT212	349
MAJIK MKT 092 15 (EZ SERVE 709	711 S MAIN ST	SSW >2 (3.736 mi.)	AU217	356

#### State and tribal Brownfields sites

BROWNFIELDS: The Kentucky Brownfield Program has created an inventory of brownfield sites in order to market the properties to those interested in brownfield redevelopment. The Kentucky Brownfield Program is working to promote the redevelopment of these sites by helping to remove barriers that prevent reuse, providing useful information to communities, developers and the public and encouraging a climate that fosters redevelopment of contaminated sites.

A review of the BROWNFIELDS list, as provided by EDR, and dated 02/14/2013 has revealed that there is 1 BROWNFIELDS site within approximately 4 miles of the target property.

Lower Elevation	Address	Direction / Distance	Map ID	Page
Not reported	529 MASTER STREET	SSW >2 (3.020 mi.)	AG158	266

#### ADDITIONAL ENVIRONMENTAL RECORDS

#### Local Brownfield lists

US BROWNFIELDS: The EPA's listing of Brownfields properties from the Cleanups in My Community program, which provides information on Brownfields properties for which information is reported back to EPA, as well as areas served by Brownfields grant programs.

A review of the US BROWNFIELDS list, as provided by EDR, and dated 12/10/2012 has revealed that there is 1 US BROWNFIELDS site within approximately 4 miles of the target property.

Lower Elevation	Address	Direction / Distance	Map ID	Page
529 MASTER ST CORBIN	529 MASTER ST	SSW >2 (3.020 mi.)	AG159	268

## Local Lists of Landfill / Solid Waste Disposal Sites

HIST LF: This solid waste facility listing contains detail information that is not included in the landfill listing. A listing with detail information is no longer available by the Department of Environmental Protection.

A review of the HIST LF list, as provided by EDR, and dated 05/01/2003 has revealed that there are 2 HIST LF sites within approximately 4 miles of the target property.

Lower Elevation	Address	Direction / Distance	Map ID	Page
DG TRUCKING	1282 ROBINSON CREE	K ROA WNW 1 - 2 (1.947 mi.)	40	85
CORBIN RECYCLING CENTER	707 S MAIN ST	SSW >2 (3.735 mi.)	AU215	354

SWRCY: A listing of recycling facilities located in the state of Kentucky.

A review of the SWRCY list, as provided by EDR, and dated 10/26/2010 has revealed that there are 3 SWRCY sites within approximately 4 miles of the target property.

Lower Elevation	Address	Direction / Distance	Map ID	Page
WAL-MART	60 SOUTH STEWART ROAD	WSW >2 (2.642 mi.)	W105	183

Lower Elevation	Address	Direction / Distance	Map ID	Page
JACKSON RECYCLING	3047 ECHO VALLEY RD.	ENE >2 (2.701 mi.)	112	207
CITY OF CORBIN RECYCLING	701 MAIN STREET	SSW >2 (3.732 mi.)	AU213	352

#### Local Lists of Hazardous waste / Contaminated Sites

US CDL: A listing of clandestine drug lab locations. The U.S. Department of Justice ("the Department") provides this web site as a public service. It contains addresses of some locations where law enforcement agencies reported they found chemicals or other items that indicated the presence of either clandestine drug laboratories or dumpsites. In most cases, the source of the entries is not the Department, and the Department has not verified the entry and does not guarantee its accuracy. Members of the public must verify the accuracy of all entries by, for example, contacting local law enforcement and local health departments.

A review of the US CDL list, as provided by EDR, and dated 11/14/2012 has revealed that there are 3 US CDL sites within approximately 3.5 miles of the target property.

Lower Elevation	Address	Direction / Distance	Map ID	Page
98 UNDERPASS LN	98 UNDERPASS LN	NNW >2 (2.297 mi.)	79	153
553 WATCH AVE	553 WATCH AVE	SSE >2 (2.705 mi.)	X114	208
553 WATCH ROAD	553 WATCH ROAD	SSE >2 (2.709 mi.)	X117	209

CDL: Clandestine drug lab site locations.

A review of the CDL list, as provided by EDR, and dated 01/02/2013 has revealed that there are 5 CDL sites within approximately 3.5 miles of the target property.

Lower Elevation	Address	Direction / Distance	Map ID	Page
D & K MANAGEMENT PROPERTY	67 ROBERT E COX ROAD, A	WSW 1 - 2 (1.703 mi.)	23	47
D & K MANAGEMENT PROPERTY	145 ROBERT E. COX ROAD	WSW 1 - 2 (1.840 mi.)	37	82
BRAY PROPERTY	CUMBERLAND GAP APARTM	E <b>S</b> SW >2 (2.055 mi.)	L53	122
USDA RURAL DEVELOPMENT PROPER	T 1265 STANDARD AVE., APT	SSW >2 (2.802 mi.)	130	223
GRAY PROPERTY	515 ROY KIDD AVE.	SSW >2 (3.124 mi.)	163	273

US HIST CDL: A listing of clandestine drug lab locations. The U.S. Department of Justice ("the Department") provides this web site as a public service. It contains addresses of some locations where law enforcement agencies reported they found chemicals or other items that indicated the presence of either clandestine drug laboratories or dumpsites. In most cases, the source of the entries is not the Department, and the Department has not verified the entry and does not guarantee its accuracy. Members of the public must verify the accuracy of all entries by, for example, contacting local law enforcement and local health departments.

A review of the US HIST CDL list, as provided by EDR, and dated 09/01/2007 has revealed that there are 2 US HIST CDL sites within approximately 3.5 miles of the target property.

Lower Elevation	Address	Direction / Distance	Map ID	Page
98 UNDERPASS LN	98 UNDERPASS LN	NNW >2 (2.297 mi.)	79	153
553 WATCH RD	553 WATCH RD	SSE >2 (2.709 mi.)	X116	208

#### Other Ascertainable Records

RCRA NonGen / NLR: RCRAInfo is EPA's comprehensive information system, providing access to data supporting the Resource Conservation and Recovery Act (RCRA) of 1976 and the Hazardous and Solid Waste Amendments (HSWA) of 1984. The database includes selective information on sites which generate, transport, store, treat and/or dispose of hazardous waste as defined by the Resource Conservation and Recovery Act (RCRA). Non-Generators do not presently generate hazardous waste.

A review of the RCRA NonGen / NLR list, as provided by EDR, and dated 02/12/2013 has revealed that there are 19 RCRA NonGen / NLR sites within approximately 3.75 miles of the target property.

Equal/Higher Elevation	Address	Direction / Distance	Map ID	Page
STEWARD CHEVRON	34 ADAMS RD	WSW >2 (2.887 mi.)	AB138	233
Lower Elevation	Address	<b>Direction / Distance</b>	Map ID	Page
AMERICAN GREETINGS CORPORATION	259 AMERICAN GREETING R	SW 1 - 2 (1.829 mi.)	<i>1</i> 36	66
PILOT TRAVEL CENTER 231	311 W CUMBERLAND GAP R	DSW 1 - 2 (1.995 mi.)	K45	94
CTA ACOUSTICS	ROBERT E. COX ROAD	WSW >2 (2.036 mi.)	51	113
R. U. LARSON PROPERTY	AMERICAN GREETING RD &	SW >2 (2.045 mi.)	52	121
KYDOH ITEM 11-126 P-6	US 25 WEST	SW >2 (2.060 mi.)	M55	123
KYDOH ITEM 11-126 P-110	US 25 WEST	SW >2 (2.060 mi.)	M57	126
KYDOH ITEM 11-126 P-97	US 25 WEST	SW >2 (2.060 mi.)	M58	127
RUDD EQUIPMENT CO	HIGHWAY 25 EAST	WSW >2 (2.258 mi.)	71	136
KYDOH FE02-063-0075-030.56(B43	I-75 OVER LAUREL RIVER	WNW >2 (2.405 mi.)	85	159
LANHAM MARATHON	885 U. S. HWY 25 W	SW >2 (2.622 mi.)	T98	171
MLF KNUCKLES MD PSC	1101 E MASTER ST	SSW >2 (2.750 mi.)	Y122	213
CITY UTILITIES COMMISSION	155 BOONE ST	SW >2 (2.852 mi.)	AA133	226
CORBIN, CITY OF EAST CORBIN FI	CORNER MASTERS ST. & CH	I SSW >2 (3.124 mi.)	AI164	273
CHRISTIAN APPALACHIAN PROJECT	201 INDUSTRIAL BLVD.	S >2 (3.296 mi.)	AK171	285
ELICON CORBIN DIVISION	201 INDUSTRIAL BLVD	S >2 (3.296 mi.)	AK172	290
CSX TRANSPORTATION, DIV. OFFIC	LYNN AVE. & OFFICE BLDG	SSW >2 (3.485 mi.)	AP189	304
CORBIN RADIATOR SERVICE	5TH & LYNN STS	SSW >2 (3.619 mi.)	201	333
711 PROPERTIES INC	711 S MAIN ST	SSW >2 (3.736 mi.)	AU216	355

DOD: Consists of federally owned or administered lands, administered by the Department of Defense, that have any area equal to or greater than 640 acres of the United States, Puerto Rico, and the U.S. Virgin Islands.

A review of the DOD list, as provided by EDR, and dated 12/31/2005 has revealed that there is 1 DOD site within approximately 4.5 miles of the target property.

Equal/Higher Elevation	Address	Direction / Distance	Map ID	Page
LAUREL RIVER LAKE		WSW >2 (3.799 mi.)	0	31

US MINES: Mines Master Index File. The source of this database is the Dept. of Labor, Mine Safety and Health Administration.

A review of the US MINES list, as provided by EDR, and dated 08/18/2011 has revealed that there are 17 US MINES sites within approximately 3.75 miles of the target property.

Equal/Higher Elevation	Address	Direction / Distance	Map ID	Page
F & J CONSTRUCTION CO		SSE 1/2 - 1 (0.680 mi.)	1	31

Equal/Higher Elevation	Address	Direction / Distance	Map ID	Page
LEECO INC		E 1 - 2 (1.523 mi.)	10	35
COFFEY ENERGY CORP		WNW >2 (2.438 mi.)	87	161
BILFRED COAL CO INC		NNE >2 (2.497 mi.)	95	169
HIXON & MCFADDEN RESOURCE		NNW >2 (3.160 mi.)	166	278
SNYDER & WILLIAMS(DBA)S&P		NNW >2 (3.495 mi.)	AQ191	315
AMERI COAL CRP		NNW >2 (3.495 mi.)	AQ192	315
SUBREG CRP		NNW >2 (3.495 mi.)	AQ193	315
R M & S COAL COMPANY		WNW >2 (3.587 mi.)	197	325
Lower Elevation	Address	Direction / Distance	Map ID	Page
MOUNTAIN CLAY INC		ENE 1 - 2 (1.638 mi.)	G20	43
LEECO INC		ENE 1 - 2 (1.638 mi.)	G21	44
J.Y.B. COAL CO., INC.		ENE 1 - 2 (1.783 mi.)	26	48
ST. HELENS PROCESSING, IN		N >2 (2.006 mi.)	49	112
APEX MINING INC		NW >2 (2.835 mi.)	132	226
MEDLIN COAL CO INC		SE >2 (2.888 mi.)	140	238
PANTHER MINING CO. INC		NNW >2 (3.038 mi.)	160	270
VIVCO RESOURCES CO., INC.		SSE >2 (3.307 mi.)	175	295

FTTS: FTTS tracks administrative cases and pesticide enforcement actions and compliance activities related to FIFRA, TSCA and EPCRA (Emergency Planning and Community Right-to-Know Act) over the previous five years. To maintain currency, EDR contacts the Agency on a quarterly basis.

A review of the FTTS list, as provided by EDR, and dated 04/09/2009 has revealed that there are 4 FTTS sites within approximately 3.5 miles of the target property.

Lower Elevation	Address	Direction / Distance	Map ID	Page
CTA ACOUSTICS INC	ROBERT E COX ROAD P O	WSW 1 - 2 (1.592 mi.)	D14	38
AMERICAN GREETINGS CORP	259 AMERICAN GREETINGS	SW 1 - 2 (1.829 mi.)	<i>1</i> 35	66
CORBIN CITY SCHOOL DISTRICT	108 E CENTER ST.	SSW >2 (3.404 mi.)	AM180	298
CORBIN CITY SCHOOL DISTRICT	108 E CENTER ST	SSW >2 (3.404 mi.)	AM182	299

HIST FTTS: A complete administrative case listing from the FIFRA/TSCA Tracking System (FTTS) for all ten EPA regions. The information was obtained from the National Compliance Database (NCDB). NCDB supports the implementation of FIFRA (Federal Insecticide, Fungicide, and Rodenticide Act) and TSCA (Toxic Substances Control Act). Some EPA regions are now closing out records. Because of that, and the fact that some EPA regions are not providing EPA Headquarters with updated records, it was decided to create a HIST FTTS database. It included records that may not be included in the newer FTTS database updates. This database is no longer updated.

A review of the HIST FTTS list, as provided by EDR, and dated 10/19/2006 has revealed that there are 4 HIST FTTS sites within approximately 3.5 miles of the target property.

Lower Elevation	Address	Direction / Distance	Map ID	Page
CTA ACOUSTICS INC	ROBERT E COX ROAD P O	WSW 1 - 2 (1.592 mi.)	D14	38
AMERICAN GREETINGS CORP	259 AMERICAN GREETINGS	SW 1 - 2 (1.829 mi.)	<i>1</i> 35	66
CORBIN CITY SCHOOL DISTRICT	108 E CENTER ST.	SSW >2 (3.404 mi.)	AM181	298
CORBIN CITY SCHOOL DISTRICT	108 E CENTER ST	SSW >2 (3.404 mi.)	AM182	299

ICIS: The Integrated Compliance Information System (ICIS) supports the information needs of the national enforcement and compliance program as well as the unique needs of the National Pollutant Discharge Elimination System (NPDES) program.

A review of the ICIS list, as provided by EDR, and dated 07/20/2011 has revealed that there is 1 ICIS site within approximately 3.5 miles of the target property.

Lower Elevation	Address	Direction / Distance	Map ID	Page
CORBIN ICE COMPANY	1311 CUMBERLAND	FOLLE H WSW >2 (2.451 mi.)	88	161

PADS: The PCB Activity Database identifies generators, transporters, commercial storers and/or brokers and disposers of PCBs who are required to notify the United States Environmental Protection Agency of such activities. The source of this database is the U.S. EPA.

A review of the PADS list, as provided by EDR, and dated 11/01/2010 has revealed that there is 1 PADS site within approximately 3.5 miles of the target property.

Lower Elevation	Address	Direction / Distance	Map ID	Page
AMERICAN GREETINGS CORPORATION	259 AMERICAN GREETING R	SW 1 - 2 (1.829 mi.)	136	66

FINDS: The Facility Index System contains both facility information and "pointers" to other sources of information that contain more detail. These include: RCRIS; Permit Compliance System (PCS); Aerometric Information Retrieval System (AIRS); FATES (FIFRA [Federal Insecticide Fungicide Rodenticide Act] and TSCA Enforcement System, FTTS [FIFRA/TSCA Tracking System]; CERCLIS; DOCKET (Enforcement Docket used to manage and track information on civil judicial enforcement cases for all environmental statutes); Federal Underground Injection Control (FURS); Federal Reporting Data System (FRDS); Surface Impoundments (SIA); TSCA Chemicals in Commerce Information System (CICS); PADS; RCRA-J (medical waste transporters/disposers); TRIS; and TSCA. The source of this database is the U.S. EPA/NTIS.

A review of the FINDS list, as provided by EDR, and dated 10/23/2011 has revealed that there are 39 FINDS sites within approximately 3.5 miles of the target property.

Equal/Higher Elevation	Address	Direction / Distance	Map ID	Page
ADMIRALTY BOATS INC	305 CAMPGROUND RD	SSW 1 - 2 (1.401 mi.)	B8	34
GAMBREL TOYOTA	1185 E. CUMBERLAND GAP	S >2 (2.659 mi.)	108	188
STEWARD CHEVRON	34 ADAMS RD	WSW >2 (2.887 mi.)	AB138	233
Lower Elevation	Address	Direction / Distance	Map ID	Page
TRI-CO READY MIX	323 ECHO VALLEY RD	N 1 - 2 (1.563 mi.)	C11	36
CENTRAL KY MIXED CONCRETE INC	151 ECHO VALLEY RD	N 1 - 2 (1.610 mi.)	E16	39
DG TRUCKING	ROBINSON CREEK RD	NNW 1 - 2 (1.622 mi.)	F19	43
KENTUCKY CABINET CO	260 AMERICN GREETING DR	SW 1 - 2 (1.829 mi.)	133	65
KENTUCKY CABINET CORPORATION	260 AMERICAN GREETINGS	SW 1 - 2 (1.829 mi.)	134	65
AMERICAN GREETINGS CORPORATION	259 AMERICAN GREETING R	SW 1 - 2 (1.829 mi.)	<i>1</i> 36	66
METAL PRODUCTS INC	319 N HILLS RD	SW 1 - 2 (1.847 mi.)	J38	82
PILOT TRAVEL CENTERS LLC #231	311 WEST CUMBERLAND GA	PSW 1 - 2 (1.995 mi.)	K47	110
ELMO GREER & SONS INC	CORBIN BYPASS	SW >2 (2.016 mi.)	50	112
CTA ACOUSTICS	ROBERT E. COX ROAD	WSW >2 (2.036 mi.)	51	113
R. U. LARSON PROPERTY	AMERICAN GREETING RD &	SW >2 (2.045 mi.)	52	121
KYDOH ITEM 11-126 P-97	US 25 WEST	SW >2 (2.060 mi.)	M58	127
CTA ACOUSTICS INC	296 ROBERT E COX RD	WSW >2 (2.067 mi.)	N61	131
CORNERSTONE CHRISTIAN SCHOOL	420 LILY SCHOOL RD	NNW >2 (2.122 mi.)	O66	133
LOWE'S OF CORBIN #494	777 WEST CUMBERLAND GA	PSW >2 (2.167 mi.)	P69	136

Lower Elevation	Address	<b>Direction / Distance</b>	Map ID	Page
RUDD EQUIPMENT CO	HIGHWAY 25 EAST	WSW >2 (2.258 mi.)	71	136
KROGER CO - STORE 760	14889 NORTH US HWY 25E	SSW >2 (2.284 mi.)	Q77	150
KYDOH FE02-063-0075-030.56(B43	I-75 OVER LAUREL RIVER	WNW >2 (2.405 mi.)	85	159
KMART #9513	997 CUMBERLAND GAP PARI	KS >2 (2.475 mi.)	S90	164
THE PRESS 'N SHOP INC	1220 MASTER ST	SSW >2 (2.634 mi.)	U99	172
CORBIN KOA CAMPGROUND	171 E CITY DAM RD	SW >2 (2.639 mi.)	V104	182
WAL-MART SUPERCENTER #1259	60 SOUTH STEWART RD	WSW >2 (2.642 mi.)	W107	188
60084 - MURPHY OIL USA INC 577	48 S STEWART RD	WSW >2 (2.664 mi.)	W110	207
MLF KNUCKLES MD PSC	1101 E MASTER ST	SSW >2 (2.750 mi.)	Y122	213
WASTE WATER TREATMENT	155 BOONE ST	SW >2 (2.852 mi.)	AA135	229
LAUREL CO WATER DIST #2	1878 ROBINSON CREEK RD	E >2 (2.896 mi.)	AC141	239
CORBIN PRESCHOOL CENTER	614 MASTER ST	SSW >2 (2.972 mi.)	AE152	257
WHITLEY DAY TREATMENT CTR ALTE	529 MASTER ST	SSW >2 (3.020 mi.)	AG157	266
529 MASTER ST CORBIN	529 MASTER ST	SSW >2 (3.020 mi.)	AG159	268
CORBIN, CITY OF EAST CORBIN FI	CORNER MASTERS ST. & CH	1 SSW >2 (3.124 mi.)	AI164	273
CHRISTIAN APPALACHIAN PROJECT	201 INDUSTRIAL BLVD.	S >2 (3.296 mi.)	AK171	285
ELICON CORBIN DIVISION	201 INDUSTRIAL BLVD	S >2 (3.296 mi.)	AK172	290
68998 - PARCEL 34	104 E CENTER ST	SSW >2 (3.402 mi.)	AM178	297
CORBIN CITY SCHOOL DISTRICT	108 E CENTER ST	SSW >2 (3.404 mi.)	AM182	299
CSX TRANSPORTATION CORBIN YARD	100 LYNN AVENUE	SSW >2 (3.485 mi.)	AP190	305
LAUREL RIDGE LANDFILL	HIGHWAY 552	NNW >2 (3.497 mi.)	194	316

RMP: When Congress passed the Clean Air Act Amendments of 1990, it required EPA to publish regulations and guidance for chemical accident prevention at facilities using extremely hazardous substances. The Risk Management Program Rule (RMP Rule) was written to implement Section 112(r) of these amendments. The rule, which built upon existing industry codes and standards, requires companies of all sizes that use certain flammable and toxic substances to develop a Risk Management Program, which includes a(n): Hazard assessment that details the potential effects of an accidental release, an accident history of the last five years, and an evaluation of worst-case and alternative accidental releases; Prevention program that includes safety precautions and maintenance, monitoring, and employee training measures; and Emergency response program that spells out emergency health care, employee training measures and procedures for informing the public and response agencies (e.g the fire department) should an accident occur.

A review of the RMP list, as provided by EDR, and dated 05/08/2012 has revealed that there is 1 RMP site within approximately 3.5 miles of the target property.

Lower Elevation	Address	<b>Direction / Distance</b>	Map ID	Page
WASTE WATER TREATMENT	BOONE AVE	SW >2 (2.901 mi.)	AD147	240

DRYCLEANERS: A listing of drycleaner facility locations.

A review of the DRYCLEANERS list, as provided by EDR, and dated 12/03/2012 has revealed that there are 2 DRYCLEANERS sites within approximately 3.75 miles of the target property.

Lower Elevation	Address	Direction / Distance	Map ID	Page
THE PRESS 'N SHOP INC	1220 MASTER ST	SSW >2 (2.634 mi.)	U101	175
CORBIN 1 HOUR CLEANERS	315 S MAIN ST	SSW >2 (3.593 mi.)	AR199	331

NPDES: A listing of permitted wastewater facilities.

A review of the NPDES list, as provided by EDR, and dated 12/10/2012 has revealed that there are 11 NPDES sites within approximately 3.5 miles of the target property.

Address	Direction / Distance	Map ID	Page
HWY 552 & HOPPER RD 222 KY 770	NNW >2 (2.782 mi.) WSW >2 (2.994 mi.)	127 AF155	221 260
Address	Direction / Distance	Map ID	Page
ROBERT E COX RD	WSW 1 - 2 (1.592 mi.)	D13	37
151 ECHO VALLEY RD	N 1 - 2 (1.610 mi.)	E15	38
ROBINSON CREEK RD	NNW 1 - 2 (1.622 mi.)	F18	42
249 WEST CUMBERLAND GA	A <i>P</i> SW 1 - 2 (1.992 mi.)	K43	92
420 LILY SCHOOL RD	NNW >2 (2.122 mi.)	O65	132
171 E CITY DAM RD	SW >2 (2.639 mi.)	V103	182
155 BOONE STREET	SW >2 (2.852 mi.)	AA134	227
1878 ROBINSON CREEK RD	E >2 (2.896 mi.)	AC144	239
201 INDUSTRIAL BLVD	S >2 (3.296 mi.)	AK170	285
	HWY 552 & HOPPER RD 222 KY 770  Address  ROBERT E COX RD 151 ECHO VALLEY RD ROBINSON CREEK RD 249 WEST CUMBERLAND GA 420 LILY SCHOOL RD 171 E CITY DAM RD 155 BOONE STREET 1878 ROBINSON CREEK RD	HWY 552 & HOPPER RD 222 KY 770  Address  Direction / Distance  ROBERT E COX RD  151 ECHO VALLEY RD  ROBINSON CREEK RD  WSW 1 - 2 (1.592 mi.)  NNW 1 - 2 (1.622 mi.)  NNW 1 - 2 (1.622 mi.)  NNW 1 - 2 (1.992 mi.)  NNW 2 (2.122 mi.)  NNW >2 (2.639 mi.)  SW >2 (2.896 mi.)  1878 ROBINSON CREEK RD  E >2 (2.896 mi.)	HWY 552 & HOPPER RD NNW >2 (2.782 mi.) 127 222 KY 770 WSW >2 (2.994 mi.) AF155  Address Direction / Distance Map ID  ROBERT E COX RD WSW 1 - 2 (1.592 mi.) D13 151 ECHO VALLEY RD N1 - 2 (1.610 mi.) E15 ROBINSON CREEK RD NNW 1 - 2 (1.622 mi.) F18 249 WEST CUMBERLAND GARSW 1 - 2 (1.992 mi.) K43 420 LILY SCHOOL RD NNW >2 (2.122 mi.) O65 171 E CITY DAM RD SW >2 (2.639 mi.) V103 155 BOONE STREET SW >2 (2.852 mi.) AA134 1878 ROBINSON CREEK RD E >2 (2.896 mi.) AC144

AIRS: A listing of permitted Airs facilities.

A review of the AIRS list, as provided by EDR, and dated 12/03/2012 has revealed that there are 8 AIRS sites within approximately 3.5 miles of the target property.

Equal/Higher Elevation	Address	Direction / Distance	Map ID	Page
ADMIRALTY BOATS INC	305 CAMPGROUND RD	SSW 1 - 2 (1.401 mi.)	В9	35
Lower Elevation	Address	Direction / Distance	Map ID	Page
TRI-CO READY MIX	323 ECHO VALLEY RD	N 1 - 2 (1.563 mi.)	C12	36
CENTRAL KY MIXED CONCRETE INC	151 ECHO VALLEY RD	N 1 - 2 (1.610 mi.)	E15	38
KENTUCKY CABINET CO	260 AMERICAN GREETINGS	SW 1 - 2 (1.829 mi.)	132	64
METAL PRODUCTS INC	319 N HILLS RD	SW 1 - 2 (1.847 mi.)	J39	85
CTA ACOUSTICS INC	296 ROBERT E COX RD	WSW >2 (2.067 mi.)	N60	130
BLUEGRASS WIRELESS LLC - NORTH	939 S OLD WHITLEY RD	WNW >2 (2.273 mi.)	75	148
THE PRESS 'N SHOP INC	1220 MASTER ST	SSW >2 (2.634 mi.)	U101	175

LEAD: A listing of lead related inspections.

A review of the LEAD list, as provided by EDR, and dated 05/03/2012 has revealed that there are 2 LEAD sites within approximately 3.5 miles of the target property.

Lower Elevation	Address	Direction / Distance	Map ID	Page
Not reported	529 MASTER STREET	SSW >2 (3.020 mi.)	AG158	266
Not reported	4300 POPLAR GROVE ROAD	SSE >2 (3.409 mi.)	183	299

Financial Assurance: A listing of financial assurance information.

A review of the Financial Assurance list, as provided by EDR, and dated 11/26/2012 has revealed that there are 13 Financial Assurance sites within approximately 3.5 miles of the target property.

Equal/Higher Elevation	Address	Direction / Distance	Map ID	Page
CORBIN #106	8198 KY 1232	S >2 (2.635 mi.)	102	177
KRISNICK MARATHON	34 ADAMS RD	WSW >2 (2.887 mi.)	AB139	235
Lower Elevation	Address	Direction / Distance	Map ID	Page
PILOT TRAVEL CENTERS LLC #231	249 WEST CUMBERLAND GA	A <i>P</i> SW 1 - 2 (1.992 mi.)	K43	92
TRADEMART CITGO	990 E CUMBERLAND GAP	S >2 (2.479 mi.)	S93	166
BELK SIMPSON CORBIN, INC.	1000 E. CUMBERLAND GAP	S >2 (2.489 mi.)	S94	169
LANHAM MARATHON	885 U.S. HIGHWAY 25 WES	SW >2 (2.622 mi.)	T96	170
MURPHY USA #5777	48 SOUTH STEWART ROAD	WSW >2 (2.664 mi.)	W111	207
HELTON OIL COMPANY	1100 MASTERS STREET	SSW >2 (2.749 mi.)	Y121	213
BETTYS FLOWERS	612 MASTERS ST	SSW >2 (2.974 mi.)	AE153	257
E-Z MART	501 MASTER ST	SSW >2 (3.097 mi.)	AH162	271
CHRISTIAN APPALACHIAN PROJECT	210 INDUSTRIAL BLVD	S >2 (3.298 mi.)	AK173	292
AMOCO CAR RENUE	108 N LAUREL	SSW >2 (3.305 mi.)	AL174	293
DOWNTOWN UNOCAL	217 NORTH MAIN STREET	SSW >2 (3.476 mi.)	AO187	302

US AIRS: The database is a sub-system of Aerometric Information Retrieval System (AIRS). AFS contains compliance data on air pollution point sources regulated by the U.S. EPA and/or state and local air regulatory agencies. This information comes from source reports by various stationary sources of air pollution, such as electric power plants, steel mills, factories, and universities, and provides information about the air pollutants they produce. Action, air program, air program pollutant, and general level plant data. It is used to track emissions and compliance data from industrial plants.

A review of the US AIRS list, as provided by EDR, and dated 11/15/2012 has revealed that there are 4 US AIRS sites within approximately 3.5 miles of the target property.

Lower Elevation	Address	Direction / Distance	Map ID	Page
CENTRAL KY MIXED CONCRETE INC	151 ECHO VALLEY RD	N 1 - 2 (1.610 mi.)	E16	39
METAL PRODUCTS INC	319 N HILLS RD	SW 1 - 2 (1.847 mi.)	J38	82
THE PRESS 'N SHOP INC	1220 MASTER ST	SSW >2 (2.634 mi.)	U99	172
LAUREL RIDGE LANDFILL	HIGHWAY 552	NNW >2 (3.497 mi.)	194	316

#### **EDR HIGH RISK HISTORICAL RECORDS**

#### **EDR Exclusive Records**

EDR US Hist Auto Stat: EDR has searched selected national collections of business directories and has collected listings of potential gas station/filling station/service station sites that were available to EDR researchers. EDR's review was limited to those categories of sources that might, in EDR's opinion, include gas station/filling station/service station establishments. The categories reviewed included, but were not limited to gas, gas station, gasoline station, filling station, auto, automobile repair, auto service station, service station, etc. This database falls within a category of information EDR classifies as "High Risk Historical Records", or HRHR. EDR's HRHR effort presents unique and sometimes proprietary data about past

sites and operations that typically create environmental concerns, but may not show up in current government records searches.

A review of the EDR US Hist Auto Stat list, as provided by EDR, has revealed that there are 35 EDR US Hist Auto Stat sites within approximately 3.75 miles of the target property.

Equal/Higher Elevation	Address	<b>Direction / Distance</b>	Map ID	Page
Not reported	1375 LONDON HWY	WSW 1/2 - 1 (0.920 mi.)	A2	31
Not reported	41 GREENFIELD LN	W 1 - 2 (1.283 mi.)	5	32
Not reported	109 TAYLOR RD	WNW 1 - 2 (1.290 mi.)	6	33
Not reported	37 CAMPGROUND RD	SSW 1 - 2 (1.370 mi.)	7	33
Not reported	1681 ROBINSON CREEK RD	W 1 - 2 (1.760 mi.)	25	48
Not reported	757 SLATE RIDGE RD	NNE >2 (2.177 mi.)	70	136
Not reported	79 HIGHWAY 770	WSW >2 (2.885 mi.)	AB137	233
Not reported	34 ADAMS RD	WSW >2 (2.900 mi.)	146	240
Not reported	55 KING ST	SW >2 (3.697 mi.)	210	348
Lower Elevation	Address	<b>Direction / Distance</b>	Map ID	Page
Not reported	1286 LONDON HWY	SW 1 - 2 (1.070 mi.)	4	32
Not reported	209 ROBINSON CREEK RD	NNW 1 - 2 (1.704 mi.)	24	47
Not reported	6762 S US HIGHWAY 25	N 1 - 2 (1.809 mi.)	29	49
Not reported	279 W CUMBERLAND GAP PK	( SW 1 - 2 (1.992 mi.)	K42	92
Not reported	249 W CUMBERLAND GAP PH	( SW 1 - 2 (1.992 mi.)	K44	94
Not reported	26 PINEY HILL RD	WSW >2 (2.003 mi.)	48	111
Not reported	191 E CUMBERLAND GAP PK	SSW >2 (2.067 mi.)	63	132
Not reported	536 BRAMBLEWOOD DR	SE >2 (2.260 mi.)	72	146
Not reported	601 US HIGHWAY 25 W	SW >2 (2.376 mi.)	R83	158
Not reported	639 US HIGHWAY 25 W	SW >2 (2.411 mi.)	86	160
Not reported	990 E CUMBERLAND GAP PK	S >2 (2.479 mi.)	S92	166
Not reported	885 US HIGHWAY 25 W	SW >2 (2.622 mi.)	T97	170
Not reported	178 GLOUCESTER AVE	S >2 (2.704 mi.)	113	208
Not reported	93 FRED BARNETT RD	SW >2 (2.705 mi.)	115	208
Not reported	115 LONDON AVE	SSW >2 (2.745 mi.)	118	209
Not reported	1100 MASTER ST	SSW >2 (2.749 mi.)	Y119	209
Not reported	25 LONDON AVE	SSW >2 (2.791 mi.)	129	222
Not reported	400 N LAUREL AVE	SSW >2 (3.251 mi.)	AJ168	281
Not reported	100 N LAUREL AVE	SSW >2 (3.307 mi.)	AL176	296
Not reported	303 N MAIN ST	SSW >2 (3.436 mi.)	AN185	300
Not reported	201 S DEPOT ST	SSW >2 (3.523 mi.)	195	325
Not reported	104 E 2ND ST	SSW >2 (3.551 mi.)	196	325
Not reported	107 E 5TH ST	SSW >2 (3.655 mi.)	AS204	339
Not reported	501 S MAIN ST	SSW >2 (3.659 mi.)	AS205	339
Not reported	508 S MAIN ST	SSW >2 (3.661 mi.)	AS206	339
Not reported	608 S MAIN ST	SSW >2 (3.698 mi.)	211	348

EDR US Hist Cleaners: EDR has searched selected national collections of business directories and has collected listings of potential dry cleaner sites that were available to EDR researchers. EDR's review was limited to those categories of sources that might, in EDR's opinion, include dry cleaning establishments. The categories reviewed included, but were not limited to dry cleaners, cleaners, laundry, laundromat, cleaning/laundry, wash & dry etc. This database falls within a category of information EDR classifies as "High Risk Historical Records", or HRHR. EDR's HRHR effort presents unique and sometimes proprietary data about past sites and operations that typically create environmental concerns, but may not show up in current government records searches.

A review of the EDR US Hist Cleaners list, as provided by EDR, has revealed that there are 5 EDR US

Hist Cleaners sites within approximately 3.75 miles of the target property.

Equal/Higher Elevation	Address	Direction / Distance	Map ID	Page
Not reported	538 LINE CREEK RD	NNW >2 (2.931 mi.)	149	256
Lower Elevation	Address	Direction / Distance	Map ID	Page
Not reported	1220 MASTER ST	SSW >2 (2.634 mi.)	U100	175
Not reported	508 MASTER ST	SSW >2 (3.091 mi.)	AH161	270
Not reported	303 N MAIN ST	SSW >2 (3.436 mi.)	AN184	300
Not reported	315 S MAIN ST	SSW >2 (3.593 mi.)	AR200	332

Due to poor or inadequate address information, the following sites were not mapped. Count: 37 records.

Site Name Database(s)

2845 KY HWY 3436 **CUMBERLAND VALLEY ELECTRIC** CUMBERLAND VALLEY ELECTRIC INC

**CUMBERLAND VALLEY RECC** CENTURY LUBRICATING OILS INC **CORBIN RAILWAY SERVICES** HELTON SANITATIONS INC

BALDROCK CONSERVATION CENTER

RAY'S SUPERIOR FOOD MARKET

SOMERSET OIL STATION TRI-CO WOOD PRESERVING G. H. MEDLIN CONSTRUCTION CO.

**EATON & GIBBS MARKET** LEGERE'S STORE SHADOW, INC.

CORBIN GRUNBERG STATION, LLC D & T OIL & RECYCLING SERVICE CHARLIE COOK FILLING STATION

M & M CABINET INC **GRAY DRUMS** J & G MARKET

**HELTON SANITATIONS INC** CENTURY OILS INC.

REED'S TRANSMISSION SERVICE

37 770 S HWY 411

TRI COUNTY SANITARY LANDFILL PROGRESS RAIL SRVCS GRAY RECL

KEAVY ELEM SCHOOL

APPALACHIAN MERCHANT MART

CFM #415

STEWARTS GARAGE CORBI N RRS

BRANDIES MACHINERY & SUPPLY, INC.

THE FILLIN' STATION, INC. FORMER L & M QUICK STOP

**BARGO SUPPLY** 

**CARDINAL COUNTRY STORE #5** 

CDL,HIST CDL FTTS,HIST FTTS

FTTS, FINDS, HIST FTTS

FTTS, HIST FTTS

**HWS HWS HWS HWS** 

**CERCLIS, FINDS** 

SB193

RCRA-SQG,FINDS FINDS,RCRA-NLR FINDS,RCRA-NLR FINDS.RCRA-NLR FINDS,RCRA-NLR RCRA-NLR RCRA-NLR

FINDS,RCRA-NLR RCRA-NLR FINDS,RCRA-NLR RCRA-NLR FINDS,RCRA-NLR

FINDS,RCRA-NLR FINDS,RCRA-CESQG

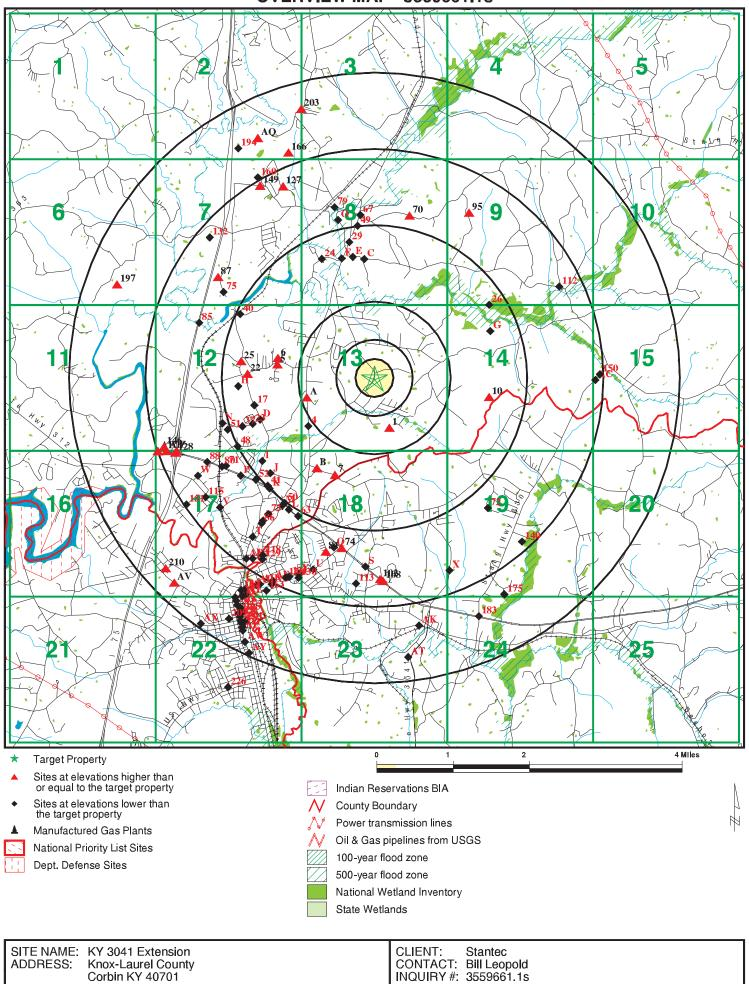
CDL **NPDES NPDES NPDES** 

> FINANCIAL ASSURANCE 1 FINANCIAL ASSURANCE 1

> FINANCIAL ASSURANCE 1 FINANCIAL ASSURANCE 1

FINANCIAL ASSURANCE 1

# **OVERVIEW MAP - 3559661.1s**



LAT/LONG:

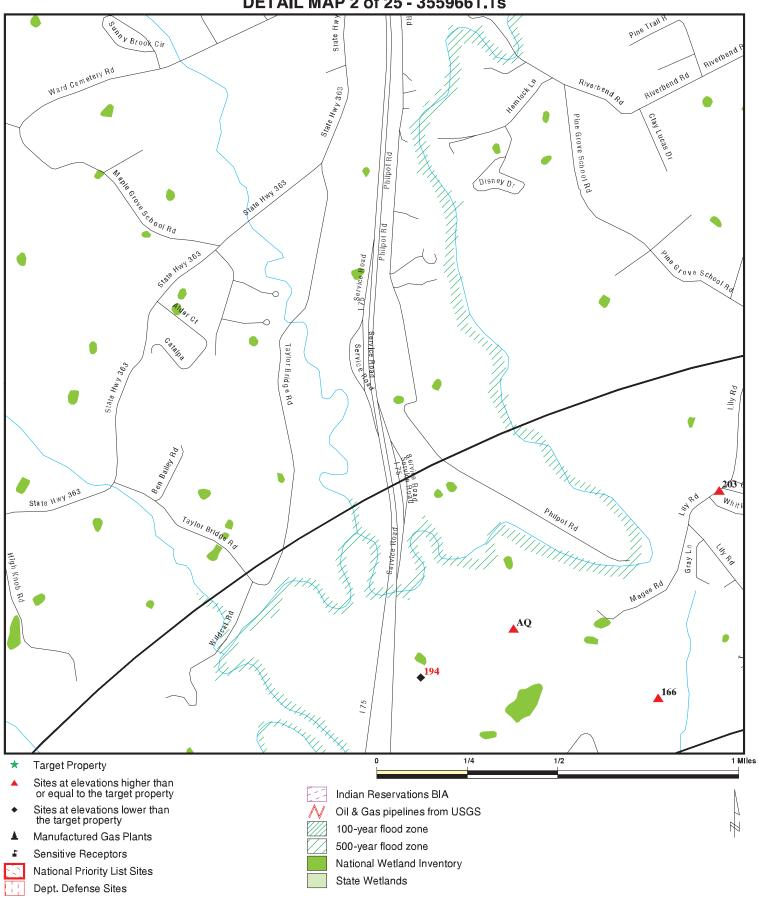
36.9911 / 84.0641

March 27, 2013 6:48 pm

Copyright © 2013 EDR, Inc. © 2010 Tele Atlas Rel. 07/2009.

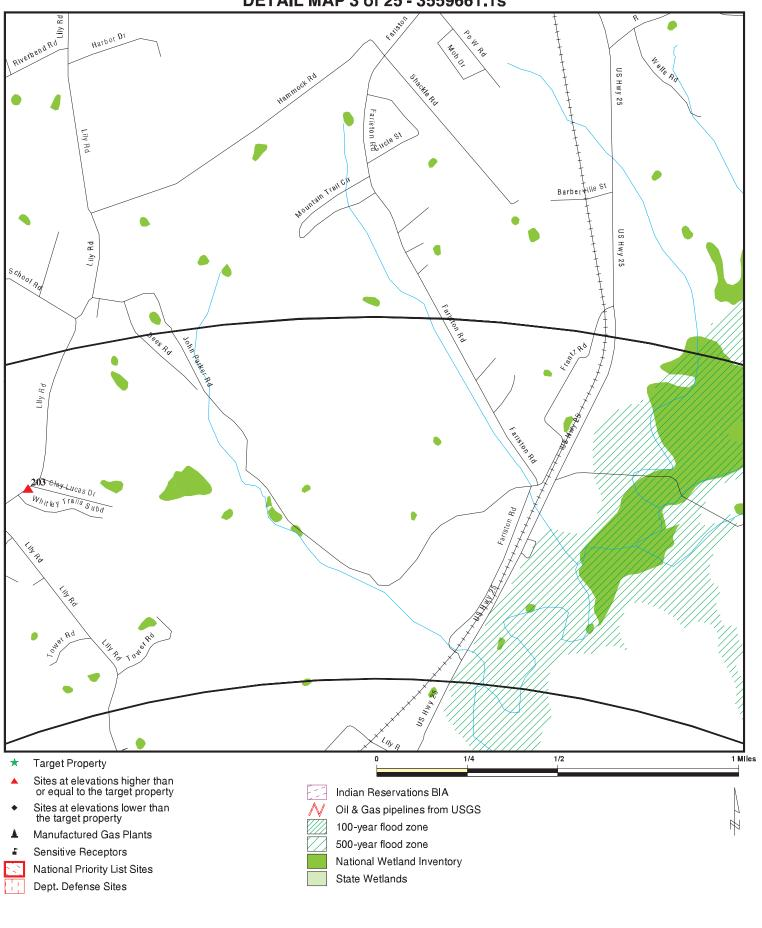
DATE:

# **DETAIL MAP 2 of 25 - 3559661.1s**



SITE NAME: KY 3041 Extension CLIENT: CONTACT: Stantec ADDRESS: **Knox-Laurel County** Bill Leopold Corbin KY 40701 INQUIRY#: 3559661.1s LAT/LONG: 36.9911 / 84.0641 DATE: March 27, 2013 6:50 pm

# **DETAIL MAP 3 of 25 - 3559661.1s**



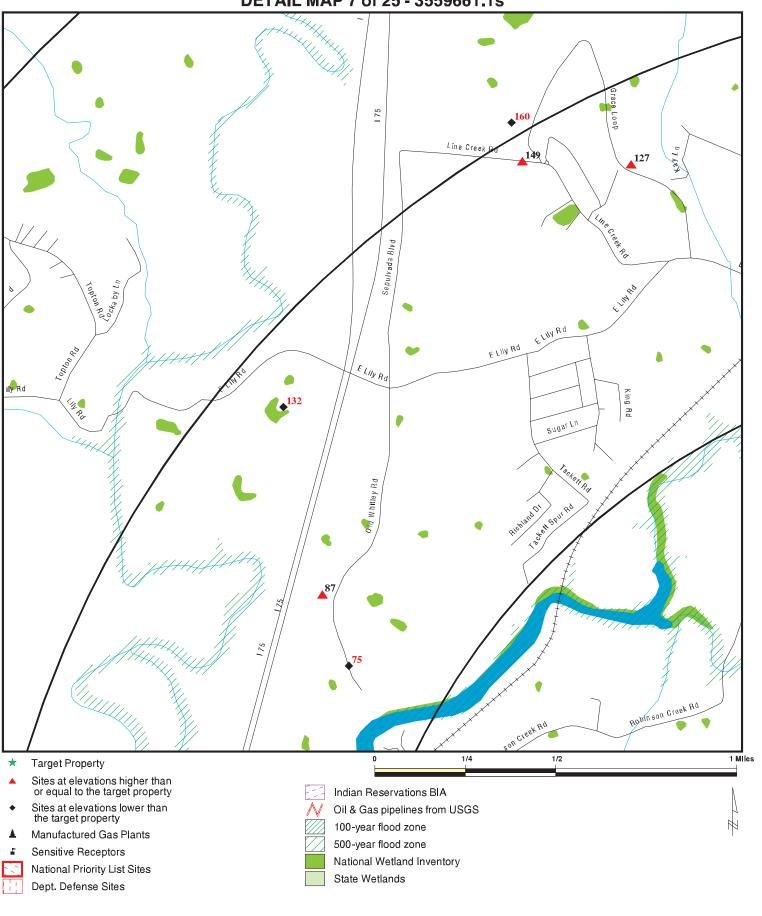
 SITE NAME:
 KY 3041 Extension
 CLIENT:
 Stantec

 ADDRESS:
 Knox-Laurel County
 CONTACT:
 Bill Leopold

 Corbin KY 40701
 INQUIRY #:
 3559661.1s

 LAT/LONG:
 36.9911 / 84.0641
 DATE:
 March 27, 2013 6:50 pm

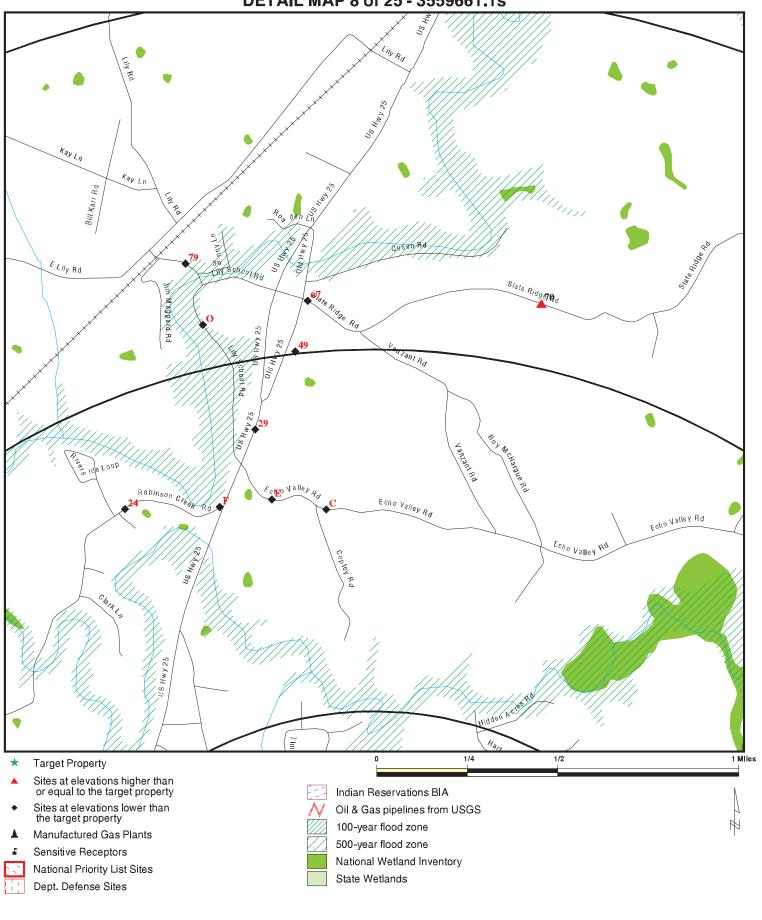
# **DETAIL MAP 7 of 25 - 3559661.1s**



SITE NAME: KY 3041 Extension ADDRESS: Knox-Laurel County Corbin KY 40701 LAT/LONG: 36.9911 / 84.0641 CLIENT: Stantec CONTACT: Bill Leopold INQUIRY #: 3559661.1s

DATE: March 27, 2013 6:53 pm

# **DETAIL MAP 8 of 25 - 3559661.1s**



 SITE NAME:
 KY 3041 Extension

 ADDRESS:
 Knox-Laurel County

 Corbin KY 40701
 Corbin KY 40701

 LAT/LONG:
 36.9911 / 84.0641

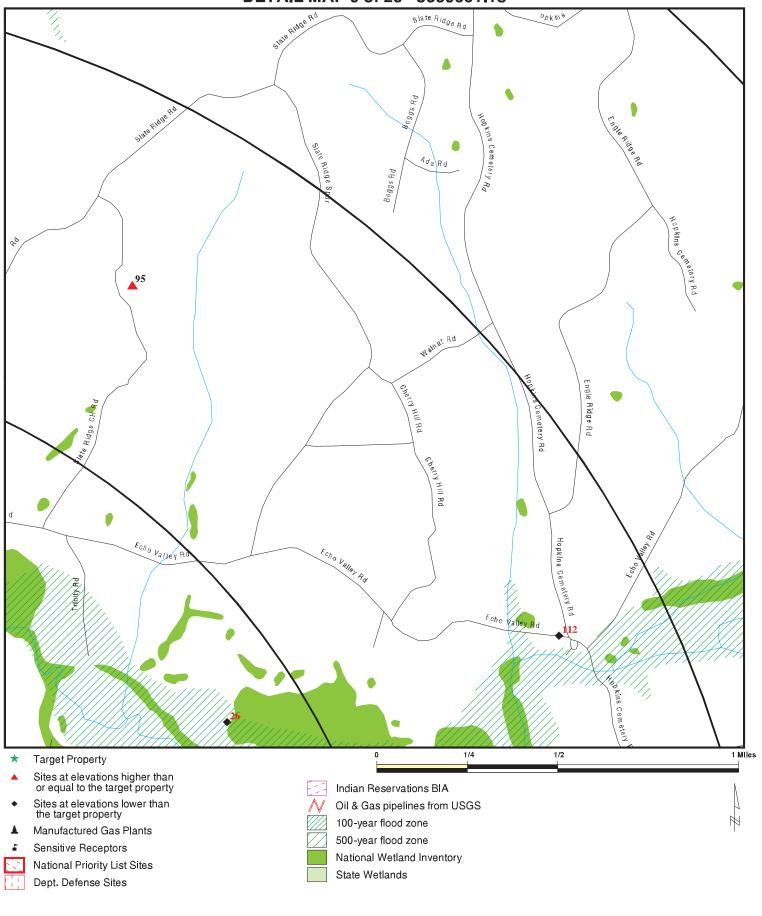
 CLIENT:
 Stantec

 CONTACT:
 Bill Leopold

 INQUIRY #:
 3559661.1s

 DATE:
 March 27, 2013 6:54 pm

# **DETAIL MAP 9 of 25 - 3559661.1s**



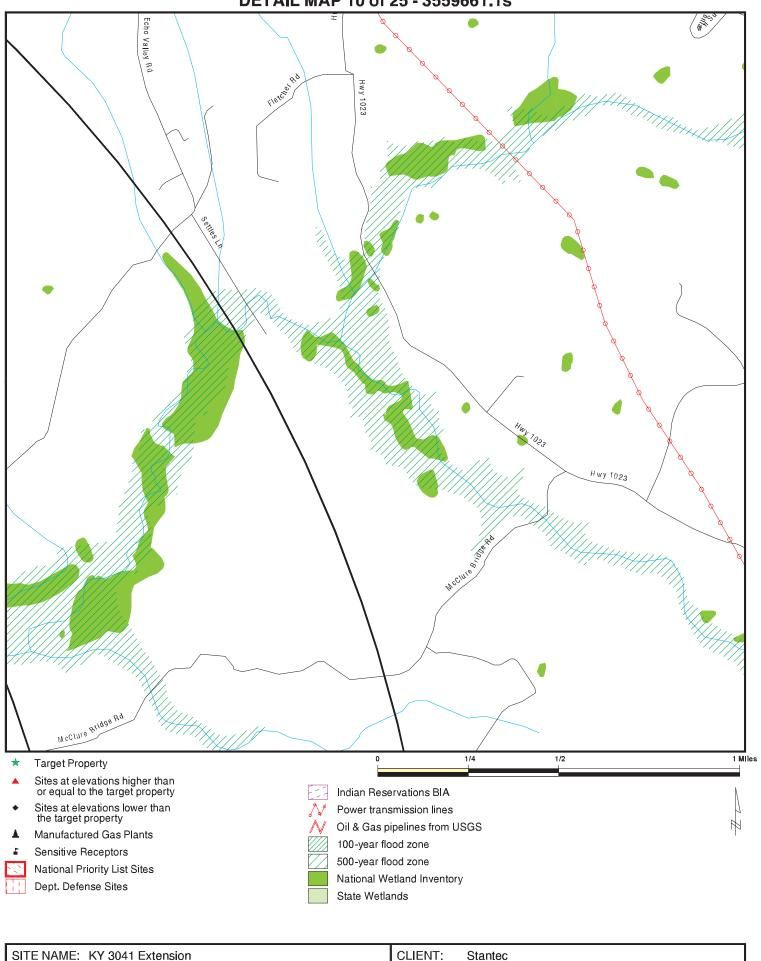
 SITE NAME:
 KY 3041 Extension
 CLIENT:
 Stantec

 ADDRESS:
 Knox-Laurel County
 CONTACT:
 Bill Leopold

 Corbin KY 40701
 INQUIRY #:
 3559661.1s

 LAT/LONG:
 36.9911 / 84.0641
 DATE:
 March 27, 2013 6:55 pm

# **DETAIL MAP 10 of 25 - 3559661.1s**



 SITE NAME:
 KY 3041 Extension

 ADDRESS:
 Knox-Laurel County

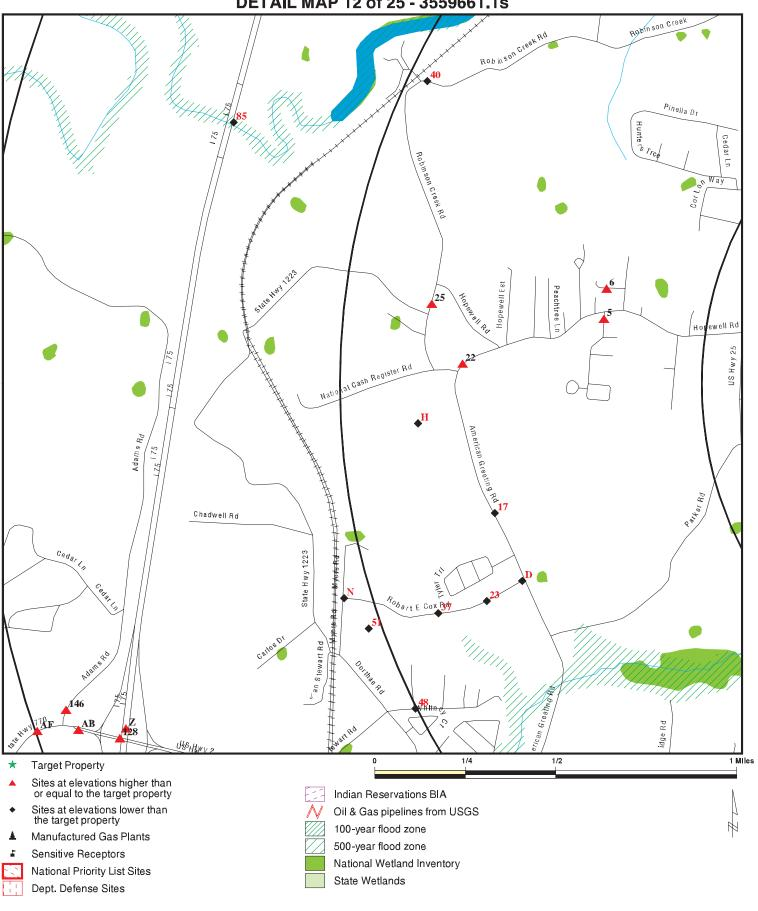
 Corbin KY 40701
 CONTACT:

 Bill Leopold

 INQUIRY #:
 3559661.1s

 DATE:
 March 27, 2013 6:55 pm

# **DETAIL MAP 12 of 25 - 3559661.1s**

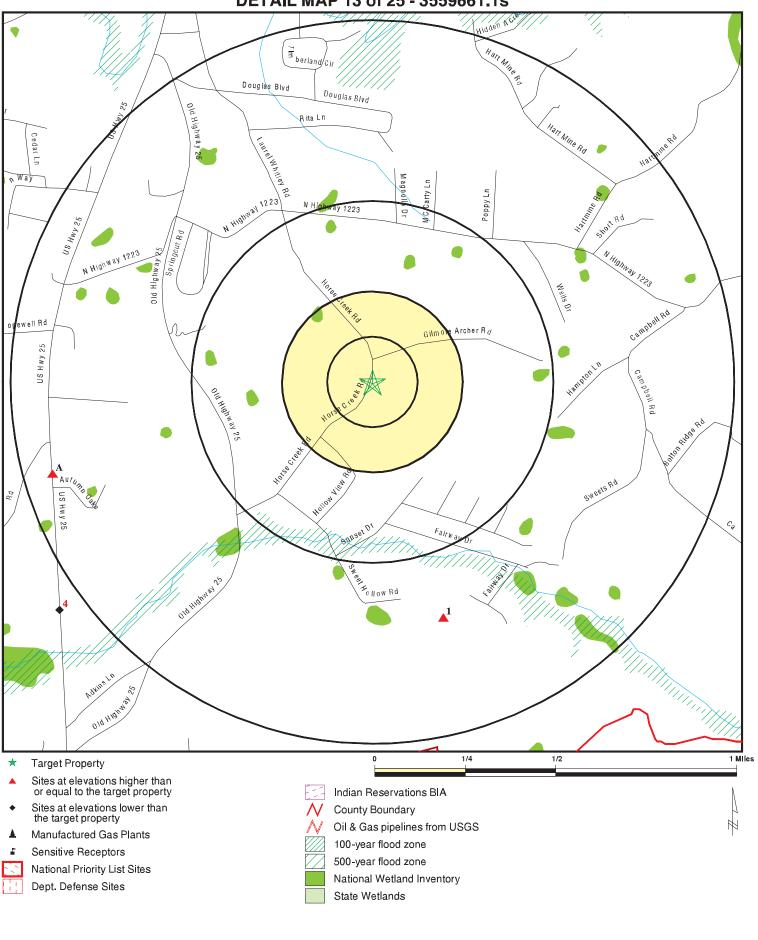


SITE NAME: KY 3041 Extension ADDRESS: **Knox-Laurel County** Corbin KY 40701 LAT/LONG: 36.9911 / 84.0641

CLIENT: CONTACT: Stantec Bill Leopold INQUIRY#: 3559661.1s

March 27, 2013 6:57 pm DATE:

# **DETAIL MAP 13 of 25 - 3559661.1s**



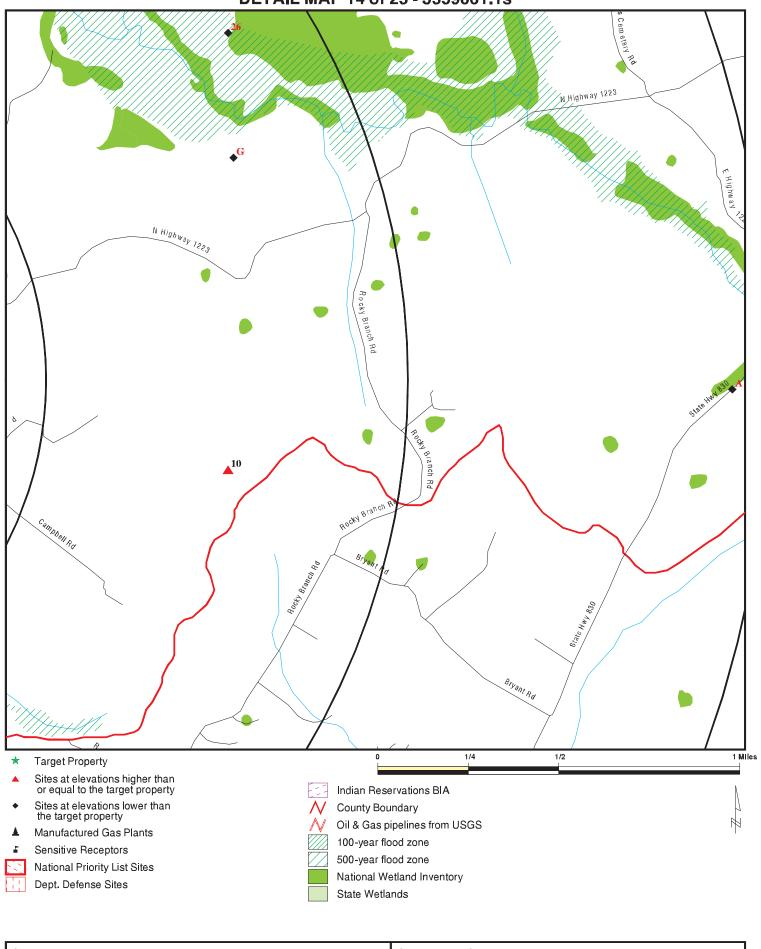
 SITE NAME:
 KY 3041 Extension
 CLIENT:
 Stantec

 ADDRESS:
 Knox-Laurel County
 CONTACT:
 Bill Leopold

 Corbin KY 40701
 INQUIRY #:
 3559661.1s

 LAT/LONG:
 36.9911 / 84.0641
 DATE:
 March 27, 2013 6:58 pm

# **DETAIL MAP 14 of 25 - 3559661.1s**



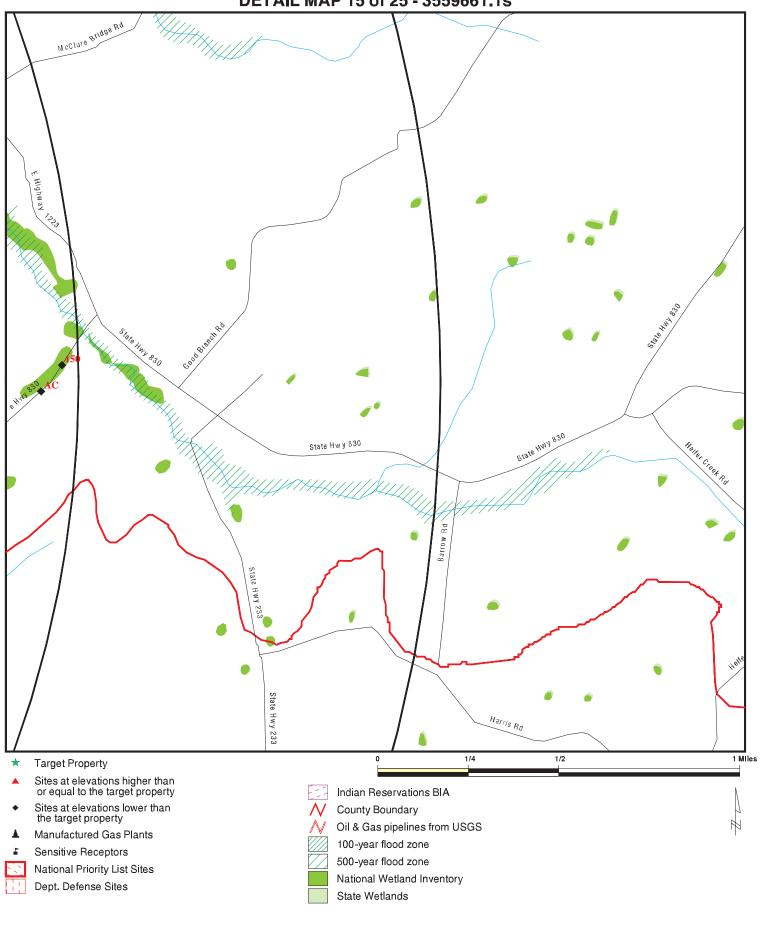
 SITE NAME:
 KY 3041 Extension
 CLIENT:
 Stantec

 ADDRESS:
 Knox-Laurel County
 CONTACT:
 Bill Leopold

 Corbin KY 40701
 INQUIRY #:
 3559661.1s

 LAT/LONG:
 36.9911 / 84.0641
 DATE:
 March 27, 2013 6:58 pm

# **DETAIL MAP 15 of 25 - 3559661.1s**



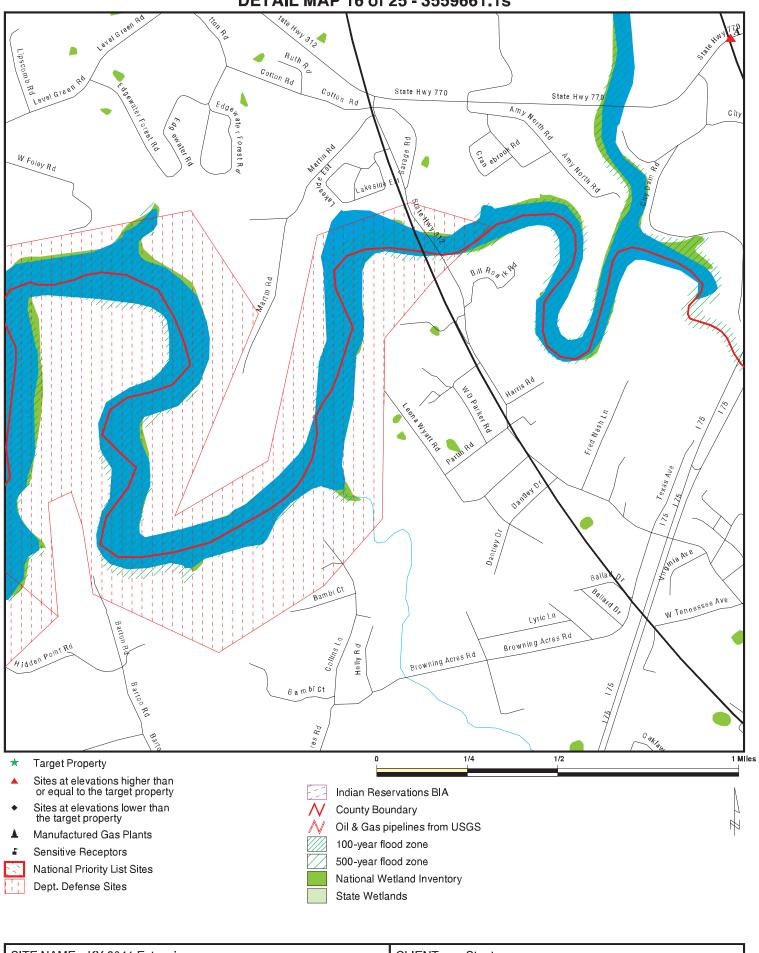
 SITE NAME:
 KY 3041 Extension
 CLIENT:
 Stantec

 ADDRESS:
 Knox-Laurel County
 CONTACT:
 Bill Leopold

 Corbin KY 40701
 INQUIRY #:
 3559661.1s

 LAT/LONG:
 36.9911 / 84.0641
 DATE:
 March 27, 2013 6:59 pm

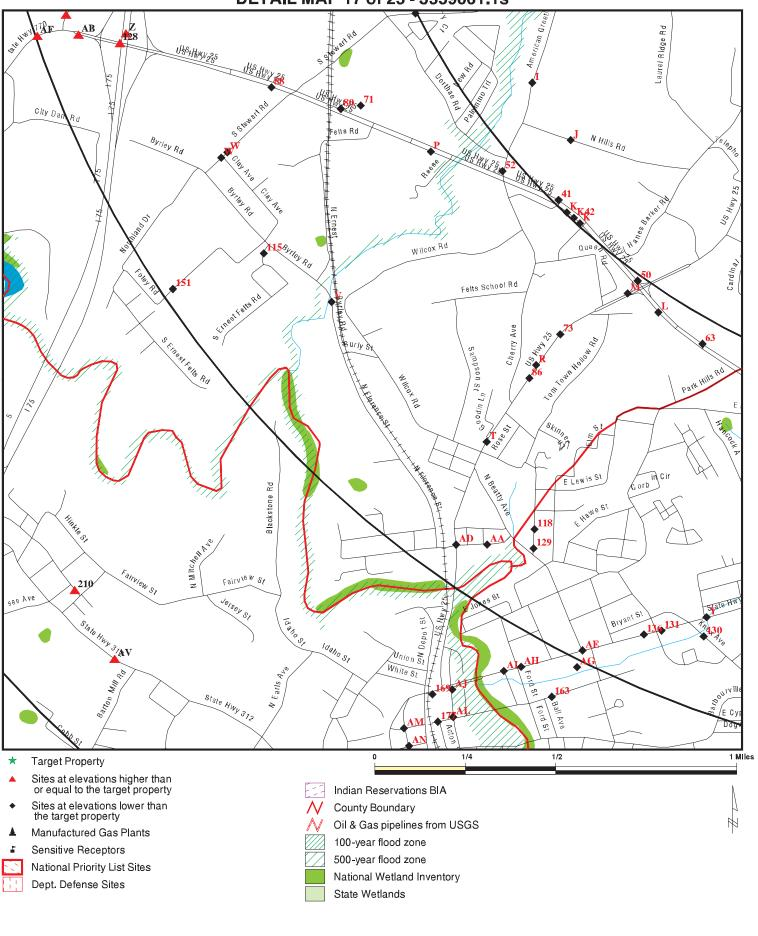
# **DETAIL MAP 16 of 25 - 3559661.1s**



SITE NAME: KY 3041 Extension ADDRESS: Knox-Laurel County Corbin KY 40701 LAT/LONG: 36.9911 / 84.0641 CLIENT: Stantec CONTACT: Bill Leopold INQUIRY #: 3559661.1s

DATE: March 27, 2013 7:00 pm

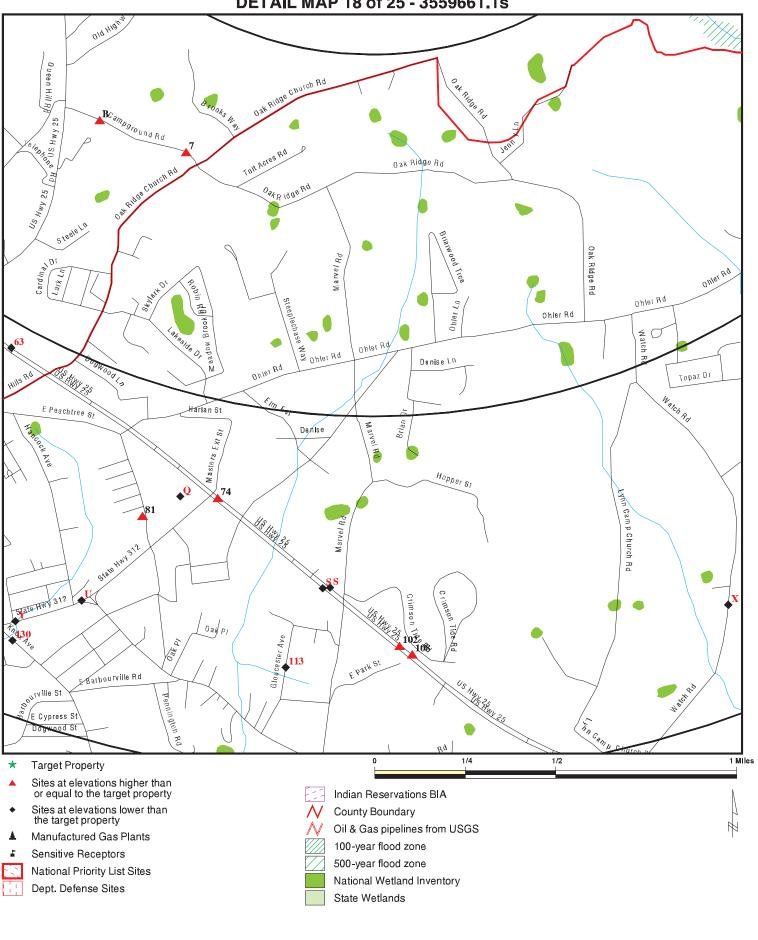
# **DETAIL MAP 17 of 25 - 3559661.1s**



SITE NAME: KY 3041 Extension ADDRESS: Knox-Laurel County Corbin KY 40701 LAT/LONG: 36.9911 / 84.0641 CLIENT: Stantec CONTACT: Bill Leopold INQUIRY#: 3559661.1s

DATE: March 27, 2013 7:01 pm

# **DETAIL MAP 18 of 25 - 3559661.1s**

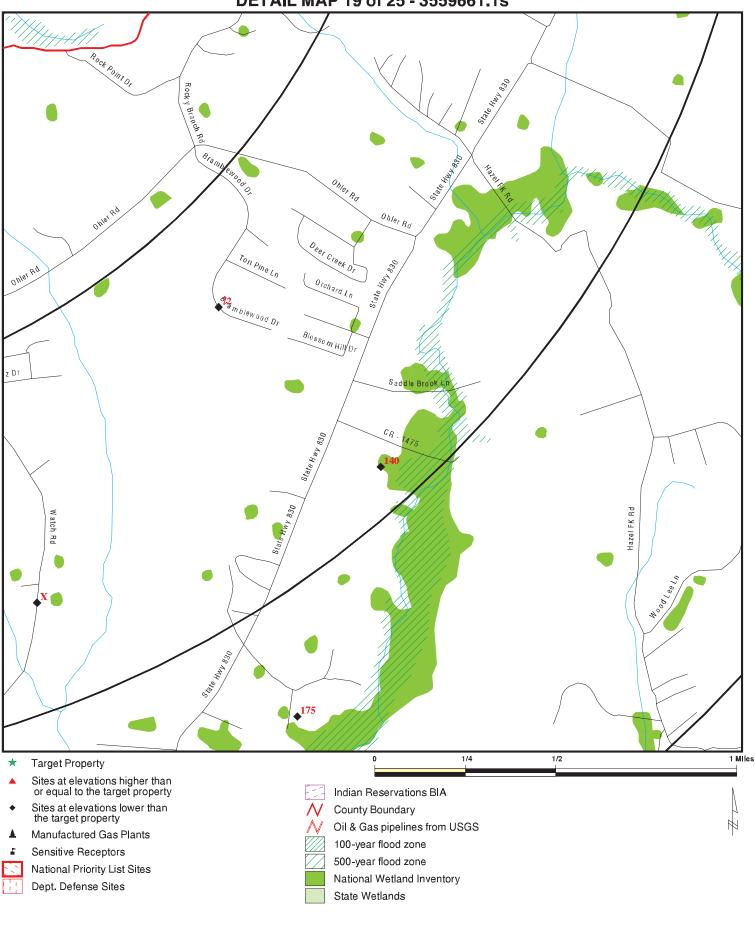


SITE NAME: KY 3041 Extension ADDRESS: **Knox-Laurel County** Corbin KY 40701 LAT/LONG: 36.9911 / 84.0641

CLIENT: CONTACT: Stantec Bill Leopold INQUIRY#: 3559661.1s

DATE: March 27, 2013 7:01 pm

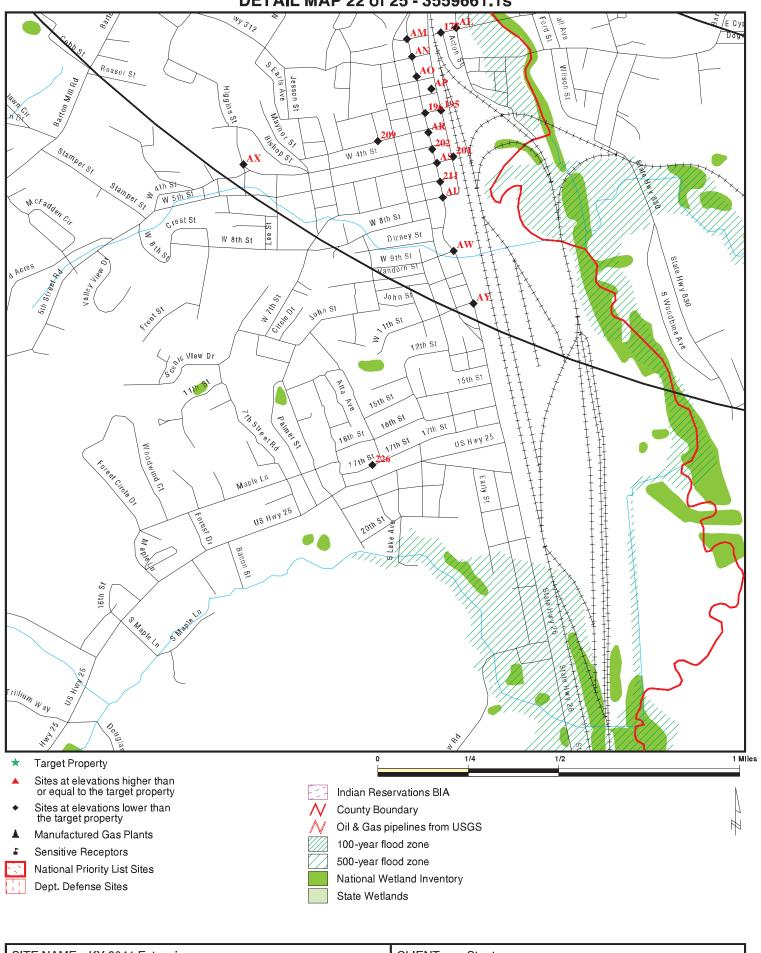
# **DETAIL MAP 19 of 25 - 3559661.1s**



SITE NAME: KY 3041 Extension ADDRESS: Knox-Laurel County Corbin KY 40701 LAT/LONG: 36.9911 / 84.0641 CLIENT: Stantec CONTACT: Bill Leopold INQUIRY #: 3559661.1s

DATE: March 27, 2013 7:02 pm

# **DETAIL MAP 22 of 25 - 3559661.1s**



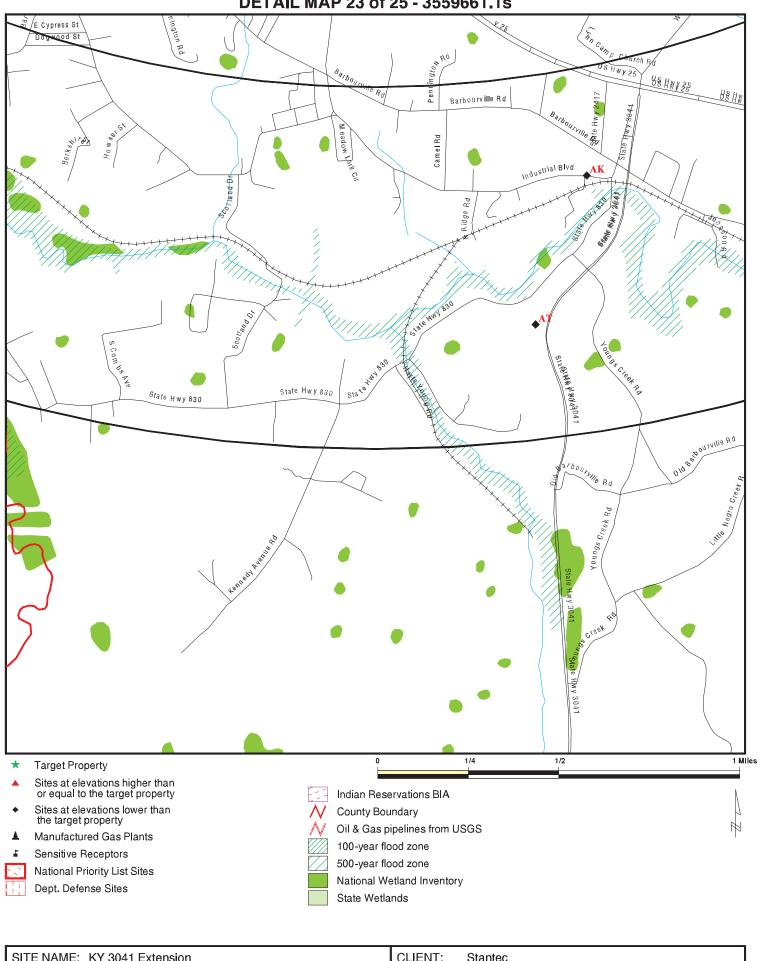
 SITE NAME:
 KY 3041 Extension
 CLIENT:
 Stantec

 ADDRESS:
 Knox-Laurel County
 CONTACT:
 Bill Leopold

 Corbin KY 40701
 INQUIRY #:
 3559661.1s

 LAT/LONG:
 36.9911 / 84.0641
 DATE:
 March 27, 2013 7:05 pm

# **DETAIL MAP 23 of 25 - 3559661.1s**

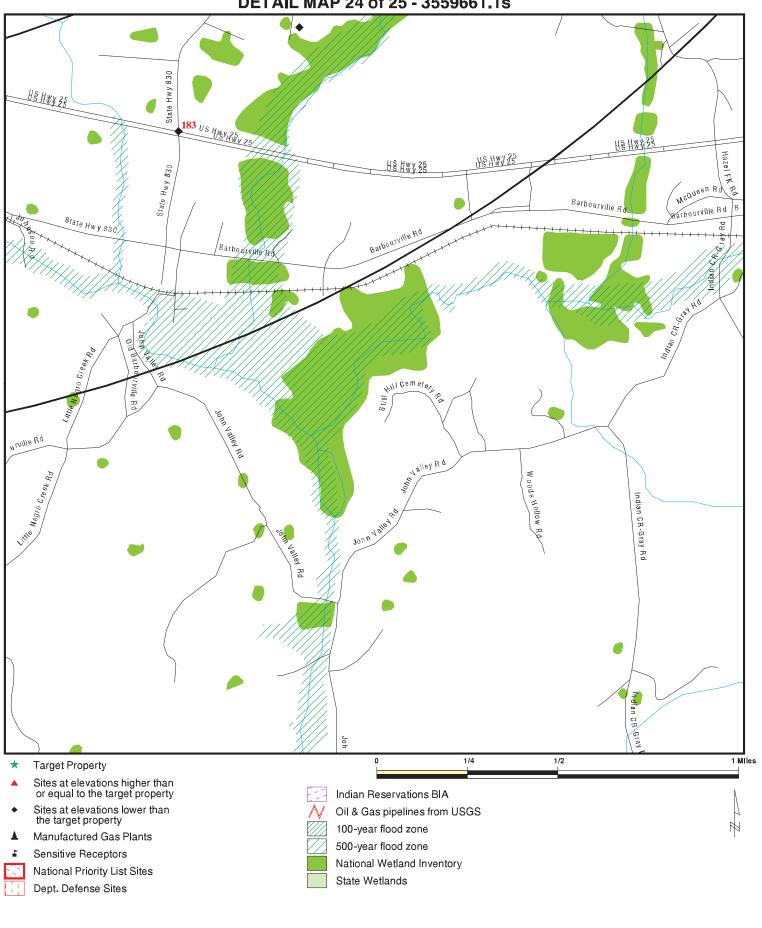


SITE NAME: KY 3041 Extension ADDRESS: **Knox-Laurel County** Corbin KY 40701 LAT/LONG: 36.9911 / 84.0641

CLIENT: CONTACT: Stantec Bill Leopold INQUIRY#: 3559661.1s

March 27, 2013 7:06 pm DATE:

# **DETAIL MAP 24 of 25 - 3559661.1s**



SITE NAME: CLIENT: CONTACT: KY 3041 Extension Stantec ADDRESS: **Knox-Laurel County** Bill Leopold Corbin KY 40701 INQUIRY#: 3559661.1s March 27, 2013 7:06 pm LAT/LONG: 36.9911 / 84.0641 DATE:

# **MAP FINDINGS SUMMARY**

Database	Search Distance (Miles)	Target Property	< 1/8	1/8 - 1/4	1/4 - 1/2	1/2 - 1	> 1	Total Plotted
STANDARD ENVIRONMENT	TAL RECORDS							
Federal NPL site list								
NPL Proposed NPL NPL LIENS	4.500 4.500 3.500		0 0 0	0 0 0	0 0 0	0 0 0	0 0 0	0 0 0
Federal Delisted NPL sit	e list							
Delisted NPL	4.500		0	0	0	0	0	0
Federal CERCLIS list								
CERCLIS FEDERAL FACILITY	4.000 4.000		0 0	0 0	0 0	0 0	2 0	2 0
Federal CERCLIS NFRA	P site List							
CERC-NFRAP	4.000		0	0	0	0	0	0
Federal RCRA CORRAC	TS facilities lis	t						
CORRACTS	4.500		0	0	0	0	0	0
Federal RCRA non-COR	RACTS TSD fa	cilities list						
RCRA-TSDF	4.000		0	0	0	0	1	1
Federal RCRA generator	rs list							
RCRA-LQG RCRA-SQG RCRA-CESQG	3.750 3.750 3.750		0 0 0	0 0 0	0 0 0	0 0 0	0 1 9	0 1 9
Federal institutional con engineering controls reg								
US ENG CONTROLS US INST CONTROL LUCIS	3.500 4.000 4.000		0 0 0	0 0 0	0 0 0	0 0 0	0 0 0	0 0 0
Federal ERNS list								
ERNS	3.500		0	0	0	1	10	11
State- and tribal - equiva	lent CERCLIS							
SHWS	4.500		0	0	0	0	13	13
State and tribal landfill a solid waste disposal site								
SWF/LF	4.000		0	0	0	0	5	5
State and tribal leaking s	storage tank lis	sts						
SB193 PSTEAF INDIAN LUST	4.000 4.000 4.000		0 0 0	0 0 0	0 0 0	0 0 0	9 3 0	9 3 0
State and tribal registered storage tank lists								
UST	3.750		0	0	0	0	43	43

# **MAP FINDINGS SUMMARY**

Databasa	Search Distance	Target	. 4/0	4/0 4/4	4/4 4/0	4/0 4	. 4	Total
Database	(Miles)	Property	< 1/8	1/8 - 1/4	1/4 - 1/2	1/2 - 1	> 1	Plotted
INDIAN UST FEMA UST	3.750 3.750		0 0	0 0	0 0	0 0	0 0	0 0
State and tribal institution control / engineering control		s						
ENG CONTROLS INST CONTROL	4.000 4.000		0 0	0 0	0 0	0 0	0 0	0 0
State and tribal voluntary	y cleanup site	es						
VCP INDIAN VCP	4.000 4.000		0 0	0 0	0 0	0 0	0 0	0 0
State and tribal Brownfie	lds sites							
BROWNFIELDS	4.000		0	0	0	0	1	1
ADDITIONAL ENVIRONMEN	TAL RECORDS	3						
Local Brownfield lists								
US BROWNFIELDS	4.000		0	0	0	0	1	1
Local Lists of Landfill / S Waste Disposal Sites	Solid							
DEBRIS REGION 9	4.000		0 0	0	0 0	0 0	0 0	0
ODI HIST LF	4.000 4.000		0	0 0	0	0	2	0 2
SWRCY	4.000		0	0	0	0	3	3
INDIAN ODI	4.000		0	0	0	0	0	0
Local Lists of Hazardous Contaminated Sites	s waste /							
US CDL	3.500		0	0	0	0	3	3
CDL US HIST CDL	3.500 3.500		0 0	0 0	0 0	0 0	5 2	5 2
Local Land Records	0.000		Ü	O	O	O	_	_
LIENS 2	3.500		0	0	0	0	0	0
Records of Emergency F		rts	· ·	·	·	·	· ·	·
HMIRS	3.500		0	0	0	0	0	0
SPILLS	3.500		Ö	Ö	Ö	Ö	Ö	Ö
Other Ascertainable Rec	ords							
RCRA NonGen / NLR	3.750		0	0	0	0	19	19
DOT OPS DOD	3.500		0 0	0 0	0 0	0	0	0 1
FUDS	4.500 4.500		0	0	0	0 0	1 0	0
CONSENT	4.500		0	0	0	0	0	0
ROD UMTRA	4.500		0	0	0	0	0	0
US MINES	4.000 3.750		0 0	0 0	0 0	0 1	0 16	0 17

# **MAP FINDINGS SUMMARY**

Database	Search Distance (Miles)	Target Property	< 1/8	1/8 - 1/4	1/4 - 1/2	1/2 - 1	> 1	Total Plotted
TRIS	3.500		0	0	0	0	0	0
TSCA	3.500		0	0	0	0	0	0
FTTS	3.500		0	0	0	0	4	4
HIST FTTS	3.500		0	0	0	0	4	4
SSTS	3.500		0	0	0	0	0	0
ICIS	3.500		0	0	0	0	1	1
PADS	3.500		0	0	0	0	1	1
MLTS	3.500		0	0	0	0	0	0
RADINFO	3.500		0	0	0	0	0	0
FINDS	3.500		0	0	0	0	39	39
RAATS	3.500		0	0	0	0	0	0
RMP	3.500		0	0	0	0	1	1
DRYCLEANERS	3.750		0	0	0	0	2	2
NPDES	3.500		0	0	0	0	11	11
AIRS	3.500		0	0	0	0	8	8
LEAD	3.500		0	0	0	0	2	2
INDIAN RESERV	4.500		0	0	0	0	0	0
SCRD DRYCLEANERS	4.000		0	0	0	0	0	0
Financial Assurance	3.500		0	0	0	0	13	13
COAL ASH	4.000		0	0	0	0	0	0
COAL ASH EPA	4.000		0	0	0	0	0	0
COAL ASH DOE	3.500		0	0	0	0	0	0
PCB TRANSFORMER	3.500		0	0	0	0	0	0
US FIN ASSUR	3.500		0	0	0	0	0	0
2020 COR ACTION	3.750		0	0	0	0	0	0
US AIRS	3.500		0	0	0	0	4	4
PRP	3.500		0	0	0	0	0	0
EPA WATCH LIST	3.500		0	0	0	0	0	0
EDR HIGH RISK HISTORICA	L RECORDS							
EDR Exclusive Records								
	4.500		•	0	•	•	•	•
EDR MGP	4.500		0	0	0	0	0	0
EDR US Hist Auto Stat	3.750		0	0	0	1	34	35
EDR US Hist Cleaners	3.750		0	0	0	0	5	5

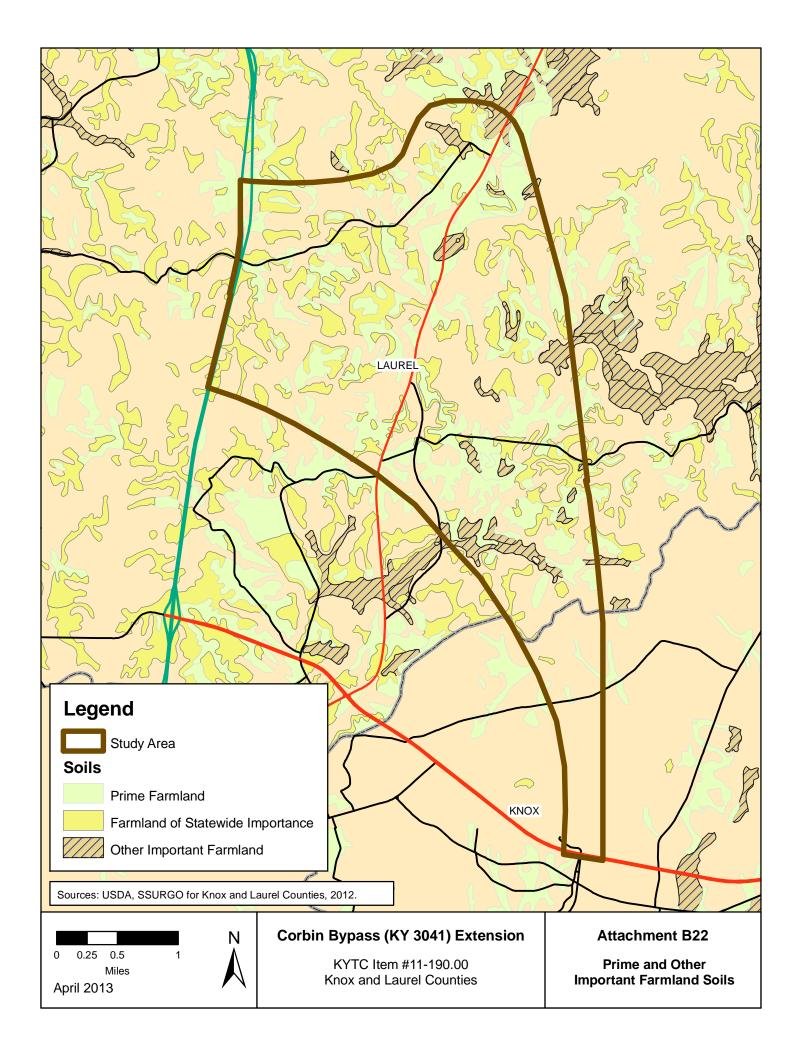
# NOTES:

TP = Target Property

NR = Not Requested at this Search Distance

Sites may be listed in more than one database

SITE_SEQ_I	MASTER_AI_	MASTER_AI1	ADDRESS_1	MAILING_AD	MAILING1	MAIL_ADD_Z
3280063	2592	Salem Tool Inc	PO Box 1600	London	KY	40743
6109063	60074	Lily Shop N Cart	4020 E Hwy 552	Lily	KY	40740
6109063	60074	Lily Shop N Cart	4020 E Hwy 552	Lily	KY	40740
6109063	60074	Lily Shop N Cart	4020 E Hwy 552	Lily	KY	40740
1002063	60081	Mcclures Auto Center	7435 S US 25	Corbin (Whitley)	KY	40701
1002063	60081	Mcclures Auto Center	7435 S US 25	Corbin (Whitley)	KY	40701
1002063	60081	Mcclures Auto Center	7435 S US 25	Corbin (Whitley)	KY	40701
1002063	60081	Mcclures Auto Center	7435 S US 25	Corbin (Whitley)	KY	40701
1002063	60081	Mcclures Auto Center	7435 S US 25	Corbin (Whitley)	KY	40701
5445063	60109	Houses Midway Market	6343 S Us Hwy 25	Corbin (Whitley)	KY	407014950
5445063	60109	Houses Midway Market	6343 S Us Hwy 25	Corbin (Whitley)	KY	407014950
5445063	60109	Houses Midway Market	6343 S Us Hwy 25	Corbin (Whitley)	KY	407014950
5445063	60109	Houses Midway Market	6343 S Us Hwy 25	Corbin (Whitley)	KY	407014950
5445063	60109	Houses Midway Market	6343 S Us Hwy 25	Corbin (Whitley)	KY	407014950
unknown	unknown	Macs Filling Station	US 25	Lily	KY	



# **ATTACHMENT C**

**Cultural Resources Records Review** 

A Records Review for the Proposed Corbin Bypass In Knox and Laurel Counties, Kentucky (Item No. 11-190.00)

# A RECORDS REVIEW FOR THE PROPOSED CORBIN BYPASS IN KNOX AND LAUREL COUNTIES, KENTUCKY (ITEM NO. 11-190.00)

Prepared by:

Gavin R. Davies
Cultural Resource Analysts, Inc.
151 Walton Avenue
Lexington, KY 40508
CRA Project No.: K13S007

April 15, 2013

#### **Project Description**

In April 2013, Cultural Resource Analysts, Inc. (CRA), conducted a records review for the proposed Corbin Bypass in Knox and Laurel Counties, Kentucky (Item No. 11-190.00). The review was conducted at the request of Jesse Binau of Stantec Consulting Services, Inc., on behalf of the Kentucky Transportation Cabinet (KYTC). The proposed development will extend the existing Corbin Bypass (KY 3041) from its current terminus at U.S. 25E in Knox County to I-75 in Laurel County. The study area, which encompasses alternative routes, measures approximately 9.6 km (6.0 mi) in length and totals approximately 2,359.72 ha (5,831.00 acres). The study area is located primarily in dissected uplands but also includes floodplains and terraces associated with Laurel River.

#### Guidelines

This records review was conducted in accordance with Archeology and Historic Preservation: Secretary of the Interior's Standards and Guidelines. In addition, guidelines offered in the following documents were followed: Guidelines for Local Surveys: A Basis for Preservation Planning: National Register Bulletin #24; Kentucky Historic Resources Survey Manual; and Specifications for Conducting Fieldwork and Preparing Cultural Resource Assessment Reports.

#### **Records Review**

A search of records maintained by the National Register of Historic Places (NRHP) (available online at: http://nrhp.focus.nps.gov/natreghome.do?searchtype=natreghome), the Office of State Archaeology (OSA), and the Kentucky Heritage Council (KHC) was conducted to: 1) determine if the study area had been previously surveyed for archaeological or cultural historic resources; 2) identify any previously recorded archaeological or cultural historic sites that were situated within the study area; 3) provide information concerning what archaeological and cultural historic resources could be expected within the study area; and 4) provide a context for any archaeological or cultural historic resources recovered within the study area. The NRHP records indicated that no archaeological or cultural historic sites listed on the NRHP were situated within the study area.

#### **Archaeological Results**

OSA geographic information system (GIS) data requested by CRA on April 3, 2013, was returned on April 8, 2013, and was researched by Heather Barras. The work at OSA consisted of a review of professional survey reports and records of archaeological sites for the study area. The review of professional survey reports and archaeological site data provided basic information on the types of

archaeological resources that are likely to occur within the study area. The study area included in the records review is depicted on the Corbin and Lily, Kentucky, topographic quadrangles (United States Geological Survey [USGS] 1970a and 1970b). OSA records revealed that seven previous professional archaeological surveys have been conducted within the study area and that one archaeological site (Site 15Ll30) has been identified in this area also. The surveys and site are depicted on the map in Figure 1 and are discussed below.

On June 4, 1984, CRA personnel conducted an archaeological survey of a proposed linear waterline extending from an existing raw water intake facility near Indian Camp Creek on Lake Cumberland in Laurel County to an existing water treatment facility in Barbourville, Knox County, and a proposed water tank location in Knox County, Kentucky (Niquette 1984). The linear waterline, measuring approximately 43 km (27 mi) in length, and the previously undisturbed water tank location, measuring approximately 30 x 30 m (98 x 98 ft) in size, were investigated with pedestrian survey and shovel testing. No archaeological sites were identified within the study area, and no further work was recommended.

In August 1989, Charles R. Cobb, Guy G. Weaver, and Charles H. McNutt of Garrow & Associates, Inc., conducted a cultural resource survey of a 95 km (59 mi) long corridor of unknown width at the request of American Telephone and Telegraph Communications, Inc. (Cobb et al. 1989). The survey was conducted for a proposed free-to-air lightguide cable line. The study area was investigated by pedestrian survey supplemented by shovel testing. Eighteen sites were recorded as a result of the survey. None of the sites were located within the study area.

On February 3, 1992, CRA personnel completed an archaeological survey of a proposed landfill in Laurel County, Kentucky. The survey was conducted at the request of Nesbitt Engineering, Inc., on behalf of E.R. Hopper and Son, Inc. (Landfill Application Number 90-439). The study area was located near the community of Lily and was east of Interstate 75 and adjacent to Storms Road. The study area included 103 ha (256 acres), of which 35 ha (87 acres) were surveyed. The balance, 68 ha (169 acres), consisted of land that had been previously strip mined. The field investigation revealed that the majority of the 35 ha area had also been affected by previous strip mining activities. The fieldwork consisted of an intensive pedestrian survey supplemented with shovel testing. No archaeological sites or historic properties were located within the study area, and clearance for the proposed construction activity was recommended (Hughes and Hand 1992).

On March 17, 1994, Arrow Enterprises personnel conducted an archaeological survey of a proposed water tower site northeast of Corbin in Laurel County, Kentucky (Schock 1994). At the request of James D. Sensabaugh of the Laurel County Water District, an area of 36 m x 46 m (110 ft x 150 ft) was investigated by pedestrian survey supplemented with shovel testing. No archaeological sites were identified, and no further work was recommended.

In 1995, Arrow Enterprises personnel also completed a 38 ha (96-acre) pedestrian survey of a proposed industrial park near the community of Lily, Kentucky. The survey was conducted at the request of Randall G. Lowman for the Laurel County Industrial Development Authority. The field methods consisted of pedestrian survey supplemented by shovel testing. No archaeological sites were documented, and no additional archaeological work was recommended (Schock 1995).

Between January 30 and February 2, 2006, CRA personnel conducted an archaeological survey of a proposed borrow and expansion area for the Laurel Ridge Landfill in southern Laurel County, Kentucky (Arnold 2006). The survey was conducted at the request of Tim Oakes of Kenvirons, Inc., on behalf of Waste Management, Inc. Approximately 51.40 ha (127.09 acres) were investigated by pedestrian survey and screened shovel tests. One late-nineteenth- to twentieth-century farm/residence was identified during the survey (15Ll365). The site yielded a small number of artifacts and had poor integrity. It was not recommended eligible for inclusion in the NRHP, and no further work was recommended.

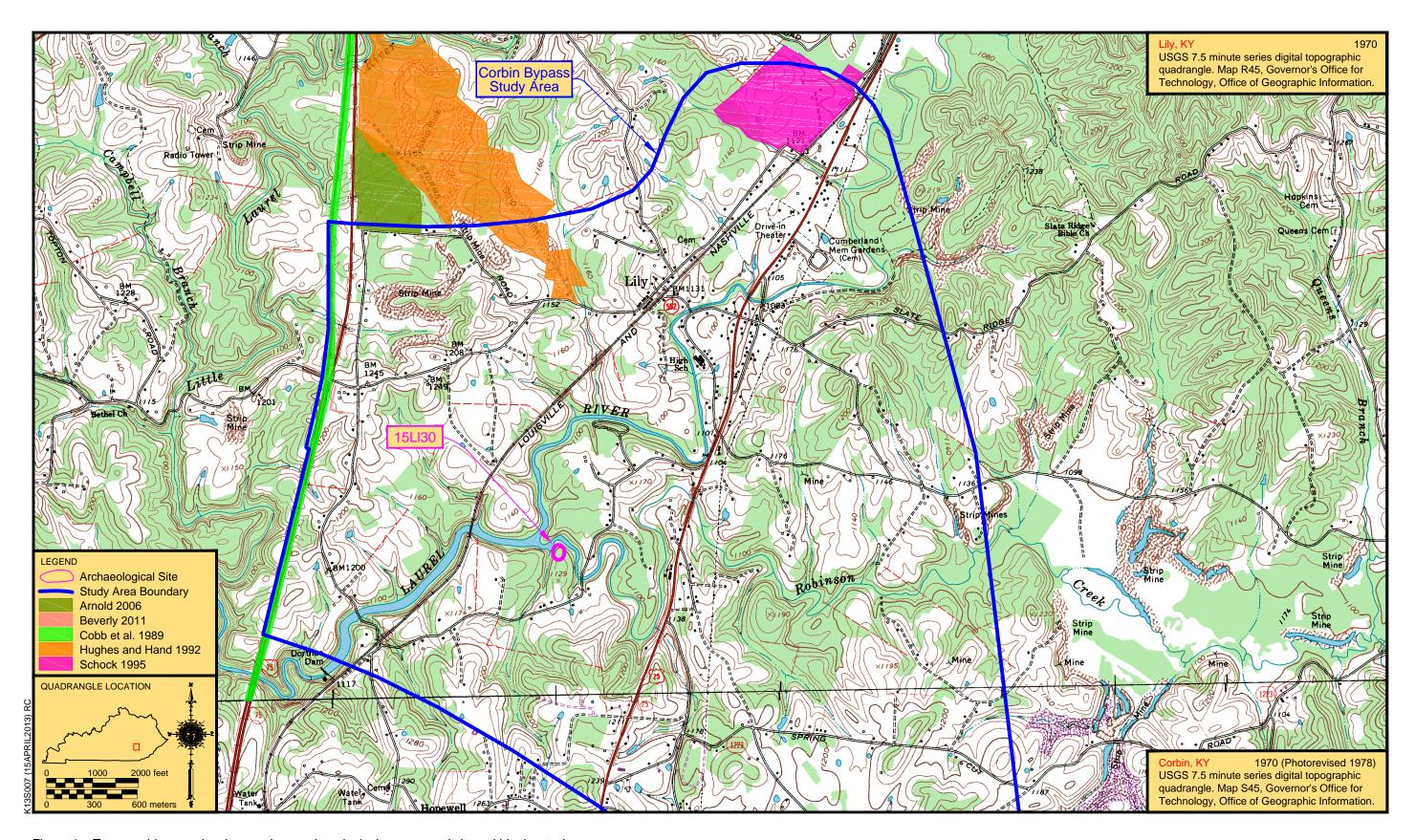


Figure 1a. Topographic map showing previous archaeological surveys and sites within the study area.

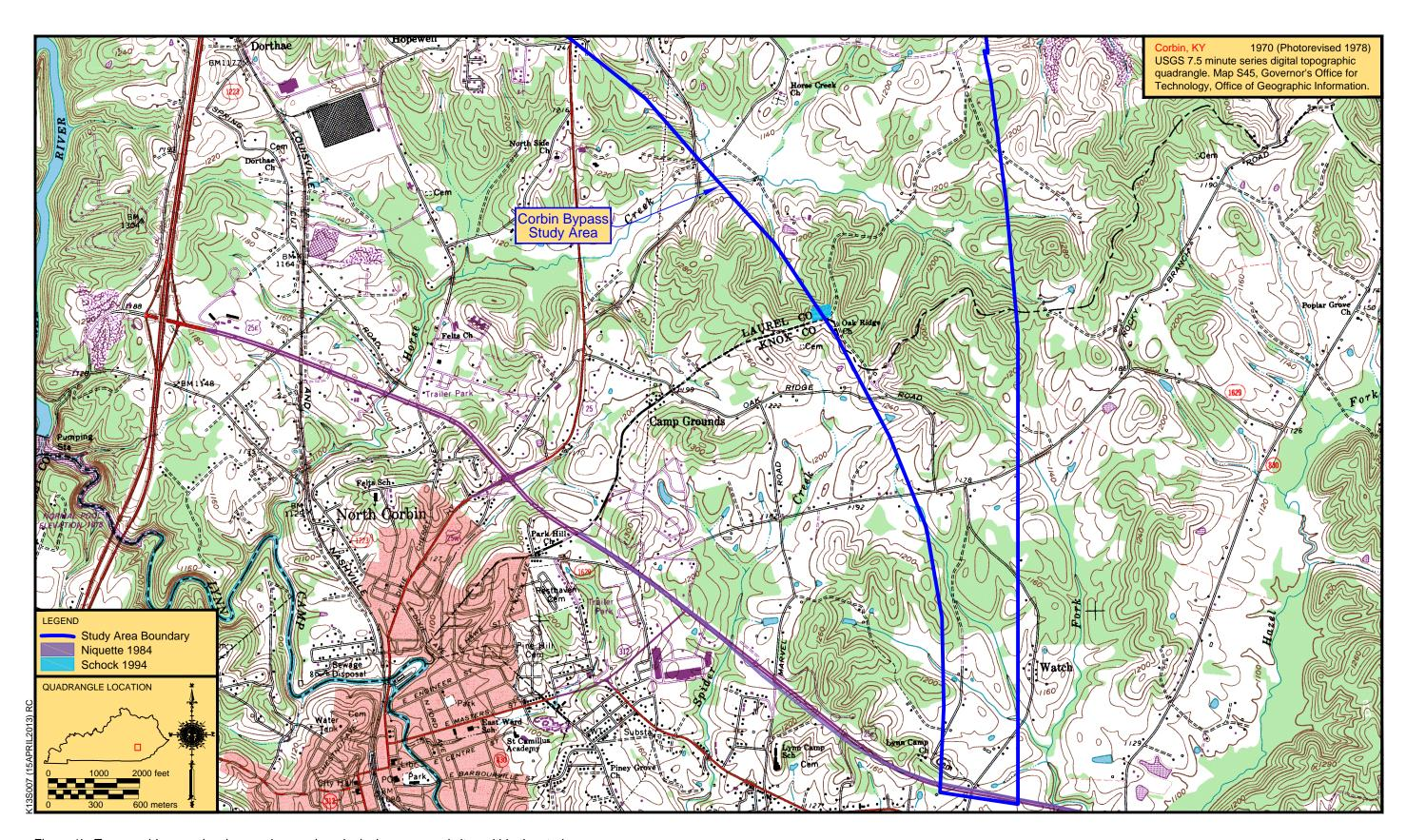


Figure 1b. Topographic map showing previous archaeological surveys and sites within the study area.

On June 3, 2011, Wilbur Smith Associates personnel conducted an archaeological survey of a proposed cell tower location in Laurel County, Kentucky (Beverly 2011). The survey was conducted at the request of Dynamic Environmental Associates, Inc., and consisted of a .02 ha (.06-acre) lease area and a .16 ha (.39-acre) access road/utility easement. Field methods consisted of a pedestrian survey supplemented with screened shovel testing. No archaeological sites were documented, and project clearance was recommended.

The one site in the study area (Site 15Ll30) did not have an associated report or site form on file in the OSA records. Documented communication between R. Berle Clay and Sue Daniel in 1978 indicates that the site is a mound complex with stone grave burials reported to OSA by Sue Daniel.

#### **Cultural Historic Results**

KHC GIS data requested by CRA on April 3, 2013, was returned on April 4, 2013, and researched by Kathy Martinolich on April 11, 2013. The work at KHC consisted of a review of professional survey reports and records of cultural historic sites located within and adjacent to the project study area. The records review identified no previously recorded cultural historic sites and no previously completed cultural historic surveys within or adjacent to the study area.

CRA is currently completing a cultural historic baseline survey for the proposed U.S. 25 reconstruction from KY 1006 to the U.S. 25/U.S. 25E/U.S. 25W intersection in Laurel County (Item Number 11-8515.00). The area of potential effect (APE) for that project overlaps with the study area for the proposed Corbin Bypass project. CRA recorded a total of 93 cultural historic sites within this overlapping area (Figure 2). The majority of these are Ranch houses, bungalows, and other modest twentieth-century dwellings (Table 1). CRA recommends that only one of these sites, LL 449, is eligible for listing in the NRHP. Crossing the Laurel River along Old U.S. 25, approximately 1.30 km (.08 mi) north of Slate Ridge Road in the community of Lily, LL 449 is eligible for listing in the NRHP under Criterion C in the area of Engineering as an excellent and rare example of a pinned Pratt deck truss bridge in Kentucky. Although the final baseline report has not yet been reviewed by KHC, KHC has reviewed CRA's overview study completed for this project and concurred with CRA's initial NRHP assessments of the properties.

#### Map Review

In addition to the file search, a review of available maps in the private collection at CRA was initiated to help identify any historic structures that may have been located within the study area. The following maps were reviewed:

1937a Highway and Transportation Map of Knox County, Kentucky (Kentucky Department of Highways [KDOH]);

1937b Highway and Transportation Map of Laurel County, Kentucky (KDOH);

1951a General Highway Map of Knox County, Kentucky (Kentucky State Highway Department [KSHD]);

1951b General Highway Map of Laurel County, Kentucky (KSHD);

1952a Corbin, Kentucky, 7.5-minute series topographic quadrangle (United States Geological Survey [USGS]);

1952b Lily, Kentucky, 7.5-minute series topographic quadrangle (United States Geological Survey [USGS]);

1959 General Highway Map of Laurel County, Kentucky (KDOH).

The reviewed historic maps indicate that a large number of structures older than 50 years are located within the study area. The earliest maps of the area, dating to 1937 (KDOH 1937a and 1937b), depict particularly dense concentrations of structures within and around the community of Lily and along U.S. 25 at the north end of the study area (Figures 3 and 4). The later USGS maps for Corbin and Lily (USGS 1952a and 1952b) show that development continued to focus on these areas through the 1950s (Figures 5 and 6).

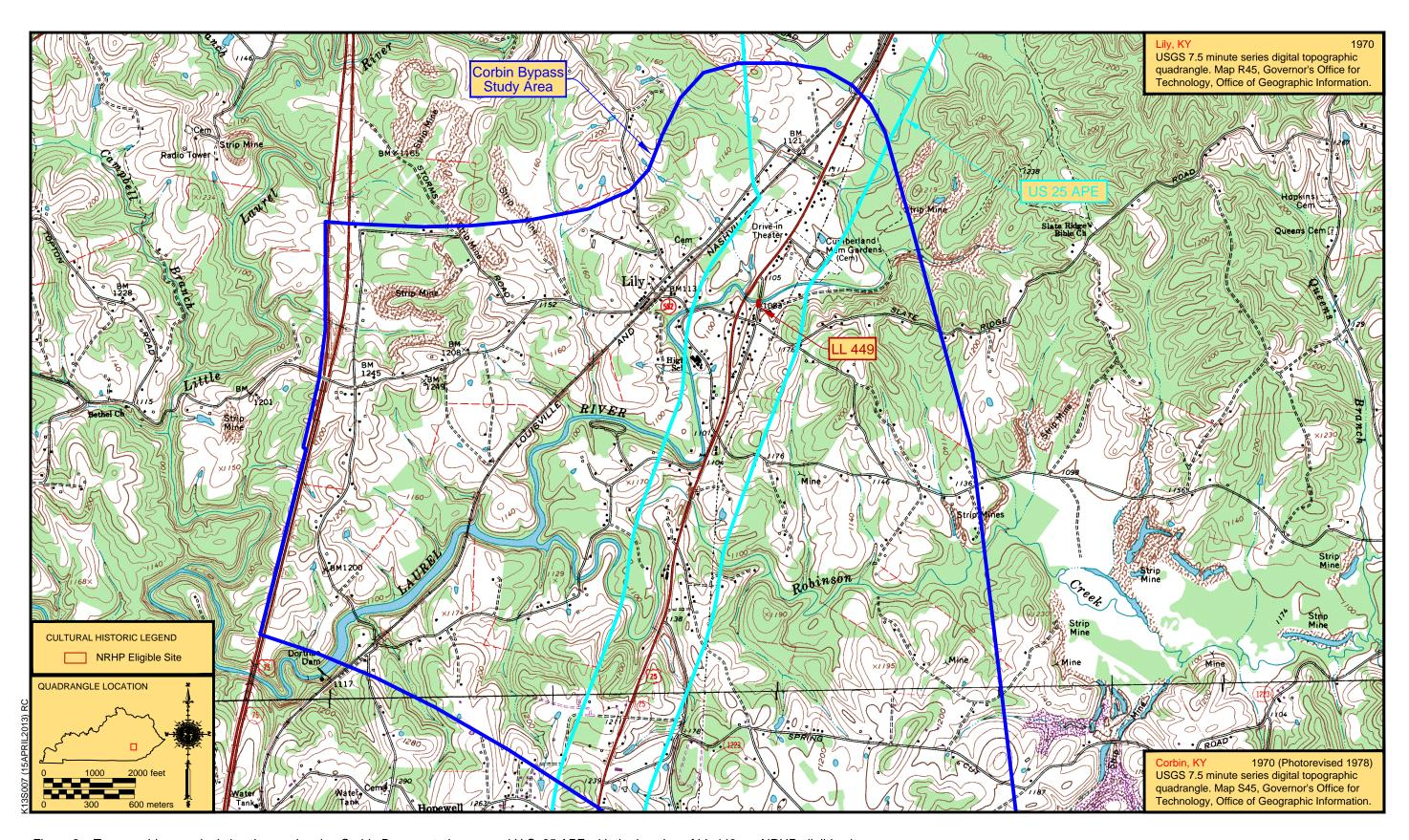


Figure 2a. Topographic map depicting the overlapping Corbin Bypass study area and U.S. 25 APE with the location of LL 449, an NRHP eligible site

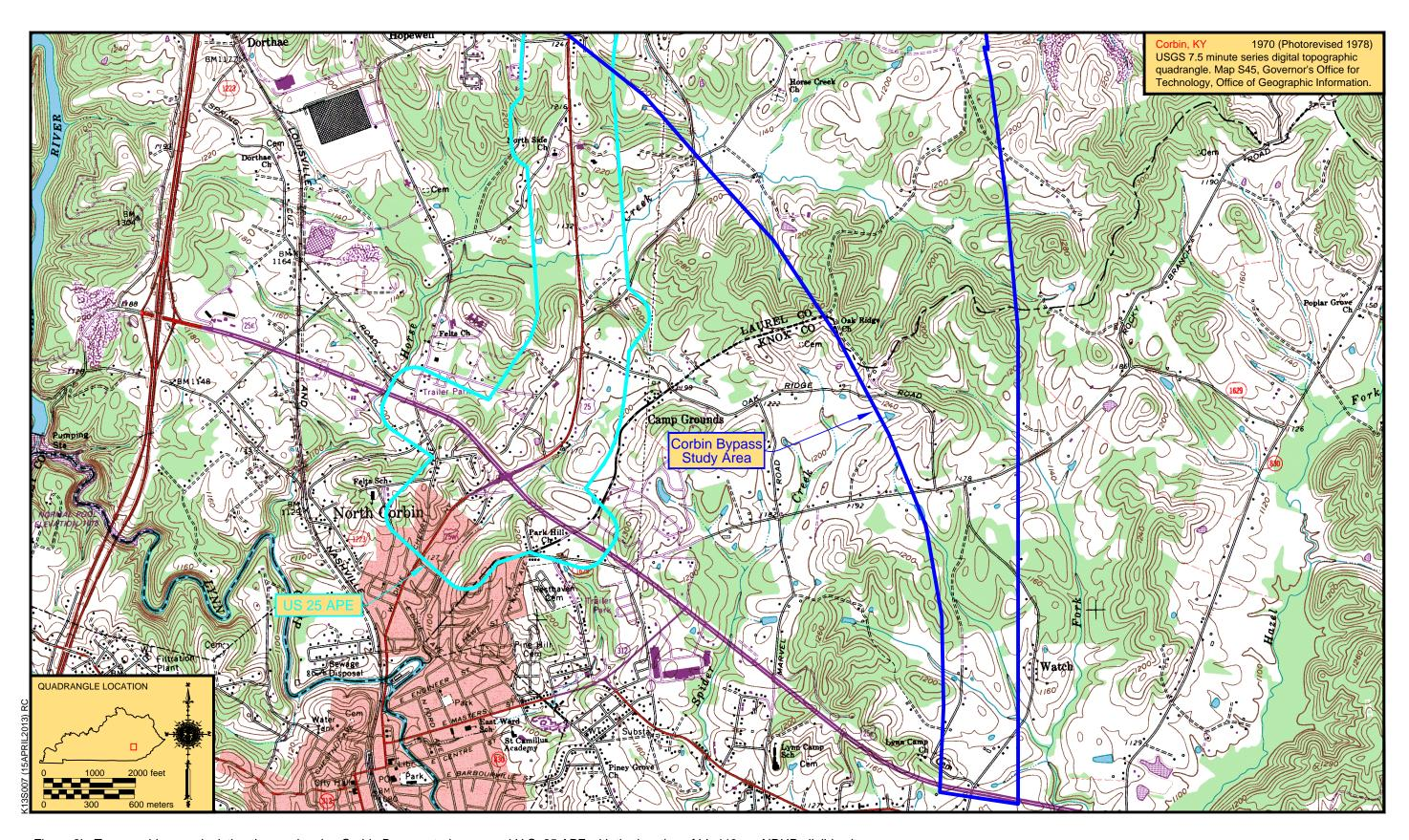


Figure 2b. Topographic map depicting the overlapping Corbin Bypass study area and U.S. 25 APE with the location of LL 449, an NRHP eligible site.

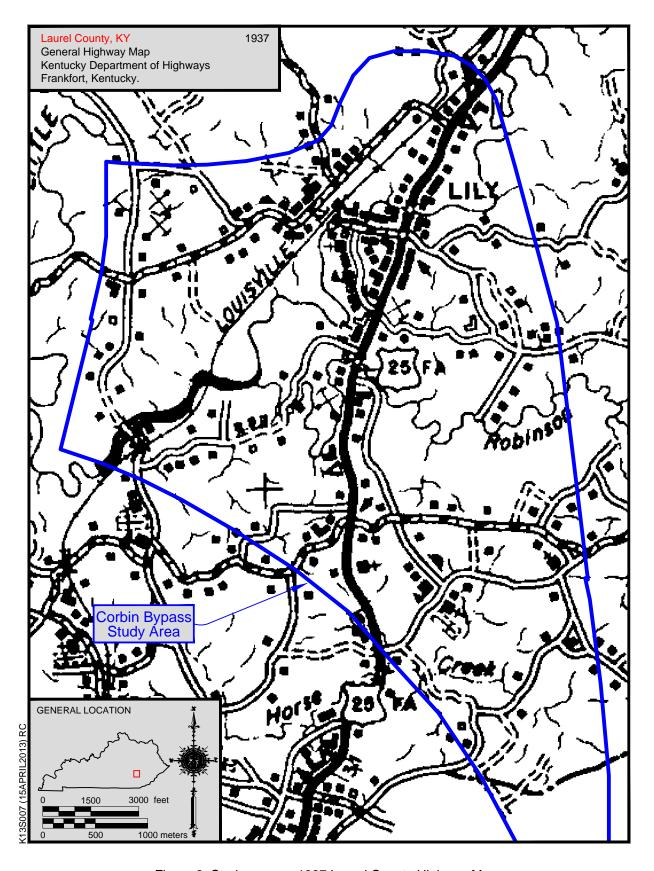


Figure 3. Study area on 1937 Laurel County Highway Map.

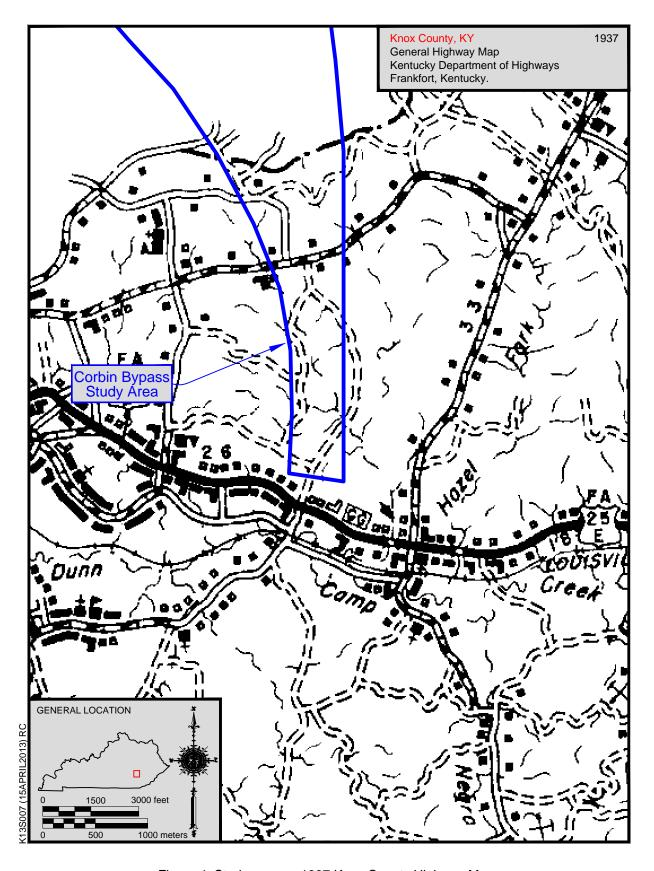


Figure 4. Study area on 1937 Knox County Highway Map.

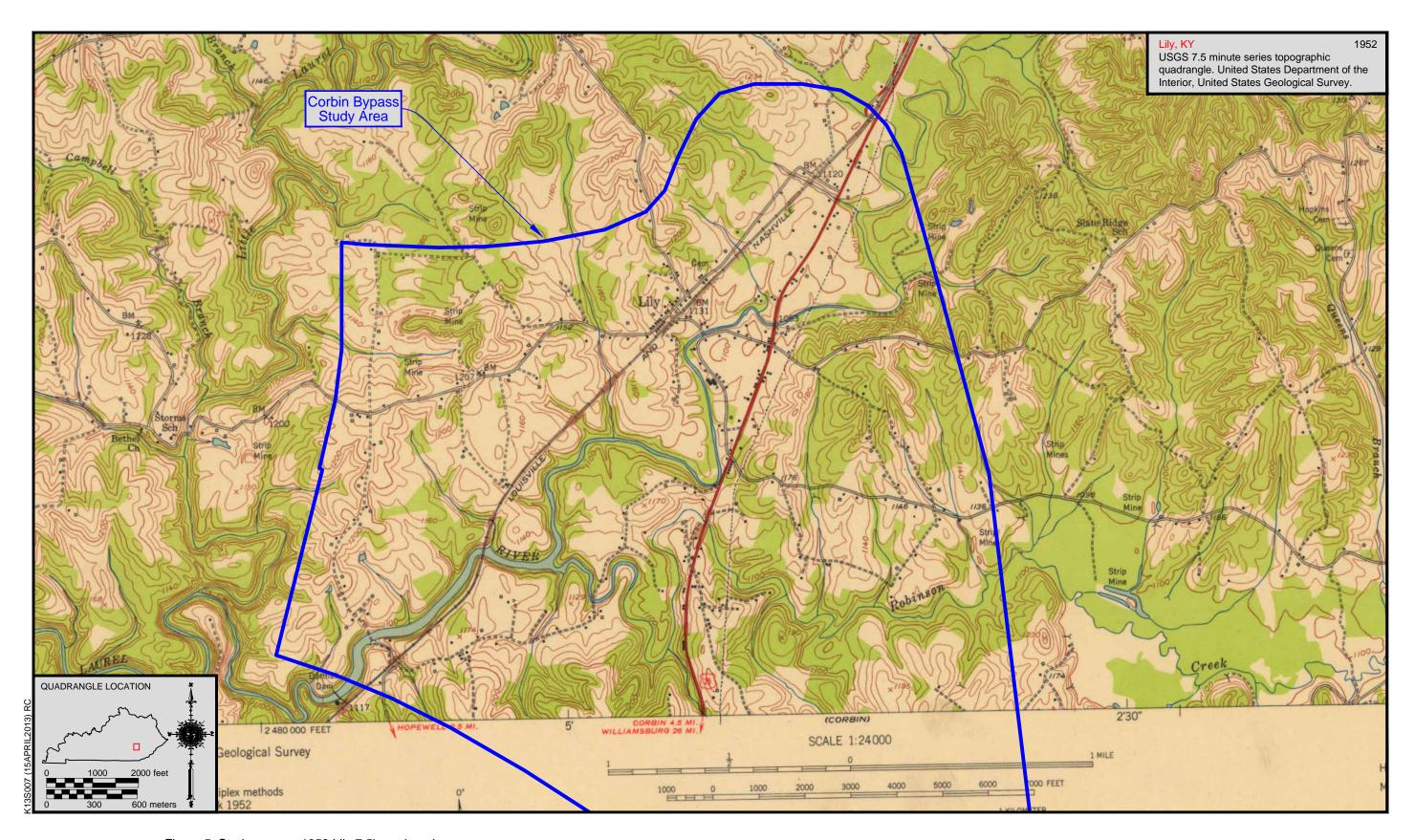


Figure 5. Study area on 1952 Lily 7.5' quadrangle map.

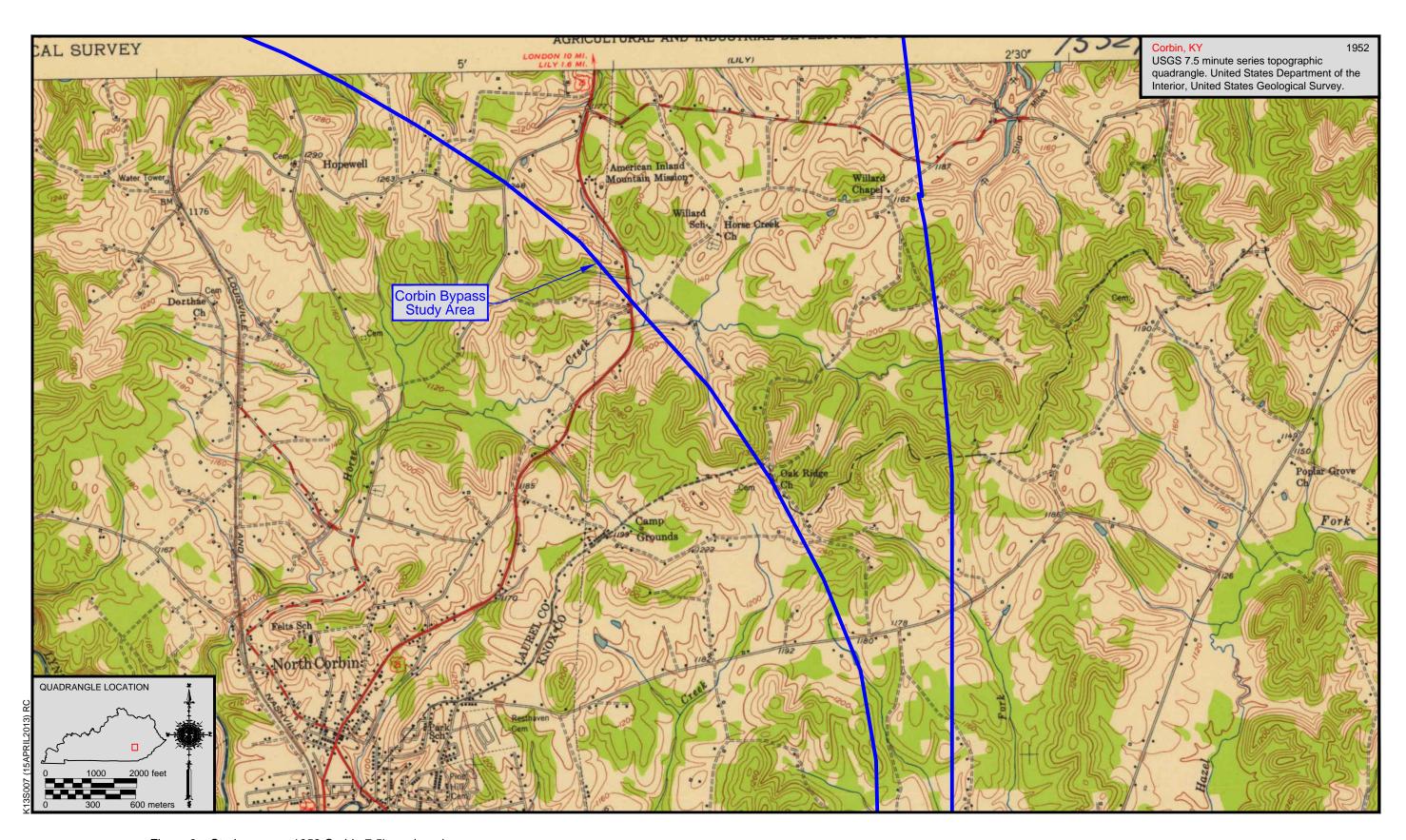


Figure 6a. Study area on 1952 Corbin 7.5' quadrangle map.

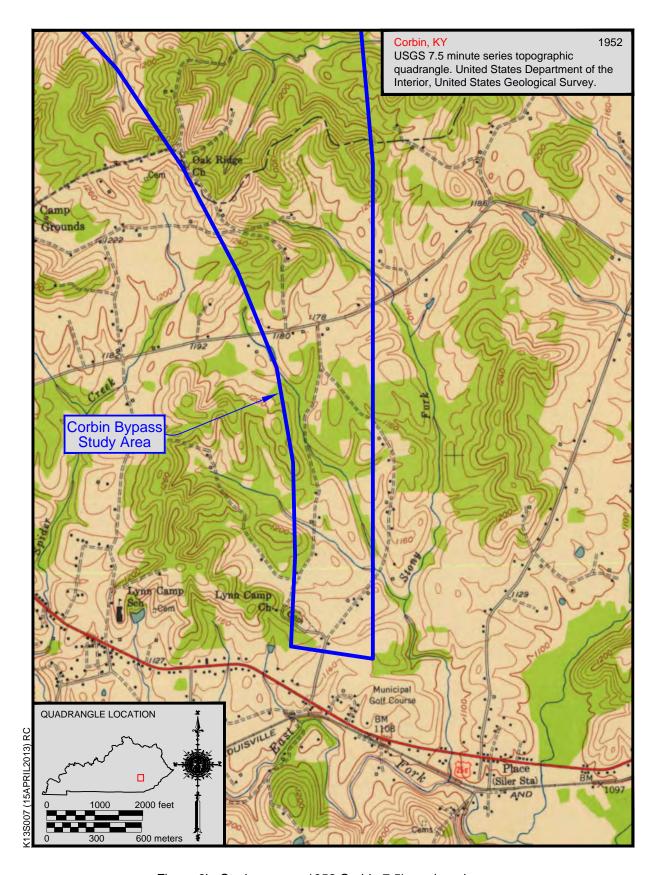


Figure 6b. Study area on 1952 Corbin 7.5' quadrangle map.

Table 1. Cultural Historic Sites Recorded by CRA for the Cultural Historic Baseline Survey for the Proposed Reconstruction of U.S. 25 and Located within the Study Area for the Corbin Bypass Project.

KHC	Description	NRHP Eligibilit
Survey		
Number		T 1' '1 1
LL 428	concrete underpass	Ineligible
LL 429	reinforced concrete slab culvert with stone substructure	Ineligible
LL 438	vacant concrete block filling station and garage	Ineligible
LL 438	vacant concrete block filling station and garage	Ineligible
LL 439	single-story, three-bay, double-pile, flat-roof, concrete block commercial building converted to a dwelling	Ineligible
LL 440	R.C. Miller Oil Company	Ineligible
LL 441	T-plan cottage	Ineligible
LL 442	two-story, four-bay, front-gable, concrete block commercial building	Ineligible
LL 443	Cumberland Memorial Gardens	Ineligible
LL 444	vacant concrete block filling station	Ineligible
LL 445	remnants of concrete block drive-in theater screen	Ineligible
LL 446	Farmstead with Tudor Revival dwelling	Ineligible
LL 447	single-story, three-bay, double-pile, side-gable, frame dwelling	Ineligible
LL 448	single-story, three-bay, double-pile, side-gable, frame dwelling with addition	Ineligible
LL 449	Pinned Pratt deck truss bridge	Eligible
LL 450	reinforced concrete T-beam bridge	Ineligible
LL 451	frame house in ruins	Ineligible
LL 452	one-and-one-half-story, three-bay, double-pile, side-gable, frame dwelling	Ineligible
LL 453	single-story, three-bay, front-gable, frame commercial building	Ineligible
LL 454	single-story, three-bay, double-pile, cross-gable, frame dwelling	Ineligible
LL 455	T-plan cottage with side extension	Ineligible
LL 456	single-story, three-bay, single-pile, side-gable, frame dwelling	Ineligible
LL 457	one-and-one-half-story, three-bay, single-pile, side-gable, frame dwelling	Ineligible
LL 458	Cornerstone Christian School (formerly Lily High School), modified WPA-era school	Ineligible
LL 459	barn, converted to dwelling, currently vacant	Ineligible
LL 460	five-bay, frame split-level dwelling	Ineligible
LL 461	single-story, three-bay, double-pile, side-gable, frame residence with a steel Warren pony truss bridge	Ineligible
LL 462	two-story, three-bay, double-pile, side-gable, frame dwelling	Ingligible
		Ineligible
LL 463	concrete arch culvert	Ineligible
LL 464 LL 465	concrete barrel culvert single-story, three-bay, front-gable, concrete block commercial building	Ineligible Ineligible
		_
LL 466	mobile home	Ineligible
LL 467	single-story, four-bay, concrete block commercial building with additions (former filling station)	Ineligible
LL 468	single-story, two-bay, double-pile, side-gable, rusticated concrete-block dwelling	Ineligible
LL 469	reinforced concrete deck girder bridge	Ineligible
LL 470	single-story, two-bay, double-pile, side-gable, frame dwelling and assoicated non-historic	Ineligible
	structures	T 11 11 1
LL 471	mobile home	Ineligible
LL 472	former Sinclair truck stop/filling station	Ineligible
LL 473	Turners Apartments; former restaurant and motel	Ineligible
LL 474	single-story, single-bay, double-pile, front-gable, frame dwelling	Ineligible
LL 475	concrete block garage	Ineligible
LL 476	Tudor Revival dwelling	Ineligible
LL 477	single-story, four-bay, double-pile, hip-roof, frame dwelling	Ineligible
LL 478	Tudor Revival dwelling	Ineligible
LL 505	American Bungalow	Ineligible
LL 506	Southern Bungalow	Ineligible
LL 507	Southern Bungalow	Ineligible
LL 508	Southern Bungalow	Ineligible
LL 509	Southern Bungalow	Ineligible
LL 510	American Bungalow	Ineligible
LL 511	Southern Bungalow	Ineligible
LL 512	American Bungalow	Ineligible
LL 513	Southern Bungalow with addition	Ineligible
LL 514	Southern Bungalow	Ineligible
LL 515	Southern Bungalow	Ineligible
LL 516	Southern Bungalow	Ineligible
LL 517	Southern Bungalow	Ineligible
LL 518	Southern Bungalow	Ineligible
LL 519	Southern Bungalow	Ineligible
LL 520	Southern Bungalow with addition	Ineligible

KHC	Description	NRHP Eligibility
Survey		
Number		
LL 521	Southern Bungalow	Ineligible
LL 522	Southern Bungalow	Ineligible
LL 523	Southern Bungalow	Ineligible
LL 524	Southern Bungalow with addition	Ineligible
LL 525	Southern Bungalow with addition	Ineligible
LL 526	Southern Bungalow	Ineligible
LL 527	Southern Bungalow	Ineligible
LL 582	Ranch and outbuildings	Ineligible
LL 583	Ranch	Ineligible
LL 584	Ranch	Ineligible
LL 585	Ranch	Ineligible
LL 586	Ranch	Ineligible
LL 587	vacant Ranch	Ineligible
LL 588	Ranch	Ineligible
LL 589	Ranch	Ineligible
LL 590	Ranch	Ineligible
LL 591	Ranch	Ineligible
LL 592	Ranch	Ineligible
LL 593	Ranch	Ineligible
LL 594	Ranch	Ineligible
LL 595	Ranch with addition	Ineligible
LL 596	Ranch	Ineligible
LL 597	Ranch	Ineligible
LL 598	Ranch	Ineligible
LL 599	Ranch	Ineligible
LL 600	Ranch	Ineligible
LL 601	Ranch	Ineligible
LL 602	Ranch	Ineligible
LL 603	Ranch	Ineligible
LL 604	Ranch	Ineligible
LL 631	transverse frame barn	Ineligible
LL 632	transverse frame barn in ruins	Ineligible
LL 633	front-gable, round-log barn	Ineligible

Additional features of note on these maps include two cemeteries (one located northeast of Lily [Cumberland Memorial Gardens] and one adjacent to Lynn Camp Church), one school (now Cornerstone Christian School), and one church (Oak Ridge Church) (Figures 5 and 6).

#### **Summary and Recommendations**

The OSA records review indicated that only one prehistoric archaeological site (Site 15Ll30) has been documented within the study area. However, only a small portion of the study area has been previously surveyed. CRA therefore recommends that an archaeological survey be conducted for all portions of the study area that are due to be impacted by the project and that have not been previously surveyed (see Figure 1). In addition, if Site 15Ll30 cannot be avoided by the proposed project, an archaeological evaluation will be required to assess its eligibility for inclusion in the NRHP.

The KHC records review identified no previously recorded cultural historic sites within the study area. However, CRA is currently completing a cultural historic baseline survey for the proposed reconstruction of U.S. 25 in Laurel County. A portion of the APE for the U.S. 25 project overlaps the proposed study area. CRA identified 93 cultural historic sites within this overlapping area, only 1 of which, LL 449, is recommended eligible for listing in the NRHP. Since large portions of the study area have not been previously surveyed for cultural historic resources, and historic maps data indicate that a large number of properties over 50 years in age are located within the study area (see Figures 3–6), CRA recommends that a cultural historic baseline survey of the portions of the study area not included in the U.S. 25 project's APE be conducted to identify any historic properties that may be affected by the proposed project.

#### References Cited

#### Arnold, George

2006 An Archaeological Survey of the Proposed Laurel Ridge Landfill Expansion and Borrow Area, Laurel County, Kentucky. Contract Publication Series 06-031. Cultural Resource Analysts, Inc., Lexington, Kentucky.

#### Beverly, J. Howard, Jr.

2011 Phase I Archaeological Survey of the Proposed Lily Cellular Communications Tower Location, Laurel County, Kentucky. Wilbur Smith Associates, Lexington, Kentucky. Manuscript on file, Office of State Archaeology, University of Kentucky, Lexington.

#### Cobb, Charles R., Guy G. Weaver, and Charles H. McNutt

1989 Archaeological Survey for the Proposed Lexington-Knoxville FTA Lightguide Cable, Pulaski, Laurel, and Whitley Counties, Kentucky. Garrow & Associates, Inc., Atlanta, Georgia. Manuscript on file, Office of State Archaeology, University of Kentucky, Lexington.

#### Hughes, Myra A., and Robert B. Hand

1992 An Archaeological Survey of a Proposed Landfill in Laurel County, Kentucky. Contract Publication Series 92-18. Cultural Resource Analysts, Inc., Lexington, Kentucky.

#### Kentucky Department of Highways

- 1937a Highway and Transportation Map of Knox County, Kentucky. Prepared in cooperation with the United States Department of Agriculture, Bureau of Public Roads.
- 1937b Highway and Transportation Map of Laurel County, Kentucky. Prepared in cooperation with the United States Department of Agriculture, Bureau of Public Roads.
- 1959 General Highway Map of Laurel County, Kentucky. Prepared in cooperation with the United States Department of Commerce, Bureau of Public Roads.

#### Kentucky State Highway Department

- 1951a General Highway Map of Knox County, Kentucky. Prepared in cooperation with the United States Department of Commerce, Bureau of Public Roads.
- 1951b General Highway Map of Laurel County, Kentucky. Prepared in cooperation with the United States Department of Commerce, Bureau of Public Roads.

#### Niquette, Charles M.

1984 A Twenty Seven Mile-Long Waterline Survey, Corbin to Barbourville, Laurel and Knox Counties, Kentucky. Contract Publication Series 84-10. Cultural Resource Analysts, Inc., Lexington, Kentucky.

#### Schock, Jack M.

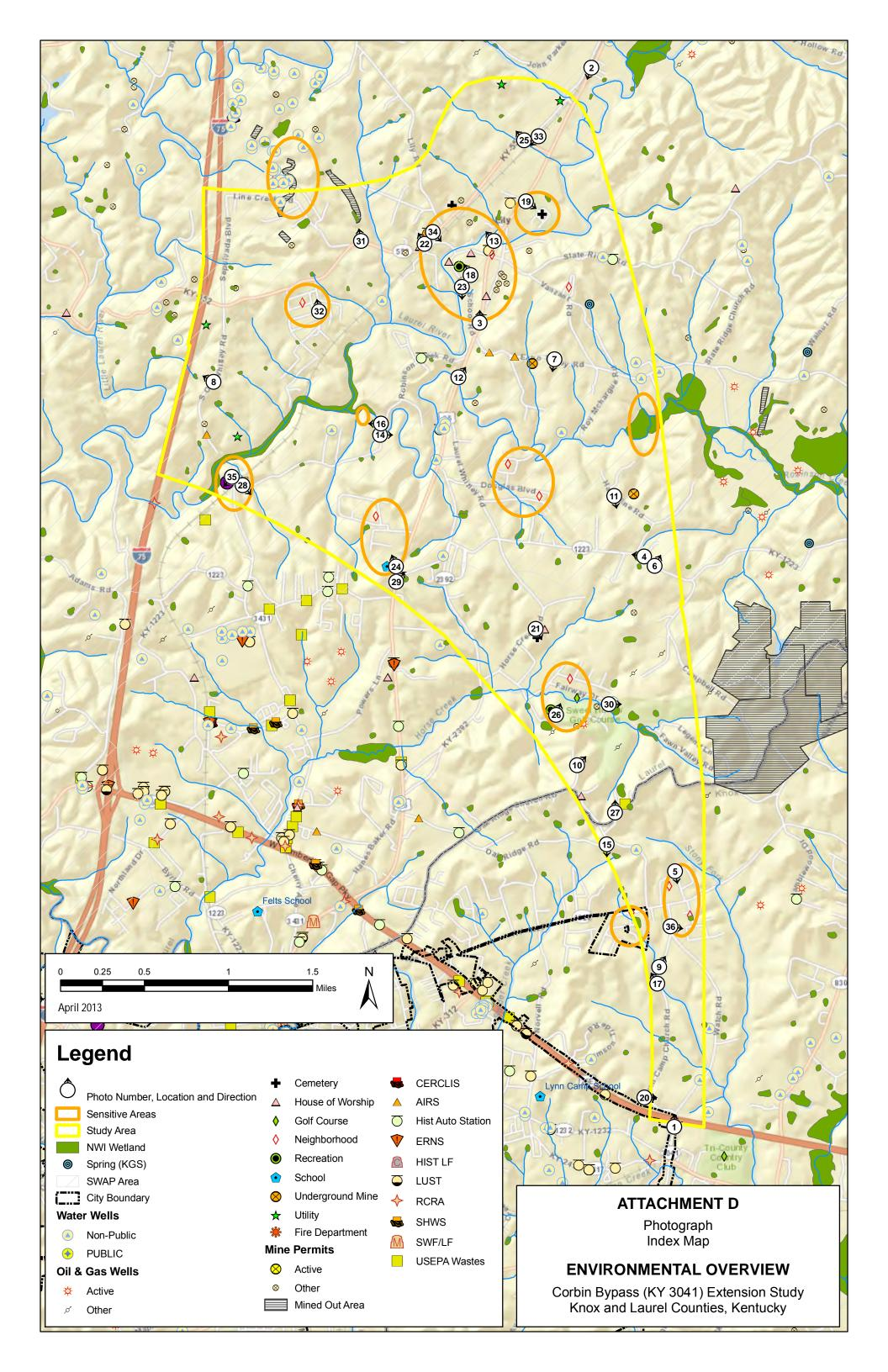
- 1994 A Cultural Reconnaissance for a Water Tower Northeast of Corbin in Laurel County, Kentucky. Arrow Enterprises, Bowling Green, Kentucky. Manuscript on file, Office of State Archaeology, University of Kentucky, Lexington.
- 1995 A Cultural Reconnaissance of Approximately 96 Acres for a Proposed Industrial Park Near Lily in Laurel County, Kentucky. Arrow Enterprises, Bowling Green, Kentucky. Manuscript on file, Office of State Archaeology, University of Kentucky, Lexington.

#### United States Geological Survey

- 1952a Corbin, Kentucky, 7.5-minute series topographic quadrangle. United States Geological Survey, Washington, D. C.
- 1952b Lily, Kentucky, 7.5-minute series topographic quadrangle. United States Geological Survey, Washington, D. C.

- 1970a Corbin, Kentucky, 7.5-minute series topographic quadrangle. United States Geological Survey, Washington, D. C.
- 1970b Lily, Kentucky, 7.5-minute series topographic quadrangle. United States Geological Survey, Washington, D. C.

# ATTACHMENT D Photograph Index Map and Study Area Representative Photographs





**Photo 1**: KY 3041 at US 25E; south terminus of study area; facing north.



Photo 2: US 25 at north end of study area; facing southwest.



Photo 3: Commercial land use in study area; US 25 near Lily; facing north.



**Photo 4**: Example view of low density residential land use in rural portions of the study area; looking along Spring Cut Road (KY 1223); facing west.



**Photo 5**: Example view of low density residential land use in recent suburban development; Wildwood Trace development; facing south.



Photo 6: Example view of agricultural land use, pasture, in study area; facing



**Photo 7**: Example view of agricultural land use, fallow fields, in study area; facing south



**Photo 8**: Example view of agricultural land use, hay, in the study area; facing northwest.



**Photo 9:** Example view of forested land use in study area; facing along Lynn Camp Church Road, northeast.



**Photo 10**: General view of rolling topography of much of the study area; facing northeast.



**Photo 11:** Example view of the open ridges and wooded stream valleys prominent throughout the study area; facing south.



**Photo 12:** Descriptive view of geology of the study area; stratified sandstone, shale and siltstones along US 25; facing northeast.



**Photo 13**: Laurel River at US 25; largest surface stream in study area, KDOW 305(b) and 303(d) listed water; facing downstream, northwest.



**Photo 14:** Robinson Creek and associated floodplain within study area; facing upstream, east.



**Photo 15:** Typical NWI mapped wetland in study area, residential recreational pond; facing south.



**Photo 16**: Example view of potential habitat for federal and state listed threatened and endangered species in study area; Robinson Creek, riparian woods, and rock overhang; facing west.



Photo 17: Example view of woodland habitat in study area; beech-oak mix at lower elevations; facing northwest.



**Photo 18**: Potential Section 4(f) facility in study area; athletic fields associated with Lily Baptist Church on Lily School Road; facing northwest.



**Photo 19:** Large cemetery located in study area; Cumberland Memorial Gardens on US 25; facing southeast.



**Photo 20:** Smaller cemetery located in study area; Lynn Camp Cemetery on Lynn Camp Church Road; facing east.



**Photo 21**: Example of smaller church in study area; Horse Creek Church, Horse Creek Road; facing southeast.



**Photo 22**: Example of social resource in study area; Lily Fire Department on KY 552 at Underpass Road; facing northwest.



**Photo 23:** Social resource in study area; Cornerstone Christian School, 420 Lily School Road; facing south.



**Photo 24:** Social resource in study area; Hunter Hills Elementary School, 8325 US 25; facing northwest.



Photo 25: Industrial facility in study area; Aisin Automotive Castings at KY Photo 26: Sweet Hollow Golf Course located in study area; facing northeast. 552 and Greta Ln; facing northwest.





Photo 27: Approximate location of RCRA listed facility, Stallion Oil Company, Jenny Lane; one AST marked "Used Oil" at location storing used trailer homes, facing north.



Photo 28: SHWS and Historic Landfill location, DG Trucking, 1282 Robinson Creek Road; gravel lot with industrial equipment; facing southeast.



US 25; facing northeast.



Photo 29: One of several UST records in study area; Mac's Filling Station on Photo 30: Active gas well located on Sweet Hollow Golf Course; facing east.



Photo 31: Laurel Ridge Landfill, active landfill accessed from KY 552 within study area; facing northwest.



Photo 32: Example view of noise sensitive receptor in study area; suburban neighborhood off KY 552; facing north.



Photo 33: CSX active rail line passing through study area; at-grade crossing at Photo 34: Rail line underpass; Underpass Road at Lily; facing southeast. KY 552; facing southwest.





Photo 35: Laurel Water District #2 water treatment plant at Water Plant Road; facing southwest.



Photo 36: Example view of utility infrastructure present in study area; electrical substation at Watch Road and Lynn Camp Church Road; facing east.