

Purpose and Need

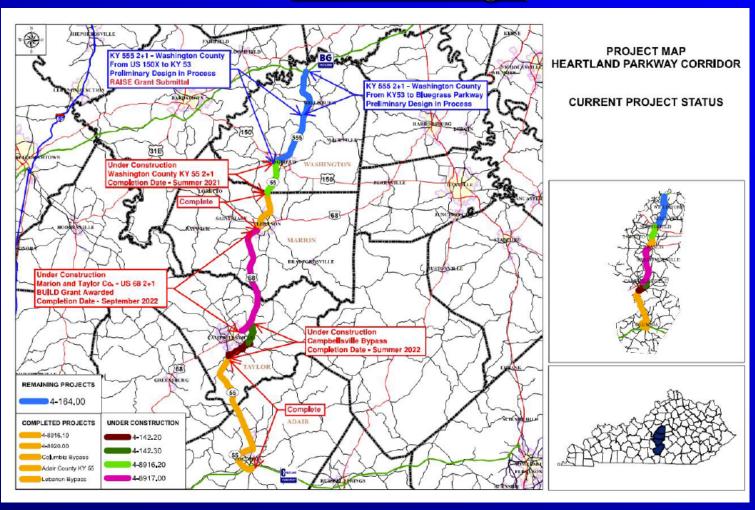
The Purpose of the project is to improve mobility and make travel time more efficient and reliable along the Heartland Parkway Corridor, while improving safety. The Project is needed because the Heartland Parkway is a heavily traveled connector between the Bluegrass Parkway and Cumberland Parkway in Central Kentucky. Most of the corridor has been constructed along highways KY-55 and US-68, including two new bypass routes. The remaining portion, KY-555 in Washington County will complete this connector.



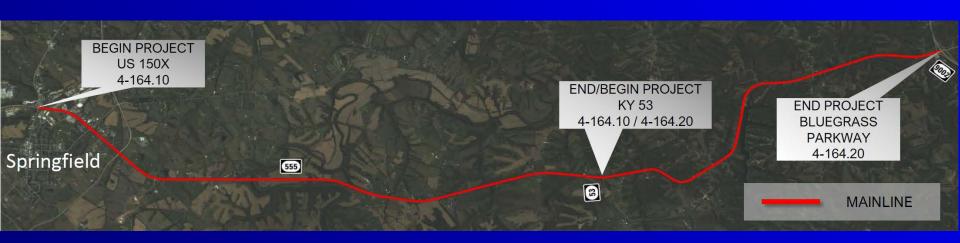
Overall Heartland Parkway Corridor

Note: Map is from 2021 Grant Application and Construction is Complete on All Project Sections Except Blue (<u>Projects</u>

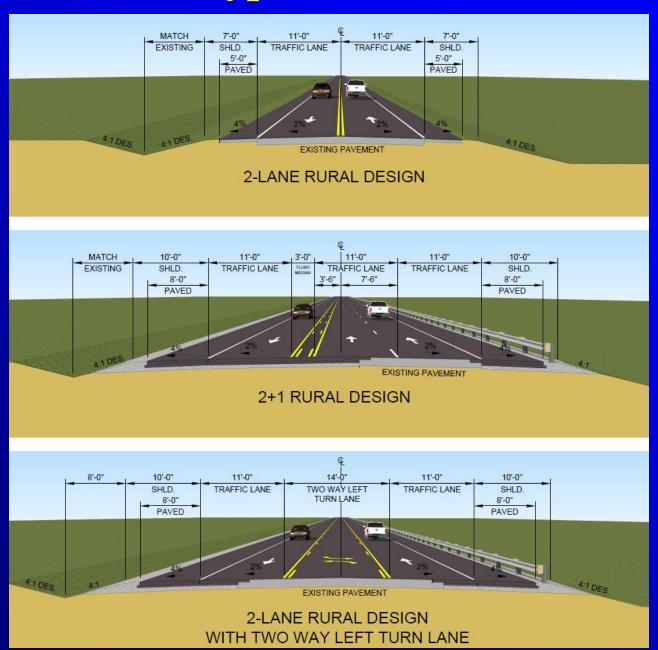
<u>Presented Tonight</u>)



Item No. 4-164.00 Washington County, KY 555 Springfield to Bluegrass Parkway 2+1 Widening



Typical Section



Item 4-164.10 Washington County, KY 555 US 150X to KY 53 2+1 Widening

- Equal Widening on both sides of KY 555 or Widening to the East (Right Side) in order to minimize costs and impacts.
- Roundabout Intersections at US 150X, KY 528 and US 150 Bypass
- Incorporate Existing Passing Zones into Final Alternative
- Widen Bridge over Long Lick Creek

Washington, 4-164.10 | US 150X to KY 53

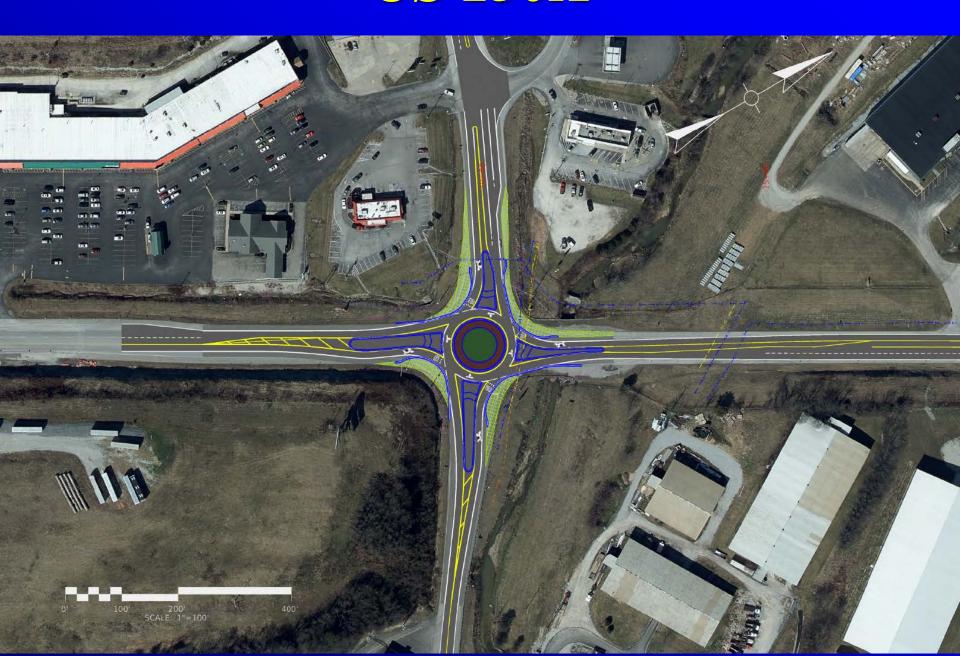
2022 Highway Plan

Right of Way - \$500,000 (2023) Utilities - \$1,300,000 (2024)

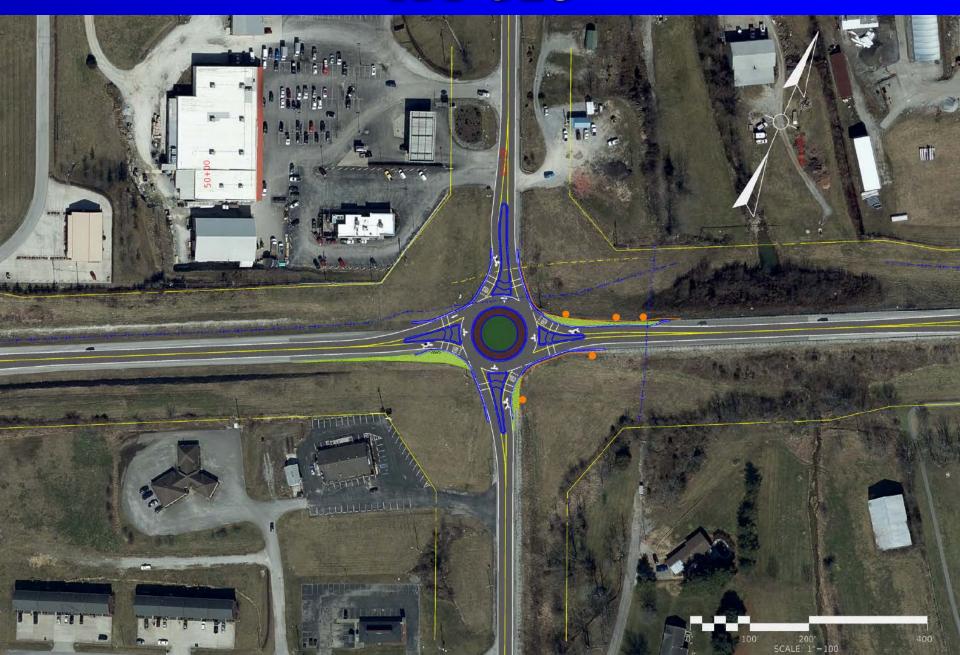
Construction - \$15,800,000 (2024)

Anticipate Construction to begin on this section from US 150X to KY 53 in 2024.

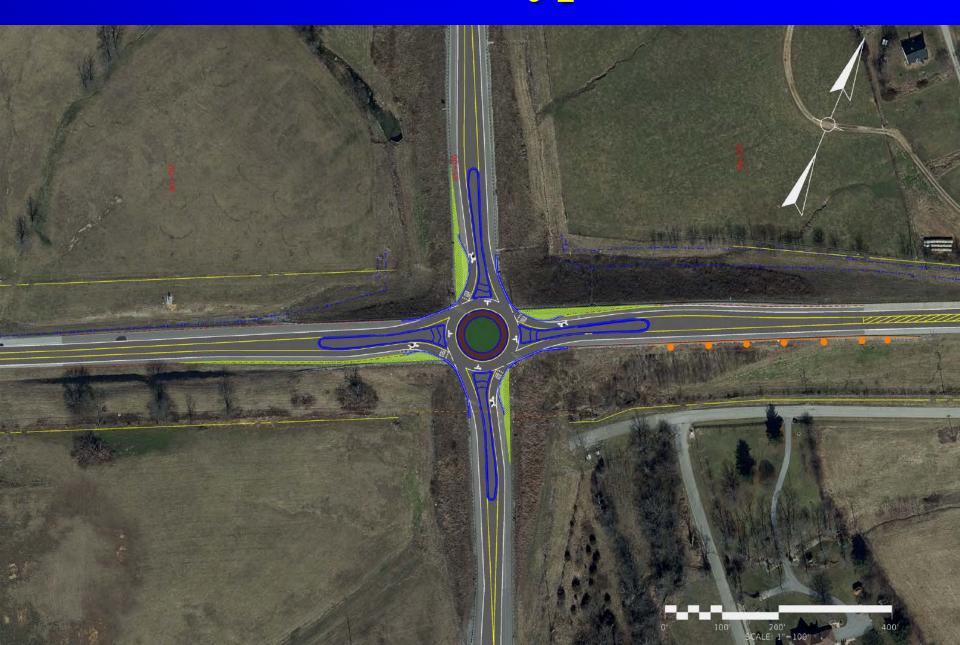
US 150X



KY 528



US 150 Bypass



Corporate Drive



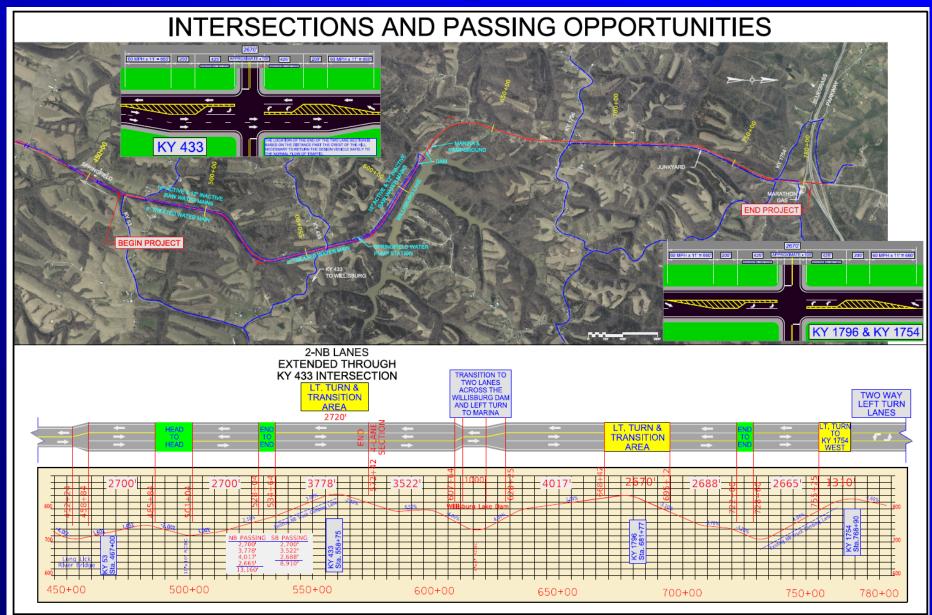
KY 438



Item 4-164.20 Washington County, KY 555 KY 53 to Bluegrass Parkway 2+1 Widening

- Right Side from KY-53 to Dam
- Minor Widening across Dam
- o Left Side after Dam to KY-1754
- Along Center with Two-Way-Left Turn-Lane to Bluegrass Parkway

Item 4-164.20 KY 53 to Bluegrass Parkway



Washington, 4-164.20 | KY 53 to Bluegrass Parkway

2022 Highway Plan

Right of Way - \$2,100,000 (2025)

Utilities - \$4,100,000 (2026)

Construction - \$15,000,000 (2027)

Preferred Alternative

Right of Way - \$500,000*

Utilities – \$2,250,000

Construction \$16,000,000**

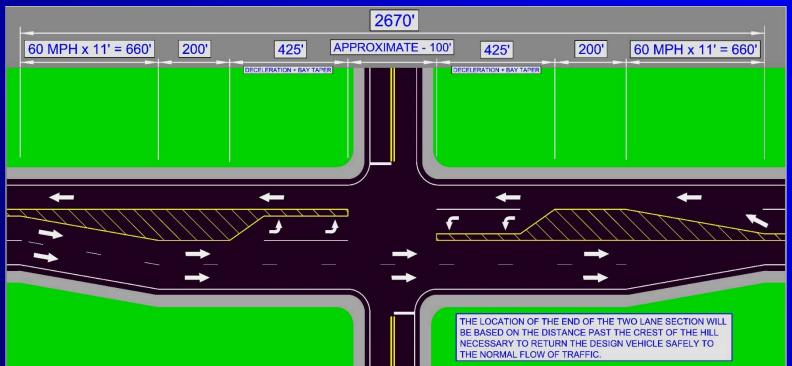
*Estimated 21 Parcels

KY-53



KY-433



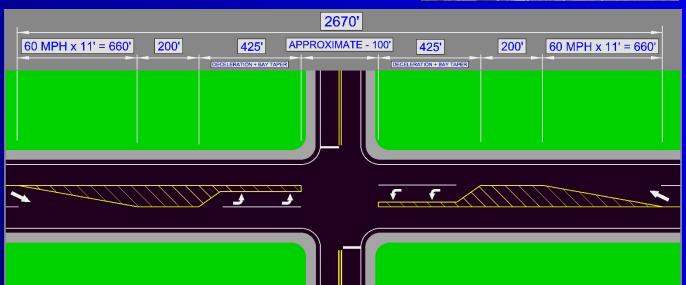


KY-1796

KY-1754









Willisburg Dam KDOW Project Marina Entrance / Left Turn Lane



W. Gordon Ford Rd. Alternatives



W. Gordon Ford Rd. Alternatives



