

CALL NO. 302
CONTRACT ID. 195037
BREATHITT COUNTY
FED/STATE PROJECT NUMBER FD04 013 1233 000-001
DESCRIPTION MORRIS FORK ROAD (CR-1233)
WORK TYPE BRIDGE REPLACEMENT
PRIMARY COMPLETION DATE 6/1/2019

LETTING DATE: January 25,2019

Sealed Bids will be received electronically through the Bid Express bidding service until 10:00 AM EASTERN STANDARD TIME January 25,2019. Bids will be publicly announced at 10:00 AM EASTERN STANDARD TIME.

NO PLANS ASSOCIATED WITH THIS PROJECT.

REQUIRED BID PROPOSAL GUARANTY: Not less than 5% of the total bid.

TABLE OF CONTENTS

PART I SCOPE OF WORK

- PROJECT(S), COMPLETION DATE(S), & LIQUIDATED DAMAGES
- CONTRACT NOTES
- STATE CONTRACT NOTES
- ASPHALT MIXTURE
- INCIDENTAL SURFACING
- COMPACTION OPTION B
- SPECIAL NOTE(S) APPLICABLE TO PROJECT
- LIQUIDATED DAMAGES
- TREE REMOVAL
- BRIDGE DEMOLITION, RENOVATION
- ASBESTOS ABATEMENT REPORT
- RIGHT OF WAY NOTES
- UTILITY IMPACT & RAIL CERTIFICATION NOTES
- DEPT OF ARMY NATIONWIDE PERMIT
- COMMUNICATING ALL PROMISES

PART II SPECIFICATIONS AND STANDARD DRAWINGS

- SPECIFICATIONS REFERENCE
- SUPPLEMENTAL SPECIFICATION

PART III EMPLOYMENT, WAGE AND RECORD REQUIREMENTS

- LABOR AND WAGE REQUIREMENTS
- EXECUTIVE BRANCH CODE OF ETHICS
- KENTUCKY EQUAL EMPLOYMENT OPPORTUNITY ACT OF 1978 LOCALITY / STATE
- PROJECT WAGE RATES / STATE

PART IV INSURANCE

PART V BID ITEMS

PART I SCOPE OF WORK

ADMINISTRATIVE DISTRICT - 10

CONTRACT ID - 195037

FD04 013 1233 000-001

COUNTY - BREATHITT

PCN - DE01312331815 FD04 013 1233 000-001

MORRIS FORK ROAD (MP 0.034) ADDRESS DEFICIENCIES OF MORRIS FORK ROAD BRIDGE(CR-1233) OVER BURTON FORK(013C00050N) (MP 0.040), A DISTANCE OF 0.01 MILES.BRIDGE REPLACEMENT SYP NO. 10-10000 00

GEOGRAPHIC COORDINATES LATITUDE 37:23:18.00 LONGITUDE 83:30:24.00

COMPLETION DATE(S):

COMPLETED BY 06/01/2019 APPLIES TO ENTIRE CONTRACT 45 CALENDAR Days INTERMEDIATE MILESTONE

CONTRACT NOTES

PROPOSAL ADDENDA

All addenda to this proposal must be applied when calculating bid and certified in the bid packet submitted to the Kentucky Department of Highways. Failure to use the correct and most recent addenda may result in the bid being rejected.

BID SUBMITTAL

Bidder must use the Department's electronic bidding software. The Bidder must download the bid file located on the Bid Express website (www.bidx.com) to prepare a bid packet for submission to the Department. The bidder must submit electronically using Bid Express.

JOINT VENTURE BIDDING

Joint venture bidding is permissible. All companies in the joint venture must be prequalified in one of the work types in the Qualifications for Bidders for the project. The bidders must get a vendor ID for the joint venture from the Division of Construction Procurement and register the joint venture as a bidder on the project. Also, the joint venture must obtain a digital ID from Bid Express to submit a bid. A joint bid bond of 5% may be submitted for both companies or each company may submit a separate bond of 5%.

UNDERGROUND FACILITY DAMAGE PROTECTION

The contractor shall make every effort to protect underground facilities from damage as prescribed in the Underground Facility Damage Protection Act of 1994, Kentucky Revised Statute KRS 367.4901 to 367.4917. It is the contractor's responsibility to determine and take steps necessary to be in compliance with federal and state damage prevention directives. When prescribed in said directives, the contractor shall submit Excavation Locate Requests to the Kentucky Contact Center (KY811) via web ticket entry. The submission of this request does not relieve the contractor from the responsibility of contacting non-member facility owners, whom shall be contacted through their individual Protection Notification Center. Non-compliance with these directives can result in the enforcement of penalties.

REGISTRATION WITH THE SECRETARY OF STATE BY A FOREIGN ENTITY

Pursuant to KRS 176.085(1)(b), an agency, department, office, or political subdivision of the Commonwealth of Kentucky shall not award a state contract to a person that is a foreign entity required by KRS 14A.9-010 to obtain a certificate of authority to transact business in the Commonwealth ("certificate") from the Secretary of State under KRS 14A.9-030 unless the person produces the certificate within fourteen (14) days of the bid or proposal opening. If the foreign entity is not required to obtain a certificate as provided in KRS 14A.9-010, the foreign entity should identify the applicable exception. Foreign entity is defined within KRS 14A.1-070.

For all foreign entities required to obtain a certificate of authority to transact business in the Commonwealth, if a copy of the certificate is not received by the contracting agency within the time frame identified above, the foreign entity's solicitation response shall be deemed non-responsive or the awarded contract shall be cancelled.

Businesses can register with the Secretary of State at https://secure.kentucky.gov/sos/ftbr/welcome.aspx .

SPECIAL NOTE FOR PROJECT QUESTIONS DURING ADVERTISEMENT

Questions about projects during the advertisement should be submitted in writing to the Division of Construction Procurement. This may be done by fax (502) 564-7299 or email to kytc.projectquestions@ky.gov. The Department will attempt to answer all submitted questions. The Department reserves the right not to answer if the question is not pertinent or does not aid in clarifying the project intent.

The deadline for posting answers will be 3:00 pm Eastern Daylight Time, the day preceding the Letting. Questions may be submitted until this deadline with the understanding that the later a question is submitted, the less likely an answer will be able to be provided.

The questions and answers will be posted for each Letting under the heading "Questions & Answers" on the Construction Procurement website (www.transportation.ky.gov/contract). The answers provided shall be considered part of this Special Note and, in case of a discrepancy, will govern over all other bidding documents.

HARDWOOD REMOVAL RESTRICTIONS

The US Department of Agriculture has imposed a quarantine in Kentucky and several surrounding states, to prevent the spread of an invasive insect, the emerald ash borer. Hardwood cut in conjunction with the project may not be removed from the state. Chipping or burning on site is the preferred method of disposal.

INSTRUCTIONS FOR EXCESS MATERIAL SITES AND BORROW SITES

Identification of excess material sites and borrow sites shall be the responsibility of the Contractor. The Contractor shall be responsible for compliance with all applicable state and federal laws and may wish to consult with the US Fish and Wildlife Service to seek protection under Section 10 of the Endangered Species Act for these activities.

ACCESS TO RECORDS

The contractor, as defined in KRS 45A.030 (9) agrees that the contracting agency, the Finance and Administration Cabinet, the Auditor of Public Accounts, and the Legislative Research Commission, or their duly authorized representatives, shall have access to any books, documents, papers, records, or other evidence, which are directly pertinent to this contract for the purpose of financial audit or program review. Records and other prequalification information confidentially

disclosed as part of the bid process shall not be deemed as directly pertinent to the contract and shall be exempt from disclosure as provided in KRS 61.878(1)(c). The contractor also recognizes that any books, documents, papers, records, or other evidence, received during a financial audit or program review shall be subject to the Kentucky Open Records Act, KRS 61.870 to 61.884.

In the event of a dispute between the contractor and the contracting agency, Attorney General, or the Auditor of Public Accounts over documents that are eligible for production and review, the Finance and Administration Cabinet shall review the dispute and issue a determination, in accordance with Secretary's Order 11-004.

April 30, 2018

SPECIAL NOTE FOR RECIPROCAL PREFERENCE

RECIPROCAL PREFERENCE TO BE GIVEN BY PUBLIC AGENCIES TO RESIDENT BIDDERS

By reference, KRS 45A.490 to 45A.494 are incorporated herein and in compliance regarding the bidders residency. Bidders who want to claim resident bidder status should complete the Affidavit for Claiming Resident Bidder Status along with their bid in the electronic bidding software. Submittal of the Affidavit should be done along the bid in Bid Express.

April 30, 2018

BREATHITT COUNTY FD04 013 1233 000-001

Contract ID: 195037 Page 9 of 82

ASPHALT MIXTURE

Unless otherwise noted, the Department estimates the rate of application for all asphalt mixtures to be 110 lbs/sy per inch of depth.

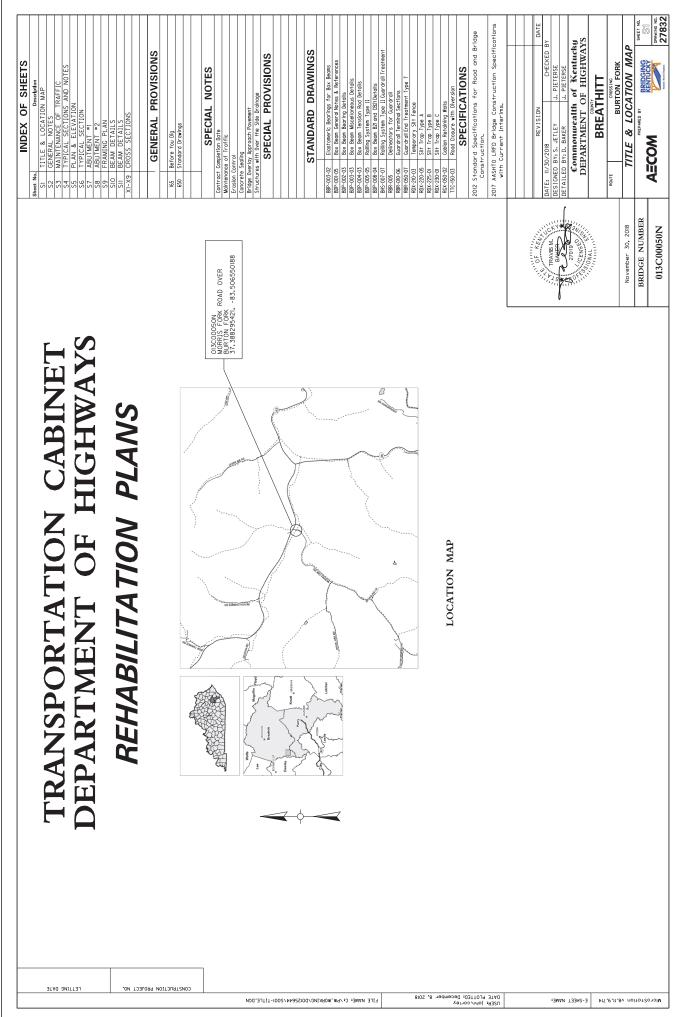
INCIDENTAL SURFACING

The Department has included in the quantities of asphalt mixtures established in the proposal estimated quantities required for resurfacing or surfacing mailbox turnouts, farm field entrances, residential and commercial entrances, curve widening, ramp gores and tapers, and road and street approaches, as applicable. Pave these areas to the limits as shown on Standard Drawing RPM-110-06 or as directed by the Engineer. In the event signal detectors are present in the intersecting streets or roads, pave the crossroads to the right of way limit or back of the signal detector, whichever is the farthest back of the mainline. Surface or resurface these areas as directed by the Engineer. The Department will not measure placing and compacting for separate payment but shall be incidental to the Contract unit price for the asphalt mixtures.

OPTION B

Be advised that the Department will control and accept compaction of asphalt mixtures furnished on this project under OPTION B in accordance with Sections 402 and 403.

Contract ID: 195037 Page 10 of 82



DAMAGE TO THE STRUCTURE. The Contractor shall bear full responsibility and expense for repair of any and all damage to the structure, should such damage result from the Contractor's actions. After completion of all operations, the structure and site shall be left in a condition that is in accordance

CONSTRUCTION LOAD: The Contractor shall abide by the bridge posting limits. Storage of material on the

REMOVE SUPERSTRUCTURE: This item includes removal of the existing asphalt deck and existing beams. The existing abutments shall remain in place and undamaged to be reused in the rehabilitated structure. Payment at the contract unit price is full compensation for removing and disposing of specified existing

JOINT WATERPROOFING AT ABUTMENTS. The joint between the abutment seats and superstructure and between the abutment wings and superstructure shall be waterproofed as detailed on these plans.

Mastic Tape used to seal joints shall meet the requirements of ASTM C-877 Type I. II. or III. The joint is to be covered with I2-inch wide mastic tape. Prior to application, the joint surface shall be clean and free of airt, debris, or deleterious material. Primer, if required by the tape manufacturer, shall be applied for a minimum width of nine inches on each side of the joint.

Mastic Tape shall be either:

EZ-WRAP RUBBER by PRESS-SEAL GASKET CORPORATION, SEAL WRAP by MAR MAC MANUFACTURING CO. INC.. CADILLOC by UP RUBBER CO. INC.

with

The cost of this work, including all materials, labor, equipment, tools and incidentals necessary for furnishing and installing Mastic Tape shall be considered incidental to the unit price bid for Concrete Class "AA" and no separate measurement or payment shall be made.

COMPLETION OF THE STRUCTURE: The Contractor is required to complete the structure in accordance with the Plans and Specifications. Material, labor, or construction operations, not otherwise specified, are to be included in the bid item most appropriate for the work involved and otherwise considered incidental to the Contract. This may include cofferdams, shoring, excavations, backfilling, removal of all or parts of the existing structure, phase construction, incidental materials, labor, or anything else required to complete the Contract.

DAMAGE OUTSIDE CONSTRUCTION LIMITS: Any area that is disturbed outside of the limits of the construction during the life of the project shall be repaired by the Contractor at his expense, should any damage result from the Contractor's actions.

SPECIFICATIONS: References to the Specifications are to the 2012 Edition of the Kentucky Department of Highways Standard Specifications for Road and Bridge Construction including any current supplemental Specifications. All references to the AASHTO Specifications are to the current edition of the AASHTO LRFD

FUTURE WEARING SURFACE: Design of this bridge includes allowance of 60 psf for a future wearing surface.

DESIGN METHOD: All reinforced concrete members are designed in accordance with AASHTO specifications.

The Specifications, Current Edition, as designated below shall govern the following materials furnished:

A311, Grade 1018 Smooth Steel Rods C1107

Anchor Dowels Grout

Material

Specification

F'C = 3,500 psi F'C = 4,000 psi FY = 60,000 psi

Epoxy Coated Steel Reinforcement:

707 707 707

MATERIALS FOR DESIGN SPECIFICATIONS: Class AA Concrete:

DESIGN LOAD: This bridge is designed for the standard AASHTO HL-93 live load increased by 25% (KYHL-93).

Bridge Construction Specifications, with Interims.

with Section 105.12 of the Specifications.

materials, labor, equipment, tools and incidentals necessary to complete this work.

CORK AT ABUTMENTS: The cost for the cork between the abutments and beams is incidental to the unit bid price for Class "A" Concrete.

an approved equivalent.

Mastic Tape shall cover the joint continuously unless otherwise shown in the plans. Mastic Tape shall be spliced by lapping a minimum of six inches and in accordance with the manufacturer's recommendations the overlap running downhill.

STAKING: Construction staking, if required, shall be incidental to the project.

DATE: 11/30/208 OATE: 11/3				
DATE: 11/30/20/8 DESIGNED BYS. S.TIEY DETAILED BYS. S.TIEY DEPARTMENT DEPARTMENT DEPARTMENT ROANT ROANT ROANT REATHINGTON GENIEWS CONTRIBUTION FORK GENIEWS GENIEWS AMERICAN BREATHINGTON ROANT RO				
DATE: 11/30/2038 DESIGNOB DATE: ALTEY A PIETERSE DETAILED BY: D. BARER DEPARTMENT OF HIGHWAY DEPARTMENT OF HIGHWAY BREATHITT ROUT ROUT BURTON FORK GENNERAL NOTES REPART NOTES REPART NOTES REPART NOTES REPART NOTES REPART NOTES REPART NOTES		REVISION		DATE
DESIGNED BYS. JETTER A. PETERSE DETAILED BYLD. BAKEN Commonwealth of Kentuckis DEPARTMENT OF HIGHWAY BREATHITT FOUT BURTON FORK GENVERAL NOTES FREMENCY AFCOM		DATE: 11/30/2018	CHECKED BY	
DETAILED BY D. BAKER Commonuealth of Kentucky DEPARTMENT CONT. BREATHITT FRONT FRONT GENERAL NOTES AMERICAN AMERICAN FREPARTON FREPART		DESIGNED BY: S. JETLEY	J. PIETERSE	
Commonuealth of Kentucki DEPARTMENT OF HIGHWAY BREATHITT FROUT FR		DETAILED BY: D. BAKER	J. PIETERSE	
BREATHITT BREATHITT FROUTE BURTON FORK GENVERAL NOTES FREPAGE OF REPRICED FREPAGE OF RE		Commonwealth	of Kentucky	_
BREATHITT FRONT BURTON FORK GENVERAL NOTES REPARTON KRINGING AECOM		DEPARTMENT (OF HIGHWAYS	S
REDIT BURTON FORK GENERAL NOTES REPIECE REPIECES REPI		BREAT	HITT	
GENERAL NOTES FREPAGE OF KENDIGKY KENDIGKY KENDIGKY			CROSSING ITON FORK	
AECOM REPAGE BY RENDGING KENTICKY		GENERAL	NOTES	
A=COM	BRIDGE NUMBER	PREPARED BY		SHEET NO.
	013C00050N	A=COM		27832

DIMENSIONS: Dimensions shown on these plans are taken from field survey data. The Contractor shall verify elevations and dimensions with field measurements prior to ordering materials. All plan dimensions are for a normal temperature of 60°F. Layout dimensions are horizontal dimensions.
VERIFYING FIELD CONDITIONS, Plan dimensions and details relative to the existing structure are subject to nominal construction variations, it shall be the Contractor's responsibility to verify such
dimensions and details in the field and make the necessary approved adjustments prior to construction or ordering of materials. Such variations shall not be cause for additional compensation for a change in
the scope of the work; However the Contractor will be paid for the quantity actually furnished at the unit price bid for the work. In addition, the overrun and underrun formulas may be applied to
appropriate repairs provided that the requirement of Article 104.02.02 of the Standard Specifications are satisfied.
REINFORCEMENT: Spacing of bars is from center to center of bars. Clear distance to face of concrete is 2 unless otherwise noted.
EDOVY COATED DEINICODEINIC CTEEL. All accorded collection have in the alone chall he account octand in

EPOXY COATED REINFORCING STEEL: All proposed reinforcing bars in the plans shall be epoxy coated accordance with Section 811.10 of the Standard Specifications.

EXISTING STEEL REINFORCEMENT: The cost of cutting, bending, and cleaning existing steel reinforcement shall be incidental to the repair Item being completed.


DISPOSAL OF MATERIALS; All materials and debris removed from or beneath the bridge shall become the BEVELED EDGES: Bevel all exposed edges %4; unless otherwise noted.

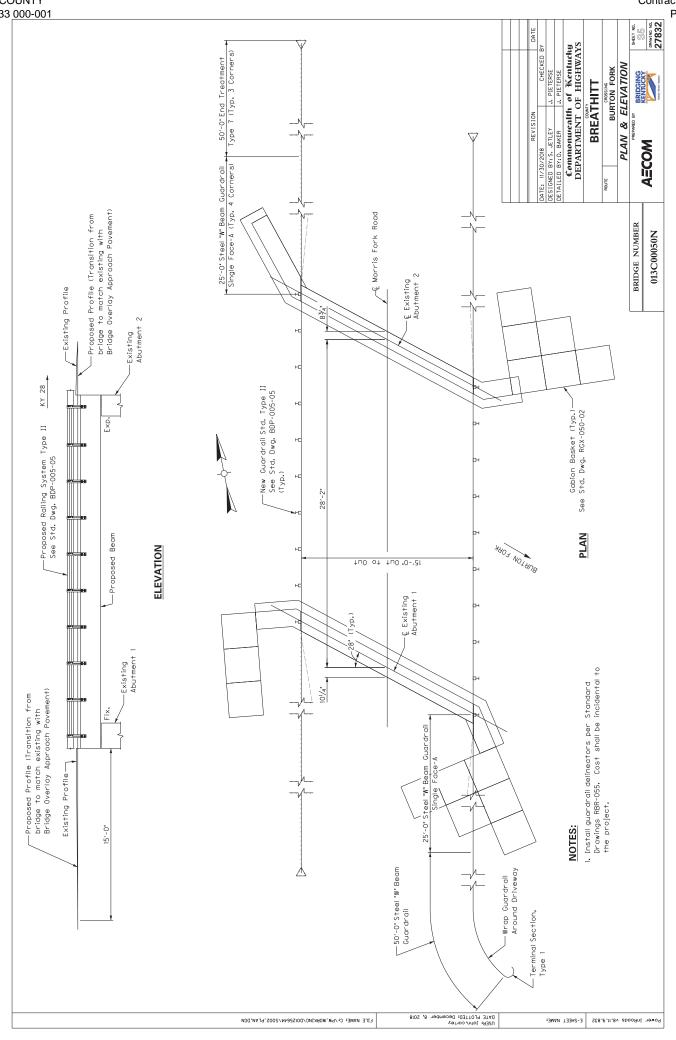
the Contractor and shall be removed from the right-of-way.

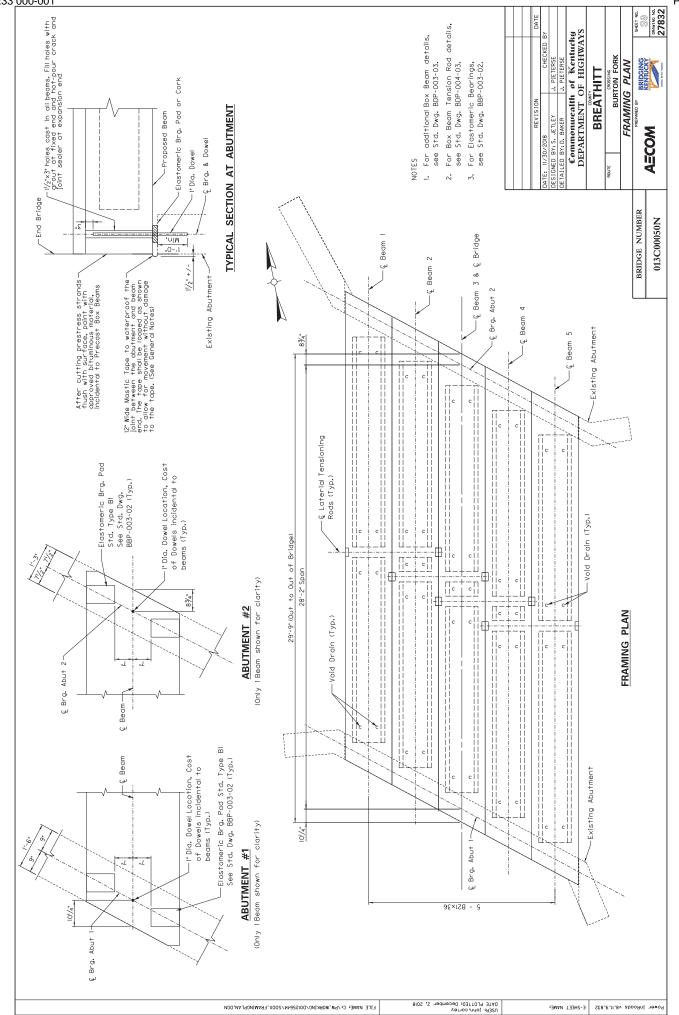
STABILITY OF THE STRUCTURE. The Contractor is completely responsible for the stability of the structure from the time of mabilization until after the bridge has been reopened to normal traffic following completion of all work required in the contract.

property of

E-SHEET NAME:







Void Drain to be located as shown. There shall be 2 drains at each end of the void (Typ.)

[ن

8 Spa @ 3" = 2'-0"

SI(E) (Typ.)

9 Ea. #4-SI(E) & #4-S2(E)

6-Sets of 2-#5S3(E)

Mark This End-

FILE NAME: C:\PW_WORKING\DOI25644\SOOX_BEAMDETAILS.DGN

-I' Dia, Void Drain (Typ.

0 0

3,-0

(Typ.)

Total No.

Beam Dimensions Strand Data with Number Measured along © Indicated in Roves Personal Approximate (SECTION E-a) (SECTION A-A) (Medint Libra Medint Li

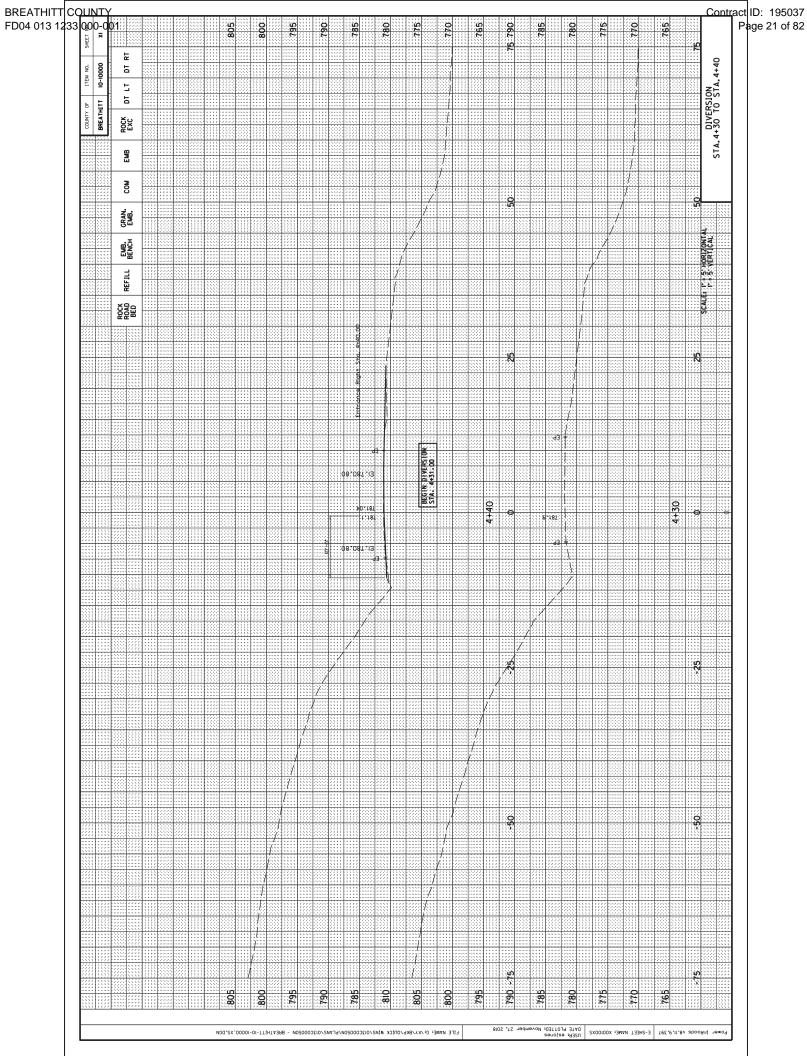
Beam Dimensions (Measured along ©)


USER: Kimberly, Meichtry
DATE PLOTTED: December 2, 2018

NOTE: For additional Box Beam details, see Std. Dwgs. BDP-003-03 & BDP-004-03.

Power InRoads v8.11.9.832

:3MAN T33H2-3





BREATHITT COUNTY FD04 013 1233 000-0011 Contract ID: 195037 Page 23 of 82 Ξ ITEM NO. DIVERSION STA.4+80 TO STA.5+00 5 COUNTY OF BREATHITT 5 ŠČ EMB SOM F = 5: HORIZONT EMB. BENCH REFILL E(177),85 780 Power inRoads v8.11.9.397 E-SHEET NAME: X00300XS DATE PLOTTED: November 27, 2018 FILE NAME: C:/KY/BKP/OUICK WINS/OI3C00050N/PLANS/OI3C00050N - BREATHITT-10-10000_XS.DCN

BREATHITT COUNTY FD04 013 1233 000-0011 Contract ID: 195037 Page 24 of 82 Έ ITEM NO. DIVERSION STA.5+10 TO STA.5+30 Б COUNTY OF BREATHITT Б Š EMB SOM F = 5' HORIZONT F = 5' VERTICAL EMB. BENCH REFILL WA NO. EI' 169. SO EI 168.83 El: 168, 19 .2. Nat .20. 225 5+ ONCY: SEE DETAILS .61.768.79: E1: 768:75 :91 :692 13: FIL ROCK Power inRoads v8.11.9.397 E-SHEET NAME: X00400XS DATE PLOTTED: November 27, 2018 FILE NAME: C:/KY/BKP/OUICK WINS/OI3C00050N/PLANS/OI3C00050N - BREATHITT-10-10000_XS.DCN

BREATHITT COUNTY FD04 013 1233 000-0011 Contract ID: 195037 Page 25 of 82 Ξ ITEM NO. DIVERSION STA.5+40 TO STA.5+60 5 COUNTY OF BREATHITT 5 ŠČ EMB SOM F = 5: HORIZONT EMB. BENCH REFILL El.7697.19 EI. 769, 16 :50°0££ / 19:07T:13 SI:692 13 Power inRoads v8.11.9.397 E-SHEET NAME: X00500X5 DATE PLOTTED: November 27, 2018 FILE NAME: C:/KY/BKP/OUICK WINS/OI3C00050N/PLANS/OI3C00050N - BREATHITT-10-10000_XS.DCN

BREATHITT COUNTY FD04 013 1233 000-0011 Contract ID: 195037 Page 26 of 82 Ξ ITEM NO. DIVERSION STA.5+70 TO STA.5+90 ь COUNTY OF BREATHITT 5 ŠČ EMB SOM F = 5: HORIZONT EMB. BENCH REFILL PP.ST7.3 81,171,18 11.177.13 5 66.577:3 92-122-13 Power inRoads v8.11.9.397 E-SHEET NAME: X00600XS DATE PLOTTED: November 27, 2018 FILE NAME: C:/KY/BKP/OUICK WINS/OI3C00050N/PLANS/OI3C00050N - BREATHITT-10-10000_XS.DCN

BREATHITT COUNTY FD04 013 1233 000-001 Contract ID: 195037 Page 27 of 82 SHEET Ξ ITEM NO. DIVERSION STA.6+00 TO STA.6+20 ь COUNTY OF BREATHITT 5 Š EMB SOM F = 5: HORIZONT EMB. BENCH REFILL 28'824'13 773.57 EL 773, 06 00+9 ģ 18:277:13 43 † 1 Power inRoads v8.11.9.397 E-SHEET NAME: X007000XS DATE PLOTTED: November 27, 2018 FILE NAME: C:/KY/BKP/OUICK WINS/OI3C00050N/PLANS/OI3C00050N - BREATHITT-10-10000_XS.DCN

BREATHITT COUNTY FD04 013 1233 000-0011 Contract ID: 195037 Page 28 of 82 Ξ ITEM NO. DIVERSION STA.6+30 TO STA.6+50 5 COUNTY OF BREATHITT 5 ŠČ EMB SOM F = 5: HORIZONT EMB. BENCH REFILL El. 774,26 6+30 Power inRoads v8.11.9.397 E-SHEET NAME: X00800XS DATE PLOTTED: November 27, 2018 FILE NAME: C:/KY/BKP/OUICK WINS/013C00050N/PLANS/013C00050N - BREATHITT-10-10000_XS.DCN

BREATHITT COUNTY FD04 013 1233 000-001 Contract ID: 195037 Page 29 of 82 DT RT ITEM NO. DIVERSION STA.6+60 TO STA.6+64 COUNTY OF BREATHITT 5 Šč EMB SOM F = 5: HORIZONT EMB. BENCH REFILL Power InRoads v8.II.9.397 E-SHEET NAME: X00900XS DATE PLOTTED: November 27, 2018 FILE NAME: C:/KY/BKP/OUICK WINS/013C00050N/PLANS/013C00050N - BREATHITT-10-10000_XS.DCN

SPECIAL NOTE FOR TRAFFIC CONTROL ON BRIDGE REPAIR CONTRACTS

I. TRAFFIC CONTROL GENERAL

Except as provided herein, traffic shall be maintained in accordance with the 2012 standard specifications, section 112. The contractor will be responsible for developing and implementing the maintenance of traffic details with guidance through standard drawings and the MUTCD current editions. The developed traffic control plan must be approved by the Engineer prior to implementation. The contractor is expected to provide at a minimum the items listed in this note, however this note does not relieve the contractor of other items that may be necessary to comply with current standards. Except for the roadway and traffic control bid items listed, all items of work necessary to maintain and control traffic will be paid at the lump sum bid price to "Maintain and Control Traffic".

Contrary to section 106.01, traffic control devices used on this project may be new or used in new condition, at the beginning of the work and maintained in like new condition until completion of the work.

The contractor must notify the engineer and public information officer at least 14 calendar days prior to the beginning work. Please see the Special Note for Liquidated Damages for additional information.

II. TRAFFIC COORDINATOR

Furnish a traffic coordinator as per section 112. The traffic coordinator shall inspect the project maintenance of traffic, at least three times daily, or as directed by the engineer, during the contractor's operations and at any time a bi-directional lane closure or road closure is in place. The personnel shall have access on the project to a radio or telephone to be used in case of emergencies or accidents. The traffic coordinator shall report all incidents throughout the work zone to the engineer on the project. The contractor shall furnish the name and telephone number where the traffic coordinator can be contacted at all times.

III. SIGNS

The contractor is responsible for all signage during construction. The contractor shall adhere to the standard drawings and manual on uniform traffic control devices (MUTCD) for guidance. If, at any time, the engineer requests a change in the maintenance of traffic signage, the contractor shall implement the change within 8 hours. Failure to implement these changes within the required eight hours will result in liquidated damages of \$5,000 per day.

The contractor shall provide all detour signing needed for the bridge closure. All signing required will be incidental to the lump sum bid item "Maintain and Control Traffic".

The department will not measure installation, maintenance, or removal for payment of any detour signage or standard construction signage, and will consider these incidental to "Maintain and Control Traffic"

Closure signs, detour signs, and bi-directional lane closure signs should be placed no sooner than two weeks prior to the closing of the bridge. Wayfinding detour signs should be placed a maximum of 2 miles apart unless specified by the engineer. Signs shall be covered or removed within 24 hours of opening the bridge to traffic.

Road closed signs should be double signed and placed a minimum of 1500', 1000', and 500' in advance of the closure, in addition to signage required by the MUTCD and standard drawings.

IV. TEMPORARY PAVEMENT STRIPING

For road closures, it is not anticipated that temporary pavement striping will be needed since the bridge will be closed. However, if the contractor's means and methods allows for need for temporary striping, conflicting pavement marking will be covered with 6" black removable tape. However, for bi-directional lane closures or if the plans call for a diversion, temporary striping will be required per the plans and MUTCD. Contrary to the standard specifications, no direct payment will be made for any temporary striping, pavement striping removal, or any other temporary striping item. If temporary striping is used, the contractor shall replace any temporary striping that becomes damaged or fails to adhere to the pavement before dark on the day of the notification. Liquidated damages shall be assessed to the contractor at a rate of \$500 per day for failing to replace temporary striping within this time limit.

V. PROJECT PHASING & CONSTRUCTION PROCEDURES

Project phasing shall be as directed by the plans, special notes, and the approved Traffic Control Plan prepared by the contractor. Maintain traffic over the bridge as long as possible. Once work on the structure begins that impacts traffic, ensure work progresses to minimize the effected time to the public. All materials that must be made specific for the project should be ordered and made prior to closure of the bridge or implementation of bi-directional lane closures so that delivery does not delay progress of the work, unless approved by the Engineer. If the bridge is reopened prior to safety devices being in place, an approved protective barrier wall shall be placed in accordance to the standard drawings. Contrary to standard specifications, no direct payment would be made for the barrier wall and will be considered incidental to "Maintain and Control Traffic".

For projects which require an on-site diversion to be constructed to maintain traffic, the traffic control plan and project schedule prepared by the contractor shall include provisions such that traffic is not switched to the diversion until all materials that must be made specific for the project are ordered and made so that use of the diversion is minimized, unless approved by the Engineer.

VI. PAVEMENT DROP-OFF

Less than two inches - no protection required. Warning signs should be placed in advance and throughout the drop-off area.

Two to four inches - plastic drums, vertical panels or barricades every 100 feet on tangent sections for speeds of 50 mph or greater. Cones may be used in place of plastic drums, panels and barricades during daylight hours. For tangent sections with speeds less than 50 mph and curves devices should be placed every 50 feet. Spacing of devices on tapered sections should be in accordance with the manual on uniform traffic control devices, current edition.

Greater than four inches - positive separation or wedge with 3:1 or flatter slope needed. If there is five feet or more distance between the edge of the pavement and the drop-off, then drums, panel, or barricades may be used. If the drop-off is greater than 12 inches, positive separation is strongly encouraged. If concrete barriers are used, special reflective devices or steady burn lights should be used for overnight installations.

For temporary conditions, drop-offs greater than four inches may be protected with plastic drums, vertical panels or barricades for short distances during daylight hours while work is being done in the drop-off area.

VII. VARIABLE MESSAGE SIGNS AND TEMPORARY TRAFFIC SIGNALS

At the direction of the Engineer, the contractor is expected to provide up to four (4) message boards for use at locations determined by the Engineer. These message boards are expected to be in place one week prior to the closure of the roadway and remain in place for the duration of the closure. The message boards will be paid for as per the standard specifications

For projects that involve the use of lane closures, all lane closures shall be bi-directional. The contractor shall provide temporary traffic signals and all labor, materials, and incidentals needed to maintain bi-directional traffic for the project. For short term bi-directional lane closures, the use of flaggers in lieu of temporary traffic signals may be acceptable if approved by the Engineer.

VIII. BARRICADES During closure of the bridge, ensure a minimum of (4) type III barricades are used at each end of the bridge for a total of (8) type III barricades. Contrary to the standard specifications, no direct payment will be made for barricades but they will be included in the lump sum price for "Maintain and Control Traffic".

VIII. DETOUR AND ON SITE DIVERSIONS

The traffic control plan proposed by the contractor shall include a signed detour route for the road closure. The traffic control plan along with the proposed detour plan will be delivered to the engineer at the pre-construction meeting. The proposed detour route shall meet the following requirements:

- 1) Detour routes must remain at minimum on the same classification of roadway (i.e. AA, AAA, state, county, etc.) Unless written approval is obtained through the owner of the facility.
- 2) The contractor must coordinate with other projects along the detour route in order to avoid ongoing construction projects along those routes.

- 3) It may be determined that two detour routes would be needed if the first selected route cannot accommodate truck traffic. If this occurs, the contractor is expected to sign both detours per the standard drawings and MUTCD. Additional clarification signage between the detours may be needed at points where they diverge.
- 4) For projects that involve the use of bi-directional lane closures and the temporary lane width per the plans or as proposed by the contractor is less than 10 feet, the contractor shall be required to provide a signed detour for oversized vehicles.

The traffic control plan must be submitted and approved to allow for coordination of the public information officer with the closure notification. The public must be notified of the proposed detour route when they are notified of the closure, 2 weeks before closure. All time and expenses necessary for the development of the detour plan(s) will be incidental to the lump sum bid item "Maintain and Control Traffic".

For projects with an on-site diversion included in the construction, the preparation of traffic control plans for a detour and implementation of a detour will not be required, unless specified in the plans.

SPECIAL NOTE FOR CONCRETE SEALING

I. DESCRIPTION

Perform all work in accordance with the Kentucky Transportation Cabinet, Department of Highways 2012 Standard Specifications for Road and Bridge Construction and applicable Supplemental Specifications, the Standard Drawings, this Note, and the Contract Documents. Section references are to the Standard Specifications.

This work consists of the following:

- 1. Furnish all labor, materials, tools, equipment, and incidental items necessary to complete the work.
- 2. Provide safe access to the bridge, in accordance with Section 107.01.01, for the Engineer to sound possible repair areas and for workers to complete the construction.
- 3. Repair cracks as applicable in accordance with the Special Note for Epoxy Injection Crack Repair.
- 4. Repair delaminated or spalled areas as applicable in accordance with the Special Note for Concrete Patching.
- 5. Apply Ordinary Surface Finish
- 6. Prepare the surfaces to receive coating.
- 7. Apply concrete coating.
- 8. Any other work as specified as part of this contract.

II. MATERIALS

One of the following coating systems shall be used:

<u>Manufacturer</u>	<u>Prime Coat</u>	<u>Finish Coat</u>
Sherwin Williams	Macropoxy 646	Acrolon 218 HS
PPG	Amerlock 2	Devoe Devflex HP
Carboline	Carboguard 890	Carbothane 133 HB
Tnemec	Elastogrip 151	Envirocrete 156

The coating shall be tinted and the color shall closely match the existing concrete. The finish product shall be opaque and satin or semi-gloss. The contractor must apply sufficient coats as required to achieve this goal.

Furnish to the Engineer copies of the manufacturer's technical data sheets, installation guidelines, material safety data sheets, and other pertinent data at least two (2) days prior to beginning the work.

III. CONSTRUCTION

A. Perform Concrete Repairs. Repair concrete surface in accordance with the Special Note for Epoxy Injection Crack Repair and/or the Special Note for Concrete Patching Repair if included in the contract documents.

B. Apply Ordinary Surface Finish. Areas receiving epoxy injection, concrete patching, and other surface imperfections, including areas of minor cracking, should receive Ordinary Surface Finish in accordance with Section 601.03.18 of the Standard Specifications. Use mortar of the same cement and fine aggregate as the concrete patching, or as directed by the Engineer. Payment will be incidental to Concrete Sealing.

C. Areas to Receive Concrete Sealing:

- a. All exposed concrete on abutments and wingwalls.
- b. All exposed concrete on piers, including caps.
- **D. Prepare Concrete Surfaces for Repair.** All areas specified shall be pressure washed. All equipment for pressure washing shall be operated at a minimum pressure of up 4,000 psi with 0 degree spinner tip and/or fan tips as determined by the engineer at the working location with a minimum flow rate of 3.5 gal/minute provided that these pressures do not damage any components of the structure. Pressure and flow rates shall be reduced to a level satisfactory to the Engineer should any damage occur due to power washing procedures. Pressure washing shall be operated at distance of approximately six inches from and perpendicular to the surface. All pressure washing wands shall be equipped with a gauge to accurately determine the amount pressure used. Pressure washing of any bridge element will proceed from top of wash area to bottom of wash area. Wash water will not be released to a bridge element previously washed. Preform all pressure washing at temperatures above 40 degrees Fahrenheit.
- E. Apply Concrete Coating. All areas specified shall have concrete coating applied to as specified after debris removal and power washing. New concrete shall be allowed to properly cure in accordance with the manufacturer's recommendations prior to application. Use compressed air to remove any loose debris from the surfaces that are to be coated after power washing. All coatings shall be applied within manufacturers recommended dry film thickness range. Comply with KYTC "Standard Specifications for Road and Bridge Construction" Section 614.03.02 and coatings supplier recommended conditions for application. Allow the surfaces to be coated to dry before any coating is applied. The coating must be applied to a clean and dry surface. All coating application shall be executed using brushes, rollers, etc. No spray application will be permitted.

The Department requires acceptance testing of samples obtained on a per-lot basis per-shipment. The Division of Materials shall perform acceptance testing. Test samples shall be taken at the Contractor's paint storage site. Department personnel shall perform sampling. Allow (10) working days for testing and approval of the sampled paint. It is the Contractor's responsibility to maintain an adequate inventory of approved paint. The Department shall assume no responsibility for lost work due to rejection of paint or approved paint subsequently found to be defective during the application process. Preform all concrete coating application at temperatures above 40 degrees Fahrenheit or in accordance with manufactures specifications.

IV. MEASUREMENT

The Department will measure the quantity in square feet. The Department will not measure preparation of the site for the Engineer's access or removal and reapplication of coatings that do not satisfy the Engineer's approval for payment and will consider them incidental to "Concrete Sealing".

V. PAYMENT.

The Department will make payment for the completed and accepted quantities of concrete sealing under the following:

<u>Code</u>	<u>Pay Item</u>	<u>Pay Unit</u>
23378EC	Concrete Sealing	Square Foot

The Department will consider payment as full compensation for all work required as described in this note.

SPECIAL NOTE FOR BRIDGE OVERLAY APPROACH PAVEMENT

I. DESCRIPTION

Perform all work in accordance with the Kentucky Transportation Cabinet, Department of Highway's 2012 Standard Specifications for Road and Bridge Construction and applicable Supplemental Specifications, the Standard Drawings, this Note, and the Contract Documents. Section references are to the Standard Specifications.

This work consists of the following:

- 1. Furnish all labor, materials, tools, and equipment.
- 2. Removal of existing abutment backfill, if needed.
- 3. Structural Granular Backfill, as needed.
- 4. Mill the existing pavement.
- 5. Place new DGA, asphalt base, and asphalt surface
- 6. Repair the roadway shoulders, if needed.
- 7. Provide Pavement Markings if needed.
- 8. Any other work specified as part of this contract.

II. MATERIALS

- A. Structural Granular Backfill. See Section 8.05.11
- **B. DGA**. See Section 302.
- C. Tack Coat. This material shall be in accordance with the Standard Specifications.
- D. CL2 ASPH BASE 1.0D PG 64-22. See Standard Specifications
- E. ASPHALT LEVEL AND WEDGE. See Standard Specifications
- **F. CL2 ASPH SURF 0.38D PG 64-22.** This material shall be in accordance with the Standard Specifications.
- **G. GRANULAR EMBANKMENT.** This material shall be in accordance with the Standard Specifications.
- H. Pavement Striping. See Section 713.

III. CONSTRUCTION – DECK, SUPERSTRUCTURE, AND FULL BRIDGE REPLACEMENT PROJECTS

A. Foundation Preparation. For projects involving the removal and replacement of the asphalt and backfill behind the existing abutments and new abutments or end bents, the required excavation, Type IV geotextile fabric, 4" perforated pipe, and new Structural Granular Backfill as shown in Figure 1 as well as any excavation and grading needed to shape the bridge approaches to match the existing roadway template, will be paid for by the bid item for Foundation Preparation. See Special Provision 69 and the Standard Drawings regarding additional construction details as required.

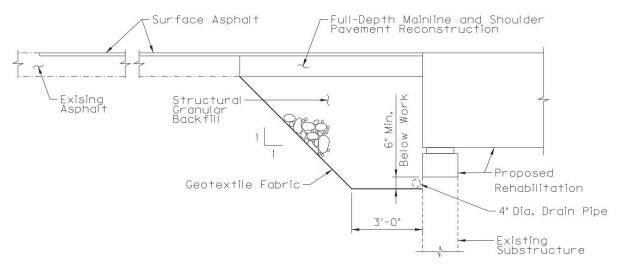


Figure 1: Detail showing proposed work for deck and superstructure replacements

- **B.** Remove Existing Asphalt Surface. Remove the existing pavement material beyond the limits of full depth asphalt replacement to provide for a minimum of 1½" new pavement surface from the bridge end extending approximately 25 feet, or as shown in the plans, into the approach pavement and across the width of the approach pavement. The Engineer shall determine the actual length and width of the milling depending on site conditions at each bridge approach. Mill the existing surface so that the new asphalt surface will match the elevation of the end of the full depth asphalt replacement and the bridge end. The Engineer shall approve the Contractor's plan for restoring the approach grade prior to the removal of the existing surface. Dispose of all removed material entirely away from the job site or as directed by the Engineer.
- C. Produce and Place New Asphalt Base. Replace any full depth mainline and shoulder pavement removed as part of bridge backwall construction, superstructure replacement, or other work (if included in the Contract Documents) with a minimum of 8 inches of DGA, placed in two lifts of 4 inches each compacted and 8 inches of CL2 ASPH BASE 1.0D PG 64-22, placed in two lifts of 4 inches each compacted. Final elevation of the Asphalt Base at the approaches to match the width and new elevation of the riding surface on the bridge less the New Asphalt Surface to be placed. Shoulders shall receive identical treatment to the mainline pavement.

For bridge decks specified to receive a new asphalt overlay as part of the work, place asphalt level and wedge and CL2 ASPH SURF 0.38D PG 64-22 as detailed in the plans to smoothly connect to the bridge approaches. If plans call for use of a waterproof membrane, this shall be addressed as a separate bid item.

D. Produce and Place New Asphalt Surface. Apply an asphalt tack coat in accordance with Section 406. Produce and place the new 1 ½" Asphalt Surface in accordance with Section 403 and compact under Option B. The new asphalt surface mixture required for this project shall be "CL2 ASPH SURF 0.38D PG 64-22". Place

the new asphalt surface to smoothly connect the existing roadway grade at the end(s) of the project, and/or the new abutment backwall.

- **E. Granular Embankment for Guardrails**. When necessary to ensure compliance with standards, widen shoulders behind guardrail with granular embankment as directed by the Engineer. Remove existing topsoil as needed and place embankment in a manner to ensure proper compaction.
- F. Pavement Markings. Pavement striping, if applicable, will be required to match the existing pavement striping. Pavement striping shall be in accordance with applicable sections of the Standard Specifications and shall be paid accordingly. Raised pavement markers within the limits of the "Bridge Overlay Approach Pavement" shall be removed prior to the milling operation. The marker castings shall be cleaned and returned to the Engineer.

IV. CONSTRUCTION – BRIDGE OVERLAY PROJECTS

- A. Remove Existing Materials. Remove the existing pavement material to provide for a minimum of 1¼" new pavement surface from the bridge end extending approximately 25 feet, or as shown in the plans, into the approach pavement and across the width of the approach pavement. The Engineer shall determine the actual length and width of the milling depending on site conditions at each bridge approach. Mill the existing surface so that the new asphalt surface will tie into the new armored edge, if applicable, and matches the elevation of the bridge end. The Engineer shall approve the Contractor's plan for restoring the approach grade prior to the removal of the existing surface. Dispose of all removed material entirely away from the job site or as directed by the Engineer.
- **B.** Mainline and Shoulder Reconstruction. Replace shoulders in kind at the approaches to match the width and new elevation of the riding surface on the bridge. Shoulders shall receive identical treatment to the mainline pavement.
- C. Produce and Place New Asphalt Surface. Apply an asphalt tack coat in accordance with Section 406. Produce and place the new 1 ½" Asphalt Surface in accordance with Section 403 and compact under Option B. The new asphalt surface mixture required for this project shall be "CL2 ASPH SURF 0.38D PG 64-22". Place the new asphalt surface to smoothly connect the existing roadway grade at the end(s) of the project and/or the bridge end.

For bridge decks specified to receive a new asphalt overlay as part of the work, place asphalt level and wedge and CL2 ASPH SURF 0.38D PG 64-22 as detailed in the plans to smoothly connect to the bridge approaches. If plans call for use of a waterproof membrane, this shall be addressed as a separate bid item.

D. Granular Embankment for Guardrails. When necessary to ensure compliance with standards, widen shoulders behind guardrail with granular embankment as

- directed by the Engineer. Remove existing topsoil as needed and place embankment in a manner to ensure proper compaction.
- **E. Pavement Markings.** Pavement striping, if applicable, will be required to match the existing pavement striping. Pavement striping shall be in accordance with applicable sections of the Standard Specifications and shall be paid accordingly. Raised pavement markers within the limits of the "Bridge Overlay Approach Pavement" shall be removed prior to the milling operation. The marker castings shall be cleaned and returned to the Engineer.

V. MEASUREMENT

- A. Granular Embankment: The Department will measure the quantity in cubic yards. The Department will measure along the centerline to determine a linear foot of placement multiplied by a theoretical cross section of 12 square feet to achieve the quantity per side of the roadway.
- B. Bridge Overlay Approach Pavement: The Department will measure the quantity of in square yards. The Department will measure along the centerline from each end of the limits of the work as detailed on the plans to the point where the new pavement ties into the exiting pavement and across the width of the new pavement perpendicular to the centerline of the roadway.
- C. Foundation Preparation: See Section 603.

VI. PAYMENT

- A. Granular Embankment: Payment at the contract unit price per cubic yard of granular embankment is full compensation for widening the shoulder for guardrail as directed. Variance of actual cross sectional quantities versus theoretical quantities will not be considered for additional payment.
- B. Bridge Overlay Approach Pavement: Payment at the contract unit price per square yard of is full compensation for removing existing pavement markers, mobilization of milling equipment, removing specified existing pavement material, reconstruct shoulders as needed, furnishing and installing the asphalt tack coat, producing and placing the new asphalt, and all incidental items necessary to complete the work within the specified pay limits as specified by this note and as shown in the Contract Documents.
- C. Foundation Preparation: See Section 603. Payment for Structural Granular Backfill to be incidental to Foundation Preparation.

Code	Pay Item	Pay Unit
02223	Granular Embankment	Cubic Yards
03304	Bridge Overlay Approach Pavement	Square Yards
08803	Foundation Preparation	Lump Sum

The Department will consider payment as full compensation for all work required.

SPECIAL NOTE FOR STRUCTURES WITH OVER THE SIDE DRAINAGE

1.0 DESCRIPTION. Perform all work in accordance with the Kentucky Transportation Cabinet, Department of Highway's current Standard Specifications for Road and Bridge Construction and applicable Supplemental Specifications, the Standard Drawings, this Note, and the attached detail drawings. Section references are to the Standard Specifications.

This note applies to structures with over the side drainage.

This work consists of: (1) Furnish all labor, materials, tools, and equipment; (2) Install the drip strip; (3) Maintain and control traffic as applicable; and (4) Any other work specified as part of this contract.

2.0 MATERIALS.

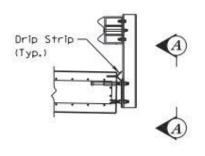
- **2.1 Drip Strip.** Drip strip shall be stainless steel with a minimum of 22 gage ASTM A167, Type 304, mill finish.
- **3.0 CONSTRUCTION.** The Contractor shall bear full responsibility and expense for any and all damage to the structure, should such damage result from the Contractor's actions.
 - **3.1 Installation of Drip Strip.** Install lower stainless steel drip strip, as detailed, along the full length of each side of the bridge. If splices are required in the lower drip strip, tightly but the individual pieces together, do not lap. Install a 1'-6" long upper drip strip at each railing post.

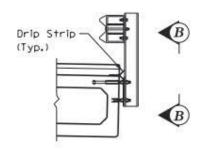
For concrete decks/slabs: Bend up strips at 90° against the inside face of the forms before concrete is placed. After the forms are removed, bend the drip strips into the final position of 45° as shown in the attached detail drawing. Use care when stripping formwork so as not to damage or wrinkle the stainless steel drip strip. To further ensure that wrinkling of the strips does not occur, use an adequate length backup bar during the bending out operation.

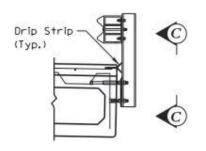
For asphalt overlays: Prior to placing the asphalt overlay, install the bent drip strips along the edge of the prestressed box beam as shown. Fasten the drip strips with (11/4" length, 3/32" shank diameter) button head spikes with deformed shanks or expansion anchors at 1'-6" c/c max. All installation devices shall be galvanized or stainless steel. Other similar devices shall not be used unless approved by the Engineer.

4.0 PAYMENT.

5.1 Drip Strip. Cost of all work, including all materials, labor, equipment, tools, and incidentals necessary to complete the work as specified by this note, shall be considered incidental to the project.



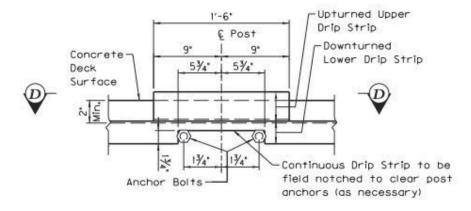




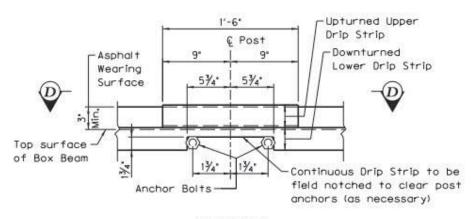
CONCRETE SLAB WITH
TYPE II RAILING

NONCOMPOSITE BOX BEAM
WITH TYPE II RAILING

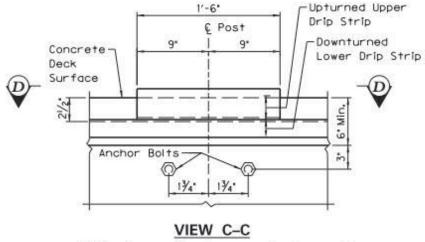
WITH TYPE II RAILING



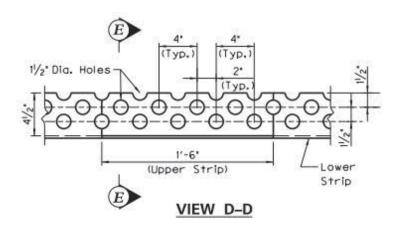
VIEW A-A
(Strip shown prior to concrete placement)

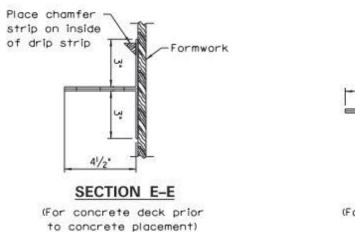


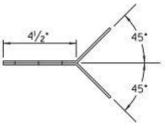
VIEW B-B



(Strip shown prior to concrete placement)







SECTION E-E
(For concrete deck after concrete placement)

Special Note For: Erosion Prevention and Sediment Control

When required, the Contractor shall be responsible for filing the Kentucky Pollution Discharge Elimination System (KPDES) KYR10 permit Notice of Intent (NOI) with the Kentucky Division of Water (DOW) and any KPDES local Municipal Separate Storm Sewer System (MS4) program that has jurisdiction. The NOI shall name the contractor as the Facility Operator and include the KYTC Contract ID Number (CID) for reference.

The Contractor shall perform all temporary erosion/sediment control functions including: providing a Best Management Practice (BMP) Plan, conducting required inspections, modifying the BMP plan documents as construction progresses and documenting the installation and maintenance of BMPs in conformance with the KPDES KYR10 permit effective on August 1, 2009 or a permit re-issued to replace that KYR10 permit. This work shall be conducted in conformance with the requirements of Section 213 of KYTC 2012 Department of Highways, Standard Specifications for Road and Bridge Construction.

The Contractor shall perform all final seeding and protection, in accordance with the plans and Section 212 of the KYTC 2012 Department of Highways, Standard Specifications for Road and Bridge Construction.

Contrary to Section 213.03.03, paragraph 2, the Engineer shall conduct inspections as needed to verify compliance with Section 213 of KYTC 2012 Department of Highways, Standard Specifications for Road and Bridge Construction. The Engineer's inspections shall be performed a minimum of once per month and within seven days after a storm of ½ inch or greater. Copies of the Engineer's inspections shall not be provided to the contractor unless improvements to the BMP's are required. The contractor shall initiate corrective action within 24 hours of any reported deficiency and complete the work within 5 days. The Engineer shall use Form TC 63-61 A for this report. Inspections performed by the Engineer do not relieve the Contractor of any responsibility for compliance with the KPDES permit. If corrections are not made within the 5 days specified, liquidated damages will apply at the rate specified in the Liquidated Damages note in the contract.

Contrary to Section 212. 05 and 213.05, bid items for temporary BMPs and items for permanent erosion control will not be listed and will be replaced with one lump sum item for the services. Payment will be prorated based on the Project Schedule as submitted by the Contractor and as agreed to by the Engineer.

The contractor shall be responsible for applying "good engineering practices". The contractor may use any temporary BMPs and permanent BMPs that fall within the guidance of the 2012 Standard Specifications, KYTC's Best Management Practices manual, and with the approval of the KYTC Engineer.

The contractor shall provide the Engineer copies of all documents required by the KPDES permit at the time they are prepared.

The contractor shall be responsible for the examination of the soils to be encountered and make his own independent determination of the temporary BMPs that will be required to accomplish effective erosion prevention and sediment control.

The Contractor shall be responsible for filing the KPDES permit Notice of Termination (NOT) with the Kentucky DOW and any local MS4 program that has jurisdiction. The NOT shall be filed after the Engineer agrees that the project is stabilized or the project has been formally accepted.

10-10000.00 Breathitt County

PLAN SHEETS

PLAN SHEETS WHICH ARE TO SCALE ARE AVAILABLE TO VIEW AND PRINT IN THE PROJECT-RELATED INFORMATION FOLDER FOR THIS LETTING AT THE CONSTRUCTION PROCUREMENT WEBSITE:

http://transportation.ky.gov/Construction-Procurement/Pages/default.aspx

Special Note for Bridge Demolition, Renovation and Asbestos Abatement

If the project includes any bridge demolition or renovation, the successful bidder is required to notify Kentucky Division for Air Quality (KDAQ) via filing of form (DEP 7036) a minimum of 10 days prior to commencement of any bridge demolition or renovation work.

Any available information regarding possible asbestos containing materials (ACM) on or within bridges to be affected by the project has been included in the bid documents. These are to be included with the Contractor's notification filed with the KDAQ. If not included in the bid documents, the Department will provide that information to the successful bidder for inclusion in the KDAQ notice as soon as possible. If there are no documents stating otherwise, the bidders should assume there are no asbestos containing materials that will in any way affect the work.

SPECIAL NOTE FOR PORTABLE CHANGEABLE MESSAGE SIGNS

This Special Note will apply when indicated on the plans or in the proposal.

1.0 DESCRIPTION. Furnish, install, operate, and maintain variable message signs at the locations shown on the plans or designated by the Engineer. Remove and retain possession of variable message signs when they are no longer needed on the project.

2.0 MATERIALS.

2.1 General. Use LED Variable Message Signs Class I, II, or III, as appropriate, from the Department's List of Approved Materials.

Unclassified signs may be submitted for approval by the Engineer. The Engineer may require a daytime and nighttime demonstration. The Engineer will make a final decision within 30 days after all required information is received.

2.2 Sign and Controls. All signs must:

- Provide 3-line messages with each line being 8 characters long and at least 18 inches tall. Each character comprises 35 pixels.
- Provide at least 40 preprogrammed messages available for use at any time.
 Provide for quick and easy change of the displayed message; editing of the message; and additions of new messages.
- 3) Provide a controller consisting of:
 - a) Keyboard or keypad.
 - b) Readout that mimics the actual sign display. (When LCD or LCD type readout is used, include backlighting and heating or otherwise arrange for viewing in cold temperatures.)
 - c) Non-volatile memory or suitable memory with battery backup for storing pre-programmed messages.
 - d) Logic circuitry to control the sequence of messages and flash rate.
- 4) Provide a serial interface that is capable of supporting complete remote control ability through land line and cellular telephone operation. Include communication software capable of immediately updating the message, providing complete sign status, and allowing message library queries and updates.
- 5) Allow a single person easily to raise the sign to a satisfactory height above the pavement during use, and lower the sign during travel.
- 6) Be Highway Orange on all exterior surfaces of the trailer, supports, and controller cabinet.
- 7) Provide operation in ambient temperatures from -30 to + 120 degrees Fahrenheit during snow, rain and other inclement weather.
- 8) Provide the driver board as part of a module. All modules are interchangeable, and have plug and socket arrangements for disconnection and reconnection. Printed circuit boards associated with driver boards have a conformable coating to protect against moisture.
- Provide a sign case sealed against rain, snow, dust, insects, etc. The lens is UV stabilized clear plastic (polycarbonate, acrylic, or other approved material) angled to prevent glare.
- 10) Provide a flat black UV protected coating on the sign hardware, character PCB, and appropriate lens areas.
- 11) Provide a photocell control to provide automatic dimming.

- 12) Allow an on-off flashing sequence at an adjustable rate.
- 13) Provide a sight to aim the message.
- 14) Provide a LED display color of approximately 590 nm amber.
- 15) Provide a controller that is password protected.
- 16) Provide a security device that prevents unauthorized individuals from accessing the controller.
- 17) Provide the following 3-line messages preprogrammed and available for use when the sign unit begins operation:

/KEEP/RIGHT/⇒⇒⇒/ /MIN/SPEED/**MPH/ /KEEP/LEFT/**⇐⇐** /ICY/BRIDGE/AHEAD/ /ONE LANE/BRIDGE/AHEAD/ /LOOSE/GRAVEL/AHEAD/ /ROUGH/ROAD/AHEAD/ /RD WORK/NEXT/**MILES/ /MERGING/TRAFFIC/AHEAD/ /TWO WAY/TRAFFIC/AHEAD/ /NEXT/***/MILES/ /PAINT/CREW/AHEAD/ /HEAVY/TRAFFIC/AHEAD/ /REDUCE/SPEED/**MPH/ /BRIDGE/WORK/***0 FT/ /SPEED/LIMIT/**MPH/ /BUMP/AHEAD/ /MAX/SPEED/**MPH/ /TWO/WAY/TRAFFIC/ /SURVEY/PARTY/AHEAD/

*Insert numerals as directed by the Engineer.

Add other messages during the project when required by the Engineer.

2.3 Power.

- Design solar panels to yield 10 percent or greater additional charge than sign consumption. Provide direct wiring for operation of the sign or arrow board from an external power source to provide energy backup for 21 days without sunlight and an on-board system charger with the ability to recharge completely discharged batteries in 24 hours.
- **3.0 CONSTRUCTION.** Furnish and operate the variable message signs as designated on the plans or by the Engineer. Ensure the bottom of the message panel is a minimum of 7 feet above the roadway in urban areas and 5 feet above in rural areas when operating. Use Class I, II, or III signs on roads with a speed limit less than 55 mph. Use Class I or II signs on roads with speed limits 55 mph or greater.

Maintain the sign in proper working order, including repair of any damage done by others, until completion of the project. When the sign becomes inoperative, immediately repair or replace the sign. Repetitive problems with the same unit will be cause for rejection and replacement.

Use only project related messages and messages directed by the Engineer, unnecessary messages lessen the impact of the sign. Ensure the message is displayed in either one or 2 phases with each phase having no more than 3 lines of text. When no message is needed, but it is necessary to know if the sign is operable, flash only a pixel.

When the sign is not needed, move it outside the clear zone or where the Engineer directs. Variable Message Signs are the property of the Contractor and shall be removed from the project when no longer needed. The Department will not assume ownership of these signs.

4.0 MEASUREMENT. The final quantity of Variable Message Sign will be

the actual number of individual signs acceptably furnished and operated during the project. The Department will not measure signs replaced due to damage or rejection.

5.0 PAYMENT. The Department will not make direct payment for Variable Message Sign. Variable Message Signs will be considered incidental to Maintain and Control Traffic.

SPECIAL NOTE FOR CONTRACT COMPLETION DATE AND LIQUIDATED DAMAGES ON BRIDGE REPAIR CONTRACTS

I. COMPLETION DATE.

Upon Notice to Proceed, the Contractor has the option of selecting the Begin Work date. Once selected, notify the Department in writing of the date selected at least two weeks prior to beginning work and provide a proposed project schedule. All work is to be completed by the specified contract completion date. The Contractor is allotted 45 calendar days once the bridge is closed and traffic is on the diversion to complete all work to safely reopen the structure with no lane closures. At a minimum, prior to reopening the bridge to traffic, all strength requirements and curing for materials used shall be completed per Division 600 of the Standard Specifications. Guardrail shall be installed to the satisfaction of the Engineer prior to reopening the bridge to traffic unless prior approval is obtained from the engineer for use of temporary railing.

The Engineer will begin charging calendar days for a structure on the day the Contractor closes the structure to traffic, regardless of holidays or seasonal weather limitations.

II. LIQUIDATED DAMAGES.

Liquidated damages will be assessed to the Contractor in accordance with the Transportation Cabinet, Department of Highway's 2012 Standard Specifications for Road and Bridge Construction, Section 108.09, when either the allotted number of calendar days or the specified completion date is exceeded.

Contrary to the Standard Specifications, liquidated damages will be assessed to the Contractor during the months of December, January, February and March when the contract time has expired on any individual bridge. Contract time will be charged during these months. All construction must be completed in accordance with the weather limitations specified in Section 606 and/or Section 601 as applicable. No extension of Contract time will be granted due to inclement weather or temperature limitations that occur due to starting work on the Contract or a structure late in the construction season.

Maintenance of the diversion must be completed within 24 hours for items that do not adversely affect traffic. In the event of a washout, and access is no longer maintained, the contractor has 4 hours to reopen the roadway to traffic. Failure to meet either the 24 hour requirement or the 4 hour requirement will result in Liquidated Damages being charged at a rate of \$1000 per hour beyond the required time specified, once notified. Re-grading of the diversion will be incidental to maintain and control traffic, however additional material if deemed necessary by the Engineer will be paid as specified in the contract.

SPECIAL NOTE FOR TREE REMOVAL

Breathitt County

Item No. 10-10000 Bridge No. 013C00050N

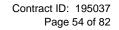
ALL TREE CLEARING AND BRIDGE DEMOLITION WORK MUST BE DONE BETWEEN NOVEMBER 15 AND MARCH 31.

If there are any questions regarding this note, please contact Danny Peake, Director, Division of Environmental Analysis, 200 Mero Street, Frankfort, KY 40601, Phone: (502) 564-7250.

Special Note for Bridge Demolition, Renovation and Asbestos Abatement

If the project includes any bridge demolition or renovation, the successful bidder is required to notify Kentucky Division for Air Quality (KDAQ) via filing of form (DEP 7036) a minimum of 10 days prior to commencement of any bridge demolition or renovation work.

Any available information regarding possible asbestos containing materials (ACM) on or within bridges to be affected by the project has been included in the bid documents. These are to be included with the Contractor's notification filed with the KDAQ. If not included in the bid documents, the Department will provide that information to the successful bidder for inclusion in the KDAQ notice as soon as possible. If there are no documents stating otherwise, the bidders should assume there are no asbestos containing materials that will in any way affect the work.





Asbestos Inspection Report

To: Tom Springer, QK4, Inc.

Date: August 31, 2018

Conducted By: Jeffrey Lee, Lee Engineering, Ilc

Kentucky Accredited Asbestos Inspector # I11-05-8973

Project and Structure Identification

Project: Breathitt County: Item No. 10-10000

Structure ID: #013C00050N

Structure Location: Ingol Fork Road over Burton Fork, Breathitt County, Kentucky

Sample Description: No Suspect ACM Observed.

Inspection Date: August 10, 2018

Results and Recommendations

The asbestos inspection was performed in accordance with current United States Environmental Protection Agency (US EPA) regulations, specifically 40 CFR Part 61, Asbestos National Emissions Standards for Hazardous Air Pollutants (NESHAP) revision, final rule effective November 20, 1990.

It is recommended that this report accompany the 10-Day Notice of Intent for Demolition (<u>DEP7036 Form</u>) which is to be submitted to the Kentucky Division of Air Quality prior to abatement, demolition, or renovation of any building or structure in the Commonwealth.

No suspect asbestos containing materials (ACM) were observed.

Contract ID: 195037 Page 55 of 82



KENTUCKY TRANSPORTATION CABINET Department of Highways DIVISION OF RIGHT OF WAY & UTILITIES

TC 62-226 Rev. 01/2016 Page 1 of 1

RIGHT OF WAY CERTIFICATION

\boxtimes	Origina		Re-C	ertificati	on		RIGHT	OF WAY CERTIFI	CATIO	N
ECA.	ITEN	1#			C	OUNTY		JEGT # (STATE)		PROJECT # (FEDERAL)
10-1	00.000			Breathi	tt			121 9414001R		
PRO	JECT DESC	RIPTIC	N							
BRID	GING KEN	ITUCKY	PROJE	CT - Brid	ge Rel	habilitation on Mor	ris Fork Road	over Burton Fork	/0120	COOCEON)
	No Addi	ional f	light of	Way Re	quire		TIS T OTK TOOLG	over builton Fork	10130	.0005014)
Cons	truction w	ll be wi	thin the	limits of	the exi	isting right of way. Th	e right of way	was acquired in ac	cordan	ce to FHWA regulations
I unde	i the office	IIII veid	cation.	Assistanci	e and r	keai Property Acquisit	ions Policy Act	of 1970, as amend	ied. No	additional right of way or
TEIOC	a (1011 92212	ance w	ere red	uirea for i	inis pro	oject.				, , , , , , , , , , , , , , , , , , ,
Aller	Conditio	n#1(/	Additio	nal Right	of W	ay Required and Gl	eared)	The State of the S		
DOSSE	scessary rig	nt of W Lorann	ay, incli	ading cont	trol of	access rights when ap	plicable, have	been acquired incl	uding le	egal and physical
rema	ining on th	e right-	of-way.	but all oc	oe pen cunant	ioing in court but lega ts have vacated the la	of possession h	as been obtained.	There m	nay be some improvements hysical possession and the
I lights	TO LEURON	:, salvat	ge, or a	emonsn ar	ımpro	ovements and enter o	n all land, lust	Compensation has	c haan r	naid or donorited with the
Court	. All reloca	HOUS HE	ive peer	i relocate	α το αε	ecent, safe, and sanita	ITV housing or 1	that KYTC has mad	e availa	able to displaced persons
adequ	race replac	ement	nousing	in accord	iance v	with the provisions of	the current FH	IWA directive.		isie to displaced persons
	Conditio	1#2(4	dditio	nal Right	of W	ay Required with Ex	(ception)			
ne ri	gnt of way	has no	t been f	ully acqui	red, th	e right to occupy and	to use all right	ts-of-way required	for the	proper execution of the
right	of entry ha	s heen i	eu. Sorr Shtaine	e parceis	may 0	e pending in court an	d on other par	cels full legal posse	ession h	nas not been obtained, but
to ren	nove, salva	ge, or c	lemolisi	n all impro	oveme	nts, lust Compensatio	ovements nav	e vacated, and KYI	C has p	hysical possession and right ourt for most parcels. Just
Comp	ensation f	or all pe	nding p	arcels wil	l be pa	id or deposited with	the court prior	to AWARD of cons	in the co	ourt for most parcels. Just
	Conditio	1#3 (A	dditio	nal Right	of W	ay Required with E	(ception)	THE TANK THE PARTY OF THE PARTY	THE PERSON	
The a	equisition (or right	of occup	pancy and	use of	f a few remaining par	cels are not co	mplete and/or son	ne parc	els still have occupants. All
1 Ciliai	mile occup	ants na	ve nau	repiacem	ent noi	using made available:	to them in acco	ordance with 49 C	FR 24 20	M KVTC is baseby
he full	sting autho v acquired	ioizatioi o\bae	n to adv	ertise this	s proje	ct for bids and to pro	eed with bid l	etting even though	i the ne	cessary right of way will not
court	for some p	arcels i	ntil afte	occupant: er bid letti	ing KY	TC will fully meet all t	or the just con	npensation will not	: be paid	d or deposited with the .309(c)(3) and 49 CFR
24.10	cill alla Mi	i exped	ire com	pietion of	all acc	duisitions, relocations	. and full pavm	nents after hid letti	.FK 035. ng and	.309(c)(3) and 49 CFR
AVVAR	of the co	nstruci	ion con	tract or fo	orce ac	count construction.	,	Total Bid icti	iig ond	prior to
	umber of Pare			2	EXCEP	TION (S) Parcel #	ANTIC	PATED DATE OF POSS	ESSION W	VITH EXPLANATION
	of Parcels T	hat Have	Been Acc							
Signed I Conder				0						
Signed F				0						
Notes/	Comments	(Use Ad	ditional	Sheet if no	ecessar	y)				
		I DA DI	M Proi	ect Mana						
Printe	d Name	ECA IV					sindered Alexan	Right of Way	Super	visor
	ature			had Bou	rke p	E. P	rinted Name		Mark C.	. ASKIN, P.E.
			14	MA	12		Signature		16	1UC
D	ate		1/2	-10-1	R		Date	72	10	-18
		Righ	t of Wa	y Direct	or			FHV	VA	
Printe	d Name		r	Dean M	l. Loy	Pr	inted Name			
Sign	ature	1	The	Z			Signature			
D	ate			1	2 n	EC18				
77					<u>- U</u>	W- (0	Date			

UTILITIES AND RAIL CERTIFICATION NOTE

BREATHITT COUNTY MORRIS FORK ROAD / BRIDGE REHABILITATION SYP 10-10000.00

Utility coordination efforts conducted by the project sponsor have determined that no significant utility relocation work is required to complete the project. Any work pertaining to these utility facilities is defined in the bid package and is to be carried out as instructed by the Kentucky Transportation Cabinet. The contractor will be responsible for any coordination or adjustments that are discussed or quantified in the proposal.

THE FOLLOWING RAI	L COMPANIES HAVE FACILITIES IN CONJUNC	TION WITH THIS PROJECT AS NOTED
☑ No Rail Involved	☐ Minimal Rail Involved (See Below)	☐ Rail Involved (See Below)

UNDERGROUND FACILITY DAMAGE PROTECTION – BEFORE YOU DIG

The contractor shall make every effort to protect underground facilities from damage as prescribed in the Underground Facility Damage Protection Act of 1994, Kentucky Revised Statute KRS 367.4901 to 367.4917. It is the contractor's responsibility to determine and take steps necessary to be in compliance with federal and state damage prevention directives. The contractor is instructed to contact KY 811 for the location of existing underground utilities. Contact shall be made a minimum of two (2) and no more than ten (10) business days prior to excavation.

The contractor shall submit Excavation Locate Requests to the Kentucky Contact Center (KY 811) via web ticket entry. The submission of this request does not relieve the contractor from the responsibility of contacting non-member facility owners, whom are to be contacted through their individual Protection Notification Center. It may be necessary for the contractor to contact the County Court Clerk to determine what utility companies have facilities in the area. Non-compliance with these directives can result in the enforcement of penalties.

<u>SPECIAL CAUTION NOTE – PROTECTION OF UTILITIES</u>

The contractor will be responsible for contacting all utility facility owners on the subject project to coordinate his activities. The contractor will coordinate his activities to minimize and, where possible, avoid conflicts with utility facilities. Due to the nature of the work proposed, it is unlikely to conflict with the existing utilities beyond minor facility adjustments. Where conflicts with utility facilities are unavoidable, the contractor will coordinate any necessary relocation work with the facility owner and Resident Engineer. The

Kentucky Transportation Cabinet maintains the right to remove or alter portions of this contract if a utility conflict occurs.

UTILITIES AND RAIL CERTIFICATION NOTE

BREATHITT COUNTY MORRIS FORK ROAD / BRIDGE REHABILITATION SYP 10-10000.00

The utility facilities as noted in the previous section(s) have been determined using data garnered by varied means and with varying degrees of accuracy: from the facility owners, a result of S.U.E., field inspections, and/or reviews of record drawings. The facilities defined may not be inclusive of all utilities in the project scope and are not Level A quality, unless specified as such. It is the contractor's responsibility to verify all utilities and their respective locations before excavating.

Please Note: The information presented in this Utility Note is informational in nature and the information contained herein is not guaranteed.

AREA UTILITIES CONTACT LIST AS PROVIDED BY KY 811

Utility Company/Agency	Contact Name	Contact Information
Kentucky Power-AEP	Ellis McKnight	606-438-2627
TDS Telecom Hyden	James Whitaker	606-672-9005
Breathitt Co. Water District	Estill McIntosh	606-666-3800 Ext 250

Kentucky Transportation Cabinet Project: 10-10000

NOTICE

DEPARTMENT OF THE ARMY CORPS OF ENGINEERS NATIONWIDE SECTION 404 PERMIT AUTHORIZATION

DEPARTMENT FOR ENVIRONMENTAL PROTECTION KENTUCKY DIVISION OF WATER SECTION 401 WATER QUALITY CERTIFICATION

PROJECT DESCRIPTION: Superstructure Replacement on Morris Fork Road over Burton Fork
Breathitt County, KY
KYTC Item No. 10-10000

The Sections 404 and 401 activities for this project have previously been permitted under the authority of the Department of the Army, Nationwide Section 404 Permit Number 14, *Linear Transportation Projects* (with additional *Kentucky Regional General Conditions*), and the Division of Section 401 Water General Water Quality Certification. For these authorized permits to be valid, the attached conditions must be followed. The contractor shall post a copy of this Nationwide Number 14 permit and General Water Quality Certification in a conspicuous location at the project site, with unencumbered public access, for the duration of construction and comply with the general conditions required.

Locations Impacting Water Quality

Station-Location	Description
Bridge ID: 013C00050N	The project will be a superstructure replacement of the existing Morris Fork Road Bridge over Burton Fork in Breathitt County. Deck, curb, and girders will be replaced, abutments patched and wingwalls extended with gabion baskets. A temporary stream crossing may be necessary. Project will not result in the loss of greater than 0.1 acre of waters of the U.S.; will not result in loss greater than 300 feet of ephemeral, intermittent, or perennial stream; and will not discharge to a special aquatic site.

Contract ID: 195037 Page 59 of 82

Kentucky Transportation Cabinet Project: 10-10000

This project involves work near and/or within Jurisdictional Waters of the United States as defined by the U. S. Army Corps of Engineers; therefore, requiring a Nationwide Number 14 General Section 404 permit. The Division of Water conditionally certified this General Permit. Importantly, one of those conditions regards the use of heavy equipment in any stream channel, or streambed. If there is need to cross the stream channel with heavy equipment, or conduct work within the stream channel, a work platform or temporary crossing, is authorized. This should be constructed with clean rock (preferably sandstone or granite east of a line stretching from the McCreary-Wayne County line to the southwest, northeasterly to Lewis-Greenup County line), and sufficient pipe to allow stream flow to continue, unimpeded (refer to the attached standard drawing for low-water crossings at end of the document). Other conditions may be found under the heading, *General Certification—Nationwide Permit # 14 Linear Transportation Projects*.

In order for this authorization to be valid, the attached conditions must be followed. The contractor shall post a copy of this Nationwide Number 14 Approval in a conspicuous location at the project site, for the duration of the construction, and comply with the general conditions as required.

To more readily expedite construction, the contractor may elect to alter the design, or perform the work in a manner different from what was originally proposed and specified. Prior to commencing such alternative work, the contractor shall obtain written permission from the Division of Construction and the Kentucky Transportation Cabinet, Division of Environmental Analysis. If such changes necessitate further permitting, then the contractor will be responsible for applying to the U. S. Army Corps of Engineers and the Kentucky Division of Water. A copy of any request to the Corps of Engineers or Division of Water to alter this proposal and subsequent responses shall be forwarded to the Division of Environmental Analysis, DA Permit Coordinator, for office records and for informational purposes.



MATTHEW G. BEVIN
GOVERNOR

CHARLES G. SNAVELY
SECRETARY

ENERGY AND ENVIRONMENT CABINET DEPARTMENT FOR ENVIRONMENTAL PROTECTION

R. BRUCE SCOTT

300 Sower Boulevard FRANKFORT, KENTUCKY 40601

General Certification--Nationwide Permit # 14 Linear Transportation Projects

This General Certification is issued March 19, 2017, in conformity with the requirements of Section 401 of the Clean Water Act of 1977, as amended (33 U.S.C. §1341), as well as Kentucky Statute KRS 224.16-050.

For this and all nationwide permits, the definition of surface water is as per 401 KAR 10:001 Chapter 10, Section 1(80): Surface Waters means those waters having well-defined banks and beds, either constantly or intermittently flowing; lakes and impounded waters; marshes and wetlands; and any subterranean waters flowing in well-defined channels and having a demonstrable hydrologic connection with the surface. Lagoons used for waste treatment and effluent ditches that are situated on property owned, leased, or under valid easement by a permitted discharger are not considered to be surface waters of the commonwealth.

Agricultural operations, as defined by KRS 224.71-100(1) conducting activities pursuant to KRS 224.71-100 (3), (4), (5), (6), or 10 are deemed to have certification if they are implementing an Agriculture Water Quality Plan pursuant to KRS 224.71-145.

For all other operations, the Commonwealth of Kentucky hereby certifies under Section 401 of the Clean Water Act (CWA) that it has reasonable assurances that applicable water quality standards under Kentucky Administrative Regulations Title 401, Chapter 10, established pursuant to Sections 301, 302, 304, 306 and 307 of the CWA, will not be violated for the activity covered under NATIONWIDE PERMIT 14, namely Linear Transportation Projects, provided that the following conditions are met:

- The activity will not occur within surface waters of the Commonwealth identified by the Kentucky Division of Water as Outstanding State or National Resource Water, Cold Water Aquatic Habitat, or Exceptional Waters.
- The activity will not occur within surface waters of the Commonwealth identified as perpetually-protected (e.g. deed restriction, conservation easement) mitigation sites.
- 3. The activity will impact less than 1/2 acre of wetland/marsh.



General Certification--Nationwide Permit # 14 Linear Transportation Projects Page 2

- 4. The activity will impact less than 300 linear feet of surface waters of the Commonwealth. Stream realignment greater than 100 feet and in-stream stormwater detention/retention basins are not covered under this general water quality certification.
- 5. For complete linear transportation projects, all impacts shall not exceed a cumulative length of 500 linear feet within each Hydrologic Unit Code (HUC) 14.
- 6. Any crossings must be constructed in a manner that does not impede natural water flow.
- 7. Stream impacts covered under this General Water Quality Certification and undertaken by those persons defined as an agricultural operation under the Agricultural Water Quality Act must be completed in compliance with the Kentucky Agricultural Water Quality Plan (KWQP).
- 8. The Kentucky Division of Water may require submission of a formal application for an individual certification for any project if the project has been determined to likely have a significant adverse effect upon water quality or degrade the waters of the Commonwealth so that existing uses of the water body or downstream waters are precluded.
- 9. Activities that do not meet the conditions of this General Water Quality Certification require an Individual Section 401 Water Quality Certification.
- 10. Activities qualifying for coverage under this General Water Quality Certification are subject to the following conditions:
 - Projects requiring in-stream stormwater detention/retention basins shall require individual water quality certifications.
 - Erosion and sedimentation pollution control plans and Best Management Practices must be designed, installed, and maintained in effective operating condition at all times during construction activities so that violations of state water quality standards do not occur (401 KAR 10:031 Section 2 and KRS 224.70-100).
 - Sediment and erosion control measures, such as check-dams constructed
 of any material, silt fencing, hay bales, etc., shall not be placed within
 surface waters of the Commonwealth, either temporarily or permanently,
 without prior approval by the Kentucky Division of Water's Water Quality
 Certification Section. If placement of sediment and erosion control
 measures in surface waters is unavoidable, design and placement of
 temporary erosion control measures shall not be conducted in such a
 manner that may result in instability of streams that are adjacent to,

General Certification--Nationwide Permit # 14 Linear Transportation Projects Page 3

upstream, or downstream of the structures. All sediment and erosion control devices shall be removed and the natural grade restored within the completion timeline of the activities.

- Measures shall be taken to prevent or control spills of fuels, lubricants, or other toxic materials used in construction from entering the watercourse.
- Removal of riparian vegetation in the utility line right-of-way shall be limited to that necessary for equipment access.
- To the maximum extent practicable, all in-stream work under this certification shall be performed under low-flow conditions.
- Heavy equipment, e.g. bulldozers, backhoes, draglines, etc., if required for this project, should not be used or operated within the stream channel. In those instances in which such in-stream work is unavoidable, then it shall be performed in such a manner and duration as to minimize turbidity and disturbance to substrates and bank or riparian vegetation.
- Any fill shall be of such composition that it will not adversely affect the biological, chemical, or physical properties of the receiving waters and/or cause violations of water quality standards. If rip-rap is utilized, it should be of such weight and size that bank stress or slump conditions will not be created because of its placement.
- If there are water supply intakes located downstream that may be affected by increased turbidity and suspended solids, the permittee shall notify the operator when such work will be done.
- Should evidence of stream pollution or jurisdictional wetland impairment and/or violations of water quality standards occur as a result of this activity (either from a spill or other forms of water pollution), the KDOW shall be notified immediately by calling (800) 928-2380.

Non-compliance with the conditions of this general certification or violation of Kentucky state water quality standards may result in civil penalties.

of Engineers JS Army Corps

Louisville District

2017 Nationwide Permit General Conditions

The following General Conditions must be followed in order for any authorization by NWP to be valid:

- Navigation. (a) No activity may cause more than a minimal adverse effect on
- authorized facilities in navigable waters of the United States. regulations or otherwise, must be installed and maintained at the permittee's expense on (b) Any safety lights and signals prescribed by the US Coast Guard, through
- authorized, or if, in the opinion of the Secretary of the Army or his authorized representative, removal or alteration. the United States. No claim shall be made against the United States on account of any such navigable waters, the permittee will be required, upon due notice from the Corps of Engineers, to said structure or work shall cause unreasonable obstruction to the free navigation of the States require the removal, relocation, or other alteration, of the structure or work herein remove, relocate, or alter the structural work or obstructions caused thereby, without expense to (c) The permittee understands and agrees that, if future operations by the United
- species that normally migrate through the area, unless the activity's primary purpose is to cycle movements of those species of aquatic life indigenous to the waterbody, including those movement of those aquatic species. culverted, bridged, or otherwise designed and constructed to maintain low flows to sustain the impound water. All permanent and temporary crossings of waterbodies shall be suitably 2. Aquatic Life Movements. No activity may substantially disrupt the necessary life
- spawning area are not authorized. through excavation, fill, or downstream smothering by substantial turbidity) of an important avoided to the maximum extent practicable. Activities that result in the physical destruction (e.g. Spawning Areas. Activities in spawning areas during spawning seasons must be
- as breeding areas for migratory birds must be avoided to the maximum extent practicable. Migratory Bird Breeding Areas. Activities in waters of the United States that serve
- 48, or is a shellfish seeding or habitat restoration activity authorized by NWP 27 unless the activity is directly related to a shellfish harvesting activity authorized by NWPs 4 and Shellfish Beds. No activity may occur in areas of concentrated shellfish populations
- pollutants in toxic amounts (see Section 307 of the Clean Water Act). bodies, asphalt, etc.). Material used for construction or discharged must be free from toxic 6. Suitable Material. No activity may use unsuitable material (e.g., trash, debris, car
- intake structures or adjacent bank stabilization. supply intake, except where the activity is for the repair or improvement of public water supply 7. Water Supply Intakes. No activity may occur in the proximity of a public water
- restricting its flow must be minimized to the maximum extent practicable. water, adverse effects to the aquatic system due to accelerating the passage of water, and/or 8. Adverse Effects From Impoundments. If the activity creates an impoundment of
- construction course, condition, capacity, and location of open waters must be maintained for and location of open waters if it benefits the aquatic environment (e.g., stream restoration or or manage high flows. The activity may alter the pre-construction course, condition, capacity, passage of normal or high flows, unless the primary purpose of the activity is to impound water constructed to withstand expected high flows. The activity must not restrict or impede the temporary and permanent road crossings, except as provided below. The activity must be each activity, including stream channelization, storm water management activities, and 9. Management of Water Flows. To the maximum extent practicable, the pre-
- approved state or local floodplain management requirements. 10. Fills Within 100-Year Floodplains. The activity must comply with applicable FEMA
- mats, or other measures must be taken to minimize soil disturbance 11. Equipment. Heavy equipment working in wetlands or mudflats must be placed on

- work within waters of the United States during periods of low-flow or no-flow, or during low tides. be permanently stabilized at the earliest practicable date. Permittees are encouraged to perform soil and other fills, as well as any work below the ordinary high water mark or high tide line, must must be used and maintained in effective operating condition during construction, and all exposed 12. Removal of Temporary Fills. Temporary fills must be removed in their entirety and Soil Erosion and Sediment Controls. Appropriate soil erosion and sediment controls
- revegetated, as appropriate 14. Proper Maintenance. Any authorized structure or fill shall be properly maintained

the affected areas returned to pre-construction elevations. The affected areas must be

- authorization. conditions, as well as any activity-specific conditions added by the district engineer to an NWP including maintenance to ensure public safety and compliance with applicable NWP general
- The same NWP cannot be used more than once for the same single and complete project. Single and Complete Project. The activity must be a single and complete project.
- Wild and Scenic River System, or in a river officially designated by Congress as a "study river" for possible inclusion in the system while the river is in an official study status, unless the appropriate the proposed activity will not adversely affect the Wild and Scenic River designation or study Federal agency with direct management responsibility for such river, has determined in writing that 16. <u>Wild and Scenic Rivers</u>. (a) No activity may occur in a component of the National
- will not adversely affect the Wild and Scenic River designation or study status. construction notification (see general condition 32). The district engineer will coordinate the PCN with the Federal agency with direct management responsibility for that river. The permittee shall inclusion in the system while the river is in an official study status, the permittee must submit a pre-River System, or in a river officially designated by Congress as a "study river" for possible management responsibility for that river has determined in writing that the proposed NWP activity not begin the NWP activity until notified by the district engineer that the Federal agency with direct (b) If a proposed NWP activity will occur in a component of the National Wild and Scenic
- Wildlife Service). Information on these rivers is also available at: http://www.rivers.gov (e.g., National Park Service, U.S. Forest Service, Bureau of Land Management, U.S. Fish and land management agency responsible for the designated Wild and Scenic River or study river (c) Information on Wild and Scenic Rivers may be obtained from the appropriate Federal
- tribal resources, or tribal lands. 17. Tribal Rights. No activity may impair tribal rights (including treaty rights), protected
- species. No activity is authorized under any NWP which "may affect" a listed species or critical habitat, unless section 7 consultation addressing the effects of the proposed activity has been a species proposed for such designation, as identified under the Federal Endangered Species Act directly or indirectly jeopardize the continued existence of a threatened or endangered species or that are caused by the NWP activity and are later in time, but still are reasonably certain to occur. completed. Direct effects are the immediate effects on the listed species and critical habitat caused by the NWP activity. Indirect effects are those effects on listed species and critical habitat (ESA), or which will directly or indirectly destroy or adversely modify the critical habitat of such 18. Endangered Species. (a) No activity is authorized under any NWP which is likely to
- appropriate documentation has been submitted. If the appropriate documentation has not been demonstrate compliance with those requirements. The district engineer will verify that the submitted, additional ESA section 7 consultation may be necessary for the activity and the respective federal agency would be responsible for fulfilling its obligation under section 7 of the Federal permittee must provide the district engineer with the appropriate documentation to requirements of the ESA. If pre-construction notification is required for the proposed activity, the (b) Federal agencies should follow their own procedures for complying with the

Contract ID: 195037 Page 64 of 82

- (c) Non-federal permittees must submit a pre-construction notification (PCN) to the district engineer if any listed species or designated critical habitat might be affected or is in the vicinity of the activity, or if the activity is located in designated critical habitat, and shall not begin work on the activity until notified by the district engineer that the requirements of the ESA have been satisfied and that the activity is authorized. For activities that might affect Federally-listed endangered or threatened species or designated critical habitat, the PCN must include the name(s) of the endangered or threatened species that might be affected by the proposed activity or that utilize the designated critical habitat that might be affected by the proposed activity or that utilize the designated critical habitat and will notify the non-Federal applicant of the Corps' determination within 45 days of receipt of a complete PCN. In cases where the non-Federal applicant has identified listed species or critical habitat that might be affected or is in the vicinity of the activity, and has so notified the Corps, the applicant shall not begin work until the Corps has provided notification the proposed activities will have "no effect" on listed species or critical habitat, or until Section 7 consultation has been completed. If the non-Federal applicant has not heard back from the Corps within 45 days, the applicant must still wait for notification from Corps.
- (d) As a result of formal or informal consultation with the USFWS or NMFS the district engineer may add species-specific permit conditions to the NWPs.
- (e) Authorization of an activity by a NWP does not authorize the "take" of a threatened or endangered species as defined under the ESA. In the absence of separate authorization (e.g., an ESA Section 10 Permit, a Biological Opinion with "incidental take" provisions, etc.) from the USFWS or the NMFS, the Endangered Species Act prohibits any person subject to the jurisdiction of the United States to take a listed species, where "take" means to harass, harm, pursue, hunt, shoot, wound, kill, trap, capture, or collect, or to attempt to engage in any such conduct. The word "harm" in the definition of "take" means an act which actually kills or injures wildlife. Such an act may include significant habitat modification or degradation where it actually kills or injures wildlife by significantly impairing essential behavioral patterns, including breeding, feeding or sheltering.
- (f) If the non-federal permittee has a valid ESA section 10(a)(1)(B) incidental take permit with an approved Habitat Conservation Plan for a project or a group of projects that includes the proposed NWP activity, the non-federal applicant should provide a copy of that ESA section 10(a)(1)(B) permit with the PCN required by paragraph (c) of this general condition. The district engineer will review the ESA section 10(a)(1)(B) permit, and if he or she determines that it covers the proposed NWP activity, including any incidental take of listed species that might occur as a result of conducting the proposed NWP activity, the district engineer does not need to conduct a separate section 7 consultation for the proposed NWP activity. The district engineer will notify the non-federal applicant within 45 days of receipt of a complete PCN whether the ESA section 10(a)(1)(B) permit covers the proposed NWP activity or whether additional ESA section 7 consultation is required.
- (g) Information on the location of threatened and endangered species and their critical habitat can be obtained directly from the offices of the USFWS and NMFS or their world wide web pages at http://www.fws.gov/ or http://www.fws.gov/ipac and http://www.nmfs.noaa.gov/pr/species/esa respectively.
- 19. <u>Migratory Birds and Bald and Golden Eagles</u>. The permittee is responsible for ensuring their action complies with the Migratory Bird Treaty Act and the Bald and Golden Eagle Protection Act. The permittee is responsible for contacting appropriate local office of the U.S. Fish and Wildliffe Service to determine applicable measures to reduce impacts to migratory birds or eagles, including whether "incidental take" permits are necessary and available under the Migratory Bird Treaty Act or Bald and Golden Eagle Protection Act for a particular activity.
- 20. <u>Historic Properties</u>. (a) In cases where the district engineer determines that the activity may have the potential to cause effects to properties listed, or eligible for listing, in the National Register of Historic Places, the activity is not authorized, until the requirements of Section 106 of the National Historic Preservation Act (NHPA) have been satisfied.

 (h) Endered normittees should follow their own procedures for complying with the
- (b) Federal permittees should follow their own procedures for complying with the requirements of Section 106 of the National Historic Preservation Act. If pre-construction notification is required for the proposed NWP activity, the Federal permittee must provide the district engineer with the appropriate documentation to demonstrate compliance with those

requirements. The district engineer will verify that the appropriate documentation has been submitted. If the appropriate documentation is not submitted, then additional consultation under section 106 may be necessary. The respective federal agency is responsible for fulfilling its obligation to comply with section 106.

- adverse effect, and adverse effect. Where the non-Federal applicant has identified historic determinations for the purposes of section 106 of the NHPA: no historic properties affected, no parties identified under 36 CFR 800.2(c) when he or she makes any of the following effect consultation is required when the district engineer determines that the activity has the potential to the potential to cause effects on historic properties (see 36 CFR 800.3(a)). Section 106 in the PCN and these identification efforts, the district engineer shall determine whether the proposed NWP activity has the potential to cause an effect on the historic properties. Section 106 Preservation Act. The district engineer shall make a reasonable and good faith effort to carry out current procedures for addressing the requirements of Section 106 of the National Historic on the location of or potential for the presence of historic properties can be sought from the State Historic Preservation Officer, Tribal Historic Preservation Officer, or designated tribal affected by the proposed activity or include a vicinity map indicating the location of the historic pre-construction notification must state which historic properties might have the potential to be consultation has been completed. the non-Federal applicant shall not begin the activity until notified by the district engineer either properties on which the activity might have the potential to cause effects and notified the Corps cause effects on historic properties. The district engineer will conduct consultation with consulting consultation is not required when the district engineer determines that the activity does not have appropriate identification efforts, which may include background research, consultation, oral 330.4(g)). When reviewing pre-construction notifications, district engineers will comply with the properties or the potential for the presence of historic properties. Assistance regarding information Register of Historic Places, including previously unidentified properties. For such activities, the engineer if the NWP activity might have the potential to cause effects to any historic properties that the activity has no potential to cause effects to historic properties or that NHPA section 106 history interviews, sample field investigation, and field survey. Based on the information submitted representative, as appropriate, and the National Register of Historic Places (see 33 CFR listed on, determined to be eligible for listing on, or potentially eligible for listing on the National (c) Non-federal permittees must submit a pre-construction notification to the district
- (d) For non-federal permittees, the district engineer will notify the prospective permittee within 45 days of receipt of a complete pre-construction notification whether NHPA section 106 consultation is required. If NHPA section 106 consultation is required, the district engineer will notify the non-Federal applicant that he or she cannot begin the activity until Section 106 consultation is completed. If the non-Federal applicant has not heard back from the Corps within 45 days, the applicant must still wait for notification from the Corps.
- (e) Prospective permittees should be aware that section 110k of the NHPA (54 U.S.C. 306113) prevents the Corps from granting a permit or other assistance to an applicant who, with intent to avoid the requirements of Section 106 of the NHPA, has intentionally significantly adversely affected a historic property to which the permit would relate, or having legal power to prevent it, allowed such significant adverse effect to occur, unless the Corps, after consultation with the Advisory Council on Historic Preservation (ACHP), determines that circumstances justify granting such assistance despite the adverse effect created or permitted by the applicant. If circumstances justify granting the assistance, the Corps is required to notify the ACHP and provide documentation specifying the circumstances, the degree of damage to the integrity of any historic properties affected, and proposed mitigation. This documentation must include any views obtained from the applicant, SHPO/THPO, appropriate Indian tribes if the undertaking occurs on or affects historic properties on tribal lands or affects properties of interest to those tribes, and other parties known to have a legitimate interest in the impacts to the activity on historic properties.

 21. Discovery of Previously Unknown Remains and Artifacts. If you discover any
- 21. <u>Discovery of Previously Unknown Remains and Artifacts</u>. If you discover any previously unknown historic, cultural or archeological remains and artifacts while accomplishing the activity authorized by this permit, you must immediately notify the district engineer of what you have found, and to the maximum extent practicable, avoid construction activities that may affect the remains and artifacts until the required coordination has been completed. The district engineer will initiate the Federal, Tribal and state coordination required to determine if the items or remains warrant recovery effort or if the site is eligible for listing in the National Register of Historic Places.

Contract ID: 195037 Page 65 of 82

- 22. <u>Designated Critical Resource Waters</u>. Critical resource waters include, NOAA-managed marine sanctuaries and marine monuments, and National Estuarine Research Reserves. The district engineer may designate, after notice and opportunity for public comment, additional waters officially designated by a state as having particular environmental or ecologica significance, such as outstanding national resource waters or state natural heritage sites. The district engineer may also designate additional critical resource waters after notice and opportunity for public comment.
- (a) Discharges of dredged or fill material into waters of the US are not authorized by NWPs 7, 12, 14, 16, 17, 21, 29, 31, 35, 39, 40, 42, 43, 44, 49, 50, 51, and 52 for any activity within, or directly affecting, critical resource waters, including wetlands adjacent to such waters.
- (b) For NWPs 3, 8, 10, 13, 15, 18, 19, 22, 23, 25, 27, 28, 30, 33, 34, 36, 37, 38, and 54, notification is required in accordance with general condition 32, for any activity proposed in the designated critical resource waters including wetlands adjacent to those waters. The district engineer may authorize activities under these NWPs only after it is determined that the impacts to the critical resource waters will be no more than minimal.
- 23. <u>Mitigation</u>. The district engineer will consider the following factors when determining appropriate and practicable mitigation necessary to ensure that the individual and cumulative adverse environmental effects are no more than minimal:
- (a) The activity must be designed and constructed to avoid and minimize adverse effects, both temporary and permanent, to waters of the United States to the maximum extent practicable at the project site (i.e., on site).
- (b) Mitigation in all its forms (avoiding, minimizing, rectifying, reducing, or compensating for resource losses) will be required to the extent necessary to ensure that the individual and cumulative adverse environmental effects are no more than minimal.
- (c) Compensatory mitigation at a minimum one-for-one ratio will be required for all wetland losses that exceed 1/10-acre and require pre-construction notification, unless the district engineer determines in writing that either some other form of mitigation would be more environmentally appropriate or the adverse effects of the proposed activity are minimal, and provides a project-specific waiver of this requirement. For wetland losses of 1/10-acre or less that require pre-construction notification, the district engineer may determine on a case-by-case basis that compensatory mitigation is required to ensure that the activity results in minimal adverse environmental effects.
- (d) For losses of streams or other open waters that require pre-construction notification, the district engineer may require compensatory mitigation to ensure that the activity results in no more than minimal adverse environmental effects. Compensatory mitigation for losses of streams should be provided, if practicable, through stream rehabilitation, enhancement, or preservation, since streams are difficult-to-replace resources (see 33 CFR 332.3(e)(3)).
- on what is best for the aquatic environmental on a watershed basis. In cases where riparian appropriate compensatory mitigation (e.g. riparian areas and/or wetlands compensation) based quality or habitat loss concerns. If it is not possible to restore or maintain/protect a riparian area on the both sides of a stream or if the waterbody is a lake or coastal waters. Then restoring or compensatory mitigation for wetland losses. areas are determined to be the most appropriate form of minimization or compensatory both wetlands and open waters exist on the project site, the district engineer will determine the maintaining/protecting a riparian area along a single bank or shoreline may be sufficient. Where but the district engineer may require slightly wider riparian areas to address documented water loss concerns. Normally, the riparian area will be 25 to 50 feet wide on each side of the stream, The width of the required riparian area will address documented water quality or aquatic habitat compensatory mitigation required. Restored riparian areas should consist of native species. cases, the restoration or maintenance/protection of riparian areas may be the only legal protection (e.g. conservation easements) of riparian areas next to open waters. In some waters will normally include a requirement for the restoration or enhancement, maintenance, and mitigation, the district engineer may waive or reduce the requirement to provide wetland (e) Compensatory mitigation plans for NWP activities in or near streams or other open
- (f) Compensatory mitigation projects provided to offset losses of aquatic resources must comply with the applicable provisions of 33 CFR part 332.

- (1) The prospective permittee is responsible for proposing an appropriate compensatory mitigation option if compensatory mitigation is necessary to ensure that the activity results in no more than minimal adverse environmental effects. For the NWPs, the preferred mechanism for providing compensatory mitigation is mitigation bank credits or in-lieu fee program credits (see 33 CFR 332.3(b)(2) and (3)). However, if an appropriate number and type of mitigation bank or in-lieu credits are not available at the time the PCN is submitted to the district engineer, the district engineer may approve the use of permittee-responsible mitigation if the use of mitigation bank or in-lieu fee program credits is not appropriate and practicable.
- (2) The amount of compensatory mitigation required by the district engineer must be sufficient to ensure that the authorized activity results in no more than minimal individual and cumulative adverse environmental effects (see 33 CFR 330.1(e)(3)). (See also 33 CFR 332.3(f).)
- (3) Since the likelihood of success is greater and the impacts to potentially valuable uplands are reduced, aquatic resource restoration should be the first compensatory mitigation option considered for permittee-responsible mitigation.
- (4) If permittee-responsible mitigation is the proposed option, the prospective permittee is responsible for submitting a mitigation plan. A conceptual or detailed mitigation plan may be used by the district engineer to make the decision on the NWP verification request, but a final mitigation plan that addresses the applicable requirements of 33 CFR 332.4(c)(2) through (14) must be approved by the district engineer before the permittee begins work in waters of the United States, unless the district engineer determines that prior approval of the final mitigation plan is not practicable or not necessary to ensure timely completion of the required compensatory mitigation (see 33 CFR 332.3(k)(3)).
- (5) If mitigation bank or in-lieu fee program credits are the proposed option, the mitigation plan only needs to address the baseline conditions at the impact site and the number of credits to be provided.
- (6) Compensatory mitigation requirements (e.g., resource type and amount to be provided as compensatory mitigation, site protection, ecological performance standards, monitoring requirements) may be addressed through conditions added to the NWP authorization instead of components of a compensatory mitigation plan.
- (g) Compensatory mitigation will not be used to increase the acreage losses allowed by the acreage limits of the NWPs. For example, if an NWP has an acreage limit of 1/2-acre, it cannot be used to authorize any project resulting in the loss of greater than 1/2-acre of waters of the United States, even if compensatory mitigation is provided that replaces or restores some of the lost waters. However, compensatory mitigation can and should be used, as necessary, to ensure that an NWP activity already meeting the established acreage limits also satisfies the minimal impact requirement for the NWPs.
- (h) Permittees may propose the use of mitigation banks, in-lieu fee programs, or separate permittee-responsible mitigation. When developing a compensatory mitigation proposal, the permittee must consider appropriate and practicable options consistent with the framework at 33 CFR 332.3(b). For activities resulting in the loss of marine or estuarine resources, permittee-responsible compensatory mitigation may be environmentally preferable if there are no mitigation banks or in-lieu fee programs in the area that have marine or estuarine credits available for sale or transfer to the permittee-responsible mitigation, the special conditions of the NWP verification must clearly indicate the party or parties responsible for the implementation and performance of the compensatory mitigation project, and, if required, its long-term management.
- (i) Where certain functions and services of waters of the United States are permanently adversely affected by a regulated activity, such as discharges of dredged or fill material into waters of the United States that will convert a forested or scrub-shrub wetland to a herbaceous wetland in a permanently maintained utility line right-of-way, mitigation may be required to reduce the adverse environmental effects of the activity to the no more than minimal level.
- 24. <u>Safety of Impoundment Structures</u>. To ensure that all impoundment structures are safely designed, the district engineer may require non-Federal applicants to demonstrate that the structures comply with established state dam safety criteria or have been designed by qualified persons. The district engineer may also require documentation that the design has been independently reviewed by similarly qualified persons, and appropriate modifications made to ensure safety.
- 25. Water Quality. Where States and authorized Tribes, or EPA where applicable, have not previously certified compliance of an NWP with CWA Section 401, individual 401 Water Quality

Contract ID: 195037 Page 66 of 82

> activity does not result in more than minimal degradation of water quality Certification must be obtained or waived (see 33 CFR 330.4(c)). The district engineer or State or Tribe may require additional water quality management measures to ensure that the authorized

- management requirements. measures to ensure that the authorized activity is consistent with state coastal zone must occur (see 33 CFR 330.4(d)). The district engineer or a State may require additional zone management consistency concurrence must be obtained, or a presumption of concurrence received a state coastal zone management consistency concurrence, an individual state coastal 26. Coastal Zone Management. In coastal states where an NWP has not previously
- and with any case specific conditions added by the Corps or by the state, Indian Tribe, or USEPA in its section 401 Water Quality Certification, or by the state in its Coastal Zone Management Act consistency determination. regional conditions that may have been added by the Division Engineer (see $33\ {\sf CFR}\ 330.4(e))$ 27. Regional and Case-By-Case Conditions. The activity must comply with any
- of waters of the United States for the total project cannot exceed 1/3-acre. specified acreage limit. For example, if a road crossing over tidal waters is constructed under and complete project is prohibited, except when the acreage loss of waters of the United States authorized by the NWPs does not exceed the acreage limit of the NWP with the highest NWP 14, with associated bank stabilization authorized by NWP 13, the maximum acreage loss Use of Multiple Nationwide Permits. The use of more than one NWP for a single
- conditions, have the transferee sign and date below." nationwide permit and the associated liabilities associated with compliance with its terms and will continue to be binding on the new owner(s) of the property. To validate the transfer of this transferred, the terms and conditions of this nationwide permit, including any special conditions, work authorized by this nationwide permit are still in existence at the time the property is letter, and the letter must contain the following statement and signature: "When the structures or to validate the transfer. A copy of the nationwide permit verification must be attached to the permit verification to the new owner by submitting a letter to the appropriate Corps district office associated with a nationwide permit verification, the permittee may transfer the nationwide 29. Transfer of Nationwide Permit Verifications. If the permittee sells the property

(Transferee)	

- standards, will be addressed separately by the district engineer. The Corps will provide the permittee the certification document with the NWP verification letter. The certification document activity and implementation of any required compensatory mitigation. The success of any required permittee-responsible mitigation, including the achievement of ecological performance from the Corps must provide a signed certification documenting completion of the authorized Compliance Certification. Each permittee who receives an NWP verification letter
- authorization, including any general, regional, or activity-specific conditions; (a) A statement that the authorized work was done in accordance with the NWP
- the appropriate number and resource type of credits; and include the documentation required by 33 CFR 332.3(I)(3) to confirm that the permittee secured fee program are used to satisfy the compensatory mitigation requirements, the certification must completed in accordance with the permit conditions. If credits from a mitigation bank or in-lieu (b) A statement that the implementation of any required compensatory mitigation was
- mitigation, whichever occurs later. of completion of the authorized activity or the implementation of any required compensatory The completed certification document must be submitted to the district engineer within 30 days (c) The signature of the permittee certifying the completion of the work and mitigation
- or temporarily or permanently occupy or use a U.S. Army Corps of Engineers (USACE) federally activity also requires permission from the Corps pursuant to 33 U.S.C. 408 because it will alter 31. Activities Affecting Structures or Works Built by the United States. If an NWP

a written NWP verification. section 408 permission to altar, occupy, or use the USACE project, and the district engineer issues Section 408 permission is not authorized by the NWP until the appropriate Corps office issues the authorized Civil Works project (a "USACE project"), the prospective permittee must submit a preconstruction notification. See paragraph (b)(10) of general condition 32. An activity that requires

- prospective permittee does not provide all of the requested information, then the district engineer additional information necessary to make the PCN complete only once. However, if the information necessary to make the PCN complete. As a general rule, district engineers will request complete within 30 calendar days of the date of receipt and, if the PCN is determined to be The prospective permittee shall not begin the activity until either:

 (1) He or she is notified in writing by the district engineer that the activity may proceed will notify the prospective permittee that the PCN is still incomplete and the PCN review process incomplete, notify the prospective permittee within that 30 day period to request the additional will not commence until all of the requested information has been received by the district engineer notification (PCN) as early as possible. The district engineer must determine if the PCN is NWP, the prospective permittee must notify the district engineer by submitting a pre-construction 32. Pre-Construction Notification (PCN). (a) Timing. Where required by the terms of the
- under the NWP with any special conditions imposed by the district or division engineer; or
- accordance with the procedure set forth in 33 CFR 330.5(d)(2) the permittee's right to proceed under the NWP may be modified, suspended, or revoked only in writing that an individual permit is required within 45 calendar days of receipt of a complete PCN written waiver to exceed specified limits of an NWP, the permittee may not begin the activity until 33 CFR 330.4(g)) has been completed. Also, work cannot begin under NWPs 21, 49, or 50 until effects" on historic properties, or that any consultation required under Section 7 of the Endangered Species Act (see 33 CFR 330.4(f)) and/or Section 106 of the National Historic Preservation (see notification from the Corps that there is "no effect" on listed species or "no potential to cause effects to historic properties, the permittee cannot begin the activity until receiving written engineer. However, if the permittee was required to notify the Corps pursuant to general condition the permittee cannot begin the activity until an individual permit has been obtained. Subsequently the district engineer issues the waiver. If the district or division engineer notifies the permittee in the permittee has received written approval from the Corps. If the proposed activity requires a the Corps pursuant to general condition 20 that the activity might have the potential to cause 18 that listed species or critical habitat might be affected or in the vicinity of the project, or to notify PCN and the prospective permittee has not received written notice from the district or division (2) 45 calendar days have passed from the district engineer's receipt of the complete
- the following information: (b) Contents of Pre-Construction Notification: The PCN must be in writing and include
- (1) Name, address and telephone numbers of the prospective permittee
- (2) Location of the proposed activity;(3) Identify the specific NWP or NWP(s) the prospective permittee wants to use to
- authorize the proposed activity;

aquatic sites, and other waters. Sketches should be provided when necessary to show that the the adverse environmental effects of the activity will be no more than minimal and to determine the used to authorize any part of the proposed project or any related activity, including other separate and any other NWP(s), regional general permit(s), or individual permit(s) used or intended to be wetlands, other special aquatic sites, and other waters expected to result from the NWP activity, in provided results in a quicker decision. Sketches should contain sufficient detail to provide an activity complies with the terms of the NWP. (Sketches usually clarify the project and when sites, and other water for each single and complete crossing of those wetlands, other special projects, the PCN must include the quantity of anticipated losses of wetlands, other special aquatic need for compensatory mitigation or other mitigation measures. For single and complete linear mitigation measures should be sufficiently detailed to allow the district engineer to determine that and distant crossings for linear projects that require Department of the Army authorization but do measures intended to reduce the adverse environmental effects caused by the proposed activity acres, linear feet, or other appropriate unit of measure; a description of any proposed mitigation adverse environmental effects the activity would cause, including the anticipated amount of loss of not require pre-construction notification. The description of the proposed activity and any proposed (4) A description of the proposed activity; the activity's purpose; direct and indirect

Contract ID: 195037 Page 67 of 82

> detailed engineering plans); illustrative description of the proposed activity (e.g., a conceptual plan), but do not need to be (5) The PCN must include a delineation of wetlands, other special aquatic sites, and

- especially if the project site is large or contains many wetlands, other special aquatic sites, and other waters. Furthermore, the 45 day period will not start until the delineation has been submitted to or completed by the Corps, as appropriate; and other waters on the project site, but there may be a delay if the Corps does the delineation the project site. Wetland delineations must be prepared in accordance with the current method required by the Corps. The permittee may ask the Corps to delineate the special aquatic sites other waters, such as lakes and ponds, and perennial, intermittent, and ephemeral streams,
- and a PCN is required, the prospective permittee must submit a statement describing how the alternative, the prospective permittee may submit a conceptual or detailed mitigation plan. no more than minimal and why compensatory mitigation should not be required. As an mitigation requirement will be satisfied, or explaining why the adverse environmental effects are (6) If the proposed activity will result in the loss of greater than 1/10-acre of wetlands
- pre-construction notification, Federal permittees must provide documentation demonstrating critical habitat that may be affected by the proposed activity. For any NWP activity that requires compliance with the Endangered Species Act; threatened species that might be affected by the proposed activity or utilize the designated habitat, for non-Federal applicants the PCN must include the name(s) of those endangered or be affected or is in the vicinity of the project, or if the project is located in designated critical (7) For non-federal permittees, if any listed species or designated critical habitat might
- effects to a historic property listed on, determined to be eligible for listing on, or potentially eligible for listing on, the National Register of Historic Places, the PCN must state which historic demonstrating compliance with Section 106 of the National Historic Preservation Act indicating the location of the historic property. Federal permittees must provide documentation property might have the potential to be affected by the proposed activity or include a vicinity map (8) For non-federal permittees, if the NWP activity might have the potential to cause
- Wild and Scenic River or the "study river" (see general condition 16); and inclusion in the system while the river is in an official study status, the PCN must identify the River System, or in a river officially designated by Congress as a "study river" for possible (9) For an activity that will occur in a component of the National Wild and Scenic
- a statement confirming that the project proponent has submitted a written request for section 408 permission from the Corps office having jurisdiction over that USACE project. Engineers federally authorized civil works project, the pre-construction notification must include because it will alter or temporarily or permanently occupy or use a U.S. Army Corps of (10) For an activity that requires permission from the Corps pursuant to 33 U.S.C. 408
- established tools and procedures for electronic submittals. may provide electronic files of PCNs and supporting materials if the district engineer has this general condition. A letter containing the required information may also be used. Applicants NWP PCN and must include all of the information required in paragraphs (b)(1) through (10) of ENG 4345) may be used, but the completed application form must clearly indicate that it is an (c) Form of PCN Notification: The standard individual permit application form (Form
- conditions of the NWPs and the need for mitigation to reduce the project's adverse environmental effects so that they are no more than minimal. Federal and state agencies conceming the proposed activity's compliance with the terms and (d) Agency Coordination: (1) The district engineer will consider any comments from
- preconstruction notification and result in the loss of greater than 1/2-acre of waters of the United States; (ii) NWP 21, 29, 39, 40, 42, 43, 44, 50, 51, and 52 activities that require pre-construction water line or ordinary high water mark. excess of 500 linear feet, or that extend into the waterbody more than 30 feet from the mean low discharges of dredged or fill material into special aquatic sites; and (iv) NWP 54 activities in activities in excess of 500 linear feet, fills greater than one cubic yard per running foot, or involve notification and will result in the loss of greater than 300 linear feet of stream bed; (iii) NWP 13 (2) Agency coordination is required for: (i) all NWP activities that require
- copy of the complete PCN to the appropriate Federal or state offices (FWS, state natural provide (e.g., via e-mail, facsimile transmission, overnight mail, or other expeditious manner) a (3) When agency coordination is required, the district engineer will immediately

in accordance with the procedures at 33 CFR 330.5. record associated with each pre-construction notification that the resource agencies' concerns were considered. For NWP 37, the emergency watershed protection and rehabilitation activity may proposed activity are no more than minimal. The district engineer will provide no response to the time frame concerning the proposed activity's compliance with the terms and conditions of the adverse environmental effects will be more than minimal. If so contacted by an agency, the district substantive, sites pecific comments. The comments must explain why the agency believes the received to decide whether the NWP 37 authorization should be modified, suspended, or revoked proceed immediately in cases where there is an unacceptable hazard to life or a significant loss of resource agency, except as provided below. The district engineer will indicate in the administrative NWPs, including the need for mitigation to ensure the net adverse environmental effects of the engineer will wait an additional 15 calendar days before making a decision on the pre-construction the district engineer via telephone, facsimile transmission, or e-mail that they intend to provide 37, these agencies will have 10 calendar days from the date the material is transmitted to notify resource or water quality agency, EPA, and, if appropriate, the NMFS). With the exception of NWP property or economic hardship will occur. The district engineer will consider any comments notification. The district engineer will fully consider agency comments received within the specified

- Stevens Fishery Conservation and Management Act Habitat conservation recommendations, as required by Section 305(b)(4)(B) of the Magnusonengineer will provide a response to NMFS within 30 calendar days of receipt of any Essential Fish (4) In cases of where the prospective permittee is not a Federal agency, the district
- copies of PCN notifications to expedite agency coordination. (5) Applicants are encouraged to provide the Corps with either electronic files or multiple
- and conditions of an NWP 1. District Engineers have authority to determine if an activity complies with the terms
- approvals, or authorizations required by law. NWPs do not obviate the need to obtain other federal, state, or local permits
- NWPs do not grant any property rights or exclusive privilege
- (see general condition 31). NWPs do not authorize any injury to the property or rights of others.
 NWPs do not authorize interference with any existing or proposed Federal project

<u>Terms for Nationwide Permit No. 14 – Linear Transportation Projects</u>

Activities required for crossings of waters of the United States associated with the construction, expansion, modification, or improvement of linear transportation projects (e.g., roads, highways, railways, trails, airport runways, and taxiways) in waters of the United States. For linear transportation projects in non-tidal waters, the discharge cannot cause the loss of greater than 1/2-acre of waters of the United States. For linear transportation projects in tidal waters, the discharge cannot cause the loss of greater than 1/3-acre of waters of the United States. Any stream channel modification, including bank stabilization, is limited to the minimum necessary to construct or protect the linear transportation project; such modifications must be in the immediate vicinity of the project.

This NWP also authorizes temporary structures, fills, and work, including the use of temporary mats, necessary to construct the linear transportation project. Appropriate measures must be taken to maintain normal downstream flows and minimize flooding to the maximum extent practicable, when temporary structures, work, and discharges, including cofferdams, are necessary for construction activities, access fills, or dewatering of construction sites. Temporary fills must consist of materials, and be placed in a manner, that will not be eroded by expected high flows. Temporary fills must be removed in their entirety and the affected areas returned to pre-construction elevations. The areas affected by temporary fills must be revegetated, as appropriate.

This NWP cannot be used to authorize non-linear features commonly associated with transportation projects, such as vehicle maintenance or storage buildings, parking lots, train stations, or aircraft hangars.

Notification: The permittee must submit a pre-construction notification to the district engineer prior to commencing the activity if: (1) the loss of waters of the United States exceeds 1/10-acre; or (2) there is a discharge in a special aquatic site, including wetlands. (See general condition 32.) (Authorities: Sections 10 and 404)

Note 1: For linear transportation projects crossing a single waterbody more than one time at separate and distant locations, or multiple waterbodies at separate and distant locations, each crossing is considered a single and complete project for purposes of NWP authorization. Linear transportation projects must comply with 33 CFR 330.6(d).

Note 2: Some discharges for the construction of farm roads or forest roads, or temporary roads for moving mining equipment, may qualify for an exemption under section 404(f) of the Clean Water Act (see 33 CFR 323.4).

Note 3: For NWP 14 activities that require pre-construction notification, the PCN must include any other NWP(s), regional general permit(s), or individual permit(s) used or intended to be used to authorize any part of the proposed project or any related activity, including other separate and distant crossings that require Department of the Army authorization but do not require pre-construction notification (see paragraph (b) of general condition 32). The district engineer will evaluate the PCN in accordance with Section D, "District Engineer's Decision." The district engineer may require mitigation to ensure that the authorized activity results in no more than minimal individual and cumulative adverse environmental effects (see general condition 23).

CAP Notes

The following notes are required to be fulfilled as part of the Contract

Parcel 10:

In addition, the parties agree as follows:

- Temporary Easement for construction will terminate two years after date that Deed of Conveyance is recorded, or upon completion of construction, whichever occurs first.
- The Temporary Diversion will be removed upon completion of the roadway and bridge construction. This includes removal of temporary embankment, traffic bound base, and aggregate.
- The existing asphalt, gravel, and grass will be restored per KYTC Standard Specifications.
- Restore ground, as close as possible, to the original contours of the existing ground.
- Place channel lining along restored stream slope once temporary diversion is removed.
- Contractor shall stake out the extents of the temporary easement, and the existing right of way lines on both sides of Morris Fork Road, and delineate each of these with temporary construction fencing before work begins. Neither state nor construction workers shall park vehicles or equipment on property outside of the temporary easement or existing right of way without first securing written permission from the property owners.
- If the roots of the sycamore tree, located near Station 11+75 LT, are damaged by the Contractor during construction of the Bridging Kentucky Project, to the extent that the tree will not survive, the Contractor shall remove the tree, and regrade the hole to match into the adjacent ground.
- Contractor is liable for any damages he/she caused to the private property during construction by
 encroaching beyond the existing or proposed right of way line and/or acquired temporary
 easement during construction of the Bridging Kentucky Project.

Parcel 11:

In addition, the parties agree as follows:

 Temporary Easement for construction will terminate two years after date that Deed of Conveyance document is recorded, or upon completion of construction, whichever occurs first.

Contract ID: 195037 Page 70 of 82

- The Temporary Diversion will be removed upon completion of the roadway and bridge construction. This includes removal of temporary embankment, traffic bound base, and aggregate.
- Maintain access on entrance during construction and restore entrance to its existing conditions after the completion of the roadway and bridge construction.
- The existing asphalt, gravel, and grass will be restored per KYTC Standard Specifications.
- Restore ground, as close as possible, to the original contours of the existing ground. Embankment shall be placed and compacted in accordance with the KYTC Standard Specifications.
- Place Gabion Baskets along edge of stream that was excavated for the construction of the temporary diversion.
- Contractor shall stake out the extents of the temporary easement and the existing right of
 way line along Morris Fork Road, and delineate each of these with temporary construction
 fencing before work begins. Neither state nor construction workers shall park vehicles or
 equipment on property outside of the temporary easement or existing right of way without
 first securing written permission from the property owners.

PART II SPECIFICATIONS AND STANDARD DRAWINGS

SPECIFICATIONS REFERENCE

Any reference in the plans or proposal to previous editions of the *Standard Specifications* for Road and Bridge Construction and Standard Drawings are superseded by Standard Specifications for Road and Bridge Construction, Edition of 2012 and Standard Drawings, Edition of 2016.

SUPPLEMENTAL SPECIFICATIONS

The contractor shall use the Supplemental Specifications that are effective at the time of letting. The Supplemental Specifications can be found at the following link:

http://transportation.ky.gov/Construction/Pages/Kentucky-Standard-Specifications.aspx

PART III

EMPLOYMENT, WAGE AND RECORD REQUIREMENTS

Contract ID: 195037 Page 75 of 82

TRANSPORTATION CABINET DEPARTMENT OF HIGHWAYS

LABOR AND WAGE REQUIREMENTS APPLICABLE TO OTHER THAN FEDERAL-AID SYSTEM PROJECTS

- I. Application
- II. Nondiscrimination of Employees (KRS 344)

I. APPLICATION

- 1. These contract provisions shall apply to all work performed on the contract by the contractor with his own organization and with the assistance of workmen under his immediate superintendence and to all work performed on the contract by piecework, station work or by subcontract. The contractor's organization shall be construed to include only workmen employed and paid directly by the contractor and equipment owned or rented by him, with or without operators.
- 2. The contractor shall insert in each of his subcontracts all of the stipulations contained in these Required Provisions and such other stipulations as may be required.
- 3. A breach of any of the stipulations contained in these Required Provisions may be grounds for termination of the contract.

II. NONDISCRIMINATION OF EMPLOYEES

AN ACT OF THE KENTUCKY GENERAL ASSEMBLY TO PREVENT DISCRIMINATION IN EMPLOYMENT KRS CHAPTER 344 EFFECTIVE JUNE 16, 1972

The contract on this project, in accordance with KRS Chapter 344, provides that during the performance of this contract, the contractor agrees as follows:

- 1. The contractor shall not fail or refuse to hire, or shall not discharge any individual, or otherwise discriminate against an individual with respect to his compensation, terms, conditions, or privileges of employment, because of such individual's race, color, religion, national origin, sex, disability or age (forty and above); or limit, segregate, or classify his employees in any way which would deprive or tend to deprive an individual of employment opportunities or otherwise adversely affect his status as an employee, because of such individual's race, color, religion, national origin, sex, disability or age forty (40) and over. The contractor agrees to post in conspicuous places, available to employees and applicants for employment, notices to be provided setting forth the provisions of this nondiscrimination clause.
- 2. The contractor shall not print or publish or cause to be printed or published a notice or advertisement relating to employment by such an employer or membership in or any classification or referral for employment by the employment agency, indicating any preference, limitation, specification, or discrimination, based on race, color, religion, national origin, sex, or age forty (40) and over, or because the person is a qualified individual with a disability, except that such a notice or advertisement may indicate a preference, limitation, or specification based on religion, national origin, sex, or age forty (40) and over, or because the person is a qualified individual with a disability, when religion, national origin, sex, or age forty (40) and over, or because the person is a qualified individual with a disability, is a bona fide occupational qualification for employment.

- 3. If the contractor is in control of apprenticeship or other training or retraining, including on-the-job training programs, he shall not discriminate against an individual because of his race, color, religion, national origin, sex, disability or age forty (40) and over, in admission to, or employment in any program established to provide apprenticeship or other training.
- 4. The contractor will send to each labor union or representative of workers with which he has a collective bargaining agreement or other contract or understanding, a notice to be provided advising the said labor union or workers' representative of the contractor's commitments under this section, and shall post copies of the notice in conspicuous places available to employees and applicants for employment. The contractor will take such action with respect to any subcontract or purchase order as the administrating agency may direct as a means of enforcing such provisions, including sanctions for non-compliance.

Revised: January 25, 2017

EXECUTIVE BRANCH CODE OF ETHICS

In the 1992 regular legislative session, the General Assembly passed and Governor Brereton Jones signed Senate Bill 63 (codified as KRS 11A), the Executive Branch Code of Ethics, which states, in part:

KRS 11A.040 (7) provides:

No present or former public servant shall, within six (6) months following termination of his office or employment, accept employment, compensation, or other economic benefit from any person or business that contracts or does business with, or is regulated by, the state in matters in which he was directly involved during the last thirty-six (36) months of his tenure. This provision shall not prohibit an individual from returning to the same business, firm, occupation, or profession in which he was involved prior to taking office or beginning his term of employment, or for which he received, prior to his state employment, a professional degree or license, provided that, for a period of six (6) months, he personally refrains from working on any matter in which he was directly involved during the last thirty-six (36) months of his tenure in state government. This subsection shall not prohibit the performance of ministerial functions, including but not limited to filing tax returns, filing applications for permits or licenses, or filing incorporation papers, nor shall it prohibit the former officer or public servant from receiving public funds disbursed through entitlement programs.

KRS 11A.040 (9) states:

A former public servant shall not represent a person or business before a state agency in a matter in which the former public servant was directly involved during the last thirty-six (36) months of his tenure, for a period of one (1) year after the latter of:

- a) The date of leaving office or termination of employment; or
- b) The date the term of office expires to which the public servant was elected.

This law is intended to promote public confidence in the integrity of state government and to declare as public policy the idea that state employees should view their work as a public trust and not as a way to obtain private benefits.

If you have worked for the executive branch of state government within the past six months, you may be subject to the law's prohibitions. The law's applicability may be different if you hold elected office or are contemplating representation of another before a state agency.

Also, if you are affiliated with a firm which does business with the state and which employs former state executive-branch employees, you should be aware that the law may apply to them.

In case of doubt, the law permits you to request an advisory opinion from the Executive Branch Ethics Commission, 3 Fountain Place, Frankfort, Kentucky 40601; telephone (502) 564-7954.

Revised: January 27, 2017

Kentucky Equal Employment Opportunity Act of 1978

The requirements of the Kentucky Equal Employment Opportunity Act of 1978 (KRS 45.560-45.640) shall apply to this Contract. The apparent low Bidder will be required to submit EEO forms to the Division of Construction Procurement, which will then forward to the Finance and Administration Cabinet for review and approval. No award will become effective until all forms are submitted and EEO/CC has certified compliance. The required EEO forms are as follows:

- EEO-1: Employer Information Report
- Affidavit of Intent to Comply
- Employee Data Sheet
- Subcontractor Report

These forms are available on the Finance and Administration's web page under *Vendor Information*, *Standard Attachments and General Terms* at the following address: https://www.eProcurement.ky.gov.

Bidders currently certified as being in compliance by the Finance and Administration Cabinet may submit a copy of their approval letter in lieu of the referenced EEO forms.

For questions or assistance please contact the Finance and Administration Cabinet by email at **finance.contractcompliance@ky.gov** or by phone at 502-564-2874.

EMPLOYEE RIGHTS UNDER THE FAIR LABOR STANDARDS ACT

THE UNITED STATES DEPARTMENT OF LABOR WAGE AND HOUR DIVISION

FEDERAL MINIMUM WAGE

\$7.25

BEGINNING JULY 24, 2009

OVERTIME PAY

At least $1\frac{1}{2}$ times your regular rate of pay for all hours worked over 40 in a workweek.

CHILD LABOR

An employee must be at least **16** years old to work in most non-farm jobs and at least **18** to work in non-farm jobs declared hazardous by the Secretary of Labor.

Youths **14** and **15** years old may work outside school hours in various non-manufacturing, non-mining, non-hazardous jobs under the following conditions:

No more than

- 3 hours on a school day or 18 hours in a school week;
- 8 hours on a non-school day or 40 hours in a non-school week.

Also, work may not begin before **7 a.m.** or end after **7 p.m.**, except from June 1 through Labor Day, when evening hours are extended to **9 p.m.** Different rules apply in agricultural employment.

TIP CREDIT

Employers of "tipped employees" must pay a cash wage of at least \$2.13 per hour if they claim a tip credit against their minimum wage obligation. If an employee's tips combined with the employer's cash wage of at least \$2.13 per hour do not equal the minimum hourly wage, the employer must make up the difference. Certain other conditions must also be met.

ENFORCEMENT

The Department of Labor may recover back wages either administratively or through court action, for the employees that have been underpaid in violation of the law. Violations may result in civil or criminal action.

Employers may be assessed civil money penalties of up to \$1,100 for each willful or repeated violation of the minimum wage or overtime pay provisions of the law and up to \$11,000 for each employee who is the subject of a violation of the Act's child labor provisions. In addition, a civil money penalty of up to \$50,000 may be assessed for each child labor violation that causes the death or serious injury of any minor employee, and such assessments may be doubled, up to \$100,000, when the violations are determined to be willful or repeated. The law also prohibits discriminating against or discharging workers who file a complaint or participate in any proceeding under the Act.

ADDITIONAL INFORMATION

- Certain occupations and establishments are exempt from the minimum wage and/or overtime pay provisions.
- Special provisions apply to workers in American Samoa and the Commonwealth of the Northern Mariana Islands.
- \bullet Some state laws provide greater employee protections; employers must comply with both.
- \bullet The law requires employers to display this poster where employees can readily see it.
- Employees under 20 years of age may be paid \$4.25 per hour during their first 90 consecutive calendar days of employment with an employer.
- Certain full-time students, student learners, apprentices, and workers with disabilities may be paid less than the minimum wage under special certificates issued by the Department of Labor.



Contract ID: 195037

Page 78 of 82

PART IV

INSURANCE

INSURANCE

The Contractor shall procure and maintain the following insurance in addition to the insurance required by law:

- 1) Commercial General Liability-Occurrence form not less than \$2,000,000 General aggregate, \$2,000,000 Products & Completed Aggregate, \$1,000,000 Personal & Advertising, \$1,000,000 each occurrence.
- 2) Automobile Liability- \$1,000,000 per accident
- 3) Employers Liability:
 - a) \$100,000 Each Accident Bodily Injury
 - b) \$500,000 Policy limit Bodily Injury by Disease
 - c) \$100,000 Each Employee Bodily Injury by Disease
- 4) The insurance required above must be evidenced by a Certificate of Insurance and this Certificate of Insurance must contain one of the following statements:
 - a) "policy contains no deductible clauses."
 - b) "policy contains _____ (amount) deductible property damage clause but company will pay claim and collect the deductible from the insured."
- 5) KENTUCKY WORKMEN'S COMPENSATION INSURANCE. The contractor shall furnish evidence of coverage of all his employees or give evidence of self-insurance by submitting a copy of a certificate issued by the Workmen's Compensation Board.

The cost of insurance is incidental to all contract items. All subcontractors must meet the same minimum insurance requirements.

PART V

BID ITEMS

195037

FD04 013 1233 000-001

PROPOSAL BID ITEMS

Contract ID: 195037 Page 82 of 82

Page 1 of 1

Report Date 12/26/18

Section: 0001 - PAVING

LINE	BID CODE	ALT	DESCRIPTION	QUANTITY	UNIT	UNIT PRIC	FP	AMOUNT
0010	03304		BRIDGE OVERLAY APPROACH PAVEMENT	242.00	SQYD		\$	
0020	08003		FOUNDATION PREPARATION	1.00	LS		\$	

Section: 0002 - ROADWAY

LINE	BID CODE	ALT	DESCRIPTION	QUANTITY	UNIT	UNIT PRIC	FP	AMOUNT
0030	00020		TRAFFIC BOUND BASE	134.00	TON		\$	
0040	00078		CRUSHED AGGREGATE SIZE NO 2	193.00	TON		\$	
0050	02484		CHANNEL LINING CLASS III	45.00	TON		\$	
0060	02545		CLEARING AND GRUBBING Clearing and Grubbing for Diversion and New Structure	1.00	LS		\$	
0070	02596		FABRIC-GEOTEXTILE TYPE I	90.00	SQYD		\$	
0800	02598		FABRIC-GEOTEXTILE TYPE III	630.00	SQYD		\$	
0090	02610		RETAINING WALL-GABION	182.00	CUYD		\$	
0100	02650		MAINTAIN & CONTROL TRAFFIC	1.00	LS		\$	
0110	02651		DIVERSIONS (BY-PASS DETOURS)	1.00	LS		\$	
0120	02726		STAKING	1.00	LS		\$	
0130	21415ND		EROSION CONTROL	1.00	LS		\$	

Section: 0003 - BRIDGE - OVER BURTON FORK

LINE	BID CODE	ALT	DESCRIPTION	QUANTITY	UNIT	UNIT PRIC	FP	AMOUNT
0140	02223		GRANULAR EMBANKMENT	28.00	CUYD		\$	
0150	02351		GUARDRAIL-STEEL W BEAM-S FACE	50.00	LF		\$	
0160	02355		GUARDRAIL-STEEL W BEAM-S FACE A	100.00	LF		\$	
0170	02360		GUARDRAIL TERMINAL SECTION NO 1	1.00	EACH		\$	
0180	02371		GUARDRAIL END TREATMENT TYPE 7	3.00	EACH		\$	
0190	02399		EXTRA LENGTH GUARDRAIL POST	32.00	EACH		\$	
0200	03250		WATERPROOFING MEMBRANE	50.00	SQYD		\$	
0210	08100		CONCRETE-CLASS A	2.50	CUYD		\$	
0220	08151		STEEL REINFORCEMENT-EPOXY COATED	500.00	LB		\$	
0230	08301		REMOVE SUPERSTRUCTURE	1.00	LS		\$	
0240	08613		PRECAST PC BOX BEAM B21-36	149.00	LF		\$	
0250	08801		GUARDRAIL-STEEL W BEAM-S FACE BR	60.00	LF		\$	
0260	23378EC		CONCRETE SEALING	472.00	SQFT		\$	
0270	23380EC		BEARING PADS	20.00	EACH		\$	

Section: 0004 - DEMOBILIZATION &/OR MOBILIZATION

LINE	BID CODE	ALT	DESCRIPTION	QUANTITY	,	UNIT	UNIT PRIC	FP	AMOUNT
0280	02569		DEMOBILIZATION	•	1.00	LS	3	\$	