SHIFT 2017 North Region Projects

SHIFT Regional Score

	County*	ltem # o	E -1 -1 -1 - 1 - 1 - 4	Project Type	Cost to Complete	Description	Score Max 100
1	Fayette	7 07 034 D0004	טו	MAJOR WIDENING	\$16,800,000	CAPACITY IMPROVEMENTS ON KY 4 (NEW CIRCLE RD) FROM TRADE CENTER DR TO WOODHILL DR.	89.2
2	Boone	6 06 008 B0025 2	1433.0 008-US-0025 -000 BMP: 5.085 EMP: 9.2	MAJOR WIDENING	\$47,800,000	IMPROVE MOBILITY AND REDUCE CONGESTION ON US 25 FROM WINNING COLORS DRIVE TO THE NORFOLK SOUTHERN RAILROAD CROSSING SOUTH OF KY 1829 (INDUSTRIAL ROAD); EXCLUDES GRADE SEPARATION AT KY 536.	85.8
3	Shelby	5 5-8511	106-KY-0053 -000 BMP: 6.064 EMP: 8.006	RECONSTRUCTION(O)	\$10,850,000	WIDEN KY-53 TO FOUR LANES FROM I-64 TO US-60. (08CCN)(10CCN)(12CCR)(14CCR)(16CCR)	85.7
4	Jefferson	5 5-323.01	056-KY-1931 -000 BMP: 0.54 EMP: 3.148	MAJOR WIDENING(O)	\$9,720,000	WIDEN GREENWOOD ROAD FROM GREENBELT HWY TO DIXIE HWY (US-31W) (3-LANE IMPROVEMENT) FROM MP 0.54 TO MP 3.148. (98CCR)(R-04DEOB)(04CCR)(BOP2006P)(10CCR)(12CCR)	85.1
5	Fayette	7 7-122.1	034-US-0025 -000 BMP: 18.264 EMP: 21.415	MAJOR WIDENING(O)	\$40,590,000	RECONSTRUCT/WIDEN US-25 FROM SPURR ROAD SOUTH OF I-75 TO 1400 FEET SOUTH OF IRONWORKS ROAD. (06CCN)(08CCR)(10CCR)(12CCR)(16CCR)	85.0
6	Jefferson	5 5-536	056-KY-1931 -000 BMP: 3.148 EMP: 4.887	MINOR WIDENING(O)	\$14,980,000	WIDEN KY 1931 FROM 2 TO 3 LANES FROM US 31W (DIXIE HWY) TO DOSS HIGH SCHOOL. (2014BOP)	84.9
7	Jefferson	5 05 056 D0155	56.00 056-KY-0155 -000 BMP: 4.4 EMP: 6.3	MINOR WIDENING	\$19,840,000	IMPROVE SAFETY, MOBILITY FOR ALL MODES, AND PROVIDE BETTER ACCESS ALONG KY 155 FROM KY 148 TO I-265 NEAR POPE LICK PARK.	83.9

^{*}Project scored location. Projects were mapped to one county and route for scoring. Actual project location may include more than one county or multiple routes.



	County*	District	Item # or Project ID	Evaluated Route*	Project Type	Cost to Complete	Description	Score Max 100
8	Bullitt	5	5-150.5	015-KY-0044 -000 BMP: 22.8 EMP: 23.25	RECONSTRUCTION(O)	\$5,560,000	SECTION 5 - FROM US 31EX TO US 31E BYPASS. (2008BOPC).	83.6
1	Bullitt	5	5-150.02	015-KY-0044 -000 BMP: 13.1 EMP: 15.1	RECONSTRUCTION(O)	\$35,470,000	SECTION -1 FROM I-65 TO CHIMNEY ROCK DRIVE.(06CCN)	83.2
0	Madison	7	7-251.4	076-US-0025 -000 BMP: 11.903 EMP: 14.883	MAJOR WIDENING(O)	\$15,000,000	PRIORITY SECTION II & III: WIDEN US-25 FROM US 421 TO PUMPKIN RUN.(SEE 7-251.10 FOR SEC III UTIL & CONST) (2006BOPC)(08CCR)(10CCR)(12CCR)(14CCR)	82.7
1	Jefferson	5 0	5 056 D1747 7.00	056-KY-1747 -000 BMP: 10.5 EMP: 11.995	CONGESTION MIT	\$3,440,000	REDUCE CONGESTION AND IMPROVE SAFETY ALONG KY 1747 (HURSTBOURNE PARKWAY) FROM STONY BROOK DRIVE TO I-64.	81.1
2	Boone	6 06	5 008 D0236 31.00	0 008-KY-0236 -000 BMP: 0 EMP: 1.594	MAJOR WIDENING	\$22,000,000	IMPROVE SAFETY AND REDUCE CONGESTION ALONG KY 236 (DONALDSON ROAD) FROM KY 842 (HOUSTON ROAD) TO KY 3076 (MINEOLA PIKE), INCLUDING MULTI-MODES.	80.1
3	Garrard	7	7-196.3	040-US-0027 -000 BMP: 5.199 EMP: 10.331	RELOCATION(O)	\$77,370,000	RECONSTRUCT US 27 FROM WEST LANCASTER BYPASS TO KY 34. (2006BOPC) (16CCN)	79.4
4	Jessamine	7	7-430	057-US-0027 -000 BMP: 10.87 EMP: 15.278	SAFETY(P)	\$29,780,000	ACCESS MANAGEMENT ON NICHOLASVILLE ROAD BETWEEN NICHOLASVILLE AND MAN-O-WAR BLVD. (14CCR)	78.9



	County*	District	Item # or Project ID	Evaluated Route*	Project Type	Cost to Complete	Description	Score Max 100
15	Bullitt	5	5-8509	015-KY-0245 -000 BMP: 4.425 EMP: 6.415	MINOR WIDENING(O)	\$12,640,000	WIDEN KY-245 FROM BERNHEIM FOREST TO THE COMMUNITY COLLEGE. (08CCN)(10CCR)(14CCR)(16CCR)	78.8
16	Kenton	6 00	6 059 D1303 6.00	059-KY-1303 -000 BMP: 5.01 EMP: 6.248	CONGESTION MIT	\$14,500,000	IMPROVE SAFETY AND REDUCE CONGESTION ALONG KY 1303 (TURKEYFOOT RD) FROM DUDLEY RD TO US 25 (DIXIE HWY); INCLUDE MULTI-MODAL NEEDS.	78.6
17	Jefferson	5	5-8203	056-KY-1819 -000 BMP: 6.9 EMP: 8.1	RECONSTRUCTION(O)	\$2,700,000	RECONSTRUCT BILLTOWN ROAD FROM NORTH OF COLONNADES PLACE TO SOUTH OF EASUM ROAD. (04CCN)(06CCN)(08CCR)(10CCR)(12CCR)	77.3
18	Kenton	6	6-162.1	059-KY-1303 -000 BMP: 0 EMP: 1.1	RECONSTRUCTION(O)	\$18,030,000	RECONSTRUCT KY 1303 FROM KY 536 (MP 0.000) TO BEECHGROVE ELEMENTARY (MP 1.100) (PRIORITY SECTION 1). DESIGN PHASE UNDER PARENT NO. 6-162.01. (2012BOP)(16CCR)	77.2
.9	Boone	6 0	6 008 C0000 2.00	008-US-0042 -000 BMP: 12.508 EMP: 13.489	NEW ROUTE	\$18,500,000	PROVIDE EAST-WEST CONNECTIVITY AND IMPROVED MOBILITY FROM KY 237 (PLEASANT VALLEY ROAD) THRU KY 842 (HOPEFUL CHURCH ROAD) TO MALL ROAD/I-75 INTERCHANGE; INCLUDE MULTI-MODES.	75.9
20	Jefferson	5 0!	5 056 D0061 1.00	056-KY-0061 -000 BMP: 1.395 EMP: 8.4	RECONSTRUCTION	\$26,400,000	IMPROVE SAFETY, REDUCE CONGESTION, AND IMPROVE MULTI-MODAL TRANSPORTATION OPTIONS ALONG KY 61 FROM COMMERCE CROSSINGS DR (BMP 1.395) TO BRIDEN AVENUE (EMP 8.400) INCLUDING THE I-264 (WATTERSON EXPRESSWAY) AND I-265 (GENE SNYDER FREEWAY) INTERCHANGES.	75.8
21	Kenton	6	6-8307.1	059-KY-1501 -000 BMP: 0 EMP: 1.032	RECONSTRUCTION(O)	\$8,010,000	RECONSTRUCT HANDS PIKE (KY 1501) FROM KY 17 TO CRYSTAL LAKE DRIVE.(12CCR)(14CCR)(16CCR)	75.5



	County*	District	Item # or Project ID	Evaluated Route*	Project Type	Cost to Complete	Description	Max 100
22	Jefferson	5	5-21.2	056-I -0265 -000 BMP: 23.3 EMP: 26.5	I-CHANGE RECONST(O)	\$112,910,000	COMPLETE RECONSTRUCTION OF THE I-265/I-64 INTERCHANGE: ELIMINATE REMAINING CLOVERLEAF RAMPS AND CONSTRUCT REMAINING FULLY DIRECTIONAL RAMPS. (2006BOPC)	75.2
23	Jefferson	5 05	056 D1065 49.00	056-KY-1065 -000 BMP: 0 EMP: 2.514	MINOR WIDENING	\$26,220,000	IMPROVE SAFETY, ACCESS, AND MOBILITY FOR ALL MODES ALONG KY 1065 (OUTER LOOP) FROM KY 907 (3RD STREET ROAD) TO KY 1020 (NATIONAL TURNPIKE).	75.1
24	Shelby	5	5-8713	106-US-0060 -000 BMP: 11.5 EMP: 12.878	RECONSTRUCTION(O)	\$2,170,000	CONSTRUCT A THIRD LANE ON US-60 FROM THE MASONIC HOME TO ROCKET LANE. (12CCN)(14CCR)	75.1
25	Kenton	6	6-162.4	059-KY-0536 -000 BMP: 2.542 EMP: 4.062	RECONSTRUCTION(O)	\$34,790,000	RECONSTRUCT KY 536 FROM WILLIAMSWOOD ROAD/CALVARY DRIVE (MP 2.542) TO KY 17 (MP 4.476) (PRIORITY SECTION 3). D PHASE WILL BE DONE UNDER PARENT NO. 6-162.01. (2012BOP)	74.3
26	Kenton	6 060	059 D0017 138.00	059-KY-0017 -000 BMP: 18.15 EMP: 18.65	CONGESTION MIT	\$4,500,000	IMPROVE SAFETY AND REDUCE CONGESTION ON KY 17 AT THE I-275 INTERCHANGE.	73.8
27	Fayette	7	7-412	034-US-0027 -000 BMP: 8.324 EMP: 8.45	RECONSTRUCTION(O)	\$16,460,000	REPLACE L&N RAILROAD BRIDGE OVERPASS (MP 8.378), IMPROVE DRAINAGE AND TYPICAL SECTION ON US 27 (NORTH BROADWAY)(12CCR)(14CCR)(16CCR)	73.7
28	Bourbon	7	7-8705	009-US-0460 -000 BMP: 1.394 EMP: 7.696	RECONSTRUCTION(O)	\$18,030,000	RECONSTRUCT US 460 FROM RUSSELL CAVE ROAD TO US 27 BYPASS IN PARIS; MP 1.394 TO MP 7.696.(12CCN)(14CCR)(16CCR)	73.6

^{*}Project scored location. Projects were mapped to one county and route for scoring. Actual project location may include more than one county or multiple routes.



								Score
	County*	District	Item # or Project ID	Evaluated Route*	Project Type	Cost to Complete	Description	Max 100
29	Kenton	6	6-162.2	059-KY-0536 -000 BMP: 0 EMP: 1.061	RECONSTRUCTION(O)	\$14,490,000	RECONSTRUCT KY 536 FROM THE EAST END OF THE NS RAILROAD BRIDGE (B91)(MP 14.363 IN BOONE) TO KY 1303 (MP 1.061). (16CCN)	73.4
30	Fayette	7	7-8902	034-KY-1927 -000 BMP: 0 EMP: 1.145	NEW ROUTE(O)	\$19,880,000	EXTEND THE EXISTING 4-LANE ON LIBERTY ROAD FROM GRAFTONS MILL LANE (MP 1.145) TO NEW CIRCLE ROAD (MP 0.0) AND IMPROVE INTERSECTION WITH NEW CIRCLE ROAD. (16CCN)	73.2
31	Woodford	7	7-8905	120-US-0060 -000 BMP: 9.38 EMP: 9.7	RECONSTRUCTION(O)	\$1,950,000	ACCESS MANAGEMENT IMPROVEMENTS ON US 60 FROM LEXINGTON ROAD AT WOODFORD FEED TO MARSAILLES DRIVE (MP 9.38 TO MP 9.70).(16CCN)	72.0
32	Jefferson	5	5-353	056-CR-1006C -000 BMP: 0.457 EMP: 1.232	MINOR WIDENING(O)	\$8,060,000	ENGLISH STATION ROAD IN LOUISVILLE; WIDEN TO 3 LANES FROM AVOCA ROAD TO WEST AIKEN ROAD.(FUNDING SUBJECT TO FISCAL CONSTRAINT PENDING MPO TIP).	71.8
33	Woodford	7	07 120 D0169 2.00	120-KY-0169 -000 BMP: 0 EMP: 3	RECONSTRUCTION	\$13,300,000	RECONSTRUCT KY 169 FROM 0.54MI N OF CLEAR CREEK RD IN JESSAMINE COUNTY TO 0.879MI N OF KY 1967 IN WOODFORD COUNTY.	71.5
34	Jefferson	5	5-247.1	056-KY-1450 -000 BMP: 1.873 EMP: 3.542	MAJOR WIDENING(O)	\$10,000,000	WIDEN BLUE LICK ROAD FROM SNYDER FREEWAY NORTH TO KY-61 (LOU T.I.P.) (SECTION 2) (RU-04DEOB)(08CCR)(12CCR)(16CCR)	71.1
35	Jessamine	7	7-414	057-KY-1980 -000 BMP: 0 EMP: 3.205	SAFETY(P)	\$29,460,000	IMPROVE ROADWAY GEOMETRICS, TYPICAL SECTION, AND ROADWAY HAZARDS ON KY 1980 (BRANNON RD) FROM US 68 (HARRODSBURG RD) TO US 27 (NICHOLASVILLE RD)(12CCR)	70.7

^{*}Project scored location. Projects were mapped to one county and route for scoring. Actual project location may include more than one county or multiple routes.



SHIFT
Regional
Score
Max 100

	County*	District	Item # or Project ID	Evaluated Route*	Project Type	Cost to Complete	Description	Max 100
36	Anderson	7 07 0	03 B0062 3.00 E	003-US-0062 -000 BMP: 20.54 EMP: 22.813	RECONSTRUCTION	\$19,800,000	IMPROVE US 62 (VERSAILLES RD) FROM HILLTOP DR TO WEST END OF BRIDGE OVER KENTUCKY RIVER AT TYRONE.	70.3
37	Henry	5	5-8300	052-KY-0146 -000 BMP: 2.169 EMP: 6.8	RECONSTRUCTION(O)	\$13,860,000	MAJOR RECONSTRUCTION OF KY-146 BETWEEN NEW CASTLE AT US-421 AND PENDLETON AT KY-153. SEGMENT 1: PENDLETON ROAD (KY 153) TO LOST CREEK (1/2 MILE EAST OF SAFETY KLEEN ENTRANCE). MILE POINT 2.1 TO MILE POINT 6.8. (06CCN)(08CCR)(10CCR)(12CCR)(14CCR)	69.7
38	Bullitt	5	5-150.4	015-KY-0044 -000 BMP: 21 EMP: 22.8	RECONSTRUCTION(O)	\$35,970,000	SECTION 4 - FROM ARMSTRONG LANE TO US 31EX. (2008BOPC)	69.7
39	Carroll	6 06 02	21 B0042 93.00	021-US-0042 -000 BMP: 13.2 EMP: 16.5	MAJOR WIDENING	\$33,000,000	IMPROVE SAFETY AND MOBILITY AND ADDRESS GEOMETRIC DEFICIENCIES ALONG US 42 FROM THE WESTERN CITY LIMIT OF GHENT TO THE GALLATIN COUNTY LINE.	68.8
40	Boyle	7 07 01	1 D0052 20.10	011-KY-0052 -000 BMP: 1.586 EMP: 3.773	MAJOR WIDENING	\$13,500,000	RECONSTRUCT KY 52 FROM KY 1805 (GOGGIN LN) TO KY 590.	68.8
41	Jefferson	5 05 05	66 D0907 46.00	056-KY-0907 -000 BMP: 0 EMP: 6.31	MAJOR WIDENING	\$104,760,000	IMPROVE SAFETY AND REDUCE CONGESTION ALONG KY 907 (VALLEY STATION ROAD/3RD STREET ROAD) FROM US 31W (DIXIE HIGHWAY) TO KY 1865 (NEW CUT ROAD) INCLUDING BICYCLE AND PEDESTRIAN MODES.	68.6



	County*	Distric	Item # or Project ID	Evaluated Route*	Project Type	Cost to Complete	Description	Max 100
42	Montgomery	7	7-8810	087-US-0060 -000 BMP: 2.007 EMP: 4.311	MAJOR WIDENING(O)	\$11,800,000	WIDEN EXISTING PAVEMENT AND IMPROVE VERTICAL AND HORIZONTAL CURVES FROM EXISTING MOUNT STERLING BYPASS (KY 686) TO 500' W OF BENTBROOK SUBDIVISION. ADD FULL WIDTH SHOULDERS & A CENTER TURNING LANE IN CONGESTION AREAS FROM MP 2.2 TO 4.311.(14CCN)(16CCR)	68.4
43	Montgomery	7	7-250.1	087-US-0460 -000 BMP: 18.2 EMP: 19.6	RECONSTRUCTION(O)	\$9,450,000	RECONSTRUCT US 460 AT LUCKY STOP HILL. (12CCR)	67.9
44	Bullitt	5	5-391.2	015-KY-0480 -000 BMP: 2.01 EMP: 2.84	RECONSTRUCTION(O)	\$6,240,000	WIDEN CEDAR GROVE ROAD (KY 480) FROM CEDAR GROVE ELEMENTARY SCHOOL TO VALLEY VIEW DRIVE. (12CCR)(14CCR) (SEE 5-391.3 FOR INTERCHANGE IMPROVEMENTS)	67.9
45	Jefferson	5	5-378.1 E	056-I -0065 -000 BMP: 135.827 EMP: 136.543	RECONSTRUCTION(O)	\$3,130,000	EXTEND/RECONSTRUCT I-65 SB RAMP TO BROOK STREET (FUNDING SUBJECT TO FISCAL CONSTRAINT PENDING MPO TIP)	67.8
46	Boone	6	06 008 A0075 1.00	008-I -0075 -000 BMP: 171 EMP: 171.8	CONGESTION MIT	\$24,000,000	REDUCE CONGESTION AND IMPROVE TRAFFIC MOBILITY AT THE INTERCHANGE OF I-75 AND KY 14 IN WALTON.	67.4
47	Scott	7	07 105 B0025 8.00	105-US-0025 -000 BMP: 8.827 EMP: 14.975	RECONSTRUCTION	\$33,750,000	RECONSTRUCT US25 FROM CHERRY BLOSSOM WAY (KY 620) TO DOUBLE CULVERT RD (KY 620).	67.3
48	Jessamine	7	7-915	057-US-0068 -000 BMP: 4.1 EMP: 4.8	SAFETY(P)	\$1,730,000	RECONSTRUCT INTERSECTION OF KY 29 NORTH OF WILMORE.(16CCR)	67.1

^{*}Project scored location. Projects were mapped to one county and route for scoring. Actual project location may include more than one county or multiple routes.



	County*	Distric	Item # or t Project ID	Evaluated Route*	Project Type	Cost to Complete	Description	Score Max 100
49	Jessamine	7	7-87.2	057-US-0027X -000 BMP: 0 EMP: 2.4	NEW ROUTE(O)	\$15,600,000	EAST NICHOLASVILLE BYPASS SECTION IA FROM 50 FEET SOUTH OF KY 39 TO 125 FEET NORTH OF KY 169.	67.0
50	Madison	7	7-192.2	076-US-0025X -000 BMP: 0 EMP: 3.654	NEW ROUTE(O)	\$24,250,000	CONSTRUCT 4-LANE BEREA BYPASS SECTION 2; FROM 150' EAST OF US-25, SE TO KY-21. (2004BOPC)(08CCR)(12CCR)	66.8
51	Boone	6	06 008 D3076 36.00	008-KY-3076 -000 BMP: 0 EMP: 1.05	MAJOR WIDENING	\$14,250,000	IMPROVE FREIGHT MOBILITY AND REDUCE CONGESTION ON KY 3076 (MINEOLA PIKE) FROM KY 236 TO I-275, INCLUDES MULTI-MODES.	66.8
52	Jessamine	7	7-87.3	057-US-0027X -000 BMP: 2.4 EMP: 3.8	NEW ROUTE(O)	\$38,000,000	EAST NICHOLASVILLE BYPASS SECTION IB FROM 125 FEET NORTH OF KY 169 TO END OF PROJECT AT TIE-IN TO WEST BYPASS. THIS INCLUDES THE INTERCHANGE AT US 27 NORTH OF NICHOLASVILLE. (14CCR)	66.7
53	Jessamine	7	7-87.5	057-US-0027X -000 BMP: 0 EMP: 2.3	NEW ROUTE(O)	Awarded	EAST NICHOLASVILLE BYPASS SECTION II; FROM KY-39, EXTENDING SOUTHWESTERLY TO US-27 SOUTH OF NICHOLASVILLE. (SEE 7-8305.00 FOR D PHASE.)(2000BOP)(12CCR)(16CCR)	66.6
54	Clark	7	7-8401	025-KY-0627 -000 BMP: 6.3 EMP: 8.1	NEW ROUTE(O)	\$37,500,000	EXTEND THE WINCHESTER EAST BYPASS (KY 1958) FROM IRVINE ROAD (KY 89) TO KY 627 SOUTH OF WINCHESTER. (08CCN)(10CCR)	65.9
55	Boone	6	06 008 D3060 2.00	008-KY-3060 -000 BMP: 0 EMP: 2.726	MAJOR WIDENING	\$35,000,000	IMPROVE SAFETY & MOBILITY, AND ADDRESS GEOMETRIC DEFICIENCIES ALONG KY 3060 (FROGTOWN RD.) FROM US 42 TO US 25 (DIXIE HWY); INCLUDE MULTI-MODES.	65.3

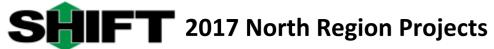
^{*}Project scored location. Projects were mapped to one county and route for scoring. Actual project location may include more than one county or multiple routes.



SHIFT
Regional
Score
Max 100

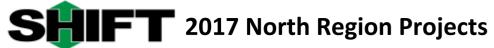
		lton # ou					Score	
	County*	District	Item # or Project ID	Evaluated Route*	Project Type	Cost to Complete	Description	Max 100
56	Madison	7	7-235	076-KY-0052 -000 BMP: 1.17 EMP: 4.019	RECONSTRUCTION(O)	\$28,320,000	RELOCATE AND/OR REALIGN KY-52 FROM WALLACE MILL ROAD TO INTERSTATE 75 AT THE DUNCANNON ROAD INTERCHANGE. (02CCR)(12CCN)(14CCR) (DESIGN/BUILD)(16CCR)	65.2
57	Boone	6	6-18	008-I -0075 -000 BMP: 175.217 EMP: 175.622	I-CHANGE RECONST(O)	\$96,920,000	RECONSTRUCT THE KY-338 (RICHWOOD ROAD) INTERCHANGE. (FUNDING FOR IMR SHOWN UNDER 6-14.01) (10CCR)(12CCR)(14CCR)(16CCR)	65.1
58	Bracken	6	6-8311	012-KY-1159 -000 BMP: 0.85 EMP: 4.355	RECONSTRUCTION(O)	Awarded	RECONSTRUCT KY-1159 FROM BROOKSVILLE TO KY-9/AA HIGHWAY. (06CCN) (10CCR)(12CCR) (16CCR)	65.0
59	Kenton	6 00	6 059 D0016 148	3.20 059-KY-0016 -000 BMP: 5.537 EMP: 9.269	MAJOR WIDENING	\$44,500,000	IMPROVE SAFETY AND REDUCE CONGESTION ALONG KY 16 (TAYLOR MILL RD) FROM KY 2047 (SENOUR RD) TO KY 536 (HARRIS PIKE); INCLUDE MULTI-MODAL NEEDS.	64.7
60	Scott	7	7-8907	105-KY-0227 -000 BMP: 2.98 EMP: 3.34	RECONSTRUCTION(O)	\$200,000	RECONSTRUCT KY-227 FROM MP 2.98 TO MP 3.34 TO IMPROVE HORIZONTAL CURVE. (16CCN)(AR/W)	64.4
61	Jefferson	5	5-478.3	056-US-0031W -000 BMP: 9.749 EMP: 11.65	SAFETY(P)	\$7,300,000	IMPROVE DIXIE HIGHWAY BETWEEN GREENWOOD ROAD (KY 1931) AND STONESTREET ROAD (CR 1003). (14CCN)	64.3
62	Bullitt	5	5-391.3	015-KY-0480 -000 BMP: 0.8 EMP: 1.3	RECONSTRUCTION(O)	\$5,970,000	IMPROVEMENTS TO THE I-65/KY 480 INTERCHANGE INCLUDING RAMP IMPROVEMENTS AND TURNING LANES. (12CCR)(14CCR)(2014BOP)(16CCR)	63.8

^{*}Project scored location. Projects were mapped to one county and route for scoring. Actual project location may include more than one county or multiple routes.



	County*	District	Item # or Project ID	Evaluated Route*	Project Type	Cost to Complete	Description	Max 100
63	Owen	6	6-198 BI	094-KY-0022 -000 MP: 11.315 EMP: 16.057	RECONSTRUCTION(O)	\$7,000,000	RECONSTRUCT KY-22 AT KY-227 AT END OF NEW CONSTRUCTION TO 0.4 MILE EAST OF KY 845 SOUTH. (06CCR)(08CCN)(12CCR)(14CCR)	63.7
64	Grant	6 06	041 D0022 102.00	041-KY-0022 -000 BMP: 0.63 EMP: 6.671	MINOR WIDENING	\$60,000,000	IMPROVE SAFETY AND MOBILITY AND ADDRESS GEOMETRIC DEFICIENCIES ALONG KY 22 FROM KY 1993 (LAWRENCEVILLE ROAD) TO BATON ROUGE ROAD. (SECTION A3 MAY 2004 PROGRAMMING STUDY)	63.6
65	Oldham	5	5-441.01	093-US-0042 -000 BMP: 0 EMP: 0.942	RECONSTRUCTION(O)	\$5,320,000	RECONSTRUCT US-42 FROM THE JEFFERSON/OLDHAM COUNTY LINE TO RIDGEMOOR DRIVE. (2004BOPC) (FUNDING SUBJECT TO FISCAL CONSTRAINT PENDING MPO TIP).	63.4
66	Grant	6 06	041 D0022 103.00 B	041-KY-0022 -000 MP: 6.671 EMP: 10.748	MINOR WIDENING	\$40,000,000	IMPROVE SAFETY AND MOBILITY AND ADDRESS GEOMETRIC DEFICIENCIES ALONG KY 22 FROM BATON ROUGE ROAD TO KY 467 (WARSAW ROAD). (SECTION A4 MAY 2004 PROGRAMMING STUDY)	63.1
67	Bullitt	5	5-347.51 B	015-KY-0044 -000 MP: 23.25 EMP: 24.157	RECONSTRUCTION(O)	\$12,180,000	KY-44 SECTION 1 FROM US 31E EASTWARD TO PARKLAND TR/WINNING COLORS DRIVE. (2008 BOPC)	63.0
68	Jefferson	5	5-8810 E	056-KY-1931 -000 BMP: 4.887 EMP: 5.486	MINOR WIDENING(O)	\$11,290,000	THREE LANE WIDENING ALONG KY-1931 FROM THE DOSS HIGH SCHOOL ENTRANCE TO PALATKA ROAD, INCLUDING INTERSECTION IMPROVEMENTS WITH PALATKA ROAD AND TURN LANES. (14CCN)	62.7
69	Bourbon	7 07	7 009 B0460 8.00	009-US-0460 -000 BMP: 0 EMP: 1.394	RECONSTRUCTION	\$28,950,000	RECONSTRUCT US 460 FROM I-75 IN SCOTT COUNTY TO KY 353 (RUSSELL CAVE RD) IN BOURBON COUNTY.	62.6

^{*}Project scored location. Projects were mapped to one county and route for scoring. Actual project location may include more than one county or multiple routes.



	County*	District	Item # or Project ID	Evaluated Route*	Project Type	Cost to Complete	Description	Score Max 100
70	Harrison	6	6-8707	049-US-0062 -000 BMP: 11.9 EMP: 12.3	RECONSTRUCTION(O)	Awarded	RECONSTRUCT U2 62 FROM MP 11.9 TO MP 12.3.(12CCN)(14CCR)	60.4
71	Boone	6	6-351.45	008-US-0025 -000 BMP: 8.468 EMP: 8.842	MINOR WIDENING(O)	\$1,100,000	MINOR WIDENING AND CONSTRUCT A SOUTHBOUND LEFT TURN LANE ON DRY RIDGE-FLORENCE ROAD AT MUBEA.	60.1
72	Owen	6	6-8702	094-KY-0022 -000 BMP: 16.057 EMP: 18.56	MAJOR WIDENING(O)	\$1,850,000	WIDEN KY 22 FROM INTERSECTION WITH KY 845 TO THE OWEN/GRANT COUNTY LINE.(12CCN)(14CCR)(16CCR)	59.9
73	Spencer	5	5-8954	108-KY-0155 -000 BMP: 0 EMP: 4.247	RECONSTRUCTION(O)	\$19,240,000	CONSTRUCT A 2+1 ROAD ON KY 55/155 (TAYLORSVILLE ROAD) IN SPENCER COUNTY AND KY 155 (TAYLORSVILLE LAKE ROAD) IN JEFFERSON COUNTY BY ADDING A CONTINUOUS THIRD LANE THAT SERVES AS AN ALTERNATING PASSING LANE.(16CCN)	59.6
74	Boone	6 0	06 008 D0020 13.60	008-KY-0020 -000 BMP: 14.525 EMP: 16.62	MAJOR WIDENING	\$22,300,000	IMPROVE SAFETY AND MOBILITY ALONG KY 20 (PETERSBURG ROAD) FROM GRAVES ROAD TO KY 237.	58.9
75	Madison	7	7-8403	076-KY-0627 -000 BMP: 0.073 EMP: 0.193	MAJOR WIDENING(O)	\$10,000,000	RECONSTRUCT AND WIDEN THE KY-627 BRIDGE OVER I-75 TO FIVE LANES TO IMPROVE TRAFFIC CONGESTION AND IMPROVE SAFETY. (INCLUDES 7-8400) (B40)(08CCN)(10CCR)(14CCR)(16CCR)	58.4
76	Gallatin	6 (06 039 B0042 1.00	039-US-0042 -000 BMP: 0 EMP: 3.325	MINOR WIDENING	\$31,000,000	IMPROVE SAFETY AND MOBILITY ON US 42 FROM THE CARROLL COUNTY LINE TO KY 1039.	58.4

^{*}Project scored location. Projects were mapped to one county and route for scoring. Actual project location may include more than one county or multiple routes.



	County*	District	Item # or Project ID	Evaluated Route*	Project Type	Cost to Complete	Description	Max 100
77	Jefferson	5 05	056 E9999 302.00	056-KY-1932 -000 BMP: 3.7 EMP: 3.9	RECONSTRUCTION	\$3,280,000	LANE ADDITIONS TO BRECKENRIDGE LANE SOUTH OF DUTCHMANS LANE; DUTCHMANS PARKWAY LANE WEST OF BRECKENRIDGE LANE; DUTCHMANS LANE EAST OF BRECKENRIDGE AND I-264 RAMP WIDENING FROM SOUTHBOUND BRECKENRIDGE LANE TO I-264W. ENTRANCE MODIFICATIONS TO EAST SIDE OF	58.2
78	Scott	7	7-102.5	105-KY-0032 -000 BMP: 0 EMP: 3.216	BYPASS(O)	\$15,000,000	GEORGETOWN NORTHWEST BYPASS; FROM KY-32, EAST TO I-75. (04CCR)(2004BOPC)(SEE 7-102.01 FOR "HPP" COMPONENT)(10CCR)(12CCR)(16CCR)	57.7
79	Jefferson	5	5-808	056-KY-0155 -000 BMP: 4.4 EMP: 5	DESIGN ENGINEERING(O)	\$2,130,000	SAFETY PROJECT FOR RECONSTRUCTION OF TAYLORSVILLE ROAD AND SOUTH POPE LICK ROAD INTERSECTION AND BRIDGE OVER POPE LICK CREEK. (2016BOP)	57.5
80	Jefferson	5	5-8952 B	056-US-0060 -000 MP: 14.718 EMP: 15.114	MINOR WIDENING(O)	\$2,080,000	WIDEN US 60 TO THREE LANES FROM EASTWOOD CUTOFF (MP 14.7) TO ROCKCREST WAY (MP 15.1). (16CCN)	55.8
81	Campbell	6	6-8105.02	019-KY-1998 -000 BMP: 0 EMP: 1.73	NEW ROUTE(O)	\$10,840,000	TRANSPORTATION IMPROVEMENTS TO AA-I-275 CONNECTOR, CAMPBELL COUNTY. (2005HPP-KY166)(SEE 6-8105.00 FOR "KYD" COMPONENT)	55.1
82	Campbell	6	6-8105.03	019-KY-1998 -000 BMP: 0 EMP: 1.73	NEW ROUTE(O)	\$1,740,000	CONSTRUCT NEW TECHNOLOGY TRIANGLE ACCESS ROAD, CAMPBELL COUNTY, KENTUCKY. (2005HPP-KY126)(2006BOPC).(10CCR)	55.1

^{*}Project scored location. Projects were mapped to one county and route for scoring. Actual project location may include more than one county or multiple routes.



	County*	District	Item # or Project ID	Evaluated Route*	Project Type	Cost to Complete	Description	Score Max 100
83	Campbell	6	6-8105.01	019-KY-1998 -000 BMP: 0 EMP: 1.73	NEW ROUTE(O)	\$6,650,000	TRANSPORTATION IMPROVEMENTS TO AA-I-275 CONNECTOR, CAMPBELL COUNTY. (2005HPP-KY155)(SEE 6-8105.00 FOR "KYD" COMPONENT)(06CCR)(10CCR)	55.1
84	Campbell	6	6-8105.06	019-KY-1998 -000 BMP: 0 EMP: 1.73	NEW ROUTE(O)	\$15,530,000	TRANSPORTATION IMPROVMENTS TO AA-I-275; CONSTRUCT A NEW CONNECTOR RD FROM THE AA HWY (KY 9) TO THE END OF NEW CONSTRUCTION JUST SOUTH OF JOHN'S HILL RD (KY 2345). (SECTION 2) (2005HPP-KY166) (SEE 6-8105.00 FOR "KYD" COMPONENT)	55.1
85	Garrard	7 0	7 040 D0052 1.00	040-KY-0052 -000 BMP: 0 EMP: 1.53	MAJOR WIDENING	\$27,750,000	IMPROVE SAFETY ON KY 52 FROM KY 590 IN BOYLE COUNTY TO MARTIN LANE IN GARRARD COUNTY.	54.5
86	Kenton	6	6-162.3	059-KY-0536 -000 BMP: 1.061 EMP: 2.542	RECONSTRUCTION(O)	\$21,880,000	RECONSTRUCT KY 536 FROM KY 1303 (MP 1.061) TO WILLIAMSWOOD ROAD/CALVERY DRIVE (MP 2.542) (PRIORITY SECTION 4). D PHASE WILL BE DONE UNDER PARENT NO. 6-162.01. (2012BOP)	54.0
87	Jefferson	5 0!	5 056 D2049 1.00	056-KY-2049 -000 BMP: 0.516 EMP: 1.72	CONGESTION MIT	\$9,170,000	REDUCE CONGESTION AND IMPROVE SAFETY ON CRUMS LANE FROM I-264 UNDERPASS TO US 31W. WIDEN KY 2049 TO 3 LANES FROM CHEVIOT DRIVE TO US 31W. IMPROVE PEDESTRIAN FACILITIES, CONSIDER BIKE LANE, PROVIDE ACCESS MANAGEMENT AND SAFETY IMPROVEMENTS FROM I-264 UND	53.6
88	Fayette	7	7-593.03	034-US-0027 -000 BMP: 5.6 EMP: 6.2	NEW ROUTE(O)	\$250,000	NEWTOWN PIKE EXTENSION FROM WEST MAIN ST. TO SOUTH LIMESTONE ST. IN LEXINGTON. (ADDITIONAL FUNDING FOR DESIGN FOR CLT)(05KYD-KY095)	52.5



	County*	District	Item # or Project ID	Evaluated Route*	Project Type	Cost to Complete	Description	Score Max 100
89	Fayette	7	7-593.3	034-US-0027 -000 BMP: 5.6 EMP: 6.2	NEW ROUTE(O)	\$32,700,000	NEWTOWN PIKE EXTENSION - PRIORITY 4: FROM EXISTING NEWTOWN PIKE & PATTERSON TO SOUTH LIMESTONE. (PHASE III - SCOTT STREET CONNECTOR)(14CCR)(16CCR)	52.5
90	Campbell	6	6-8706	019-US-0027 -000 BMP: 0 EMP: 1.9	MAJOR WIDENING(O)	\$5,000,000	RECONSTRUCT US-27 FROM BUTLER IN PENDLETON COUNTY TO SOUTH OF KY-154 IN CAMPBELL COUNTY (MP 17.9 PENDLETON COUNTY TO MP 1.9 CAMPBELL COUNTY).(12CCN)(14CCR)	52.4
91	Oldham	5	5-234	093-KY-0393 -000 BMP: 5.13 EMP: 5.868	MAJOR WIDENING(O)	\$12,470,000	KY-393 RECONSTRUCT FROM 140FEET SOUTH OF RAILROAD CROSSING (CSX) EXTENDING NORTHWEST TOWARDS KY 146 ENDING AT STATION 12+00 (DESIGN UNDER 5-230.00). (CONSTRUCTION SEQ.#2)	52.1
92	Jefferson	5 05	5 056 D1931 47.00	056-KY-1931 -000 BMP: 5.477 EMP: 7.702	MAJOR WIDENING	\$29,710,000	WIDEN KY 1931 (MANSLICK ROAD) FROM 2 TO 3 LANES FROM KY 1931 (ST. ANDREWS CHURCH ROAD) TO I-264 (HENRY WATTERSON EXPRESSWAY). TO INCLUDE BICYCLE AND PEDESTRIAN FACILITIES.	51.8
93	Fayette	7 0	07 034 E9999 7.20	034-CS-3016 -000 BMP: 2.904 EMP: 3.876	MAJOR WIDENING	\$19,500,000	ALUMNI DRIVE - MAJOR WIDENING FROM EDGEWATER DR TO MAN O WAR BLVD IN LEXINGTON	51.7
94	Fayette	7 0	07 034 E9999 9.10 E	034-CS-4524 -000 BMP: 11.823 EMP: 15.241	MAJOR WIDENING	\$53,500,000	MAN O'WAR BLVD - RELIEVE CONGESTION AND IMPROVE THE LEVEL OF SAFETY FROM CS 3016 (ALUMNI DR) TO THE I-75 INTERCHANGE. WIDEN TO 6-LANES, ADD BIKE LANE OR SHARED USE PATH, AND IMPROVE TRANSIT.	51.6
95	Jefferson	5	5-371.1	056-KY-0022 -000 BMP: 1.432 EMP: 1.789	SAFETY(P)	\$1,740,000	RECONSTRUCT KY-22 AT SPRINGCREST DRIVE. (06CCN) (2004BOPC)(14CCR)(EMERGENCY CULVERT REPLACEMENT AWARDED UNDER 5-371.12)	51.1



SHIFT
Regional
Score
Max 100

		Item # or					Score
	County*	District Project ID	Evaluated Route*	Project Type	Cost to Complete	Description	Max 100
96	Fayette	7 07 034 B0068 140	0.10 034-US-0068 -000 BMP: 5.095 EMP: 6.193	CONGESTION MIT	\$3,700,000	SOUTH BROADWAY (US 68): FROM US 25 (MAIN ST.) TO MASON HEADLEY RD. IN LEXINGTON - ACCESS MANAGEMENT; OPERATIONAL IMPROVEMENTS, AND MULTIMODAL IMPROVEMENTS.	50.6
97	Jefferson	5 05 056 D1065 50	.00 056-KY-1065 -000 BMP: 10.009 EMP: 11.858	MINOR WIDENING	\$16,660,000	WIDEN KY 1065 (BEULAH CHURCH ROAD) FROM 2 TO 3 LANES (3RD LANE WILL BE A CENTER TURN LANE) FROM KY 864 (FEGENBUSH LANE) TO US 31E (BARDSTOWN ROAD). TO INCLUDE ACCOMODATIONS FOR BICYCLISTS AND PEDESTRIANS.	50.3
98	Franklin	5 5-97.5	037-US-0060 -000 BMP: 2.78 EMP: 3.913	MAJOR WIDENING(O)	\$12,950,000	WIDEN US 60 FROM JUST EAST OF THE EXISTING BRIDGE OVER SOUTH BENSON CREEK (B97) TO JUST WEST OF VICKY WAY, WEST OF FRANKFORT, KY.(04CCN)(10CCR)	50.3
99	Jefferson	5 05 056 A0065 31.	.00 056-I -0065 -000 BMP: 135.4 EMP: 135.6	CONGESTION MIT	\$680,000	I-65/1ST STREET/LIBERTY STREET TRANSPORTATION SYSTEM MANAGEMENT/TRANSPORTATION DEMAND MANAGEMENT OPERATIONAL IMPROVEMENTS SOUTHBOUND ON RAMP AND INTERSECTION.	50.3
100	Jefferson	5 5-373	056-KY-1819 -000	RECONSTRUCTION(O)	\$15,280,000	RECONSTRUCT AND WIDEN WATTERSON TRAIL FROM	
			BMP: 10.795 EMP: 12.811	(1)	, ,, ,,,,,,,,	PLANTSIDE DRIVE TO BLANKENBAKER ROAD. (98CCR)	49.3
101	Madison	7 07 076 D0052 98.	.00 076-KY-0052 -000 BMP: 16.334 EMP: 22.707	RECONSTRUCTION	\$49,500,000	RECONSTRUCT KY 52 FROM KY 374 (CHARLIE NORRIS RD) TO DROWNING CREEK BRIDGE #033B00017N AT ESTILL CL.	49.2
102	Spencer	5 5-8955	108-KY-0044 -000 BMP: 0.28 EMP: 0.44	SAFETY(P)	\$1,560,000	IMPROVE SAFETY AND ADDRESS GEOMETRIC DEFICIENCIES ALONG KY 44 NEAR DUTCHMAN CREEK ROAD. (16CCN)	48.9

^{*}Project scored location. Projects were mapped to one county and route for scoring. Actual project location may include more than one county or multiple routes.



SHIFT
Regional
Score
Max 100

	County*	Item # or District Project ID	Evaluated Route*	Project Type	Cost to Complete	Description	Max 100
103	Bullitt	5 05 015 D0044 300.00	015-KY-0044 -000 BMP: 0 EMP: 12.215	RECONSTRUCTION	\$105,250,000	RECONSTRUCT KY 44 FROM US 31 W (DIXIE HIGHWAY) TO KY 61 (PRESTON HIGHWAY)IN SHEPHERDSVILLE	48.2
104	Jefferson	5 5-122 I	056-KY-1065 -000 BMP: 9.944 EMP: 10.009	SAFETY(P)	Awarded	MAJOR REVISION OF THE INTERSECTION LOCATED AT THE OUTER LOOP, FEGENBUSH LANE, AND BEULAH CHURCH ROAD. TURN LANE TO BE COMPLETED BY TRANSPORTATION CABINET PER AGREEMENT. (04CCN)(08CCR)(10CCR)(12CCR)	48.0
105	Fayette	7 07 034 B0060 64.10	034-US-0060 -000 BMP: 5 EMP: 7.53	MINOR WIDENING	\$14,880,000	MODERNIZE ROADWAY, WITH WIDENING, TURN LANES, SAFETY IMPROVEMENTS AT INTERSECTIONS, TO INCORPORATE AND INCLUDE BICYCLE, PEDESTRIAN, AND TRANSIT FACILITIES ON US 60 (VERSAILLES ROAD) FROM VILEY ROAD TO WEST END OF NORFOLK SOUTHERN RAILROAD BRIDGE.	47.8
106	Henry	5 5-8300.1	052-KY-0146 -000 BMP: 6.8 EMP: 9.8	RECONSTRUCTION(O)	\$12,850,000	MAJOR RECONSTRUCTION OF KY-146 BETWEEN NEW CASTLE AT US-421 AND PENDLETON AT KY-153. SEGMENT 2:LOST CREEK (1/2 MILE EAST OF SAFETY KLEEN ENTRANCE) TO MAIN STREET (US 421/KY 55). MILE POINT 6.8 TO MILE POINT 9.8.(12CCN)(14CCR)	47.3
107	Montgomery	7 07 087 B0460 114.00	087-US-0460 -000 BMP: 8.528 EMP: 9.428	MAJOR WIDENING	\$9,250,000	MAJOR WIDENING FROM CARDINAL LN. TO HIGH ST. IN MT. STERLING	47.3
108	Jefferson	5 05 056 D0155 55.00	056-KY-0155 -000 BMP: 6.3 EMP: 9.35	MAJOR WIDENING	\$24,300,000	WIDEN KY-155 FROM 2 TO 5 LANES (CENTER TURN LANE) FROM WATTERSON TRAIL TO I-265, INCLUDING ACCOMMODATIONS FOR ALL MODES.	46.9



	County*	Distric	Item # or t Project ID	Evaluated Route*	Project Type	Cost to Complete	Description	Score Max 100
109	Mercer	7	7-417	084-CS-1237 -000 BMP: 0 EMP: 0.341	SPOT IMPROVEMENTS(O)	\$4,370,000	IMPROVE SYSTEM MOBILITY ALONG MOBERLY ROAD FROM KY 390 TO KY 1989 IN NORTHWEST HARRODSBURG. (12CCR)	46.3
110	Fayette	7	07 034 D1425 1.00	034-KY-1425 -000 BMP: 0 EMP: 1.429	MAJOR WIDENING	\$9,420,000	MAJOR WIDENING OF KY 1425 (MAN O' WAR BLVD) FROM I-75 TO US 60 (WINCHESTER RD).	46.2
111	Jefferson	5	5-371.13	056-KY-0022 -000 BMP: 2.537 EMP: 2.937	SAFETY(P)	\$1,320,000	RECONSTRUCT KY-22 AT GOOSE CREEK ROAD. (06CCN) (2004BOPC)(14CCR)	46.2
112	Campbell	6	06 019 B0027 62.30 E	019-US-0027 -000 BMP: 21.209 EMP: 21.463	RECONSTRUCTION	\$20,000,000	IMPROVE SAFETY & MOBILITY AND SLOPE STABILITY ISSUES ALONG US 27 FROM KY 1892 TO KY 1120, INCLUDING MULTI-MODAL NEEDS.	45.9
113	Fayette	7	07 034 D1968 64.00	034-KY-1968 -000 BMP: 3.873 EMP: 6.019	MAJOR WIDENING	\$11,500,000	PARKERS MILL RD - MAJOR WIDENING FROM VERSAILLES RD TO MAN-O-WAR BLVD IN LEXINGTON	45.8
114	Montgomery	7	7-8818	087-KY-0686 -000 BMP: 3.506 EMP: 6.333	MAJOR WIDENING(O)	\$9,140,000	WIDEN EXISTING BYPASS FROM 2 LANES TO 4 LANES FROM US 460 TO US 60. IMPROVE CAPACITY AND SAFETY IMPROVEMENTS ALONG KY-713 INTERSECTION. ADD TURNING LANES WHERE APPROPRIATE. INCLUDE MULTI-USE TRAILWAY ALONG ROUTE. (14CCN)	45.4
115	Jefferson	5	05 056 D1747 61.40	056-KY-1747 -000 BMP: 7.4 EMP: 11.1	MAJOR WIDENING	\$25,000,000	WIDEN KY 1747 (HURSTBOURNE PARKWAY) FROM 4 TO 6 LANES WITH A CENTER TURNING LANE FROM US 31E (BARDSTOWN ROAD) TO KY 155 (TAYLORSVILLE ROAD). TO INCLUDE ACOMODATIONS FOR BICYCLISTS AND PEDESTRIANS.	45.3

^{*}Project scored location. Projects were mapped to one county and route for scoring. Actual project location may include more than one county or multiple routes.



	County*	District	Item # or Project ID	Evaluated Route*	Project Type	Cost to Complete	Description	Max 100
116	Jefferson	5	5-972	056-US-0042 -000 BMP: 9.628 EMP: 10.548	SAFETY-HAZARD ELIM(P)	\$13,930,000	US 42 SAFETY IMPROVEMENTS FROM HARRODS CREEK BRIDGE TO RIVER ROAD.(10CCR)	45.1
117	Oldham	5	5-444	093-KY-0053 -000 BMP: 6.488 EMP: 7.137	CONGESTION MITIGTN(O)	\$2,520,000	ACCESS MANAGEMENT AND INTERSECTION/SIGNAL IMPROVEMENTS TO PROVIDE CONGESTION RELIEF ON KY-53 FROM DOWNTOWN LAGRANGE TO I-71. (2004BOPC)	45.1
118	Jefferson	5 05	056 D0146 53.00	056-KY-0146 -000 BMP: 7.555 EMP: 8.3	MAJOR WIDENING	\$4,600,000	WIDEN KY 146 FROM 2 TO 5 LANES (5TH LANE WILL BE A CENTER TURN LANE) FROM FACTORY LANE TO REAMERS ROAD. TO INLCUDE ACCOMODATIONS FOR ALL MODES.	44.7
119	Kenton	6 06 (059 D1072 155.00	0 059-KY-1072 -000 BMP: 0.731 EMP: 2.58	CONGESTION MIT	\$14,640,000	ADDRESS SAFETY AND MOBILITY ALONG KY 1072 (HIGHLAND PIKE/KYLES LANE) FROM KY 17 (MADISON PIKE) TO INTERSTATE 71/75 NORTHBOUND ON AND OFF RAMPS.	44.7
120	Fayette	7 07	034 D1978 45.00	034-KY-1978 -000 BMP: 0 EMP: 1.326	MAJOR WIDENING	\$6,500,000	RECONSTRUCT KY 1978 (GREENDALE RD) FROM US 421 (LEESTOWN RD) TO CITATION BLVD.	44.6
121	Fayette	7 07	034 B0068 63.00	034-US-0068 -000 BMP: 5.535 EMP: 5.7	MAJOR WIDENING	\$5,500,000	INTERSECTION IMPROVEMENTS AT S BROADWAY AND VIRGINIA AVE.	44.5
122	Pendleton	6 06	096 B0027 11.00	096-US-0027 -000 BMP: 11.6 EMP: 12	SAFETY-HAZ-ELM	\$3,200,000	ADD TURN LANES ON US 27 AT THE KY 17 INTERSECTION TO IMPROVE SAFETY AND MOBILITY.	44.3


^{*}Project scored location. Projects were mapped to one county and route for scoring. Actual project location may include more than one county or multiple routes.



SHIFT Regional Score Max 100

	County*	District	tem # or Project ID	Evaluated Route*	Project Type	Cost to Complete	Description	Score Max 100
123	Jefferson	5 05 056	A0065 34.00	056-I -0065 -000 BMP: 132.6 EMP: 133.6	SPOT IMPRVMT	\$100,400,000	RECONFIGURE NORTHBOUND AND SOUTHBOUND RAMPS ON I- 65 AND ADD A LANE BETWEEN EASTERN PARKWAY AND ARTHUR STREET. ADD A NEW RAMP AT BRANDEIS AVENUE AND UPGRADE ARTHUR STREET. INCLUDE IMPROVEMENTS FOR BICYCLISTS AND PEDESTRIANS IN INTERCHANGE AREAS.	44.1
124	Anderson	7	5-806	003-KY-0151 -000 BMP: 0 EMP: 4.587	RECONSTRUCTION(O)	\$31,750,000	RECONSTRUCT KY 151 FROM US 127 AT LAWRENCEBURG TO I-64 IN FRANKLIN COUNTY.	43.0
125	Jefferson	5 05 056	E9999 304.00 I	056-CS-1011F -000 BMP: 0.558 EMP: 0.758	RECONSTRUCTION	\$3,360,000	THE IMPROVEMENT IS TO WIDEN THE HILL STREET AND 7TH STREET APPROACHES TO PROVIDE LEFT TURN LANES, THEREBY IMPROVING MOBILITY AND INCREASING TRAVEL OPPORTUNITIES ALONG BOTH FACILITIES	42.9
126	Jefferson	5 !	5-8953	056-KY-1747 -000 BMP: 13.4 EMP: 13.6	SAFETY(P)	\$4,390,000	IMPROVE THE HURSTBOURNE PARKWAY (KY 1747) AT SHELBYVILLE ROAD (US 60) INTERSECTION TO INCREASE CAPACITY, REDUCE DELAYS, AND IMPROVE SAFETY.(SEE 5-344.02) (16CCN)	42.4
127	Pendleton	6 06 096	5 D0022 1.00	096-KY-0022 -000 BMP: 1.934 EMP: 8.704	RELOCATION	\$68,000,000	IMPROVE SAFETY, MOBILITY AND CONNECTIVITY AND ADDRESS GEOMETRIC DEFICIENCIES ALONG KY 22 FROM KY 1054 TO TURNER RIDGE ROAD.	42.3
.28	Bullitt	5 05 015	D0044 12.00 B	015-KY-0044 -000 BMP: 12.215 EMP: 12.94	CONGESTION MIT	\$11,540,000	WIDEN FROM 3 TO 5 LANES FROM EXISTING 5 LANE @ I-65 INTERCHANGE TO THE KY 61 INTERSECTION. CONSIDER ACCESS MANAGEMENT, PEDESTRIAN FACILITIES AND GRADE SEPARATED RAIL CROSSING	42.2
129	Oldham	5 5	5-367.2	093-KY-0146 -000 BMP: 0 EMP: 0.7	NEW ROUTE(O)	\$18,180,000	EXTENSION OF OLD HENRY ROAD EAST TO ASH AVENUE (KY362). (12CCR)	41.9

^{*}Project scored location. Projects were mapped to one county and route for scoring. Actual project location may include more than one county or multiple routes.




	County*	District	Item # or Project ID	Evaluated Route*	Project Type	Cost to Complete	Description	Max 100
130	Franklin	5	5-600 B	037-US-0060 -000 MP: 9.338 EMP: 10.148	RECONSTRUCTION(O)	Awarded	ENHANCEMENT OF US 60 (EAST MAIN STREET) FROM MARTIN LUTHER KING BLVD TO SCHENKEL LANE IN FRANKFORT. (PEDESTRIAN BRIDGE UNDER ITEM NO. 5-8714) (08CCR)(12CCR)	41.9
131	Madison	7	7-251.4 BN	076-US-0025 -000 MP: 11.903 EMP: 12.744	MAJOR WIDENING(O)	\$18,095,000	PRIORITY SECTION II & III: WIDEN US-25 FROM US 421 TO PUMPKIN RUN.(SEE 7-251.10 FOR SEC III UTIL & CONST) (2006BOPC)(08CCR)(10CCR)(12CCR)(14CCR)	41.8
132	Bullitt	5 05	015 B0031 300.00	015-US-0031E -000 BMP: 0 EMP: 3.302	RECONSTRUCTION	\$19,080,000	RECONSTRUCT AND WIDEN US 31 E FROM 2 TO 5 LANES IN BULLITT COUNTY BEGINNING WITH THE WIDENING OF THE SALT RIVER BRIDGE TO 4 LANES TO THE EXISTING 5 LANE SECTION AT KY 44 IN MOUNT WASHINGTON (DISTRICT 5 SECTION)	41.6
133	Woodford	7 07	7 120 D0033 3.00	120-KY-0033 -000 BMP: 6.435 EMP: 9.385	RECONSTRUCTION	\$7,150,000	RECONSTRUCT KY 33 FROM FORDS MILL RD TO CARPENTER PK.	41.4
134	Jessamine	7	7-8906	057-KY-0169 -000 BMP: 14.448 EMP: 19	RECONSTRUCTION(O)	\$33,140,000	RECONSTRUCT KY 169 FROM US 68 TO 0.54 MILES NORTH OF CLEAR CREEK RD (MP 14.448 TO MP 19.00). (16CCN)	41.4
135	Scott	7 07	105 B0460 128.00 E	105-US-0460 -000 BMP: 4.008 EMP: 6.072	MAJOR WIDENING	\$9,250,000	RECONSTRUCT US 460 FROM SOARDS ROAD TO BELVEDERE DR.	41.3
136	Fayette	7 07	7 034 D1974 1.00	034-KY-1974 -000 BMP: 8.84 EMP: 9.557	CONGESTION MIT	\$9,100,000	IMPROVE CAPACITY & MULTIMODAL ACCESS ON KY 1974 (TATES CREEK RD) FROM ARMSTRONG MILL RD TO MALABU DR.REVISE TO MATCH THE LEXINGTON AREA MPO 2040 METROPOLITAN TRANSPORTATION PLAN.	41.3

^{*}Project scored location. Projects were mapped to one county and route for scoring. Actual project location may include more than one county or multiple routes.



	County*	District	Item # or Project ID	Evaluated Route*	Project Type	Cost to Complete	Description	Max 100
137	Jefferson	5 05	5 056 D2050 1.00	056-KY-2050 -000 BMP: 1.03 EMP: 2.18	MINOR WIDENING	\$5,330,000	REDUCE CONGESTION AND IMPROVE SAFETY ALONG KY 2050 (HERR LANE) FROM KY 1447 (WESTPORT ROAD) TO KY 22 (BROWNSBORO ROAD).	41.3
138	Bourbon	7 07	7 009 D0627 1.00	009-KY-0627 -000 BMP: 0 EMP: 9.276	RECONSTRUCTION	\$34,000,000	IMPROVE SAFETY ON KY 627 (WINCHESTER RD) FROM CLARK/BOURBON CL TO US 68X (HIGH ST).	41.1
139	Oldham	5 05	5 093 A0071 21.00 E	093-I -0071 -000 BMP: 21.328 EMP: 22.328	RECONSTRUCTION	\$9,800,000	IMPROVE SAFETY AND REDUCE CONGESTION ON THE I-71/KY 53 INTERCHANGE REFERENCED IN THE 2014 I-71 CORRIDOR STUDY.	40.7
140	Woodford	7	7-8904	120-KY-0033 -000 BMP: 3.04 EMP: 10.65	RECONSTRUCTION(O)	\$45,420,000	RECONSTRUCT KY 33 FROM 100 FEET NORTH OF KY 1267 TO 100 FEET NORTH OF KY 169. (MP 3.04 TO MP 10.65) (16CCN)	40.7
141	Bourbon	7 07	' 009 B0068X 5.10	009-US-0068X -000 BMP: 0 EMP: 0.3	MAJOR WIDENING	\$15,000,000	ADDRESS LEVEL OF SERVICE AND PEDESTRIAN ACCESS ON US 68X IN PARIS FROM THE PARIS BYPASS TO KY 1678.	40.6
142	Trimble	5	5-905 E	112-US-0421 -000 BMP: 11.278 EMP: 11.678	SAFETY(P)	\$1,920,000	ADDRESS SAFETY ISSUES AND ACCESS AT THE INTERSECTION OF US-421/KY-1226 AT MP 11.5. (12CCR)	39.9
143	Jefferson	5 05	056 D1065 47.00	056-KY-1065 -000 BMP: 6.055 EMP: 6.155	SPOT IMPRVMT	\$2,080,000	CONSTRUCT RIGHT TURN LANE ON WESTBOUND KY 1065 (OUTER LOOP) AT KY 61 (PRESTON HIGHWAY).	39.8

^{*}Project scored location. Projects were mapped to one county and route for scoring. Actual project location may include more than one county or multiple routes.



	County*	Distric	Item # or Project ID	Evaluated Route*	Project Type	Cost to Complete	Description	Score Max 100
144	Clark	7	7-8952	025-US-0060 -000 BMP: 14.21 EMP: 17.032	RECONSTRUCTION(O)	\$24,080,000	RECONSTRUCT US 60 FOR SAFETY IMPROVEMENTS FROM I-64 IN CLARK COUNTY (MP 14.210)) TO 500 FEET WEST OF SEWELL SHOP ROAD (MP 17.032).(16CCN)	39.6
145	Fayette	7	07 034 D0004 47.22	034-KY-0004 -000 BMP: 2.224 EMP: 4.335	MINOR WIDENING	\$41,700,000	NEW CIRCLE RD - IMPROVE SAFETY AND LEVEL OF SERVICE AND REDUCE CONGESTION FROM US68 (HARRODSBURG RD) TO US 60 (VERSAILLES RD). SEE SEGMENTS 2A & 2B IN AUGUST, 1998 ADVANCE PLANNING STUDY.	39.6
146	Boone	6	06 008 C0000 3.60	008-CR-1001 -000 BMP: 0 EMP: 2.169	MAJOR WIDENING	\$28,000,000	IMPROVE SAFETY & MOBILITY, REDUCE CONGESTION AND ADDRESS GEOMETRIC DEFICIENCIES ALONG CAMP ERNST ROAD (CR 1001) FROM LONG BRANCH RD. TO KY 237 (PLEASANT VALLEY RD.)	39.5
147	Campbell	6	06 019 D0008 2000	019-KY-0008 -000 BMP: 1.347 EMP: 1.546	CONGESTION MIT	\$3,600,000	REDUCE CONGESTION AT THE INTERSECTION OF KY 8 AT RIVIERA DRIVE.	39.4
148	Bullitt	5	5-347.56	015-KY-0044 -000 BMP: 24.157 EMP: 25.276	RECONSTRUCTION(O)	\$9,980,000	KY-44 SECTION 2 FROM PARKLAND TR/WINNING COLORS DRIVE EASTWARD TO KINGS CHURCH ROAD (KY 1319). (2008BOPC)	39.2
.49	Montgomery	7	7-250.01	087-US-0460 -000 BMP: 19.6 EMP: 22.067	RECONSTRUCTION(O)	\$69,610,000	RECONSTRUCTION OF US 460 FROM KY 599 AT JEFFERSONVILLE TO KY 713 AT MEANS. (00CCR)(2004BOPC)	38.8
150	Boone	6	06 008 D0842 15.00	008-KY-0842 -000 BMP: 4.9 EMP: 5.2	CONGESTION MIT	\$9,000,000	INCREASE SAFETY, CAPACITY AND OPERATIONS AT KY 18 AND KY 842 (HOUSTON RD./HOPEFUL CHURCH RD.)	38.3

^{*}Project scored location. Projects were mapped to one county and route for scoring. Actual project location may include more than one county or multiple routes.



	County*	District	Item # or Project ID	Evaluated Route*	Project Type	Cost to Complete	Description	Score Max 100
151	Montgomery	7	7-8817	087-KY-0213 -000 BMP: 0 EMP: 2.894	MAJOR WIDENING(O)	\$12,500,000	WIDEN EXISTING PAVEMENT AND IMPROVE VERTICAL AND HORIZONTAL CURVES FROM BOTTOM OF HILL TO US 460 IN JEFFERSONVILLE. ADD FULL-WIDTH SHOULDERS TO IMPROVE SAFETY. (14CCN)	38.1
152	Jefferson	5	5-8703	056-US-0031E -000 BMP: 16.635 EMP: 17.567	BIKE/PED FACIL(O)	\$8,800,000	RESURFACE, STREETSCAPE, PEDESTRIAN BUMP-OUTS AND OTHER TRAFFIC IMPROVEMENTS ON EAST MARKET STREET FROM BAXTER TO BROOK STREET, BETWEEN NUCLEUS UL URBAN RESEARCH PARK AND HOME OF THE INNOCENTS.(12CCN)	38.1
153	Fayette	7	07 034 E9999 8.10	034-CS-3037 -000 BMP: 0 EMP: 1.407	MAJOR WIDENING	\$15,750,000	ARMSTRONG MILL RD - MAJOR WIDENING FROM KY 1974 (TATES CREEK PIKE) TO MAN O WAR BLVD IN LEXINGTON	38.1
154	Shelby	5 (05 106 D0055 7.00	106-KY-0055 -000 BMP: 7.8 EMP: 8	SPOT IMPRVMT	\$1,180,000	ADDRESS SAFETY AND IMPROVE TRAFFIC FLOW BY ADDING A RIGHT TURN LANE SOUTHBOUND ON KY 55 AND US 60 INTERSECTION IN SHELBYVILLE.	37.9
155	Boone	6 C	06 008 D0338 28.00	008-KY-0338 -000 BMP: 0.756 EMP: 1.35	MAJOR WIDENING	\$7,300,000	IMPROVE SAFETY & MOBILITY, AND ADDRESS GEOMETRIC DEFICIENCIES ALONG KY 338 (RICHWOOD RD.) FROM HICKS PIKE TO TRIPLE CROWN BOULEVARD.	37.5
156	Jefferson	5	5-8905	056-KY-1747 -000 BMP: 9.483 EMP: 9.583	SAFETY(P)	\$220,000	EXTEND THE LEFT TURN LANE ON HURSTBOURNE LANE AT INTERSECTION WITH SIX MILE LANE. (16CCN)	37.4
157	Jefferson	5 (05 056 E9999 59.00	056-US-0060 -000 BMP: 5.05 EMP: 6.227	NEW ROUTE	\$12,500,000	CONSTRUCT A 5 LANE (5TH LANE WILL BE A CENTER TURN LANE) CONNECTOR BETWEEN BOWLING BOULEVARD & CHRISTIAN WAY. TO INCLUDE BICYCLE AND PEDESTRIAN FACILITIES.	37.4

^{*}Project scored location. Projects were mapped to one county and route for scoring. Actual project location may include more than one county or multiple routes.



SHIFT
Regional
Score
Max 100


	County*	Item # or District Project ID	Evaluated Route*	Project Type	Cost to Complete	Description	Score Max 100
158	Kenton	6 06 059 D1303 9.00	059-KY-1303 -000 BMP: 5.39 EMP: 5.5	CONGESTION MIT	\$15,200,000	IMPROVE SAFETY AND REDUCE CONGESTION AT THE KY 1303 (TURKEYFOOT RD) INTERSECTIONS OF TOWN CENTER BLVD AND THOMAS MORE PKWY; INCLUDING MULTI-MODES.	37.3
159	Boone	6 06 008 D0237 11.00	008-KY-0237 -000 BMP: 11.2 EMP: 12.259	CONGESTION MIT	\$11,500,000	IMPROVE CONGESTION AND MOBILITY ON KY 237 NORTH BEND ROAD FROM KY 2846 (TANNER ROAD) TO STAHL ROAD; INCLUDING MULTI-MODES OF TRAVEL.	37.2
160	Garrard	7 07 040 D0052 20.22	040-KY-0052 -000 BMP: 2.422 EMP: 4.231	MAJOR WIDENING	\$12,300,000	IMPROVE SAFETY ON KY 52 FROM BOONE CREEK ROAD TO KY 1150 IN GARRARD COUNTY.	37.1
161	Boone	6 06 008 B0025 1231.0	0 008-US-0025 -000 BMP: 7.431 EMP: 7.81	CONGESTION MIT	\$31,250,000	US 25 (DRY RIDGE - FLORENCE ROAD); 5-LANE US-25 FROM BEESOM DRIVE TO ARISTOCRAT DRIVE WITH GRADE SEPARATION AT KY 536. (2006BOPC) (10CCR)(14CCN)	37.0
162	Franklin	5 05 037 B0421 16.10	037-US-0421 -000 BMP: 5.39 EMP: 11.132	MAJOR WIDENING	\$55,000,000	IMPROVE SAFETY AND LEVEL OF SERVICE ON US 421 (BALD KNOB HILL) FROM THE END OF EXISTING IMPROVEMENTS APPROX. 0.9 MILES NORTH OF US 127 TO KY 12 IN FRANKLIN COUNTY.	36.9
163	Fayette	7 07 034 E2418 300.00	0 034-CS-2418 -000 BMP: 0.56 EMP: 1.297	RECONSTRUCTION	\$6,840,000	LIBERTY ROAD - RECONSTRUCT FROM APPLETREE LANE TO NEW CIRCLE ROAD, RECONSTRUCT 2 LANES, ADD CURB, GUTTER, SIDEWALK, BIKE LANE, TRANSIT IMPROVEMENTS	36.9
164	Montgomery	7 7-240	087-KY-1991 -000 BMP: 0 EMP: 1.768	MAJOR WIDENING(O)	\$4,490,000	WIDEN KY-1991 FROM MAYSVILLE ROAD TO MIDLAND TRAIL INDUSTRIAL PARK, MONTGOMERY COUNTY. (SEE 7-240.01 FOR HPP FUNDS AND SEE 7-8501.00 FOR "SPB" FUNDS) (2005HPP-KY129)	36.8

^{*}Project scored location. Projects were mapped to one county and route for scoring. Actual project location may include more than one county or multiple routes.



	County*	District	Item # or Project ID	Evaluated Route*	Project Type	Cost to Complete	Description	Score Max 100
165	Montgomery	7	7-240.01	087-KY-1991 -000 BMP: 0 EMP: 1.768	MAJOR WIDENING(O)	\$560,000	WIDEN KY 1991 FROM MAYSVILLE ROAD TO MIDLAND TRAIL INDUSTRIAL PARK, MONTGOMERY COUNTY (SEE 7-8501.00 FOR "SPB" FUNDS)(2005HPP-KY129)	36.8
166	Montgomery	7	7-8501	087-KY-1991 -000 BMP: 0 EMP: 1.768	MAJOR WIDENING(O)	\$1,600,000	WIDEN KY-1991 FROM MAYSVILLE ROAD TO MIDLAND TRAIL INDUSTRIAL PARK. (2005HPP-KY129) TO BE DONE IN CONJUNCTION WITH 7-240.00. (08CCN)(12CCR)	36.8
167	Jefferson	5 (05 056 E9999 58.00	056-KY-1747 -000 BMP: 11.459 EMP: 13.503	NEW ROUTE	\$19,900,000	CONSTRUCT BUNSEN BOULEVARD/CHRISTIAN WAY CONNECTOR AS A 5 LANE (5TH LANE WILL BE A CENTER TURN LANE) DIVIDED HIGHWAY. TO INCLUDE BICYCLE AND PEDESTRIAN FACILITIES.	36.7
168	Clark	7 (07 025 B0060 22.10	025-US-0060 -000 BMP: 4.67 EMP: 4.892	RECONSTRUCTION	\$9,450,000	ACCESS MANAGEMENT IMPROVEMENTS ON US 60 (W LEXINGTON AVE) AT CAROL RD INTERSECTION.	36.6
169	Mercer	7	7-8858	084-US-0127 -000 BMP: 14.469 EMP: 16.903	SAFETY(P)	\$600,000	SAFETY IMPROVEMENTS ON US 127 IN SALVISA. (14CCN)	36.5
170	Fayette	7	7-224.1	034-CS-4174 -000 BMP: 0 EMP: 2.1	MINOR WIDENING(O)	\$11,740,000	CLAYS MILL ROAD; WIDEN FROM HARRODSBURG ROAD TO NEW CIRCLE ROAD (SECTION 1) (LFUCG T.I.P.) (LOCAL MATCH) (ALL WORK BY LFUCG) (CONSTRUCTION SEQU. 2) (SUBJECT TO FISCAL CONSTRAINT PENDING MPO TIP).	36.5
171	Boone	6	6-3019.1	008-KY-0338 -000 BMP: 26.661 EMP: 26.85	TRANSP ENHANCEMENT(P)	\$500,000	PHASE II; PEDESTRIAN SAFETY PROJECT TO RECONSTRUCT THE INTERSECTION OF IDLEWILD RD (KY 338)/JEFFERSON ST/TEMPERATE ST & INSTALL SIDEWALKS ALONG IDLEWILD RD & JEFFERSON ST (AS PER AGREEMENT WITH COUNTY) (SEE 6-3019.00 PHASE I)(2012BOP)	36.5

^{*}Project scored location. Projects were mapped to one county and route for scoring. Actual project location may include more than one county or multiple routes.



								Score
	County*	District	tem # or Project ID	Evaluated Route*	Project Type	Cost to Complete	Description	Max 10
172	Madison	7	7-8505 I	076-US-0025 -000 BMP: 4.644 EMP: 5.856	SAFETY(P)	Awarded	IMPROVE ROADWAY, SIDEWALKS, AND BIKE PATHS ON US-25 BETWEEN ELLIPSE STREET TO GLADES ROAD AND THEN CONTINUES ON TO THE BEREA BYPASS. (08CCN)(10CCR)(12CCR)(LET BY KYTC)	36.4
173	Fayette	7 07 03	4 E9999 9.00 Bi	034-CS-4524 -000 MP: 15.033 EMP: 15.241	MINOR WIDENING	\$1,000,000	ADD DUAL LEFT TURNS ON MOW, INCREASING CAPACITY ONTO SOUTHBOUND PLEASANT RIDGE DRIVE. INCLUDES SOME MINOR WIDENING ON PLEASANT RIDGE DR AND RESTRIPING OF BOTH ROADS. (FURTHER DESCRIBED ON PAGE 18 OF THE STUDY). THE GOAL IS TO MAKE IT LESS LIKELY FOR THE	36.1
174	Madison	7 07 07	5 D0021 2.00 Bl	076-KY-0021 -000 MP: 11.511 EMP: 14.641	RELOCATION	\$23,000,000	RECONSTRUCT KY 21 FROM KY 1617 TO US 421.	36.0
175	Kenton	6 06 059	D0536 152.10	059-KY-0536 -000 BMP: 4.602 EMP: 6.092	MAJOR WIDENING	\$15,000,000	PROVIDE CONNECTIVITY, IMPROVE MOBILITY, AND REDUCE CONGESTION ALONG KY 536 FROM KY 17 TO KY 16; INCLUDE MULTI-MODES.	35.8
176	Jefferson	5	5-8001 I	056-CR-1007G -000 BMP: 0.114 EMP: 1.004	MINOR WIDENING(O)	\$5,300,000	WIDEN BUECHEL BANK ROAD TO 3 LANES FROM GE APPLIANCE PARK TO BUECHEL BY-PASS (00CCN) (FUNDING MOVED FROM 5-8105 IN 2010 ENACTED HIGHWAY PLAN FOR R, U, AND C PHASES.)(12CCR)	35.5
177	Jefferson	5	5-8405	056-I -0264 -000 BMP: 8.08 EMP: 8.18	NEW INTERCHANGE(O)	\$23,860,000	INTERCHANGE AT MANSLICK ROAD (KY-1931) AND I-264. (08CCN)(10CCR)(12CCR)(14CCR)(16CCR)	35.4
178	Campbell	6 06 019	D0009 81.00 BI	019-KY-0009 -000 MP: 17.525 EMP: 17.978	CONGESTION MIT	\$81,700,000	IMPROVE SAFETY AND REDUCE CONGESTION AT THE I-275 INTERCHANGE WITH KY 9 (AA HWY.)	35.4

^{*}Project scored location. Projects were mapped to one county and route for scoring. Actual project location may include more than one county or multiple routes.



	County*	District	Item # or Project ID	Evaluated Route*	Project Type	Cost to Complete	Description	Score Max 100
179	Jefferson	5	5-8801	056-CR-1015G -000 BMP: 0 EMP: 1.229	MINOR WIDENING(O)	\$5,850,000	WIDEN RANGELAND ROAD TO 3 LANES FOR 1.23 MILES. (14CCN)	35.3
180	Clark	7	7-8302	025-KY-0089 -000 BMP: 12.45 EMP: 14.32	MAJOR WIDENING(O)	\$9,310,000	WIDEN KY-89 WINCHESTER-IRVINE ROAD: SECTION EIGHT FROM MILEPOST 12.45 TO MILEPOST 14.32. (06CCN)(12CCR)(16CCR)	35.3
181	Campbell	6 06	6 019 D0915 3.00	019-KY-0915 -000 BMP: 5.982 EMP: 9.286	RECONSTRUCTION	\$35,000,000	IMPROVE SAFETY & MOBILITY, AND ADDRESS GEOMETRIC DEFICIENCIES ALONG KY 915 FROM KY 9 (AA HWY.) TO KY 2924.	35.2
182	Fayette	7 07	034 E9999 12.00	034-CS-2690 -000 BMP: 0.237 EMP: 1.793	MAJOR WIDENING	\$27,250,000	RECONSTRUCT OLD TODDS RD FROM CODELL DR TO LIBERTY RD.	35.0
183	Boyle	7 07	011 B0150 17.00	011-US-0150 -000 BMP: 17.5 EMP: 18.5	SAFETY-HAZ-ELM	\$580,000	CONSTRUCT TURN LANES ON US 150 (STANFORD RD) AT AIRPORT RD (KY 1273) & CHRISMAN LN (KY 1273).	34.8
184	Jefferson	5 05	056 B0060 64.00	056-US-0060 -000 BMP: 7.857 EMP: 12.02	MAJOR WIDENING	\$54,880,000	ADD ONE TRAVEL LANE IN EACH DIRECTION ON US 60 FROM KY 1747 TO I-265. TO INCLUDE FACILITIES FOR BICYCLISTS, PEDESTRIANS, AND TRANSIT USERS.	34.7
185	Jefferson	5	5-41.1	056-I -0265 -000 BMP: 26.5 EMP: 27.1	I-CHANGE RECONST(O)	\$64,410,000	SNYDER FREEWAY; RECONSTRUCT I-265/US-60 INTERCHANGE AS A SINGLE POINT URBAN INTERCHANGE AND CONSTRUCT NEEDED IMPROVEMENTS TO CONNECT WITH THE I-265/I-64 INTERCHANGE. (2006BOPC)	34.2



	County*	District	Item # or Project ID	Evaluated Route*	Project Type	Cost to Complete	Description	Score Max 100
186	Jefferson	5	5-8200.1	056-I -0064 -000 BMP: 21 EMP: 22	NEW INTERCHANGE(O)	\$75,780,000	CONSTRUCT NEW EASTERN JEFFERSON COUNTY INTERCHANGE ON I-64 INCLUDING CONNECTOR ROAD FROM US-60 THROUGH THE NEW I-CHNG TO KY-155/KY-146. (2006BOPC)	33.9
187	Bracken	6	6-8309	012-KY-0010 -000 BMP: 10.38 EMP: 13.959	RECONSTRUCTION(O)	\$36,070,000	SPOT IMPROVEMENTS FROM THE CITY OF BROOKSVILLE SOUTH TO POWERSVILLE. (06CCN) (10CCR) (16CCR)	33.8
188	Jefferson	5	5-404.01	056-I -0265 -000 BMP: 15.172 EMP: 17.295	NEW ROUTE(O)	\$20,700,000	EXTEND COOPER CHAPEL ROAD FROM BEULAH CHURCH ROAD TO BARDSTOWN ROAD (LOU T.I.P.) (ALL WORK BY LOUISVILLE METRO) (LOCALMATCH)(2004BOPC) (FUNDING SUBJECT TO FISCAL CONSTRAINT PENDING MPO TIP).	33.7
189	Boone	6	6-8851	008-KY-0842 -000 BMP: 0 EMP: 0.34	SAFETY(P)	\$9,130,000	INCREASE SAFETY & OPERATIONS AT THE INTERSECTION OF KY 842 (RICHARDSON RD.) AND US 25 (DIXIE HIGHWAY) FROM JUST W OF US 25 TO BOONE CO. LINE AND INCLUDES MULTI-MODES; (14CCN)	33.5
190	Kenton	6 060	059 D0008 300.0	00 059-KY-0008 -001 BMP: 6.667 EMP: 6.801	CONGESTION MIT	\$28,000,000	IMPROVE SAFETY AND REDUCE CONGESTION ALONG KY 8 (4TH ST) FROM US 25 (MAIN ST) TO KY 3090 (PHILADELPHIA ST); INCLUDES MULTI-MODAL NEEDS OF PEDS, BIKES AND TRANSIT.	33.4
191	Kenton	6 060	059 B0025 122.0	00 059-US-0025 -000 BMP: 0 EMP: 4.978	MINOR WIDENING	\$40,000,000	IMPROVE SAFETY ALONG US 25 (DIXIE HWY) FROM THE GRANT COUNTY LINE TO THE BOONE COUNTY LINE.	33.1
192	Madison	7 07	076 B0421 7.00	0 076-US-0421 -000 BMP: 7.3 EMP: 7.5	RECONSTRUCTION	\$4,500,000	RECONSTRUCT INTERSECTION AT US 421 AND KY 1016.	32.9



SHIFT Regional Score Max 100

		Item # or					Score Max 100
	County*	District Project ID	Evaluated Route*	Project Type	Cost to Complete	Description	IVIAX 100
.93	Spencer	5 05 108 D0044 5.00	108-KY-0044 -000	SPOT IMPRVMT	\$2,850,000	ADDRESS SAFETY AND GEOMETRIC ISSUES ON KY 44 AT	
			BMP: 5.6 EMP: 6.2			JUNCTION KY 1251 TO CURVE AFTER HUNTER'S TRACE ROAD.	32.8
.94	Jessamine	7 7-376	057-KY-1980 -000 BMP: 0 EMP: 7.451	NEW ROUTE(O)	Awarded	EXTEND EAST BRANNON ROAD FROM END OF EXISTING ROAD FROM EAST OF LAUDERDALE DRIVE (CS 1501) TO TATES CREEK ROAD (KY 1974) (2-LANE IMPROVEMENT)(12CCR)(16CCN)	32.7
.95	Woodford	7 07 120 B0062 137.00	120-US-0062 -000 BMP: 6.496 EMP: 6.7	RECONSTRUCTION	\$4,250,000	RECONSTRUCT INTERSECTION AT US 62 (ROSE HILL AVE & TYRONE PK) AND KY 1964 (CLIFTON RD) IN VERSAILLES.	32.7
96	Bourbon	7 7-916	009-US-0027 -000 BMP: 6.573 EMP: 6.673	SAFETY(P)	\$1,620,000	ADDRESS SAFETY AND CONGESTION AT THE INTERSECTION OF US 27 AND KY 1939 IN PARIS	32.4
97	Henry	5 5-8820	052-KY-0055 -000 BMP: 1.408 EMP: 2.21	MINOR WIDENING(O)	\$5,750,000	REHABILITATION-OVERLAY AND WIDENING EXISTING KY-55 FROM KY-22 TO CURVE AT MP 2.210 NORTH OF EMINENCE. INCLUDES REPLACING EXISTING CURB AND GUTTER AND SIDEWALKS, AND RELOCATION OF IMPACT UTILITIES. (MP 1.408 TO 2.210)(14CCN)	32.3
.98	Fayette	7 07 034 D1723 1.00	034-KY-1723 -000 BMP: 0 EMP: 0.555	SAFETY-HAZ-ELM	\$5,780,000	MODERNIZE S FORBES ROAD FROM VERSAILLES ROAD TO LEESTOWN ROAD, RECONSTRUCTING 2 LANES, ADDING SEPARATED BICYCLE FACILITIES ON BOTH SIDES OF THE ROAD, SIDEWALKS ON BOTH SIDES OF THE ROAD, AND INCLUDING OPERATIONAL AND TRANSIT IMPROVEMENTS	32.3



SHIFT
Regional
Score
Max 100

	County*	Distric	Item # or Project ID	Evaluated Route*	Project Type	Cost to Complete	Description	Max 100
199	Kenton	6	06 059 A0075 301.00 B	059-I -0075 -000 MP: 183.312 EMP: 190.8	CONGESTION MIT	\$650,000	CONFIGURE SHOULDER FOR USE BY EXPRESS BUS	32.3
200	Harrison	6	06 049 B0062 10.00	049-US-0062 -000 BMP: 9.449 EMP: 10.259	CONGESTION MIT	\$8,000,000	IMPROVE SAFETY AND CONGESTION ALONG US 62 (ODDVILLE AVE) FROM PINE STREET TO KY 392 (REPUBLICAN PIKE) IN CYNTHIANA.	32.0
201	Campbell	6	06 019 B0027 1.00 B	019-US-0027 -000 MP: 11.866 EMP: 11.981	CONGESTION MIT	\$1,250,000	IMPROVE MOBILITY AND SAFETY AT THE INTERSECTIONS OF US 27 AND PAT FANNING WAY/KY 709.	31.7
202	Harrison	6	6-8300 E	049-US-0062 -000 BMP: 9.293 EMP: 10.259	BYPASS(O)	\$23,800,000	CONSTRUCT WEST US-27 CYNTHIANA BYPASS: SECTION THREE FROM US-27 NORTH TO US 62 EAST. (06CCN)	31.6
203	Montgomery	7	7-8953	087-US-0060 -000 BMP: 0 EMP: 2.007	RECONSTRUCTION(O)	\$14,810,000	RECONSTRUCT US 60 FOR SAFETY IMPROVEMENTS FROM 500 FEET WEST OF SEWELL SHOP ROAD (MP 17.032) IN CLARK COUNTY TO 500 FEET WEST OF BENTBROOK (MP 2.007) IN MONTGOMERY COUNTY.(16CCN)	31.3
204	Bourbon	7	07 009 D1939 1.00	009-KY-1939 -000 BMP: 5.812 EMP: 7.712	MAJOR WIDENING	\$13,200,000	REDUCE CONGESTION, IMPROVE SAFETY AND PROVIDE PEDESTRIAN ACCESS FROM US 27 ALONG KY 1939 FOR 1.90 MILES.	31.1
205	Spencer	5	05 108 D0155 2.00	108-KY-0155 -000 BMP: 2.4 EMP: 2.6	SPOT IMPRVMT	\$1,450,000	IMPROVE SAFETY AT THE INTERSECTION OF KY 155 AND KY 3192/HOCHSTRASSER ROAD AND PROVIDE TURN LANES.	31.0

^{*}Project scored location. Projects were mapped to one county and route for scoring. Actual project location may include more than one county or multiple routes.



	County*	District	Item # or Project ID	Evaluated Route*	Project Type	Cost to Complete	Description	Score Max 100
206	Boone	6	6-8000.2	008-I -0275 -000 BMP: 3.793 EMP: 4.287	I-CHANGE RECONST(O)	\$69,800,000	I-275/KY-212 INTERCHANGE AND KY-20 RECONSTRUCTION NEAR GREATER CINCINNATI AIRPORT. (2004BOPC)(KYTC SHARE @ 46.6%)	31.0
207	Mercer	7	7-416	084-US-0068 -000 BMP: 6.752 EMP: 6.852	SAFETY(P)	\$3,680,000	IMPROVE SAFETY ON US 68 AT KY 127 INTERSECTION IN HARRODSBURG. (12CCR)(14CCR)(16CCR)	30.4
208	Jefferson	5 05(056 A0065 300.00	056-I -0065 -000 BMP: 129.8 EMP: 131.3	SAFETY-HAZ-ELM	\$1,400,000	IMPROVEMENTS TO INTERSTATE LIGHTING AT THE I-65/I-264 INTERCHANGE MP 129.8 TO MP 131.3.	30.4
209	Jefferson	5 05	056 E9999 3.00	056-CS-1073H -000 BMP: 0 EMP: 0.212	RELOCATION	\$770,000	REALIGN KENTUCKY STREET TO CONNECT TO GARLAND AVENUE TO AVOID CROSSING THE P&L RAILROAD.	30.4
210	Boyle	7 07	011 D0034 14.00 E	011-KY-0034 -000 BMP: 13.629 EMP: 13.891	MINOR WIDENING	\$6,600,000	REDUCE CONGESTION AND REDUCE CRASHES ON KY 34 (LEXINGTON ROAD) FROM MAIN ST. TO KY 2324 IN DANVILLE	30.2
211	Trimble	5 05	112 D0036 2.00	112-KY-0036 -000 BMP: 0.25 EMP: 2.2	RECONSTRUCTION	\$5,990,000	ADDRESS SAFETY AND CORRIDOR IMPROVEMENTS ON KY 36 JUST EAST OF SCHOOL HOLLOW ROAD TO CARROLL COUNTY LINE.	29.9
212	Kenton	6 06	059 D0842 1.00	059-KY-0842 -000 BMP: 0 EMP: 0.713	MINOR WIDENING	\$7,150,000	IMPROVE SAFETY AND REDUCE CONGESTION ALONG KY 842 (RICHARDSON RD) FROM BOONE COUNTY LINE TO KY 1303 (TURKEYFOOT RD)	29.9



	County*	District Project ID	Frankrah Daritak	Project Type	Cost to Complete	Description	Max 100
213	Jefferson	5 05 056 D1065 4	8.00 056-KY-1065 -000 BMP: 4.93 EMP: 7.655	MAJOR WIDENING	\$35,430,000	WIDEN KY 1065 (OUTER LOOP) FROM 4 TO 6 LANES FROM I-65 TO KY 2052 (SHEPHERDSVILLE ROAD). TO INCLUDE BICYCLE AND PEDESTRIAN ACCOMODATIONS.	29.8
214	Bourbon	7 07 009 D0353 1	00 009-KY-0353 -000 BMP: 3.835 EMP: 4.005	SAFETY-HAZ-ELM	\$930,000	ROADWAY SAFETY IMPROVEMENTS ON RUSSELL CAVE ROAD (KY 353) IN BOURBON COUNTY.	29.4
215	Mercer	7 07 084 C0000 1:	3.00 084-US-0127 -000 BMP: 4.4 EMP: 4.9	NEW ROUTE	\$2,600,000	CONSTRUCT NEW ROUTE FROM KY 1989 (CORNISHVILLE RD) TO KY 152 INCLUDING IMPROVEMENTS AT RR CROSSING ON KY 1989.	29.3
216	Jefferson	5 05 056 D0907 4	6.10 056-KY-0907 -000 BMP: 2.8 EMP: 3	SPOT IMPRVMT	\$1,500,000	THE JAMES HILL ROAD AND KY 907 INTERSECTION HAS BEEN IDENTIFIED AS A NEEDED SAFETY IMPROVEMENT. SIGHT DISTANCE IS AN ISSUE. ALSO, IMPROVE DRAINAGE AND ENHANCE ROADWAY SIGNAGE AND PAVEMENT MARKING.	29.2
217	Fayette	7 07 034 E9999 3	.00 034-CS-1376 -000 BMP: 0 EMP: 0.558	MINOR WIDENING	\$6,850,000	E. LOUDON AVE - MAJOR WIDENING FROM N. LIMESTONE STREET TO MAGOFFIN ST IN LEXINGTON	29.1
218	Woodford	7 07 120 B0062 7	7.00 120-US-0062 -000 BMP: 7.38 EMP: 9.247	MINOR WIDENING	\$5,000,000	MINOR WIDENING TO IMPROVE SAFETY AND LEVEL OF SERVICE FROM CHESTNUT LANE TO AIKEN ROAD IN WOODFORD COUNTY	29.1
219	Trimble	5 05 112 B0421 14	6.10 112-US-0421 -000 BMP: 1 EMP: 2.4	SPOT IMPRVMT	\$12,290,000	IMPROVE SAFETY AND ADDRESS GEOMETRIC DEFICIENCIES ALONG US 421 FROM 400 FEET NORTH OF MARTINI LANE TO 0.8 MILES SOUTH OF KY 316.	29.1

^{*}Project scored location. Projects were mapped to one county and route for scoring. Actual project location may include more than one county or multiple routes.



SHIFT
Regional
Score
Max 100

	County*	District	Item # or Project ID	Evaluated Route*	Project Type	Cost to Complete	Description	Score Max 100
220	Shelby	5	05 106 D0055 9.00	106-KY-0055X -000 BMP: 1.097 EMP: 1.419	RECONSTRUCTION	\$690,000	IMPROVE SAFETY AND MOBILITY OF VEHICLES AT THE INTERSECTION OF KY 55X AND KY 43 NORTHEAST OF SHELBYVILLE.	28.9
221	Boone	6	06 008 E9999 1.00	008-KY-0237 -000 BMP: 6.269 EMP: 7.921	NEW ROUTE	\$19,000,000	CONSTRUCT A NEW ROAD FROM AERO PARKWAY (KY 1017) TO LIMABURG ROAD TO IMPROVE FREIGHT MOBILITY AND CONNECTIVITY.	28.6
222	Woodford	7	7-345	120-US-0062 -000 BMP: 1.5 EMP: 8.5	NEW ROUTE(O)	\$31,100,000	NORTHWEST VERSAILLES MOBILITY CORRIDOR. (06CCR)(10CCN)(12CCN)	28.5
223	Spencer	5	05 108 D1169 9.00	108-KY-1169 -000 BMP: 0 EMP: 4.96	MAJOR WIDENING	\$9,870,000	ADDRESS SAFETY ISSUES AND GEOMETRIC ISSUES ON KY 1169 FROM KY 1060 TO JUST WEST OF THE KY 1169/KY 55 INTERSECTION.	28.4
224	Spencer	5 (05 108 D1169 11.00	108-KY-1169 -000 BMP: 4.96 EMP: 7.14	MAJOR WIDENING	\$10,820,000	ADDRESS SAFETY ISSUES ALONG WITH UPGRADING THE SAFETY OF THE ROADWAY OF KY 1169 FROM JUST EAST OF THE KY 1169/KY 55 INTERSECTION TO MEADOWLAKE DRIVE.	28.3
225	Woodford	7	7-288	120-KY-0033 -000 BMP: 10.6 EMP: 11.9	MINOR WIDENING(O)	\$11,020,000	MINOR WIDENING ALONG KY-33 FROM KY-169 TO THE BLUEGRASS PARKWAY.	28.2
226	Jessamine	7	7-8404	057-KY-0169 -000 BMP: 0 EMP: 10.5	NEW ROUTE(O)	\$145,000,000	CONSTRUCT A NEW 4 LANE CONNECTOR BETWEEN US-27 AND I-75. (08CCN)(12CCR)(16CCR)	28.1

^{*}Project scored location. Projects were mapped to one county and route for scoring. Actual project location may include more than one county or multiple routes.



SHIFT Regional Score Max 100

	County*	Item # or District Project ID	Evaluated Route*	Project Type	Cost to Complete	Description	Score Max 100
227	Jefferson	5 05 056 E9999 301.0	0 056-CS-1477F -000 BMP: 0 EMP: 0.357	RECONSTRUCTION	\$10,640,000	EXTEND CARDINAL BOULEVARD TO THE WEST OF 4TH STREET, ACROSS THE RAILROAD TRACKS AT GRADE TO CONNECT TO DAVIES AVENUE AND 7TH STREET	27.7
228	Shelby	5 05 106 D0055 6.00	106-KY-0055 -000 BMP: 6.6 EMP: 6.7	SPOT IMPRVMT	\$1,230,000	THE PURPOSE OF THIS PROJECT IS TO ADDRESS SAFETY AND IMPROVE TRAFFIC FLOW FOR OPERATIONS IMPROVEMENTS ON KY 55 AT OLD BRUNERSTOWN ROAD. THIS PROJECT IS TO INCLUDE A RIGHT TURN LANE ON KY 55 THAT MAY INCLUDE A TRAFFIC SIGNALIZATION.	27.7
229	Oldham	5 5-434	093-KY-0053 -000 BMP: 6.642 EMP: 7.055	SAFETY(P)	\$10,000,000	CONSTRUCT AN UNINTERRUPTED RAIL UNDERPASS WEST OF LAGRANGE. (LOCAL MATCH)(ALL WORK BY OLDHAM COUNTY) (FUNDING SUBJECT TO FISCAL CONSTRAINT PENDING MPO TIP). (14CCR)	27.6
230	Kenton	6 6-1086	059-KY-0008 -000 BMP: 7.57 EMP: 7.662	BRIDGE REPLACEMENT(P)	\$40,410,000	REPLACE BRIDGE OVER LICKING RIVER ON WEST 4TH STREET (KY 8) IN COVINGTON/NEWPORT AT KENTON/CAMPBELL CO LN. (059B00037N)(SR=48.6) *CAMPBELL CO MPS ARE 0.0-0.19	27.5
231	Bullitt	5 05 015 D0044 10.00	0 015-KY-0044 -000 BMP: 10 EMP: 10.25	RECONSTRUCTION	\$2,250,000	IMPROVE SAFETY AND ADDRESS GEOMETRIC DEFICIENCIES ALONG KY 44 NEAR OLD PITTS POINT ROAD (IN AND WEST OF SHEPHERDSVILLE).(ID#015B00020N)	27.5
232	Kenton	6 06 059 D0236 150.0	00 059-KY-0236 -000 BMP: 0 EMP: 1.436	DRAINAGE IMPR	\$8,100,000	ADDRESS SAFETY AND FLOODING ISSUES ALONG KY 236 (STEVENSON RD) FROM JACQUELINE DRIVE TO ALICE STREET.	27.4
233	Shelby	5 05 106 C0000 1.00	106-US-0060 -000 BMP: 11.398 EMP: 12.878	NEW ROUTE	\$18,750,000	IMPROVE CONNECTIVITY FROM THE NEWLY ALIGNED INTERSECTION OF THE NEWLY CONSTRUCTED KY 53 AND OLD MT. EDEN ROAD (CR1200) TO JUST WEST OF THE US 60/ROCKET LANE (KY 1871) INTERSECTION.	27.3

^{*}Project scored location. Projects were mapped to one county and route for scoring. Actual project location may include more than one county or multiple routes.



SHIFT
Regional
Score
Max 100

	County*	Item # or District Project ID	Evaluated Route*	Project Type	Cost to Complete	Description	Max 100
234	Fayette	7 07 034 C0000 1.00	034-US-0060 -000 BMP: 0 EMP: 4.5	NEW ROUTE	\$1,000,000	REGIONAL CORRIDOR FEASIBILITY STUDY TO EVALUATE EAST- WEST CONNECTIVITY BETWEEN US 127 AND I-75. STUDY REGIONINCLUDES THE FOLLOWING COUNTIES: ANDERSON, FAYETTE, FRANKLIN, JESSAMINE, MERCER, SCOTT & WOODFORD.	27.1
235	Carroll	6 06 021 D0389 1.00	021-KY-0389 -000 BMP: 4.3 EMP: 7.239	RECONSTRUCTION	\$29,000,000	RECONSTRUCT KY 389 FROM I 71 TO KY 55 TO IMPROVE MOBILITY AND SAFETY.	26.8
236	Pendleton	6 06 096 B0027 13.00	096-US-0027 -000 BMP: 13.524 EMP: 14.2	MINOR WIDENING	\$5,500,000	ADD A TRUCK CLIMBING LANE ON NORTHBOUND US 27 FROM MENZIE BOTTOMS ROAD TO IMPROVE SAFETY AND MOBILITY.	26.6
237	Jefferson	5 05 056 A0065 301.00	056-I -0065 -000 BMP: 124.5 EMP: 125.5	SAFETY-HAZ-ELM	\$800,000	IMPROVEMENTS TO INTERSTATE LIGHTING AT THE I-65/I-265 INTERCHANGE MP 124.5 TO MP 125.5.	26.6
238	Pendleton	6 06 096 B0027 10.00	096-US-0027 -000 BMP: 10 EMP: 10.4	SPOT IMPRVMT	\$3,200,000	ADD TURN LANES ON US 27 AT THE KY 22 INTERSECTION TO IMPROVE SAFETY AND MOBILITY.	26.5
239	Gallatin	6 06 039 B0042 95.20	039-US-0042 -000 BMP: 8.888 EMP: 11.878	MINOR WIDENING	\$36,000,000	IMPROVE SAFETY AND RELIABILITY ON US 42 FROM MIDDLETON ROAD TO US 127. (ALTERNATE 2B 1999 LOCATION STUDY REPORT)	26.4
240	Harrison	6 06 049 B0062 11.00	049-US-0062 -000 BMP: 10.259 EMP: 11.7	MINOR WIDENING	\$15,000,000	IMPROVE SAFETY AND MOBILITY AND ADDRESS GEOMETRIC DEFICIENCIES ALONG US 62 (ODDVILLE PIKE) FROM KY 392 (REPUBLICAN PIKE) TO SALEM PIKE.	26.4

^{*}Project scored location. Projects were mapped to one county and route for scoring. Actual project location may include more than one county or multiple routes.



SHIFT
Regional
Score
Max 100

			Item # or					Score
-	County*	District	Project ID	Evaluated Route*	Project Type	Cost to Complete	Description	Max 100
241	Jefferson	5 05 0	056 E9999 303.00	056-CR-1021H -000 BMP: 0.119 EMP: 1.358	RECONSTRUCTION	\$4,350,000	RECONSTRUCT FERNDALE ROAD AS A 2 LANE ROAD (NO ADDITIONAL LANES)	26.3
242	Woodford	7	7-8908	120-US-0062 -000 BMP: 5.318 EMP: 6.594	NEW ROUTE(O)	\$17,750,000	EXTEND FALLING SPRINGS BLVD FROM TYRONE PIKE (US-62) TO CLIFTON ROAD (KY-1964). (16CCN)	26.2
243	Grant	6	6-112.1	041-I -0075 -000	NEW INTERCHANGE(O)	\$51,060,000	CONSTRUCT AN INTERCHANGE ON I-75 AT SHERMAN.	
			BN	ИР: 161.974 EMP: 162.074	1		(06CCN)(08CCN)(10CCN)	26.1
244	Woodford	7	7-8903	120-US-0060 -000 SCOPING STUDY DD (O) \$110,000 STUDY IMPROVEMENTS TO TRAFFIC FLOW ISSUES IN	STUDY IMPROVEMENTS TO TRAFFIC FLOW ISSUES IN			
			E	BMP: 7.562 EMP: 10.151			DOWNTOWN VERSAILLES. (16CCN)	26.1
245	Jefferson	5 05 056 E9999 78.00 056-CR-1001G -000	056-CR-1001G -000	MAJOR WIDENING	\$15,820,000	WIDEN GRADE LANE FROM 2 TO 4 LANES FROM KY 1065 (OUTER		
				BMP: 2.106 EMP: 4.058			LOOP) TO KY 1631 (FERN VALLEY ROAD). TO INCLUDE BICYCLE AND PEDESTRIAN FACILITIES.	26.0
246	Bourbon	n 7 07 (7 07 009 B0068X 1.00 009-US-0068X -000 DRAINAGE IMPR	\$5,400,000	IMPROVE DRAINAGE FROM SOUTHERN BYPASS INTERSECTION	_		
				BMP: 0 EMP: 2.772			AT US 27 TO NORTHERN BYPASS INTERSECTION AT US 68, INCLUDING MAIN ST & HIGH ST (1-WAY SEGMENTS).	25.8
247	Boyle	7 07	011 D0052 13.00	011-US-0150 -000	RECONSTRUCTION	\$4,600,000	CONSTRUCT ROUNDABOUT ON US 150 (STANFORD AVE) AT E	
	·		BMP: 13.85 EMP: 13.95 WALNUT ST.	WALNUT ST.	25.8			
							I	

^{*}Project scored location. Projects were mapped to one county and route for scoring. Actual project location may include more than one county or multiple routes.

SHIFT 2017 North Region Projects

SHIFT
Regional
Score
Max 100

		Item #	t or				Score
	County*	District Project	F -1 -1 -1 - 1 - 1 - 4	Project Type	Cost to Complete	Description	Max 100
248	Jefferson	5 05 056 E9999	9 305.00 056-KY-3077 -000 BMP: 0 EMP: 0.664	NEW ROUTE	\$13,500,000	EXTEND RIVER ROAD (KY 3077) WEST FROM 7TH STREET TO NORTHWESTERN PARKWAY. THE PROJECT IS FEASIBLE USING A LOW DESIGN SPEED CRITERIA AND A TWO-LANE SECTION.	25.8
249	Jefferson	5 05 056 B004.	BMP: 5.779 EMP: 6.795	MAJOR WIDENING	\$10,470,000	WIDEN US 42 (BROWNSBORO ROAD) FROM 5 TO 7 LANES FROM I-264 (HENRY WATTERSON EXPRESSWAY) TO SEMINARY DRIVE. TO INCLUDE FACILITIES FOR ALL MODES OF TRANSPORTATION.	25.5
250	Campbell	6 6-8104	4 019-I -0471 -000 BMP: 4.649 EMP: 4.749	NEW ROUTE(O)	\$32,660,000	CONSTRUCT NEW I-471 SOUTHBOUND OFF-RAMP AT KY-8 (SEE ALSO 6-183.00). (02CCN)(06CCN)	25.3
251	Lincoln	7 7-196.	.1 069-US-0027 -000 BMP: 0 EMP: 0.444	RELOCATION(O)	\$99,790,000	RECONSTRUCT US 27 FROM US 150 BYPASS IN LINCOLN COUNTY TO WEST LANCASTER BYPASS IN GARRARD COUNTY. (2006BOPC)	25.1
252	Owen	6 06 094 D003	35 1.00 094-KY-0035 -000 BMP: 0 EMP: 4.132	MINOR WIDENING	\$32,000,000	IMPROVE SAFETY AND MOBILITY ALONG KY 35 FROM US 127 TO THE GALLATIN COUNTY LINE.	25.1
253	Boyle	7 07 011 D003	84 13.00 011-KY-0034 -000 BMP: 13.19 EMP: 13.629	CONGESTION MIT	\$5,300,000	IMPROVE INTERSECTION AT KY 34 AND US 150 AND ADDRESS SAFETY, CONGESTION, AND LEVEL OF SERVICE FROM COWAN STREET TO US 150.	25.0
254	Jefferson	5 05 056 D015	55 57.00 056-KY-0155 -000 BMP: 11.395 EMP: 13.31	MAJOR WIDENING	\$15,450,000	ADD ONE TRAVEL LANE IN EACH DIRECTION (FROM 4 TO 6 LANES) ON KY 155 FROM HIKES LANE/BROWNS LANE TO KY 1747 (HURSBOURNE PARKWAY). TO INCLUDE FACILITIES AND ACCOMODATIONS FOR ALL MODES, INCLUDING BICYCLE AND PEDESTRIAN.	24.8

^{*}Project scored location. Projects were mapped to one county and route for scoring. Actual project location may include more than one county or multiple routes.



	C*	District	Item # or	Evaluated Route*	Duning at Town	Contain Commission	Description	Score Max 10
255	County* Fayette	District 7	Project ID 7-429.1	034-CS-3016 -000 BMP: 0 EMP: 1.191	Project Type SAFETY(P)	\$550,000	Description INSTALL LIGHTING TO COMPLETE UPGRADE OF ALUMNI DR. BETWEEN NICHOLASVILLE ROAD AND TATES CREEK ROAD. (16CCN)	24.7
256	Henry	5 05 0	52 A0071 10.00 Bř	052-I -0071 -000 MP: 37.183 EMP: 37.283	NEW INTERCHANGE	\$40,650,000	A NEW INTERCHANGE ON I-71 IN HENRY COUNTY. ADDRESS CONGESTION AND SAFETY ISSUES IN CAMPBELLSBURG AREA BY CREATING A BYPASS FOR LARGE TRUCK TRAFFIC.	24.2
57	Grant	6 060	141 B0025 22.00 Bř	041-US-0025 -000 MP: 22.114 EMP: 22.418	SAFETY-HAZ-ELM	\$4,400,000	IMPROVE SAFETY AND TRAFFIC MOBILITY AT THE INTERSECTION OF US 25 AND KY 491 (GARDNERSVILLE ROAD) AND THE RAILROAD AT-GRADE CROSSING.	23.9
58	Fayette	7 07(034 E9999 7.10 E	034-CS-3016 -000 BMP: 1.223 EMP: 1.919	MAJOR WIDENING	\$13,000,000	ALUMNI DRIVE (CS 3016)- MAJOR WIDENING FROM TATES CREEK TO CHINOE RD IN LEXINGTON. IMPROVE ROADWAY TO ACCOMMODATE MULTIMODAL TRANSPORTATION WITH A MINOR WIDENING TO A 4-LANE BOULEVARD, A BIKE LANE (BL) OR A SHARED USE PATH (SUP), CURB AND GUTTER.	23.8
59	Kenton	6 06 09	59 E2085 300.00	059-CS-2085 -000 BMP: 0 EMP: 0.618	RECONSTRUCTION	\$26,700,000	RECONSTRUCT WAYMAN BRANCH ROAD FROM KY 1501 (HANDS PIKE) TO KY 16 (PRIDE PARKWAY) TO IMPROVE SAFETY AND MOBILITY.	23.6
60	Garrard	7	7-196.2	040-US-0027 -000 BMP: 0 EMP: 1	RELOCATION(O)	\$86,740,000	CONSTRUCT WEST LANCASTER BYPASS. (2006BOPC)	23.4
.61	Campbell	6	6-352	019-KY-0547 -000 BMP: 0 EMP: 2	NEW ROUTE(O)	\$58,610,000	EXTEND PROPOSED POND CREEK ROAD FROM US-27 TO AA HIGHWAY VIA PORTION OF KY 10/KY 1997 CORRIDOR (NEW KY-536)(04CCN)(12CCR)(14CCR)	23.3

^{*}Project scored location. Projects were mapped to one county and route for scoring. Actual project location may include more than one county or multiple routes.



SHIFT
Regional
Score
Max 100


	County*	District	Item # or Project ID	Evaluated Route*	Project Type	Cost to Complete	Description	Score Max 100
262	Kenton	6 060	059 D0536 152.2	0 059-KY-0536 -000 BMP: 6.092 EMP: 10.249	RELOCATION	\$37,500,000	IMPROVE SAFETY AND PROVIDE CONNECTIVITY ALONG KY 536 FROM KY 16 (TAYLOR MILL RD) TO KY 177 (DECOURSEY PIKE); INCLUDING MULTI-MODES.	23.3
263	Harrison	6	6-8708	049-US-0027 -000 BMP: 12.9 EMP: 13.4	RECONSTRUCTION(O)	\$6,480,000	RECONSTRUCT US 27 FROM MP 11.9 TO MP 12.4.(12CCN)(14CCR)	23.1
264	Gallatin	6	6-8909	039-US-0042 -000 BMP: 7.281 EMP: 8.066	SAFETY(P)	\$10,850,000	IMPROVE SAFETY, CONGESTION, AND PEDESTRIAN AND FREIGHT MOBILITY ON US 42 IN WARSAW FROM DAVIS DRIVE TO 0.4 MILES EAST OF DORMAN DRIVE. MP 7.281-7.8. (16CCN)	23.0
265	Anderson	7	7-8100.1	003-US-0062 -000 BMP: 17.842 EMP: 18.276	SAFETY(P)	\$5,430,000	WIDENING WITH ACCESS IMPROVEMENTS TO ANDERSON CROSSING ON US62, FROM 0.2MI W OF CORPORATE DR TO US127B (LAWRENCEBURG BYPASS). PRIORITY SECTION (2016BOP)	22.8
266	Trimble	5 05	5 112 D0036 1.00	112-KY-0036 -000 BMP: 0 EMP: 0.25	RECONSTRUCTION	\$3,630,000	IMPROVE SAFETY, TRUCK MOBILITY, AND ADDRESS GEOMETRIC DEFICIENCIES ALONG KY 36 FROM US 421 TO 250 FEET EAST OF SCHOOL HOLLOW ROAD IN MILTON.	22.7
267	Grant	6	6-411	041-KY-0036 -000 BMP: 13.7 EMP: 14.761	SAFETY(P)	Awarded	ROADWAY IMPROVEMENTS TO KY-36 FROM US-25 AT WILLIAMSTOWN TO APPROXIMATELY 1 MILE EAST OF HEEKIN CLARKS ROAD.(12CCR)(14CCR)	22.6
268	Bracken	6 06	5 012 D0010 7.00	012-KY-0010 -000 BMP: 7.728 EMP: 10.38	MINOR WIDENING	\$26,250,000	IMPROVE SAFETY AND MOBILITY ALONG KY 10 (POWERSVILLE-WILLOW ROAD) FROM KY 22 (WILLOW-NEAVE ROAD) TO KY 19 (POWERSVILLE-HARRSION CO ROAD).	22.4



	County*	District	Item # or Project ID	Evaluated Route*	Project Type	Cost to Complete	Description	Score Max 100
269	Kenton	6	6-8951	059-KY-0371 -000 BMP: 1.6 EMP: 1.817	RECONSTRUCTION(O)	\$26,710,000	IMPROVE EXISTING ALIGNMENT WITH BUTTERMILK PIKE, ORPHANAGE ROAD, AND US 25. (16CCN)	21.9
270	Campbell	6	6-407 E	019-KY-0009 -000 BMP: 21.734 EMP: 21.964	SAFETY(P)	\$2,270,000	KY 9 EXTENSION, CAMPBELL COUNTY. (2006KYD). (KYD FUNDING MOVED FROM 6-8101.02)	21.8
271	Kenton	6 0	6 059 E7091 2.00	059-CS-7091 -000 BMP: 0 EMP: 0.413	ECONOMIC DEV	\$5,350,000	REALIGN ROYAL DRIVE FROM KY 371 (BUTTERMILK PIKE) TO GRACE AVE.	21.8
272	Montgomery	7 0	7 087 B0060 8.00	087-US-0060 -000 BMP: 8.4 EMP: 8.95	MAJOR WIDENING	\$27,250,000	RECONSTRUCT INTERCHANGE AT US 60 AND I-64 (EXIT 113).	21.8
273	Shelby	5	5-8959	106-KY-1871 -000 BMP: 0 EMP: 0.816	NEW ROUTE(O)	\$4,120,000	NEW NORTH-SOUTH ROUTE BETWEEN US 60 AND BENSON PIKE WEST OF AND PARALLEL TO ROCKET LANE (KY 1871).(16CCN)	21.7
274	Owen	6 06	094 D0022 169.20	094-KY-0022 -000 BMP: 0.31 EMP: 2.3	MINOR WIDENING	\$20,000,000	IMPROVE SAFETY AND MOBILITY AND ADDRESS GEOMETRIC DEFICIENCIES ALONG KY 22 (GRATZ ROAD) FROM KY 355 NORTH TO MILEPOINT 2.3.	21.5
275	Madison	7 0	7 076 B0421 2.00	076-US-0421 -000 BMP: 10.3 EMP: 10.4	SPOT IMPRVMT	\$3,550,000	TO IMPROVE SAFETY AND REDUCE CONFLICT POINTS AT THE JUNCTION OF US421 AND KY499 IN MADISON COUNTY.	21.4



	County*	District	Item # or Project ID	Evaluated Route*	Project Type	Cost to Complete	Description	Max 100
276	Trimble	5	5-8712	112-US-0421 -000 BMP: 7.68 EMP: 7.78	SAFETY(P)	\$1,350,000	CONSTRUCT TURN LANES INTO TRIMBLE COUNTY HIGH SCHOOL. (12CCN)	21.1
277	Gallatin	6 (06 039 D0467 3.00	039-KY-0467 -000 BMP: 7.666 EMP: 9.994	MINOR WIDENING	\$23,500,000	IMPROVE SAFETY AND MOBILITY AND ADDRESS GEOMETRIC DEFICIENCIES ON KY 467 FROM US 127 TO THE GRANT COUNTY LINE.	20.9
278	Harrison	6 0	06 049 D0032 2.00	049-KY-0032 -000 BMP: 8.05 EMP: 8.303	RECONSTRUCTION	\$3,000,000	IMPROVE SAFETY AND FREIGHT MOBILITY AND ADDRESS GEOMETRIC DEFICIENCIES ALONG KY 32 FROM SEA BISCUIT WAY TO US 27 (CYNTHIANA BYPASS).	20.9
279	Bourbon	7 (07 009 D0537 1.00	009-KY-0537 -000 BMP: 0 EMP: 3.58	RECONSTRUCTION	\$13,700,000	MODERNIZE ROADWAY TO IMPROVE HORIZONTAL & VERTICAL CURVES, WIDEN SHOULDERS, IMPROVE SAFETY.	20.7
280	Boone	6 0	06 008 C0000 2000	008-KY-0236 -000 BMP: 1.366 EMP: 1.594	NEW ROUTE	\$4,000,000	CONSTRUCT A NEW CONNECTOR ROAD FROM SOUTH AIRFIELD ROAD TO THE INTERSECTION OF KY 236 AND KY 3076 (MINEOLA PIKE) TO HELP FREIGHT MOBILITY.	20.6
281	Madison	7	7-8853	076-KY-2881 -000 BMP: 0.783 EMP: 2.78	SPOT IMPROVEMENTS(O)	\$20,020,000	PROPOSED ROADWAY IMPROVEMENTS FROM DUNCANNON RD TO THE MADISON CO AIRPORT TO INCLUDE CALEAST RD (KY 2881 MP.783-MP 2.780), JOHN BALLARD RD (KY 2877 MPO-MP.806 & CR 1236 MPO-MP.429) FROM MENELAUS TO AIRPORT RD, & A NEW BRIDGE OVER SILVER CR.(14CCN)(16CCR)	20.5



	County*	Item # or District Project ID	Evaluated Route*	Project Type	Cost to Complete	Description	Max 100
282	Jefferson	5 05 056 E9999 117.00	056-CR-1013L -000 BMP: 0 EMP: 1.299	RECONSTRUCTION	\$9,800,000	RECONSTRUCT EAST PAGES LANE AS A 2 LANE (NO ADDITIONAL LANES) ROAD WITH SEVERAL IMPROVEMENTS TO INTERSECTIONS FROM US 31W (DIXIE HIGHWAY) TO KY 907 (3RD STREET ROAD). TO INCLUDE BICYCLE AND PEDESTRIAN FACILITIES.	20.4
283	Fayette	7 07 034 B0421 7.00	034-US-0421 -000 BMP: 7.071 EMP: 7.221	MINOR WIDENING	\$6,040,000	WIDENING AND DRAINAGE IMPROVEMENTS ON US 421 UNDER RR OVERPASS 0.1MI NW OF CR 1314 (DOLAN LN).	20.0
284	Owen	6 06 094 D0022 169.40	094-KY-0022 -000 BMP: 3.978 EMP: 6.373	MINOR WIDENING	\$24,000,000	IMPROVE SAFETY AND MOBILITY AND ADDRESS GEOMETRIC DEFICIENCIES ALONG KY 22 (GRATZ ROAD) FROM MORGAN ROAD TO HIDE AWAY DRIVE.	19.9
285	Anderson	7 07 003 D0044 11.00 BI	003-KY-0044 -000 MP: 11.726 EMP: 12.372	SPOT IMPRVMT	\$960,000	CONSTRUCT LEFT TURN LANES ON KY 44 TO SCENIC GARDENS DRIVE & NAUTICAL WAY IN LAWRENCEBURG.	19.7
286	Jessamine	7 07 057 D0039 95.15	057-KY-0039 -000 BMP: 8.836 EMP: 8.906	RECONSTRUCTION	\$5,840,000	RECONSTRUCT INTERSECTION AT MAPLELEAF AND MILES RD TO IMPROVE SIGHT DISTANCE AND TO REALIGN MAPLELEAF WITH MILES RD	19.6
287	Pendleton	6 6-8508.1 B	096-KY-0022 -000 MP: 8.704 EMP: 10.365	DESIGN ENGINEERING(O)	\$67,360,000	RELOCATE KY22 FROM THE INTERSECTION OF FRYER ROAD AND KY 330 TO US27 (ALIGNMENT H FROM 1988 STUDY)	19.5
288	Owen	6 06 094 D0022 169.60	094-KY-0022 -000 BMP: 6.373 EMP: 8.526	MINOR WIDENING	\$21,500,000	IMPROVE SAFETY AND MOBILITY AND ADDRESS GEOMETRIC DEFICIENCIES ALONG KY 22 (GRATZ ROAD) FROM HIDE AWAY DRIVE TO KY 1670 (DAVIS LAKE ROAD).	19.5



SHIFT Regional Score Max 100

	County*	Item # or District Project ID	Evaluated Route*	Project Type	Cost to Complete	Description	Score Max 100
289	Kenton	6 06 059 D0371 1.00	0 059-KY-0371 -000 BMP: 4.536 EMP: 5.456	CONGESTION MIT	\$10,500,000	REDUCE CONGESTION AND IMPROVE SAFETY AND MOBILITY ON KY 371 AMSTERDAM ROAD FROM VALLEY TRAIL DRIVE TO COLLINS ROAD.	19.4
290	Fayette	7 7-8901	034-CS-1082 -000 BMP: 0.8 EMP: 4.14	NEW ROUTE(O)	\$10,140,000	EXTEND CITATION BLVD. (16CCN)	19.1
291	Mercer	7 07 084 B0127 1.00	0 084-US-0127 -000 BMP: 1.23 EMP: 1.457	SPOT IMPRVMT	\$7,500,000	SAFETY IMPROVEMENTS AND ACCESS MANAGEMENT ON US 127 (DANVILLE ROAD) FROM BRIGHTLEAF DRIVE TO ADAMS LANE.	18.8
292	Trimble	5 5-1075	112-KY-2871 -000 BMP: 0.248 EMP: 0.266	BRIDGE REPLACEMENT(P)	Awarded	REPLACE BRIDGE OVER LITTLE KENTUCKY RIVER ON KY 2871 150 FT NW OF KY 1335. (112B00029N) (SR=46.2)(14CCR)(16CCR)	18.4
293	Pendleton	6 06 096 B0027 173.0	00 096-US-0027 -000 BMP: 0 EMP: 0.8	MINOR WIDENING	\$6,500,000	CONSTRUCT TRUCK CLIMBING LANE ON US 27 NORTHBOUND FROM THE HARRISON COUNTY LINE TO NEAR KY 1053 (RANKIN MILL ROAD) TO IMPROVE SAFETY AND MOBILITY.	18.3
294	Kenton	6 06 059 D3187 1.00	0 059-KY-3187 -000 BMP: 0.7 EMP: 0.828	SAFETY-HAZ-ELM	\$5,400,000	IMPROVE SAFETY & MOBILITY, AND GEOMETRIC DEFICIENCIES AT THE INTERSECTIONS OF KY 3187 (KYLES LANE) AND FARRELL DR. AND MOUNT VERNON; INCLUDING MULTI-MODAL NEEDS.	17.9
295	Carroll	6 06 021 D0036 92.0	0 021-KY-0036 -000 BMP: 8.998 EMP: 13	MINOR WIDENING	\$40,000,000	IMPROVE SAFETY AND MOBILITY AND CORRECT GEOMETRIC DEFICIENCIES ON KY 36 FROM KY 227 TO 0.1 MILE EAST OF FOUR MILE ROAD.	17.9

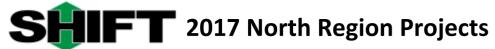
^{*}Project scored location. Projects were mapped to one county and route for scoring. Actual project location may include more than one county or multiple routes.

SHIFT 2017 North Region Projects

SHIFT Regional Score Max 100

	County*	Distric	Item # or Project ID	Evaluated Route*	Project Type	Cost to Complete	Description	Score Max 100
296	Gallatin	6	06 039 D0467 4.00	039-KY-0467 -000 BMP: 3.3 EMP: 3.7	SAFETY-HAZ-ELM	\$5,700,000	IMPROVE EXISTING GRADE SEPARATED RAILROAD CROSSING OVER KY 467 TO CORRECT GEOMETRIC DEFICIENCIES AND RAISE ROAD OUT OF FLOOD PLAIN.	17.8
297	Montgomery	7	7-411	087-KY-1991 -000 BMP: 1.768 EMP: 2.8	MINOR WIDENING(O)	\$4,510,000	UPGRADE HINKSTON PIKE IN MT. STERLING FROM NEW MIDLAND TRAIL TO THE NEW INDUSTRIAL PARK ENTRANCE (INCLUDES EXTENSION OF INDUSTRIAL ACCESS ROAD TO HINKSTON PIKE). (12CCR)	17.8
298	Robertson	6	6-8713 E	101-US-0062 -000 BMP: 10.834 EMP: 12.102	SAFETY(P)	\$17,160,000	IMPROVE SAFETY BEGINNING AT ORCHARD AVENUE TO THE INTERSECTION AT KY 616. (12CCN)(14CCN)(16CCR)	17.8
299	Bracken	6	6-8902	012-KY-0009 -000 BMP: 7.5 EMP: 8	RECONSTRUCTION(O)	\$4,460,000	ADD TURN LANES ON KY 9 AT KY 875 MT. ZION ROAD. (16CCN)	17.7
300	Fayette	7	07 034 D1267 10.00	034-KY-1267 -000 BMP: 0.907 EMP: 1.216	RECONSTRUCTION	\$18,250,000	RECONSTRUCT KY 1267/1966 (MILITARY PK) FROM KY 1967 IN WOODFORD COUNTY TO US 68 IN FAYETTE COUNTY.	17.5
301	Fayette	7	7-415	034-KY-2335 -000 BMP: 0 EMP: 2.1	SAFETY(P)	\$10,570,000	IMPROVE ROADWAY TYPICAL SECTION AND PAVEMENT ON KY 2335 (WARE RD) FROM KY 57 (BRIAR HILL RD) TO NORTHERN ENTRANCE TO LEXINGTON BLUEGRASS ARMY DEPOT. (NOTE: DISTRICT IS ANTICIPATING EXPANSION OF LOCKHEED MARTIN FACILITY AT BLUEGRASS STATION)(12CCR)(16CCR)	16.9
302	Montgomery	7	07 087 D0646 9.00	087-KY-0646 -000 BMP: 9.6 EMP: 9.7	SPOT IMPRVMT	\$1,700,000	RECONSTRUCT KY 646 (KIDDVILLE RD) FROM 0.087MI N OF CR 1237 (MCDONALD RD) TO 0.187MI N OF CR 1237 (MCDONALD RD).	16.9

^{*}Project scored location. Projects were mapped to one county and route for scoring. Actual project location may include more than one county or multiple routes.



	County*	District	Item # or Project ID	Evaluated Route*	Project Type	Cost to Complete	Description	Max 100
303	Harrison	6	6-908 B	049-KY-0032 -000 MP: 10.075 EMP: 10.461	SAFETY(P)	Awarded	IMPROVE SAFETY ON KY-32 AT THE ENTRANCE TO HARRISON MEMORIAL HOSPITAL IN CYNTHIANA.(12CCR)	16.8
304	Owen	6 06	094 D0022 169.25	094-KY-0022 -000 BMP: 2.3 EMP: 3.978	MINOR WIDENING	\$17,000,000	IMPROVE SAFETY AND MOBILITY AND ADDRESS GEOMETRIC DEFICIENCIES ALONG KY 22 (GRATZ ROAD) FROM MILEPOINT 2.3 TO MORGAN ROAD.	16.8
305	Campbell	6	6-8101.25	019-KY-0009 -000 BMP: 22.5 EMP: 23	NEW ROUTE(O)	Awarded	RECONSTRUCT KY 9 ALONG A NEW ROUTE FROM NORTH OF 10TH STREET TO 5TH STREET. (2014BOP)	16.4
306	Shelby	5	5-8958	106-KY-0055X -000 BMP: 0 EMP: 1.354	RECONSTRUCTION(O)	\$13,110,000	WIDEN KY 55X FROM TWO TO FIVE LANES FROM US 60 (MP 0.0) NORTH TO KY 43 (MP 1.354).(16CCN)	15.9
307	Scott	7	7-8306	105-KY-0620 -000 BMP: 11.26 EMP: 12.63	MAJOR WIDENING(O)	\$3,880,000	WIDEN/IMPROVE SHOULDERS ON KY-620. (06CCN) (08CCR)	14.8
308	Bracken	6	6-8901	012-KY-2228 -000 BMP: 0 EMP: 0.287	SAFETY(P)	\$770,000	IMPROVE SAFETY ALONG KY 2228 FROM KY 9 TO KY 8. (16CCN)	14.5
309	Carroll	6 06	5 021 B0042 92.10	021-US-0042 -000 BMP: 5.3 EMP: 5.7	DRAINAGE IMPR	\$3,200,000	IMPROVE DRAINAGE AND PEDESTRIAN SAFETY AND MOBILITY ALONG US 42 FROM DONNA DRIVE TO THE LICKING RIVER BRIDGE IN PRESTONVILLE.	14.5

^{*}Project scored location. Projects were mapped to one county and route for scoring. Actual project location may include more than one county or multiple routes.



	County*	District	Item # or Project ID	Evaluated Route*	Project Type	Cost to Complete	Description	Max 100
310	Franklin	5	5-8902	037-US-0421 -000 BMP: 1.778 EMP: 2.349	RECONSTRUCTION(O)	\$2,100,000	IMPROVE DRAINAGE ALONG SLICKWAY BRANCH BY EXPANDING WATER SHED BASIN AT JIM BEAM DISTRIBUTION CENTER ON US 421S TO IMPROVE DRAINAGE ISSUES ON COUNTRY LANE. (16CCN)	14.2
311	Trimble	5 (05 112 D0754 1.00	112-KY-0754 -000 BMP: 1.42 EMP: 1.62	RECONSTRUCTION	\$1,240,000	ADDRESS SAFETY ISSUES, SIGHT DISTANCE, A SUBSTANDARD CURVE TO UPGRADE THE ROADWAY OF KY 754.	13.9
312	Robertson	6 (06 101 B0062 5.00	101-US-0062 -000 BMP: 4.85 EMP: 4.95	MINOR WIDENING	\$850,000	WIDEN THE BRIDGE ON US 62 OVER N BRANCH CEDAR CREEK NEAR KENTONTOWN TO IMPROVE SAFETY AND MOBILITY.	13.3
313	Robertson	6	6-8711	101-KY-0616 -000 BMP: 6.3 EMP: 6.514	RECONSTRUCTION(O)	\$3,200,000	IMPROVE CURVE ON KY 616 AND IMPROVE ROADWAY FROM THE NEW ROBERTSON COUNTY SCHOOL TO MT OLIVET. (12CCN)(14CCR)	12.7
314	Gallatin	6	6-202	039-US-0042 -000 BMP: 3.325 EMP: 4.636	LANDSLIDE REPAIR(P)	\$17,310,000	RECONSTRUCT US-42 ALONG THE OHIO RIVER TO CORRECT LANDSLIDE PROBLEMS BETWEEN MARKLAND DAM AND CRAIGS CREEK.(U-04DEOB)(10CCR)(14CCR)	11.9
315	Jefferson	5	5-518	056-CR-1004H -000 BMP: 3.179 EMP: 3.33	MINOR WIDENING(O)	\$2,350,000	WIDEN WATTERSON TRAIL FROM 2 TO 3 LANES FROM RUCKRIEGEL PARKWAY (CS-2056H) TO MAPLE ROAD (CS-1132H) AND FROM OLD TAYLORSVILLE ROAD (CS-1119H) TO RUCKRIEGEL PARKWAY (KY 1819). PROJECT TO INCLUDE STREETSCAPE ENHANCEMENTS.	11.8
316	Gallatin	6 0	06 039 B0042 96.00	039-US-0042 -000 BMP: 4.619 EMP: 6.6	LANDSLIDE REPAIR	\$20,500,000	RECONSTRUCTION\WIDENING FROM KNOX LILLARD RD TO 5TH STREET IN WARSAW.	11.6

^{*}Project scored location. Projects were mapped to one county and route for scoring. Actual project location may include more than one county or multiple routes.



	County*	District	Item # or Project ID	Evaluated Route*	Project Type	Cost to Complete	Description	Score Max 100
317	Bourbon	7	7-8707	009-CS-2016 -000 BMP: 0 EMP: 0.07	NEW ROUTE(O)	\$1,690,000	EXTEND FIFTH STREET IN MILLERSBURG TO THE MILLERSBURG BYPASS.(12CCN) (16CCR)	11.3
318	Carroll	6	06 021 D0389 2.00	021-KY-0389 -000 BMP: 4.75 EMP: 4.95	SAFETY-HAZ-ELM	\$3,000,000	IMPROVE SAFETY AND MOBILITY AND ADDRESS GEOMETRIC DEFICIENCIES AT THE INTERSECTION OF KY 389 AND GREENS BOTTOM ROAD.	11.2
319	Carroll	6 (06 021 D0036 92.60 B	021-KY-0036 -000 MP: 16.739 EMP: 19.183	MINOR WIDENING	\$24,400,000	IMPROVE SAFETY AND MOBILITY AND ADDRESS GEOMETRIC DEFICIENCIES ALONG KY 36 FROM KY 1204 (GOOSE CREEK ROAD) TO KY 467.	9.3
320	Robertson	6	6-8712	101-KY-0165 -000 BMP: 7 EMP: 7.2	SAFETY(P)	\$1,900,000	IMPROVE SAFETY BY RECONSTRUCTING THE CURVE ON KY 165 FROM MP 7.0 TO MP 7.2.(12CCN)(14CCN)(16CCR)	9.3
321	Madison	7	7-236	076-KY-0595 -000 BMP: 2.565 EMP: 2.665	SCOPING STUDY(O)	\$500,000	COMPREHENSIVE TRAFFIC STUDY FOR INTERSECTION OF MAIN STREET AND BEREA COLLEGE CAMPUS, BEREA. (2005HPP-KY112)(MOA WITH BEREA). (16CCR)(LET BY CITY)	8.7
322	Madison	7	7-236.01	076-KY-0595 -000 BMP: 2.565 EMP: 2.665	SCOPING STUDY(O)	\$70,000	COMPREHENSIVE TRAFFIC STUDY FOR INTERSECTION OF MAIN STREET AND BEREA COLLEGE CAMPUS, BEREA. (2005HPP- KY112)(MOA WITH BEREA)	8.7
323	Grant	6	06 041 D2363 1.00	041-KY-2363 -000 BMP: 0 EMP: 0.564	DRAINAGE IMPR	\$8,500,000	IMPROVE DRAINAGE AND PEDESTRIAN SAFETY AND MOBILITY ALONG KY 2363 (VIOLET RD) FROM KY 491 (LEBANON RD) TO EADS RD.	8.2

^{*}Project scored location. Projects were mapped to one county and route for scoring. Actual project location may include more than one county or multiple routes.



SHIFT
Regional
Score
Max 100

	County*	Item # or District Project ID	Evaluated Route*	Project Type	Cost to Complete	Description	Score Max 100
324	Jefferson	5 05 056 E9999 300.00	0 056-CS-1034F -000 BMP: 1.781 EMP: 1.881	RECONSTRUCTION	\$9,880,000	EXTEND 12TH STREET FROM HILL STREET TO INDUSTRY ROAD	8.2
325	Henry	5 5-8822	052-KY-0389 -000 BMP: 13.16 EMP: 21.791	SCOPING STUDY(O)	\$3,500,000	SCOPING/PLANNING STUDY FOR KY-389 IN HENRY COUNTY FROM KY-202 (DRENNON ROAD) NORTH TO HENRY COUNTY/CARROLL COUNTY LINE. (14CCN)	7.9
326	Oldham	5 05 093 D0524 1.00	093-KY-0524 -000 BMP: 0 EMP: 1	LANDSLIDE REPAIR	\$5,600,000	LANDSLIDE REPAIR ON WESTPORT ROAD (KY 524) FROM JCT. US 42 WEST, NORTH 1.0 MILE. (PREVIOUS 2002 HIGHWAY PLAN ITEM NO. 5-5013.00/1998 PARENT NO. 99-5006.00)	7.5
327	Henry	5 5-8821	052-KY-0241 -000 BMP: 0.094 EMP: 1.147	BIKE/PED FACIL(O)	\$1,130,000	IMPROVE DRAINAGE AND INSTALL SIDEWALK ALONG KY 241 IN PLEASUREVILLE. (14CCN)	6.7
328	Oldham	5 5-8851	093-KY-0362 -000 BMP: 2.1 EMP: 2.4	DRAINAGE IMPROVE(P)	Awarded	IMPROVE DRAINAGE ON KY-362 (ASH AVENUE) IN PEWEE VALLEY. (14CCN)(16CCR)	6.6
329	Jefferson	5 05 056 E9999 85.10	056-CS-1163H -000 BMP: 0 EMP: 0.459	NEW ROUTE	\$2,180,000	EXTEND & WIDEN BLOWING TREE BOULEVARD FROM 2 TO 3 LANES (3RD LANE WILL BE A CENTER TURN LANE) FROM KY 155 (TAYLORSVILLE ROAD) TO BUNSEN PARKWAY. TO INCLUDE BICYCLE AND PEDESTRIAN FACILITIES.	6.5
330	Jefferson	5 05 056 E9999 124.00	0 056-CR-1004N -000 BMP: 2.524 EMP: 4.317	RECONSTRUCTION	\$14,100,000	UPGRADE FAIRMOUNT ROAD AS A 2 LANE ROAD (NO ADDITIONAL LANES) FROM US 31E (BARDSTOWN ROAD) TO BROAD RUN ROAD. TO INCLUDE BICYCLE AND PEDESTRIAN FACILITIES.	6.2

^{*}Project scored location. Projects were mapped to one county and route for scoring. Actual project location may include more than one county or multiple routes.



SHIFT
Regional
Score
Max 100

	County*	District	Item # or Project ID	Evaluated Route*	Project Type	Cost to Complete	Description	Max 100
331	Clark	7	7-8639	025-CS-1200 -000 BMP: 0.435 EMP: 0.437	NEW ROUTE(O)	\$1,580,000	EXTEND FULTON ROAD. (BY COUNTY)(10CCN)	5.6
332	Harrison	6	6-8710	049-CR-1062 -000 BMP: 3.877 EMP: 3.895	BRIDGE REPLACEMENT(P)	Awarded	REPLACE UNION ROBINSON ROAD BRIDGE.(12CCN)	4.1
333	Spencer	5 05	108 D0044 10.00 B	108-KY-0044 -000 MP: 10.217 EMP: 10.315	RECONSTRUCTION	\$370,000	ADDRESS GEOMETRIC DEFICIENCIES ALONG KY 44 NEAR BREASHERS CREEK ROAD IN TAYLORSVILLE.	2.3