

PUBLIC MEETING OVERVIEW

The purpose of this meeting is to share preliminary alternative improvement options with you and receive your input.

PUBLIC MEETING CHECKLIST

- REVIEW HANDOUT/PROJECT OVERVIEW
 - FRONT MEETING AND PROJECT OVERVIEW
 - □ BACK ALTERNATIVES
- □ VISIT STATIONS & ASK QUESTIONS
 - **STATION 1** PROJECT OVERVIEW
 - □ **STATION 2** SPOT IMPROVEMENTS
 - □ STATION 3 SECTION 2 OPTIONS
 - □ STATION 4 CORRIDOR OPTIONS WITHIN BUDGET CONSTRAINTS
- □ COMPLETE SURVEY
 - RETURN PAPER COPY (IN-PERSON TONIGHT OR AT THE ADDRESS BELOW)
 - OR USE THE QR CODE
 TO TAKE THE SURVEY
 ONLINE



Complete survey by **December 17th, 2022**.

Additional Questions:

Larry Krueger, P.E.

PROJECT MANAGER KYTC District 4 634 East Dixie Highway Elizabethtown, KY 42701 270.766.5066 Larry.Krueger@ky.gov

KY 210 Improvement Project

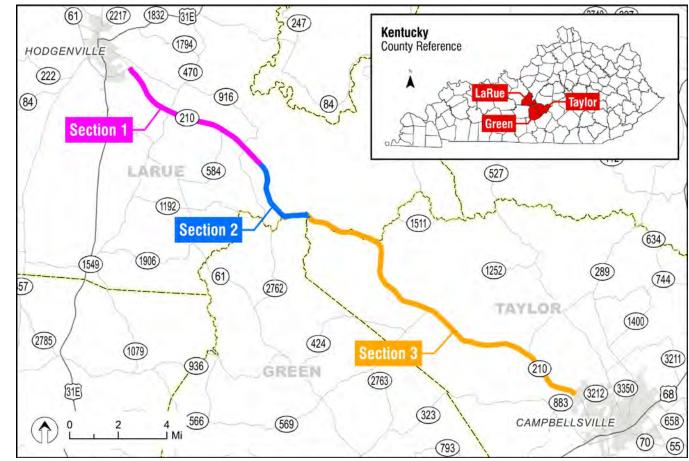
KYTC Item No. 4-80154

LARUE, GREEN, & TAYLOR COUNTIES

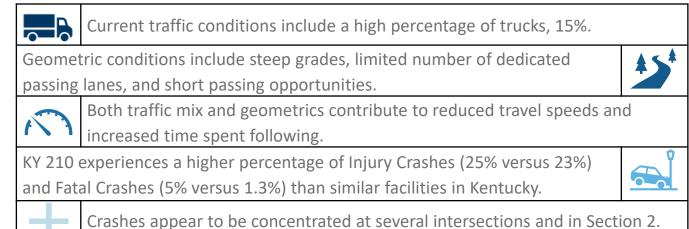
Public Information Meeting | Thursday, November 17th, 2022 | 5:00 – 7:00 PM Hodgenville Elementary School & Taylor County High School

PROJECT OVERVIEW

The **purpose** of the project is to explore and provide feasible options to **decrease congestion**, **reduce travel time**, **increase passing opportunities**, and **improve safety** along a 24.5-mile section of KY 210 from Fairview Road (KY 883) in Campbellsville to Lincoln Parkway (KY 1618) in Hodgenville. The project was broken into three sections for alternative development:



The **need** for the project was identified through a review of existing safety and traffic operations:





FUNDING & SCHEDULE

Kentucky's 2022-2028 Enacted Six-Year Highway Plan has the following federal funding programmed. The Right-of-Way phase has funding available in the biennium.

Phase	Fiscal Year	Dollars
Right-of-Way	2024	\$500,000
Utilities	2025	\$2,500,000
Construction	2027/2028	\$22,000,000
Total	-	\$25,000,000

Considering this information, the project team has identified potential improvement options for the corridor. Flip this over to learn more on potential improvements. Visit the display board stations to see design concepts.

Spot Improvements

DEVELOPED THROUGH A DATA-DRIVEN PROCESS, WHICH IDENTIFIED CRASH CONCENTRATIONS AT THE FOLLOWING LOCATIONS, SPOT IMPROVEMENTS COULD QUICKLY ADDRESS SAFETY ISSUES.

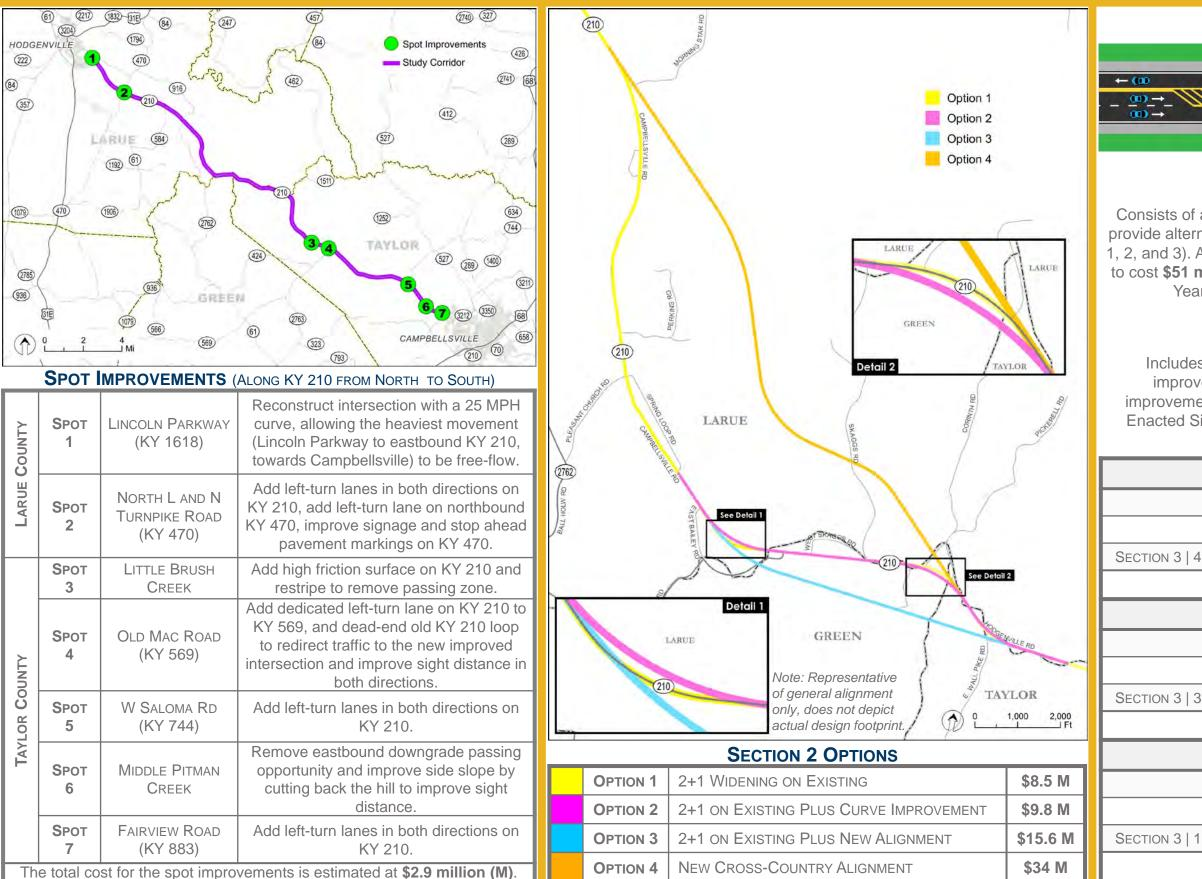
THESE COULD ADVANCE INDEPENDENTLY OR IN CONJUNCTION WITH A CORRIDOR ALTERNATIVE.

Section 2 Options

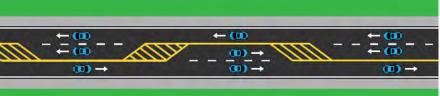
SECTION 2 IS CONSIDERED AS A PREVIOUSLY "UNIMPROVED SECTION" SINCE IT WAS NOT IMPROVED WITH THE 1990'S/2000'S WIDENING ACTIVITIES. THE SEGMENT HAS LIMITED PASSING OPPORTUNITIES, STEEP GRADES, AND HIGHER CRASH CONCENTRATIONS.

SEVERAL ALTERNATIVE ALIGNMENTS COULD ADDRESS SECTION 2.

Corridor Alternatives A 2+1 TYPE FACILITY COULD IMPROVE OPERATIONS & SAFETY. A 2+1 ROAD IS A THREE-LANE HIGHWAY THAT HAS TWO TRAVEL LANES IN ONE DIRECTION-ONE OF WHICH IS USED FOR PASSING MANEUVERS-AND ONE LANE IN THE OPPOSITE DIRECTION. THE PASSING LANE ALTERNATES EVERY FEW MILES. EXAMPLES IN THE AREA INCLUDE KY 55 FROM LEBANON TO SPRINGFIELD, AND SOUTH OF CAMPBELLSVILLE.



EXAMPLE 2+1 LAYOUT



ALTERNATIVE 1

Consists of a corridor-wide, 2+1 or three-lane typical section striped to provide alternating passing opportunities for the entire corridor (Sections 1, 2, and 3). A consistent 2+1 template for the entire corridor is estimated to cost \$51 million, which exceeds Kentucky's 2022-2028 Enacted Six-Year Highway Plan construction budget of \$22 million.

ALTERNATIVE 2

Includes a strategic implementation of 2+1 widening and spot improvements to provide anticipated safety and operational improvements throughout the corridor within Kentucky's 2022-2028 Enacted Six-Year Highway Plan construction budget of \$22 million.

ALTERNATIVE 2A		
All 7 Spot Improvements \$2.9 M	All 7 Spot Improvements	
SECTION 2 OPTION 1 \$8.5 M	SECTION 2	
S OF 2+1 WIDENING IN TAYLOR COUNTY \$10.6 M	4.1 MILES OF 2+1 WIDENING IN TAYLOR COUNTY	
TOTAL COST \$22 M	TOTAL COST	
ALTERNATIVE 2B		
All 7 Spot Improvements \$2.9 M	All 7 Spo	
SECTION 2 OPTION 2 \$9.8 M	SECTION 2	
S OF 2+1 WIDENING IN TAYLOR COUNTY \$9.3 M	3.7 MILES OF 2+1 WIDENING IN TAYLOR COUNTY	
TOTAL COST \$22 M	TOTAL COST	
ALTERNATIVE 2C	ALTERNATIV	
All 7 Spot Improvements \$2.9 M	All 7 Spo	
SECTION 2 OPTION 3 \$15.6 M	SECTION 2	
S OF 2+1 WIDENING IN TAYLOR COUNTY \$3.5 M	1.3 MILES OF 2+1 WIDENING IN TAYLOR COUNTY	
TOTAL COST \$22 M	TOTAL COST	
SECTION 2 OPTION 1 \$8.5 M S OF 2+1 WIDENING IN TAYLOR COUNTY \$10.6 M TOTAL COST \$22 M ALL 7 SPOT IMPROVEMENTS \$2.9 M SECTION 2 OPTION 2 \$9.8 M S OF 2+1 WIDENING IN TAYLOR COUNTY \$9.3 M ALL 7 SPOT IMPROVEMENTS \$2.9 M SECTION 2 OPTION 3 \$22 M ALL 7 SPOT IMPROVEMENTS \$2.9 M SECTION 2 OPTION 3 \$15.6 M S OF 2+1 WIDENING IN TAYLOR COUNTY \$3.5 M	SECTION 2 1 MILES OF 2+1 WIDENING IN ALL 7 SPO SECTION 2 7 MILES OF 2+1 WIDENING IN ALL 7 SPO SECTION 2 ALL 7 SPO SECTION 2	